# 7.0 Key Building Types: Animals and Animal Products

# 7.I CATTLE HOUSING

### 7.1.1 NATIONAL OVERVIEW (Figure 31)

There are great regional differences in the management of cattle and the buildings that house them. This extends to how they are described in different parts of the country: for example, 'shippon' in much of the South West; 'byre' in northern England; 'hovel' in central England. Stalls, drains and muck passages have also been given their own local vocabulary.

Evidence for cattle housing is very rare before the 18th century, and in many areas uncommon before the 19th century. The agricultural improvements of the 18th century emphasised the importance of farmyard manure in maintaining the fertility of the soil. It was also recognised that cattle fattened better and were more productive in milk if housed in strawed-down yards and buildings, and fed with carefully measured quantities of nutritious turnips and imported feed. There is hardly a farmstead without 19th-century adaptations for increased livestock accommodation.

The introduction of hygiene regulations early in the 20th century for the production of milk resulted in new floors, windows and stall arrangements being inserted. Animal welfare standards are also important; cows on farms seeking Soil Association assurance require more than double (at 6 square metres) the space of tethered beasts in traditional cow houses. Some, particularly under split-level barns, are too low for modern usage and so have been preserved by abandonment or occasional use by sheep.

Characteristic features of cattle housing include:

- Externally, lower and wider doorways than stabling, with wall ventilation slits (adjustable sliding ventilators from the early 19th century) and holes in gable ends or side walls for the throwing out of muck (especially in areas with limited straw for bedding, where cattle were wintered indoors).
- Internally, ceilings were typically low and there was very little light. Hay was stored above in lofts, and in some examples (such as the Pennines) on either side in 'sink mows', increasing the warmth and airlessness. It was not until the later 19th century that the importance of a well-ventilated cow house became fully appreciated. The size of the haylofts increased as more cows were kept and the production of hay rose; their ceilings were higher and air ducts went from the cow house up on to the roof above the hay barn.

- Interior stalling and feeding arrangements. Cows were usually tethered in pairs with low partitions of wood, stone, slate and, later, cast iron between them. As the breeding of stock improved and cows became larger, the space for the animals in the older buildings became limited and an indication of the date of a cow house can be the length of the stalls or the width of the building. Feeding arrangements can survive in the form of hayracks, water bowls and mangers for feed.
- Variations in internal planning, cattle being stalled along or across the main axis of the building and facing a wall or partition. They were fed either from behind or from a feeding passage, these often being connected to fodder rooms from the late 18th century.

In the following descriptions of buildings for cattle the wide variety in the means of providing accommodation for cattle, both over time and regionally, can be seen .

### 7.1.1.1 Longhouses

In this type of building the family and animals used a common entrance and the cattle (typically prized dairy cattle) were stalled at one end, usually the end downslope. Examples (often high status in terms of their size, detail and construction) survive in parts of the north and west of England and are usually the only evidence for cattle housing before the 17th century. They were more widespread in the medieval period (see 5.1.1 and Figure 17).

## 7.1.1.2 Ox houses

Oxen were the favoured animals for draught work on the farm in the medieval period, although in some parts of the country horses were already replacing them. They survived in some areas into the 19th and even 20th centuries. Ox houses can be very difficult to identify, the most distinguishing feature being wide doorways and wider-than-average stalling (see 7.3.2).

#### 7.1.1.3 Combination barns

See 6.1.2. These were used for cattle accommodation from the 17th century, and in northern aisled barns from at least that period.

#### 7.1.1.4 Open-fronted sheds

The earliest of these were the two-storey linhays of the South West, with cattle accommodated below a hayloft. Shelter sheds, facing on to yards and either with haylofts above or simply single-storey, were increasingly built from the mid-18th century. Cattle yards with open-fronted sheds were typical of mixed farming areas where cattle

- 31 Cattle housing: national examples
- A & B Wooden cow stalls and slate cow stalls, the latter as found throughout the northern uplands. (A Durham Coalfield Pennine Fringe; B Yorkshire Dales)
- C Cow houses needed to be well ventilated, by either slits in the wall or windows. Horizontal sliding hit-and-miss ventilators, as here, achieved wide popularity in the mid- to late 19th century. (Vale of York)
- 3IE .
- were housed on the steading as fatstock and for their manure. Common internal fittings were mangers and hayracks, and sometimes stalls.

#### 7.1.1.5 Lean-tos (outshots)

These were attached to other buildings (particularly barns) and farmyard walls, either as part of the initial

- D A range of looseboxes, easily distinguishable by its rows of doors providing access to individual cubicles for fattening. (North Northumberland Coastal Plain)
- E The interior of a covered yard, on a home farm of 1875. (Shropshire, Cheshire and Staffordshire Plain)
  - A–C  $\ensuremath{\mathbb{O}}$  Jen Deadman; D & E  $\ensuremath{\mathbb{C}}$  Énglish Heritage / Michael Williams



phase of build or (particularly if the barn is pre-1750 in date) a later addition. These could be either openfronted or closed with doorways to individual cow houses or looseboxes.

#### 7.1.1.6 Free-standing cow houses

These comprised either single-storey ranges, or two-

storey ranges with haylofts. Pre-19th-century examples of the former include the neathouses of the claylands of Suffolk and examples of both types are found in the West Midlands. In cattle-rearing areas calf houses have also been found; typically they are smaller in scale and often sited close to the house.

#### 7.1.1.7 Looseboxes (Figure 31D)

Mostly dating from the 1850s, these served as accommodation for sick or calving beasts, bulls or most commonly fatstock. They comprised individual boxes or more usually a row of boxes with a central or rear feeding passage. The latter were usually distinguished externally by continuous rows of doors. There was often a feeding passage along behind them, with a feed store at one end. If used for fatstock, the floor of the boxes was sunken and the manure would build up in them during the winter. They reflected a realisation that warm and dry conditions would promote weight gain (through minimising heat loss) and retain the quality of the manure. Double rows would have a central feeding passage and were to be found on many farms by 1860.

#### 7.1.1.8 Covered yards

By the 1850s it had been proved by agricultural chemists that the nutritional value of manure would be better preserved if it were under cover, and as costly feeds produced richer manures, the incentive to protect them was great. The problem was that it could be difficult to provide enough ventilation, but this could be overcome by complex systems of louvers and shutters. Some continued to be built as the depression in grain prices focused attention on livestock production. The best-known examples of covered yards are on the most expensively designed model farms of the mid- to late 19th century, almost all of them being estate-owned. The introduction of roofs to existing yards became general in fatstock areas from the late 19th century and especially after 1940. Dairy cattle are now typically housed in portal-framed sheds erected in the post-war period.

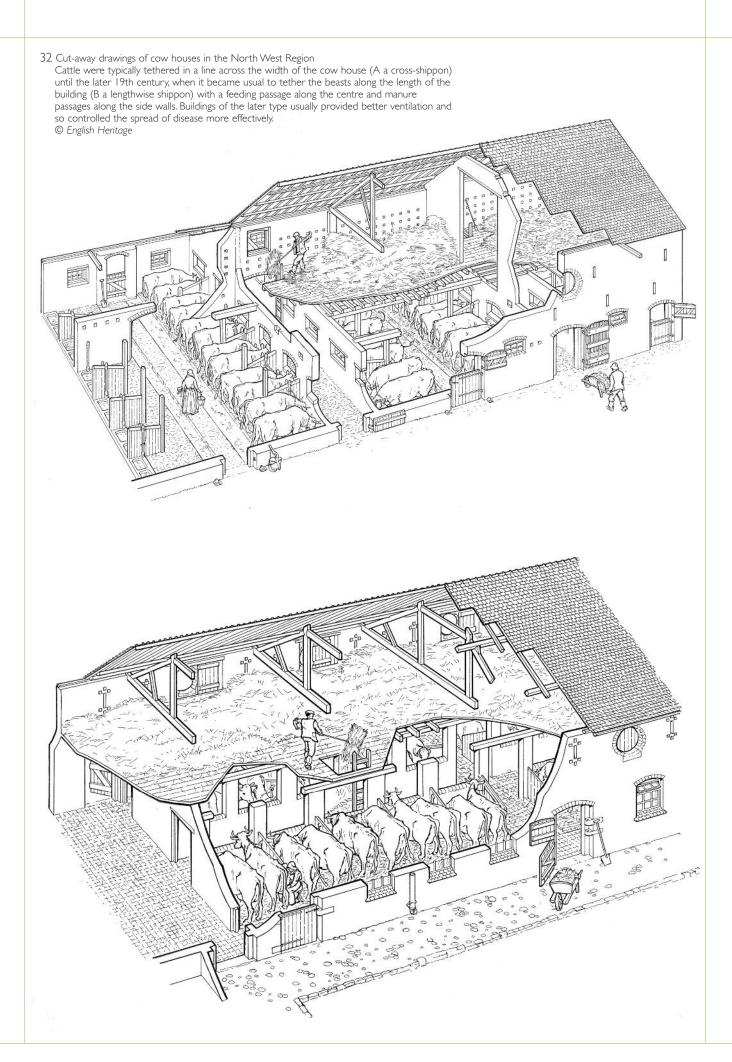
#### 7.1.2 CATTLE HOUSING IN THE NORTH WEST (Figures 32 & 33)

The movement of livestock (particularly cattle) to summer pastures on the high ground (a process known as transhumance) had been a key component in the economies of upland valleys probably since the prehistoric period. The summer grazing grounds, characterised by groups of huts, typically developed into permanently occupied farms or even hamlets as transhumance was abandoned in favour of permanent farmsteads. (Adams & Carne 1995, pp.91–2). Townships were typically allotted defined areas of waste, which were in turn subdivided between farming tenants and communally managed in order to prevent overgrazing

and the encroachments of individual ownership onto common land. The summer grazing grounds, by the early 16th century called shielings, were characterised by groups of stone, timber or turf huts, of rectangular or circular form (Coggins 1992, p.81). They typically developed into permanently occupied farms or even hamlets, as transhumance was abandoned in favour of permanent farmsteads. This practice survived longest into the 17th century - in the North Pennines and Cheviots where the instability of the Borders area had also inhibited the expansion of settlement (Winchester 1987, pp.3, 7; Adams & Carne 1995, p.92). Shielings are readily distinguishable from the archaeological remains of farmsteads (although later use has obscured the origins of the latter), which are marked by enclosures for holding livestock and stack stands for winter fodder (Hillelson 1984; Ramm, McDowell & Mercer 1970, p.7). They were dry-stone walled structures located above the 1000ft contour and none survive in a complete enough form to be able to suggest how the interiors were arranged (Denyer 1991, pp.3–4). No other buildings would have been necessary and the great majority are now ruinous, although a small shieling hut has been located in Warndale Bottom at Buttermere, Cumbria (Ramm, McDowall & Mercer 1970, p.35).

Cattle have long been a mainstay of the Region's agricultural economy, and this Region holds some of the country's earliest surviving buildings featuring cattle housing. As we have seen, cattle housing has had a major impact on the form and plan of the Region's barns and also its field barns (see 6.1.2 and 8.1.2). Detached fully lofted cow houses date from the late 17th century in the Lancashire Plains and Valleys and the southern Pennine uplands, but pre-1800 examples are rare and often associated with gentry or wealthier farms. By the mid-19th century they were standard on dairy farms in Lancashire and Cheshire. Fully enclosed cow house ranges were also commonly joined to the barn at right angles often with a cart entrance or driftway between. These cow houses were known as 'cross shippons' and were usually lofted throughout.


Cow houses usually provided accommodation for between eight and twelve animals, except on the smaller farms in more remote upland areas. The standings allowed for two cows between each division, with vertical stone slabs set within wooden frames dividing the stalls (Denyer 1991, p.98). The animals were tethered in these stalls for the winter with a manger along the wall in front of them. Cattle could be stalled across the width of the building or along its length (Figure 32). 'Cross shippons' were often served by a central feeding and manuring passage accessed by a door in the gable end; examples date from the 17th century. From the early 19th century, wider buildings



33 Cattle housing in the North West Region

In the North West Region cattle housing often formed part of a combination barn (A Vale of Eden) (see also Figure 26). Two-storey cow houses are common and range from small buildings housing just a few beasts on small upland farms (C showing cow house to left of taller stable door) to the large ranges of shippons on the dairy farms of

the lowlands which would could include fodder-processing areas. (B Shropshire Cheshire and Staffordshire Plain; C Bowland Fringe and Pendle Hill; D Eden Valley; E Lancashire Valleys F Shropshire, Staffordshire and Cheshire Plain) A © Jeremy Lake; B, D and E © Jen Deadman; C © 182605 Mr Charles Satterly, taken as part of the Images of England Project; F © English Heritage / Michael Williams





33D





were being built, which had entrances in both side walls and gable ends, the latter to a long axial passage into which cattle would face: these served as both a feeding passage and a source of cross-ventilation. Increasingly from the mid-19th century the stalls were being turned round and placed across the building in back-to-back blocks with doors in the front wall to serve each group, the cattle facing a vented passageway into which fodder could be dropped from above. 34 A typical stable interior for working horses, showing the stalls that prevented the horses biting and kicking each other, the hay rack and cobbled floor. (Dorset Downs and Cranborne Chase) © *Bob Edwards* 

# 7.2 DAIRIES

#### 7.2.1 NATIONAL OVERVIEW

The dairy, where milk was stored and turned into butter or cheese, was usually located within the farmhouse (at its service end or in a rear room) or located in a lean-to at the rear of the house. Some dairies were separate buildings but, as the women of the household usually managed the dairy, they were normally situated close to the house. Within the dairy, which was commonly cool and damp, milk was poured into large shallow pans and the cream left to rise to the top before it was skimmed off and churned (usually with a plunger) in order to make butter. New types of churn appeared in the mid-19th century, the most important invention being the centrifugal separator in 1890. On some estates, the individual dairy building could be quite ornate in design; they were often circular, with a tall conical roof and plenty of ventilation, cool tiled floors and a low marble, slate or tiled shelf running almost all the way around inside.

Cheeses were made from the preservation and treatment of the curd, the solid mass that separates from the thin whey: harder cheeses were made from skimmed milk, softer cheese such as Cheshire from whole milk. After pressing, it needed space for storage. In areas where cheese making was important the dairies often had a room above called a cheese loft, where cheese was stored while maturing, or there would be a separate cheese house, the equivalent of the arable farmer's granary. In the 19th century more ornate dairy buildings were built on some of the larger farms, often located within the garden of the farmhouse rather than in the working farmyard.

Dairying for urban markets was already a specialised enterprise by the 1750s, and winter feeding and the ousting of less-productive breeds by the Dairy Shorthorn (after 1820) boosted yields. By the 1850s, butter production for the market was concentrated around towns, and the first small dairy factories started production around 1870. Cheese making in East Anglia gave way to cereal farming and fattening after 1800 (Holderness in Mingay 1989, pp.160, 158). Commercial cheese making and foreign imports (from the colonies) made inroads from the 1860s, and by around 1914 farmhouse butter was being sold only in Devon and Cornwall, and cheese made only in Cheshire, Leicestershire and the vales of Dorset and Somerset (Whetham 1978, pp.11, 15). Changes in hygiene regulations and the centralisation of production through the 20th century had a major impact on



dairies, with the majority becoming redundant to their original use. Changes in use may have resulted in the removal of fixtures such as slate or stone shelves for cooling the milk.

The sale of liquid milk had become massively important in many areas by the early 20th century (Whetham 1978, pp.9–10). The stand for milk churns, often built at the farm gate to save the milk cart or lorry from having to come to the farmstead, and the abandonment of all but a handful of farmhouse dairies and cheese rooms for new milk-production plants were the other visible consequences of these developments.

The industrialisation of much of the dairy industry meant that the majority of farm dairies were redundant by the mid-20th century. Where the dairy was part of the farmhouse it is usual to find that it has been brought into domestic use, typically resulting in the removal of any fittings associated with butter or cheese making. Any survivals of dairy equipment in situ are rare. Detached dairy buildings may also have been brought into an alternative use, again usually resulting in the removal of associated fittings. Surviving historic dairies are both rare and highly vulnerable. Cheese rooms are now especially rare and hard to identify.

#### 7.2.2 DAIRIES IN THE NORTH WEST

Although many farms in the dairying parts of the Region concentrated on the production of cheese, the processing of the milk was nearly always undertaken by the farmer's wife in a dairy incorporated within the main body or attached to the rear of the house. The cheeses would also be stored in a cheese room, sometimes located over the dairy. Specialised equipment included whey vats, cheese ovens and hoists.

#### 7.3 STABLES

#### 7.3.1 NATIONAL OVERVIEW

After the barn, the stable is often the oldest building on the farmstead. The high value of horses to the running of the farm meant stables were well built and often placed


35 Stables in the North West Region

Stables are found on many farmsteads and can include housing for working oxen (A) but they are nationally very rare. The small and predominantly pastoral farms of much of the North West did not require large teams of working horses and so stables in the Region are often relatively small and combined with other functions.

<image>

near the house, with easy access to the fields, and given a certain level of architectural and decorative treatment. A few stables dating to before 1700 have been identified in local surveys, while many more date from the 18th century. One of the reasons for this rise in number was the decline in the use of oxen.

The size of stabling was, like granaries and cart sheds, loosely linked to the arable acreage of the farm. The number of horses needed to work a farm changed little until the arrival of the tractor, with one horse for every 20 acres being the frequently quoted figure. Smaller farms still needed a team of horses, so even a 50-acre farm might well have four horses. Most farms still kept a few working horses until the 1950s, and they were finally replaced by tractors during the 1960s. Farmsteads, and the farmyards attached to manor and gentry houses, (A Lancashire and Amounderness Plain; B Bowland Fringe and Pendle Hill; C and D Shropshire, Staffordshire and Cheshire Plain). A © Jeremy Lake; B © 182605 Mr Charles Satterly, taken as part of the Images of England Project; C © Jen Deadman; D © English Heritage / Michael Williams



often had stables for riding and coach horses, the upper floors commonly being used as accommodation for stable hands. These were usually well appointed and in some cases were used as displays of wealth and status, incorporating architectural detailing not found on most other farm buildings.

Stable interiors are characterised by:

• Horses commonly stalled in pairs with wooden stall divisions between them to stop them kicking each other (Figure 34). Cast-iron stable fittings often replaced wooden ones. More elaborate stalls and mangers were usually confined to the riding-horse rather than carthorse stable, but on many small farms the riding horse would have been kept alongside the working animals. In early (pre-1750) examples, the stalls are across the end walls while in later examples

the stalls are along the side walls, allowing more scope for lengthening the building and thus housing more horses.

- A manger and hayrack, the latter often accessed from a drop from the hayloft above. Other types of fodder, such as crushed oats and bean straw, became more general after the mid-19th century.
- Floors, cobbled and from the mid-19th century of engineering brick, sloping to a drainage channel.
- A ladder to the loft.
- The harness was usually kept in a separate room and chaff boxes were built in to the structure for storing feed. Small cubby-holes for keeping grooming brushes, medicines or lanterns were often built into the walls.

Stable exteriors are characterised by being:

- Usually two-storey, with pitching openings and ventilation to the first-floor loft and an external staircase. The upper floor sometimes provided accommodation for farm labourers or stable lads. Despite textbook advice on the tainting of the hay, the practice of housing horses below haylofts persisted, partly because of the perceived need to protect horses from chills and draughts. Single-storey stables, commonly with cast-iron ridge vents, were built from the later 19th century.
- Well lit, with windows ideally opening to the east to catch the early morning light. The door was wider and higher than that in the cow house.

As stables were usually well-lit buildings they tend to be less vulnerable to changes that affect their character externally. Carthorse stables are far less likely to retain floor surfaces, internal stalls and fitments (such as saddle hooks) than riding-horse stables. Many stables, particularly those located within ranges that included cow houses, were converted into dairies when modern electrically powered milking and cooling machinery was introduced from the 1950s.

7.3.2 STABLES IN THE NORTH WEST (Figure 35) By the end of the 18th century horses provided motive power for all farm work in the Region, as well as carrying packs. Free-standing stable buildings are documented from the 17th century, often replacing earlier oxen houses (Tyson 1980, p.119; Messenger 1975, p.332). They are most commonly found in the lowland parts of the Region. As with many other buildings of the farmstead in the Region, stables usually formed part of multifunctional ranges of buildings rather than being separate structures. They were sometimes found adjoining one side of a farmhouse, with the cow byre and barn on the other or forming part of a combination barn. They were usually under a hayloft, with a hay drop from the loft into the hayrack below. Proportionally more horses were kept on some of the smallest farms near the industrial areas where carting liquid milk and other produce was a

secondary activity of the farm (Dickenson 1852, p.218). Free-standing and lofted or unlofted stables are typically mid-19th-century or later date, reflecting contemporary concerns over the housing of horses and requirements for higher, airier buildings.

## 7.4 PIG HOUSING

#### 7.4.1 NATIONAL OVERVIEW (Figure 36)

One or two pigs were kept on most farms, although the pigs often ran with other livestock in the fields, or roamed about the yard, rather than having their own dedicated housing. Pigs were most commonly kept in dairying areas or market-gardening areas, such as the Fens, where whey or potatoes were available for feed. The only requirements for special accommodation were for farrowing, final fattening and accommodation of the boar. On most farms only a few pigs were kept for domestic use and here they were normally fed on kitchen scraps or whey (a by-product of dairying) and so sties were often placed near the kitchen or dairy. Sometimes they were also integrated into the planning of the farmyard, commonly on larger farms where commercial fattening was practised. Any pre-19thcentury examples are of great rarity.

Characteristic features of pigsties are:

- Single-storey structures, with a gable entry to a first-floor hen house where lofts occur.
- Low entrances.
- Individual yards in some regions.
- Their construction in rows of three or more small and unlit boxes, often with a chute through the front wall into the feeding trough down which the swill could be thrown.
- A small chimneystack, marking the position of a boiler house for boiling swill for pig feed. These are most commonly found where pigs were kept on a commercial scale.

Imported feed sustained the growth of the pig industry in the inter-war period, more specialist producers taking the Danish or Scandinavian system as a model for the industrial housing of pigs. The American battery system of housing poultry was used for pigs from the late 1920s.

#### 7.4.2 PIG HOUSING IN THE NORTH WEST


Despite the importance of dairying to parts of the Region, such as the Cheshire Plain, and the fact that 19th-century observers reported that the breeding and fattening of pigs was widespread, there is little physical evidence for large numbers of pigs being kept before the mid-19th century, even where other early buildings survive. They are uncommon, for example, in the Solway Plain (Jennings 2003, p.108). Shelters tended to be temporary in nature, or pigs were left to wander the fields. There are also few buildings surviving from the

#### 36 Pigsties: national examples

Generally pigsties have few regionally distinct features other than their building materials (A North Yorkshire Moors and Cleveland Hills). Most have a small yard attached to the shelter (B Shropshire, Staffordshire and Cheshire Plain) although in the Yorkshire and Humber Region pigsties without a yard are commonly found (C North Yorkshire Moors and Cleveland Hills). Typically pigsties have hatches and chutes for feeding and some form part of a larger range of buildings and can be combined with poultry housing (D South East Northumberland Coastal Plain). Generally these buildings are extremely vulnerable to neglect as they offer little opportunity for other uses although the solid construction of pigsties in this Region mean that possibly more survive than in some other Regions.

A–C © JenDeadman;

D © English Heritage / Michael Williams



latter period, although historic map evidence often shows the presence of piggeries (Barnwell & Giles 1997, pp.142–4)

#### **7.5 SHEEP HOUSING**

#### 7.5.1 NATIONAL OVERVIEW

The great importance of sheep farming to many areas of the country is not reflected in surviving farm buildings. In medieval times it was common practice to provide sheep houses, or berceries, even in the south of England. Apart from possible medieval timber-framed sheepcotes in Hampshire (Lewis et al 1988, p.113–15) there is only earthwork evidence for these buildings, but documentary sources show that in Gloucestershire at least they ranged from between eight and eighteen bays (Dyer 1995, p.149). Barns, when empty, were sometimes used for shearing and sorting the wool.

In Cumbria and elsewhere in northern England a building similar in appearance to a field barn was provided for the hoggs or yearling sheep to give them protection over their first winter. Low floor-to-ceiling heights and upperfloor haylofts are characteristic features of these buildings. The low ceiling to the ground floor below a hayloft is the characteristic feature of hogg houses. Sheep housing in other areas is associated with outfarms, such as on the southern downlands.

Before the adoption of enclosures of rough grazing in upland areas sheep were kept on both the low-lying commons and high moors to which nearly all farmers had access. The only times of year when all the sheep would be gathered together was for shearing and salving and dipping. Salving involved the boiling of Stockholm tar and tallow to make a mixture that was smeared all over the coat to protect against lice and scab as well as keep the fleece waterproof through the harsh winter. The practice of salving was carried out until the introduction of compulsory dipping as protection from scab in the early 20th century and very few of the sheds used for salving survive. As well as salving, sheep were also washed or dipped. Sheep washing was often carried out in ponds or streams where the watercourse might be artificially deepened or walled or, more unusually, sheep were dipped in specially constructed tanks. Enclosures funnelled towards the water's edge have been found. In areas where watermeadows were a feature of the landscape sheep dips are sometimes found built in to the system of leats and sluices.

#### 7.5.2 SHEEP HOUSING IN THE NORTH WEST

Sheep formed a significant if less important part of the farming system in the North West than in other northern regions. Before the enclosures of rough grazing in upland areas sheep were kept on both the low-lying commons and high moors to which nearly all farmers had access. The enclosure of the commons meant that many thousands of sheep were sold off, and it was not until the 1820s and '30s when turnip culture was increasing, that large flocks were re-established.

Upland farms typically made use of existing buildings for shearing sheep, and the patterns of surrounding walls indicate that they were built for the sorting and handling of sheep. In common with other northern upland landscapes, communal sheepfolds and folds next to streams for washing can be found in upland grazing areas, and small openings (sheep creeps) built in field boundaries. The remains of medieval sheep houses can also be visible as earthworks (Moorhouse 2003b, pp.328–9, 338–41). Sheep were traditionally kept close to the farm over winter in upland areas, and on pastures in more sheltered spots. Along the Pennines field barns are characteristic. Some of these buildings, as in the North West and Yorkshire, were intended for the sheltering of sheep, evidenced by the low floor height at ground floor below the hayloft.

In Cumbria, particularly on the lower pastures of the eastern Lakeland and other hilly areas, a building similar in appearance to a field barn was provided for the hoggs or yearling sheep to give them protection over their first winter. In the western Lakeland access to lower pastures where the sheep would be sheltered during the harshest weather was easier and so hogg houses were less common. These buildings had a similar appearance to field barns but had a characteristic feature of a low ceiling to the ground floor below a hayloft (Brunskill 1982, p.80; Bailey & Culley 1794, p.249). Although late 18th-century observers suggested that the practice of keeping sheep under cover in winter had ceased, there is building and documentary evidence to show that they continued to be built into the mid-19th century at least (Tyson 1982, p.161). The manure that built up in the hogg houses could be moved out and used in the surrounding fields. Hogg houses dating from the 18th century are typical of the high sheep country in parishes such as Patterdale, another distinctive feature being their association with handling enclosures

and – in the early 19th century – the enclosure of rough upland grazing.

### 7.6 DOVES AND POULTRY

**7.6.1 NATIONAL OVERVIEW** (Figures 37 & 38) The construction of a dovecote indicated the status of the owner, as in the medieval period the keeping of doves or pigeons was usually restricted as a manorial right. The birds provided fresh meat and eggs as a supplement to the already varied diets of wealthier people, while the manure was also valued (see McCann 1991). As a consequence, dovecotes were often the object of considerable display and decoration, and commonly associated with gentrified or manorial farms.

Dovecotes are usually square or circular towers with pyramidal or conical roofs, but a number of varying forms have been found, including tun-bellied dovecotes (where the walls bulge outward slightly before tapering upward) and beehive dovecotes with corbelled stone roofs. There are also lectern dovecotes, which are square or rectangular with a mono-pitch roof, and a small number of octagonal dovecotes that are usually of 18thor 19th-century date. Externally, perching or sunning ledges formed either in stone, brick or timber have been found. Later dovecotes often incorporated other functions such as granaries or stables. As the keeping of pigeons became more widespread, nesting boxes were incorporated into other farmyard buildings, for example the gable ends of barns.

Internally the walls were lined with nest boxes. In the earliest examples the nest boxes were sometimes formed in the thickness of the wall but usually they were in stone, brick or wood. Dovecote doorways were low to discourage the birds from flying out and often a potence, a central pivoted post with arms supporting a revolving ladder, provided access to the nest boxes for collection of the squabs and eggs. Surviving internal fitments are of great rarity, notably potencies and nest boxes (especially the removable wooden types).

Studies have shown that the distribution of dovecotes may in part be affected by the robustness of the building material. For example, a study of Gloucestershire dovecotes suggests that the brick or timber-framed dovecotes typical of the Vale of Gloucester have fared less well than the stone-built examples of the Cotswolds. At the time of the Gloucestershire survey the author noted that the surviving dovecotes of the Vale were in noticeably poorer condition (Ariss 1992, p.14).

During the 17th and early 18th centuries the restrictions on keeping doves were lifted and small-scale accommodation for doves can be found built into other farm buildings. However, as cereal prices rose and 37 Distribution of listed dovecotes in England

This distribution includes both free-standing dovecotes and dovecotes that are incorporated into other buildings. Although dovecotes are found in all Regions, their concentration within Roberts and Wrathmell's Central Province, from Gloucestershire to Northumberland and extending into north Oxfordshire, is notable. Within this area manorial control was strongest and the higher numbers of dovecotes may reflect this. © Crown copyright. All rights reserved. English Heritage 100019088. 2005



improved methods of farming were adopted the popularity of pigeons declined. Investigation of a farmstead should include a search for small groups of nest boxes, which may be tucked away at the top of a gable or over a gateway.

Poultry keeping was usually the preserve of the farmer's wife and so the hen house was usually close to the farmhouse. This location was also chosen because poultry were often fed on kitchen scraps and looked after from the farmhouse. 'Accommodation for poultry is a modest, though necessary adjunct to all farm homesteads. The busy farmer himself pays little attention as a rule to the feathered tribe, but a thrifty wife knows too well the profit attached to them,' (Clarke 1899, p.172). Geese could be housed in free-standing pens or alcoves in farmyard walls. Hens usually ran freely about a farmyard, but were encouraged to nest safely away from predators and so that the eggs could be collected. Hen houses usually included a small pop hole for the hens as well as a full-sized door for human access for feeding and egg-collection. The walls were lined with nest boxes. As is still the case, hen houses were usually relatively shortlived buildings and there are few survivals that can be described as historic. Where historic examples do

38 Buildings for birds in England

- A 'beehive' type dovecote with a roof constructed of corbelled stone. А This form of dovecote is only found in North East England and in the South West peninsula. (North Yorkshire Moors and Cleveland Hills)
- B Medieval circular dovecote. Note the low doorway. (Dorset Downs and Cranborne Chase) (continued over)


A © English Heritage; B © Bob Edwards











- $\frac{38}{C}$  Buildings for birds in England (continued) C  $\,$  A square stone-built dovecote with stepped gables probably dating from
- The 16th century. (Vale of Pickering)
  D Seventeenth-century timber-framed dovecote. Internally the nest boxes of this building are made from stone rubble, but wooden nest boxes and, in the East of England Region, clay bats forming the nest boxes are also found. (Herefordshire Lowlands)
- Е Octagonal brick dovecote dating from the 18th century. (Tees Lowlands)
- Nest boxes incorporated into the gable end of a bank barn in Cumbria. (South Cumbria Low Fells) F
- G Hen house built over a pigsty. Probably late 19th century. (Vale of York) H Goose pen built against a farmyard boundary wall. (Herefordshire

Plateau)  $C \odot$  English Heritage; E & H  $\odot$  Bob Edwards; F & G  $\odot$  Jen Deadman;  $D \odot$  149817 Mr Chris Tresise, taken as part of the Images of England project







survive they usually form part of another building, such as a pig house: it was thought the chickens would keep the pigs warm and the pigs would frighten foxes away. The combination of a hen house located above a pig house was described as a poultiggery in some areas (for example in North Shropshire and Northumberland). These could be associated with a boiler house with a chimney for feed preparation.

#### 7.6.2 DOVES AND POULTRY IN THE NORTH WEST

Dovecotes are not a particularly numerous or characteristic feature of the North West Region, being

almost totally absent from the upland areas and present in only low numbers in areas such as the Lancashire and Cheshire Plains. In Cumbria and northern Lancashire dovecotes are concentrated along the Eden and Lune valleys but even in these areas their numbers are low.

Except for a small number of tun-bellied dovecotes, in which the walls bulge slightly outwards before tapering to a corbelled stone cap (OAU 1995, p.25), the dovecotes of the Region do not display any particular Regional variation other than in the use of local materials.

# 8.0 Key Building Types: Other Farmstead Buildings

## **8.1 OUTFARMS AND FIELD BARNS**

#### 8.1.1 NATIONAL OVERVIEW

Field barns and outfarms, sometimes with a cottage beside them, can be prominent landscape features. Outfarms were usually created on larger farms or in areas where the farmsteads remained in the villages after enclosure, resulting in some fields being distant from the main farmstead. These complexes usually took the form of a yard that was often fully or partly enclosed by buildings. The outfarm saved on labour in that the harvested crop from the surrounding fields did not have to be carried back to the farmstead, and its straw turned into manure which, in turn, did not have to be carted back out to the distant fields.

39 Outfarms and field barns in the North West Region The field barns of the Lake District are a particularly characteristic feature of that part of the Region. Field barns provided accommodation for cattle (A) or sheep (B), usually with a hayloft over, although some hogg houses (field shelters for yearling sheep) have the animal housed





Field barns were built in areas where farmsteads and fields were sited at a long distance from each other or where fields were interspersed with the land of other farms. Isolated field barns, cow houses and sheep houses are documented from the medieval period in upland areas (Le Patourel in Miller 1991, p.865). In some cases, such as the Craven Dales of Yorkshire or in the South Hams of Devon, they could be multi-functional buildings for cattle, corn and hay. The small and numerous field barns of the North Yorkshire Dales were built for a specialist dairy industry. In arable areas they were often simply threshing barns, which after 1770 were a typical part of outfarm groups.

on the first floor with access from higher ground on one side of the building. Bank barns can also be found set away from the farmstead (C). Whilst most field barns are enclosed buildings, some are simple openfronted shelters (D). (A–D Cumbria High Fells) © Jen Deadman





40 Minor and Miscellaneous Buildings in the North West Region In and around farmsteads in the North West Region there can be a range of small structures and features of historic interest including peat houses, dog kennels, mounting blocks, and fences made of huge slabs of



Field barns and outfarms have always been vulnerable to dereliction once redundant. The widespread introduction of artificial fertilisers, bale silage production and the centralisation of farming activities are key factors in the abandonment and dereliction of field barns and outfarms.

# 8.1.2 OUTFARMS AND FIELD BARNS IN THE NORTH WEST (Figure 39)

The allocation of specified areas of upland grazing to individual farms or groups of farms was often the precondition to the building of outlying huts or permanent buildings – for bracken, peat, sheep (see 7.5.2) or cattle - on the open fells (Winchester 1987, p.90). Many were built as cattle numbers increased in the 17th and 18th centuries, and the upland parts of the Region - particularly in Cumbria - has some notable pre-19th-century examples of field barns. Many are variant bank barns (see 6.1.2.5). Sometimes, as at the one built at Crostenrigs, Troutbeck, in 1733, there were stables as well as cattle stalls under the loft. It is interesting, however, that the building is described in the documents as a 'hogg house', suggesting that at this date the term could be used to describe any outlying farm building for animals (Tyson 1982, pp.156–7). Crostenrigs is one of a cluster of barns along a former drove road providing a routeway for moving hay and cattle between fields.

As well as the main cow house and barn on the farmstead, larger farms in lowland areas also included isolated free-standing field barns so that hay could be stored in a loft, reducing the need to cart it back to the main farmstead, and the cattle or sheep could be housed below, allowing for manure to be moved easily onto the surrounding fields in the spring. Examples are generally early to mid-19th century in date. stone. Such features are often vulnerable through a lack of maintenance but can add to the character of the farmstead. © *len Deadman* 



# 8.2 MINOR AND MISCELLANEOUS BUILDINGS

#### 8.2.1 NATIONAL OVERVIEW

A range of other, smaller, buildings have also been found in a farmstead. Every farmyard would have had a water supply, either a pond, a nearby stream or a well, which could be enclosed in a well house. Fast-flowing water would also be used (see 6.0) to process grain into flour and wool into textiles, although evidence for mills or loom shops is very rare on surviving farms. Fuel for heating, in the form of timber or turf, would also be kept close to the house; specialist houses for peat, such as in Eskdale (Cumbria) are very rare. Some farmyards had recesses in the walls called bee boles to house a straw skep beehive. Occasionally a farm had its own slaughterhouse but many of these buildings do not have any characteristic external features, although internal features often included a higher ceiling and possibly a wheel to raise carcasses. Detached structures or rooms with chimneystacks served a diversity of functions: boil houses for animal (usually pig) feed; smithies (most frequently found on large farms, and located close to cart sheds); or washhouses. Farm dogs were often accommodated beneath the flights of steps that led up to lofts. Kennels for hunting dogs are found in hunting areas and are typically low, single-storey buildings similar to pigsties, with attached individual yards enclosed by metal railings.

#### 8.2.2 MINOR AND MISCELLANEOUS BUILDINGS IN THE NORTH WEST (Figure 40)

Between the 16th and 18th centuries, a lively trade in bark destined for the tanning industry developed in north Lancashire and south Cumbria, the bark being peeled in spring/early summer and stored in barns or purpose-built outhouses (Parsons 1997, p.89). None of these have survived as built structures. A very small number of peat houses, of 18th- and 19thcentury date, have survived in the Lake District in Cumbria; none are known to have survived in any other of the northern regions (Winchester 2003, pp.130–31).

More than 150 bee boles and related structures survive in Cumbria, which shares with the South West peninsula the principal concentration of these in England – on account of the high rainfall (Walker & Crane 1991).

Accommodation for seasonal workers, detached or as first-floor lofts, are common in Lancashire and termed 'paddy lofts or houses' (for example, Lewis & Warhurst 1987, p.4).

# 9.0 Glossary

- Aisled barn A barn in which increased width was obtained through the use of aisles – narrow extensions along one or more sides or ends of the barn. A series of posts stand in the place where the walls of an unaisled building would run. The roof is carried on beyond the line of the aisle posts so the height of the walls is reduced and the visual mass of the roof increased.
- Allotment An area of land allotted to a farmer, often at the time of enclosure. The word changes meaning in the later 19th century to mean 'land allotted to villagers for growing their own fruit and vegetables'.
- Arable Land cultivated for the growth of crops.
- **Bank barn** A combination barn of usually two storeys. Through constructing the barn against a bank, both floors can be entered from ground level. Typically bank barns have a threshing barn, sometimes with a granary and hayloft, and over housing for cattle. The ground floor may be open-fronted or enclosed. Bank barns are characteristic of the Lakeland area of the North West Region and parts of Devon, Somerset and Cornwall in the South West Region. They could be placed across the slope or along the slope, the latter having the lower floor often accessed from doors close to or in one gable end.
- **Barn** A building for the storage and processing of grain crops, and for housing straw. See also Combination barn.
- **Berceries (sheep houses)** Medieval name for sheep houses – shelters provided for sheep usually in areas of grazing away from the farmstead.
- **Byre** (see **shippon** and **hovel**) Dialect term for cow house, commonly used in Yorkshire and the North East.
- **Cart shed** A building for housing carts and farm implements. Cart sheds are usually open-fronted buildings sited close to a road or track into the farmstead. One bay of a cart shed may be portioned off and provided with doors to create a secure storage area for smaller implements. In many areas cart sheds are combined with first-floor granaries.
- **Catch meadow system** Similar to watermeadows. A system of drains cut along a hillside and made to overflow on to the pasture below in winter, encouraging the early growth of grass. Also known as field gutter systems.
- **Chaff box/chaff house** Storage for the chaff, or outer husks of crops, a typical by-product of threshing. Chaff was used as fodder for horses.
- **Cider house** A building for the milling and pressing of cider, found in the South West and the West Midlands. It usually forms part of a combination range, and is marked by a wide doorway.

- **Cob** A term used for earth-walled buildings in the south and west of England. Cob buildings are heavily concentrated in Devon and Dorset and are also found in Wiltshire.
- **Combed wheat reed** A method of thatching in which all the straw is laid in the same direction with butts down. The stems of the straw are not bruised or crushed as with longstraw. The finished roof resembles reed thatch rather than longstraw.
- **Combination barn** A barn that also housed cattle or horses, and sometimes other functions such as cart sheds and granaries. Combination barns can be twostorey or single-storey buildings. They include bank barns.
- **Convertible husbandry** A system whereby some fields were brought into arable cultivation for a short period – usually until the soil was exhausted – and then returned to pasture for a number of years. This system was commonly found in upland areas of the country.
- **Coping** Usually flat stones but sometimes bricks laid on the top of a wall to prevent water getting into the core of the wall: for example, on the top of a gable wall of a building where the roofing material abuts the gable wall rather than covers it.
- **Covered yard** A cattle yard that is fully covered by a roof the aims of which were to protect the nutrients in the manure collecting in the yard from being washed away by the rain and to provide an environment where cattle would fatten more quickly.
- **Cow house** An enclosed building for cattle in which the animals are normally tethered in stalls.
- **Cruck, Raised cruck, Jointed cruck** A pair of curved timbers, usually halved from the same tree trunk, that form an A-frame extending from the ground to the apex of the roof. A raised cruck has the feet of the crucks raised off the ground, usually embedded in a masonry wall. Jointed crucks are individual cruck blades formed by two timbers joined together.
- **Dairy** A building, or more often a room within the farmhouse, where milk was processed to make cheese and butter.
- **Daub** A mixture of clay and straw applied to wattle infill of timber-framing to make a wall.
- **Demesne farm** A manorial farm managed directly as opposed to land within the manor farmed by tenants.
- **Dipping** The washing of sheep by immersing them in water.
- Dispersed settlement Settlement consisting of scattered, isolated farmsteads and small hamlets. Dispersed settlement is the predominant settlement form over much of western parts of England, and an area extending from East Anglia to the South East.
- **Dovecote** A building, or part of a building, providing nest boxes for pigeons or doves.

- **Downland** The higher land of the chalk areas of the country. These areas typically had a poor, thin soil and were the preserve of sheep which grazed on the extensive, unenclosed areas. This form of management suppressed the growth of scrub and allowed a rich flora to establish.
- **Dutch barn** Now used to describe an iron-framed, open-fronted building for the shelter of hay or corn. They typically date from the late 19th to the mid-20th centuries.
- Enclosure Enclosed land. Enclosure of land may have occurred at an early date – possibly medieval and in a few rare cases in the prehistoric period. In other areas open fields or common land was enclosed either by agreement or, in the 18th and 19th centuries, by act of parliament.
- Fallow land Land left uncultivated, allowing it to rest. In a 3-field open field system one field was left fallow by rotation each year.
- **Farmstead** The homestead of a farm where the farmhouse and some or all of the farm buildings are located.

Fatstock Farm animals reared for meat.

- Field Barn A building set within the fields away from the main farmstead, typically in areas where farmsteads and fields were sited at a long distance from each other. Field barns are often combination buildings providing storage for hay or straw and shelter for animals.
- Flail An implement comprising two linked wooden sticks used to beat grain from the ear (see Thrashing).
- **Granary** A building for storing grain before it has been milled. Granaries are usually at first-floor level to prevent rodents and damp damaging the grain. They.could be free-standing structures or be an enclosed upper floor above a cart shed or stable.
- **Grange** A farmstead belonging to and run by a monastic house.
- **Grazier** A person who farms grazing animals, typically for meat or wool.
- Half-hipped roof A roof in which the gable wall rises above the height of the eaves but does not extend to the apex. The upper part of the gable has a short sloping roof with rafters lying axially (in the same line of the orientation of the building). In a fully hipped roof, axial rafters are of the same length as the rafters of the main roof slopes.
- Hay barn A structure to shelter but ensure the adequate ventilation of hay. They are typically open-sided structures with roofs supported on high brick, stone, timber or iron piers.

Hay loft Storage for hay above cart shed or stables.

- **Hayrack** A rack made of wood and from the later 19th century often made in iron, in which hay could be placed to be eaten by cattle, horses or sheep.
- Hemmels Small open-fronted cattle shelters with their own yards, mostly found in the North East.

- **Hipped roof** A roof with slopes at the gable ends of equal or similar length to the side slopes. The gable walls do not rise up to the apex but are of similar height to the side walls. The top ends of the rafters that do not extend to the ridge are carried on a hip rafter.
- Hit-and-miss timber boarding (also called Yorkshire boarding) Usually vertical boarding forming a wall to animal housing which has gaps between the boards to provide ventilation for the animals.

 ${\color{blue}\text{Holding}} \ {\color{blue}\text{A farm.}}$ 

- **Hovel** A dialect term for cow house, formerly common in parts of the Midlands and central southern England.
- Hurdle work Hurdles, usually made from hazel or another pliable wood woven to form fence panels, were arranged to form temporary enclosure for animals, especially sheep.
- Husbandry Farming, the management of the production of crops and animals.
- **Infield-outfield system** A type of agriculture practised in pastoral (usually upland) areas, where the fields closest to the farmstead or settlement were the most intensively cropped and animals were only permitted to graze after the hay or corn crop was cut. Beyond was rough grazing for sheep and cattle, which was occasionally ploughed for corn.
- Kneeler A stone, often shaped, which supports the stone coping to the gable end.
- Laithe house A linear range of one construction comprising a farmhouse with attached barn and usually a stable. There is no internal link between the house and the agricultural element of the range. Laithe houses are usually associated with small parttime farmers who were often involved in the textile industries of the Pennines.
- **Lean-to** A building, usually a later addition, which is constructed against the side of a larger building. Leantos typically have a mono-pitch roof.

Lias A form of limestone, typically split into thin pieces.

- Linear farmstead A farmstead where the farmhouse and agricultural buildings are ranged in a line, usually attached to each other.
- Linhay Two-storeyed building with open-fronted cattle shelter with an open-fronted hay loft or tallet above characteristic of Devon and south Somerset. The tallet may be constructed as a conventional floor or simply created from poles. Historically the term linhay was used to refer to a wider range of buildings including field barns.
- **Loosebox** An individual cubicle for housing fatstock, found in the form of lean-tos attached to barns or other buildings, or as continuous ranges with an optional central or rear feeding passage.
- **Longhouse** A building that housed humans and cattle under one roof and in which there was direct access from the accommodation into the byre. The byre was always built down-slope from the accommodation.

Originally animals and humans used the same entrance but as living standards changed the animals were often provided with separate access.

- Longstraw Term used to describe a thatching method where the ears and butts of the straw are mixed. The stems of the straw are bruised and crushed and the result is a generally looser coat than combed wheat reed or water reed. The appearance of the roof is quite different from combed wheat reed and water reed, with a much thicker covering of straw.
- Manger An open trough in a stable or cowshed from which horses or cattle could eat.
- **Mass-walled building** Buildings where the walls are constructed of solid materials such as stone, earth or brick as opposed to timber-framed walling.
- **Meadow** A field maintained for providing grass for grazing and for making hay.
- **Midstrey** Term used in southern England and East Anglia for the projecting porch to a threshing barn.
- **Nucleated settlement** Settlement pattern consisting mainly of villages with relatively few isolated farmsteads or hamlets.

Oast house A building in which hops are dried.

**Oolite** An easily worked form of limestone from the Jurassic period.

- **Open-field system** A system in which farmland was held in common with the strips of individual farmers intermixed across several fields. Open-field systems rarely had hedges between strips or fields. Over time the strips were usually consolidated and eventually enclosed. Enclosure of open fields results in characteristic field patterns where the boundaries form an elongated reversed 'S'.
- **Outfarm** A barn with animal accommodation either within the barn or separately, located away from the main farmstead, which avoided transporting straw and manure to and from distant fields.

Outshot See Lean-to.

- **Pantiles** Clay roofing tiles with a wavy profile. Originated in Holland and became popular along the north-east coast. Also made in Somerset.
- **Pastoral farming** Farming system based predominantly on the rearing or fattening of stock. Pastoral areas are usually predominantly grassland but in some areas arable cultivation was also important, providing fodder crops for the animals as well as corn crops for domestic use.

Pasture/pasturage Grazing land.

- **Piecemeal enclosure** The enclosure of areas of land field by field, possibly through assarting, as opposed to the wholesale enclosure of large tracts of land and the creation of large field systems.
- **Pigsty** A small building for housing pigs. Typically built as individual boxes, individually or in rows and with external feeding chutes. They were often built with their own individual yards.

- **Pilaster** An ornamental rectangular column projecting from a wall.
- **Portal-framed shed** Mass-produced iron-framed shed usually clad in metal sheeting.
- **Poultiggery** A building combining a pigsty at ground level with a poultry house in a loft above.
- **Processing room** A room in a farmstead where fodder for animals would be prepared, usually with the aid of machinery such as chaff cutters, cake breakers and root crushers.
- Quoin The stones or brickwork set at the corner of a building. Where poor-quality building stone was used it was difficult to form corners to a building so the quoins would be made out of bricks or a better quality stone that could be worked square.
- **Rickyard** A yard, usually sited close to the barn, in which the harvested corn crops could be stored in ricks to await threshing. The ricks would be built on raised platforms to protect the grain from rodents and thatched to protect from rain.
- **Ridge and furrow** Long, parallel ridges of soil separated by linear depressions, caused by repeated ploughing using a heavy plough.
- **Ring-fenced** A term to describe a farm in which all the fields are held in a compact block as opposed to being intermixed with the fields of other farmers.
- **Root and fodder stores** Room often located close to or incorporated within the cattle housing.
- **Salving** The rubbing of a tar-based mix into sheep, in order to guard against ticks, etc.
- Shelter sheds Open-fronted structures for cattle facing on to cattle yards.
- **Shippon** A dialect term for cow house, commonly used in the North West and the South West peninsula.
- Silage clamp An airtight container for the storage of freshly cut grass.
- Stable A building for housing horses or working oxen.
- **Staddle barn** Threshing barn, usually timber framed and raised on staddle stones. Staddle barns date from the later 18th and early 19th centuries and may be an attempt to counter the greater predation of the brown rat.
- **Staddle stone** Staddle stones usually comprise two stones: an upright column that is capped by a circular stone of larger diameter, typically with a rounded top, together forming a mushroom shape. Staddle stones prevented rodents climbing up into granaries, ricks and staddle barns.
- **Stall** A standing for a cow or horse within a byre or stable. Stalls are usually divided by wooden or stone partitions to prevent animals biting and kicking each other.
- **Thrashing** (or **Threshing**) The removal of grain from the ears of corn crops. Threshing by hand involved hitting the ears with a flail.

Threshing barn See barn.

**Tillage** The tending of land to prepare it for a crop.

- Tithe A payment of a tenth of crops and produce paid to the Rector of the church for his maintenance. Payment in kind was generally changed to a cash payment in the mid-19th century although this occurred earlier in some parishes.
- **Topography** The features of the landscape; its hills, rivers, roads, woods and settlement.
- **Vaccary** A stock farm for cattle. Most vaccaries are of 12th- or 13th-century origin, and were built for ecclesiastical or lay lords. They are concentrated in the Pennines.
- Watermeadow A valley-floor meadow that was subject to controlled flooding using a system of drains and sluices to encourage early grass growth, providing spring food for sheep. The flooding brought nutrients on to the land, improving hay crops. Watermeadows

were first developed in the West Midlands but became a characteristic feature of the chalk river valleys of Wessex.

- Wattle An interwoven panel usually made from hazel used to infill timber framing. Wattle could be covered in daub or left uncovered if more ventilation was required.
- Wheel house A structure which housed a horse-engine for powering threshing machinery, and typically found projecting from barns. Also known as a gin gang in northern England.
- Winnowing The separation of grain from the chaff, usually achieved by throwing the grain into the air and using the wind to blow the lighter chaff away from the grain.
- Yorkshire boarding See Hit-and-miss boarding.

# 10.0 Sources

# **10.1 GENERAL SOURCES**

The great barns of the medieval period were the first farm buildings to attract the attention of artists and antiguarians, from the 18th century. In the early 20th century this interest broadened out to studies of other iconic building types, such as Arthur Cooke's A Book of Dovecotes (1920), and their inclusion in the famous regional landscape studies published by Batsford (The Face of Britain). A milestone in the serious academic study of the subject was the publication of a regional study by J.E.C. Peters (1969), which was followed a year later by Nigel Harvey's inspirational general history of the subject (1970, 2nd edition 1984). Peters has usefully summarised his work in a booklet (1981, 2nd edition 2003) and studies examining farm buildings in their broader national and regional contexts have been taken forward by Brunskill (1982, revised 1987), Darley (1981), Lake (1989) and Wade Martins (1991). Individual studies

have been published in the journal of *The Historic Farm Buildings Group*, founded in 1985. A major project by the Royal Commission for Historical Monuments in England, which targeted sample areas for recording, was published in 1997 (Barnwell & Giles 1997). There are a small number of county-wide studies, for example in Kent (Wade in Giles & Wade Martins 1994, pp.26–27) and Surrey (Gray 1998).

Despite an increasing level of interest in historic farm buildings, some of the smaller, less impressive building types have not been subject to the level of study and research that buildings such as barns have received. Therefore there is a limited understanding of the regional variations that may be encountered. As a consequence, the National Overview texts provided in this document for farmstead and building types are sometimes longer than their regional summaries.

There are a number of sources that provide a good overview of agricultural history and the development of farm buildings including:

The Board of Agriculture *General View of the County of...*, published from 1795 to 1814 describe the state of agriculture in individual counties at the time. They often include a map of agricultural regions and a section of farm buildings. They are inevitably biased towards the large, publicity-conscious and 'improving' farmers and estates.

County Directories from the second half of the 19th century often include essays on different aspects of the county, such as agriculture.

The British Association for the Advancement of Science published regional studies to coincide with the venues of their annual meetings in the 1950s and '60s. Many contain useful chapters on geology and agriculture.

The various volumes of *The Agrarian History of England and Wales* (Collins, Hallam, Thirsk, Miller, Mingay, Whetham) include essays by leading scholars.

James Caird (1852) English Agriculture in 1851-2 is a collection of county essays written for The Times. Haggard R. (1902) Rural England describes English agriculture county by county.

Hall, A.D. (1913) A Pilgrimage of British Farming describes farming in various counties in 1913.

The *Journal of the Royal Agricultural Society* has prize and regional essays on farming and farm buildings, especially useful for the mid- and late 19th century.

The Victoria County Histories are of variable use. The more recent volumes contain chapters on agricultural history and buildings.

The Vernacular Architecture Group has produced, besides its journal, a comprehensive national and regional bibliography (see Hall, Michelmore and Pattison for reference).

Barnwell, P.S. & Giles, C. (1997) *English Farmsteads* 1750–1914 contains a short general introduction, a general concluding chapter and regional studies from west Berkshire, south Lincolnshire, north Northumberland, east Cornwall and central Cheshire.

Brunskill, R.W. (1982) Traditional Farm Buildings of Britain gives a very useful farming and building overview.

Darley, G. (1981) The National Trust Book of the Farm contains a general introduction followed by regional studies. The revised Pevsner's Buildings of England, published county by county, often have useful introductions on landscape regions and building types.

Many county archaeological and historical journals include relevant articles. National journals of particular interest include those of the following societies:

British Agricultural History Society Historic Farm Buildings Group Local Historian Society for Medieval Archaeology Society for Post-Medieval Archaeology Rural History Society of Architectural Historians Society for Landscape Studies Vernacular Architecture Group

#### **10.2 NATIONAL BIBLIOGRAPHY**

Airs, M. (1983) 'Hovels or Helms; some further evidence from the 17th century', Vernacular Architecture: **14**: pp.50–51 Aitkens, P. & Wade-Martins, S. (1999) 'The farmsteads of Suffolk', *Journal of the Historic Farm Buildings Group* **13**: pp.1–17

Alcock, N.W. (1981) Cruck Construction, CBA Research Report 42: Council for British Archaeology, York

Alcock, N.W. (2003) Documenting the History of Houses, British Records Association, London

Alcock, N.W., M.W. Barley, P.W. Dixon, & R.A. Meeson (1996) Recording Timber-framed Buildings: an illustrated Glossary, CBA, York

Allen, R.C. (1991) 'The two Agricultural Revolutions, 1459–1850', in Campbell, B. & M. Overton, *Land, Labour & Livestock*, Manchester University Press, Manchester

Andrews, G.H. (1852) Agricultural Engineering 1: Buildings, John Weale, London

Barley, M.W. (1961) The English Farmhouse and Cottage, Routledge, London

Barnwell, P.S. (1992) 'The National Farm Survey, 1941–1943', Journal of the Historic Farm Buildings Group 7: pp.12–19

Barnwell, P.S. & Giles, C. (1997) English Farmsteads 1750–1914, RCHME, Swindon

Bateman, J. (1883) The Great Landowners of Great Britain & Ireland, Harrison, London

Beacham, P. [Ed] (1990) Devon Building. An introduction to local traditions, Devon Books, Exeter

Beckett, J.V. (1990) The Agricultural Revolution, Basil Blackwell, Oxford

Belhaven, Lord (1699) The Country-men's Rudiment, or An Advice to the Farmers of East Lothian on how to Labour and Improve their Ground, Heirs of A. Anderson, Edinburgh

Benoy, W.G. (1956) Farm Buildings. Conversions and Improvements, Ministry of Agriculture, London

Bettey, J.H. (1993) Know the Landscape: Estates and the English Countryside, B.T. Batsford, London

Beresford, M. & J. Hurst (1971) Deserted Medieval Villages, Lutterworth, Cambridge

Brigden, R. (1986) Victorian Farms, Crowood, London

Brigden, R. (1992) 'Bucking the Trend: New Farms Between the Wars', *Journal of the Historic Farm Buildings Group* **6**: pp.35–48

Browick, T. (1862) 'On the management of a Home Farm', *Journal of the Royal Agricultural Society of England (JRASE)* 23: pp.247–269

Brown, J. (1987) Agriculture in England, A Survey of Farming 1870–1947, Manchester University Press, Manchester

Brunskill, R.W. (1982) Traditional Farm Buildings of Britain, Gollancz, London

Caffyn, L. (1983) 'A Study of Farm Buildings in Selected Parishes of East Sussex', Sussex Archaeological Collections 121: pp.149–71

Caird, J. (1852) English Agriculture in 1850–51, Longmans, London

Caird, J. (1878) The Landed Interest and the Supply of Food, Cassell & Co, London

Chambers, J.D. & G.E. Mingay (1966) The Agricultural Revolution, B.T.Batsford, London

Clark, J., J. Darlington & G. Fairclough (2004) Using Historic Landscape Characterisation, English Heritage and Lancashire County Council

Clarke, D. W. (1972) 'Pennine Aisled Barns', Vernacular Architecture 4: pp.25-7

Clarke, D.W. (1974) 'Aisled timber barns in the Pennines', Brigantian 3: pp.18-20

Clay, C. (1985) 'Landlords and Estate Management in England', in Thirsk, J. [Ed] Agrarian History of England and Wales 7, Cambridge University Press, Cambridge: pp.119–251

Cobbett, W. [Cole Ed.] (1930) Rural Rides, Peter Davies, London

Collins, E.J.T, A.K. Giles & J.G. Malleson (1989) *Ernest Edward Cook and his country estates*, University of Reading, Reading

Collins, E.J.T. (2000) The Agrarian History of England and Wales, Volume VII, 1850–1914, Cambridge University Press, Cambridge

Colvin, H. (1978, 1995, 3rd ed) Biographical Dictionary of British Architects, 1600–1840, Yale University Press, Newhaven and London

- Colvin, H. & J. Newman [Eds.] (1981) Of Buildings: Roger North's Writings on Architecture, Oxford University Press, Oxford
- Copland, S. (1866) Agriculture, Ancient and Modern, James Virtue, London
- Curwen, J.C. (1809) General Hints on Agricultural Subjects, J. Johnson, London

Darley, G. (1981) The National Trust Book of the Farm, Weidenfeld & Nicholson, London

- Dean, G.A. (1844) On the Construction of Farm Buildings, Charles Henry Knight, Worthing
- Dean, G.A. (1850) 'On the Cost of Farm Buildings', JRASE 11: pp.558–73
- Dean, G.A. (1851) The Land Steward, Atchley & Co., London
- Dean, G.A. (1867) Selected Designs for Country Residences, Entrance Lodges, Farm Offices, Cottages, etc, Charles Henry Knight, Worthing
- Dean, P. (1999) Sir John Soane and the Country Estate, Ashgate, Aldershot
- Denton, J.B. (1864) The Farm Homesteads of England. A collection of plans of English homesteads existing in different parts of the country, Chapman & Hall, London
- Denton, J.B. (1879) 'Report of the judges of the farm plans sent in for competition at the London International Exhibition, 1879', JRASE 2nd ser. 15: pp.774–81
- Dyer, C. (1984) 'Evidence for Helms in Gloucestershire', Vernacular Architecture 15: pp.42–5
- Dyer, C. (1986) 'English peasant building in the later Middle Ages', Medieval Archaeology 30: pp.19–43
- Dyer, C. (1995) 'Sheepcotes: Evidence for Medieval Sheepfarming', Medieval Archaeology 39: pp.136-64
- Dyer, C. (1997) 'History and Vernacular Architecture', Vernacular Architecture 28: pp. 1–8
- Edwards, B. (2005) Farmsteads and Landscape Character in Hampshire Pilot Project, unpublished report for English Heritage Forum Heritage Services
- English Heritage (1998) Conservation-led Regeneration: the Work of English Heritage, English Heritage, London English Heritage (2000) Thatch and Thatching, a Guidance Note, English Heritage, London

Fox, C. (1952) The Personality of Britain, National Museum of Wales, Cardiff

- Fletcher, T.W. (1960–61) 'The Great Depression of English Agriculture, 1873–1896', *Economic History Review* 2nd ser. **13**: pp.417–32
- Gardiner, M. (2000) 'Vernacular Buildings and the Development of the Later Medieval Domestic Plan in England', *Medieval Archaeology* **44**: pp.159–79
- Giles, C. & S. Wade Martins [Eds] (1994) Recording Farm Buildings, Historic Farm Buildings Group, Norwich
- Gray, P. (1998) Farmsteads and Farm Buildings in Surrey, Surrey County Council
- Grey, J. (1843) 'On Farm Buildings', Journal of the Royal Agricultural Society of England 4: pp.12–13
- Hallam, H.E. (1988) The Agrarian History of England and Wales, Volume II, 1042–1350, Cambridge University Press, Cambridge
- Hall, A.D. (1913) A Pilgrimage of British Farming, John Murray, London
- Hall, L. (1983) The Rural Houses of North Avon and South Gloucestershire, City of Bristol Museum and Art Gallery, Bristol
- Hall, R de Z. (1972) A Bibliography of Vernacular Architecture, David and Charles, Newton Abbot
- Hansell, P. & J. Hansell (2001) Dovecotes. Shire Publications, Princes Risborough
- Harris, R. (1978) Discovering Timber-Framed Buildings, Shire Publications, Aylesbury
- Harvey, N. (1984) A History of Farm Buildings in England and Wales, 2nd ed, David and Charles, Newton Abbot
- Harvey, N. (1985) Historic Farm Building Study, Sources of Information, ADAS, MAFF
- Hobbs, S. (ed) (2000) Wiltshire Glebe Terriers, 1588–1827, Wiltshire Record Society 56
- Hooke, D. [Ed] (1985) The Medieval Village, Oxford University Committee for Archaeology, Oxford
- Howkins, A. (1994) 'Peasants, servants and labourers: the marginal workforce in English agriculture', *Agricultural History Review* **42**: pp.49–62
- Hudson, J. (1850) 'On the construction of farm buildings', JRASE 11: pp.280–82
- Hunt, G. (1874) 'On concrete as a building material for Farm Buildings and Cottages', JRASE 2nd ser. 10: pp.211–32
- Hunt, R. (1797) 'Essay on the design of farms, farm buildings, etc', *Communications to the Board of Agriculture*, Board of Agriculture, London
- Hutton, K. (1976) 'The distribution of wheel houses in the British Isles', Agricultural History Review 24: pp.30–35

Jones, E.L. (1968) The Development of English Agriculture 1815–1873, Macmillan, London

Kennedy, A.T. (1988) 'The influence of wind on the orientation of threshing barns', Vernacular Architecture 19: pp.19–23

- Kent, N. (1775) Hints to Gentlemen of Landed Property, J. Dodsely, London
- Kerridge, E. (1967) The Agricultural Revolution, George Allen & Unwin, London
- Lake, J. (1989) Historic Farm Buildings, Blandford Press, London
- Lake, J. & P. Gaskell (2002) 'Historic Farm Buildings: Audit and Evaluation'. *Conservation Bulletin* **42** (March 2002): pp.28–9
- Lake, J. & B. Edwards (2006) 'Farmsteads and Landscapes: Towards an Integrated View', Landscapes, 7: pp. 1–36
- Laurence, E. (1727) The Duty of a Steward to his Lord, John Shuckburgh, London
- Lawrence, J. (1801) The Modern Land Steward, Symonds, London
- Lawson, W. (1874) Ten years of Gentleman Farming at Blennerhasset, Longmans, London
- Loch, J. An Account of the Improvements on the Estates of the Marquess of Stafford, Longmans, London
- Loudon, J.C. (1831) Encyclopedia of Agriculture, 2nd ed, Longman Press, London
- Lucas, R. (1997) 'When Did Norfolk Cross 'The Brick Threshold'?', Vernacular Architecture 28: pp.68–80
- McCann, J. (1991) 'Enquiry into the Design and Use of Dovecotes', *Transactions of the Ancient Monuments Society* **35**: pp.88–162
- McCann, J. (1996) 'The Influence of Rodents on the Design and Construction of Farm Buildings in Britain to the mid-19th Century', *Journal of the Historic Farm Buildings Group* **10**: pp.1–28
- McCann, J. (2004) Clay and Cob Buildings, Princes Risborough, Shire Publications
- MacDonald, S. (1975) 'The progress of the early threshing machine', Agricultural History Review 24: pp.63–77
- MacDonald, S. (1981) 'Model Farms' in Mingay, G.E. [Ed] *The Victorian Countryside* 1, Routledge & Kegan Paul, London: pp.214–26
- Mercer, E. 'The unfulfilled wider implications of vernacular architecture studies', Vernacular Architecture 28: pp.9–12
- Miller, E. (1991) The Agrarian History of England and Wales, Volume III 1350–1500, Cambridge University Press, Cambridge
- Mingay, G.E. (1989) The Agrarian History of England and Wales, Volume VI 1750–1850, Cambridge University Press, Cambridge
- Michelmore, D.J.H. (1979) A Current Bibliography of Vernacular Architecture, Vernacular Architecture Group
- Moir, J. (1997) 'Vernacular Architecture: Open Air Museums and the Ecological Framework', Vernacular Architecture **28**: pp.20–24
- Moir, J. & J. Letts (1999) *Thatch Thatching in England 1790–1940*, English Heritage Research Transactions **5**, James and James, London
- Morton, J.C. (1842) On the Nature and Property of Soils, 4th ed., J. Ridgeway, London
- Morton, J.C. (1855) Cyclopedia of Agriculture, Blackie & Sons, Glasgow
- Morton, J.C. (1863) The Prince Consort's Farms, Longmans, London
- Morton, J.C. (1868) 'Town Milk' in JRASE 2nd ser. 5: pp.69–98
- Moscrop, W.J. (1865) 'Covered cattle yards' in JRASE 2nd ser. I: pp.88–99
- Moscrop, W.J. (1872) 'On the housing of fattening cattle', *Transactions of the Highland and Agricultural Society of Scotland* 4th ser. **4**: pp.156–165
- Moscrop, W.J. (1890) 'Covered Cattle Yards' in JRASE 3rd ser. 1: pp.473–90
- Needham, S. (1984) 'Helms, hovels and belfreys: more evidence from probate inventories', Vernacular Architecture 15: pp.45–6
- Ojala, E.M. (1952) Agriculture and Economic Progress, Oxford University Press, Oxford
- Orwin, C.S. & E.H. Wretham (1971) History of British Agriculture, 1846–1914, David and Charles, Newton Abbot
- Overton, M. (1996) Agricultural Revolution in England 1500–1850, Cambridge University Press, Cambridge
- OAU (1995) *Dovecotes*, Monuments Protection Programme Step 1 Report, Oxford Archaeological Unit for English Heritage
- Pattison, I.R., D.S. Pattison & N.W. Alcock (1992) A Bibliography of Vernacular Architecture, Vol III, 1977–1989, Vernacular Architecture Group
- Pattison, I.R., D.S. Pattison & N.W. Alcock. (1999) A Bibliography of Vernacular Architecture, Vol III, 1990–1994, Vernacular Architecture Group
- Perren, R. (1970) 'Landlords and Agricultural Transformation, 1870–1900', Agricultural History Review 18: pp.36–51

- Perren, R. (1973) 'The Landlord and Agricultural Transformation 1870–1900' in Perry, P.J., [Ed.] British Agriculture 1875–1914, Methuen, London: pp.109–28
- Perry, P.J. (1974) British Farming in the Great Depression, 1870–1914: An historical geography, David and Charles, Newton Abbot

Perry, P.J. (1981) 'High Farming in Victorian Britain', Agricultural History 55: pp.156-65

Peters, J.E.C. (1969) The Development of Farm Buildings in West Lowland Staffordshire up to 1880, Manchester University Press, Manchester

Peters, J.E.C. (1981) Discovering Farm Buildings, Shire Publications, Aylesbury

Platt, C. (1969) The Monastic Grange in Medieval England: a reassessment, Macmillan, London

Rackham, O. (1972) 'Grundle House: on the quantities of timber in certain East Anglian buildings in relation to local supplies', *Vernacular Architecture* **3**: pp.3–8

Rigold, S. (1973) 'The distribution of aisled timber barns', Vernacular Architecture 2: pp.20–22

Rippon, S., with Clark, J. (2004) *Historic Landscape Analysis: Deciphering the Countryside*, Council for British Archaeology, York.

Roberts, B.K. (1977) Rural Settlement in Britain, Hutchinson University Press, London.

Roberts, B.K. The Making of the English Village, Batsford, London

Roberts, B.K. (1996) Landscapes of Settlement. Prehistory to the Present, Routledge, London.

Roberts, B.K. & S. Wrathmell (2000) An Atlas of Rural Settlement in England, English Heritage, London

Roberts, B.K. & S. Wrathmell (2002) Region and Place A study of English rural settlement, English Heritage, London

Robinson, J.M. (1983) Georgian Model Farms, Oxford University Press, Oxford

Robinson, J.M. (1988) The English Country Estate, National Trust/Century, London

Ryan, C. (1988) 'An Introduction to the Recording of Farm Buildings', *Journal of the Historic Farm Buildings Group* **2**: pp.56–9

Scott, J. (1885) Text Book of Farm Engineering: Part 4, Buildings, Crosby Lockwood & Co., London

Shaw, J. (1990) 'Pastures in the Sky: Scottish Tower Silos 1918–1939', Journal of the Historic Farm Buildings Group **4**: pp.73–91

Sheldon, J.P. (1879) Dairy Farming, Cassell, London

Sheldon, J.P. (1908) British Dairying, 3rd ed, Crosby Lockwood, London

Smith, J.T. (1965) 'Timber Framed Building in England – its development and regional differences', Archaeological Journal 122: pp.133–58

Smith, P. (1975) Houses of the Welsh Countryside. London, HMSO

Smith, P. (1980) 'The Architectural Personality of the British Isles' Archaeologia Cambrensis: pp. 1–36

Spooner, W.C & J. Elliott (1850) 'On the Construction of Farm Buildings', JRASE 9: pp.270-82

Stamp, L.D. [Ed.] (1937–44) The Land of Britain, Royal Geographical Society, London

Stephens, H. (1844) Book of the Farm, 4th ed, W. Blackwood, London

Sturgess, T. (1850) 'Farm Buildings', JRASE 11: pp.288–99

Taylor, C.C. (1983) Village and Farmstead: A History of Rural Settlement in England, George Philip, London

Tancred, T. (1850) 'On the Construction of Farm Buildings', JRASE 11: pp.192–214

Thirsk, J. [Ed.] (1967) The Agrarian History of England and Wales, Volume IV, 1500–1640, Cambridge University Press, Cambridge

Thirsk, J. [Ed.] (1984) The Agrarian History of England and Wales, Volume V.i, 1640–1750 (Regional Farming Systems), Cambridge University Press, Cambridge

- Thirsk, J. [Ed.] (1985) The Agrarian History of England and Wales, Volume V.ii, 1640–1750 (Agrarian Change), Cambridge University Press, Cambridge
- Thirsk, J. [Ed.] (2000) The English Rural Landscape, Oxford University Press, Oxford

Thirsk, J. (1987) England's Agricultural Regions and Agricultural History, 1500–1750, Macmillan, London

Thompson, F.M.L. (1959) 'Agriculture since 1870', Victoria History of the Counties of England: A History of Wiltshire **4**, University of London, London

Thompson, F.M.L. (1963) English Landed Society in the 19th Century, Routledge & Kegan Paul, London

Turner, M. (1980) English Parliamentary Enclosure, Dawson, Folkestone

Walton, J.R. (1973) A Study in the Diffusion of Agricultural Machinery in the 19th Century, Oxford School of Geography Research Paper No. 5

Wade Martins, S. (1980) A Great Estate at Work, Cambridge University Press, Cambridge

Wade Martins, S. (1991) Historic Farm Buildings, B.T.Batsford, London

Wade Martins, S. (1995) Farms and Fields, B.T.Batsford, London

Wade Martins, S. (2002) The English Model Farm, Windgather Press, Macclesfield

Wade Martins, S. & T. Williamson (1999) 'The Roots of Change', *Agricultural History Review Monograph*, British Agricultural History Society, Exeter

Waistell, C. (1827) Designs for Agricultural Buildings, Longmans, London

Warren, J.W. [Ed] (1990) Wealden Buildings, Wealden Buildings Study Group Coach Publications, Horsham

Whetham, E. (1978) The Agrarian History of England and Wales, Volume VIII, 1914–1939, Cambridge University Press, Cambridge

Wiliam, E. (1986) The Historical Farm Buildings of Wales, John Donald, Edinburgh

Wiliam, E. (1987) 'The use of barns', Journal of the Historic Farm Buildings Group 1: pp.16–24

Young, A. (1764) 'Common farmers vindicated from the charges of being universally ignorant', Museum Rusticanum 3

Young, A. (1770) A Farmer's Guide to the Hiring and Stocking of Farms, W. Strachan, London

Young, A. (1771) A Farmer's Tour through the North of England, 4 vols, W. Strachan, London

Young, A. (1784) 'A Minute of the Husbandry at Holkham by Thomas William Coke', Annals of Agriculture 11: p.382

Young, A. (1793) General View of the Agriculture of Yorkshire, Board of Agriculture, London

Young, A. (1804) General View of the Agriculture of Norfolk, Board of Agriculture, London

Young, A. (1808) General View of the Agriculture of Sussex, Board of Agriculture, London

Young, A. (1809) General View of the Agriculture of Oxfordshire, Board of Agriculture, London

Young, A. (1813) General View of the Agriculture of Suffolk, Board of Agriculture, London

### **10.3 REGIONAL BIBLIOGRAPHY**

Adams, M. & P. Carne (1995) 'Survey of a Farmstead at Low Cleughs Burn, Corsenside, Northumberland', *Durham Archaeological Journal* 11: pp.85–95

Bailey, J. & G. Culley (1794) General View of the Agriculture of Cumbria Board of Agriculture, London

Bainbridge, T.H. (1942) 'Eighteenth Century Agriculture in Cumbria', *Transactions of the Cumberland and Westmorland* Antiquarian and Archaeological Society, second series **42**: pp.56–66

Barnwell, P.S. (2000) 'Rural Industrial Revolutions: The Evidence of Agricultural Buildings in Northumberland and Cheshire', *Northern History* **37**: pp.157–78.

Beckett, J.V. (1982) 'The Decline of the Small Landowner in Eighteenth- and Nineteenth-Century England: Some Regional Considerations' **30.2**: pp. 97–111

Brunskill, R.W. (1962) 'The Clay Houses of Cumberland', *Transactions of the Ancient Monument Society* New Series 10: pp. 57–80

Brunskill, R.W. (1974) Vernacular Architecture of the Lake Counties, Faber & Faber, London

Brunskill, R. W. (1977) 'Traditional domestic architecture of S. W. Lancashire', Folk Life 15: pp.65-8

Brunskill, R. W. (1988) 'Vernacular Architecture of the Lake District' in Rollinson, W. [ed.] *The Lake District Landscape Heritage*, David & Charles, Newton Abbot

Brunskill, R. W. (2002) Traditional Buildings of Cumbria: The County of the Lakes, Cassell, London

Burke, T. (1992) 'Lower Lime Farm, Oldham: a survey of the timber farmed building', *Archaeology North West* **3**: pp.10–13

Clarke, D.W. (1973) 'Pennine Aisled Barns', Vernacular Architecture 4: pp.25-6

Coggins, D. (1992) 'Sheilings and Farmsteads: early rectangular buildings in Upper Teesdale', *Durham Archaeological Journal* **8**: pp.77–83

Cooper, A. (1987) ' Diglake Cottage: a south west Lancashire Farmhouse' from 'Vernacular Buildings on the Lancashire Plain', *North West Archaeological Trust* **2**: pp.29–30

Countryside Agency, The, Countryside Character Initiative North West www.countryside.gov.uk/cci/northwest 3.11.2002

Davies, C.J. (1960) The Agricultural History of Cheshire 1750–1850, Chetham Society, Manchester

Denyer, S. (1991) Traditional Buildings and Life in the Lake District, Victor Gollancz Ltd, London

Dickenson, W. (1852) 'Farming of Cumberland', JRASE 13: pp.202–300

Duxbury, A. (1994) 'The Decline of the Cumbrian Yeoman. Ravenstonedale: a case study', *Transactions of the Cumberland and Westmorland Antiquarian and Archaeological Society* **94**: pp.201–15

- Ede, J., J. Darlington et al (2002) Lancashire, Historic Landscape Characterisation Programme, Lancashire County Council with English Heritage
- Eden District Council (1999) Eden Design Summary
- England Rural Development Programme (2000) Appendix A2 North West Region
- Evans, E. J. &. J.V. Beckett (1984) 'Cumberland, Westmorland and Furness' in J.Thirsk [Ed] (1984) The Agrarian History of England and Wales, V.1, 1640–1750 – Regional Farming Systems, Cambridge University Press, Cambridge: pp.3–29
- Fletcher, T.W. (1961) 'Lancashire Livestock Farming during the Great Depression', Agricultural History Review **9.1**: pp.17–42

Foster, C. (1995) 'Cheshire cheese: farming in the North-West in the seventeenth and eighteenth centuries', *Transactions of the Historic Society of Lancashire and Cheshire* 144: pp.1–46

Fussell, G.E. (1954) 'Four centuries of Cheshire farming systems 1500–1900', *Transactions of the Historical Society of Lancashire and Cheshire* 106: pp.57–77

Garnet, J. (1849) 'Farming in Lancashire', JRASE 10: pp.1–50

- Garnett, E. (1994) The Dated Buildings of South Lonsdale, Lancaster University (Centre for North-West Regional Studies), Lancaster
- Green, E. (2000) 'Bee boles and related structures in Furness and Cartmel', *Transactions of the Cumberland and Westmorland Antiquarian and Archaeological Society*, third series **97**: pp.232–6

Grundy, J. (1970) 'Notes on the relationship between climate and cattle housing', Vernacular Architecture 1: pp.3–6

- Grundy, J. (1977) 'Outline development of stone barns in East Lancashire', North Yorkshire and Cleveland Vernacular Building Study Group Newsletter 5: pp.10–12
- Grundy, J. (1990) 'Purpose built premises for town cow keepers in Liverpool', *Journal of the Historic Farm Buildings* Group **4**: pp.94–9

Haig, S. (2002) Middle Red Lees, The Stubbins Estate, Rossendale, Lancashire County Council

- Haigh, S. (2003) Aisled barn and other Farm Buildings at Great Stone Edge, Blacko, Lancashire, Lancashire County Council
- Harrison, J.R. (1984) 'The mud wall in England at the close of the vernacular era', *Transactions of the Ancient Monument Society*, new series **28**: pp.154–74
- Harrison, J.R. (1989) 'Some clay dabbins in Cumberland; their construction and form. Part I', *Transactions of the Ancient Monuments Society* **33**: pp.97–151
- Harrison, J.R. (1991) 'Some clay dabbins in Cumberland; their construction and form. Part II' in *Transactions of the Ancient Monuments Society* 35: pp.29–88
- Hillelson, D. (1984) 'Barney Byre. A Farmstead in Upper Teesdale', Durham Archaeological Journal 1: pp.51–61

Hodgson, K.S., C.M.L. Bouch & C.J. Bulman (1953) 'Lamonby farm: a clay house at Burgh-by-Sands', *Transactions of the Cumberland and Westmorland Antiquarian and Archaeological Society*, second series **53**: pp.149–59

Holland, H. (1813) A General View of the Agriculture of Cheshire. Board of Agriculture, London

Holt, J. (1795) A General View of the Agriculture of Lancashire, Board of Agriculture, London

- Hughes, E. [Ed] (1971) 'Fleming's Description of Cumberland, Westmorland and Furness' from Fleming Stenhouse Papers (1671), *Carlisle Rec. Series* 11: p.3
- Jarrett, M.J. & S.J. Wrathmell (1977) 'Sixteenth and seventeenth century farmsteads: West Whelpington, Northumberland', *Agricultural History Review* **24**: pp.108–19
- Jennings, N. (1977) 'Two Remarkable Cumbrian Clay Dabbins', *Cumberland and Westmorland Antiquarian and Archaeological Society* Reprints **92**
- Jennings, N. (1993) 'The Buildings of Moorhouse', Transactions of the Cumberland and Westmorland Antiquarian and Archaeological Society **93**: pp.237–68

Jennings, N. (1998) 'Changing Farms on the Solway Plain', Journal of the Historic Farm Buildings Group 12: pp.26–32

Jennings, N. (2003) *Clay Dabbins: Vernacular Buildings of the Solway Plain*, Kendal, Cumberland and Westmorland Antiquarian and Archaeological Society

Lake, J. (1983) The Great Fire of Nantwich, Shiva Publishing, Nantwich

- Lancashire Council (2002) A Landscape Strategy for Lancashire Landscape Character Assessment www.lancsenvironment.com/strategies/landscapecharacass/chap2
- Lewis, J.M., & M. Warhurst (1989) 'Eltonhead Hall Farm, Sutton: an archaeological survey', Vernacular buildings on the Lancashire Plain, North West Archaeological Trust, Report **2**: pp.1–12

- Lund, J. (2002) 'A history of the Wray Castle Estate, Claife', *Transactions of the Cumberland and Westmorland* Antiquarian and Archaeological Society, third series **2**: pp.231–52
- Marshall, J.D. (1973) 'The Domestic Economy of the Lakeland Yeoman 1660–1749', *Transactions of the Cumberland and Westmorland Antiquarian and Archaeological Society*, second series **73**: pp.190–219
- Marshall, J.D. (1980) 'Agrarian Wealth and Social Structure in Pre-Industrial Cumbria', *Economic History Review*, new series **33**: pp.503–21
- Martin, J. (1986) 'An early seventeenth century cruck barn in Great Langdale', *Transactions of the Cumberland and Westmorland Antiquarian Archaeological Society*, new series **86**: pp.141–44
- Martin, J.D. (1993) 'A Lake District barn and its builders', Journal of the Historic Farm Buildings Group 7: pp.1–5
- Messenger, P. (1973) Farm Buildings of West Cumbria, unpublished MA Dissertation, School of Architecture, University of Manchester
- Messenger, P. (1975) 'Lowther Farmstead Plans: a Preliminary Survey', *Transactions of the Cumberland and Westmorland Antiquarian and Archaeological Society*, second series **75**: pp.327–51
- Mercer, W.B. (1963) 'A survey of the Agriculture of Cheshire' RASE, London
- Michelmore, D. (1974) 'A preliminary typology for Pennine aisled barns with king post roofs', *The Brigantian* **3**: pp.15–17
- Michelmore, D. (2000) The Aisled Barn, Wycoller, Lancashire, Preston Record Office
- Milln, J. & M. Hyde (1997) 'Clock House Farm, Alderley Edge, Cheshire', Survey for the Alderley Edge Landscape Survey, joint research project of the Manchester Museum and the National Trust
- Mutch, A. (1981) 'The Mechanisation of the Harvest in South-West Lancashire, 1850–1914', Agricultural History Review **29.2**: pp.125–32
- O'Flaherty, C.J. (2003) Clarkson Fold Farm, Cow Hill, Haighton, Preston, Lancashire County Council
- Palin, W. (1845) 'The Farming of Cheshire' in JRASE 5: pp.57–111
- Parsons, M.A. (1997) 'The Woodland of Troutbeck and its exploitation to 1800', *Transactions of the Cumberland and Westmorland Antiquarian and Archaeological Society*, third series **97**: pp.79–100
- Pearson, S. (1985) Rural Houses of the Lancashire Pennines 1560–1760, RCHME, London
- Pearson, G. (1992) Conservation of Clay and Chalk Buildings, Donhead, London
- Pevsner, N. (1969) The Buildings of England: Lancashire, Penguin, London
- Phillips, A D M. & C.B. Phillips (1996) A New Historical Atlas of Cheshire, Cheshire County Council, Chester
- Pringle, A. (1794) A General View of the Agriculture of Westmorland, Board of Agriculture, London
- Ramm, H.G., R.W. McDowall & E. Mercer (1970) Sheilings and Bastles, HMSO, London
- Roberts, B.K. (1993) 'Some Relict Landscapes in Westmorland: a Reconsideration', Archaeological Journal **50**: pp.433–55
- Roberts, B. K. (1996) 'A Field Survey of Maulds Meaburn, Westmorland', *Transactions of the Cumberland and Westmorland Antiquarian and Archaeological Society* **96**: pp.44–50
- Rollinson, W., (1981) Life and Tradition in the Lake District, Dalesman, Clapham
- Searle, C.E. (1993) 'Customary tenants and the enclosure of the Cumbrian commons', *Northern History* **29**: pp.126–53
- Tattersall, J. (1964) 'An Eighteenth Century Shippon at Accrington', *Transactions of the Historic Society of Lancashire and Cheshire* 115: pp.177–83
- Thirsk, J. (Ed) (1987) Agricultural Regions and Agricultural History 1600–1750, Macmillan, London
- Turner, D., & Stewart, J. (1993) 'Low Nest Cumbria', Northumbrian Building Studies I
- Tyson, B. (1979) 'Low Park Barn, Rydal: The Reconstruction of a Farm Building in Westmorland in the seventeenth century', *Transactions of the Cumberland and Westmorland Antiquarian and Archaeological Society*, second series **79**: pp.85–94
- Tyson, B. (1980) 'Rydal Hall Farmyard; the development of a Westmorland farmstead before 1700', *Transactions of the Cumberland and Westmorland Antiquarian and Archaeological Society*, second series **80**: pp.113–29; also Vol. **81**: pp.93–112
- Tyson, B. (1981) 'Construction schedules for some seventeenth century farm buildings in Cumbria', *Medieval* Archaeology **15**: pp.219–24

- Tyson, B. (1982) 'Some traditional buildings in the Troutbeck Valley: a Documentary Study', *Transactions of the Cumberland and Westmorland Antiquarian and Archaeological Society*, second series **82**: pp.151–76; Also **83**: pp.107–25; **90**: pp.235–52
- Tyson, B. (1983) 'Building work at Sockbridge Hall, its farmyard and neighbourhood', *Transactions of the Cumberland* and Westmorland Antiquarian and Archaeological Society, new series **83**: pp.107–24
- Tyson, B. (1987) 'Building Accounts for Enlarging a Farm Building at Maulds Meaburn, Cumbria', Vernacular Architecture **18**: pp.17–24
- Tyson, B. (1994) 'The Elizabethan Farmstead at St Lawrence's Vicarage, Appleby', Transactions of the Cumberland and Westmorland Antiquarian and Archaeological Society **94**: pp.121–34
- Tyson, B. (2000) 'Twenty cruck buildings at Skelmsmergh, Kendal, c.1600', *Transactions of the Cumberland and Westmorland Antiquarian and Archaeological Society* **100**: pp.183–205
- Wade Martins, S. (1999) The Farmsteads of Cumbria: a Thematic Survey, unpublished report, English Heritage
- Walker, P. & E. Crane (1991) 'Bee Shelters and Bee Boles in Cumbria', *Transactions of the Cumberland and Westmorland Antiquarian and Archaeological Society*, third series **91**: pp.237–62
- Watson, R.C. & M.E. McClintock (1979) *Traditional Houses of the Fylde*, University of Lancaster Occasional Paper No **6**, Leeds
- Webster, C. (1868) 'Farming of Westmorland', JRASE, second series 4: pp.1–37
- Winchester, A.J.L. (1987) Landscape and Society in Medieval Cumbria, John Donald, Edinburgh
- Winchester, A.J.L. (2002) The Harvest of the Hills: Rural Life in Northern England and the Scottish Borders, 1400–1700, Edinburgh University Press, Edinburgh
- Winchester, A.J.L. (2003) 'Demesne livestock farming in the Lake District: the vaccary at Gatesgarth, Buttermere, in the later thirteenth century', *Transactions of the Cumberland and Westmorland Antiquarian and Archaeological Society*, third series **3**: pp.109–18
- Winchester, A.J.L. (2005) 'Regional Identity in the Lake Counties: Land Tenure and the Cumbrian Landscape', *Northern History* **62**: pp.29–48
- Whittaker, T. (2001)'The Bank Barns of Cumbria an overview', *Journal of the Historic Farm Buildings Group* 15: pp.4–64
- Young, A. (1770) A six months tour through the north of England (three vols.), P. Wilson, Dublin
- Young, T.J. (1915) 'Dairy Husbandry in Lancashire and Cheshire', JRASE 76: pp.97–110
- Young, T.J. (1924) 'Agriculture in the County of Chester', JRASE 85: p.160

# II.0 Joint Character Area Descriptions: URLs for PDF Documents

- I North Northumberland Coastal Plain www.countryside.gov.uk/Images/JCA01\_tcm2-21114.pdf
- 2 Northumberland Sandstone Hills www.countryside.gov.uk/Images/JCA02\_tcm2-21115.pdf
- 3 Cheviot Fringe www.countryside.gov.uk/Images/JCA03\_tcm2-21116.pdf
- 4 Cheviots www.countryside.gov.uk/Images/JCA04\_tcm2-21117.pdf
- 5 Border Moors and Forests www.countryside.gov.uk/Images/JCA5\_tcm2-21066.pdf
- 6 Solway Basin www.countryside.gov.uk/Images/JCA6\_tcm2-21068.pdf
- 7 West Cumbria Costal Plain www.countryside.gov.uk/Images/JCA7\_tcm2-21069.pdf
- 8 Cumbria High Fells www.countryside.gov.uk/Images/JCA8\_tcm2-21070.pdf
- 9 Eden Valley www.countryside.gov.uk/Images/JCA9\_tcm2-21071.pdf
- 10 North Pennines www.countryside.gov.uk/Images/JCA10\_tcm2-21072.pdf
- 11 Tyne Gap and Hadrian's Wall www.countryside.gov.uk/Images/JCA11\_tcm2-21073.pdf
- 12 Mid Northumberland www.countryside.gov.uk/Images/JCA12\_tcm2-21120.pdf
- 13 South East Northumberland Coastal Plain www.countryside.gov.uk/Images/JCA13\_tcm2-21121.pdf
- 14 Tyne and Wear Lowlands www.countryside.gov.uk/Images/JCA14\_tcm2-21122.pdf
- 15 Durham Magnesian Limestone Plateau www.countryside.gov.uk/Images/JCA15\_tcm2-21123.pdf
- 16 Durham Coalfield www.countryside.gov.uk/Images/JCA16\_tcm2-21124.pdf
- 17 Orton Fells www.countryside.gov.uk/Images/JCA17\_tcm2-21074.pdf
- 18 Howgill Fells www.countryside.gov.uk/Images/JCA18\_tcm2-21075.pdf
- 19 South Cumbria Low Fells www.countryside.gov.uk/Images/JCA19\_tcm2-21077.pdf
- 20 Morecambe Bay Limestones www.countryside.gov.uk/Images/JCA20\_tcm2-21078.pdf
- 21 Yorkshire Dales www.countryside.gov.uk/Images/JCA21\_tcm2-21079.pdf
- 22 Pennine Dales Fringe www.countryside.gov.uk/Images/JCA22\_tcm2-21125.pdf
- 23 Tees Lowlands www.countryside.gov.uk/Images/JCA23\_tcm2-21126.pdf
- 24 Vale of Mowbray www.countryside.gov.uk/Images/JCA24\_tcm2-21128.pdf
- 25 North Yorkshire Moors and Cleveland Hills www.countryside.gov.uk/Images/JCA25\_tcm2-21129.pdf
- 26 Vale of Pickering www.countryside.gov.uk/Images/JCA26\_tcm2-21131.pdf
- 27 Yorkshire Wolds www.countryside.gov.uk/Images/JCA27\_tcm2-21132.pdf
- 28 Vale of York www.countryside.gov.uk/Images/JCA28\_tcm2-21133.pdf
- 29 Howardian Hills www.countryside.gov.uk/Images/JCA29\_tcm2-21134.pdf
- 30 Southern Magnesian Limestone www.countryside.gov.uk/Images/JCA30\_tcm2-21135.pdf
- 31 Morecambe Bay and Lune Estuary www.countryside.gov.uk/Images/JCA31\_tcm2-21080.pdf
- 32 Lancashire and Amounderness Plain www.countryside.gov.uk/Images/JCA32\_tcm2-21082.pdf
- 33 Bowland Fringe and Pendle Hill www.countryside.gov.uk/Images/JCA33\_tcm2-21083.pdf
- 34 Bowland Fells www.countryside.gov.uk/Images/JCA34\_tcm2-21084.pdf
- 35 Lancashire Valleys www.countryside.gov.uk/Images/JCA35\_tcm2-21085.pdf
- 36 Southern Pennines www.countryside.gov.uk/Images/JCA36\_tcm2-21086.pdf
- 37 Yorkshire Southern Pennine Fringe www.countryside.gov.uk/Images/JCA37\_tcm2-21136.pdf
- 38 Nottinghamshire Derbyshire and Yorkshire Coalfield www.countryside.gov.uk/Images/JCA38\_tcm2-21137.pdf
- 39 Humberhead Levels www.countryside.gov.uk/Images/JCA39\_tcm2-21138.pdf
- 40 Holdemess www.countryside.gov.uk/Images/JCA40\_tcm2-21139.pdf
- 41 Humber Estuary www.countryside.gov.uk/Images/JCA41\_tcm2-21140.pdf
- 42 Lincolnshire Coast and Marshes www.countryside.gov.uk/Images/JCA42\_tcm2-21141.pdf
- 43 Lincolnshire Wolds www.countryside.gov.uk/Images/JCA43\_tcm2-21142.pdf
- 44 Central Lincolnshire Vale www.countryside.gov.uk/Images/JCA44\_tcm2-21143.pdf
- 45 Northern Lincolnshire Edge With Coversands www.countryside.gov.uk/Images/JCA45+47\_tcm2-21144.pdf
- **46** The Fens www.countryside.gov.uk/Images/JCA46\_tcm2-21145.pdf
- 47 Southern Lincolnshire Edge www.countryside.gov.uk/Images/JCA45+47\_tcm2-21144.pdf
- 48 Trent and Belvoir Vales www.countryside.gov.uk/Images/JCA48\_tcm2-21146.pdf
- 49 Sherwood www.countryside.gov.uk/Images/JCA49\_tcm2-21147.pdf
- 50 Derby Peak Fringe www.countryside.gov.uk/Images/JCA50\_tcm2-21148.pdf
- 51 Dark Peak www.countryside.gov.uk/Images/JCA51\_tcm2-21087.pdf

- 52 White Peak www.countryside.gov.uk/Images/JCA52\_tcm2-21149.pdf
- 53 South West Peak www.countryside.gov.uk/Images/JCA53\_tcm2-21088.pdf
- 54 Manchester Pennine Fringe www.countryside.gov.uk/Images/JCA54\_tcm2-21089.pdf
- 55 Manchester Conurbation www.countryside.gov.uk/Images/JCA55\_tcm2-21090.pdf
- 56 Lancashire Coal Measures www.countryside.gov.uk/Images/JCA56\_tcm2-21091.pdf
- 57 Sefton Coast www.countryside.gov.uk/Images/JCA57\_tcm2-21095.pdf
- 58 Merseyside Conurbation www.countryside.gov.uk/Images/JCA58\_tcm2-21096.pdf
- 59 Wirral www.countryside.gov.uk/Images/JCA59\_tcm2-21097.pdf
- 60 Mersey Valley www.countryside.gov.uk/Images/JCA60\_tcm2-21098.pdf
- 61 Shropshire Cheshire and Staffordshire Plain www.countryside.gov.uk/Images/JCA61+62\_tcm2-21100.pdf
- 62 Cheshire Sandstone Ridge www.countryside.gov.uk/Images/JCA61+62\_tcm2-21100.pdf
- 63 Oswestry Uplands www.countryside.gov.uk/Images/JCA063%20-%20Oswestry%20Uplands\_tcm2-21174.pdf
- 64 Potteries and Churnet Valley www.countryside.gov.uk/Images/JCA064%20-%20Potteries%20and%20Churnet%20Valley\_tcm2-21175.pdf
- **65** Shropshire Hills www.countryside.gov.uk/Images/JCA064%20-%20Potteries%20and%20Churnet%20Valley\_tcm2-21175.pdf
- **66 Mid Severn Sandstone Plateau** www.countryside.gov.uk/Images/JCA066%20-%20Mid%20Severn%20Sandstone%20Plateau\_tcm2-21177.pdf
- 67 Cannock Chase and Cank Wood www.countryside.gov.uk/Images/JCA067%20-%20Cannock%20Chase%20and%20Cank%20Wood\_tcm2-21178.pdf
- 68 Needwood and South Derbyshire Claylands www.countryside.gov.uk/Images/JCA68\_tcm2-21150.pdf
- 69 Trent Valley Washlands www.countryside.gov.uk/Images/JCA69\_tcm2-21151.pdf
- 70 Melbourne Parklands www.countryside.gov.uk/Images/JCA70\_tcm2-21152.pdf
- 71 Leicestershire and South Derbyshire Coalfield www.countryside.gov.uk/Images/JCA71\_tcm2-21153.pdf
- 72 Mease/Sence Lowlands www.countryside.gov.uk/Images/JCA72\_tcm2-21154.pdf
- 73 Charnwood www.countryside.gov.uk/Images/JCA73\_tcm2-21155.pdf
- 74 Leicestershire and Nottinghamshire Wolds www.countryside.gov.uk/Images/JCA74\_tcm2-21156.pdf
- 75 Kesteven Uplands www.countryside.gov.uk/Images/JCA75\_tcm2-21157.pdf
- **76** North West Norfolk www.countryside.gov.uk/Images/JCA076%20-%20North%20West%20Norfolk\_tcm2-21179.pdf
- 77 North Norfolk Coast www.countryside.gov.uk/Images/JCA077%20-%20North%20Norfolk%20Coast\_tcm2-21180.pdf
- 78 Central North Norfolk www.countryside.gov.uk/Images/JCA078+084%20-%20Central%20North%20Norfolk%20+%20Mid%20Norfolk\_tcm2-21181.pdf
- 79 North East Norfolk and Flegg www.countryside.gov.uk/Images/JCA079%20-%20North%20East%20Norfolk%20and%20Flegg\_tcm2-21182.pdf
- 80 The Broads www.countryside.gov.uk/Images/JCA080%20-%20The%20Broads\_tcm2-21183.pdf
- 81 Greater Thames Estuary www.countryside.gov.uk/Images/JCA081%20-%20Greater%20Thames%20Estuary\_tcm2-21184.pdf
- 82 Suffolk Coast and Heaths www.countryside.gov.uk/Images/JCA082%20-%20Suffolk%20Coasts%20and%20Heaths\_tcm2-21185.pdf
- 83 South Norfolk and High Suffolk Claylands www.countryside.gov.uk/Images/JCA083%20-%20South%20Norfolk%20and%20High%20Suffolk%20Claylands\_tcm2-21186.pdf
- 84 Mid Norfolk www.countryside.gov.uk/Images/JCA078+084%20-%20Central%20North%20Norfolk%20+%20Mid%20Norfolk\_tcm2-21181.pdf
- 85 Breckland www.countryside.gov.uk/Images/JCA085\_tcm2-21187.pdf
- 86 South Suffolk and North Essex Clayland www.countryside.gov.uk/Images/JCA086%20-%20South%20Suffolk%20and%20North%20Essex%20Clayland tcm2-21188.pdf
- 87 East Anglia Chalk www.countryside.gov.uk/Images/JCA087%20-%20East%20Anglian%20Chalk\_tcm2-21189.pdf
- 88 Bedfordshire and Cambridgeshire Claylands www.countryside.gov.uk/Images/JCA88\_tcm2-21158.pdf
- 89 Northamptonshire Vales www.countryside.gov.uk/Images/JCA89+94\_tcm2-21159.pdf
- 90 Bedfordshire Greensand Ridge www.countryside.gov.uk/Images/JCA090\_tcm2-21190.pdf
- 91 Yardly-Whittlewood Ridge www.countryside.gov.uk/Images/JCA91\_tcm2-21160.pdf
- 92 Rockingham Forest www.countryside.gov.uk/Images/JCA92\_tcm2-21161.pdf
- 93 High Leicestershire www.countryside.gov.uk/Images/JCA93\_tcm2-21162.pdf
- 94 Leicestershire Vales www.countryside.gov.uk/Images/JCA89+94\_tcm2-21159.pdf
- 95 Northamptonshire Uplands www.countryside.gov.uk/Images/JCA95\_tcm2-21163.pdf

- 96 Dunsmore and Feldon www.countryside.gov.uk/Images/JCA96\_tcm2-21164.pdf
- 97 Arden www.countryside.gov.uk/Images/JCA097%20-%20%20Arden\_tcm2-21191.pdf
- **98** Clun and North West Herefordshire Hills www.countryside.gov.uk/Images/JCA098%20-%20Clun%20and%20North%20West%20Herefordshire%20Hills\_tcm2-21192.pdf
- **99** Black Mountains and Golden Valley www.countryside.gov.uk/Images/JCA099%20-%20Black%20Mountains%20and%20Golden%20Valley\_tcm2-21193.pdf
- 100 Herefordshire Lowlands www.countryside.gov.uk/Images/JCA100%20-%20Herefordshire%20Lowlands\_tcm2-21194.pdf
- 101 Herefordshire Plateau www.countryside.gov.uk/Images/JCA101+102%20-%20Herefordshire%20Plateau%20+%20Teme%20Valley\_tcm2-21195.pdf
- **102 Teme Valley** www.countryside.gov.uk/Images/JCA101+102%20-%20Herefordshire%20Plateau%20+%20Teme%20Valley\_tcm2-21195.pdf
- 103 Malvern Hills www.countryside.gov.uk/Images/JCA103%20-%20Malvern%20Hills\_tcm2-21196.pdf
- 104 South Herefordshire & Over Severn www.countryside.gov.uk/Images/JCA104%20-%20South%20Herefordshire%20and%20Over%20Severn\_tcm2-21197.pdf
- Forest of Dean and Lower Wye www.countryside.gov.uk/Images/JCA105%20-%20Forest%20of%20Dean%20and%20Lower%20Wye\_tcm2-21198.pdf
- **106** Severn and Avon Vales www.countryside.gov.uk/Images/JCA106%20-%20Severn%20and%20Avon%20Vales\_tcm2-21199.pdf
- 107 Cotswolds www.countryside.gov.uk/Images/JCA107%20-%20Cotswolds\_tcm2-21200.pdf
- **108 Upper Thames Clay Vales** www.countryside.gov.uk/Images/JCA108%20-%20Upper%20Thames%20Clay%20Vales\_tcm2-21201.pdf
- 109 Midvale Ridge www.countryside.gov.uk/Images/JCA109%20-%20Midvale%20Ridge\_tcm2-21202.pdf
- 110 The Chilterns www.countryside.gov.uk/Images/JCA110%20-%20Chilterns\_tcm2-21203.pdf
- III Northern Thames Basin www.countryside.gov.uk/Images/JCAIII\_tcm2-21204.pdf
- 112 Inner London www.countryside.gov.uk/Images/JCA112\_tcm2-21516.pdf
- 113 North Kent Plain www.countryside.gov.uk/Images/JCA113\_tcm2-21533.pdf
- 114 Thames Basin Lowlands www.countryside.gov.uk/Images/JCA114\_tcm2-21554.pdf
- 115 Thames Valley www.countryside.gov.uk/Images/JCA115\_tcm2-21205.pdf
- 116 Berkshire and Marlborough Downs www.countryside.gov.uk/Images/JCA116%20-%20Berkshire%20and%20Marlborough%20Downs\_tcm2-21206.pdf
- 117 Avon Vales www.countryside.gov.uk/Images/JCA117%20-%20Avon%20Vales\_tcm2-21207.pdf
- 118 Bristol, Avon Valleys and Ridges www.countryside.gov.uk/Images/JCA118%20-%20Bristol,%20Avon%20Valleys%20and%20Ridges\_tcm2-21208.pdf
- **119 North Downs** www.countryside.gov.uk/Images/JCA119\_tcm2-21553.pdf
- 120 Wealden Greensand www.countryside.gov.uk/Images/JCA120\_tcm2-21552.pdf
- 121 Low Weald www.countryside.gov.uk/Images/JCA121\_tcm2-21571.pdf
- 122 High Weald www.countryside.gov.uk/Images/JCA122\_tcm2-21572.pdf
- 123 Romney Marshes www.countryside.gov.uk/Images/JCA123\_tcm2-21573.pdf
- 124 Pevensey Levels www.countryside.gov.uk/Images/JCA124\_tcm2-21631.pdf
- 125 South Downs www.countryside.gov.uk/Images/JCA125\_tcm2-21629.pdf
- 126 South Coast Plain www.countryside.gov.uk/Images/ICA126\_tcm2-21630.pdf
- 127 Isle of Wight www.countryside.gov.uk/Images/JCA127\_tcm2-21660.pdf
- 128 South Hampshire Lowlands www.countryside.gov.uk/Images/JCA128\_tcm2-21661.pdf
- 129 Thames Basin Heaths www.countryside.gov.uk/Images/JCA129\_tcm2-21662.pdf
- 130 Hampshire Downs www.countryside.gov.uk/Images/JCA130%20-%20Hampshire%20Downs\_tcm2-21209.pdf
- 131 New Forest www.countryside.gov.uk/Images/JCA131%20-%20New%20Forest\_tcm2-21210.pdf
- **132** Salisbury Plain and West Wiltshire Downs www.countryside.gov.uk/Images/JCA132%20-%20Salisbury%20Plain%20and%20West%20Wiltshire%20Downs\_tcm2-21211.pdf
- 133 Blackmoor Vale and Vale of Wardour www.countryside.gov.uk/Images/JCA133%20-%20Blackmoor%20Vale%20and%20Vale%20of%20Wardour\_tcm2-21212.pdf
- 134 Dorset Downs and Cranborne Chase www.countryside.gov.uk/Images/JCA134%20-%20Dorset%20Downs%20and%20Cranborne%20Chase\_tcm2-21213.pdf
- 135 Dorset Heaths www.countryside.gov.uk/Images/JCA135%20-%20Dorset%20Heaths\_tcm2-21214.pdf
- 136 South Purbeck www.countryside.gov.uk/Images/JCA136%20-%20South%20Purbeck\_tcm2-21215.pdf
- 137 Isle of Portland www.countryside.gov.uk/Images/JCA137+138%20-%20Isle%20of%20Portland%20%20+%20Weymouth%20Lowlands\_tcm2-21216.pdf

- 138 Weymouth Lowlands www.countryside.gov.uk/Images/JCA137+138%20-%20Isle%20of%20Portland%20%20+%20Weymouth%20Lowlands\_tcm2-21216.pdf
- 139 Marshwood and Powerstock Vales www.countryside.gov.uk/Images/JCA139%20-%20Marshwood%20and%20Powerstock%20Vales\_tcm2-21217.pdf
- 140 Yeovil Scarplands www.countryside.gov.uk/Images/JCA140%20-%20Yeovil%20Scarplands\_tcm2-21218.pdf
- 141 Mendip Hills www.countryside.gov.uk/Images/JCA141%20-%20Mendip%20Hills\_tcm2-21219.pdf
- 142 Somerset Levels and Moors www.countryside.gov.uk/Images/JCA142+143%20-%20Somerset%20Levels%20and%20Moors%20+%20Mid%20Somerset%20Hills\_tcm2-21220.pdf
- 143 Mid Somerset Hills www.countryside.gov.uk/Images/JCA142+143%20-%20Somerset%20Levels%20and%20Moors%20+%20Mid%20Somerset%20Hills\_tcm2-21220.pdf
- 144 Quantock Hills www.countryside.gov.uk/Images/JCA144%20-%20Quantock%20Hills\_tcm2-21221.pdf
- 145 Exmoor www.countryside.gov.uk/Images/JCA145%20-%20Exmoor\_tcm2-21222.pdf
- **146 Vale of Taunton and Quantock Fringe** www.countryside.gov.uk/Images/JCA146%20-%20Vale%20of%20Taunton%20and%20Quantock%20Fringes\_tcm2-21223.pdf
- 147 Blackdowns www.countryside.gov.uk/Images/JCA147%20-%20Blackdowns\_tcm2-21224.pdf
- 148 Devon Redlands www.countryside.gov.uk/Images/JCA148%20-%20Devon%20Redlands\_tcm2-21225.pdf
- 149 The Culm www.countryside.gov.uk/Images/JCA149%20-%20The%20Culm\_tcm2-21226.pdf
- 150 Dartmoor www.countryside.gov.uk/Images/JCA150%20-%20Dartmoor\_tcm2-21227.pdf
- 151 South Devon www.countryside.gov.uk/Images/JCA151%20-%20South%20Devon\_tcm2-21228.pdf
- 152 Cornish Killas www.countryside.gov.uk/Images/JCA152%20-%20Cornish%20Killas\_tcm2-21229.pdf
- 153 Bodmin Moor www.countryside.gov.uk/Images/JCA153%20-%20Bodmin%20Moor\_tcm2-21230.pdf
- **154** Hensbarrow www.countryside.gov.uk/Images/JCA154%20-%20Hensbarrow\_tcm2-21231.pdf
- **155** Carnmenellis www.countryside.gov.uk/Images/JCA155%20-%20Carnmenellis\_tcm2-21232.pd
- 156 West Penwith www.countryside.gov.uk/Images/JCA156%20-%20West%20Penwith\_tcm2-21233.pdf
- **157** The Lizard www.countryside.gov.uk/Images/JCA157%20-%20The%20Lizard\_tcm2-21234.pdf
- 158 Scilly Isles www.countryside.gov.uk/Images/JCA158%20-%20Isles%20of%20Scilly\_tcm2-21235.pdf
- 159 Lundy www.countryside.gov.uk/Images/JCA159%20-%20Lundy\_tcm2-21236.pdf







