Heritage at Risk



Contents

The Register	II
Criteria	II
Key statistics	V
Key to the entries	VI
Entries on the Register by local planning authority	IX
Bath and North East Somerset (UA)	I
Bournemouth Christchurch and Poole (UA)	3
Bristol, City of (UA)	5
Cornwall (UA)	7
Devon	47
Dartmoor (NP) East Devon Exeter Exmoor (NP) Mid Devon North Devon South Hams Teignbridge Torridge West Devon	47 71 75 75 76 79 84 90 93
Dorset (UA)	105
Exmoor (NP)	135
Gloucestershire Cheltenham Cotswold Forest of Dean Gloucester Stroud Tewkesbury	137 138 142 145 147
Isles of Scilly (UA)	154
North Somerset (UA)	160
Plymouth, City of (UA)	161
Somerset Council (UA)	166
South Gloucestershire (UA)	184
Swindon (UA)	187
Torbay (UA)	189
Wiltshire (UA)	191

II

THE REGISTER

The Heritage at Risk Register includes historic buildings and sites that are at risk of loss through neglect, decay or development, or are vulnerable to becoming so. It includes all types of designated heritage assets, including Conservation Areas, which are designated and assessed by Local Planning Authorities.

The aim of the Register is to focus attention on those places in greatest need. Historic England, in partnership with others, is able to help tackle heritage at risk. We work with owners, friends groups, developers and other stakeholders to find imaginative solutions for historic places and sites at risk across England.

More information about our role, the advice and funding available, and useful publications and guidance is available on our website.

Criteria for inclusion on the Register

RISK ASSESSMENTS

Heritage assets included on the Register are assessed according to the nature of the site. This can be through on-site checks and/or desk-based assessments. The risk assessment methodologies outlined below are based on the different factors which can threaten the different types of heritage assets and lead to them becoming at risk.

BUILDINGS AND STRUCTURES

To be considered for inclusion on the Register, buildings or structures must be listed on the National Heritage List for England; and in secular (non-worship) use. And be either:

- a grade I or II* listed building, or
- a grade II listed building in London, or
- a structural scheduled monument with upstanding remains.

Buildings or structures are assessed on the basis of condition and, where applicable, occupancy (or use) reflecting the fact that a building which is occupied is generally less vulnerable than one that is not.

Occupancy (or use) is assessed as 'vacant', 'part-occupied', 'occupied', 'not applicable', or occasionally, 'unknown'.

Many structures fall into the 'not applicable' category, for example: ruins, walls, gates, headstones or boundary stones.

Condition is assessed as 'very bad', 'poor', 'fair' or 'good'. The condition of buildings or structures on the Register is typically very bad or poor, but can be fair or, very occasionally, good. This reflects the fact that some buildings or structures are vulnerable because they are empty, underused or face redundancy without a new use to secure their future.

A few buildings remain on the Register in good condition whilst solutions are being implemented as a reminder of the need for monitoring, and to ensure that repair and re-use are seen through to completion.

Buildings or structures are removed from the Register when they are fully repaired/consolidated, and their future secured either through occupation and use, or through the adoption of appropriate management.

PLACES OF WORSHIP

To be considered for inclusion on the Register, places of worship must be listed grade I, grade II* or grade II on the National Heritage List for England and be used as a public place of worship at least six times a year.

The method used to assess whether a place of worship is at risk is essentially the same as that used to assess other historic buildings or structures (as outlined above), with one important difference: the criterion as to whether a building is occupied is not used as by their nature, places of worship are in use. Places of worship will be assessed as at risk and added to the Register if their condition is assessed to be very bad or poor.

It is often the case that only part of a church building, e.g. the tower or one of the aisles, is in very bad or poor condition, and it then becomes a matter of professional judgement whether this puts the whole building at risk. Usually if a major or a very significant element of a church is considered to be at risk then the judgement is made that the whole building is at risk and it is included in the Register.

Once on the Register, places of worship can move through the condition categories (e.g. from very bad to poor, to fair, even to good) as repairs are implemented and the condition improves, until they are fully repaired and can be removed from the Register. This means that there are some places of worship in good condition on the Register but with outstanding issues still to be resolved at the time when they were assessed.

ARCHAEOLOGY

To be considered for inclusion on the Register, archaeological sites must be designated as scheduled monuments on the National Heritage List for England.

Archaeology assessments cover scheduled earthworks and buried archaeology.

The risk assessment is based on their condition and vulnerability, the trend in their condition, and their likely future vulnerability. A site's condition is expressed in terms of the scale and severity of adverse effects on it, ranging from 'extensive significant problems' to 'minor localised problems'. The trend will also be recorded as 'improving', 'stable', 'declining' or 'unknown'.

Archaeological entries are removed from the Register once sufficient progress has been made to address the identified issues, and a significant reduction in the level of risk has been demonstrated.

PARKS AND GARDENS

To be considered for inclusion on the Register, parks and gardens must be designated as grade I, grade II* or grade II on the National Heritage List for England. Parks and gardens are assessed in terms of their condition and vulnerability, the trend in their condition, and their likely future vulnerability. Steps being taken by owners to address problems are also taken into consideration.

Parks and gardens assessed as being at risk are typically affected by development and neglect. They have frequently been altered by development or are faced with major change. The original function of these landscapes has often changed and divided ownership leads to the loss of their cohesive historic design.

Park and garden entries are removed from the Register once steps have been taken to address issues and positive progress is being made.

BATTLEFIELDS

To be considered for inclusion on the Register, battlefields must be included on the National Heritage List for England. Battlefields deemed to be at risk of loss of cultural significance are included on the Register.

Each battlefield is assessed against four key criteria:

- Landscape readability is it possible to understand the context of the battle?
- Landscape features are hedgerows, walls and trees which had a significant impact on the battle still in place?
- Archaeological integrity is the archaeology of the battle being disturbed?
- Ambiance are activities such as development having a negative impact on the setting of the site?

Current condition, future vulnerability and trend are all taken into account.

Battlefields are removed from the Register either when damaging activities cease/are managed, or when threats recede due to effective planning.

WRECK SITES

To be considered for inclusion on the Register, wrecks must be designated as protected wreck sites on the National Heritage List for England.

Wreck sites are assessed based on their condition and vulnerability, the trend in their condition, and their likely future vulnerability.

Wrecks are considered to be at risk if there is a significant likelihood of loss or further loss of historical, archaeological or artistic significance from it within the foreseeable future.

Wrecks are vulnerable to both environmental and human impacts. Risks that contribute to inclusion on the Register range from unauthorised access to erosion and fishing damage. The monitoring process ensures that the significance of the site is identified and maintained.

Wrecks are removed from the Register once an appropriate management and monitoring regime is operational.

CONSERVATION AREAS

Once a year Historic England asks every local authority in England to consider the state of its conservation areas and fill in (and update as appropriate) risk assessment questionnaires for those that cause concern or are believed to no longer be at risk.

Conservation areas that are deteriorating or are in very bad or poor condition and not expected to

change significantly in the next three years are defined as being at risk.

Categories for condition, vulnerability and trend are included for each conservation area on the Heritage at Risk Register.

The approach taken to assess conservation areas at risk has been refined since the first survey in 2008/2009. Conservation areas identified as at risk in 2009 but not reassessed since using the revised methodology are included on the Register but with limited information.

Conservation area entries are removed from the Register once issues have been identified, plans put in place to address them, and positive progress is being made.

Key Heritage at Risk Statistics for South West 2023

There are 1,348 entries on the HAR Register for 2023 in the South West, 31 fewer than on the previous Register for 2022.

BUILDINGS AND STRUCTURES

- Of the 22,519 grade I and II* listed buildings and structures (excluding places of worship) in England, 765 (3.4%) are on the Register. Of the 5,323 grade I and II* listed secular buildings and structures in the South West 159 (3.0%) are on the Register.
- In addition to this, of the 6,995 scheduled monuments in the South West, 48 (0.7%) are on the Register assessed as structural scheduled monuments (i.e. using the buildings or structures methodology).
- 9 building or structure entries (including structural scheduled monuments) have been removed from the previous South West Register (2022) for positive reasons and 6 have been added.

PLACES OF WORSHIP

- Of the 14,797 listed places of worship (of all grades) in England, 943 (6.4%) are on the Register. Of the 2,923 listed places of worship in the South West 153 (5.2%) are on the Register.
- No places of worship entries have been removed from the previous South West Register (2022) for positive reasons and 9 have been added.

ARCHAEOLOGY

- Of the 19,954 scheduled monuments in England, 1,916 (9.6%) are on the Register assessed as archaeology. Of the 6,995 scheduled monuments in the South West, 953 (13.6%) are on the Register assessed as archaeology.
- 63 archaeology entries have been removed from the previous South West Register (2022) for positive reasons, and 28 have been added.

PARKS AND GARDENS

• Of the 1,701 registered parks and gardens in England 104 (6.1%) are on the Register. Of the 305 registered parks and gardens in the South West, 17 (5.6%) are on the Register.

 No parks and gardens entries have been removed for positive reasons or added to the previous South West Register (2022).

BATTLEFIELDS

Of the 47 registered battlefields in England, 3
 (6.4%) are on the Register. None of the 10
 registered battlefields in the South West are on
 the Register.

WRECK SITES

• Of the 57 protected wreck sites around England's coast, 4 (7.0%) are on the Register. None of the 28 protected wreck sites in the South West are on the Register.

CONSERVATION AREAS

- Of the 9,907 conservation areas in England, 483 (4.9%) are on the Register. Of the 1,552 conservation areas in the South West 18 (1.2%) are on the Register.
- 2 conservation areas have been removed for positive reasons and none have been added to the previous South West Register (2022).

HISTORIC ENGLAND FUNDING

• £1.79 million in grant was spent on 56 entries (including conservation areas) on the South West Register during 2022/23. (This figure includes funding for Heritage Action Zones and for Partnership Schemes in Conservation Areas. It does not include regional capacity building grants or funding for High Street Heritage Action Zones.)

Risk assessments of heritage assets are based on the nature of the site. Buildings and structures include structural scheduled monuments and listed buildings (excluding listed places of worship); archaeology assessments include earthworks and buried archaeology. Please note that some sites may have more than one entry under different risk assessment methodologies, for example if a site has more than one listing for its different elements or if it consists of both buried and structural remains.

Key to the entries

The Register includes the following risk assessment types:

- Building or structure (for grade I and II* listed Buildings, grade II listed buildings in London and structural scheduled monuments)
- Place of worship (for grade I, II* and II listed buildings)
- Archaeology (for scheduled monuments earthworks and buried archaeology)
- Park and garden (for Registered parks and gardens)
- Battlefield (for Registered battlefields)
- Wreck site (for Protected wreck sites)
- Conservation area (for conservation areas)

(Please note not all assessment types appear in each of the regional registers.)

ORDER OF ENTRIES

Please refer to the 'Contents' page to see the order that the Planning Authorities are presented in.

Please note that Unitary Authorities are ordered under their own names and may not appear in the same section as the other planning authorities in their ceremonial (or former) county.

Sites that straddle more than one local planning authority are included under the lead authority.

Within each planning authority, entries are grouped by risk assessment type in the following order:

- Buildings or structures
- Places of worship
- Archaeology
- Parks and gardens
- Battlefields
- Wreck sites
- Conservation areas

Within each risk assessment type, entries are ordered alphabetically by parish, locality and street/site name (except for conservation areas and protected wreck sites which are ordered by site name only).

DESIGNATION/LISTING

The principal designation/listing type is noted for each entry:

- Listed Building (LB) grade I, II* or II
- Scheduled Monument (SM)
- Registered Park and Garden (RPG) grade I, II* or II
- Registered Battlefield (RB)
- Protected Wreck Site (PWS)
- Conservation Area (CA)

Any other listing types that also apply to the site are also noted (e.g. location within a World Heritage Site (WHS); where a LB or SM is sited within a CA or RPG; or where a CA contains many LBs or SMs).

If an entry is dual designated on the National Heritage List for England (i.e. it is both a listed building and a scheduled monument) the two designations will be joined with an 'and' (e.g. 'Scheduled Monument and Listed Building grade I').

The National Heritage List Entry Number is included for all entries (except conservation areas). If a site has dual list entries, all relevant List Entry Numbers are noted.

CONDITION

For buildings (including places of worship), condition is graded as: 'very bad', 'poor', 'fair' and 'good'.

For sites that cover areas (scheduled monuments – archaeology assessments, parks and gardens, battlefields and wreck sites) one overall condition category is recorded. The category may relate only to the part of the site or monument that is at risk and not the whole site:

- extensive significant problems
- generally unsatisfactory with major localised problems
- generally satisfactory but with significant localised problems
- generally satisfactory but with minor localised problems
- optimal
- unknown (noted for a number of scheduled monuments that are below-ground and where their condition cannot be established)

For conservation areas, condition is categorised as: 'very bad', 'poor', 'fair' and 'optimal'.

If a site has suffered from heritage crime it is noted in the summary. Heritage crime is defined as any offence which harms the heritage asset or its setting and includes arson, graffiti, lead theft and vandalism.

OCCUPANCY/USE

For buildings (excluding places of worship) that can be occupied or have a use, the main vulnerability is vacancy or under-use.

Occupancy (or use) is noted as follows:

- vacant (or not in use)
- part occupied (part in use)
- occupied (in use)
- unknown
- not applicable (for structural scheduled monuments)

VULNERABILITY

Principal vulnerability is noted for archaeology assessments and may relate only to the part of the site that is at risk:

- animal burrowing
- arable ploughing
- coastal erosion
- collapse
- deterioration in need of management
- scrub/tree growth
- visitor erosion

For parks and gardens, battlefields, wreck sites and conservation areas, vulnerability is noted as 'high', 'medium' or 'low'.

PRIORITY CATEGORY

Priority for action is assessed on a scale of A to F, where 'A' is the highest priority for a site which is deteriorating rapidly with no solution to secure its future, and 'F' is the lowest priority.

For buildings and structures and places of worship the following priority categories are used as an indication of trend and as a means of prioritising action:

- A Immediate risk of further rapid deterioration or loss of fabric; no solution agreed
- B Immediate risk of further rapid deterioration or loss of fabric; solution agreed but not yet implemented
- C Slow decay; no solution agreed
- D Slow decay; solution agreed but not yet implemented
- E Under repair or in fair to good repair, but no user identified; or under threat of vacancy with no obvious new user (applicable only to buildings capable of beneficial use)
- F Repair scheme in progress and (where applicable) end use or user identified; or functionally redundant buildings with new use agreed but not yet implemented

For battlefields and wreck sites the following priority categories are used as a means of prioritising action:

- A No action/strategy identified or agreed (where trend is declining or unknown)
- B Action/strategy agreed but not yet implemented (where trend is declining or unknown)
- C No action/strategy identified or agreed (where trend is stable or improving)
- D Action/strategy agreed but not yet implemented (where trend is stable or improving)
- E Monitoring as appropriate (any trend)
- F Action implemented/strategy underway/scheme in progress (any trend)

The priority category for the previous year for the entry is given in brackets, otherwise 'New entry' is noted.

'New entry – re-assessed' indicates an existing site on the Register that has been re-assessed using a different risk assessment methodology and is included on this year's Register under the new assessment type.

TREND

Trend for archaeology entries, parks and gardens, battlefields and wreck sites may relate only to the part of the site that is at risk and is categorised as:

- declining
- stable
- improving
- unknown

For conservation areas trend is categorised as:

- deteriorating
- deteriorating significantly
- no significant change
- improving
- improving significantly
- unknown

OWNERSHIP

A principal ownership category is given for each entry, and if sites are in divided ownership, a 'multiple' ownership category is noted.

CONTACT

This is the member of the Historic England local team who acts as a first point of contact for the case, and to whom enquiries should be addressed.

For conservation areas, the contact is the conservation/planning officer at the relevant local planning authority (indicated by 'LPA').

ABBREVIATIONS

CA Conservation Area HE Historic England

NLHF National Lottery Heritage Fund

LB Listed Building

LPA Local Planning Authority

NP National Park

PWS Protected Wreck Site RB Registered Battlefield

RPG Registered Park and Garden SM Scheduled Monument

UA Unitary Authority

WHS World Heritage Site

Entries on the Register by local planning authority

Somerary (UA) Somerary (UA	Local planning authority	Building and structure entries	Place of worship entries	Archaeology entries	Park and garden entries	Battlefield entries	Wreck site entries	Conservation area entries
Somerace (LA)	BATH AND NORTH EAST S	OMERSET (UA)						
Bournearouth Christchurch		4	0	8	ı	0	0	3
Manage M	BOURNEMOUTH CHRISTCI	HURCH AND PO	OLE (UA)					
Bristol City of (UA) 5 3 3 0 0 0 1 0 0 0 0 0 0		0	4	5	0	0	0	2
Bastol (City of (UA) / Path and North East Sommerst (UA)	BRISTOL, CITY OF (UA)							
and North East Somerset (UA) CORNYALL (UA) CORNYALL (UA) BEVON Dartmoor (NP)	Bristol, City of (UA)	5	3	3	0	0	0	1
Comwall (UA)	and North East Somerset	0	0	0	I	0	0	0
DEVON Dartmoor (NP)	CORNWALL (UA)							
Dartmoor (NP)	Cornwall (UA)	45	21	176	I	0	0	1
East Devon	DEVON							
Exerer (NP) 0 2 1 0 0 0 0 0 0 0 0 0 0 0 0 0 0 0 0 0	Dartmoor (NP)	1	3	159	0	0	0	0
Exmoor (NP)	East Devon	4	3	18	I	0	0	0
Mid Devon 3 0 14 0 0 0 0 0 3 North Devon 5 9 11 0 0 0 0 0 1 Torridge 2 0 0 0 0 0 0 0 Teignbridge 2 2 3 6 2 0 0 0 0 0 Torridge 3 11 33 0 0 0 0 0 0 0 DORSET (UA) DORSET (UA) DORSET (UA) DORSET (UB) DO	Exeter	0	2	I	0	0	0	0
North Devon 5 9 11 0 0 0 0 0 1 South Harns 8 10 22 0 0 0 0 0 0 0 0 0 0 0 0 0 0 0 0 0	Exmoor (NP)	0	2	6	0	0	0	0
South Hams	Mid Devon	3	0	14	0	0	0	3
Teignbridge 2 3 6 2 0 0 0 1 Torridge 3 11 33 0 0 0 0 0 0 DORSET (UA) DORSET (UA) DORSET (UA) DORSET (UB)	North Devon	5	9		0	0	0	1
Torridge	South Hams	8	10	22	0	0	0	0
West Devon 7	Teignbridge	2	3	6	2	0	0	I
DORSET (UA) 2	Torridge	3	11	33	0	0	0	0
Dorset (UA)	West Devon	7	6	10	0	0	0	0
Dorset (off)	DORSET (UA)							
Dorset (off)	Dorset (UA)	21	3	183	I	0	0	0
EMMOOR (NP) Exmoor (NP) 2	DORSET (OFF)							
Exmoor (NP)	Dorset (off)	0	0	I	0	0	0	0
Cheltenham	EXMOOR (NP)							
Cheltenham	Exmoor (NP)	2	0	11	0	0	0	0
Cotswold	GLOUCESTERSHIRE	1	1		1	ı		
Forest of Dean	Cheltenham	0	3	0	0	0	0	0
Gloucester 10	Cotswold	4	4	19	0	0	0	0
Stroud			4	7		0	0	0
Tewkesbury 6 2 7 0 0 0 0 0 0 0 0 0 0 0 0 0 0 0 0 0 0	Gloucester	10			0	0	0	I
SLES OF SCILLY (UA) Sles of Scilly (UA) 2		4						
Isles of Scilly (UA) 2 0 39 0 0 0 0 0 0 NORTH SOMERSET (UA) North Somerset (UA) 3 2 3 0 0 0 0 0 0 0 PLYMOUTH, CITY OF (UA) Plymouth, City of (UA) 14 1 11 0 0 0 0 0 0 SOMERSET COUNCIL (UA) Somerset Council (UA) 21 33 48 4 0 0 0 1 SOUTH GLOUCESTERSHIRE (UA) South Gloucestershire (UA) 7 2 3 2 0 0 0 2 SWINDON (UA) Swindon (UA) 1 0 9 0 0 0 0 0 TORBAY (UA) Torbay (UA) 5 2 2 2 2 0 0 0 0 DEVON Torbay (UA) / South 0 0 0 0 1 0 0 0 0 0 0 0 0 0 0 0 0 0 0	·	6	2	7	0	0	0	0
NORTH SOMERSET (UA) North Somerset (UA) Reference (UA) North Somerset (UA) North Sourth (UA) North Somerset (UA) North Somerset (UA) North Sourth (UA) North Somerset (UA		I	l		I			
North Somerset (UA) 3 2 3 0 0 0 0 0 0 PLYMOUTH, CITY OF (UA) Plymouth, City of (UA) 14 1 11 0 0 0 0 0 0 0 0 0 0 0 0 0 0 0 0	- ' ` '	2	0	39	0	0	0	0
PLYMOUTH, CITY OF (UA) Plymouth, City of (UA) SOMERSET COUNCIL (UA) Somerset Council (UA) SOUTH GLOUCESTERSHIRE (UA) South Gloucestershire (UA) 7 2 3 2 0 0 0 2 SWINDON (UA) Swindon (UA) 1 0 9 0 0 0 0 TORBAY (UA) Torbay (UA) 5 2 2 2 2 0 0 0 0 DEVON Torbay (UA) / South 0 0 0 0 0 0 WILTSHIRE (UA)								
Plymouth, City of (UA)	. ,	3	2	3	0	0	0	0
SOMERSET COUNCIL (UA)								
Somerset Council (UA)		14	<u> </u>	- 11	0	0	0	0
SOUTH GLOUCESTERSHIRE (UA) South Gloucestershire (UA) 7 2 3 2 0 0 2 SWINDON (UA) SWINDON (UA) Swindon (UA) 1 0 9 0 0 0 0 TORBAY (UA) DEVON Torbay (UA) / South Hams¹ 0 0 0 1 0 0 0 WILTSHIRE (UA)								
South Gloucestershire (UA) 7 2 3 2 0 0 2 SWINDON (UA) Swindon (UA) I 0 9 0 0 0 0 TORBAY (UA) 5 2 2 2 0 0 0 0 DEVON Torbay (UA) / South Hams¹ 0 0 0 I 0 0 0 0 WILTSHIRE (UA) 0 0 0 0 0 0 0 0 0 0 0 0 0 0 0 0 0 0 0 0 0 0 0 0 0 0 0 0 0 0 0 0 0 0 0 0 0 0 0 0 0 0 0 0 0 0 0 0 0 0 0 0 0 0 0 0 0 0 0			33	48	4	0	0	I
SWINDON (UA) Swindon (UA) I 0 9 0 0 0 0 TORBAY (UA) Torbay (UA) 5 2 2 2 2 0 0 0 DEVON Torbay (UA) / South Hams¹ 0 0 0 I 0 0 0 WILTSHIRE (UA)								
Swindon (UA) I 0 9 0 0 0 0 TORBAY (UA) Torbay (UA) 5 2 2 2 0 0 0 DEVON Torbay (UA) / South Hams¹ 0 0 0 I 0 0 0 WILTSHIRE (UA)		7	2	3	2	0	0	2
TORBAY (UA) Torbay (UA) 5 2 2 2 0 0 0 0 DEVON Torbay (UA) / South								
Torbay (UA) 5 2 2 2 0 0 0 0 0 0 0 0 0 0 0 0 0 0 0 0		I	0	9	0	0	0	0
DEVON Torbay (UA) / South Hams ¹ 0 0 0 0 0 0 0 0 0 0 0 0 0 0 0 0 0 0 0 0 0 0 0 0 0 0 0 0 0 0 0 0 0 0 0 0 0 0 0 0 0 0 0 0 0 0 0 0 0 0 0 0 0 0 0 0 0 0 0 0 0 0 0 0 0 0 0 0 0 0 0 0 0 0 0 0 0 0 0 0 0 0 0 0 0 0 0 0 0 0 0 0 0 0 0 0 0 0 0 0 0 0 <td></td> <td></td> <td></td> <td></td> <td></td> <td></td> <td></td> <td></td>								
Torbay (UA) / South		5	2	2	2	0	0	0
Hams ^T 0 0 0 1 0 0 0 0 0 0 0 0 0 0 0 0 0 0 0								
	Hams ^T	0	0	0	I	0	0	0
Wiltshire (UA) 16 9 133 1 0 0 0								
	Wiltshire (UA)	16	9	133	<u> </u>	0	0	0

Local planning authority	Building and structure entries	Place of worship entries	Archaeology entries	Park and garden entries	Battlefield entries	Wreck site entries	Conservation area entries
TOTAL	207	153	953	17	0	0	18

 $^{^\}dagger$ Sites that cross local planning authority boundaries

OCCUPANCY:

BATH AND NORTH EAST SOMERSET (UA)



© Historic England

SITE NAME: Footbridge, north of Sydney Gardens Road, Bath Listed Building grade II*, RPG DESIGNATION:

grade II, CA, WHS CONDITION: Poor

N/A PRIORITY CATEGORY: C (C)

OWNER TYPE: Government or agency

LIST ENTRY NUMBER: 1395282

This footbridge designed 1840-41 by Isambard Kingdom Brunel forms part of works to the London to Bristol train line built 1836-41 which passed through Sydney Gardens, a 'subscription garden', established in 1795. Little altered and the last survivor of about 22 cast-iron bridges designed by Brunel for the original Great Western Railway. The paint finish is no longer providing protection to the ironwork beneath with many areas of rust apparent.

Contact: Sarah Ball 0117 975 0666

and matter	Jan	

© Historic England

SITE NAME:	Beckford's Tower, Bath
DESIGNATION:	Listed Building grade I, RPG grade II, CA, WHS
CONDITION:	Poor
OCCUPANCY:	Vacant/not in use
PRIORITY CATEGORY:	F (B)
OWNER TYPE:	Charity (heritage)

LIST ENTRY NUMBER: 1394133

Beckford's Tower was built by William Beckford in 1826-7 as a personal retreat which functioned both as an observatory and home for his art, furniture and book collections. Between 1997-2000, the tower and lantern structure underwent a programme of significant structural repairs. There is currently water ingress within the lantern. The Repair Phase funding has been secured with funders including National Lottery Heritage Fund and Historic England. which commenced in May 2023.

Contact: Sarah Ball 0117 975 0666



© Historic England Archive

SITE NAME:	King Edward's School, Broad Street, Bath
DESIGNATION:	Listed Building grade II*, CA, WHS
CONDITION:	Fair
OCCUPANCY:	Vacant/not in use
PRIORITY CATEGORY:	E (E)
OWNER TYPE:	Commercial company

1395027

School dating from 1752. A scheme for hotel use was submitted but withdrawn in 2006. Works to repair the roof have been successfully completed. The threat of decay has diminished but the building remains vacant. Permission for hotel use (granted in 2010 and renewed in 2013) has been implemented and Historic England engaged in further pre-app discussion to explore amendments to consent before comprehensive works begin.

Contact: Jacqueline Smith 0117 975 0667

Early C13 Carthusian monastery, chapter house and refectory still standing. Later stables, coach house and garden buildings incorporate earlier material and follow original complex layout of cloister and cells. All structures in use except chapter house, which is the area at risk. Some parts are in need of a condition assessment.



SITE NAME:	Hinton Priory, Hinton Charterhouse
DESIGNATION:	Scheduled Monument and Listed Buildings - 3 grade I, LB grade II
CONDITION:	Poor
OCCUPANCY:	N/A
PRIORITY CATEGORY:	C (C)
	<u>-</u> .

Contact: Sarah Ball 0117 975 0666

	OWNER TYPE:	Private
© Historic England	LIST ENTRY NUMBER:	1007014 and 1136191; 1320809; 1129461

LIST ENTRY NUMBER:

SITE NAME:	Roman road 720 yards (660 metres) long, north of Abbey Farm, Hinton Charterhouse		
DESIGNATION:	Scheduled Monument	LIST ENTRY NUMBER:	1005421
CONDITION:	Extensive significant problems	TREND:	Declining
PRINCIPAL VULNERABILITY:	Arable ploughing	NEW ENTRY?:	No
OWNER TYPE:	Commercial company	CONTACT:	Matthew Knight 01179 750675

PRIORITY CATEGORIES

- Immediate risk of further rapid deterioration or loss of fabric; no
- solution agreed. Immediate risk of further rapid deterioration or loss of fabric; solution agreed but not yet implemented.
- Slow decay; no solution agreed.
- Slow decay; solution agreed but F not yet implemented.
- Under repair or in fair to good repair, but no user identified; or under threat of vacancy with no obvious new user (applicable only to buildings capable of beneficial
- Repair scheme in progress and (where applicable) end use or user identified; or functionally redundant buildings with new use agreed but not yet implemented.

Last year's priority category is shown in brackets (otherwise. New Entry is noted).

ABBREVIATIONS

Conservation Area Listed Building Local Planning Authority National Park I PA ΝP Registered Park and Garden Scheduled Monument RPG Unitary Authority World Heritage Site

SITE NAME:	Stantonbury camp and adjacent sections of Wansdy	yke, Marksbury	
DESIGNATION:	Scheduled Monument	LIST ENTRY NUMBER:	1002487
CONDITION:	Generally unsatisfactory with major localised problems	TREND:	Declining
PRINCIPAL VULNERABILITY:	Animal burrowing - extensive	NEW ENTRY?:	No
OWNER TYPE:	Crown	CONTACT:	Matthew Knight 01179 750675
SITE NAME:	Lansdown Roman camp, North Stoke		
DESIGNATION:	Scheduled Monument	LIST ENTRY NUMBER:	1005422
CONDITION:	Generally satisfactory but with significant localised problems	TREND:	Declining
PRINCIPAL VULNERABILITY:	Arable ploughing	NEW ENTRY?:	No
OWNER TYPE:	Private	CONTACT:	Matthew Knight 01179 750675
SITE NAME:	Little Down camp, North Stoke		
DESIGNATION:	Scheduled Monument	LIST ENTRY NUMBER:	1004677
CONDITION:	Extensive significant problems	TREND:	Declining
PRINCIPAL VULNERABILITY:	Arable ploughing	NEW ENTRY?:	No
OWNER TYPE:	Private	CONTACT:	Matthew Knight 01179 750675
SITE NAME:	Wansdyke: south east of Newbarn Farm, Norton N	Malreward	
DESIGNATION:	Scheduled Monument	LIST ENTRY NUMBER:	1003066
CONDITION:	Generally satisfactory but with significant localised problems	TREND:	Declining
PRINCIPAL VULNERABILITY:	Arable clipping	NEW ENTRY?:	No
OWNER TYPE:	Private	CONTACT:	Matthew Knight 01179 750675
SITE NAME:	Camerton Romano-British town and associated pro	ehistoric and early	medieval monuments, Radstock /
designation:	Scheduled Monument	LIST ENTRY NUMBER:	1013881
CONDITION:	Extensive significant problems	TREND:	Stable
PRINCIPAL VULNERABILITY:	Arable ploughing	NEW ENTRY?:	No
OWNER TYPE:	Private, multiple owners	CONTACT:	Matthew Knight 01179 750675
SITE NAME:	Wansdyke: section 1230 yards (1120 metres) eastw	wards from Burnt H	House Inn, Southstoke, Southstoke
designation:	Scheduled Monument, WHS	LIST ENTRY NUMBER:	1007003
CONDITION:	Generally unsatisfactory with major localised problems	TREND:	Declining
PRINCIPAL VULNERABILITY:	Gardening	NEW ENTRY?:	No
OWNER TYPE:	Mixed, multiple owners	CONTACT:	Matthew Knight 01179 750675
SITE NAME:	Roman villa at Upper Hayes, Wellow		
DESIGNATION:	Scheduled Monument	LIST ENTRY NUMBER:	1007002
	Generally satisfactory but with minor localised	TREND:	Declining
CONDITION:	problems		
CONDITION: PRINCIPAL VULNERABILITY:	Arable clipping	NEW ENTRY?:	No
	•	NEW ENTRY?: CONTACT:	No Matthew Knight 01179 750675

- Immediate risk of further rapid deterioration or loss of fabric; no
- solution agreed. Immediate risk of further rapid deterioration or loss of fabric; solution agreed but not yet
- implemented.

 C Slow decay; no solution agreed.
- D Slow decay; solution agreed but not yet implemented.

 E Under repair or in fair to good repair, but no user identified; or under threat of vacancy with no obvious new user (applicable only to buildings capable of beneficial use) use).

Repair scheme in progress and (where applicable) end use or user identified; or functionally redundant buildings with new use agreed but not yet implemented.

NOTE Last year's priority category is shown in brackets (otherwise, New Entry is noted).



© Historic England

SITE NAME:	Lansdown Cemetery and Beckford's Tower
DESIGNATION:	Registered Park and Garden grade II, 4 LBs, CA, WHS
CONDITION:	Generally unsatisfactory with major localised problems
VULNERABILITY:	Medium
TREND:	Stable
NEW ENTRY?:	No
OWNER TYPE:	Charity (heritage)
LIST ENTRY NUMBER:	1000563

A cemetery consecrated in 1848, incorporating features of a former pleasure ground and ride created by William Beckford and the architect Henry Edmund Goodridge in c 1825-7. Key design features have been neglected and are in declining condition including the Grotto Tunnel. The landscape has become fragmented as a result of different ownership. Beckford's Tower (II*) has also been placed at risk. The Beckford Tower Trust have secured funding via the Natoinal Lottery Heritage Fund (2019) and private donation (2021) for restoration works and acquisition of the paddocks and grotto.

Contact: Jo McAllister 0117 975 0696

SITE NAME:	Keynsham		
DESIGNATION:	Conservation Area, 53 LBs, SM	NEW ENTRY?:	No
CONDITION:	Very bad	TREND:	Deteriorating
VULNERABILITY:	Medium	CONTACT:	Adrian Neilson (LPA) 01225 477020
SITE NAME:	Midsomer Norton and Welton, Midsomer Norton	/ Westfield	
DESIGNATION:	Conservation Area, 37 LBs	NEW ENTRY?:	No
CONDITION:	Very bad	TREND:	Improving
VULNERABILITY:	Medium	CONTACT:	Adrian Neilson (LPA) 01225 477020
SITE NAME:	Paulton (including Paulton Basin), Paulton / Timsbur	у	
DESIGNATION:	Conservation Area, 17 LBs	NEW ENTRY?:	No
CONDITION:	Very bad	TREND:	Deteriorating
VULNERABILITY:	High	CONTACT:	Adrian Neilson (LPA) 01225 477020
	-		

BOURNEMOUTH CHRISTCHURCH AND POOLE (UA)



Al		4	港灣
Historic Englan	Ь		

SITE NAME:	Church of St John the Evangelist, Christchurch Road, Bournemouth
DESIGNATION:	Listed Place of Worship grade II*, CA
CONDITION:	Poor
PRIORITY CATEGORY:	C (C)
OWNER TYPE:	Religious organisation
LIST ENTRY NUMBER:	1152799

Flint-clad Victorian church. A Listed Places of Worship Roof Repairs Grant was awarded and stage I repairs to the roof and cast-iron rainwater goods completed in 2017. The west end and tower are also in a poor state, with crumbling stone and falling masonry, and funding is currently sought for this second phase.

Contact: Daniel Bashford 07824 103102



© Historic England

SITE NAME:	Church of St Michael, Poole Road, Bournemouth
DESIGNATION:	Listed Place of Worship grade II*, CA
CONDITION:	Poor
PRIORITY CATEGORY:	C (C)
OWNER TYPE:	Religious organisation
LIST ENTRY NUMBER:	1324732

Substantial Victorian church with very large tower. This tower has significant problems and is difficult to access for maintenance. The rainwater goods are not taking water away and interior wall paintings are vulnerable to water ingress.

Contact: Daniel Bashford 07824 103102

PRIORITY CATEGORIES

- Immediate risk of further rapid deterioration or loss of fabric; no
- solution agreed. Immediate risk of further rapid deterioration or loss of fabric; solution agreed but not yet implemented.
- C Slow decay; no solution agreed.
- Slow decay; solution agreed but F not yet implemented.
- Under repair or in fair to good repair, but no user identified; or under threat of vacancy with no obvious new user (applicable only to buildings capable of beneficial
- Repair scheme in progress and (where applicable) end use or user identified; or functionally redundant buildings with new use agreed but not yet implemented.

Last year's priority category is shown in brackets (otherwise, New Entry is noted).

ABBREVIATIONS

Conservation Area Listed Building Local Planning Authority National Park I PA ΝP RPG Registered Park and Garden Scheduled Monument Unitary Authority World Heritage Site



SITE NAME:	Church of St Clement, St Clement's Road, Bournemouth
DESIGNATION:	Listed Place of Worship grade I
CONDITION:	Poor
PRIORITY CATEGORY:	C (C)
OWNER TYPE:	Religious organisation
LIST ENTRY NUMBER:	1324751

A large Victorian church set in a public park. The tower roof is leaking badly and needs to be replaced. The rainwater goods are inadequate to carry water away from the building and the masonry is showing signs of damp.

Contact: Daniel Bashford 07824 103102

© Historic England

© Historic England



SITE NAME:	Church of St Stephen, St Stephen's Road, Bournemouth
DESIGNATION:	Listed Place of Worship grade I, CA
CONDITION:	Poor
PRIORITY CATEGORY:	C (C)
OWNER TYPE:	Religious organisation
	100.475.4

Monumental Victorian church with a faceted east end, set within a small, restricted site. There is some water penetration, and there have been falls of interior masonry due to rusting ferramenta (iron fittings). The church has been subject to heritage crime in recent years.

LIST ENTRY NUMBER: Contact: Daniel Bashford 07824 103102 1324756

SITE NAME:	Fern Barrow: a bowl barrow on Talbot Heath		
DESIGNATION:	Scheduled Monument	LIST ENTRY NUMBER:	1018033
CONDITION:	Generally satisfactory but with minor localised problems	TREND:	Improving
PRINCIPAL VULNERABILITY:	Bracken	NEW ENTRY?:	Yes
OWNER TYPE:	Local authority	CONTACT:	Daniel Bashford 07824 103102
SITE NAME:	Two round barrows 300 yards (270 metres) nort	th west of Double Dy	kes, Hengistbury Head
DESIGNATION:	Scheduled Monument	LIST ENTRY NUMBER:	1002397
CONDITION:	Generally unsatisfactory with major localised problems	TREND:	Declining
PRINCIPAL VULNERABILITY:	Scrub/tree growth	NEW ENTRY?:	No
OWNER TYPE:	Local authority	CONTACT:	Daniel Bashford 07824 103102
SITE NAME:	Round barrow cemetery on Barrow Hill 150 met	res south west of Br	ookvale Farm, Poole
SITE NAME: DESIGNATION:	Round barrow cemetery on Barrow Hill 150 met Scheduled Monument	res south west of Br	ookvale Farm, Poole 1018029
	,		
DESIGNATION:	Scheduled Monument Generally unsatisfactory with major localised	LIST ENTRY NUMBER:	1018029
DESIGNATION: CONDITION:	Scheduled Monument Generally unsatisfactory with major localised problems	LIST ENTRY NUMBER:	1018029 Declining
DESIGNATION: CONDITION: PRINCIPAL VULNERABILITY:	Scheduled Monument Generally unsatisfactory with major localised problems Deterioration - in need of management	LIST ENTRY NUMBER: TREND: NEW ENTRY?: CONTACT:	Declining No Daniel Bashford 07824 103102
DESIGNATION: CONDITION: PRINCIPAL VULNERABILITY: OWNER TYPE:	Scheduled Monument Generally unsatisfactory with major localised problems Deterioration - in need of management Mixed, multiple owners	LIST ENTRY NUMBER: TREND: NEW ENTRY?: CONTACT:	Declining No Daniel Bashford 07824 103102
DESIGNATION: CONDITION: PRINCIPAL VULNERABILITY: OWNER TYPE: SITE NAME:	Scheduled Monument Generally unsatisfactory with major localised problems Deterioration - in need of management Mixed, multiple owners Bowl barrow on East Parley Common 610 metre	LIST ENTRY NUMBER: TREND: NEW ENTRY?: CONTACT: s south west of Fir G	1018029 Declining No Daniel Bashford 07824 103102 Grove Farm, Hurn
DESIGNATION: CONDITION: PRINCIPAL VULNERABILITY: OWNER TYPE: SITE NAME: DESIGNATION:	Scheduled Monument Generally unsatisfactory with major localised problems Deterioration - in need of management Mixed, multiple owners Bowl barrow on East Parley Common 610 metre Scheduled Monument	LIST ENTRY NUMBER: TREND: NEW ENTRY?: CONTACT: S SOUTH WEST OF FIR COLUMN CONTACT:	Declining No Daniel Bashford 07824 103102 Grove Farm, Hurn 1016092

PRIORITY CATEGORIES

- Immediate risk of further rapid deterioration or loss of fabric; no
- solution agreed. Immediate risk of further rapid deterioration or loss of fabric; solution agreed but not yet implemented.
- C Slow decay; no solution agreed.
- Slow decay; solution agreed but F not yet implemented. D
- Under repair or in fair to good repair, but no user identified; or under threat of vacancy with no obvious new user (applicable only to buildings capable of beneficial
- Repair scheme in progress and (where applicable) end use or user identified; or functionally redundant buildings with new use agreed but not yet implemented.

Last year's priority category is shown in brackets (otherwise, New Entry is noted).

ABBREVIATIONS

Conservation Area Listed Building Local Planning Authority National Park LPA ΝP RPG Registered Park and Garden Scheduled Monument UA Unitary Authority
WHS World Heritage Site

SITE NAME:	Two bowl barrows at Gibbet Firs, 950 metres so Works, Hurn	outh west and 1080 m	netres south west of Palmers Ford
DESIGNATION:	Scheduled Monument	LIST ENTRY NUMBER:	1016091
CONDITION:	Generally unsatisfactory with major localised problems	TREND:	Declining
PRINCIPAL VULNERABILITY:	Arable clipping	NEW ENTRY?:	No
OWNER TYPE:	Private	CONTACT:	Daniel Bashford 07824 103102
SITE NAME:	Churchill Gardens, Boscombe		
DESIGNATION:	Conservation Area	NEW ENTRY?:	No
CONDITION:	Very bad	TREND:	Improving
VULNERABILITY:	Low	CONTACT:	Caroline Peach (LPA) 01202 451323
SITE NAME:	Town Centre, Poole		
DESIGNATION:	Conservation Area, 162 LBs, 3 SMs	NEW ENTRY?:	No
CONDITION:	Very bad	TREND:	Improving
VULNERABILITY:	Medium	CONTACT:	Margo Teasdale (LPA) 01202 633914

BRISTOL, CITY OF (UA)



© Historic England

SITE NAME:	Kingsley Hall, 59, Old Market Street
DESIGNATION:	Listed Building grade II*, CA
CONDITION:	Poor
OCCUPANCY:	Occupied/in use
PRIORITY CATEGORY:	C (C)
OWNER TYPE:	Charity (non-heritage)

LIST ENTRY NUMBER: 1207565 Built 1706 and restored late C19. Early Georgian style and the only Bristol example of a style of urban architecture more common in other south-west towns, such as Butterwalks of Totnes and Dartmouth. Brick-clad timber frame with limestone dressings. Ground floor set back beneath overhanging upper storeys, supported on columns. Roofs and external fabric in vulnerable condition. The Kingsley Hall Heritage Project is underway having secured Stage I funding from the National Lottery Heritage Fund which is match funded by Project Development funding from Historic England.

Contact: Sarah Ball 0117 975 0666



SITE NAME:

© Historic England

	garden walls opposite former Kings Weston stables, Napier Miles Road
DESIGNATION:	Listed Building grade II*, RPG grade II, CA
CONDITION:	Poor
OCCUPANCY:	Vacant/not in use
PRIORITY CATEGORY:	C (C)
OWNER TYPE:	Educational (state sector)
LIST ENTRY NUMBER:	1187186

Two lodges and attached

1763, by Robert Mylne. Square pedimented ashlar lodges, flanking a central square pond and attached to a garden wall. The buildings have been vacant for a number of years and are in poor condition. Damaged rainwater goods have led to water ingress and deterioration of some areas of ashlar stonework. The pond is suffering from water loss, extensive vegetation growth and damage to its lining.



© Historic England

SITE NAME:	Swing Bridge over North
LIST ENTRY NUMBER:	1187186
OWNER TYPE:	Educational (state sector)
PRIORITY CATEGORY:	C (C)
OCCUPANCY:	Vacant/not in use
CONDITION:	Poor
DESIGNATION:	Listed Building grade II*, RPG grade II, CA

Contact: Matthew Knight 01179 750675

Entrance Lock, Cumberland Basin, Bristol DESIGNATION: Listed Building grade II*, CA CONDITION: Very bad OCCUPANCY: N/A PRIORITY CATEGORY: C(C)OWNER TYPE: Local authority LIST ENTRY NUMBER: 1202186

Wrought iron bridge with tubular supporting members built c 1844 by IK Brunel Moved to current location in 1873. It has been redundant and decaying on the dock since the construction of Plimsoll Bridge in C20. Since 2014 a number of surveys on the condition of the fabric and some trial repairs have been carried out with the help of grant funding from Historic England. Investigations and repairs carried out so far have enabled to test the rotational mechanism which is still functioning. However the bridge is still in need of extensive repairs and a sustainable use.

Contact: Alessandra Perrone 0117 975 1345

PRIORITY CATEGORIES

- Immediate risk of further rapid deterioration or loss of fabric; no
- solution agreed. Immediate risk of further rapid deterioration or loss of fabric; solution agreed but not yet implemented.
- C Slow decay; no solution agreed.
- Slow decay; solution agreed but F not yet implemented.
- Under repair or in fair to good repair, but no user identified; or under threat of vacancy with no obvious new user (applicable only to buildings capable of beneficial
- Repair scheme in progress and (where applicable) end use or user identified; or functionally redundant buildings with new use agreed but not yet implemented.

Last year's priority category is shown in brackets (otherwise. New Entry is noted).

ABBREVIATIONS

Conservation Area Listed Building Local Planning Authority National Park I PA ΝP RPG Registered Park and Garden Scheduled Monument Unitary Authority World Heritage Site



© Historic England Archive

Stair turret (Holy Cross), In			
Green, Knowle, Bristol	Court Vicarage, Inns Court	E NAME:	ITE N

DESIGNATION: Listed Building grade II*

CONDITION:

OCCUPANCY: Vacant/not in use

PRIORITY CATEGORY: C (C)

OWNER TYPE: Private

LIST ENTRY NUMBER: 1202314

C15 stair turret attached to C20 building. Situated in the middle of a housing estate. The house the turret is attached to changed hands in 2014 and the roof of the stair turret was repaired when improvement works were undertaken to the house.

Terraced houses, built from 1789 to 1820. Emergency repairs to the roof were carried out with Historic England grant aid in 1996. Further damage occurred in 2005 when part of the facade collapsed. The buildings have been vacant for over 20 years and conditions continue to deteriorate. A planning application for repairs and residential conversion was approved in November 2020.

Contact: Sarah Ball 0117 975 0666



© Historic England Archive

SITE NAME:	31 and 32, Portland Square, St Pauls, Bristol
DESIGNATION:	Listed Building grade I, CA
CONDITION:	Very bad
OCCUPANCY:	Vacant/not in use
PRIORITY CATEGORY:	B (B)

OWNER TYPE: Commercial company LIST ENTRY NUMBER: 1208879

Contact: Alessandra Perrone 0117 975 1345



SITE NAME:	Church of St Alban, Coldharbour Lane, Bristol
DESIGNATION:	Listed Place of Worship grade II
CONDITION:	Fair
PRIORITY CATEGORY:	D (New entry)
OWNER TYPE:	Religious organisation
LIST ENTRY NUMBER:	1280268

Built in 1907, with the nave, transepts and aisles completed in 1909. East end completed in 1911-15, without planned tower. Perpendicular Gothic revival style designed by architect CFW Denning. Constructed in Bentry limestone with Bath ashlar stone dressings. Roof coverings predominantly slate with parapet gutters. High level stone copings to Transept and some cappings to Aisle buttresses are in poor condition and disintegrating causing internal leaks and debris falls along north east elevation.

Contact: Simon Ramsden 0117 975 0676



© Historic England

© Historic England

SITE NAME:	Church of All Hallows, All Hallows Road, Bristol
DESIGNATION:	Listed Place of Worship grade II
CONDITION:	Fair
PRIORITY CATEGORY:	C (C)
OWNER TYPE:	Religious organisation
LIST ENTRY NUMBER:	1201954

Large Decorated Gothic Revival church of c1900 by Bristol architect Sir George Oatley. Plan and form are a creative fusion of congregational and liturgical style. Site was a former clay quarry and the foundations rest on filled ground at differing levels. The building suffered from differential settlement and was monitored for structural movement. A National Lottery Heritage Fund and Historic England Repair Grant for Places of Worship was accepted in 2012 for surface water drainage works and structural repairs. Repairs completed 2014. Some roofing and drainage issues have yet to be addressed.

C13 church with C19 restoration and an interesting array of tombs and monuments, some listed in their own right. Roof coverings and rainwater goods are all in poor condition and there is vegetation growing out of the

Contact: Chris Miners 0117 975 1355



© Historic England

SITE NAME:	Church of St Mary the Virgin, Church Close, Bristol
DESIGNATION:	Listed Place of Worship grade II*, CA
CONDITION:	Poor
PRIORITY CATEGORY:	C (C)
OWNER TYPE:	Religious organisation
LIST ENTRY NUMBER:	1205113

eroding masonry. Areas of mortar erosion and cement render are in need of replacement. This building has been subject to heritage crime.

Contact: Katy Hoskyn 0117 975 1311

PRIORITY CATEGORIES

- Immediate risk of further rapid deterioration or loss of fabric; no
- solution agreed. Immediate risk of further rapid deterioration or loss of fabric: solution agreed but not yet implemented.
- Slow decay; no solution agreed.
- Under repair or in fair to good repair, but no user identified; or under threat of vacancy with no obvious new user (applicable only to buildings capable of beneficial
- Repair scheme in progress and (where applicable) end use or user identified; or functionally redundant buildings with new use agreed but not yet implemented.

Last year's priority category is shown in brackets (otherwise. New Entry is noted).

ABBREVIATIONS Conservation Area Listed Building Local Planning Authority National Park I PA ΝP RPG Registered Park and Garden Scheduled Monument

-			
SITE NAME:	Anti-aircraft gun site, Purdown		
DESIGNATION:	Scheduled Monument, RPG grade II, CA	LIST ENTRY NUMBER:	1004531
CONDITION:	Generally unsatisfactory with major localised problems	TREND:	Declining
PRINCIPAL VULNERABILITY:	Deterioration - in need of management	NEW ENTRY?:	No
OWNER TYPE:	Local authority	CONTACT:	Matthew Knight 01179 750675
SITE NAME:	Civil War earthworks on Brandon Hill		
DESIGNATION:	Scheduled Monument, CA	LIST ENTRY NUMBER:	1006989
CONDITION:	Generally satisfactory but with significant localised problems	TREND:	Improving
PRINCIPAL VULNERABILITY:	Deterioration - in need of management	NEW ENTRY?:	No
OWNER TYPE:	Local authority	CONTACT:	Matthew Knight 01179 750675
SITE NAME:	St Mary-le-Port Church, High Street		
DESIGNATION:	Scheduled Monument, LB grade II, CA	LIST ENTRY NUMBER:	1021385
CONDITION:	Extensive significant problems	TREND:	Declining
PRINCIPAL VULNERABILITY:	Deterioration - in need of management	NEW ENTRY?:	No
OWNER TYPE:	Local authority	CONTACT:	Matthew Knight 01179 750675
SITE NAME:	Stokes Croft		
DESIGNATION:	Conservation Area, 19 LBs	NEW ENTRY?:	No
CONDITION:	Very bad	TREND:	Deteriorating
VULNERABILITY:	Low	CONTACT:	Kingsley Fulbrook (LPA) 0117 922 2966

BRISTOL, CITY OF (UA) / BATH AND NORTH EAST SOMERSET (UA)



© Historic England

	\ /
SITE NAME:	Brislington House
DESIGNATION:	Registered Park and Garden grade II*, 4 LBs, CA
CONDITION:	Extensive significant problems
VULNERABILITY:	High
TREND:	Stable
NEW ENTRY?:	No
OWNER TYPE:	Mixed, multiple owners
LIST ENTRY NUMBER:	1001529

One of the first and most influential asylum landscapes in Britain. Now subdivided between a sixth form college, private residential development, commercial sports facilities, industrial units and a management training centre. Despite this, some elements of the designed landscape survive. Its designation was re-evaluated by Historic England in 2017. Some adjustment to the boundary was made but no change to the grade. Part of the park is within Bath and North East Somerset Unitary Authority.

Contact: Jo McAllister 0117 975 0696

CORNWALL (UA)



© Historic England

SITE NAME:	Scraesdon Fort, Antony
DESIGNATION:	Scheduled Monument and Listed Building grade II
CONDITION:	Poor
OCCUPANCY:	Vacant/not in use
PRIORITY CATEGORY:	C (C)
OWNER TYPE:	Government or agency

1004347 and 1140707 LIST ENTRY NUMBER:

Built 1868, used for military training purposes. Vegetation is being kept under reasonable control. Works have been undertaken to stop water ingress and repairs to metalwork throughout site. Drawbridge and main gate repairs were completed in 2014. The ditch was cleared in 2015.

Contact: Matthew Knight 01179 750675

PRIORITY CATEGORIES

- Immediate risk of further rapid deterioration or loss of fabric; no
- solution agreed. Immediate risk of further rapid deterioration or loss of fabric; solution agreed but not yet implemented.
- C Slow decay; no solution agreed.
- Slow decay; solution agreed but F not yet implemented. D
 - Under repair or in fair to good repair, but no user identified; or under threat of vacancy with no obvious new user (applicable only to buildings capable of beneficial
- Repair scheme in progress and (where applicable) end use or user identified; or functionally redundant buildings with new use agreed but not yet implemented.

Last year's priority category is shown in brackets (otherwise, New Entry is noted).

ABBREVIATIONS

Conservation Area Listed Building Local Planning Authority National Park I PA ΝP RPG Registered Park and Garden Scheduled Monument UA Unitary Authority
WHS World Heritage Site



@ Ministry of Defence

SITE NAME:	Tregantle Fort, Antony
DESIGNATION:	Scheduled Monument and Listed Building grade II
CONDITION:	Fair
OCCUPANCY:	Vacant/not in use
PRIORITY CATEGORY:	C (C)
OWNER TYPE:	Government or agency

LIST ENTRY NUMBER: 1004346 and 1159255

Fort, built 1858-1865. The fort is vacant, with no end use identified. The interior of the keep is in poor condition, notably the wooden floors. New external doors and windows have been fitted. Interior partitions are still awaiting re-installation. Elsewhere in the fort, the barracks accommodation is no longer used full time with interiors deteriorating in places due to moisture penetration. A section of the counterscarp wall has collapsed. Significant localised problems remain to be tackled elsewhere on the site.

Contact: Matthew Knight 01179 750675



© Historic England

SITE NAME:	Former Carharrack Methodist Church, Church Street, Carharrack
DESIGNATION:	Listed Building grade II*, WHS
CONDITION:	Poor
OCCUPANCY:	Vacant/not in use
PRIORITY CATEGORY:	D (D)
OWNER TYPE:	Private

1160248

LIST ENTRY NUMBER:

Grade II* Methodist chapel built in 1815, was purchased in 2017 following its redundancy as a place of worship. Water ingress through the deterioration of the roof cover and under-sized rainwater goods has resulted in structural issues with the window lintels and floor of gallery. Damage has been caused to the gallery box pews which are some of the oldest remaining in Cornwall. Consent was granted in 2021 for a scheme to convert the building into a single dwelling. These works are onging.

Contact: Catherine Marlow 0117 975 0732



© Historic England

SITE NAME:	Part of the mining complex associated with Marriott's Shaft once part of South Wheal Francis tin and copper mine, Carn Brea
DESIGNATION:	Scheduled Monument, 5 LBs, WHS
CONDITION:	Poor
OCCUPANCY:	N/A
PRIORITY CATEGORY:	B (B)
OWNER TYPE:	Local authority
LIST ENTRY NUMBER:	1005441

South Wheal Francis underwent a major conservation programme some 25 years ago in association with the development of the Mineral Tramway multi-use trail. Since then, cuts in local authority budgets mean that there has been little maintenance and now there are concerns about the stability of some of the ruined structures and potential collapse on this open access site. The site has been added to the Heritage at Risk register, pending a full condition survey, which will help to identify the exact locations and nature of the risk.

Contact: Ann Preston-Jones 07917 642388



© Historic England

SITE NAME:	Church of St Rumon, Ruan Major, Grade-Ruan
DESIGNATION:	Listed Building grade I
CONDITION:	Poor
OCCUPANCY:	Vacant/not in use
PRIORITY CATEGORY:	C (C)
OWNER TYPE:	Religious organisation

1141915

Medieval former parish church. Roof removed shortly after closure in 1963. The Diocese has undertaken consolidation to the low walls but not to the tower which has a tree growing out of it at high level. Discussions for the future of the ruin are ongoing. As of 2022 the sale or other disposal of the church is being considered by the Church Commissioners, but with no agreed alternative use agreed to date.

Contact: Chris Miners 0117 975 1355

PRIORITY CATEGORIES

- A Immediate risk of further rapid deterioration or loss of fabric; no solution agreed.
- solution agreed.

 B Immediate risk of further rapid deterioration or loss of fabric; solution agreed but not yet implemented.
- C Slow decay; no solution agreed.
- Slow decay; solution agreed but F not yet implemented.

 F. Under repair or in fair to good.

LIST ENTRY NUMBER:

- E Under repair or in fair to good repair, but no user identified; or under threat of vacancy with no obvious new user (applicable only to buildings capable of beneficial use).
- Repair scheme in progress and (where applicable) end use or user identified; or functionally redundant buildings with new use agreed but not yet implemented.

NOTE Last year's priority category is shown in brackets (otherwise, New Entry is noted).

ABBREVIATIONS CA Conservation Area LB Listed Building LPA Local Planning Authority NP National Park RPG Registered Park and Garden SM Scheduled Monument UA Unitary Authority WHS World Heritage Site



© Historic England

Former Offices and Remains of Foundry of Harvey and Company, 24, Foundry Square, Hayle

DESIGNATION: Listed Building grade II*, CA, WHS

condition: Poor

OCCUPANCY: Occupied/in use

PRIORITY CATEGORY: A (A)

OWNER TYPE: Charity (heritage)

LIST ENTRY NUMBER: | 143685

Late C18 foundry office, built by Harvey & Co and incorporating the drawing office. Now used as Hayle Heritage Centre. The first floor of the building was supported on Barlow rails that are embedded in the floor structure. These are deteriorating due to corrosion which is causing structural movement of the building. Historic England is actively working with the Trust to find a solution to the structural problems.

Contact: Catherine Marlow 0117 975 0732



© Historic England

SITE NAME:

Tower of former church of St Kea, Kea

DESIGNATION:

Listed Building grade II*

CONDITION:

Fair

OCCUPANCY:

Vacant/not in use

PRIORITY CATEGORY:

C (C)

OWNER TYPE:

Religious organisation

LIST ENTRY NUMBER: | 141656

Tower of former church of St Kea, now a ruin. The tower stands in a wooded valley beside the current church of St Kea and is a picturesque and imposing reminder of the first church. The tower has had some stabilisation work carried out to its pinnacles, and some ivy has been removed, however this well-meaning ivy removal may cause longer term damage due to joint loosening. The tower has no active use and may require additional stabilisation and/or repairs which, given the very small and occasional use of the nearby church, will be difficult to fund from existing resources.

Contact: Catherine Marlow 0117 975 0732



© Historic England

SITE NAME:	Chapel at Hall, Lanteglos
DESIGNATION:	Scheduled Monument
CONDITION:	Poor
OCCUPANCY:	N/A
PRIORITY CATEGORY:	A (A)
OWNER TYPE:	Private
LIST ENTRY NUMBER:	1004361

Site consists of walls and well-preserved bell turret of a C14 manorial chapel. Re-use as a farm building in the C19 caused modifications to the structure which still retained its original oak wagon roof until the 1960s. Conservation in the 1990s helped to stabilise the structure but now water seeping into the rear wall has built up causing it to become unstable. Scaffolding funded by Historic England in 2015 was urgently needed to save the wall from falling and remedial works were carried out in 2017 to sections of wall. Further long term measures are required to protect the ruin from decay.

Jettied and timber-framed corner house, prominent on town's market square. Roof structure and upper level party

wall in poor condition. Vacant upper levels have deteriorated badly due to a lack of maintenance. Many repairs have been carried out to the roofs, gutters and slate hung walls. Structural and weatherproofing problems

Contact: Chris Miners 0117 975 1355



© Cornwall Council

SITE NAME:	13, High Street, Launceston
DESIGNATION:	Listed Building grade II*, CA
CONDITION:	Poor
OCCUPANCY:	Vacant/not in use
PRIORITY CATEGORY:	A (A)
OWNER TYPE:	Commercial company
LIST ENTRY NUMBER:	1206510

Contact: Chris Miners 0117 975 1355

remain.



© Historic England

SITE NAME:	Trekelland Bridge, Lewannick / South Petherwin
DESIGNATION:	Listed Building grade II*
CONDITION:	Poor
OCCUPANCY:	Occupied/in use
PRIORITY CATEGORY:	A (A)
OWNER TYPE:	Local authority
LIST ENTRY NUMBER:	1155188

Trekelland Bridge is a grade II* medieval bridge with two main arches and a span flood arch. Carrying the road between Launceston and Liskeard, it is still heavily used. The bridge has been the subject of repeated vehicle impacts that have damaged its approach walls and coping stones in particular. No solution to these traffic impacts has been found to date.

Contact: Catherine Marlow 0117 975 0732

PRIORITY CATEGORIES

- A Immediate risk of further rapid deterioration or loss of fabric; no
- solution agreed.

 B Immediate risk of further rapid deterioration or loss of fabric; solution agreed but not yet implemented.
- C Slow decay; no solution agreed.
- D Slow decay; solution agreed but F not yet implemented.
- E Under repair or in fair to good repair, but no user identified; or under threat of vacancy with no obvious new user (applicable only to buildings capable of beneficial use).
- Repair scheme in progress and (where applicable) end use or user identified; or functionally redundant buildings with new use agreed but not yet implemented.

Last year's priority category is shown in brackets (otherwise, New Entry is noted).

cA Conservation Area
Listed Building
LepA Local Planning Authority
NP National Park
RPG Registered Park and Garden
SM Scheduled Monument
UA Unitary Authority
WHS World Heritage Site

ABBREVIATIONS

LIST ENTRY NUMBER:



© Historic England

SITE NAME:	Freemasons Hall, Quay Street, Lostwithiel
DESIGNATION:	Listed Building grade I, CA
CONDITION:	Poor
OCCUPANCY:	Vacant/not in use
PRIORITY CATEGORY:	E (E)
OWNER TYPE:	Charity (heritage)

1327326

C13 former hall of the Duchy Palace, a masonic hall since 1878. A building preservation trust acquired the building; an options appraisal carried out and proposals for its reuse developed. English Heritage offered grant for investigation and repairs which were completed in the spring 2013. Since then, dampness in the lower areas and problems with the heating services have caused a large area of decay in the timber of the main hall. The building is now vacant again. A Covid Recovery Fund Grant has led to a solution to the floor structure being implemented in 2021.

Contact: John Ette 0117 975 0687

Contraction of the Contract of
Designation of the Conference
The same of the sa
- LINE - Han
The state of the s
CARROLL AND THE PARTY OF THE PA
STATE OF THE OWNER OWNER OF THE OWNER OWN
AND DESCRIPTION OF THE PERSON
MANAGEMENT OF THE PARTY OF THE
THE RESERVE OF THE PERSON NAMED IN COLUMN TWO IS NOT THE PERSON NAMED IN COLUMN TWO IS NAME
The state of the s
THE COURSE OF THE PARTY OF THE
CONTROL OF THE PARTY OF THE PAR
A TO A STATE OF THE PARTY OF TH
The second secon
©Cornwall Council/Barry Gamble
Cornwall Council/Barry Gamble

© Cornwall Council

SITE NAME:	Treffry Viaduct, Luxulyan / Lanlivery
DESIGNATION:	Scheduled Monument, WHS
CONDITION:	Poor
OCCUPANCY:	N/A
PRIORITY CATEGORY:	B (B)
OWNER TYPE:	Charity (heritage)
LIST ENTRY NUMBER:	1007279

Combined viaduct and aqueduct. Granite built ten-arched bridge with a span approximately 200 metres, standing up to 27 metres above the valley floor. Water had been gushing from the leat within the structure, so water flow over the viaduct has been stopped. Leaks became evident at abutments and locations within the main spans of the structure. A solution to the leaking channel has now been agreed. The Cornwall Heritage Trust is working with Historic England to develop an investigation project to finalise the solution to the high level leakage problems of the leats within the viaduct.

Contact: Nick Russell 0117 975 0671



© Historic England

SITE NAME:	Maker Heights Barracks Block, Maker-with-Rame
DESIGNATION:	Listed Building grade II*
CONDITION:	Poor
OCCUPANCY:	Part occupied/part in use
PRIORITY CATEGORY:	B (B)
OWNER TYPE:	Charity (heritage)
LIST ENITRY NILIMBER:	1375582

Built 1804-1808 as a barracks for a line of earlier redoubts built to protect Devonport Dockyard in 1782. The two-storey block was altered in the mid C19 when the formerly tile-hung first floor was rebuilt in brick. It is the most complete small garrison barracks from this significant period. Partially repaired and in use as a community art centre. A scheme of window repairs has been undertaken with Historic England grant aid with another scheme of basement repairs scheduled for completion in 2020. The slate roof is now showing signs of distress and needs renewal.

Contact: Matthew Knight 01179 750675



© Historic England

SITE NAME:	Maker Heights Guard House, boundary wall and attached ancillary buildings, Maker-with- Rame
DESIGNATION:	Listed Building grade II*
CONDITION:	Very bad
OCCUPANCY:	Vacant/not in use
PRIORITY CATEGORY:	A (A)
OWNER TYPE:	Private
LIST ENTRY NUMBER:	1329099

Built in 1804-1808 as a barracks for a line of earlier redoubts built to protect Devonport Dockyard in 1782. Altered in mid C19. Guard House in fair condition and used as offices but several of the other buildings are in poor to bad condition, in particular the Straw Store, Wash House and Caponier. Now in seperate private ownership from the Barrack Block that forms the raison d'etre for this group of buildings.

Contact: Matthew Knight 01179 750675



© Historic England

SITE NAME:	English Garden House, Makerwith-Rame
DESIGNATION:	Listed Building grade II*, RPG grade I
CONDITION:	Poor
OCCUPANCY:	Vacant/not in use
PRIORITY CATEGORY:	A (A)
OWNER TYPE:	Local authority, multiple owners
LIST ENTRY NUMBER:	1140619

An early C18 Classical garden house, located within Mount Edgcumbe Estate, now a Country Park. Originally a banquetting house, subsequently extended to include a sunken marble bath and additional rooms as a garden building for entertaining and leisure. Water ingress has caused damage to historic fabric, including plasterwork and wall paper. The building is currently used for storage, although Historic England are working with the owners for a grant aided temporary weatherproofing repairs.

Contact: Chris Miners 0117 975 1355

PRIORITY CATEGORIES

- A Immediate risk of further rapid deterioration or loss of fabric; no
- solution agreed.

 B Immediate risk of further rapid deterioration or loss of fabric; solution agreed but not yet implemented.
- C Slow decay; no solution agreed.
- D Slow decay; solution agreed but F not yet implemented.
- E Under repair or in fair to good repair, but no user identified; or under threat of vacancy with no obvious new user (applicable only to buildings capable of beneficial use).
- Repair scheme in progress and (where applicable) end use or user identified; or functionally redundant buildings with new use agreed but not yet implemented.

NOTE Last year's priority category is shown in brackets (otherwise, New Entry is noted).

ABBREVIATIONS CA Conservation Area LB Listed Building LPA Local Planning Authority NP National Park RPG Registered Park and Garden SM Scheduled Monument UA Unitary Authority WHS World Heritage Site



© Vickery Holman Ltd

SITE NAME:	Boundary wall to Lanherne Carmelite Convent, Mawgan-in- Pydar
designation:	Listed Building grade II*, CA

CONDITION: Poor

OCCUPANCY: N/A

PRIORITY CATEGORY:

A(A)OWNER TYPE: Religious organisation

LIST ENTRY NUMBER: 1137593

C16 or C17 boundary park wall. Substantial loam bonded random rubble masonry wall almost one metre thick standing up to four metres in places. Neglected, heavily overgrown with ivy and partially collapsed in places. Condition survey needed to understand and monitor decay and to prioritise repairs.

Contact: Matthew Knight 01179 750675



© Historic England

SITE NAME:	Insworke Chapel, Millbrook
DESIGNATION:	Scheduled Monument, LB grade II*
CONDITION:	Very bad
OCCUPANCY:	Vacant/not in use
PRIORITY CATEGORY:	A (A)
OWNER TYPE:	Private

LIST ENTRY NUMBER: 1003095

Ruins of Chapel. Slatestone rubble with limestone dressings. No roof. Chapel has nave and chancel in one, appears to have been of two storeys. C19 cart shed attached to east end. Chapel has previously been fully recorded by Historic England. The structure is now in imminent danger of collapse with a number of risk factors including subsiding walls and extensive damaging vegetation. A programme of investigation work is due to be implimented to seek to stabilise the site.

Contact: Ann Preston-Jones 07917 642388



© Historic England

SITE NAME:	Remains of Carclew House, Mylor
DESIGNATION:	Listed Building grade II*, RPG grade II, WHS
CONDITION:	Very bad
OCCUPANCY:	Vacant/not in use
PRIORITY CATEGORY:	B (B)
OWNIED TYPE:	Private

OWNER TYPE: Private LIST ENTRY NUMBER: 1160291

The remains of Carclew House are the formal centre of a Registered park and garden also at risk. Started in 1720 by Samuel Kemp, this palladian style house was one of Cornwall's finer C18 country houses but was partly burned down in 1934. It is now a ruin, overgrown and neglected, in private ownership next to the owners home in a private garden. Vegetation management is completed and an ongoing with a program of repairs has started. A steering group has been established with the owners of Carclew House and a Conservation Management Statement for the site is in preparation.

Contact: John Ette 0117 975 0687



© Historic England

SITE NAME:	Dry sand and green sand shop, Perran Foundry, Perran Wharf, Mylor
DESIGNATION:	Listed Building grade II*, CA, WHS
CONDITION:	Very bad
OCCUPANCY:	N/A
PRIORITY CATEGORY:	F (F)

Commercial company

LIST ENTRY NUMBER 1141603

OWNER TYPE:

Early to mid C19 mould and casting buildings. This is the main furnace building, an impressive and intact structure. Urgent repairs carried out early 2005. Listed Building Consent and Planning Permission for repair and conversion granted 2008, with subsequent variations on that consent also permitted 2019. The buildings have been reroofed but the consented scheme for reuse has not yet been implemented.

Engineers' shop, boring mill and pattern shop, early-mid C18. Listed Building Consent and Planning Permission for repair and conversion of whole Perran Foundry site granted 2008 and now being implemented in a phased manner. Revised scheme for reuse of the engineers' shop as ancillary car parking and storage area granted permission in 2019 but as yet unimplemented. Current application for removal of entire roof has yet to be determined. Building

Contact: Catherine Marlow 0117 975 0732

may be in new ownership as of early 2023.



© Historic England

SITE NAME:	Engineers' Shop, Perran Foundry, Perran Wharf, Mylor
DESIGNATION:	Listed Building grade II*, CA, WHS
CONDITION:	Very bad
OCCUPANCY:	Vacant/not in use
PRIORITY CATEGORY:	A (A)
OWNER TYPE:	Commercial company

Commercial company LIST ENTRY NUMBER: Contact: Catherine Marlow 0117 975 0732 1141643

PRIORITY CATEGORIES

- Immediate risk of further rapid deterioration or loss of fabric; no
- solution agreed. Immediate risk of further rapid deterioration or loss of fabric: solution agreed but not yet implemented.
- Slow decay; no solution agreed.
- Slow decay; solution agreed but not yet implemented.
- Under repair or in fair to good repair, but no user identified; or under threat of vacancy with no obvious new user (applicable only to buildings capable of beneficial
- Repair scheme in progress and (where applicable) end use or user identified; or functionally redundant buildings with new use agreed but not yet implemented.

Last year's priority category is shown in brackets (otherwise, New Entry is noted).

ABBREVIATIONS

Conservation Area Listed Building Local Planning Authority National Park I PA ΝP Registered Park and Garden Scheduled Monument RPG Unitary Authority World Heritage Site



© Historic England

SITE NAME:	Threshing barn on north side of yard at Trebartha Barton, North Hill
DESIGNATION:	Listed Building grade II*
CONDITION:	Poor

OCCUPANCY: Vacant/not in use

PRIORITY CATEGORY: C (C)

OWNER TYPE: Charity (heritage)

1250152 LIST ENTRY NUMBER:

Mid C19 threshing barn forming one side of the farmyard to Trebartha Barton Farm. Two-storey 'E' plan with projecting midstryes infilled with first floor lean-to, forming impressive elevation to the yard. Rubble walls with granite dressings. Rag slate covered king post trussed roofs with slate hung infill walls. Slates are slipped or missing causing structural decay. There is harmful vegetation growth. First floor boarding is decayed and unsafe.

Contact: Chris Miners 0117 975 1355



© Historic England

SITE NAME:	Church of St Torney, North Hill
DESIGNATION:	Listed Building grade I
CONDITION:	Poor
OCCUPANCY:	Vacant/not in use
PRIORITY CATEGORY:	D (D)
OWNER TYPE:	Charity (heritage)
LIST ENTRY NUMBER:	1249982

There are structural problems in the tower where the floors are unsafe for use. The rainwater goods are rusted and leaking. There are major damp problems in the east end and structural problems in the tower. The church has closed and was transferred to the Churches Conservation Trust in late 2021/early 2022.

Large parish church on the eastern edge of Bodmin Moor.

Contact: Chris Miners 0117 975 1355



© Historic England

SITE NAME:	Entrance gate and flanking walls forming mock fortifications to east of Prideaux Place, Padstow
DESIGNATION:	Listed Building grade I, RPG grade II
CONDITION:	Poor
OCCUPANCY:	Occupied/in use
PRIORITY CATEGORY:	C (C)
OWNER TYPE:	Private

Late C16 reused Catacleuse arched gateway with C18 flanking turrets, decorated with crenellations. Slate stone. Narrow blind arrow slits. Capping failure has led to water penetration through the piers (which are thought to be solid and not hollow). There is cracking of stone, movement of archway, bulging stone plinth and washed out mortar joints. Advice has been given but no works have been undertaken.

LIST ENTRY NUMBER: 1289743 Contact: Chris Miners 0117 975 1355



© Historic England

SITE NAME:	Trenearne, Padstow
DESIGNATION:	Listed Building grade II*
CONDITION:	Poor
OCCUPANCY:	Vacant/not in use
PRIORITY CATEGORY:	D (C)
OWNER TYPE:	Private
LIST ENTRY NUMBER:	1211508

House, now farmhouse, circa early C17. A tenanted farm for a number of years but a lack of maintenance left all the buildings in a poor state of repair. The former owner of Trenearne was granted listed building consent to refurbish the house including much needed repairs, as well as the conversion of 3 farm buildings to holiday/office use. Property sold to new owner in 2020. Applications for repairs and alterations submitted to Cornwall Council 2021. 2023 applications for conversion of other barns and new dwelling risks significant harm in setting of Trenearne.

Contact: Catherine Marlow 0117 975 0732



© Historic England Archive

SITE NAME:	Market Building, Market Place, Penzance
DESIGNATION:	Listed Building grade I, CA
CONDITION:	Poor
OCCUPANCY:	Part occupied/part in use
PRIORITY CATEGORY:	D (D)
OWNER TYPE:	Commercial company
LIST ENTRY NUMBER:	1221062

Built 1836-38. Altered 1925. Partially occupied; the western half by Lloyds Bank, the eastern half is vacant. The roof was repaired approximately five years ago although some leaks persist. Vulnerable historic interiors have had plaster falls on the vacant eastern half. Outbreaks of timber decay persist in the unventilated interiors. Basement ceiling collapse has led to the need for floor propping. Repair proposals to resolve the issues with the floor have been submitted to the local authority and are pending a decision.

Contact: Chris Miners 0117 975 1355

PRIORITY CATEGORIES

- Immediate risk of further rapid deterioration or loss of fabric; no
- solution agreed. Immediate risk of further rapid deterioration or loss of fabric: solution agreed but not yet implemented.
- Slow decay; no solution agreed.
- Slow decay; solution agreed but F not yet implemented.
- Under repair or in fair to good repair, but no user identified; or under threat of vacancy with no obvious new user (applicable only to buildings capable of beneficial
- Repair scheme in progress and (where applicable) end use or user identified; or functionally redundant buildings with new use agreed but not yet implemented.

Last year's priority category is shown in brackets (otherwise. New Entry is noted).

ABBREVIATIONS

Conservation Area Listed Building Local Planning Authority National Park I PA ΝP Registered Park and Garden Scheduled Monument RPG Unitary Authority World Heritage Site

© Penwith District Council

SITE NAME:	Trinity Methodist Chapel, Chywoone Hill, Newlyn, Penzance
DESIGNATION:	Listed Building grade II*, CA
CONDITION:	Poor

OCCUPANCY: N/A

PRIORITY CATEGORY:

C (C) OWNER TYPE: Religious organisation

LIST ENTRY NUMBER: 1386515

Former Nonconformist Wesleyan chapel c1834, enlarged 1866. One of the most complete early C19 chapels in Cornwall. No longer used for religious worship. It has been put on the market in the last year.

Contact: Chris Miners 0117 975 1355



© Historic England

SITE NAME: Bridge at approximately 150 metres east of Chyverton House, Perranzabuloe Listed Building grade II*, RPG DESIGNATION: grade II CONDITION: Poor OCCUPANCY: Occupied/in use

PRIORITY CATEGORY: C (C) OWNER TYPE: Private

LIST ENTRY NUMBER: 1328680

C18 bridge within parkland associated with Chyverton House, garden and park. Unaltered, but showing signs of movement post-vegetation removal, in particular at the end splays and parapet. Killas stone also spalling and eroding. Access onto the bridge now restricted. Planned funding for repairs has fallen through and there is currently no resolution agreed.

Contact: Catherine Marlow 0117 975 0732



© Cornwall Council

SITE NAME: Tolgus Calciner, New Portreath Road, Redruth Scheduled Monument, LB grade DESIGNATION: II, WHS CONDITION: Poor OCCUPANCY: Vacant/not in use PRIORITY CATEGORY: A(A)

OWNER TYPE: Mixed, multiple owners

1021240

LIST ENTRY NUMBER:

Remains of a calciner used in the production of arsenic. It has been vacant for many years and is vulnerable with a damaged main roof and a collapsed adjoining tin-roofed extension. The main hipped slate roof of the building has been damaged through vandalism and there is an urgent need for weather proofing.

Contact: Ann Preston-Jones 07917 642388



© Cornwall Council

SITE NAME: Sara's Foundry, Tolgus Place, Redruth DESIGNATION: Listed Building grade II*, WHS CONDITION: Very bad OCCUPANCY: N/A PRIORITY CATEGORY: A(A)OWNER TYPE: Private

LIST ENTRY NUMBER 1142573

C19 and C20 iron foundry and engineering works, containing associated machinery. Buildings continue to deteriorate and are now in a very vulnerable condition. Discussions with Cornwall Council to identify an appropriate strategy to secure the building and prevent further deterioration have continued.

Contact: Chris Miners 0117 975 1355



© Historic England

Market House, Market Street, SITE NAME: St. Austell DESIGNATION: Listed Building grade II*, CA CONDITION: Poor OCCUPANCY: Part occupied/part in use PRIORITY CATEGORY: C (C) OWNER TYPE: Charity (non-heritage) LIST ENTRY NUMBER: 1289697

Large town centre Market House built in 1844. It is formed of a town hall facing the church with an imposing street frontage and with a large glazed market area behind. Leaks and other rainwater system faults to the town hall and especially to the glazed market area are getting steadily worse. Occupancy rates in both areas have fallen as a result. Major repairs to all parts of the building are now needed before the building becomes beyond repair. A project is now being developed for which consents have been applied.

Contact: Chris Miners 0117 975 1355

PRIORITY CATEGORIES

- Immediate risk of further rapid deterioration or loss of fabric; no
- solution agreed. Immediate risk of further rapid deterioration or loss of fabric: solution agreed but not yet implemented.
- Slow decay; no solution agreed.
- Slow decay; solution agreed but not yet implemented.
- Under repair or in fair to good repair, but no user identified; or under threat of vacancy with no obvious new user (applicable only to buildings capable of beneficial
- Repair scheme in progress and (where applicable) end use or user identified; or functionally redundant buildings with new use agreed but not yet implemented.

Last year's priority category is shown in brackets (otherwise. New Entry is noted).

I PA ΝP RPG

ABBREVIATIONS Conservation Area Listed Building Local Planning Authority National Park Registered Park and Garden Scheduled Monument Unitary Authority World Heritage Site

Ė				
20			4 -	
=2		THE STATE OF		
-	PA SEPTON			

© Cornwall Council

ITE NAME:	Harbour Piers and Quays including Inner Basin, Charleston Port, St. Austell Bay
	Charleston Fort, St. 7 tusten Day

Listed Building grade II*, CA, DESIGNATION: WHS

CONDITION: Poor

OCCUPANCY: Occupied/in use

PRIORITY CATEGORY: C (C)

OWNER TYPE: Commercial company

LIST ENTRY NUMBER: 1327290

Charlestown Port is a late Georgian working port dating back to the C18 and located approximately one mile from St Austell on the south coast of Cornwall. It consists of an inner harbour with two flanking piers projecting out to sea, the larger on to the west. A modern steel lockgate then connects to the long thin dock running inland. The west pier wall has blown masonry blocks and the east pier wall has tidally undermined wall lengths. Clay shute has been taken down due to condition and potential danger to

Contact: Catherine Marlow 0117 975 0732



© Historic England

SITE NAME: Engine Sheds, Stack and Turntable, St Blazey Road, St. Blaise DESIGNATION: Listed Building grade II* CONDITION: Poor OCCUPANCY: Part occupied/part in use PRIORITY CATEGORY: C (C)

Government or agency

OWNER TYPE:

SITE NAME:

LIST ENTRY NUMBER: 1289905

Locomotive turntable associated with adjacent roundhouse is deteriorating through lack of maintenance having been taken out of service in 2002. The roundhouse building is in light industrial use. A community interest group has been formed to develop a project to restore the site and use it as a training centre for young people. An application for Listed Building Consent to restore the turntable was made in May 2022.

Contact: Simon Hickman 0117 975 0717



© Historic England

Hockings House Bible Christian SITE NAME: Chapel, St. Cleer DESIGNATION: Listed Building grade II* CONDITION: Poor OCCUPANCY: Vacant/not in use PRIORITY CATEGORY: D (D) OWNER TYPE: Private

LIST ENTRY NUMBER: 1311103

Chapel dated 1846. Good interior with gallery and original fittings including leaders' pew. Separated from the small Sunday school and damaging partial conversion works preceded its sale in 2012. Pre-application advice has been provided in 2021 and it is hoped that an acceptable conversion scheme will be submitted shortly with formal applications to the local authority.

Contact: Catherine Marlow 0117 975 0732



© Cornwall Council

the bridge over moat about 8 metres east of Old Rectory, Old Rectory Drive, St. Columb Major DESIGNATION: Listed Building grade II* CONDITION: Very bad OCCUPANCY: N/A PRIORITY CATEGORY: C (C) OWNER TYPE: Private

Flanking walls and gateway to

Mid C19, part of William White's layout for the Bishop's Palace which became a Rectory and latterly a hotel. Obscured and threatened by dense vegetation. White's wrought iron gate, referred to in the List description, is not at present hung and its whereabouts is unknown. Vegetation clearance has taken place to allow for conservation of the moat.

LIST ENTRY NUMBER: 1144097 Contact: Chris Miners 0117 975 1355



© Cornwall Council

SITE NAME: Old Bishop's Palace, Old Rectory Drive, St. Columb DESIGNATION: Listed Building grade II* CONDITION: Very bad OCCUPANCY: Vacant/not in use PRIORITY CATEGORY: A(A)OWNER TYPE: Commercial company

1144096

1851 by William White. Picturesque Gothic Revival country gentleman's rectory, a classic of the type. In very poor state of repair caused by lack of maintenance, vandalism, vegetation, inappropriate finishes and unlived-in state. Water ingress has resulted in dry rot and damage to historic fabric. Statutory action by Local Planning Authority on hold. Vegetation clearance has taken place and is being maintained.

Contact: Chris Miners 0117 975 1355

PRIORITY CATEGORIES

- Immediate risk of further rapid deterioration or loss of fabric; no
- solution agreed. Immediate risk of further rapid deterioration or loss of fabric: solution agreed but not yet implemented.
- Slow decay; no solution agreed.
- Slow decay; solution agreed but F not yet implemented.

LIST ENTRY NUMBER:

- Under repair or in fair to good repair, but no user identified; or under threat of vacancy with no obvious new user (applicable only to buildings capable of beneficial
- Repair scheme in progress and (where applicable) end use or user identified; or functionally redundant buildings with new use agreed but not yet implemented.

Last year's priority category is shown in brackets (otherwise. New Entry is noted).

ABBREVIATIONS

Conservation Area Listed Building Local Planning Authority National Park I PA ΝP Registered Park and Garden Scheduled Monument RPG Unitary Authority World Heritage Site



© Cornwall Council

SITE NAME: Calf House at Lithiack and stable adjacent to north, Port Eliot Estate, St. Germans

Listed Building grade II*, RPG DESIGNATION: grade I

CONDITION: Poor

OCCUPANCY: Occupied/in use

PRIORITY CATEGORY: C (C)

OWNER TYPE: Private

LIST ENTRY NUMBER:

LIST ENTRY NUMBER:

LIST ENTRY NUMBER: 1140518

Late C18/early C19 estate agricultural building. Attributed to Soane for the Port Eliot Estate. In low key use but condition remains very poor. Currently tenanted by a roofing company who are undertaking localised repairs. Condition improving.

Small C17 manor house. L shaped plan with granite rubble

walls and slate roofs. Vacant since 2013, derelict and

Contact: Matthew Knight 01179 750675



© Historic England

SITE NAME: Botallack Manor House, St. Just Listed Building grade II*, CA, DESIGNATION: WHS CONDITION: Poor OCCUPANCY: Vacant/not in use PRIORITY CATEGORY: D(D)OWNER TYPE: Private

1143288

subject to vandalism. Windows and doors now removed and covered with temporary boarding as the owners start a repair project which has been interupted by the Covid pandemic.

Contact: Chris Miners 0117 975 1355



© Historic England

SITE NAME:	Little Trethewey Methodist Chapel, Little Trethewey, St. Levan
DESIGNATION:	Listed Building grade II*
CONDITION:	Very bad
OCCUPANCY:	Vacant/not in use
PRIORITY CATEGORY:	A (A)
OWNER TYPE:	Private

1311918

Built as Wesleyan Chapel in 1868. Small chapel with stuccoed Italianate front. Modest and complete interior with closed box pews. The chapel is in a bad condition with holes in the roof. The downpipes are blocked and external render is failing. Front gable is unstable and resulted in damage to the interior. Chapel closed April 2013. The condition continues to deteriorate. Historic England grant aided repairs in 2015 that covered the roof with a temporary sheet covering. The chapel has been sold and Historic England looks forward to discussing its future with the new owner.

Contact: Chris Miners 0117 975 1355



© Historic England

SITE NAME:	Helland Bridge, St. Mabyn / Helland
DESIGNATION:	Scheduled Monument, 2 LBs
CONDITION:	Fair
OCCUPANCY:	N/A
PRIORITY CATEGORY:	B (B)
OWNER TYPE:	Local authority

LIST ENTRY NUMBER:

1020812

This well-preserved medieval bridge carries a C-class road over the River Camel, between the A30 and B3266 roads. Because it provides a handy short-cut the road (and the bridge) is used by a very high volume of traffic from locals to commercial and tourist traffic. The bridge is subject to repeated damage and repair events and is still therefore classed as vulnerable until further mitigation is undertaken to reduce the risks of repeated damage. Other issues include vegetation growth and a lateral crack in the tarmac at the centre of the bridge.

Contact: Ann Preston-Jones 07917 642388



© Historic England

SITE NAME:	Chapel Mill, Gwindra Road, St. Stephen-in-Brannel
DESIGNATION:	Listed Building grade II*
CONDITION:	Poor
OCCUPANCY:	Vacant/not in use
PRIORITY CATEGORY:	D (D)
OWNER TYPE:	Private
LIST ENTRY NUMBER:	1261837

Chapel Mill is a C19 china stone grinding mill, a rare and intact example of its kind, which still contains machinery. It has been redundant since the 1950s and since then has gradually deteriorated, becoming very overgrown. Large parts of the mill's corrugated iron roof covering have blown off leaving the wall tops open to water penetration and the timberwork rotting and collapsing. Inside, the machinery is in deteriorating condition. Volunteers have cleared the scrub but roof repairs are beyond their capacity.

Contact: Ann Preston-Jones 07917 642388

PRIORITY CATEGORIES

- Immediate risk of further rapid deterioration or loss of fabric; no
- solution agreed. Immediate risk of further rapid deterioration or loss of fabric: solution agreed but not yet implemented.
- Slow decay; no solution agreed.
- Slow decay; solution agreed but F not yet implemented.
- Under repair or in fair to good repair, but no user identified; or under threat of vacancy with no obvious new user (applicable only to buildings capable of beneficial
- Repair scheme in progress and (where applicable) end use or user identified; or functionally redundant buildings with new use agreed but not yet implemented.

Last year's priority category is shown in brackets (otherwise.

New Entry is noted).

I PA ΝP RPG

Conservation Area Listed Building Local Planning Authority National Park Registered Park and Garden Scheduled Monument Unitary Authority World Heritage Site

ABBREVIATIONS

OWNER TYPE:

LIST ENTRY NUMBER:

LIST ENTRY NUMBER:



© Historic England

SITE NAME:	Gunpowder works at Kennall Vale, Stithians / Ponsanooth
DESIGNATION:	Scheduled Monument, 9 LBs, WHS
CONDITION:	Poor
OCCUPANCY:	Vacant/not in use
PRIORITY CATEGORY:	B (B)

1020143

Charity (non-heritage)

This large scheduled area is centred on a steep sided, wooded valley, which contains remains of ruined buildings, mills, leats and bridges associated with a C19 gunpowder works. After years of abandonment, the many ruined structures on the site are at risk from tree and vegetation growth, water and footpath erosion and collapse. Recently, the most 'at risk' structures and leats were consolidated through a Natural England Stewardship scheme but there remain many outstanding management needs.

Contact: Ann Preston-Jones 07917 642388



© Historic England

SITE NAME:	Holmbush Mine: Windsor Lane rotative engine house with adjacent boiler house, loadings and platform, Stokeclimsland
DESIGNATION:	Scheduled Monument, LB grade II, WHS
CONDITION:	Very bad
OCCUPANCY:	Vacant/not in use
PRIORITY CATEGORY:	B (B)
OWNER TYPE:	Crown
LIST ENTRY NUMBER:	1020327

This is a substantial mine engine house in deteriorating condition. The building is densely covered in ivy and surrounded by trees. The roof is mostly collapsed but still retains a few slates and roof timbers which are vulnerable to further damage. Timber fittings are deteriorated and rotten. Arched window openings have slipped bricks.



© Historic England


SITE NAME:	King Arthur's Great Halls, Tintagel
DESIGNATION:	Listed Building grade II*
CONDITION:	Fair
OCCUPANCY:	Part occupied/part in use
PRIORITY CATEGORY:	C (C)
OWNER TYPE:	Charity (non-heritage)

1267387

House built in the 1860s using the cellar of a C17 building. The house was bought by FrederickThomas Glasscock in 1926. Glasscock made extensions and alterations between 1927-33 to adapt the house for use as King Arthur's Great Halls, the headquarters for the Fellowship of the Knights of the Round Table. As part of these works, the stained glass artist Veronica Whall was commissioned to provide 72 stained glass panes. These panes are at risk due to lead degradation, the failure of the seal between putties and supporting frames and damage to the glass itself through water ingress and vandalism.

Contact: Catherine Marlow 0117 975 0732

Contact: Ann Preston-Jones 07917 642388



© Historic England

SITE NAME:	Part of the china clay works known as Wheal Martyn, Treverbyn
DESIGNATION:	Scheduled Monument
CONDITION:	Fair
OCCUPANCY:	Part occupied/part in use
PRIORITY CATEGORY:	B (B)
OWNER TYPE:	Charity (heritage)
LIST ENTRY NUMBER:	1003265

Site includes well preserved remains of china clay processing works displayed as part of a museum. There are a range of features, including drying sheds, water wheels, settling tanks, machinery. Completion of major NLHF project to undertake conservation works to the main structures and provide new education and gallery space now complete and resources for final phase of works being considered.



© Historic England

SITE NAME:	Wesleyan Chapel, Porkellis, Wendron
DESIGNATION:	Listed Building grade II*, WHS
CONDITION:	Poor
OCCUPANCY:	Part occupied/part in use
PRIORITY CATEGORY:	F (F)
OWNER TYPE:	Other not for profit group

1162569

Former Wesleyan Methodist chapel, built 1866. The congregation has moved into the Sunday school and the chapel was sold to a private buyer. New owner has addressed the most serious roof leaks and obtained Listed Building Consent for conversion to residential use from Cornwall Council. The repairs are ongoing.

Contact: Chris Miners 0117 975 1355

Contact: Nick Russell 0117 975 0671

PRIORITY CATEGORIES

- Immediate risk of further rapid deterioration or loss of fabric; no
- solution agreed. Immediate risk of further rapid deterioration or loss of fabric: solution agreed but not yet implemented.
- Slow decay; no solution agreed.
- Slow decay; solution agreed but F not yet implemented.

LIST ENTRY NUMBER:

- Under repair or in fair to good repair, but no user identified; or under threat of vacancy with no obvious new user (applicable only to buildings capable of beneficial
- Repair scheme in progress and (where applicable) end use or user identified; or functionally redundant buildings with new use agreed but not yet implemented.

Last year's priority category is shown in brackets (otherwise. New Entry is noted).

ABBREVIATIONS Conservation Area Listed Building Local Planning Authority National Park I PA ΝP Registered Park and Garden Scheduled Monument RPG

LIST ENTRY NUMBER

LIST ENTRY NUMBER:



© Historic England

© Historic England

SITE NAME:	Church of St Protus and St Hyacinth, Blisland
DESIGNATION:	Listed Place of Worship grade I, CA
CONDITION:	Poor
PRIORITY CATEGORY:	C (C)
OWNER TYPE:	Religious organisation

1142367

Large parish church on the south of the village green, high on the edge of Bodmin Moor. Three aisles, C15 formed from C12 cruciform plan and with projecting south transept and north tower. Rubble stone walling for the early work and granite ashlar for the later. Restored by FC Eden 1896. Graduated Cornish slate roofs. Internal damp problems persist although rainwater goods have been

Contact: Chris Miners 0117 975 1355



SITE NAME:	Church of St John the Evangelist, Treslothan, Camborne
DESIGNATION:	Listed Place of Worship grade II
CONDITION:	Poor
PRIORITY CATEGORY:	C (New entry)
OWNER TYPE:	Religious organisation
LIST ENTRY NUMBER:	1142640

Small parish church built as the chapel to Pendarves House (now demolished) in 1841 by Wightwick, altered 1889. Killas rubble walling with granite ashlar dressings and slate roof. Large nave with small chancel with later additions of north transept and vestry. The nave roof has problems and the nave has been netted with sailcloth for the protection of the congregation while fundraising for the repairs takes place.

Contact: Chris Miners 0117 975 1355




© Historic England

SITE NAME:	Wheal Busy Chapel, attached walls, gate piers and railings, Chacewater
DESIGNATION:	Listed Place of Worship grade II*, WHS
CONDITION:	Poor
PRIORITY CATEGORY:	C (C)
OWNER TYPE:	Private

1386521

Bible Christan Chapel, dated 1863. This is arguably the best surviving complete example of the simple type of wayside chapel in Cornwall and one of only six examples of its type to retain all the original fittings. The unusual and beautiful fittings are quite remarkable. Unfortunately the chapel is no longer used. The roof is in need of recovering, windows are in a poor state of repair and decoration, some internal rot in floor. New uses restricted due to very important fittings.

Contact: Catherine Marlow 0117 975 0732



SITE NAME:	Church of St Crewen, Crowan
DESIGNATION:	Listed Place of Worship grade II*
CONDITION:	Poor
PRIORITY CATEGORY:	C (C)
OWNER TYPE:	Religious organisation
LIST ENTRY NUMBER:	1160230

Large rural parish church in the centre of a small village. Cornish three-aisle church with a tall west tower. CI4 and C15 restored 1872, with a C20 south organ chamber. All granite ashlar and Cornish slate roofs. The rainwater system has had some repair. A leaking valley gutter has caused interior damage. The window masonary needs repairs.

Contact: Chris Miners 0117 975 1355



@ Historic	Fngland

SITE NAME:	Church of St Grade, Grade- Ruan
DESIGNATION:	Listed Place of Worship grade I
CONDITION:	Poor
PRIORITY CATEGORY:	A (A)
OWNER TYPE:	Religious organisation
LIST ENTRY NUMBER:	1141938

Small church in an isolated site. Plan of tower, nave and east chancel. C14 origins. The slate roofs need repair and the tower has excessive damp and vegetation growth. The parish are actively seeking funding for repair solutions.

Contact: Chris Miners 0117 975 1355

PRIORITY CATEGORIES

- Immediate risk of further rapid deterioration or loss of fabric; no
- solution agreed. Immediate risk of further rapid deterioration or loss of fabric; solution agreed but not yet implemented.
- Slow decay; no solution agreed.
- Slow decay; solution agreed but F not yet implemented.
- Under repair or in fair to good repair, but no user identified; or under threat of vacancy with no obvious new user (applicable only to buildings capable of beneficial
- Repair scheme in progress and (where applicable) end use or user identified; or functionally redundant buildings with new use agreed but not yet implemented.

Last year's priority category is shown in brackets (otherwise. New Entry is noted).

ABBREVIATIONS

Conservation Area Listed Building Local Planning Authority National Park I PA ΝP Registered Park and Garden Scheduled Monument RPG Unitary Authority World Heritage Site



SITE NAME:	Church of St Nivet, Lanivet
DESIGNATION:	Listed Place of Worship grade I
CONDITION:	Poor
PRIORITY CATEGORY:	C (C)
OWNER TYPE:	Religious organisation
LIST ENTRY NUMBER:	1158241

Large Anglican parish church in the centre of a large village. Classic Cornish pattern plan of three aisles with tall west tower. Granite and slate roofed mostly C15. High level stonework needs repair and some roofs need reslating. Rainwater goods need repair.

Contact: Chris Miners 0117 975 1355

© Historic England

© HE staff copyright



SITE NAME:	Church of St Wyllow, Lanteglos
DESIGNATION:	Listed Place of Worship grade I
CONDITION:	Poor
PRIORITY CATEGORY:	C (C)
OWNER TYPE:	Religious organisation
LIST ENTRY NUMBER:	1312492

Large rural church. Traces of Norman work in tower arches and in south doorway. Church reconstructed at end of C14 with tower, nave and north arcade. South arcade circa C15. Porch possibly rebuilt in C17. Church restored by EH Sedding in 1904-5. Rubblestone with granite dressings. Slate roof with nave and chancel in one under continuous roof. North and south aisles continue to west end of chancel. There is on-going movement and distress in the east wall of the north aisle.

Contact: Chris Miners 0117 975 1355

all the same	-	
4	0	
	4	
		-

SITE NAME:	Church of St Stephen, St Stephen's Hill, Launceston
DESIGNATION:	Listed Place of Worship grade I, CA
CONDITION:	Poor
PRIORITY CATEGORY:	B (B)
OWNER TYPE:	Religious organisation
LIST ENTRY NUMBER:	1297830

Large urban parish church and the mother church for Launceston. Norman core with many additions finishing with the C16 tower. Restored 1883. Granite ashlar tower and outer walls to the west and south, the rest slatestone rubble with granite or greenstone dressings. The roof leaks and needs extensive renewal and repair. A Covid Recovery Grant has been given which has developed a repair program.

© Historic England

© Historic England



SITE NAME:	Church of St Martin, Lewannick
DESIGNATION:	Listed Place of Worship grade II*
CONDITION:	Poor
PRIORITY CATEGORY:	A (A)
OWNER TYPE:	Religious organisation
LIST ENTRY NUMBER:	1277508

Small parish church with tall tower. Plan of three parallel aisles with opposing north and south gabled porches and a west tower. Mostly granite ashlar with slate roofs. Extensively rebuilt late C19. The tower has serious faults at high level on the north side. The bell opening and the parapet above have serious structural faults. A crack on the projecting stair turret appears to be active. The roof also needs repair

Contact: Chris Miners 0117 975 1355

Contact: Chris Miners 0117 975 1355

*	į.	Hand
		11
		NA.
		28

© Historic	England

SITE NAME:	Church of St Martin by Looe, Looe
DESIGNATION:	Listed Place of Worship grade I
CONDITION:	Poor
PRIORITY CATEGORY:	C (C)
OWNER TYPE:	Religious organisation
LIST ENTRY NUMBER:	1282854

Large two aisled church with tall west tower, south transept and north aisle. Structural problems with roof structure reported with major movement across the east end of the nave by the south transept. Although largely historic it is now showing signs of fresh movement with plaster falls. A scheme of emergency repairs is proposed with Historic England grant support.

Contact: Chris Miners 0117 975 1355

PRIORITY CATEGORIES

- A Immediate risk of further rapid deterioration or loss of fabric; no solution agreed.
- solution agreed.

 Immediate risk of further rapid deterioration or loss of fabric; solution agreed but not yet implemented.
- C Slow decay; no solution agreed.
- D Slow decay; solution agreed but F not yet implemented.
- E Under repair or in fair to good repair, but no user identified; or under threat of vacancy with no obvious new user (applicable only to buildings capable of beneficial use).
- Repair scheme in progress and (where applicable) end use or user identified; or functionally redundant buildings with new use agreed but not yet implemented.

Last year's priority category is shown in brackets (otherwise, New Entry is noted).

ABBREVIATIONS CA Conservation Area LB Listed Building LPA Local Planning Authority NP National Park RPG Registered Park and Garden SM Scheduled Monument UA Unitary Authority WHS World Heritage Site



SITE NAME:	Church of St Denis, North Tamerton
DESIGNATION:	Listed Place of Worship grade I
CONDITION:	Poor
PRIORITY CATEGORY:	C (C)
OWNER TYPE:	Religious organisation
LIST ENTRY NUMBER:	1142437

A parish church set in a hillside churchyard. Plan of twin aisles with south porch, north vestry and west tower. Early C15 with C19 north vestry added in 1875 restoration. Rubble stone with granite dressings, complete ashlar tower and porch. Cornish slate roofs, some pitches rag slate. The rainwater goods are in poor condition and the slate roofs have slipped with fractured slates needing replacement.

Contact: Chris Miners 0117 975 1355

© Historic England



SITE NAME:	Mousehole Methodist Church, Chapel Street, Penzance
DESIGNATION:	Listed Place of Worship grade II*, CA
CONDITION:	Poor
PRIORITY CATEGORY:	C (New entry)
OWNER TYPE:	Religious organisation
LIST ENTRY NUMBER:	1115115

Nonconformist (Wesleyan) chapel in a tightly packed fishing village. Founded 1784, altered in the C19 and early C20. Unpainted rendered rubble walls with unpainted rendered walls and slate roof. Four bay plan with entrance front to north and entrance hall flanked by staircases. Complete interior of c1834. Complete set of seating with grained box pews and horseshoe gallery. Severe dry rot outbreak affecting most of the ground floor has necessitated the temporary closure of the chapel.

Contact: Chris Miners 0117 975 1355

© Historic England



OWNER TYPE:

© Eric Berry

SITE NAME: Ponsanooth Methodist Church, including forecourt walls, steps and gate piers, Chapel Hill, Ponsanooth Listed Place of Worship grade DESIGNATION: II*, WHS CONDITION: Good PRIORITY CATEGORY: C (C)

Large Methodist chapel with intact horseshoe galleried interior, along with early pews. Congregation has moved to newly refurbished associated hall and chapel is no longer used. They are in discussion with Historic England about reuse of the chapel for associated community uses.

1159101 LIST ENTRY NUMBER:

Religious organisation

Contact: Catherine Marlow 0117 975 0732



SITE NAME:	Church of St Sampson, South Hill
DESIGNATION:	Listed Place of Worship grade I
CONDITION:	Poor
PRIORITY CATEGORY:	D (D)
OWNER TYPE:	Religious organisation
LIST ENTRY NUMBER:	1140786

Grade I listed large rural church with circa 1331 and C15 south aisle and upper west tower stages. The church requires significant repairs to its lath and plaster ceiling, pieces of which periodically fall causing damage and potentially danger to users. Other repairs needed to window tracery.

Contact: Chris Miners 0117 975 1355

© Historic England

© Historic England

SITE NAME:	Methodist Chuch (former Wesleyan Chapel), Chapel Road, St. Just
DESIGNATION:	Listed Place of Worship grade II*, CA, WHS
CONDITION:	Poor
PRIORITY CATEGORY:	C (C)
OWNER TYPE:	Religious organisation
LIST ENTRY NUMBER:	1143291

Large and prominent chapel at the edge of the small town of St Just. Granite walled with slate roof. Generally plain with large multi-paned arch headed windows but with a grand portico on the street front. Complete galleried interior. Serious rain ingress is affecting the interior especially around the organ chamber at the back end, together with falls of gutters. Some repairs to this area have now taken place. Coastal Revival Fund grant has been announced for the regeneration of the chapel.

Contact: Chris Miners 0117 975 1355

PRIORITY CATEGORIES

- Immediate risk of further rapid deterioration or loss of fabric; no
- solution agreed. Immediate risk of further rapid deterioration or loss of fabric; solution agreed but not yet implemented.
- Slow decay; no solution agreed.
- Slow decay; solution agreed but F not yet implemented.
- Under repair or in fair to good repair, but no user identified; or under threat of vacancy with no obvious new user (applicable only to buildings capable of beneficial
- Repair scheme in progress and (where applicable) end use or user identified; or functionally redundant buildings with new use agreed but not yet implemented.

Last year's priority category is shown in brackets (otherwise. New Entry is noted).

ABBREVIATIONS Conservation Area Listed Building Local Planning Authority National Park I PA ΝP Registered Park and Garden Scheduled Monument RPG Unitary Authority World Heritage Site



SITE NAME:	Church of St Pynnochus, St. Pinnock
DESIGNATION:	Listed Place of Worship grade I
CONDITION:	Poor
PRIORITY CATEGORY:	D (D)
OWNER TYPE:	Unknown
LIST ENTRY NUMBER:	1140308

Small parish church. Norman cruciform origins with C15 north aisle and nave rebuilds, the tower of C14, C16 south porch. Coursed rubble with granite dressings. Cornish slated roofs with some slates slipped. Damp tower with much vegetation growth and problem downpipe on the north side. The church is closed for worship and it is reported as having been sold to a Community Interest Company. Consent has been granted for works of internal reordering.

Contact: Chris Miners 0117 975 1355

Contact: Chris Miners 0117 975 1355

Contact: Chris Miners 0117 975 1355

Contact: Catherine Marlow 0117 975 0732

© Historic England

	,
	ı
0 0 0	•
3 47 11 11 11	1
	,

SITE NAME:	Church of St Cuby, Tregony with Cuby
DESIGNATION:	Listed Place of Worship grade I, CA
CONDITION:	Poor
PRIORITY CATEGORY:	C (C)
OWNER TYPE:	Religious organisation
LIST ENTRY NUMBER:	1291868

Small parish church. The tower is C14, of slate. The rest of the church is of rubble with granite dressings and has medieval origins but mostly displays the 1828 rebuilding with the 1899 St Aubyn restoration. Cornish slate roofs. The church is in fair condition overall but the tower has major problems with its drainage resulting in a wet north wall with harmful excessive vegetation growth.

© Historic England

Church of St Gregory,
Treneglos

DESIGNATION: Listed Place of Worship grade II*

CONDITION: Fair

PRIORITY CATEGORY: F (F)

OWNER TYPE: Religious organisation

LIST ENTRY NUMBER: 1310214

Small parish church high on the North Cornish plateau. Two aisles and a high west tower are from the C15, heavily restored 1858. Tower rebuilt 1871. A Listed Places of Worship Roof Repair Grant was awarded in 2016 for roof and rainwater repairs. However the outer roof slopes and the timber floor of the tower still need urgent repair.

© Historic England



SITE NAME:	Church of St Nicholas, Tresmeer
DESIGNATION:	Listed Place of Worship grade II*
CONDITION:	Fair
PRIORITY CATEGORY:	D (D)
OWNER TYPE:	Religious organisation
LIST ENTRY NUMBER:	1161299

Village church with C15 two-stage tower and C19 rebuilt nave. Surrounding church yard. Interior contains Norman font. This church is closed and is being prepared for disposal to new owner by the Church of England.

© Historic England



SITE NAME:	Church of St Werburgh, Warbstow
DESIGNATION:	Listed Place of Worship grade II*
CONDITION:	Poor
PRIORITY CATEGORY:	C (C)
OWNER TYPE:	Religious organisation
LIST ENTRY NUMBER:	1161531

Small parish church. Nave and chancel of Norman origin and of rubblestone, coursed slate tower and granite ashlar north aisle added in C15 and north porch in 1601. Restored 1861. Cornish slate roofs which have slipped slates, especially the porch. The rainwater system needs overhauling.

© Historic England

Contact: Chris Miners 0117 975 1355

PRIORITY CATEGORIES

- A Immediate risk of further rapid deterioration or loss of fabric; no solution agreed.
- solution agreed.

 B Immediate risk of further rapid deterioration or loss of fabric; solution agreed but not yet implemented.
- C Slow decay; no solution agreed.
- Slow decay; solution agreed but F not yet implemented.

 F. Under repair or in fair to good.
- E Under repair or in fair to good repair, but no user identified; or under threat of vacancy with no obvious new user (applicable only to buildings capable of beneficial use).
- Repair scheme in progress and (where applicable) end use or user identified; or functionally redundant buildings with new use agreed but not yet implemented.

Last year's priority category is shown in brackets (otherwise, New Entry is noted).

ABBREVIATIONS CA Conservation Area LB Listed Building LPA Local Planning Authority NP National Park RPG Registered Park and Garden SM Scheduled Monument UA Unitary Authority WHS World Heritage Site



SITE NAME:	Parish Church of St Anne, Whitstone Head, Whitstone
DESIGNATION:	Listed Place of Worship grade I
CONDITION:	Poor
PRIORITY CATEGORY:	C (C)
OWNER TYPE:	Religious organisation
LIST ENTRY NUMBER:	1142426

Large parish church with a C13 core with C15 upper tower and three-aisle plan. The porch and the chancel originate from the 1882 restoration. Mostly slatestone rubble with granite dressings. Cornish slate roofs. In fair condition overall but very bad damp in the tower due to a leaking downpipe on the north side. Unguttered pitches on the north and south eaves. Slates are starting to slip from the roof pitches.

Contact: Chris Miners 0117 975 1355

© Historic England

SITE NAME:	Deserted medieval settlement and field system vectors post-medieval farmhouse north west of Tresible	with incorporated pre et Farm, Altarnun	historic settlement and field system a
DESIGNATION:	Scheduled Monument	LIST ENTRY NUMBER:	1007775
CONDITION:	Generally unsatisfactory with major localised problems	TREND:	Declining
PRINCIPAL VULNERABILITY:	Scrub/tree growth	NEW ENTRY?:	No
OWNER TYPE:	Private	CONTACT:	Ann Preston-Jones 07917 642388
SITE NAME:	Prehistoric coaxial field system, incorporated an medieval settlement on Fox Tor and Treburlanc		, stone setting, linear boundaries and
DESIGNATION:	Scheduled Monument	LIST ENTRY NUMBER:	1008245
CONDITION:	Generally unsatisfactory with major localised problems	TREND:	Declining
PRINCIPAL VULNERABILITY:	Stock erosion - extensive	NEW ENTRY?:	No
OWNER TYPE:	Private, multiple owners	CONTACT:	Ann Preston-Jones 07917 642388
SITE NAME:	Prehistoric irregular field system and hut circle s deserted settlement south east of Tresibbet Far	settlement with adjace m, Altarnun	ent medieval regular field system and
DESIGNATION:	Scheduled Monument	LIST ENTRY NUMBER:	1007776
CONDITION:	Generally unsatisfactory with major localised problems	TREND:	Stable
PRINCIPAL VULNERABILITY:	Scrub/tree growth	NEW ENTRY?:	No
OWNER TYPE:	Private, multiple owners	CONTACT:	Ann Preston-Jones 07917 642388
SITE NAME:	Prehistoric stone alignment 1 kilometre SSE of E	astmoorgate, Altarnu	n
DESIGNATION:	Scheduled Monument	LIST ENTRY NUMBER:	1012228
CONDITION:	Generally unsatisfactory with major localised problems	TREND:	Declining
PRINCIPAL VULNERABILITY:	Stock erosion - moderate	NEW ENTRY?:	No
OWNER TYPE:	Mixed, multiple owners	CONTACT:	Ann Preston-Jones 07917 642388
SITE NAME:	Nine Stones stone circle 1.03 kilometres NNW	of Bowhayland Farm,	Altarnun / North Hill
DESIGNATION:	Scheduled Monument	LIST ENTRY NUMBER:	1008631
CONDITION:	Generally unsatisfactory with major localised problems	TREND:	Declining
PRINCIPAL VULNERABILITY:	Stock erosion - extensive	NEW ENTRY?:	No
OWNER TYPE:	Private, multiple owners	CONTACT:	Ann Preston-Jones 07917 642388

PRIORITY CATEGORIES

- Immediate risk of further rapid deterioration or loss of fabric; no
- solution agreed. Immediate risk of further rapid deterioration or loss of fabric; solution agreed but not yet implemented.
- C Slow decay; no solution agreed.
- D Slow decay; solution agreed but F not yet implemented.
- Under repair or in fair to good repair, but no user identified; or under threat of vacancy with no obvious new user (applicable only to buildings capable of beneficial
- Repair scheme in progress and (where applicable) end use or user identified; or functionally redundant buildings with new use agreed but not yet implemented.

Last year's priority category is shown in brackets (otherwise, New Entry is noted).

ABBREVIATIONS

Conservation Area Listed Building Local Planning Authority National Park LPA NP RPG Registered Park and Garden Scheduled Monument UA Unitary Authority
WHS World Heritage Site

SITE NAME:	Scraesdon Fort, Antony		
DESIGNATION:	Scheduled Monument and Listed Building grade II	LIST ENTRY NUMBER:	1004347 and 1140707
CONDITION:	Generally satisfactory but with significant localised problems	TREND:	Improving
PRINCIPAL VULNERABILITY:	Scrub/tree growth	NEW ENTRY?:	No
OWNER TYPE:	Government or agency	CONTACT:	Matthew Knight 01179 750675
SITE NAME:	Hut circle group and enclosure north east of Carw	en, Blisland	
DESIGNATION:	Scheduled Monument	LIST ENTRY NUMBER:	1004659
CONDITION:	Extensive significant problems	TREND:	Declining
PRINCIPAL VULNERABILITY:	Scrub/tree growth	NEW ENTRY?:	No
OWNER TYPE:	Private	CONTACT:	Ann Preston-Jones 07917 642388
SITE NAME:	Group of round barrows south of Penadlake, Brad	dock	
DESIGNATION:	Scheduled Monument	LIST ENTRY NUMBER:	1004436
CONDITION:	Generally satisfactory but with significant localised problems	TREND:	Improving
PRINCIPAL VULNERABILITY:	Animal burrowing - Badger - moderate	NEW ENTRY?:	No
OWNER TYPE:	Commercial company	CONTACT:	Ann Preston-Jones 07917 642388
SITE NAME:	Round barrow 310 yards (280 metres) south of Ki	lmansag, Braddock	/ St. Pinnock
DESIGNATION:	Scheduled Monument	LIST ENTRY NUMBER:	1004434
CONDITION:	Generally satisfactory but with significant localised problems	TREND:	Declining
PRINCIPAL VULNERABILITY:	Scrub/tree growth	NEW ENTRY?:	No
OWNER TYPE:	Private, multiple owners	CONTACT:	Ann Preston-Jones 07917 642388
SITE NAME:	Two round barrows north west of Middle Taphous	se, Braddock / St. F	innock
DESIGNATION:	Scheduled Monument	LIST ENTRY NUMBER:	1003077
CONDITION:	Generally unsatisfactory with major localised problems	TREND:	Declining
PRINCIPAL VULNERABILITY:	Arable ploughing	NEW ENTRY?:	No
OWNER TYPE:	Private, multiple owners	CONTACT:	Ann Preston-Jones 07917 642388
SITE NAME:	Binhamy moat 500 yards (460 metres) west of Binl	namy Farm, Bude-S	tratton
DESIGNATION:	Scheduled Monument	LIST ENTRY NUMBER:	1004655
CONDITION:	Generally unsatisfactory with major localised problems	TREND:	Declining
PRINCIPAL VULNERABILITY:	Permitted development	NEW ENTRY?:	No
OWNER TYPE:	Private, multiple owners	CONTACT:	Ann Preston-Jones 07917 642388
SITE NAME:	Gunnislake Clitters copper, tin, arsenic and wolfra	m mine, Calstock	
DESIGNATION:	Scheduled Monument, LB grade II, WHS	LIST ENTRY NUMBER:	1017088
CONDITION:	Generally unsatisfactory with major localised problems	TREND:	Declining
PRINCIPAL VULNERABILITY:	Scrub/tree growth	NEW ENTRY?:	No
OWNER TYPE:	Mixed, multiple owners	CONTACT:	Ann Preston-Jones 07917 642388

- Immediate risk of further rapid deterioration or loss of fabric; no
- deterioration or loss of labric; is solution agreed. Immediate risk of further rapid deterioration or loss of fabric; solution agreed but not yet implemented.
- C Slow decay; no solution agreed.
- D Slow decay; solution agreed but not yet implemented.

 E Under repair or in fair to good repair, but no user identified; or under threat of vacancy with no obvious new user (applicable only to buildings capable of beneficial use) use).

Repair scheme in progress and (where applicable) end use or user identified; or functionally redundant buildings with new use agreed but not yet implemented.

NOTE Last year's priority category is shown in brackets (otherwise, New Entry is noted).

ABBREVIATIONS

SITE NAME:	Okeltor C19 arsenic, copper and tin mine, Calstoo	:k	
DESIGNATION:	Scheduled Monument, LB grade II, WHS	LIST ENTRY NUMBER:	1019440
CONDITION:	Generally unsatisfactory with major localised problems	TREND:	Declining
PRINCIPAL VULNERABILITY:	Permitted development	NEW ENTRY?:	No
OWNER TYPE:	Private	CONTACT:	Ann Preston-Jones 07917 642388
SITE NAME:	Prince of Wales Mine at Harrowbarrow, Calstock		
DESIGNATION:	Scheduled Monument, WHS	LIST ENTRY NUMBER:	1021411
CONDITION:	Extensive significant problems	TREND:	Declining
PRINCIPAL VULNERABILITY:	Vandalism	NEW ENTRY?:	No
OWNER TYPE:	Crown	CONTACT:	Ann Preston-Jones 07917 642388
ITE NAME:	Tamar Canal, Gunnislake, Calstock		
DESIGNATION:	Scheduled Monument, WHS	LIST ENTRY NUMBER:	1007302
CONDITION:	Generally satisfactory but with significant localised problems	TREND:	Declining
PRINCIPAL VULNERABILITY:	Deterioration - in need of management	NEW ENTRY?:	No
OWNER TYPE:	Private, multiple owners	CONTACT:	Ann Preston-Jones 07917 642388
ITE NAME:	The remains of the Chapel of St la and adjacent ce	II, Camborne	
DESIGNATION:	Scheduled Monument, WHS	LIST ENTRY NUMBER:	1441204
CONDITION:	Generally satisfactory but with significant localised problems	TREND:	Declining
PRINCIPAL VULNERABILITY:	Scrub/tree growth	NEW ENTRY?:	No
OWNER TYPE:	Private	CONTACT:	Ann Preston-Jones 07917 642388
SITE NAME:	Council Barrow, Cardinham		
DESIGNATION:	Scheduled Monument	LIST ENTRY NUMBER:	1004476
CONDITION:	Generally unsatisfactory with major localised problems	TREND:	Declining
PRINCIPAL VULNERABILITY:	Scrub/tree growth	NEW ENTRY?:	No
OWNER TYPE:	Private	CONTACT:	Ann Preston-Jones 07917 642388
SITE NAME:	Carn Brea Castle, Carn Brea		
DESIGNATION:	Scheduled Monument, 2 LBs, CA, WHS	LIST ENTRY NUMBER:	1006704
CONDITION:	Generally unsatisfactory with major localised problems	TREND:	Stable
PRINCIPAL VULNERABILITY:	Scrub/tree growth	NEW ENTRY?:	No
OWNER TYPE:	Local authority	CONTACT:	Ann Preston-Jones 07917 642388
SITE NAME:	Wheal Busy, Chacewater		
DESIGNATION:	Scheduled Monument, LB grade II, WHS	LIST ENTRY NUMBER:	1021392
CONDITION:	Generally unsatisfactory with major localised problems	TREND:	Declining
PRINCIPAL VULNERABILITY:	Deterioration - in need of management	NEW ENTRY?:	No
OWNER TYPE:	Private	CONTACT:	Ann Preston-Jones 07917 642388

- Immediate risk of further rapid deterioration or loss of fabric; no
- B Immediate risk of further rapid deterioration or loss of fabric; solution agreed but not yet implemented.

 C Slow decay; no solution agreed.

- D Slow decay; solution agreed but not yet implemented.

 E Under repair or in fair to good repair, but no user identified; or under threat of vacancy with no obvious new user (applicable only to buildings capable of beneficial use) use).

Repair scheme in progress and (where applicable) end use or user identified; or functionally redundant buildings with new use agreed but not yet implemented.

NOTE Last year's priority category is shown in brackets (otherwise, New Entry is noted).

ABBREVIATIONS

SITE NAME:	Melangoose camp, Colan		
DESIGNATION:	Scheduled Monument	LIST ENTRY NUMBER:	1004426
CONDITION:	Generally unsatisfactory with major localised problems	TREND:	Declining
PRINCIPAL VULNERABILITY:	Scrub/tree growth	NEW ENTRY?:	No
OWNER TYPE:	Mixed, multiple owners	CONTACT:	Ann Preston-Jones 07917 642388
SITE NAME:	Three crosses at Clowance, Crowan		
DESIGNATION:	Scheduled Monument, 3 LBs, WHS	LIST ENTRY NUMBER:	1006657
CONDITION:	Generally unsatisfactory with major localised problems	TREND:	Declining
PRINCIPAL VULNERABILITY:	Collapse	NEW ENTRY?:	Yes
OWNER TYPE:	Private	CONTACT:	Ann Preston-Jones 07917 642388
SITE NAME:	Round at Lower Treloskan, Cury		
DESIGNATION:	Scheduled Monument	LIST ENTRY NUMBER:	1004267
CONDITION:	Generally unsatisfactory with major localised problems	TREND:	Declining
PRINCIPAL VULNERABILITY:	Arable ploughing	NEW ENTRY?:	No
OWNER TYPE:	Private	CONTACT:	Ann Preston-Jones 07917 642388
SITE NAME:	Killibury Castle later prehistoric hillfort, Egloshayle	/ St. Kew	
DESIGNATION:	Scheduled Monument	LIST ENTRY NUMBER:	1010439
CONDITION:	Extensive significant problems	TREND:	Declining
PRINCIPAL VULNERABILITY:	Deterioration - in need of management	NEW ENTRY?:	No
OWNER TYPE:	Commercial company	CONTACT:	Ann Preston-Jones 07917 642388
SITE NAME:	Pendennis peninsula fortifications surrounding the	castle, Falmouth	
DESIGNATION:	Scheduled Monument, 6 LBs, part in CA	LIST ENTRY NUMBER:	1012134
CONDITION:	Generally unsatisfactory with major localised problems	TREND:	Declining
PRINCIPAL VULNERABILITY:	Coastal erosion	NEW ENTRY?:	Yes
OWNER TYPE:	Local authority	CONTACT:	Ann Preston-Jones 07917 642388
SITE NAME:	Jewish and Congregationalist cemeteries at Ponsha	rden, Falmouth / Pe	enryn
DESIGNATION:	Scheduled Monument	LIST ENTRY NUMBER:	1020815
CONDITION:	Generally satisfactory but with significant localised problems	TREND:	Improving
PRINCIPAL VULNERABILITY:	Vandalism	NEW ENTRY?:	No
OWNER TYPE:	Mixed, multiple owners	CONTACT:	Ann Preston-Jones 07917 642388
SITE NAME:	An early Christian memorial stone 380 metres sou	th east of Worthy	vale Manor, Forrabury and Minster
DESIGNATION:	Scheduled Monument	LIST ENTRY NUMBER:	1018701
CONDITION:	Generally unsatisfactory with major localised problems	TREND:	Declining
PRINCIPAL VULNERABILITY:	Flooding	NEW ENTRY?:	No
OWNER TYPE:	Private	CONTACT:	Ann Preston-Jones 07917 642388

- Immediate risk of further rapid deterioration or loss of fabric; no
- B Immediate risk of further rapid deterioration or loss of fabric; solution agreed but not yet implemented.

 C Slow decay; no solution agreed.

- D Slow decay; solution agreed but not yet implemented.

 E Under repair or in fair to good repair, but no user identified; or under threat of vacancy with no obvious new user (applicable only to buildings capable of beneficial use) use).

Repair scheme in progress and (where applicable) end use or user identified; or functionally redundant buildings with new use agreed but not yet implemented.

NOTE Last year's priority category is shown in brackets (otherwise, New Entry is noted).

ABBREVIATIONS

SITE NAME:	Castle Pencaire hillfort, two rounds and a field sy	rstem, Tregonning Hi	II, Germoe / Breage
DESIGNATION:	Scheduled Monument, LB grade II, CA, WHS	LIST ENTRY NUMBER:	1007293
CONDITION:	Generally unsatisfactory with major localised problems	TREND:	Declining
PRINCIPAL VULNERABILITY:	Scrub/tree growth	NEW ENTRY?:	No
OWNER TYPE:	Private	CONTACT:	Ann Preston-Jones 07917 642388
SITE NAME:	Dingerein Castle small multivallate hillfort and an	nexe, 240 metres no	rth west of Curgurrel Farm, Gerran
DESIGNATION:	Scheduled Monument	LIST ENTRY NUMBER:	1019742
CONDITION:	Generally unsatisfactory with major localised problems	TREND:	Improving
PRINCIPAL VULNERABILITY:	Animal burrowing - extensive	NEW ENTRY?:	No
OWNER TYPE:	Private	CONTACT:	Ann Preston-Jones 07917 642388
SITE NAME:	Group of round barrows north of Hayle Kimbro	Pool, Grade-Ruan / 1	Mullion
DESIGNATION:	Scheduled Monument	LIST ENTRY NUMBER:	1003082
CONDITION:	Generally unsatisfactory with major localised problems	TREND:	Declining
PRINCIPAL VULNERABILITY:	Scrub/tree growth	NEW ENTRY?:	No
OWNER TYPE:	Private	CONTACT:	Ann Preston-Jones 07917 642388
SITE NAME:	Cliff castle west of Gunwalloe Church, Gunwallo	e	
DESIGNATION:	Scheduled Monument	LIST ENTRY NUMBER:	1004265
CONDITION:	Generally unsatisfactory with major localised problems	TREND:	Declining
PRINCIPAL VULNERABILITY:	Coastal erosion	NEW ENTRY?:	No
OWNER TYPE:	Charity (heritage)	CONTACT:	Ann Preston-Jones 07917 642388
SITE NAME:	Grambla Roman camp, Gweek		
DESIGNATION:	Scheduled Monument	LIST ENTRY NUMBER:	1003078
CONDITION:	Extensive significant problems	TREND:	Declining
PRINCIPAL VULNERABILITY:	Stock erosion - moderate	NEW ENTRY?:	No
OWNER TYPE:	Commercial company	CONTACT:	Ann Preston-Jones 07917 642388
SITE NAME:	Round barrow 20 yards (18 metres) north west	of Tolvan Cross, Gw	eek
DESIGNATION:	Scheduled Monument	LIST ENTRY NUMBER:	1004269
CONDITION:	Generally unsatisfactory with major localised problems	TREND:	Declining
PRINCIPAL VULNERABILITY:	Arable ploughing	NEW ENTRY?:	No
OWNER TYPE:	Private	CONTACT:	Ann Preston-Jones 07917 642388
SITE NAME:	Rectangular camp south west of Trevarnon Rour	nd, Gwinear-Gwithian	1
DESIGNATION:	Scheduled Monument	LIST ENTRY NUMBER:	1004468
CONDITION:	Generally unsatisfactory with major localised problems	TREND:	Declining
PRINCIPAL VULNERABILITY:	Arable ploughing	NEW ENTRY?:	No
OWNER TYPE:	Commercial company	CONTACT:	Ann Preston-Jones 07917 642388
5 TT LETT TO LETT	Commercial company		7 WIII 1 Testori Jones 07717 0 12500

- Immediate risk of further rapid deterioration or loss of fabric; no
- B Immediate risk of further rapid deterioration or loss of fabric; solution agreed but not yet implemented.

 C Slow decay; no solution agreed.

- D Slow decay; solution agreed but not yet implemented.

 E Under repair or in fair to good repair, but no user identified; or under threat of vacancy with no obvious new user (applicable only to buildings capable of beneficial use) use).

Repair scheme in progress and (where applicable) end use or user identified; or functionally redundant buildings with new use agreed but not yet implemented.

NOTE Last year's priority category is shown in brackets (otherwise, New Entry is noted).

ABBREVIATIONS

SITE NAME:	Roseworthy Arsenic Works, 700 metres west of C	Cornhill Farm, Gwin	near-Gwithian
DESIGNATION:	Scheduled Monument	LIST ENTRY NUMBER:	1021418
CONDITION:	Generally unsatisfactory with major localised problems	TREND:	Declining
PRINCIPAL VULNERABILITY:	Collapse	NEW ENTRY?:	No
OWNER TYPE:	Private, multiple owners	CONTACT:	Ann Preston-Jones 07917 642388
SITE NAME:	Castle Kayle (earthwork), Phillack, Hayle		
DESIGNATION:	Scheduled Monument	LIST ENTRY NUMBER:	1006688
CONDITION:	Extensive significant problems	TREND:	Declining
PRINCIPAL VULNERABILITY:	Permitted development	NEW ENTRY?:	No
OWNER TYPE:	Private, multiple owners	CONTACT:	Ann Preston-Jones 07917 642388
SITE NAME:	Carvannel cliff castle, Illogan		
DESIGNATION:	Scheduled Monument	LIST ENTRY NUMBER:	1004390
CONDITION:	Generally unsatisfactory with major localised problems	TREND:	Stable
PRINCIPAL VULNERABILITY:	Coastal erosion	NEW ENTRY?:	No
OWNER TYPE:	Charity (heritage)	CONTACT:	Ann Preston-Jones 07917 642388
SITE NAME:	'Headon Barrow' near Headon Cross, Jacobstow		
designation:	Scheduled Monument	LIST ENTRY NUMBER:	1005434
CONDITION:	Generally unsatisfactory with major localised problems	TREND:	Declining
PRINCIPAL VULNERABILITY:	Scrub/tree growth	NEW ENTRY?:	No
OWNER TYPE:	Private	CONTACT:	Ann Preston-Jones 07917 642388
SITE NAME:	Round barrow 650 metres east of Carrine, Kea		
DESIGNATION:	Scheduled Monument	LIST ENTRY NUMBER:	1019086
CONDITION:	Generally unsatisfactory with major localised problems	TREND:	Stable
PRINCIPAL VULNERABILITY:	Scrub/tree growth	NEW ENTRY?:	No
OWNER TYPE:	Mixed, multiple owners	CONTACT:	Ann Preston-Jones 07917 642388
SITE NAME:	The Castles, Kilkhampton		
DESIGNATION:	Scheduled Monument	LIST ENTRY NUMBER:	1003079
CONDITION:	Generally satisfactory but with significant localised problems	TREND:	Improving
PRINCIPAL VULNERABILITY:	Scrub/tree growth	NEW ENTRY?:	No
OWNER TYPE:	Charity (heritage)	CONTACT:	Ann Preston-Jones 07917 642388
SITE NAME:	Five bowl barrows 480 metres and 510 metres nor	th of Hendra Farm	, Ladock
DESIGNATION:	Scheduled Monument	LIST ENTRY NUMBER:	1019021
CONDITION:	Generally unsatisfactory with major localised problems	TREND:	Stable
PRINCIPAL VULNERABILITY:	Scrub/tree growth	NEW ENTRY?:	No
OVA/NIED TYDE	Private	CONTACT:	Ann Preston-Jones 07917 642388
OWNER TYPE:	rnvale		Alli i restori-jories 07717 042300

- Immediate risk of further rapid deterioration or loss of fabric; no
- solution agreed.
 Immediate risk of further rapid deterioration or loss of fabric; solution agreed but not yet implemented.
- C Slow decay; no solution agreed.
- D Slow decay; solution agreed but not yet implemented.

 E Under repair or in fair to good repair, but no user identified; or under threat of vacancy with no obvious new user (applicable only to buildings capable of beneficial use) use).

Repair scheme in progress and (where applicable) end use or user identified; or functionally redundant buildings with new use agreed but not yet implemented.

NOTE Last year's priority category is shown in brackets (otherwise, New Entry is noted).

ABBREVIATIONS

SITE NAME:	Round and annexe 720 metres WSW of Tregear,	Ladock	
designation:	Scheduled Monument	LIST ENTRY NUMBER:	1020179
CONDITION:	Generally unsatisfactory with major localised problems	TREND:	Declining
PRINCIPAL VULNERABILITY:	Arable ploughing	NEW ENTRY?:	No
OWNER TYPE:	Private	CONTACT:	Ann Preston-Jones 07917 642388
SITE NAME:	Earlier prehistoric hillfort, two cairns, medieval po transhumance huts on Stowe's Hill, Linkinhorne	und and adjacent pr	rehistoric field systems, hut circles an
designation:	Scheduled Monument, CA, WHS	LIST ENTRY NUMBER:	1012352
CONDITION:	Generally satisfactory but with significant localised problems	TREND:	Declining
PRINCIPAL VULNERABILITY:	Plant growth	NEW ENTRY?:	No
OWNER TYPE:	Crown	CONTACT:	Ann Preston-Jones 07917 642388
SITE NAME:	Early medieval transhumance hut 740 metres west	of Blackcoombe Fa	ırm, Linkinhorne
DESIGNATION:	Scheduled Monument	LIST ENTRY NUMBER:	1011899
CONDITION:	Generally unsatisfactory with major localised problems	TREND:	Declining
PRINCIPAL VULNERABILITY:	Plant growth	NEW ENTRY?:	No
OWNER TYPE:	Crown	CONTACT:	Ann Preston-Jones 07917 642388
SITE NAME:	Prehistoric funerary cist 1.275 kilometres north w	est of Wardbrook I	Farm, Linkinhorne
DESIGNATION:	Scheduled Monument	LIST ENTRY NUMBER:	1012043
CONDITION:	Generally unsatisfactory with major localised problems	TREND:	Declining
PRINCIPAL VULNERABILITY:	Flooding	NEW ENTRY?:	No
OWNER TYPE:	Crown	CONTACT:	Ann Preston-Jones 07917 642388
SITE NAME:	Two adjacent transhumance huts on Caradon Hill,	450 metres north	of East Caradon Farm, Linkinhorne
DESIGNATION:	Scheduled Monument, CA, WHS	LIST ENTRY NUMBER:	1011900
CONDITION:	Generally unsatisfactory with major localised problems	TREND:	Declining
PRINCIPAL VULNERABILITY:	Bracken	NEW ENTRY?:	No
OWNER TYPE:	Private	CONTACT:	Ann Preston-Jones 07917 642388
SITE NAME:	Two cairns, centred 82 metres and 110 metres so	uth west of Carado	n Hill summit, Linkinhorne
DESIGNATION:	Scheduled Monument, CA, WHS	LIST ENTRY NUMBER:	1011810
CONDITION:	Generally satisfactory but with significant localised problems	TREND:	Stable
PRINCIPAL VULNERABILITY:	Bracken	NEW ENTRY?:	No
OWNER TYPE:	Private	CONTACT:	Ann Preston-Jones 07917 642388
SITE NAME:	Neolithic long cairn, prehistoric regular and irregu enclosure 625 metres west of Blackcoombe Farm,	lar aggregate field s Linkinhorne / Nort	ystems, linear boundaries and medied th Hill
DESIGNATION:	Scheduled Monument	LIST ENTRY NUMBER:	1010221
CONDITION:	Generally unsatisfactory with major localised problems	TREND:	Declining
PRINCIPAL VULNERABILITY:	Plant growth	NEW ENTRY?:	No
OWNER TYPE:	Private	CONTACT:	Ann Preston-Jones 07917 642388

- Immediate risk of further rapid deterioration or loss of fabric; no
- B Immediate risk of further rapid deterioration or loss of fabric; solution agreed but not yet implemented.

 C Slow decay; no solution agreed.

- D Slow decay; solution agreed but F not yet implemented.

 E Under repair or in fair to good repair, but no user identified; or under threat of vacancy with no obvious new user (applicable only to buildings capable of beneficial use) use).

Repair scheme in progress and (where applicable) end use or user identified; or functionally redundant buildings with new use agreed but not yet implemented.

NOTE Last year's priority category is shown in brackets (otherwise, New Entry is noted).

ABBREVIATIONS

SITE NAME:	Medieval and post-medieval tin and copper mines worthern slopes of Caradon Hill, Linkinhorne / St.	with medieval field s Cleer	system on the middle and lower
DESIGNATION:	Scheduled Monument, 2 LBs, part in CA, WHS	LIST ENTRY NUMBER:	1020942
CONDITION:	Generally satisfactory but with significant localised problems	TREND:	Declining
PRINCIPAL VULNERABILITY:	Plant growth	NEW ENTRY?:	No
OWNER TYPE:	Private	CONTACT:	Ann Preston-Jones 07917 642388
SITE NAME:	Castle an Dinas, Ludgvan		
DESIGNATION:	Scheduled Monument, LB grade II	LIST ENTRY NUMBER:	1006725
CONDITION:	Generally unsatisfactory with major localised problems	TREND:	Stable
PRINCIPAL VULNERABILITY:	Scrub/tree growth	NEW ENTRY?:	No
OWNER TYPE:	Mixed, multiple owners	CONTACT:	Ann Preston-Jones 07917 642388
SITE NAME:	Round 450 yards (405 metres) north west of Lowe	er Chellew Farm, L	udgvan
DESIGNATION:	Scheduled Monument	LIST ENTRY NUMBER:	1004262
CONDITION:	Extensive significant problems	TREND:	Declining
PRINCIPAL VULNERABILITY:	Vehicle damage/erosion - extensive	NEW ENTRY?:	No
OWNER TYPE:	Private	CONTACT:	Ann Preston-Jones 07917 642388
SITE NAME:	Ancient village and fields at Boswarva Carn, Madro	n	
DESIGNATION:	Scheduled Monument	LIST ENTRY NUMBER:	1004466
CONDITION:	Generally satisfactory but with significant localised problems	TREND:	Improving
PRINCIPAL VULNERABILITY:	Scrub/tree growth	NEW ENTRY?:	No
OWNER TYPE:	Private	CONTACT:	Ann Preston-Jones 07917 642388
SITE NAME:	Round barrow 530 yards (480 metres) north west	of Nancothan Cot	tages, Madron
DESIGNATION:	Scheduled Monument	LIST ENTRY NUMBER:	1004311
CONDITION:	Generally unsatisfactory with major localised problems	TREND:	Unknown
PRINCIPAL VULNERABILITY:	Arable ploughing	NEW ENTRY?:	No
OWNER TYPE:	Commercial company	CONTACT:	Ann Preston-Jones 07917 642388
SITE NAME:	Two barrows south of Zachry's Island, Newquay		
DESIGNATION:	Scheduled Monument	LIST ENTRY NUMBER:	1004461
CONDITION:	Generally satisfactory but with significant localised problems	TREND:	Declining
PRINCIPAL VULNERABILITY:	Coastal erosion	NEW ENTRY?:	No
OWNER TYPE:	Private	CONTACT:	Ann Preston-Jones 07917 642388
SITE NAME:	Courtyard houses north east of Newmill, Madron		
DESIGNATION:	Scheduled Monument	LIST ENTRY NUMBER:	1004356
CONDITION:	Generally unsatisfactory with major localised problems	TREND:	Declining
PRINCIPAL VULNERABILITY:	Scrub/tree growth	NEW ENTRY?:	No
OWNER TYPE:	Private	CONTACT:	Ann Preston-Jones 07917 642388

- Immediate risk of further rapid deterioration or loss of fabric; no
- B Immediate risk of further rapid deterioration or loss of fabric; solution agreed but not yet implemented.

 C Slow decay; no solution agreed.

- D Slow decay; solution agreed but F not yet implemented.

 E Under repair or in fair to good repair, but no user identified; or under threat of vacancy with no obvious new user (applicable only to buildings capable of beneficial use) use).

Repair scheme in progress and (where applicable) end use or user identified; or functionally redundant buildings with new use agreed but not yet implemented.

NOTE Last year's priority category is shown in brackets (otherwise, New Entry is noted).

SITE NAME:	Hut circles with associated field system 400 yards	(360 metres) south	west of Little Higher Bosullow, Madr
DESIGNATION:	Scheduled Monument, WHS	LIST ENTRY NUMBER:	1004316
CONDITION:	Generally unsatisfactory with major localised problems	TREND:	Declining
PRINCIPAL VULNERABILITY:	Scrub/tree growth	NEW ENTRY?:	No
OWNER TYPE:	Private	CONTACT:	Ann Preston-Jones 07917 642388
SITE NAME:	Round 300 yards (270 metres) north east of New	mill, Madron	
DESIGNATION:	Scheduled Monument	LIST ENTRY NUMBER:	1004627
CONDITION:	Generally unsatisfactory with major localised problems	TREND:	Declining
PRINCIPAL VULNERABILITY:	Scrub/tree growth	NEW ENTRY?:	No
OWNER TYPE:	Private	CONTACT:	Ann Preston-Jones 07917 642388
SITE NAME:	Settlement 450 yards (400 metres) north west of	Middle Carnaquidde	en, Madron
DESIGNATION:	Scheduled Monument	LIST ENTRY NUMBER:	1003100
CONDITION:	Extensive significant problems	TREND:	Improving
PRINCIPAL VULNERABILITY:	Scrub/tree growth	NEW ENTRY?:	No
OWNER TYPE:	Private	CONTACT:	Ann Preston-Jones 07917 642388
SITE NAME:	Village settlement north of Bodrifty, Madron		
DESIGNATION:	Scheduled Monument	LIST ENTRY NUMBER:	1004481
CONDITION:	Generally unsatisfactory with major localised problems	TREND:	Declining
PRINCIPAL VULNERABILITY:	Scrub/tree growth	NEW ENTRY?:	No
OWNER TYPE:	Private	CONTACT:	Ann Preston-Jones 07917 642388
SITE NAME:	Barrow 800 yards (730 metres) WNW of Boswen	s Farm, Madron / S	t. Just
DESIGNATION:	Scheduled Monument	LIST ENTRY NUMBER:	1004286
CONDITION:	Generally satisfactory but with significant localised problems	TREND:	Declining
PRINCIPAL VULNERABILITY:	Visitor erosion - moderate	NEW ENTRY?:	No
OWNER TYPE:	Private	CONTACT:	Ann Preston-Jones 07917 642388
SITE NAME:	Cawsand Fort, Maker-with-Rame		
DESIGNATION:	Scheduled Monument, LB grade II	LIST ENTRY NUMBER:	1016102
CONDITION:	Generally satisfactory but with significant localised problems	TREND:	Declining
PRINCIPAL VULNERABILITY:	Development requiring planning permission	NEW ENTRY?:	No
OWNER TYPE:	Mixed, multiple owners	CONTACT:	Ann Preston-Jones 07917 642388
SITE NAME:	Earthwork redoubts Nos. 1, 2 and 3, Maker-with-	Rame	
DESIGNATION:	Scheduled Monument	LIST ENTRY NUMBER:	1004254
CONDITION:	Generally satisfactory but with significant localised problems	TREND:	Declining
PRINCIPAL VULNERABILITY:	Scrub/tree growth	NEW ENTRY?:	No
OWNER TYPE:	Mixed, multiple owners	CONTACT:	Ann Preston-Jones 07917 642388

- Immediate risk of further rapid deterioration or loss of fabric; no
- deterioration or loss of labric; is solution agreed. Immediate risk of further rapid deterioration or loss of fabric; solution agreed but not yet implemented.
- C Slow decay; no solution agreed.
- D Slow decay; solution agreed but F not yet implemented.

 E Under repair or in fair to good repair, but no user identified; or under threat of vacancy with no obvious new user (applicable only to buildings capable of beneficial use) use).

Repair scheme in progress and (where applicable) end use or user identified; or functionally redundant buildings with new use agreed but not yet implemented.

NOTE Last year's priority category is shown in brackets (otherwise, New Entry is noted).

ABBREVIATIONS

SITE NAME:	Grenville Battery 550 yards (500 metres) SSW of N	1aker Farm, Maker	-with-Rame
DESIGNATION:	Scheduled Monument, LB grade II	LIST ENTRY NUMBER:	1003114
CONDITION:	Generally satisfactory but with significant localised problems	TREND:	Improving
PRINCIPAL VULNERABILITY:	Plant growth - General	NEW ENTRY?:	No
OWNER TYPE:	Mixed, multiple owners	CONTACT:	Ann Preston-Jones 07917 642388
SITE NAME:	Incomplete Palmerstonian fort 650 yards (600 metr	es) west of Forder	, Maker-with-Rame
DESIGNATION:	Scheduled Monument	LIST ENTRY NUMBER:	1007299
CONDITION:	Generally satisfactory but with significant localised problems	TREND:	Declining
PRINCIPAL VULNERABILITY:	Stock erosion - localised/limited	NEW ENTRY?:	No
OWNER TYPE:	Private	CONTACT:	Ann Preston-Jones 07917 642388
SITE NAME:	Mount Edgcumbe round barrow, Maker-with-Rame		
DESIGNATION:	Scheduled Monument	LIST ENTRY NUMBER:	1004496
CONDITION:	Generally satisfactory but with significant localised problems	TREND:	Improving
PRINCIPAL VULNERABILITY:	Scrub/tree growth	NEW ENTRY?:	No
OWNER TYPE:	Local authority	CONTACT:	Ann Preston-Jones 07917 642388
SITE NAME:	No. 5 redoubt 450 yards (410 metres) north west	of Maker Farm, Ma	ker-with-Rame
DESIGNATION:	Scheduled Monument, LB grade II	LIST ENTRY NUMBER:	1004255
CONDITION:	Extensive significant problems	TREND:	Declining
PRINCIPAL VULNERABILITY:	Collapse	NEW ENTRY?:	No
OWNER TYPE:	Mixed, multiple owners	CONTACT:	Ann Preston-Jones 07917 642388
SITE NAME:	Hillfort at Blacketon Farm, Menheniot		
DESIGNATION:	Scheduled Monument	LIST ENTRY NUMBER:	1007296
CONDITION:			
CONDITION.	Generally satisfactory but with significant localised problems	TREND:	Declining
		TREND: NEW ENTRY?:	Declining No
PRINCIPAL VULNERABILITY:	problems		-
PRINCIPAL VULNERABILITY: OWNER TYPE:	problems Other	NEW ENTRY: CONTACT:	No Ann Preston-Jones 07917 642388
PRINCIPAL VULNERABILITY: OWNER TYPE: SITE NAME:	problems Other Private	NEW ENTRY: CONTACT:	No Ann Preston-Jones 07917 642388
PRINCIPAL VULNERABILITY: OWNER TYPE: SITE NAME: DESIGNATION:	problems Other Private Bowl barrow 100 metres south west of Callestick V	NEW ENTRY?: CONTACT: /ean, Perranzabulo	No Ann Preston-Jones 07917 642388
PRINCIPAL VULNERABILITY: OWNER TYPE: SITE NAME: DESIGNATION: CONDITION:	problems Other Private Bowl barrow 100 metres south west of Callestick \ Scheduled Monument Generally satisfactory but with significant localised	NEW ENTRY?: CONTACT: /ean, Perranzabulo LIST ENTRY NUMBER:	No Ann Preston-Jones 07917 642388 e 1016103
PRINCIPAL VULNERABILITY: OWNER TYPE: SITE NAME: DESIGNATION: CONDITION: PRINCIPAL VULNERABILITY:	problems Other Private Bowl barrow 100 metres south west of Callestick \ Scheduled Monument Generally satisfactory but with significant localised problems	NEW ENTRY?: CONTACT: /ean, Perranzabulo LIST ENTRY NUMBER: TREND:	No Ann Preston-Jones 07917 642388 e 1016103 Declining
PRINCIPAL VULNERABILITY: OWNER TYPE: SITE NAME: DESIGNATION: CONDITION: PRINCIPAL VULNERABILITY: OWNER TYPE:	problems Other Private Bowl barrow 100 metres south west of Callestick \ Scheduled Monument Generally satisfactory but with significant localised problems Arable ploughing	NEW ENTRY?: CONTACT: /ean, Perranzabulo LIST ENTRY NUMBER: TREND: NEW ENTRY?:	No Ann Preston-Jones 07917 642388 e 1016103 Declining No
PRINCIPAL VULNERABILITY: OWNER TYPE: SITE NAME: DESIGNATION: CONDITION: PRINCIPAL VULNERABILITY: OWNER TYPE: SITE NAME: DESIGNATION:	problems Other Private Bowl barrow 100 metres south west of Callestick \ Scheduled Monument Generally satisfactory but with significant localised problems Arable ploughing Private	NEW ENTRY?: CONTACT: /ean, Perranzabulo LIST ENTRY NUMBER: TREND: NEW ENTRY?:	No Ann Preston-Jones 07917 642388 e 1016103 Declining No
PRINCIPAL VULNERABILITY: OWNER TYPE: SITE NAME: DESIGNATION: CONDITION: PRINCIPAL VULNERABILITY: OWNER TYPE: SITE NAME:	problems Other Private Bowl barrow 100 metres south west of Callestick Notes Scheduled Monument Generally satisfactory but with significant localised problems Arable ploughing Private Insworke Chapel, Millbrook	NEW ENTRY?: CONTACT: /ean, Perranzabulo LIST ENTRY NUMBER: TREND: NEW ENTRY?: CONTACT:	No Ann Preston-Jones 07917 642388 e 1016103 Declining No Ann Preston-Jones 07917 642388
PRINCIPAL VULNERABILITY: OWNER TYPE: SITE NAME: DESIGNATION: CONDITION: PRINCIPAL VULNERABILITY: OWNER TYPE: SITE NAME: DESIGNATION:	problems Other Private Bowl barrow 100 metres south west of Callestick \ Scheduled Monument Generally satisfactory but with significant localised problems Arable ploughing Private Insworke Chapel, Millbrook Scheduled Monument, LB grade II*	NEW ENTRY?: CONTACT: /ean, Perranzabulo LIST ENTRY NUMBER: TREND: NEW ENTRY?: CONTACT:	No Ann Preston-Jones 07917 642388 e 1016103 Declining No Ann Preston-Jones 07917 642388 1003095

- Immediate risk of further rapid deterioration or loss of fabric; no
- B Immediate risk of further rapid deterioration or loss of fabric; solution agreed but not yet implemented.

 C Slow decay; no solution agreed.

- D Slow decay; solution agreed but F not yet implemented.

 E Under repair or in fair to good repair, but no user identified; or under threat of vacancy with no obvious new user (applicable only to buildings capable of beneficial use) use).

Repair scheme in progress and (where applicable) end use or user identified; or functionally redundant buildings with new use agreed but not yet implemented.

NOTE Last year's priority category is shown in brackets (otherwise, New Entry is noted).

SITE NAME:	Round barrow on Bin Down, Morval		
DESIGNATION:	Scheduled Monument	LIST ENTRY NUMBER:	1006651
CONDITION:	Generally satisfactory but with significant localised problems	TREND:	Declining
PRINCIPAL VULNERABILITY:	Other	NEW ENTRY?:	No
OWNER TYPE:	Private	CONTACT:	Ann Preston-Jones 07917 642388
SITE NAME:	Mabel Barrow, Polperro		
DESIGNATION:	Scheduled Monument	LIST ENTRY NUMBER:	1006683
CONDITION:	Extensive significant problems	TREND:	Declining
PRINCIPAL VULNERABILITY:	Arable ploughing	NEW ENTRY?:	No
OWNER TYPE:	Private	CONTACT:	Ann Preston-Jones 07917 642388
SITE NAME:	Group of four round barrows east of Bottaboroug	h, Kilkhampton / M	orwenstow
designation:	Scheduled Monument	LIST ENTRY NUMBER:	1004402
CONDITION:	Generally satisfactory but with significant localised problems	TREND:	Stable
PRINCIPAL VULNERABILITY:	Arable ploughing	NEW ENTRY?:	No
OWNER TYPE:	Private	CONTACT:	Ann Preston-Jones 07917 642388
SITE NAME:	Group of round barrows south west of Penhale, M	lullion	
DESIGNATION:	Scheduled Monument	LIST ENTRY NUMBER:	1004444
CONDITION:	Generally unsatisfactory with major localised problems	TREND:	Declining
PRINCIPAL VULNERABILITY:	Scrub/tree growth	NEW ENTRY?:	No
OWNER TYPE:	Private	CONTACT:	Ann Preston-Jones 07917 642388
SITE NAME:	Trevelgue promontory camp and two barrows, Ne	ewquay	
DESIGNATION:	Scheduled Monument	LIST ENTRY NUMBER:	1006712
CONDITION:	Extensive significant problems	TREND:	Stable
PRINCIPAL VULNERABILITY:	Visitor erosion - extensive	NEW ENTRY?:	No
OWNER TYPE:	Local authority	CONTACT:	Ann Preston-Jones 07917 642388
SITE NAME:	Battens Cross, one of three medieval wayside cros	ses 70 metres sout	h west of Trebartha Hall, North Hill
DESIGNATION:	Scheduled Monument	LIST ENTRY NUMBER:	1012045
CONDITION:	Generally unsatisfactory with major localised problems	TREND:	Declining
PRINCIPAL VULNERABILITY:	Collapse	NEW ENTRY?:	No
OWNER TYPE:	Private, multiple owners	CONTACT:	Ann Preston-Jones 07917 642388
SITE NAME:	Hut circle settlement 975 metres north east of Tre	ewortha Farm, Nor	th Hill
DESIGNATION:	Scheduled Monument	LIST ENTRY NUMBER:	1009806
CONDITION:	Generally satisfactory but with significant localised problems	TREND:	Stable
PRINCIPAL VULNERABILITY:	Plant growth	NEW ENTRY?:	No
OWNER TYPE:	Crown	CONTACT:	Ann Preston-Jones 07917 642388

- Immediate risk of further rapid deterioration or loss of fabric; no
- B Immediate risk of further rapid deterioration or loss of fabric; solution agreed but not yet implemented.

 C Slow decay; no solution agreed.

- D Slow decay; solution agreed but F not yet implemented.

 E Under repair or in fair to good repair, but no user identified; or under threat of vacancy with no obvious new user (applicable only to buildings capable of beneficial use) use).

Repair scheme in progress and (where applicable) end use or user identified; or functionally redundant buildings with new use agreed but not yet implemented.

NOTE Last year's priority category is shown in brackets (otherwise, New Entry is noted).

ABBREVIATIONS

SITE NAME:	Chapel and holy well on Chapel Downs, Sancreed		
DESIGNATION:	Scheduled Monument, 3 LBs, part in CA	LIST ENTRY NUMBER:	1017045
CONDITION:	Generally satisfactory but with significant localised problems	TREND:	Declining
PRINCIPAL VULNERABILITY:	Scrub/tree growth	NEW ENTRY?:	Yes
OWNER TYPE:	Religious organisation	CONTACT:	Ann Preston-Jones 07917 642388
SITE NAME:	Prehistoric co-axial and regular aggregate field syst on Bastreet Downs, south of Bowda Farm, North	ems with incorpora	ated and adjacent hut circle settlemen
DESIGNATION:	Scheduled Monument	LIST ENTRY NUMBER:	1011558
CONDITION:	Generally unsatisfactory with major localised problems	TREND:	Declining
PRINCIPAL VULNERABILITY:	Scrub/tree growth	NEW ENTRY?:	No
OWNER TYPE:	Commercial company	CONTACT:	Ann Preston-Jones 07917 642388
SITE NAME:	Round cairn 1,175 metres WSW of East Castick Fa	arm, North Hill	
DESIGNATION:	Scheduled Monument	LIST ENTRY NUMBER:	1010412
CONDITION:	Generally unsatisfactory with major localised problems	TREND:	Declining
PRINCIPAL VULNERABILITY:	Scrub/tree growth	NEW ENTRY?:	No
OWNER TYPE:	Commercial company	CONTACT:	Ann Preston-Jones 07917 642388
SITE NAME:	Goldherring British village, Sancreed		
DESIGNATION:	Scheduled Monument	LIST ENTRY NUMBER:	1004651
CONDITION:	Generally satisfactory but with significant localised problems	TREND:	Declining
PRINCIPAL VULNERABILITY:	Bracken	NEW ENTRY?:	No
OWNER TYPE:	Other not for profit group	CONTACT:	Ann Preston-Jones 07917 642388
SITE NAME:	Stone hut circle 1,225 metres WSW of East Castic	k Farm, North Hill	
DESIGNATION:	Scheduled Monument	LIST ENTRY NUMBER:	1010414
CONDITION:	Generally satisfactory but with significant localised problems	TREND:	Declining
PRINCIPAL VULNERABILITY:	Scrub/tree growth	NEW ENTRY?:	No
OWNER TYPE:	Commercial company	CONTACT:	Ann Preston-Jones 07917 642388
SITE NAME:	Three adjoining prehistoric linear boundaries on Bo Farm, North Hill	earah Tor, 687 met	res south west of Nodmans Bowda
DESIGNATION:	Scheduled Monument	LIST ENTRY NUMBER:	1010220
CONDITION:	Generally unsatisfactory with major localised problems	TREND:	Stable
PRINCIPAL VULNERABILITY:	Scrub/tree growth	NEW ENTRY?:	No
OWNER TYPE:	Crown	CONTACT:	Ann Preston-Jones 07917 642388
SITE NAME:	Round 100 yards (90 metres) east of Caer Bran, Sa	ncreed	
designation:	Scheduled Monument	LIST ENTRY NUMBER:	1004289
CONDITION:	Generally unsatisfactory with major localised problems	TREND:	Declining
PRINCIPAL VULNERABILITY:	Bracken	NEW ENTRY?:	No
OWNER TYPE:	Private	CONTACT:	Ann Preston-Jones 07917 642388
	1111445		, , ,

- Immediate risk of further rapid deterioration or loss of fabric; no
- B Immediate risk of further rapid deterioration or loss of fabric; solution agreed but not yet implemented.

 C Slow decay; no solution agreed.

- D Slow decay; solution agreed but F not yet implemented.

 E Under repair or in fair to good repair, but no user identified; or under threat of vacancy with no obvious new user (applicable only to buildings capable of beneficial use) use).

Repair scheme in progress and (where applicable) end use or user identified; or functionally redundant buildings with new use agreed but not yet implemented.

NOTE Last year's priority category is shown in brackets (otherwise, New Entry is noted).

ABBREVIATIONS

SITE NAME:	Three stone hut circles 1.06 kilometres north east	of Trewortha Farn	n, North Hill	
DESIGNATION:	Scheduled Monument	LIST ENTRY NUMBER:	1009807	
CONDITION:	Generally unsatisfactory with major localised problems	TREND:	Stable	
PRINCIPAL VULNERABILITY:	Scrub/tree growth	NEW ENTRY?:	No	
OWNER TYPE:	Crown	CONTACT:	Ann Preston-Jones 07917 642388	
ITE NAME:	Maen (or Mayon) Castle, Sennen			
DESIGNATION:	Scheduled Monument	LIST ENTRY NUMBER:	1006757	
CONDITION:	Generally satisfactory but with significant localised problems	TREND:	Improving	
PRINCIPAL VULNERABILITY:	Visitor erosion - moderate	NEW ENTRY?:	No	
OWNER TYPE:	Charity (heritage)	CONTACT:	Ann Preston-Jones 07917 642388	
ITE NAME:	Unenclosed hut circle settlement and adjacent prel Farm, North Hill	nistoric linear boun	dary 800 metres SSE of Trewortha	
DESIGNATION:	Scheduled Monument	LIST ENTRY NUMBER:	1008958	
CONDITION:	Generally unsatisfactory with major localised problems	TREND:	Stable	
PRINCIPAL VULNERABILITY:	Scrub/tree growth	NEW ENTRY?:	No	
OWNER TYPE:	Unknown	CONTACT:	Ann Preston-Jones 07917 642388	
ITE NAME:	Unenclosed hut circle settlement with incorporated enclosure 1.5 kilometres north west of Wardbrool Farm, North Hill			
DESIGNATION:	Scheduled Monument	LIST ENTRY NUMBER:	1008954	
CONDITION:	Generally unsatisfactory with major localised problems	TREND:	Stable	
PRINCIPAL VULNERABILITY:	Bracken	NEW ENTRY?:	No	
OWNER TYPE:	Unknown	CONTACT:	Ann Preston-Jones 07917 642388	
SITE NAME:	Two adjacent prehistoric coaxial field systems inco and medieval fields on East Moor and Ridge, Altarn	rporating regular fi un / North Hill	eld systems, stone hut circles, cairns	
DESIGNATION:	Scheduled Monument	LIST ENTRY NUMBER:	1008439	
CONDITION:	Generally unsatisfactory with major localised problems	TREND:	Declining	
PRINCIPAL VULNERABILITY:	Plant growth	NEW ENTRY?:	No	
OWNER TYPE:	Mixed, multiple owners	CONTACT:	Ann Preston-Jones 07917 642388	
ITE NAME:	Three barrows 550 metres ENE of Cansford, Otte	rham		
DESIGNATION:	Scheduled Monument	LIST ENTRY NUMBER:	1005463	
CONDITION:	Generally satisfactory but with significant localised problems	TREND:	Stable	
PRINCIPAL VULNERABILITY:	Plant growth	NEW ENTRY?:	No	
OWNER TYPE:	Mixed, multiple owners	CONTACT:	Ann Preston-Jones 07917 642388	
ITE NAME:	King Arthur's Hall, St. Breward			
DESIGNATION:	Scheduled Monument	LIST ENTRY NUMBER:	1006706	
CONDITION:	Generally satisfactory but with significant localised problems	TREND:	Declining	
PRINCIPAL VULNERABILITY:	Scrub/tree growth	NEW ENTRY?:	No	
OWNER TYPE:	Private	CONTACT:	Ann Preston-Jones 07917 642388	

- Immediate risk of further rapid deterioration or loss of fabric; no
- solution agreed. Immediate risk of further rapid deterioration or loss of fabric; solution agreed but not yet implemented.
- C Slow decay; no solution agreed.
- D Slow decay; solution agreed but F not yet implemented.

 E Under repair or in fair to good repair, but no user identified; or under threat of vacancy with no obvious new user (applicable only to buildings capable of beneficial use) use).

Repair scheme in progress and (where applicable) end use or user identified; or functionally redundant buildings with new use agreed but not yet implemented.

NOTE Last year's priority category is shown in brackets (otherwise, New Entry is noted).

ABBREVIATIONS

SITE NAME:	Roundago, hut circle and field system on Castallack	Carn, St. Buryan,	Lamorna and Paul	
DESIGNATION:	Scheduled Monument	LIST ENTRY NUMBER:	1004654	
CONDITION:	Generally unsatisfactory with major localised problems	TREND:	Declining	
PRINCIPAL VULNERABILITY:	Scrub/tree growth	NEW ENTRY?:	No	
OWNER TYPE:	Private	CONTACT:	Ann Preston-Jones 07917 642388	
SITE NAME:	Bake Rings later prehistoric-Roman round with attached enclosure and outwork, Pelynt			
DESIGNATION:	Scheduled Monument	LIST ENTRY NUMBER:	1017682	
CONDITION:	Extensive significant problems	TREND:	Declining	
PRINCIPAL VULNERABILITY:	Arable ploughing	NEW ENTRY?:	No	
OWNER TYPE:	Private, multiple owners	CONTACT:	Ann Preston-Jones 07917 642388	
SITE NAME:	Group of three round barrows north of Hendra, P	elynt		
designation:	Scheduled Monument	LIST ENTRY NUMBER:	1004621	
CONDITION:	Generally satisfactory but with significant localised problems	TREND:	Declining	
PRINCIPAL VULNERABILITY:	Stock erosion - localised/limited	NEW ENTRY?:	No	
OWNER TYPE:	Private	CONTACT:	Ann Preston-Jones 07917 642388	
SITE NAME:	Glasney College, Penryn			
designation:	Scheduled Monument, LB grade II, part in CA	LIST ENTRY NUMBER:	1007260	
CONDITION:	Generally satisfactory but with significant localised problems	TREND:	Stable	
PRINCIPAL VULNERABILITY:	Scrub/tree growth	NEW ENTRY?:	No	
OWNER TYPE:	Local authority	CONTACT:	Ann Preston-Jones 07917 642388	
SITE NAME:	St Buryan churchtown cross, St. Buryan, Lamorna a	and Paul		
DESIGNATION:	Scheduled Monument, LB grade II, CA	LIST ENTRY NUMBER:	1010214	
CONDITION:	Generally satisfactory but with significant localised problems	TREND:	Stable	
PRINCIPAL VULNERABILITY:	Vehicle damage/erosion - moderate	NEW ENTRY?:	Yes	
OWNER TYPE:	Local authority	CONTACT:	Ann Preston-Jones 07917 642388	
SITE NAME:	Lescudjack Castle, Penzance			
DESIGNATION:	Scheduled Monument	LIST ENTRY NUMBER:	1003270	
CONDITION:	Generally satisfactory but with significant localised problems	TREND:	Declining	
PRINCIPAL VULNERABILITY:	Scrub/tree growth	NEW ENTRY?:	No	
OWNER TYPE:	Local authority	CONTACT:	Ann Preston-Jones 07917 642388	
SITE NAME:	St Piran's Oratory and associated early medieval ce	emetery, Perranzab	uloe	
DESIGNATION:	Scheduled Monument, LB grade II	LIST ENTRY NUMBER:	1018955	
CONDITION:	Generally unsatisfactory with major localised problems	TREND:	Stable	
PRINCIPAL VULNERABILITY:	Flooding	NEW ENTRY?:	No	
OWNER TYPE:	Local authority	CONTACT:	Nick Russell 0117 975 0671	

- Immediate risk of further rapid deterioration or loss of fabric; no
- B Immediate risk of further rapid deterioration or loss of fabric; solution agreed but not yet implemented.

 C Slow decay; no solution agreed.

- D Slow decay; solution agreed but F not yet implemented.

 E Under repair or in fair to good repair, but no user identified; or under threat of vacancy with no obvious new user (applicable only to buildings capable of beneficial use) use).

Repair scheme in progress and (where applicable) end use or user identified; or functionally redundant buildings with new use agreed but not yet implemented.

NOTE Last year's priority category is shown in brackets (otherwise, New Entry is noted).

ABBREVIATIONS

SITE NAME:	The Tolgus arsenic works 80 metres south east of East Tolgus House, Redruth			
DESIGNATION:	Scheduled Monument, LB grade II, WHS	LIST ENTRY NUMBER:	1021240	
CONDITION:	Generally unsatisfactory with major localised problems	TREND:	Declining	
PRINCIPAL VULNERABILITY:	Other	NEW ENTRY?:	No	
OWNER TYPE:	Mixed, multiple owners	CONTACT:	Ann Preston-Jones 07917 642388	
SITE NAME:	Botrea barrows, Sancreed			
DESIGNATION:	Scheduled Monument	LIST ENTRY NUMBER:	1004467	
CONDITION:	Generally unsatisfactory with major localised problems	TREND:	Declining	
PRINCIPAL VULNERABILITY:	Scrub/tree growth	NEW ENTRY?:	No	
OWNER TYPE:	Private, multiple owners	CONTACT:	Ann Preston-Jones 07917 642388	
SITE NAME:	Caer Bran, Sancreed			
DESIGNATION:	Scheduled Monument	LIST ENTRY NUMBER:	1006717	
CONDITION:	Generally satisfactory but with significant localised problems	TREND:	Improving	
PRINCIPAL VULNERABILITY:	Plant growth	NEW ENTRY?:	No	
OWNER TYPE:	Private	CONTACT:	Ann Preston-Jones 07917 642388	
SITE NAME:	Enclosed hut circle settlement and field system, 500	0 metres north wes	st of Jericho Farm, Sancreed	
DESIGNATION:	Scheduled Monument, WHS	LIST ENTRY NUMBER:	1418283	
CONDITION:	Generally satisfactory but with significant localised problems	TREND:	Declining	
PRINCIPAL VULNERABILITY:	Plant growth	NEW ENTRY?:	No	
OWNER TYPE:	Private	CONTACT:	Ann Preston-Jones 07917 642388	
SITE NAME:	Field system on Boswens Common, Sancreed			
DESIGNATION:	Scheduled Monument	LIST ENTRY NUMBER:	1007268	
CONDITION:	Generally unsatisfactory with major localised problems	TREND:	Declining	
PRINCIPAL VULNERABILITY:	Scrub/tree growth	NEW ENTRY?:	No	
OWNER TYPE:	Unknown	CONTACT:	Ann Preston-Jones 07917 642388	
SITE NAME:	Hut cluster Chirgwidden Vean, Sancreed			
DESIGNATION:	Scheduled Monument	LIST ENTRY NUMBER:	1006715	
CONDITION:	Generally unsatisfactory with major localised problems	TREND:	Declining	
PRINCIPAL VULNERABILITY:	Scrub/tree growth	NEW ENTRY?:	No	
OWNER TYPE:	Private	CONTACT:	Ann Preston-Jones 07917 642388	
SITE NAME:	Bolster Bank, St. Agnes			
DESIGNATION:	Scheduled Monument, WHS	LIST ENTRY NUMBER:	1016444	
CONDITION:	Generally satisfactory but with minor localised problems	TREND:	Stable	
PRINCIPAL VULNERABILITY:	Arable clipping	NEW ENTRY?:	No	
OWNER TYPE:	Mixed, multiple owners	CONTACT:	Ann Preston-Jones 07917 642388	

- C Slow decay; no solution agreed.
- Immediate risk of further rapid deterioration or loss of fabric; no solution agreed. Immediate risk of further rapid deterioration or loss of fabric; solution agreed but not yet implemented.

 D Slow decay; solution agreed but F not yet implemented. Under repair or in fair to good repair, but no user identified; or under threat of vacancy with no obvious new user (applicable only to buildings capable of beneficial like). use).

Repair scheme in progress and (where applicable) end use or user identified; or functionally redundant buildings with new use agreed but not yet implemented.

NOTE Last year's priority category is shown in brackets (otherwise, New Entry is noted).

ABBREVIATIONS

SITE NAME:	Wheal Kitty C20 tin processing works, St. Agnes	1	
DESIGNATION:	Scheduled Monument, WHS	LIST ENTRY NUMBER:	1021164
CONDITION:	Generally unsatisfactory with major localised problems	TREND:	Declining
PRINCIPAL VULNERABILITY:	Deterioration - in need of management	NEW ENTRY?:	No
OWNER TYPE:	Commercial company	CONTACT:	Ann Preston-Jones 07917 642388
SITE NAME:	Promontory fort and Civil War battery, Little De	ennis Head, St. Antho	ny-in-Meneage
DESIGNATION:	Scheduled Monument	LIST ENTRY NUMBER:	1004431
CONDITION:	Generally unsatisfactory with major localised problems	TREND:	Declining
PRINCIPAL VULNERABILITY:	Scrub/tree growth	NEW ENTRY?:	No
OWNER TYPE:	Private	CONTACT:	Ann Preston-Jones 07917 642388
SITE NAME:	Black Head promontory fort, St. Austell Bay		
DESIGNATION:	Scheduled Monument	LIST ENTRY NUMBER:	1004391
CONDITION:	Generally unsatisfactory with major localised problems	TREND:	Stable
PRINCIPAL VULNERABILITY:	Scrub/tree growth	NEW ENTRY?:	No
OWNER TYPE:	Charity (heritage)	CONTACT:	Ann Preston-Jones 07917 642388
SITE NAME:	Stone circle on Emblance Common, St. Breward		
DESIGNATION:	Scheduled Monument	LIST ENTRY NUMBER:	1004459
CONDITION:	Generally unsatisfactory with major localised problems	TREND:	Stable
PRINCIPAL VULNERABILITY:	Stock erosion - extensive	NEW ENTRY?:	No
OWNER TYPE:	Unknown	CONTACT:	Ann Preston-Jones 07917 642388
SITE NAME:	Camp 900 yards (820 metres) south east of St B	uryan village, St. Bury	an, Lamorna and Paul
DESIGNATION:	Scheduled Monument	LIST ENTRY NUMBER:	1004483
CONDITION:	Extensive significant problems	TREND:	Declining
PRINCIPAL VULNERABILITY:	Arable ploughing	NEW ENTRY?:	No
OWNER TYPE:	Private, multiple owners	CONTACT:	Ann Preston-Jones 07917 642388
SITE NAME:	Round barrow 200 yards (180 metres) north of	the Merry Maidens, S	t. Buryan, Lamorna and Paul
DESIGNATION:	Scheduled Monument	LIST ENTRY NUMBER:	1004358
CONDITION:	Generally unsatisfactory with major localised problems	TREND:	Declining
PRINCIPAL VULNERABILITY:	Scrub/tree growth	NEW ENTRY?:	No
OWNER TYPE:	Private	CONTACT:	Ann Preston-Jones 07917 642388
SITE NAME:	Embanked platform cairn with central mound 37	5 metres north west	of Trewalla Farm, St. Cleer
DESIGNATION:	Scheduled Monument, CA	LIST ENTRY NUMBER:	1015976
CONDITION:	Generally satisfactory but with minor localised problems	TREND:	Declining
PRINCIPAL VULNERABILITY:	Scrub/tree growth	NEW ENTRY?:	No
OWNER TYPE:	Private	CONTACT:	Ann Preston-Jones 07917 642388

- Immediate risk of further rapid deterioration or loss of fabric; no
- solution agreed.
 Immediate risk of further rapid deterioration or loss of fabric; solution agreed but not yet
- implemented.

 C Slow decay; no solution agreed.
- D Slow decay; solution agreed but F not yet implemented.

 E Under repair or in fair to good repair, but no user identified; or under threat of vacancy with no obvious new user (applicable only to buildings capable of beneficial use) use).

Repair scheme in progress and (where applicable) end use or user identified; or functionally redundant buildings with new use agreed but not yet implemented.

NOTE Last year's priority category is shown in brackets (otherwise, New Entry is noted).

ABBREVIATIONS

HERITAGE AT RISK 2023 / SOC	JTH WEST / CORNWALL (UA)		
SITE NAME:	Kerbed platform cairn with kerbed central mound Cleer	and outer bank 600	0 metres east of Trewalla Farm, St.
DESIGNATION:	Scheduled Monument, CA, WHS	LIST ENTRY NUMBER:	1010323
CONDITION:	Generally satisfactory but with significant localised problems	TREND:	Declining
PRINCIPAL VULNERABILITY:	Vandalism	NEW ENTRY?:	No
OWNER TYPE:	Private	CONTACT:	Ann Preston-Jones 07917 642388
SITE NAME:	Prehistoric cist, cairns and cairnfield on north east Smallacoombe Downs, 570 metres north west of Smallacoombe Tor, St. Cleer		
DESIGNATION:	Scheduled Monument	LIST ENTRY NUMBER:	1018630
CONDITION:	Generally satisfactory but with significant localised problems	TREND:	Stable
PRINCIPAL VULNERABILITY:	Plant growth	NEW ENTRY?:	No
OWNER TYPE:	Mixed, multiple owners	CONTACT:	Ann Preston-Jones 07917 642388
SITE NAME:	Prehistoric enclosure 325 metres west of Trewalla	Farm, St. Cleer	
DESIGNATION:	Scheduled Monument, CA	LIST ENTRY NUMBER:	1010434
CONDITION:	Generally unsatisfactory with major localised problems	TREND:	Declining
PRINCIPAL VULNERABILITY:	Plant growth	NEW ENTRY?:	No
OWNER TYPE:	Mixed, multiple owners	CONTACT:	Ann Preston-Jones 07917 642388
SITE NAME:	Prehistoric enclosure and field system, two hut circ east of Sparretts Farm, St. Cleer	cles and parts of a i	medieval field system 350 metres sout
DESIGNATION:	Scheduled Monument, CA	LIST ENTRY NUMBER:	1013216
CONDITION:	Generally unsatisfactory with major localised problems	TREND:	Declining
PRINCIPAL VULNERABILITY:	Plant growth	NEW ENTRY?:	No
OWNER TYPE:	Private	CONTACT:	Ann Preston-Jones 07917 642388
SITE NAME:	Prehistoric irregular aggregate field system with inc Farm, St. Cleer	corporated stone h	ut circles 375 metres SSE of Sparretts
DESIGNATION:	Scheduled Monument, CA	LIST ENTRY NUMBER:	1008765
CONDITION:	Generally satisfactory but with significant localised problems	TREND:	Declining
PRINCIPAL VULNERABILITY:	Plant growth	NEW ENTRY?:	No
OWNER TYPE:	Private, multiple owners	CONTACT:	Ann Preston-Jones 07917 642388
SITE NAME:	Prehistoric irregular and regular aggregate field sys of Siblyback Farm, St. Cleer	tems with incorpor	rated stone hut circles 750 metres EN
DESIGNATION:	Scheduled Monument, part in CA	LIST ENTRY NUMBER:	1011315
CONDITION:	Generally unsatisfactory with major localised problems	TREND:	Declining
PRINCIPAL VULNERABILITY:	Plant growth	NEW ENTRY?:	No
OWNER TYPE:	Mixed, multiple owners	CONTACT:	Ann Preston-Jones 07917 642388

- Immediate risk of further rapid deterioration or loss of fabric; no
- B Immediate risk of further rapid deterioration or loss of fabric; solution agreed but not yet implemented.

 C Slow decay; no solution agreed.

- D Slow decay; solution agreed but F not yet implemented.

 E Under repair or in fair to good repair, but no user identified; or under threat of vacancy with no obvious new user (applicable only to buildings capable of beneficial use) use).

Repair scheme in progress and (where applicable) end use or user identified; or functionally redundant buildings with new use agreed but not yet implemented.

NOTE Last year's priority category is shown in brackets (otherwise, New Entry is noted).

ABBREVIATIONS

	, ,		
SITE NAME:	Prehistoric irregular and regular aggregate field sys boulder 750 metres ESE of Siblyback Farm, St. Clee	tems, enclosure, st	one hut circles, cairnfield and kerbed
DESIGNATION:	Scheduled Monument, CA	LIST ENTRY NUMBER:	1010060
CONDITION:	Generally unsatisfactory with major localised problems	TREND:	Unknown
PRINCIPAL VULNERABILITY:	Plant growth	NEW ENTRY?:	No
OWNER TYPE:	Private	CONTACT:	Ann Preston-Jones 07917 642388
SITE NAME:	Prehistoric regular aggregate field system with inco enclosure 550 metres WSW of Trewalla Farm, St.		ent stone hut circles and an adjacent
DESIGNATION:	Scheduled Monument, part in CA	LIST ENTRY NUMBER:	1009731
CONDITION:	Generally satisfactory but with significant localised problems	TREND:	Declining
PRINCIPAL VULNERABILITY:	Plant growth	NEW ENTRY?:	No
OWNER TYPE:	Private, multiple owners	CONTACT:	Ann Preston-Jones 07917 642388
SITE NAME:	Prehistoric to post-medieval field systems, boundar north eastern Siblyback Moor, St. Cleer	ries, settlements an	d railway at Smallacoombe Parks and
DESIGNATION:	Scheduled Monument	LIST ENTRY NUMBER:	1018631
CONDITION:	Generally satisfactory but with significant localised problems	TREND:	Stable
PRINCIPAL VULNERABILITY:	Forestry	NEW ENTRY?:	No
OWNER TYPE:	Mixed, multiple owners	CONTACT:	Ann Preston-Jones 07917 642388
SITE NAME:	Round cairn 450 metres east of Sparretts Farm, St.	. Cleer	
DESIGNATION:	Scheduled Monument, CA	LIST ENTRY NUMBER:	1009838
CONDITION:	Generally unsatisfactory with major localised problems	TREND:	Unknown
PRINCIPAL VULNERABILITY:	Plant growth	NEW ENTRY?:	No
OWNER TYPE:	Private	CONTACT:	Ann Preston-Jones 07917 642388
SITE NAME:	Round cairn 525 metres east of Trewalla Farm, St.	Cleer	
DESIGNATION:	Scheduled Monument, CA, WHS	LIST ENTRY NUMBER:	1012041
CONDITION:	Generally satisfactory but with significant localised problems	TREND:	Declining
PRINCIPAL VULNERABILITY:	Plant growth	NEW ENTRY?:	No
OWNER TYPE:	Private	CONTACT:	Ann Preston-Jones 07917 642388
SITE NAME:	Round cairn 740 metres SSW of Caradon Hill sum	mit, St. Cleer	
DESIGNATION:	Scheduled Monument, CA, WHS	LIST ENTRY NUMBER:	1011774
CONDITION:	Generally satisfactory but with minor localised problems	TREND:	Declining
PRINCIPAL VULNERABILITY:	Plant growth	NEW ENTRY?:	No
OWNER TYPE:	Private	CONTACT:	Ann Preston-Jones 07917 642388
SITE NAME:	Round cairn and shelters 812 metres SSW of Cara	don Hill summit, St	. Cleer
DESIGNATION:	Scheduled Monument, CA, WHS	LIST ENTRY NUMBER:	1011784
CONDITION:	Generally satisfactory but with significant localised problems	TREND:	Declining
PRINCIPAL VULNERABILITY:	Public utilities	NEW ENTRY?:	No
OWNER TYPE:	Private	CONTACT:	Ann Preston-Jones 07917 642388

- Immediate risk of further rapid deterioration or loss of fabric; no
- solution agreed.
 Immediate risk of further rapid deterioration or loss of fabric; solution agreed but not yet implemented.
- C Slow decay; no solution agreed.
- D Slow decay; solution agreed but F not yet implemented.

 E Under repair or in fair to good repair, but no user identified; or under threat of vacancy with no obvious new user (applicable only to buildings capable of beneficial use) use).

Repair scheme in progress and (where applicable) end use or user identified; or functionally redundant buildings with new use agreed but not yet implemented.

NOTE Last year's priority category is shown in brackets (otherwise, New Entry is noted).

SITE NAME:	Round cairn with peripheral berm 402 metres SSV	V of Caradon Hill s	ummit. St. Cleer
DESIGNATION:	Scheduled Monument, CA, WHS	LIST ENTRY NUMBER:	1011822
CONDITION:	Generally satisfactory but with significant localised problems	TREND:	Declining
PRINCIPAL VULNERABILITY:	Bracken	NEW ENTRY?:	No
OWNER TYPE:	Private	CONTACT:	Ann Preston-Jones 07917 642388
SITE NAME:	South Caradon C19 copper mine, St. Cleer		
DESIGNATION:	Scheduled Monument, 2 LBs, part in CA, WHS	LIST ENTRY NUMBER:	1020614
CONDITION:	Generally satisfactory but with significant localised problems	TREND:	Declining
PRINCIPAL VULNERABILITY:	Collapse	NEW ENTRY?:	No
OWNER TYPE:	Mixed, multiple owners	CONTACT:	Ann Preston-Jones 07917 642388
SITE NAME:	Stone hut circle 750 metres ESE of Trewalla Farm,	St. Cleer	
DESIGNATION:	Scheduled Monument, CA, WHS	LIST ENTRY NUMBER:	1011909
CONDITION:	Generally satisfactory but with significant localised problems	TREND:	Declining
PRINCIPAL VULNERABILITY:	Plant growth	NEW ENTRY?:	No
OWNER TYPE:	Private	CONTACT:	Ann Preston-Jones 07917 642388
SITE NAME:	The Tinners' Dyke 160 yards (150 metres) in lengt	h south of Henders	grove Wood, St. Cleer
DESIGNATION:	Scheduled Monument	LIST ENTRY NUMBER:	1004364
CONDITION:	Generally satisfactory but with significant localised problems	TREND:	Declining
PRINCIPAL VULNERABILITY:	Arable ploughing	NEW ENTRY?:	No
OWNER TYPE:	Private	CONTACT:	Ann Preston-Jones 07917 642388
SITE NAME:	Tor cairn with adjacent sub-rectangular hut 650 m	etres SSW of Cara	don Hill summit, St. Cleer
DESIGNATION:	Scheduled Monument, CA, WHS	LIST ENTRY NUMBER:	1011793
CONDITION:	Generally satisfactory but with minor localised problems	TREND:	Stable
PRINCIPAL VULNERABILITY:	Plant growth	NEW ENTRY?:	No
OWNER TYPE:	Private	CONTACT:	Ann Preston-Jones 07917 642388
SITE NAME:	Two adjacent stone hut circles 265 metres WNW	of Trewalla Farm,	St. Cleer
DESIGNATION:	Scheduled Monument, CA	LIST ENTRY NUMBER:	1009738
CONDITION:	Generally unsatisfactory with major localised problems	TREND:	Declining
PRINCIPAL VULNERABILITY:	Plant growth	NEW ENTRY?:	No
OWNER TYPE:	Private, multiple owners	CONTACT:	Ann Preston-Jones 07917 642388
SITE NAME:	Two adjacent stone hut circles 290 metres west of	f Trewalla Farm, St.	Cleer
DESIGNATION:	Scheduled Monument, CA	LIST ENTRY NUMBER:	1009703
CONDITION:	Generally unsatisfactory with major localised problems	TREND:	Declining
PRINCIPAL VULNERABILITY:	Plant growth	NEW ENTRY?:	No
OWNER TYPE:	Private, multiple owners	CONTACT:	Ann Preston-Jones 07917 642388

- Immediate risk of further rapid deterioration or loss of fabric; no
- deterioration or loss of labric; is solution agreed. Immediate risk of further rapid deterioration or loss of fabric; solution agreed but not yet implemented.
- C Slow decay; no solution agreed.
- D Slow decay; solution agreed but F not yet implemented.

 E Under repair or in fair to good repair, but no user identified; or under threat of vacancy with no obvious new user (applicable only to buildings capable of beneficial use) use).
 - Repair scheme in progress and (where applicable) end use or user identified; or functionally redundant buildings with new use agreed but not yet implemented.

NOTE Last year's priority category is shown in brackets (otherwise, New Entry is noted).

ABBREVIATIONS

TERTTAGE AT RISK 2023 / 3OC	TH WEST / CORNWALL (UA)		
SITE NAME:	Prehistoric to medieval settlements, field systems, e railway on north east Smallacoombe Down, Altarni	enclosures and cair un / St. Cleer	rns, with post-medieval boundary and
DESIGNATION:	Scheduled Monument	LIST ENTRY NUMBER:	1018629
CONDITION:	Generally unsatisfactory with major localised problems	TREND:	Declining
PRINCIPAL VULNERABILITY:	Forestry	NEW ENTRY?:	No
OWNER TYPE:	Mixed, multiple owners	CONTACT:	Ann Preston-Jones 07917 642388
SITE NAME:	Prehistoric round cairn on Caradon Hill, 310 metre	es west of Heather	House, Linkinhorne / St. Cleer
DESIGNATION:	Scheduled Monument, CA, WHS	LIST ENTRY NUMBER:	1020939
CONDITION:	Generally satisfactory but with significant localised problems	TREND:	Declining
PRINCIPAL VULNERABILITY:	Plant growth	NEW ENTRY?:	No
OWNER TYPE:	Private	CONTACT:	Ann Preston-Jones 07917 642388
SITE NAME:	Bury camp, St. Dominick		
DESIGNATION:	Scheduled Monument	LIST ENTRY NUMBER:	1004393
CONDITION:	Generally satisfactory but with significant localised problems	TREND:	Declining
PRINCIPAL VULNERABILITY:	Stock erosion - localised/limited	NEW ENTRY?:	No
OWNER TYPE:	Private, multiple owners	CONTACT:	Ann Preston-Jones 07917 642388
SITE NAME:	Medieval transhumance hut on Draynes Common,	500 metres south	west of Westerlake Farm, St. Neot
DESIGNATION:	Scheduled Monument	LIST ENTRY NUMBER:	1007779
CONDITION:	Generally satisfactory but with significant localised problems	TREND:	Stable
PRINCIPAL VULNERABILITY:	Vehicle damage/erosion - limited/localised	NEW ENTRY?:	No
OWNER TYPE:	Unknown	CONTACT:	Ann Preston-Jones 07917 642388
SITE NAME:	Warren's Barrow, St. Erme		
DESIGNATION:	Scheduled Monument	LIST ENTRY NUMBER:	1016888
CONDITION:	Generally unsatisfactory with major localised problems	TREND:	Declining
PRINCIPAL VULNERABILITY:	Scrub/tree growth	NEW ENTRY?:	No
OWNER TYPE:	Commercial company	CONTACT:	Nick Russell 0117 975 0671
SITE NAME:	Enclosures east of Gurlyn, St. Erth		
DESIGNATION:	Scheduled Monument, WHS	LIST ENTRY NUMBER:	1007282
CONDITION:	Extensive significant problems	TREND:	Declining
PRINCIPAL VULNERABILITY:	Arable ploughing	NEW ENTRY?:	No
OWNER TYPE:	Private	CONTACT:	Ann Preston-Jones 07917 642388
SITE NAME:	Prehistoric regular aggregate field system with inco NNW of Lamelgate Farm, St. Neot	rporated enclosur	e and stone hut circles 550 metres
DESIGNATION:	Scheduled Monument	LIST ENTRY NUMBER:	1007474
CONDITION:	Generally unsatisfactory with major localised problems	TREND:	Declining
PRINCIPAL VULNERABILITY:	Bracken	NEW ENTRY?:	No

- Immediate risk of further rapid deterioration or loss of fabric; no
- B Immediate risk of further rapid deterioration or loss of fabric; solution agreed but not yet implemented.

 C Slow decay; no solution agreed.

- D Slow decay; solution agreed but F not yet implemented.

 E Under repair or in fair to good repair, but no user identified; or under threat of vacancy with no obvious new user (applicable only to buildings capable of beneficial use) use).

Repair scheme in progress and (where applicable) end use or user identified; or functionally redundant buildings with new use agreed but not yet implemented.

NOTE Last year's priority category is shown in brackets (otherwise, New Entry is noted).

ABBREVIATIONS

SITE NAME:	Redcliff Castle, later prehistoric cliff castle 550 met	cres south west of I	Bedruthan, St. Eval
designation:	Scheduled Monument	LIST ENTRY NUMBER:	1021006
CONDITION:	Generally unsatisfactory with major localised problems	TREND:	Declining
PRINCIPAL VULNERABILITY:	Coastal erosion	NEW ENTRY?:	No
OWNER TYPE:	Private	CONTACT:	Ann Preston-Jones 07917 642388
SITE NAME:	Promontory fort north of village, St. Gennys		
DESIGNATION:	Scheduled Monument	LIST ENTRY NUMBER:	1003097
CONDITION:	Generally unsatisfactory with major localised problems	TREND:	Declining
PRINCIPAL VULNERABILITY:	Scrub/tree growth	NEW ENTRY?:	No
OWNER TYPE:	Charity (heritage)	CONTACT:	Ann Preston-Jones 07917 642388
SITE NAME:	Gunpowder storage complex at Kennall Vale, Pons	anooth	
DESIGNATION:	Scheduled Monument, 3 LBs, WHS	LIST ENTRY NUMBER:	1020441
CONDITION:	Generally unsatisfactory with major localised problems	TREND:	Declining
PRINCIPAL VULNERABILITY:	Deterioration - in need of management	NEW ENTRY?:	No
OWNER TYPE:	Private	CONTACT:	Ann Preston-Jones 07917 642388
SITE NAME:	Camp 500 yards (460 metres) west of Trenance, So	t. Issey	
DESIGNATION:	Scheduled Monument	LIST ENTRY NUMBER:	1004235
CONDITION:	Generally satisfactory but with significant localised problems	TREND:	Declining
PRINCIPAL VULNERABILITY:	Permitted development	NEW ENTRY?:	No
OWNER TYPE:	Private, multiple owners	CONTACT:	Ann Preston-Jones 07917 642388
SITE NAME:	Unenclosed hut circle settlement, field boundaries,	enclosure and cair	n on Blacktor Downs, St. Neot
Designation:	Scheduled Monument	LIST ENTRY NUMBER:	1011701
CONDITION:	Extensive significant problems	TREND:	Declining
PRINCIPAL VULNERABILITY:	Plant growth	NEW ENTRY?:	No
OWNER TYPE:	Unknown	CONTACT:	Ann Preston-Jones 07917 642388
SITE NAME:	St Stephen's Beacon hillfort, St. Stephen-in-Brannel		
DESIGNATION:	Scheduled Monument	LIST ENTRY NUMBER:	1003091
CONDITION:	Generally satisfactory but with significant localised problems	TREND:	Declining
PRINCIPAL VULNERABILITY:	Vehicle damage/erosion - moderate	NEW ENTRY?:	No
OWNER TYPE:	Private	CONTACT:	Ann Preston-Jones 07917 642388
SITE NAME:	Hut circles, Higher Bussow, St. Ives		
DESIGNATION:	Scheduled Monument	LIST ENTRY NUMBER:	1006689
CONDITION:	Generally unsatisfactory with major localised problems	TREND:	Declining
PRINCIPAL VULNERABILITY:	Scrub/tree growth	NEW ENTRY?:	No
OWNER TYPE:	Private	CONTACT:	Ann Preston-Jones 07917 642388

- Immediate risk of further rapid deterioration or loss of fabric; no
- B Immediate risk of further rapid deterioration or loss of fabric; solution agreed but not yet implemented.

 C Slow decay; no solution agreed.

- D Slow decay; solution agreed but F not yet implemented.

 E Under repair or in fair to good repair, but no user identified; or under threat of vacancy with no obvious new user (applicable only to buildings capable of beneficial use) use).

Repair scheme in progress and (where applicable) end use or user identified; or functionally redundant buildings with new use agreed but not yet implemented.

NOTE Last year's priority category is shown in brackets (otherwise, New Entry is noted).

SITE NAME:	Whitesand Bay (or Tregonhawke) battery, St. John		
DESIGNATION:	Scheduled Monument	LIST ENTRY NUMBER:	1004664
CONDITION:	Generally unsatisfactory with major localised problems	TREND:	Declining
PRINCIPAL VULNERABILITY:	Permitted development	NEW ENTRY?:	No
OWNER TYPE:	Commercial company	CONTACT:	Ann Preston-Jones 07917 642388
SITE NAME:	Chambered barrow 100 yards (90 metres) east of	Kerrow Farm, St. J	ust
DESIGNATION:	Scheduled Monument	LIST ENTRY NUMBER:	1004637
CONDITION:	Generally unsatisfactory with major localised problems	TREND:	Stable
PRINCIPAL VULNERABILITY:	Scrub/tree growth	NEW ENTRY?:	No
OWNER TYPE:	Private	CONTACT:	Ann Preston-Jones 07917 642388
SITE NAME:	Geevor Mine, St. Just		
DESIGNATION:	Scheduled Monument, WHS	LIST ENTRY NUMBER:	1021361
CONDITION:	Generally satisfactory but with significant localised problems	TREND:	Declining
PRINCIPAL VULNERABILITY:	Collapse	NEW ENTRY?:	No
OWNER TYPE:	Local authority	CONTACT:	Nick Russell 0117 975 0671
SITE NAME:	Numphra Common tin streamworking complex, St	. Just	
DESIGNATION:	Scheduled Monument	LIST ENTRY NUMBER:	1007272
CONDITION:	Generally unsatisfactory with major localised problems	TREND:	Declining
PRINCIPAL VULNERABILITY:	Scrub/tree growth	NEW ENTRY?:	No
OWNER TYPE:	Private	CONTACT:	Ann Preston-Jones 07917 642388
SITE NAME:	Standing stone 200 yards (180 metres) west of Ch	ycarne, St. Just	
DESIGNATION:	Scheduled Monument	LIST ENTRY NUMBER:	1003116
CONDITION:	Unknown	TREND:	Unknown
PRINCIPAL VULNERABILITY:	Arable ploughing	NEW ENTRY?:	No
OWNER TYPE:	Private	CONTACT:	Ann Preston-Jones 07917 642388
SITE NAME:	Veryan Castle multiple enclosure fort and annexe	500 metres south w	vest of Churchtown Farm, Veryan
DESIGNATION:	Scheduled Monument	LIST ENTRY NUMBER:	1019746
CONDITION:	Generally unsatisfactory with major localised problems	TREND:	Improving
PRINCIPAL VULNERABILITY:	Bracken	NEW ENTRY?:	No
OWNER TYPE:	Charity (heritage)	CONTACT:	Ann Preston-Jones 07917 642388
SITE NAME:	Chapel enclosure 150 yards (140 metres) south of	Trelease Farm, St.	Keverne
DESIGNATION:	Scheduled Monument	LIST ENTRY NUMBER:	1004334
CONDITION:	Extensive significant problems	TREND:	Declining
PRINCIPAL VULNERABILITY:	Other	NEW ENTRY?:	No
OWNER TYPE:	Private	CONTACT:	Ann Preston-Jones 07917 642388

- Immediate risk of further rapid deterioration or loss of fabric; no
- B Immediate risk of further rapid deterioration or loss of fabric; solution agreed but not yet implemented.

 C Slow decay; no solution agreed.

- D Slow decay; solution agreed but not yet implemented.

 E Under repair or in fair to good repair, but no user identified; or under threat of vacancy with no obvious new user (applicable only to buildings capable of beneficial use) use).
 - Repair scheme in progress and (where applicable) end use or user identified; or functionally redundant buildings with new use agreed but not yet implemented.

NOTE Last year's priority category is shown in brackets (otherwise, New Entry is noted).

ABBREVIATIONS

SITE NAME:	Settlement sites 500 yards (460 metres) SSE of Tre	ebarveth, St. Keveri	ne
DESIGNATION:	Scheduled Monument	LIST ENTRY NUMBER:	1004319
CONDITION:	Generally unsatisfactory with major localised problems	TREND:	Declining
PRINCIPAL VULNERABILITY:	Scrub/tree growth	NEW ENTRY?:	No
OWNER TYPE:	Private, multiple owners	CONTACT:	Ann Preston-Jones 07917 642388
SITE NAME:	St Levan Chapel site, St. Levan		
DESIGNATION:	Scheduled Monument	LIST ENTRY NUMBER:	1007285
CONDITION:	Generally unsatisfactory with major localised problems	TREND:	Declining
PRINCIPAL VULNERABILITY:	Coastal erosion	NEW ENTRY?:	No
OWNER TYPE:	Private	CONTACT:	Ann Preston-Jones 07917 642388
SITE NAME:	Treryn Dinas fort, St. Levan		
DESIGNATION:	Scheduled Monument	LIST ENTRY NUMBER:	1006733
CONDITION:	Generally unsatisfactory with major localised problems	TREND:	Improving
PRINCIPAL VULNERABILITY:	Scrub/tree growth	NEW ENTRY?:	No
OWNER TYPE:	Charity (heritage)	CONTACT:	Ann Preston-Jones 07917 642388
SITE NAME:	Westcott Cross, 480 metres south east of Westco	ott Lodge, St. Mellic	on / St. Dominick
designation:	Scheduled Monument	LIST ENTRY NUMBER:	1018019
CONDITION:	Generally satisfactory but with significant localised problems	TREND:	Declining
PRINCIPAL VULNERABILITY:	Other	NEW ENTRY?:	No
OWNER TYPE:	Local authority	CONTACT:	Ann Preston-Jones 07917 642388
SITE NAME:	Cliff castle at Winecove Point, St. Merryn		
DESIGNATION:	Scheduled Monument	LIST ENTRY NUMBER:	1004234
CONDITION:	Generally satisfactory but with significant localised problems	TREND:	Stable
PRINCIPAL VULNERABILITY:	Coastal erosion	NEW ENTRY?:	No
OWNER TYPE:	Private, multiple owners	CONTACT:	Ann Preston-Jones 07917 642388
SITE NAME:	St Constantine's chapel and holy well, St. Merryn		
DESIGNATION:	Scheduled Monument, LB grade II	LIST ENTRY NUMBER:	1018569
CONDITION:	Generally unsatisfactory with major localised problems	TREND:	Improving
PRINCIPAL VULNERABILITY:	Plant growth	NEW ENTRY?:	No
OWNER TYPE:	Commercial company	CONTACT:	Ann Preston-Jones 07917 642388
SITE NAME:	Round 790 metres north east of Trebollack, St. Mi	chael Penkevil	
DESIGNATION:	Scheduled Monument	LIST ENTRY NUMBER:	1019612
CONDITION:	Generally satisfactory but with significant localised problems	TREND:	Stable
PRINCIPAL VULNERABILITY:	Forestry	NEW ENTRY?:	No
OWNER TYPE:	Private	CONTACT:	Ann Preston-Jones 07917 642388

- Immediate risk of further rapid deterioration or loss of fabric; no
- B Immediate risk of further rapid deterioration or loss of fabric; solution agreed but not yet implemented.

 C Slow decay; no solution agreed.

- D Slow decay; solution agreed but F not yet implemented.

 E Under repair or in fair to good repair, but no user identified; or under threat of vacancy with no obvious new user (applicable only to buildings capable of beneficial use) use).

Repair scheme in progress and (where applicable) end use or user identified; or functionally redundant buildings with new use agreed but not yet implemented.

NOTE Last year's priority category is shown in brackets (otherwise, New Entry is noted).

ABBREVIATIONS

SITE NAME:	The Rumps promontory fort, St. Minver Highlands		
DESIGNATION:	Scheduled Monument	LIST ENTRY NUMBER:	1004625
CONDITION:	Generally satisfactory but with significant localised problems	TREND:	Declining
PRINCIPAL VULNERABILITY:	Coastal erosion	NEW ENTRY?:	No
OWNER TYPE:	Charity (heritage)	CONTACT:	Ann Preston-Jones 07917 642388
SITE NAME:	Hobbs Hill tin mine, openwork and lodeback tinwo Chyseger Farm, St. Neot	ork 530 metres eas	t and 160 metres north east of
designation:	Scheduled Monument	LIST ENTRY NUMBER:	1021410
CONDITION:	Extensive significant problems	TREND:	Unknown
PRINCIPAL VULNERABILITY:	Scrub/tree growth	NEW ENTRY?:	No
OWNER TYPE:	Private	CONTACT:	Ann Preston-Jones 07917 642388
SITE NAME:	Hut circle village 330 yards (300 metres) west of V	Vest Northwood F	arm, St. Neot
DESIGNATION:	Scheduled Monument	LIST ENTRY NUMBER:	1004662
CONDITION:	Generally unsatisfactory with major localised problems	TREND:	Declining
PRINCIPAL VULNERABILITY:	Scrub/tree growth	NEW ENTRY?:	No
OWNER TYPE:	Mixed, multiple owners	CONTACT:	Ann Preston-Jones 07917 642388
SITE NAME:	Prehistoric field systems, enclosure, hut circles and field system on Higher Langdon Farm, St. Neot	rounds, with adjac	cent medieval settlement, longhouse a
DESIGNATION:	Scheduled Monument	LIST ENTRY NUMBER:	1007475
CONDITION:	Generally satisfactory but with significant localised problems	TREND:	Improving
PRINCIPAL VULNERABILITY:	Scrub/tree growth	NEW ENTRY?:	No
OWNER TYPE:	Private, multiple owners	CONTACT:	Ann Preston-Jones 07917 642388
SITE NAME:	Prehistoric settlements and field system with adjace streamworks on the Brown Gelly Downs, St. Neot		ment, field systems, boundaries and ti
DESIGNATION:	Scheduled Monument	LIST ENTRY NUMBER:	1007770
CONDITION:	Generally unsatisfactory with major localised problems	TREND:	Declining
PRINCIPAL VULNERABILITY:	Scrub/tree growth	NEW ENTRY?:	No
OWNER TYPE:	Private, multiple owners	CONTACT:	Ann Preston-Jones 07917 642388
SITE NAME:	Round cairn 1.062 kilometres south west of Higher	r Langdon Farm, St	. Neot
DESIGNATION:	Scheduled Monument	LIST ENTRY NUMBER:	1007476
CONDITION:	Generally satisfactory but with minor localised problems	TREND:	Unknown
PRINCIPAL VULNERABILITY:	Other	NEW ENTRY?:	No
OWNER TYPE:	Private	CONTACT:	Ann Preston-Jones 07917 642388
SITE NAME:	Round cairn 1.17 kilometres south west of Higher	Langdon Farm, St.	Neot
DESIGNATION:	Scheduled Monument	LIST ENTRY NUMBER:	1007477
CONDITION:	Generally satisfactory but with minor localised problems	TREND:	Unknown
PRINCIPAL VULNERABILITY:	Other	NEW ENTRY?:	No
OWNER TYPE:	Private	CONTACT:	Ann Preston-Jones 07917 642388

- Immediate risk of further rapid deterioration or loss of fabric; no
- B Immediate risk of further rapid deterioration or loss of fabric; solution agreed but not yet implemented.

 C Slow decay; no solution agreed.

- D Slow decay; solution agreed but not yet implemented.

 E Under repair or in fair to good repair, but no user identified; or under threat of vacancy with no obvious new user (applicable only to buildings capable of beneficial use) use).

Repair scheme in progress and (where applicable) end use or user identified; or functionally redundant buildings with new use agreed but not yet implemented.

NOTE Last year's priority category is shown in brackets (otherwise, New Entry is noted).

ABBREVIATIONS

meritage at RISK 2023 / SOC	JTH WEST / CORNWALL (UA)		
SITE NAME:	Castle Dore (camp), Tywardreath and Par / St. Sar	·	
DESIGNATION:	Scheduled Monument, RB	LIST ENTRY NUMBER:	1006691
CONDITION:	Generally unsatisfactory with major localised problems	TREND:	Declining
PRINCIPAL VULNERABILITY:	Stock erosion - extensive	NEW ENTRY?:	No
OWNER TYPE:	Private	CONTACT:	Ann Preston-Jones 07917 642388
SITE NAME:	Tregargus stone grinding mill No. 2, St. Stephen-in	-Brannel	
DESIGNATION:	Scheduled Monument, LB grade II	LIST ENTRY NUMBER:	1003101
CONDITION:	Generally unsatisfactory with major localised problems	TREND:	Declining
PRINCIPAL VULNERABILITY:	Deterioration - in need of management	NEW ENTRY?:	No
OWNER TYPE:	Other not for profit group	CONTACT:	Ann Preston-Jones 07917 642388
SITE NAME:	Round barrow north east of Kernick, St. Stephens	By Launceston Rur	al
DESIGNATION:	Scheduled Monument	LIST ENTRY NUMBER:	1003272
CONDITION:	Generally unsatisfactory with major localised problems	TREND:	Declining
PRINCIPAL VULNERABILITY:	Scrub/tree growth	NEW ENTRY?:	No
OWNER TYPE:	Private, multiple owners	CONTACT:	Ann Preston-Jones 07917 642388
SITE NAME:	Two round barrows north east of Fairy Cross, St.	Winnow	
DESIGNATION:	Scheduled Monument	LIST ENTRY NUMBER:	1004439
CONDITION:	Generally unsatisfactory with major localised problems	TREND:	Declining
PRINCIPAL VULNERABILITY:	Arable ploughing	NEW ENTRY?:	No
OWNER TYPE:	Commercial company	CONTACT:	Ann Preston-Jones 07917 642388
SITE NAME:	New Consols Mine: surface, buried and undergrou	ınd remains, Lucket	t , Stokeclimsland
DESIGNATION:	Scheduled Monument, 5 LBs, part in CA, WHS	LIST ENTRY NUMBER:	1409595
CONDITION:	Generally unsatisfactory with major localised problems	TREND:	Declining
PRINCIPAL VULNERABILITY:	Collapse	NEW ENTRY?:	No
OWNER TYPE:	Charity (heritage)	CONTACT:	Ann Preston-Jones 07917 642388
SITE NAME:	Condolden Barrow, Tintagel		
DESIGNATION:	Scheduled Monument	LIST ENTRY NUMBER:	1004652
CONDITION:	Generally satisfactory but with significant localised problems	TREND:	Declining
PRINCIPAL VULNERABILITY:	Stock erosion - localised/limited	NEW ENTRY?:	No
OWNER TYPE:	Private	CONTACT:	Ann Preston-Jones 07917 642388
SITE NAME:	The Ballast Pond, Torpoint		
DESIGNATION:	Scheduled Monument, LB grade II	LIST ENTRY NUMBER:	1007261
CONDITION:	Generally satisfactory but with significant localised problems	TREND:	Unknown
PRINCIPAL VULNERABILITY:	Coastal erosion	NEW ENTRY?:	No
OWNER TYPE:	Private	CONTACT:	Ann Preston-Jones 07917 642388

- C Slow decay; no solution agreed.
- Immediate risk of further rapid deterioration or loss of fabric; no solution agreed. Immediate risk of further rapid deterioration or loss of fabric; solution agreed but not yet implemented.

 D Slow decay; solution agreed but F not yet implemented. Under repair or in fair to good repair, but no user identified; or under threat of vacancy with no obvious new user (applicable only to buildings capable of beneficial like). use).
 - Repair scheme in progress and (where applicable) end use or user identified; or functionally redundant buildings with new use agreed but not yet implemented.

NOTE Last year's priority category is shown in brackets (otherwise, New Entry is noted).

ABBREVIATIONS

Scheduled Monument 13T NINTY NUMBER 1019745 CONDITION: Generally satisfactory but with significant localised problems 18T NINTY NUMBER 1003073 STENANC: Ancient village south of Carburrow Tor, Warleggan 18T NAMC: Ancient village south of Carburrow Tor, Warleggan 18T NAMC: Ancient village south of Carburrow Tor, Warleggan 18T NAMC: Ancient village south of Carburrow Tor, Warleggan 18T NAMC: Ancient village south of Carburrow Tor, Warleggan 18T NAMC: Ancient village south of Carburrow Tor, Warleggan 18T NAMC: Ancient village south of Carburrow Tor, Warleggan 18T NAMC: Ancient village south of Carburrow Tor, Warleggan 18T NAMC: Ancient village south of Carburrow Tor, Warleggan 18T NAMC: Ancient village south of Carburrow Tor, Warleggan 18T NAMC: Ancient village south of Carburrow Tor, Warleggan 18T NAMC: Ancient village south of Carburrow Tor, Warleggan 18T NAMC: Ancient village south of Carburrow Tor, Warleggan 18T NAMC: Ancient village south of Carburrow Tor, Warleggan 18T NAMC: Ancient village south of Carburrow Tor, Warleggan 18T NAMC: Ancient village south of Carburrow Tor, Warleggan 18T NAMC: Ancient village south of Carburrow Tor, Warleggan 18T NAMC: Ancient village south of Carburrow Tor, Warleggan 18T NAMC: Ancient village 18T NAMC: Ancien	HERITAGE AT RISK 2023 / SOUTH	WEST / CORNWALL	(UA)		
Generally satisfactory but with significant localised problems REACHEN VALIDATION: Charity (heritage) CONTACT: Charity (heritage) CONTACT: Charity (heritage) CONTACT: Charity (heritage) CONTACT: Charity (heritage) Ann Preston-Jones 07917 642388 TREND: Stable PRESCRATION: CONTROL Generally satisfactory but with significant localised problems PRESCRATION: Plant growth Private CONTACT: CONTROL Private CONTACT: CONTROL CONTROL Private CONTROL C	SITE NAME:	Carne Beacon ro	ound barrow 320 metres north of	Carne Farm, Verya	n
PRINCIPAL VULNEMBULTY: Bracken Ancient village south of Carburrow Tor, Warleggan CONTROL	DESIGNATION:	Scheduled Monur	ment	LIST ENTRY NUMBER:	1019745
CONTACT: Ann Preston-jones 07917 642388 STENAME: Ancient village south of Carburrow Tor, Warleggan DESIGNATION: Scheduled Monument SCHEDITION Generally satisfactory but with significant localised problems PRINCIPLA VULNEABBLITY: No OWNER TYPE: Private Chapel Jane medieval chapel 600 yards (550 metres) NNW of Treen, Zennor DESIGNATION: Scheduled Monument CONDITION: Scheduled Monument Scheduled Monument CONDITION: Scheduled Monument CONTACT: Ann Preston-Jones 07917 642388 STENAME Treen Common barrows, Zennor Scheduled Monument	CONDITION:		tory but with significant localised	TREND:	Stable
Scheduled Monument Scheduled Mon	PRINCIPAL VULNERABILITY:	Bracken		NEW ENTRY?:	No
CONDITION:	OWNER TYPE:	Charity (heritage))	CONTACT:	Ann Preston-Jones 07917 642388
Generally satisfactory but with significant localised problems PRINCIPAL VULNERABILITY: Plant growth	SITE NAME:	Ancient village south of Carburrow Tor, Warleggan		n	
PRINCIPAL VULNERABILITY: Plant growth NEW BTRY: No OWNER TYPE Private Contact: Ann Preston-Jones 07917 642388 STEINAME: Chapel Jane medieval chapel 600 yards (550 metres) NNW of Treen, Zennor DESIGNATION: Scheduled Monument LET ENTRY NUMBER: 1004631 Generally satisfactory but with significant localised problems PRINCIPAL VULNERABILITY: Coastal erosion NEW ENTRY: No OWNER TYPE Charity (heritage) CONTACT: Ann Preston-Jones 07917 642388 STEINAME: Treen Common barrows, Zennor Scheduled Monument LIST ENTRY NUMBER: 1004473 Generally satisfactory but with significant localised TREND: Declining PRINCIPAL VULNERABILITY: Plant growth NEW ENTRY: No OWNER TYPE Mixed, multiple owners Contact: Ann Preston-Jones 07917 642388 STEINAME: Carclew, Mylor DESIGNATION: Registered Park and Garden grade II, 5 LBs, WHS CONDITION: Extensive significant problems VULNERABILITY: High TREND: Stable STEINAME: Stable NEW ENTRY: No CONDITION Extensive significant problems VULNERABILITY: High TREND: Stable NEW ENTRY: No CONDITION Extensive significant problems VULNERABILITY: High TREND: Stable NEW ENTRY: No CONDITION Extensive significant problems VULNERABILITY: High TREND: Stable NEW ENTRY: No CONDITION Extensive significant problems VULNERABILITY: No CONDITION Extensive significant problems VULNERABILITY: No CONDITION Conservation Statement has been cleared and manidividual parkland trees have been cleared and manidividual parkla	DESIGNATION:	Scheduled Monur	ment	LIST ENTRY NUMBER:	1003073
OWNER TYPE: Private Chapel Jane medieval chapel 600 yards (550 metres) NNW of Treen, Zennor Strename: Scheduled Monument Let entry Number: 1004631 Generally satisfactory but with significant localised problems RRINGPAL VULNERABULTY: Coastal erosion Newnity: No OWNER TYPE: Charity (heritage) CONTACT: Ann Preston-Jones 07917 642388 STENAME: Treen Common barrows, Zennor DESIGNATION: Scheduled Monument Let entry Number: 1004473 Generally satisfactory but with significant localised problems RRINGPAL VULNERABULTY: Plant growth Newentry: No OWNER TYPE: Mixed, multiple owners CONTACT: Ann Preston-Jones 07917 642388 STENAME: Carclew, Mylor DESIGNATION: Stephen Significant problems RRINGPAL VULNERABULTY: Plant growth Newentry: No OWNER TYPE: Mixed, multiple owners CONTACT: Ann Preston-Jones 07917 642388 STENAME: Carclew, Mylor DESIGNATION: Registered Park and Garden grade II, 5 LBs, WHS CONDITION Extensive significant problems WILLIERABULTY: High TRIND: Stable DESIGNATION: Stable NEWENTRY: No OWNER TYPE: Private, multiple owners ULINERABULTY: No OWNER TYPE: Private, multiple owners USE ENTRY NUMBER: 1000544 Contact: Jo McAllister 0117 975 0696 STENAME: Bodmin DESIGNATION: Conservation Area, 96 LBs, SM NEW ENTRY: No DESIGNATION: DESIGNATION: Poor TREND: Deteriorating	CONDITION:		tory but with significant localised	TREND:	Stable
Chapel Jane medieval chapel 600 yards (550 metres) NNW of Treen, Zennor DESIGNATION: Scheduled Monument CONDITION: Generally satisfactory but with significant localised problems RRINCIPAL VULNERABILITY: Coastal erosion NEW ENTRY: No CONTACT: Ann Preston-Jones 07917 642388 SITE NAME: Treen Common barrows, Zennor DESIGNATION: Scheduled Monument LIST ENTRY NUMBER: 1004473 CONDITION: Generally satisfactory but with significant localised problems PRINCIPAL VULNERABILITY: No CONNER TYPE Mixed, multiple owners SITE NAME: Carclew, Mylor DESIGNATION: Registered Park and Garden grade II, 5 LBs, WHS CONDITION: Extensive significant problems VULNERABILITY: High TREND: Stable NEW ENTRY: No CONDITION: Extensive significant problems VULNERABILITY: High TREND: Stable NEW ENTRY: No CONSTRAIN Registered Park and Garden grade II, 5 LBs, WHS CONDITION: Extensive significant problems VULNERABILITY: High TREND: Stable NEW ENTRY: No CONSTRAIN REGISTER Private, multiple owners Conservation Statement has been prepared (January 202 for the core site.) Conservation Statement has been prepared (January 202 for the core site.) Contact: Jo McAllister 0117 975 0696 SITE NAME: Bodmin DESIGNATION: Conservation Area, 96 LBs, SM NEW ENTRY: No CONSTRAIN: No CONSERTIVE: No CONDITION: DESIGNATION: Conservation Area, 96 LBs, SM NEW ENTRY: No CONDITION: DESIGNATION: Conservation Area, 96 LBs, SM NEW ENTRY: No CONDITION: Designation: Conservation Area, 96 LBs, SM NEW ENTRY: No CONDITION: Designation: Conservation Area, 96 LBs, SM NEW ENTRY: No CONDITION: Designation: Designation: Conservation Area, 96 LBs, SM NEW ENTRY: No CONDITION: Designation: Designation: Designation: Conservation Area, 96 LBs, SM NEW ENTRY: No CONDITION: Designation: Designation: Designation: Designation: Designation: Designation: Conservation Area, 96 LBs, SM NEW ENTRY: No CONDITION: Designation: Designa	PRINCIPAL VULNERABILITY:	Plant growth		NEW ENTRY?:	No
DESIGNATION: Scheduled Monument LIST ENTRY NUMBER: 1004631 Generally satisfactory but with significant localised problems PRINCIPAL VULNERABILITY: Coastal erosion COWNER TYPE Charity (heritage) Charity (heritage) CONTACT: Ann Preston-Jones 07917 642388 SITE NAME: Treen Common barrows, Zennor Scheduled Monument LIST ENTRY NUMBER: 1004473 TREND: Deslining PRINCIPAL VULNERABILITY: No CONTACT: Ann Preston-Jones 07917 642388 PRINCIPAL VULNERABILITY: No CONTACT: Ann Preston-Jones 07917 642388 SITE NAME: Carclew, Mylor DESIGNATION: Registered Park and Garden grade II, 5 LBs, WHS CONDITION: Extensive significant problems VULNERABILITY: High TREND: Deslining Mid-C18 formal terraced and water gardens, together with an C18 landscape park. The main house burned down in 1934 and the sic is now in divided ownership. Infill residential development has taken place in the park belts, substantial areas of woodland have been cleared and mar individual parkand trees have been lost. The ruins of Carclew House, a IN Elisted building, were added to the HAR Register in 2017. A steering group has been established with the owners of Carclew House, and a Conservation Statement has been prepared (January 202 for the core site. Conservation Statement has been prepared (January 202 for the core site. Contact: Jo McAllister 0117 975 0696	OWNER TYPE:	Private		CONTACT:	Ann Preston-Jones 07917 642388
Generally satisfactory but with significant localised problems FRINCIPAL VULNERABILITY: Coastal erosion NEW ENTRY!: No OWNER TYPE Charity (heritage) CONTACT: Ann Preston-jones 07917 642388 SITE NAME: Treen Common barrows, Zennor DESIGNATION: Scheduled Monument LIST ENTRY NUMBER: LO04473 TREND: Declining Plant growth Mixed, multiple owners SITE NAME: Carclew, Mylor DESIGNATION: CONTACT: Ann Preston-jones 07917 642388 MId-CIB formal terraced and water gardens, together with an CIB landscape park. The main house burned down in 1934 and the site is now in divided ownership. Infill residential development has taken place in the park belts, substantial areas of woodland have been cleared and man individual parkland trees have been lost. The ruins of Carclew House, all is listed building, were added to the HAR Register in 2017. A steering group has been established with the owners of Carclew House, and a Conservation Statement has been prepared (January 202 for the core site. Bodmin DESIGNATION: CONDITION: DESIGNATION: OWNER TYPE: Private, multiple owners LIST ENTRY NUMBER: LIST ENTRY NUMBER: LOOST TIPE: DESIGNATION: CONDITION: DESIGNATION: OWNER TYPE: No OWNER TYPE: Private, multiple owners LIST ENTRY NUMBER: LOOST TIPE: DESIGNATION: CONDITION: DESIGNATION: CONDITION: DESIGNATION: CONDITION: DESIGNATION: DESIGNATION: CONDITION: DESIGNATION: DESIGN	SITE NAME:	Chapel Jane med	ieval chapel 600 yards (550 metre	s) NNW of Treen,	Zennor
PRINCIPAL VULNERABILITY: Coastal erosion NEW ENTRY!: No OWNER TYPE: Charity (heritage) CONTACT: Ann Preston-Jones 07917 642388 SITE NAME: Treen Common barrows, Zennor DESIGNATION: Scheduled Monument UST ENTRY NUMBER: 1004473 CONDITION: Generally satisfactory but with significant localised problems PRINCIPAL VULNERABILITY: No OWNER TYPE: Mixed, multiple owners STIE NAME: Carclew, Mylor DESIGNATION: Registered Park and Garden grade II, 5 LBs, WHS CONDITION: Extensive significant problems WILNERABILITY: High TREND: Stable NEW ENTRY!: No OWNER TYPE: Stable NEW ENTRY!: No OWNER TYPE: No OWNER TYPE: Private, multiple owners UNINERABILITY: No OWNER TYPE: Private, multiple owners UST ENAME: Carclew House, all* listed building, were added to the HAR Register in 2017. A steering group has been established with the owners of Carclew House, and a Conservation Statement has been prepared (January 202 for the core site. DESIGNATION: Conservation Area, 96 LBs, SM NEW ENTRY!: No CONDITION: DESIGNATION: Conservation Area, 96 LBs, SM NEW ENTRY!: No DESIGNATION: Deteriorating DESIGNATION: Deteriorating	DESIGNATION:	Scheduled Monur	ment	LIST ENTRY NUMBER:	1004631
CONTACT: Ann Preston-Jones 07917 642388 SITE NAME: Treen Common barrows, Zennor DESIGNATION: Scheduled Monument CONDITION: Generally satisfactory but with significant localised problems PRINCIPAL VULNERABILITY: Plant growth Mixed, multiple owners SITE NAME: Carclew, Mylor DESIGNATION: Registered Park and Garden grade II, 5 LBs, WHS CONDITION: Extensive significant problems VULNERABILITY: High TREND: Stable TREND: Stable NEW ENTRY: No CONTACT: Ann Preston-Jones 07917 642388 MIX-C18 formal terraced and water gardens, together with an C18 landscape park. The main house burned down in 1934 and the site is now in divided ownership. Infill residential development has taken place in the park belts, substantial areas of woodland have been cleared and mar individual parkland trees have been lost. The ruins of Carclew House, a II* listed building, were added to the HAR Register in 2017. A steering group has been established with the owners of Carclew House, and a Conservation Statement has been prepared (January 202 for the core site. DESIGNATION: Conservation Area, 96 LBs, SM NEW ENTRY: No TREND: Deteriorating	CONDITION:			TREND:	Stable
Treen Common barrows, Zennor Scheduled Monument CONDITION: Generally satisfactory but with significant localised problems Plant growth Mixed, multiple owners SITE NAME: CONTACT: Ann Preston-Jones 07917 642388 SITE NAME: CONTACT: Ann Preston-Jones 07917 642388 SITE NAME: CONTACT: Ann Preston-Jones 07917 642388 Mid-C18 formal terraced and water gardens, together with an C18 landscape park. The main house burned down in 1934 and the site is now in divided ownership. Infill residential development has taken place in the park belts, substantial areas of woodland have been cleared and mar individual parkland trees have been lost. The ruins of Carclew House, all Pilsted building, were added to the HAR Register in 2017. A steering group has been established with the owners of Carclew House, and a Conservation Statement has been prepared (January 202 for the core site. STE NAME: Bodmin DESIGNATION: Conservation Area, 96 LBs, SM NEW ENTRY!: No CONDITION: DESIGNATION: DESIGNATION: OWNER TYPE: Private, multiple owners UST ENTRY NUMBER: 1004473 TREND: Declining Decl	PRINCIPAL VULNERABILITY:	Coastal erosion		NEW ENTRY?:	No
DESIGNATION: Scheduled Monument Generally satisfactory but with significant localised problems PRINCIPAL VULNERABILITY: Plant growth OWNER TYPE: Mixed, multiple owners SITE NAME: Carclew, Mylor DESIGNATION: DESIGNATION: Extensive significant problems VULNERABILITY: High TREND: Stable NEW ENTRY?: No OWNER TYPE: No OWNER TYPE: No OWNER TYPE: OWNER TYPE: No OWNER TYPE: DESIGNATION: Stable NEW ENTRY?: No OWNER TYPE: DOWNER TYPE: DOWNER TYPE: No OWNER TYPE: DOWNER TYPE: DOWNER TYPE: No OWNER TYPE: DOWNER TYPE: DOWNER TYPE: DOWNER TYPE: Private, multiple owners LIST ENTRY NUMBER: LIST ENTRY NUMBER: LO00544 NEW ENTRY: No OWNER TYPE: DOWNER TYPE: DOWNER TYPE: DOWNER TYPE: DOWNER TYPE: Private, multiple owners LIST ENTRY NUMBER: LO00544 NEW ENTRY: No CONDITION: CONDITION: DESIGNATION: CONDITION: DESIGNATION: DESIGNATIO	OWNER TYPE:	Charity (heritage)		CONTACT:	Ann Preston-Jones 07917 642388
Generally satisfactory but with significant localised problems PRINCIPAL VULNERABILITY: Plant growth Mixed, multiple owners STE NAME: Carclew, Mylor DESIGNATION: Extensive significant problems VULNERABILITY: High TREND: Stable NEW ENTRY: No OWNER TYPE: Private, multiple owners DESIGNATION: Conservation Area, 96 LBs, SM DESIGNATION: Conservating Area, 96 LBs, SM CONDITION: Poor DESIGNATION: Description: Poor Declining NEW ENTRY: No CONTACT: Ann Preston-Jones 07917 642388 Mid-C18 formal terraced and water gardens, together with an C18 landscape park. The main house burned down in 1934 and the site is now in divided ownership. Infill residential development has taken place in the park belts, substantial areas of woodland have been cleared and mare individual parkland trees have been lost. The ruins of Carclew House, all* listed building, were added to the HAR Register in 2017. A steering group has been established with the owners of Carclew House, and a Conservation Statement has been prepared (January 202 for the core site.) Designation: Conservation Area, 96 LBs, SM NEW ENTRY: No TREND: Deteriorating	SITE NAME:	Treen Common	barrows, Zennor		
PRINCIPAL VULNERABILITY: Plant growth Mixed, multiple owners SITE NAME: Carclew, Mylor DESIGNATION: Registered Park and Garden grade II, 5 LBs, WHS CONDITION: Extensive significant problems VULNERABILITY: No Wind-C18 formal terraced and water gardens, together with an C18 landscape park. The main house burned down in 1934 and the site is now in divided ownership. Infill residential development has taken place in the park belts, substantial areas of woodland have been cleared and mar individual parkland trees have been lost. The ruins of Carclew House, a ll* listed building, were added to the HAR Register in 2017. A steering group has been established with the owners of Carclew House, and a Conservation Statement has been prepared (January 202 for the core site. OWNER TYPE: Private, multiple owners LIST ENTRY NUMBER: 1000544 Conservation Area, 96 LBs, SM NEW ENTRY?: No TREND: Designation: Designation: Poor TREND: Deteriorating	DESIGNATION:	Scheduled Monument		LIST ENTRY NUMBER:	1004473
Mixed, multiple owners CONTACT: Ann Preston-Jones 07917 642388 SITE NAME: Carclew, Mylor DESIGNATION: Registered Park and Garden grade II, 5 LBs, WHS CONDITION: Extensive significant problems VULNERABILITY: High TREND: Stable NEW ENTRY?: No OWNER TYPE: Private, multiple owners DESIGNATION: OWNER TYPE: Private, multiple owners LIST ENTRY NUMBER: 1000544 CONDITION: DESIGNATION: OCNODITION: OCNODITION: Poor TREND: Designation: Deteriorating Ann Preston-Jones 07917 642388 Mid-C18 formal terraced and water gardens, together wis an C18 landscape park. The main house burned down in 1934 and the site is now in divided ownership. Infill residential development has taken place in the park belts, substantial areas of woodland have been cleared and man individual parkland trees have been lost. The ruins of Carclew House, a II* listed building, were added to the HAR Register in 2017. A steering group has been established with the owners of Carclew House, and a Conservation Statement has been prepared (January 202 for the core site. OWNER TYPE: Private, multiple owners LIST ENTRY NUMBER: 1000544 Contact: Jo McAllister 0117 975 0696	CONDITION:		tory but with significant localised	TREND:	Declining
SITE NAME: Carclew, Mylor Registered Park and Garden grade II, 5 LBs, WHS CONDITION: Extensive significant problems VULNERABILITY: High TREND: Stable NEW ENTRY?: NO OWNER TYPE: Private, multiple owners UIST ENTRY NUMBER: ID00544 STEE NAME: Bodmin STEE NAME: STEE NAME: STEE NAME: Bodmin STEE NAME: STEE NAME: STEE NAME: Bodmin STEE NAME: STEE NAME: Bodmin STEENAME: STEENAME: Carclew, Mylor Mid-C18 formal terraced and water gardens, together wia an C18 landscape park. The main house burned down in 1934 and the site is now in divided ownership. Infill residential development has taken place in the park belts, substantial areas of woodland have been cleared and marindividual parkland trees have been lost. The ruins of Carclew House, a II* listed building, were added to the HAR Register in 2017. A steering group has been established with the owners of Carclew House, and a Conservation Statement has been prepared (January 202 for the core site. OWNER TYPE: Private, multiple owners UST ENTRY NUMBER: 1000544 Contact: Jo McAllister 0117 975 0696 STEE NAME: Bodmin Conservation Area, 96 LBs, SM NEW ENTRY?: No TREND: Deteriorating	PRINCIPAL VULNERABILITY:	Plant growth		NEW ENTRY?:	No
DESIGNATION: Registered Park and Garden grade II, 5 LBs, WHS CONDITION: Extensive significant problems VULNERABILITY: High TREND: Stable NEW ENTRY: NO OWNER TYPE: Private, multiple owners LIST ENTRY NUMBER: 1000544 Registered Park and Garden grade II, 5 LBs, WHS Registered Park and Garden grade II, 5 LBs, WHS Extensive significant problems vulnerable individual parkland trees have been cleared and mar individual parkland trees have been lost. The ruins of Carclew House, a II* listed building, were added to the HAR Register in 2017. A steering group has been established with the owners of Carclew House, and a Conservation Statement has been prepared (January 202 for the core site.) OWNER TYPE: Private, multiple owners LIST ENTRY NUMBER: 1000544 Contact: Jo McAllister 0117 975 0696 SITE NAME: Bodmin DESIGNATION: Conservation Area, 96 LBs, SM NEW ENTRY: No TREND: Deteriorating	OWNER TYPE:	Mixed, multiple o	wners	CONTACT:	Ann Preston-Jones 07917 642388
DESIGNATION: Registered Park and Garden grade II, 5 LBs, WHS CONDITION: Extensive significant problems VULNERABILITY: High TREND: Stable NEW ENTRY?: No OWNER TYPE: Private, multiple owners LIST ENTRY NUMBER: 1000544 Registered Park and Garden grade II, 5 LBs, WHS Extensive significant problems individual parkland trees have been cleared and mar individual parkland trees have been lost. The ruins of Carclew House, a II* listed building, were added to the HAR Register in 2017. A steering group has been established with the owners of Carclew House, and a Conservation Statement has been prepared (January 202 for the core site. Contact: Jo McAllister 0117 975 0696 SITE NAME: Bodmin DESIGNATION: Conservation Area, 96 LBs, SM NEW ENTRY?: No TREND: Deteriorating		SITE NAME:	Carclew, Mylor		
CONDITION: Extensive significant problems VULNERABILITY: High TREND: Stable NEW ENTRY?: No OWNER TYPE: Private, multiple owners LIST ENTRY NUMBER: 1000544 Bodmin DESIGNATION: Conservation Area, 96 LBs, SM CONDITION: Extensive significant problems substantial areas of woodland have been cleared and mar individual parkland trees have been lost. The ruins of Carclew House, a II* listed building, were added to the HAR Register in 2017. A steering group has been established with the owners of Carclew House, and a Conservation Statement has been prepared (January 202 for the core site.) Contact: Jo McAllister 0117 975 0696 SITE NAME: Bodmin DESIGNATION: Conservation Area, 96 LBs, SM NEW ENTRY?: No TREND: Deteriorating		DESIGNATION:	Registered Park and Garden grade II, 5 LBs, WHS	1934 and the site	e is now in divided ownership. Infill
VULNERABILITY: High TREND: Stable NEW ENTRY?: No OWNER TYPE: Private, multiple owners LIST ENTRY NUMBER: 1000544 Bodmin DESIGNATION: Conservation Area, 96 LBs, SM Poor Carclew House, a II* listed building, were added to the HAR Register in 2017. A steering group has been established with the owners of Carclew House, and a Conservation Statement has been prepared (January 202 for the core site.) Conservation Statement has been prepared (January 202 for the core site.) Contact: Jo McAllister 0117 975 0696		CONDITION:	Extensive significant problems		
NEW ENTRY?: No OWNER TYPE: Private, multiple owners LIST ENTRY NUMBER: 1000544 Bodmin DESIGNATION: Conservation Area, 96 LBs, SM CONDITION: Poor Conservation Statement has been prepared (January 202 for the core site.) Contact: Jo McAllister 0117 975 0696 Contact: Jo McAllister 0117 975 0696 New ENTRY?: No TREND: Deteriorating	1997年,1998年,1998年	VULNERABILITY:	High	Carclew House,	a II* listed building, were added to the
for the core site. OWNER TYPE: Private, multiple owners LIST ENTRY NUMBER: 1000544 Contact: Jo McAllister 0117 975 0696 SITE NAME: Bodmin DESIGNATION: Conservation Area, 96 LBs, SM NEW ENTRY?: No CONDITION: Poor TREND: Deteriorating		TREND:	Stable	established with	the owners of Carclew House, and a
OWNER TYPE: Private, multiple owners LIST ENTRY NUMBER: 1000544 Contact: Jo McAllister 0117 975 0696 SITE NAME: Bodmin DESIGNATION: Conservation Area, 96 LBs, SM NEW ENTRY?: No CONDITION: Poor TREND: Deteriorating		NEW ENTRY?:	No		
Bodmin DESIGNATION: Conservation Area, 96 LBs, SM NEW ENTRY?: No CONDITION: Poor TREND: Deteriorating	© Historic England	OWNER TYPE:	Private, multiple owners	ior the core site.	
DESIGNATION: Conservation Area, 96 LBs, SM NEW ENTRY?: No CONDITION: Poor TREND: Deteriorating		LIST ENTRY NUMBER: 1000544		Contact: Jo McAllister 0117 975 0696	
DESIGNATION: Conservation Area, 96 LBs, SM NEW ENTRY?: No CONDITION: Poor TREND: Deteriorating	SITE NAME:	Bodmin			
CONDITION: Poor TREND: Deteriorating	DESIGNATION:	-	ea, 96 LBs, SM	NEW ENTRY?:	No
· · · · · · · · · · · · · · · · · · ·	CONDITION:			TREND:	
	VULNERABILITY:	Low		CONTACT:	•

- Immediate risk of further rapid deterioration or loss of fabric; no
- B Immediate risk of further rapid deterioration or loss of fabric; solution agreed but not yet implemented.

 C Slow decay; no solution agreed.

- D Slow decay; solution agreed but not yet implemented.

 E Under repair or in fair to good repair, but no user identified; or under threat of vacancy with no obvious new user (applicable only to buildings capable of beneficial use) use).

Repair scheme in progress and (where applicable) end use or user identified; or functionally redundant buildings with new use agreed but not yet implemented.

NOTE Last year's priority category is shown in brackets (otherwise, New Entry is noted).

DEVON

DARTMOOR (NP)



© Historic England Archive

SITE NAME Gunpowder factory at Powder Mills, a partially enclosed stone hut circle settlement and round cairn, Dartmoor Forest, West Devon DESIGNATION: Scheduled Monument, 2 LBs CONDITION: Poor OCCUPANCY: Vacant/not in use PRIORITY CATEGORY: D (D) OWNER TYPE: Crown

Devon's only C19 gunpowder factory dates to 1844 and comprises at least 18 buildings involved in the production, storage and management of gunpowder. These buildings are now vacant and neglected, and there are unmanaged trees growing across the site. As a result of Historic England grant and match funding from the Duchy of Cornwall, repair works to the collapsed southern gable end of Building 9 have been undertaken. The grant will also fund arboreal works to remove trees and tree limbs that pose a wind blow threat. Tree works were undertaken in August 2019 after the end of nesting season.

Contact: Andy Crabb 01626 832093



© Historic England

SITE NAME: Church of St Petrock, Church Street, South Brent, South Hams Listed Place of Worship grade I, DESIGNATION: CONDITION: Poor PRIORITY CATEGORY: C(C)OWNER TYPE:

1016635

Religious organisation

LIST ENTRY NUMBER: 1147794

LIST ENTRY NUMBER:

C12 parish church of which the west tower (formerly at the crossing) of the originally cruciform church survives. The west end was demolished early C14 when the present nave was rebuilt with two transepts. North and south aisles of early C15, restored late C19. The congregation was awarded a National Lottery Heritage Fund Grant for Places of Worship and in 2016-17 the tower was grouted and repointed and the vestry roof was repaired however the nave roof remains in poor condition. Investigative work on damp ingress is also continuing in 2020.

Contact: Matthew Knight 01179 750675



SITE NAME: Church of St Thomas à Becket. Bridford, Teignbridge DESIGNATION: Listed Place of Worship grade I CONDITION: Fair PRIORITY CATEGORY: C(C)OWNER TYPE: Religious organisation LIST ENTRY NUMBER: 1097825

A medieval granite church in an exposed location on the southern fringe of Dartmoor National Park. The pointing on the tower is failing and falling, and this is allowing water ingress into the fabric. The church was awarded a Listed Places of Worship Roof Repair Grant but further work is still needed.

Contact: Matthew Knight 01179 750675



OWNER TYPE:

© Historic England

SITE NAME:	Parish Church of Holy Trinity, Church Hill, Buckfastleigh, Teignbridge
DESIGNATION:	Listed Place of Worship grade II*
CONDITION:	Poor
PRIORITY CATEGORY:	C (C)
OWNER TYPE:	Religious organisation
LIST ENTRY NUMBER:	1209920

Left gutted and roofless after fire on 20 July 1992. The stonework, especially the window tracery, needs further repair and vegetation removal from wall heads is required. Despite the fire damage, services are still held at the church.

Former parish church. Sited on a high hill. C13 tower; chancel and transepts possibly also C13 in origin; C15 aisles and chancel chapels. Thorough restoration in 1844-1845.

Contact: Matthew Knight 01179 750675

© Historic England			
SITE NAME:	Enclosure on the west side of the Erme valley below	w Stalldown, Corn	wood, South Hams
DESIGNATION:	Scheduled Monument	LIST ENTRY NUMBER:	1012767
CONDITION:	Generally satisfactory but with significant localised problems	TREND:	Declining
PRINCIPAL VULNERABILITY:	Plant growth	NEW ENTRY?:	No

PRIORITY CATEGORIES

- Immediate risk of further rapid deterioration or loss of fabric; no
- solution agreed. Immediate risk of further rapid deterioration or loss of fabric: solution agreed but not yet implemented.
- Slow decay; no solution agreed.
- Slow decay; solution agreed but F not yet implemented.

Private

- Under repair or in fair to good repair, but no user identified; or under threat of vacancy with no obvious new user (applicable only to buildings capable of beneficial
- Repair scheme in progress and (where applicable) end use or user identified; or functionally redundant buildings with new use agreed but not yet implemented.

Last year's priority category is shown in brackets (otherwise. New Entry is noted).

CONTACT:

I PA ΝP RPG

ABBREVIATIONS

Andy Crabb 01626 832093

Conservation Area Listed Building Local Planning Authority National Park Registered Park and Garden Scheduled Monument Unitary Authority World Heritage Site

SITE NAME:	The southern of three enclosures north of Ford W	aste, Cornwood, S	outh Hams
DESIGNATION:	Scheduled Monument	LIST ENTRY NUMBER:	1012700
CONDITION:	Generally satisfactory but with minor localised problems	TREND:	Declining
PRINCIPAL VULNERABILITY:	Plant growth	NEW ENTRY?:	No
OWNER TYPE:	Unknown	CONTACT:	Andy Crabb 01626 832093
SITE NAME:	Three unenclosed stone hut circles on the west sid South Hams	le of the Erme Valle	ey, north of Lower Piles, Cornwood,
DESIGNATION:	Scheduled Monument	LIST ENTRY NUMBER:	1012768
CONDITION:	Generally unsatisfactory with major localised problems	TREND:	Declining
PRINCIPAL VULNERABILITY:	Plant growth	NEW ENTRY?:	No
OWNER TYPE:	Private	CONTACT:	Andy Crabb 01626 832093
SITE NAME:	Two hut circles on the south east slope of Stalldow	vn, Cornwood, Sou	th Hams
DESIGNATION:	Scheduled Monument	LIST ENTRY NUMBER:	1012766
CONDITION:	Generally satisfactory but with significant localised problems	TREND:	Declining
PRINCIPAL VULNERABILITY:	Plant growth	NEW ENTRY?:	No
OWNER TYPE:	Private, multiple owners	CONTACT:	Andy Crabb 01626 832093
SITE NAME:	Unenclosed stone hut settlement north east of Yao	Isworthy, Cornwoo	od, South Hams
DESIGNATION:	Scheduled Monument	LIST ENTRY NUMBER:	1012771
CONDITION:	Generally unsatisfactory with major localised problems	TREND:	Declining
PRINCIPAL VULNERABILITY:	Plant growth	NEW ENTRY?:	No
OWNER TYPE:	Private, multiple owners	CONTACT:	Andy Crabb 01626 832093
SITE NAME:	Stall Moor circle and long stone row, Cornwood /	Dartmoor Forest /	Harford, South Hams
DESIGNATION:	Scheduled Monument	LIST ENTRY NUMBER:	1003287
CONDITION:	Generally satisfactory but with minor localised problems	TREND:	Declining
PRINCIPAL VULNERABILITY:	Natural erosion - extensive	NEW ENTRY?:	Yes
OWNER TYPE:	Crown	CONTACT:	Andy Crabb 01626 832093
SITE NAME:	Enclosure and hut circles east of Huntingdon Ford,	Dean Prior, South	Hams
DESIGNATION:	Scheduled Monument	LIST ENTRY NUMBER:	1002536
CONDITION:	Generally satisfactory but with significant localised problems	TREND:	Declining
PRINCIPAL VULNERABILITY:	Plant growth	NEW ENTRY?:	No
OWNER TYPE:	Private	CONTACT:	Andy Crabb 01626 832093
SITE NAME:	Agglomerated enclosure with hut circles, south of		rd, South Hams
DESIGNATION:	Scheduled Monument	LIST ENTRY NUMBER:	1009578
CONDITION:	Generally unsatisfactory with major localised problems	TREND:	Declining
PRINCIPAL VULNERABILITY:	Plant growth	NEW ENTRY?:	No

- Immediate risk of further rapid deterioration or loss of fabric; no
- B Immediate risk of further rapid deterioration or loss of fabric; solution agreed but not yet implemented.

 C Slow decay; no solution agreed.

- D Slow decay; solution agreed but F not yet implemented.

 E Under repair or in fair to good repair, but no user identified; or under threat of vacancy with no obvious new user (applicable only to buildings capable of beneficial use) use).

Repair scheme in progress and (where applicable) end use or user identified; or functionally redundant buildings with new use agreed but not yet implemented.

NOTE Last year's priority category is shown in brackets (otherwise, New Entry is noted).

ABBREVIATIONS

STEAMORE BOCOSURE With hut circles east of Addicombe, Harford, South Hams DEGRAMATION Scheduled Monument CONDITION Generally satisfactory but with significant localised problems SMINORA MUNICIPALITY: Plant growth Private CONDITION Generally satisfactory with major localised problems SCHEDULES AND CONTROL Private CONDITION Generally unsatisfactory with major localised problems SMINORA MUNICIPALITY: Plant growth Private CONDITION Generally unsatisfactory with major localised problems SCHEDULES AND CONTROL Private CONDITION Private CONDITION Private CONDITION Private CONDITION Private CONDITION CONDITION CONDITION Private CONDITION Private CONDITION C	HERITAGE AT RISK 2023 / SOU	JTH WEST / DARTMOOR (NP)			
Generally satisfactory but with significant localised problems PRINCIPLA MUNERABUTY Plant growth Private Enclosure with hut circles east of Addicombe, Harford, South Hams Designations Scheduled Monument Scheduled Monument Scheduled Monument Private Enclosure with hut circles as of Addicombe, Harford, South Hams Designations Scheduled Monument Scheduled Monument Private Private Private Private Enclosure with hut circles in Higher Piles newtake, Harford, South Hams Designations Scheduled Monument Enclosure with hut circles in Higher Piles newtake, Harford, South Hams Designations Scheduled Monument Scheduled Monument Enclosure with hut circles in Higher Piles newtake, Harford, South Hams Designations Scheduled Monument COMPRIANT Private Private Designations Private Private Designations Private Designations Private Designations	SITE NAME:	Enclosure with hut circles east of Addicombe, Har	ford, South Hams		
PRINCIPALALLINEARBILITY: Plant growth Private Enclosure with hut circles east of Addicombe, Harford, South Hams DESCRIATION Scheduled Monument Private Enclosure with hut circles east of Addicombe, Harford, South Hams DESCRIATION Scheduled Monument Plant growth Private Enclosure with hut circles in Higher Piles newtake, Harford, South Hams DESCRIATION Scheduled Monument Enclosure with hut circles in Higher Piles newtake, Harford, South Hams DESCRIATION Scheduled Monument Enclosure with hut circles in Higher Piles newtake, Harford, South Hams DESCRIATION Scheduled Monument Enclosure with hut circles in Higher Piles newtake, Harford, South Hams DESCRIATION Scheduled Monument Enclosure with hut circles in Higher Piles newtake, Harford, South Hams DESCRIATION Scheduled Monument Enclosure with hut circles to the north east of Piles Copse, Harford, South Hams DESCRIATION Enclosure with hut circles to the north east of Piles Copse, Harford, South Hams DESCRIATION Scheduled Monument Enclosure with hut circles to the north east of Piles Copse, Harford, South Hams DESCRIATION Scheduled Monument Enclosure with hut circles to the north east of Piles Copse, Harford, South Hams DESCRIATION Scheduled Monument Enclosure with hut circles to the north east of Piles Copse, Harford, South Hams DESCRIATION Scheduled Monument Enclosure with hut circles to the north east of Piles Copse, Harford, South Hams DESCRIATION Scheduled Monument Enclosure with hut circles to the north east of Piles Copse, Harford, South Hams DESCRIATION CONTRACT: Andy Crabb 01626 832093 AND CONTRACT: Andy Crabb 01626 832093 DESCRIATION Scheduled Monument Enclosure with hut circles and enclosure to south of Left Lake, Harford, South Hams DESCRIATION Scheduled Monument Enclosure with hut circles and enclosures near Hook Lane, Erme Valley, Harford, South Hams DESCRIATION Scheduled Monument Enclosure with hut circles and enclosures near Hook Lane, Erme Valley, Harford, South Hams DESCRIATION Scheduled Monument Enclosure	DESIGNATION:	Scheduled Monument	LIST ENTRY NUMBER:	1012484	
Andy Crabb 01626 832093 STENAME Enclosure with hut circles east of Addicombe, Harford, South Hams DESCANATION Scheduled Monument UST PATTER NUMBERS 1017609 Declining PRESCRA VULNEARABILYTY Private CONTACT: Andy Crabb 01626 832093 STENAME Enclosure with hut circles in Higher Piles newtake, Harford, South Hams DESCANATION Scheduled Monument UST ENTER NUMBERS 1013 110 Generally unsatisfactory with major localised problems PRESCRA VULNEARABILYTY Private CONTACT: Andy Crabb 01626 832093 STENAME Enclosure with hut circles in Higher Piles newtake, Harford, South Hams DESCANATION Scheduled Monument UST ENTER NUMBERS 1013 110 Generally unsatisfactory with major localised problems Private CONTACT: Andy Crabb 01626 832093 STENAME Private CONTACT: Andy Crabb 01626 832093 STENAME Private CONTACT: Andy Crabb 01626 832093 STENAME Private CONTACT: Andy Crabb 01626 832093 TIERRO Declining PRESCRA VULNEARABILYTY Plant growth Private CONTACT: Andy Crabb 01626 832093 TIERRO Declining PRESCRA VULNEARABILYTY Plant growth Private CONTACT: Andy Crabb 01626 832093 STENAME Hut circles and enclosure to south of Left Lake, Harford, South Hams DESCANATION Scheduled Monument UST ENTER NUMBERS 1004574 Declining PRESCRA VULNEARABILYTY Plant growth No CONTACT: Andy Crabb 01626 832093 TIERRO Declining PRESCRA VULNEARABILYTY Plant growth No CONTACT: Andy Crabb 01626 832093 TIERRO DECLINING TIERRO	CONDITION:		TREND:	Declining	
Enclosure with hut circles east of Addicombe, Harford, South Hams DESIGNATION Scheduled Monument SERVICE SCHEDING Scheduled Monument SERVICE SCHEDING S	PRINCIPAL VULNERABILITY:	Plant growth	NEW ENTRY?:	No	
DESIGNATION: Scheduled Monument UST ENTRY NUMBER: 1017609 CONDITION: Generally unsatisfactory with major localised problems PRENCIPLY VULNEAUGHT? Plant growth NEW ENTRY: No OWNER TYPE: Private CONTACT: Andy Crabb 01626 832093 SITE NAME: Enclosure with hut circles in Higher Piles newtake, Harford, South Hams DESIGNATION: Scheduled Monument UST ENTRY NUMBER: 1013110 CONDITION: Generally unsatisfactory with major localised problems Private CONTACT: No OWNER TYPE: NO O	OWNER TYPE:	Private	CONTACT:	Andy Crabb 01626 832093	
Generally unsatisfactory with major localised problems PRINCIPAL VALIDATE AND Private Private Enclosure with hut circles in Higher Piles newtake, Harford, South Hams DESIGNATION Scheduled Monument Scheduled Monument Use in higher Piles newtake, Harford, South Hams DESIGNATION Scheduled Monument CONDITION Generally unsatisfactory with major localised problems PRINCIPAL VALIDATE AND CONTACT: Andy Crabb 01626 832093 PRINCIPAL VALIDATE AND CONTACT: AN	SITE NAME:	Enclosure with hut circles east of Addicombe, Har	ford, South Hams		
PRINCIPLE VULNERABILITY: Plant growth NEW BYIRY: No CONTACT: Andy Crabb 01626 832093 STEENAME Enclosure with hut circles in Higher Piles newtake, Harford, South Hams STEENAME Enclosure with hut circles in Higher Piles newtake, Harford, South Hams STEENAME Enclosure with hut circles in Higher Piles newtake, Harford, South Hams STEENAME Enclosure with hut circles to the north east of Piles Copes, Harford, South Hams STEENAME Private CONTACT: Andy Crabb 01626 832093 STEENAME Enclosure with hut circles to the north east of Piles Copes, Harford, South Hams STEENAME Enclosure with hut circles to the north east of Piles Copes, Harford, South Hams STEENAME Declining STEENAME Declining STEENAME Private CONTACT: Andy Crabb 01626 832093 STEENAME PRIVATE Private CONTACT: Andy Crabb 01626 832093 STEENAME Hut circles and enclosure to south of Left Lake, Harford, South Hams STEENAME Declining STEENAME Hut circles and enclosure to south of Left Lake, Harford, South Hams STEENAME Declining STEENAME Declining STEENAME Declining STEENAME Scheduled Monument LIST ENTRY NUMBER 1004574 CONDITION Generally satisfactory but with significant localised problems Scheduled Monument LIST ENTRY NUMBER 1004574 CONDITION Declining PRINCIPLY VULNERABILITY: Plant growth No OWNER TYTE: No OWNER TY	DESIGNATION:	Scheduled Monument	LIST ENTRY NUMBER:	1017609	
OWNER TYPE: Private Enclosure with hut circles in Higher Piles newtake, Harford, South Hams DESIGNATION: Scheduled Monument LIST ENTER NUMBER: IO 13110 Generally unsatisfactory with major localised problems Private CONTACT: Private CONTACT: Andy Crabb 01626 832093 STEENAME Enclosure with hut circles to the north east of Piles Copse, Harford, South Hams DESIGNATION: Scheduled Monument LIST ENTER NUMBER: IO 13106 CONTACT: Andy Crabb 01626 832093 STEENAME Enclosure with hut circles to the north east of Piles Copse, Harford, South Hams DESIGNATION: Scheduled Monument LIST ENTER NUMBER: IO 13106 CONTACT: Andy Crabb 01626 832093 TREND: DEClining PRINCIPAL VALUERABILITY: Plant growth No OWNER TYPE: Private CONTACT: Andy Crabb 01626 832093 STEENAME: DESIGNATION: Scheduled Monument LIST ENTER NUMBER: IO 04574 CONTACT: Andy Crabb 01626 832093 STEENAME: DESIGNATION: Scheduled Monument LIST ENTER NUMBER: IO 04574 CONTACT: Andy Crabb 01626 832093 STEENAME: DESIGNATION: Scheduled Monument LIST ENTER NUMBER: IO 04574 CONTACT: Andy Crabb 01626 832093 STEENAME: DESIGNATION: Scheduled Monument LIST ENTER NUMBER: IO 02493 CONTACT: Andy Crabb 01626 832093 STEENAME: DESIGNATION: Scheduled Monument LIST ENTER NUMBER: IO 02493 CONTACT: Andy Crabb 01626 832093 STEENAME: DESIGNATION: Scheduled Monument LIST ENTER NUMBER: IO 02493 CONTACT: Andy Crabb 01626 832093 TREND: DEClining PRINCIPAL VALUERABBUTY: Plant growth No OWNER TYPE: No	CONDITION:		TREND:	Declining	
Enclosure with hut circles in Higher Piles newtake, Harford, South Harms Scheduled Monument USTENTRY NUMBER 1013110 Generally unsatisfactory with major localised problems RRINGIPAL WUNERABULTY: Plant growth Private CONTACT: Andy Crabb 01626 832093 SITE NAME Enclosure with hut circles to the north east of Piles Copse, Harford, South Harms DESIGNATIONE Scheduled Monument USTENTRY NUMBER: DESIGNATIONE Scheduled Monument USTENTRY NUMBER: DESIGNATIONE Scheduled Monument USTENTRY NUMBER: DESIGNATIONE Private CONTACT: Andy Crabb 01626 832093 RRINGIPAL WUNERABULTY: Plant growth NEW ENTRY: No OWNER TYPE Private CONTACT: Andy Crabb 01626 832093 STE NAME Hut circles and enclosure to south of Left Lake, Harford, South Harms DESIGNATIONE Scheduled Monument USTENTRY NUMBER: DESIGNATIONE Scheduled Monument USTENTRY NUMBER: DESIGNATIONE Scheduled Monument USTENTRY NUMBER: No OWNER TYPE Private CONTACT: Andy Crabb 01626 832093 STE NAME Hut growth NEW ENTRY: No OWNER TYPE: Private CONTACT: Andy Crabb 01626 832093 STE NAME Steeperally satisfactory but with significant localised TREND: Declining PRINCIPAL WUNERABULTY: Plant growth NEW ENTRY: No OWNER TYPE: Private CONTACT: Andy Crabb 01626 832093 STE NAME Stone row, cairn and enclosures near Hook Lane, Erme Valley, Harford, South Hams DESIGNATIONE Scheduled Monument USTENTRY NUMBER: DESIGNATIONE Scheduled Monument USTENTRY NUMBER: Declining PRINCIPAL WUNERABULTY: Plant growth NEW ENTRY: No OWNER TYPE Private CONTACT: Andy Crabb 01626 832093 TREND: Declining PRINCIPAL WUNERABULTY: No OWNER TYPE Private Linenclosed stone hut settlement on the east side of the Erme Valley, North Harford Moor, Harford, Hams DESIGNATIONE Scheduled Monument UST ENTRY NUMBER 1012747 Generally satisfactory but with significant localised problems PRINCIPAL WUNERABULTY: Plant growth NEW ENTRY: No DESIGNATIONE DEClining PRINCIPAL WUNERABULTY: Plant growth NEW ENTRY: No DESIGNATIONE DEClining PRINCIPAL WUNERABULTY: Plant growth NEW ENTRY: No DESIGNATIONE DECLINED DECLINING DECLINED DECLINING DECLIN	PRINCIPAL VULNERABILITY:	Plant growth	NEW ENTRY?:	No	
DESIGNATION Scheduled Monument LIST ENTRY NUMBER 1013110 CONDITION Generally unsatisfactory with major localised problems PRINCIPAL VULNERABULTY: Plant growth NEW ENTRY: No OWNER TYPE Private CONTACT: Andy Crabb 01626 832093 SITE NAME: Enclosure with hut circles to the north east of Piles Copse, Harford, South Hams DESIGNATION Scheduled Monument LIST ENTRY NUMBER: 1013106 CONDITION: Generally satisfactory but with significant localised problems PRINCIPAL VULNERABULTY: Plant growth NEW ENTRY: No OWNER TYPE Hut circles and enclosure to south of Left Lake, Harford, South Hams DESIGNATION Scheduled Monument LIST ENTRY NUMBER: 1004574 TREND: Declining PRINCIPAL VULNERABULTY: Plant growth Scheduled Monument LIST ENTRY NUMBER: 1004574 CONDITION: Generally satisfactory but with significant localised problems PRINCIPAL VULNERABULTY: Plant growth NEW ENTRY: No OWNER TYPE Private CONTACT: Andy Crabb 01626 832093 SITE NAME: Stone row, cairn and enclosures near Hook Lane, Erme Valley, Harford, South Hams DESIGNATION Scheduled Monument LIST ENTRY NUMBER: 1002493 SITE NAME: Stone row, cairn and enclosures near Hook Lane, Erme Valley, Harford, South Hams DESIGNATION Scheduled Monument LIST ENTRY NUMBER: 1002493 SITE NAME: Stone row, cairn and enclosures near Hook Lane, Erme Valley, Harford, South Hams DESIGNATION: Scheduled Monument LIST ENTRY NUMBER: 1002493 TREND: Declining PRINCIPAL VULNERABULTY: Plant growth NEW ENTRY: No OWNER TYPE: Private CONTACT: Andy Crabb 01626 832093 SITE NAME: Harford Monument LIST ENTRY NUMBER: 1012747 Generally satisfactory but with significant localised problems DESIGNATION: Scheduled Monument LIST ENTRY NUMBER: 1012747 Generally satisfactory but with significant localised problems DESIGNATION: Scheduled Monument LIST ENTRY NUMBER: 1012747 Generally satisfactory but with significant localised problems DESIGNATION: Scheduled Monument LIST ENTRY NUMBER: 1012747 Generally satisfactory but with significant localised problems DESIGNATION: NEW ENTRY: No	OWNER TYPE:	Private	CONTACT:	Andy Crabb 01626 832093	
Generally unsatisfactory with major localised problems PRINCIPAL VULNERABILITY: Plant growth Private CONTACT: Andy Crabb 01626 832093 SITE NAME: Enclosure with hut circles to the north east of Piles Copse, Harford, South Hams DESIGNATION: Scheduled Monument UST ENTRY NUMBER: [0]3106 CONDITION: Generally satisfactory but with significant localised problems PRINCIPAL VULNERABILITY: Plant growth NEW ENTRY: No OWNER TYPE Private CONTACT: Andy Crabb 01626 832093 SITE NAME: Hut circles and enclosure to south of Left Lake, Harford, South Hams DESIGNATION: Scheduled Monument UST ENTRY NUMBER: [004574] CONDITION: Generally satisfactory but with significant localised problems PRINCIPAL VULNERABILITY: Plant growth LUST ENTRY NUMBER: [004574] CONDITION: Generally satisfactory but with significant localised problems PRINCIPAL VULNERABILITY: Plant growth NEW ENTRY: No CONTACT: Andy Crabb 01626 832093 SITE NAME: Stone row, cairn and enclosures near Hook Lane, Erme Valley, Harford, South Hams DESIGNATION: Scheduled Monument UST ENTRY NUMBER: [002493] SITE NAME: Stone row, cairn and enclosures near Hook Lane, Erme Valley, Harford, South Hams DESIGNATION: Scheduled Monument UST ENTRY NUMBER: [002493] ERBINCIPAL VULNERABILITY: Plant growth NEW ENTRY: No OWNER TYPE Private CONTACT: Andy Crabb 01626 832093 SITE NAME: Unenclosed stone hut settlement on the east side of the Erme Valley, North Harford Moor, Harford, Hams DESIGNATION: Scheduled Monument UST ENTRY NUMBER: [1012747] CONDITION: Generally satisfactory but with significant localised TREND: Declining DESIGNATION: Scheduled Monument UST ENTRY NUMBER: [1012747] Generally satisfactory but with significant localised TREND: Declining PRINCIPAL VULNERABILITY: Plant growth INSTERNABILITY: North Harford Moor, Harford, Hams DESIGNATION: Scheduled Monument UST ENTRY NUMBER: [1012747] CONDITION: Plant growth INSTERNABILITY: No	SITE NAME:	Enclosure with hut circles in Higher Piles newtake,	, Harford, South Ha	ıms	
PRINCIPAL VULNERABILITY: Plant growth Private CONTACT: Andy Crabb 01626 832093 SITE NAME: Enclosure with hut circles to the north east of Piles Copse, Harford, South Hams DESIGNATION: Scheduled Monument UST ENTRY NUMBER: 1013106 CONDITION: Generally satisfactory but with significant localised problems PRINCIPAL VULNERABILITY: Plant growth NEW ENTRY: No OWNER TYPE: Private CONTACT: Andy Crabb 01626 832093 SITE NAME: Hut circles and enclosure to south of Left Lake, Harford, South Hams DESIGNATION: Scheduled Monument UST ENTRY NUMBER: 1004574 CONDITION: Generally satisfactory but with significant localised problems PRINCIPAL VULNERABILITY: Plant growth NEW ENTRY: No OWNER TYPE: Private CONTACT: Andy Crabb 01626 832093 SITE NAME: Stone row, cairn and enclosures near Hook Lane, Erme Valley, Harford, South Hams DESIGNATION: Scheduled Monument UST ENTRY NUMBER: 1002493 SITE NAME: Stone row, cairn and enclosures near Hook Lane, Erme Valley, Harford, South Hams DESIGNATION: Scheduled Monument UST ENTRY NUMBER: 1002493 Generally unsatisfactory with major localised problems PRINCIPAL VULNERABILITY: No OWNER TYPE: Private CONTACT: Andy Crabb 01626 832093 SITE NAME: Stone row, cairn and enclosures near Hook Lane, Erme Valley, Harford, South Hams DESIGNATION: Scheduled Monument UST ENTRY NUMBER: 1002493 Generally unsatisfactory with major localised problems PRINCIPAL VULNERABILITY: No OWNER TYPE: Private Unenclosed stone hut settlement on the east side of the Erme Valley, North Harford Moor, Harford, Hams Scheduled Monument UST ENTRY NUMBER: 1012747 Generally satisfactory but with significant localised TREND: Declining PRINCIPAL VULNERABILITY: Noether 1012747 Generally satisfactory but with significant localised TREND: Declining	DESIGNATION:	Scheduled Monument	LIST ENTRY NUMBER:	1013110	
OWNER TYPE Private Enclosure with hut circles to the north east of Piles Copse, Harford, South Hams DESIGNATION: Scheduled Monument LIST ENTRY NUMBER: 1013106 CONDITION: Generally satisfactory but with significant localised problems PRINCIPAL VULNERABILITY: Plant growth NEW ENTRY: No OWNER TYPE Private CONTACT: Andy Crabb 01626 832093 SITE NAME: Hut circles and enclosure to south of Left Lake, Harford, South Hams DESIGNATION: Scheduled Monument LIST ENTRY NUMBER: 1004574 CONDITION: Generally satisfactory but with significant localised problems PRINCIPAL VULNERABILITY: Plant growth NEW ENTRY: No OWNER TYPE: Private CONTACT: Andy Crabb 01626 832093 SITE NAME: Stone row, cairn and enclosures near Hook Lane, Erme Valley, Harford, South Hams DESIGNATION: Scheduled Monument LIST ENTRY NUMBER: 1002493 SITE NAME: Stone row, cairn and enclosures near Hook Lane, Erme Valley, Harford, South Hams DESIGNATION: Scheduled Monument LIST ENTRY NUMBER: 1002493 SITE NAME: Stone row, cairn and enclosures near Hook Lane, Erme Valley, Harford, South Hams DESIGNATION: Scheduled Monument LIST ENTRY NUMBER: 1002493 CONDITION: Generally unsatisfactory with major localised problems PRINCIPAL VULNERABILITY: Plant growth NEW ENTRY: No OWNER TYPE: Private CONTACT: Andy Crabb 01626 832093 SITE NAME: Unenclosed stone hut settlement on the east side of the Erme Valley, North Harford Moor, Harford, Hams DESIGNATION: Scheduled Monument LIST ENTRY NUMBER: 1012747 CONDITION: Generally satisfactory but with significant localised problems PRINCIPAL VULNERABILITY: Plant growth New ENTRY: No	CONDITION:		TREND:	Declining	
Enclosure with hut circles to the north east of Piles Copse, Harford, South Hams DESIGNATION: Scheduled Monument CONDITION: Generally satisfactory but with significant localised problems PRINCIPAL VULNERABILITY: Plant growth NEW ENTRY: No OWNER TYPE: Private CONTACT: Andy Crabb 01626 832093 SITE NAME: Hut circles and enclosure to south of Left Lake, Harford, South Hams DESIGNATION: Scheduled Monument CONDITION: Generally satisfactory but with significant localised problems PRINCIPAL VULNERABILITY: Plant growth NEW ENTRY: No OWNER TYPE: Private CONTACT: Andy Crabb 01626 832093 SITE NAME: Stone row, cairn and enclosures near Hook Lane, Erme Valley, Harford, South Hams DESIGNATION: Scheduled Monument LIST ENTRY NUMBER: 1002493 SITE NAME: Stone row, cairn and enclosures near Hook Lane, Erme Valley, Harford, South Hams DESIGNATION: Scheduled Monument LIST ENTRY NUMBER: 1002493 CONDITION: Generally unsatisfactory with major localised problems PRINCIPAL VULNERABILITY: Plant growth New ENTRY: No OWNER TYPE: Private CONTACT: Andy Crabb 01626 832093 SITE NAME: Unenclosed stone hut settlement on the east side of the Erme Valley, North Harford Moor, Harford, Hams DESIGNATION: Scheduled Monument LIST ENTRY NUMBER: 1012747 Andy Crabb 01626 832093 SITE NAME: Unenclosed stone hut settlement on the east side of the Erme Valley, North Harford Moor, Harford, Hams DESIGNATION: Scheduled Monument LIST ENTRY NUMBER: 1012747 CONDITION: Generally satisfactory but with significant localised problems PRINCIPAL VULNERABILITY: Declining Declining PRINCIPAL VULNERABILITY: Plant growth NEW ENTRY: No Declining	PRINCIPAL VULNERABILITY:	Plant growth	NEW ENTRY?:	No	
DESIGNATION: Scheduled Monument UST ENTRY NUMBER: 1013106 CONDITION: Generally satisfactory but with significant localised problems PRINCIPAL VULNERABILITY: Plant growth NEW ENTRYP: No OWNER TYPE: Private CONTACT: Andy Crabb 01626 832093 SITE NAME: Hut circles and enclosure to south of Left Lake, Harford, South Hams DESIGNATION: Scheduled Monument CONDITION: Generally satisfactory but with significant localised problems PRINCIPAL VULNERABILITY: Plant growth NEW ENTRYP: No OWNER TYPE: Private CONTACT: Andy Crabb 01626 832093 SITE NAME: Stone row, cairn and enclosures near Hook Lane, Erme Valley, Harford, South Hams DESIGNATION: Scheduled Monument UST ENTRY NUMBER: 1002493 SITE NAME: Stone row, cairn and enclosures near Hook Lane, Erme Valley, Harford, South Hams DESIGNATION: Scheduled Monument UST ENTRY NUMBER: 1002493 CONDITION: Generally unsatisfactory with major localised problems PRINCIPAL VULNERABILITY: Plant growth NEW ENTRYP: No OWNER TYPE: Private CONTACT: Andy Crabb 01626 832093 SITE NAME: Unenclosed stone hut settlement on the east side of the Erme Valley, North Harford Moor, Harford, Hams DESIGNATION: Scheduled Monument Unenclosed stone hut settlement on the east side of the Erme Valley, North Harford Moor, Harford, Hams DESIGNATION: Scheduled Monument Unenclosed stone hut settlement on the east side of the Erme Valley, North Harford Moor, Harford, Hams DESIGNATION: Scheduled Monument UST ENTRY NUMBER: 1012747 CONDITION: Generally satisfactory but with significant localised problems PRINCIPAL VULNERABILITY: Plant growth NEW ENTRY: No	OWNER TYPE:	Private	CONTACT:	Andy Crabb 01626 832093	
Generally satisfactory but with significant localised problems PRINCIPAL VULNERABILITY: Plant growth NEW ENTRYP: No OWNER TYPE: Private CONTACT: Andy Crabb 01626 832093 SITE NAME: Hut circles and enclosure to south of Left Lake, Harford, South Hams DESIGNATION: Scheduled Monument CONDITION: Generally satisfactory but with significant localised problems PRINCIPAL VULNERABILITY: Plant growth OWNER TYPE: Private CONTACT: Andy Crabb 01626 832093 SITE NAME: Stone row, cairn and enclosures near Hook Lane, Erme Valley, Harford, South Hams DESIGNATION: Scheduled Monument UST ENTRY NUMBER: 1002493 SITE NAME: Stone row, cairn and enclosures near Hook Lane, Erme Valley, Harford, South Hams DESIGNATION: Scheduled Monument UST ENTRY NUMBER: 1002493 CONDITION: Generally unsatisfactory with major localised problems PRINCIPAL VULNERABILITY: Plant growth NEW ENTRYP: No OWNER TYPE: Private CONTACT: Andy Crabb 01626 832093 SITE NAME: Unenclosed stone hut settlement on the east side of the Erme Valley, North Harford Moor, Harford, Hams DESIGNATION: Scheduled Monument Unenclosed stone hut settlement on the east side of the Erme Valley, North Harford Moor, Harford, Hams DESIGNATION: Scheduled Monument UST ENTRY NUMBER: 1012747 CONDITION: Generally satisfactory but with significant localised problems PRINCIPAL VULNERABILITY: Plant growth NEW ENTRYP: No	SITE NAME:	Enclosure with hut circles to the north east of Piles Copse, Harford, South Hams			
PRINCIPAL VULNERABILITY: Plant growth NEW ENTRY: No OWNER TYPE: Private Private CONTACT: Andy Crabb 01626 832093 SITE NAME: Hut circles and enclosure to south of Left Lake, Harford, South Hams DESIGNATION: Scheduled Monument LIST ENTRY NUMBER: 1004574 CONDITION: Generally satisfactory but with significant localised problems PRINCIPAL VULNERABILITY: Plant growth NEW ENTRY: No OWNER TYPE: Private Stone row, cairn and enclosures near Hook Lane, Erme Valley, Harford, South Hams DESIGNATION: Scheduled Monument LIST ENTRY NUMBER: 1002493 DESIGNATION: Scheduled Monument LIST ENTRY NUMBER: 1002493 CONDITION: Generally unsatisfactory with major localised problems PRINCIPAL VULNERABILITY: Plant growth NEW ENTRY: No OWNER TYPE: Private CONTACT: Andy Crabb 01626 832093 SITE NAME: Declining PRINCIPAL VULNERABILITY: No OWNER TYPE: Private CONTACT: Andy Crabb 01626 832093 TREND: Declining Declining PRINCIPAL VULNERABILITY: No CONTACT: Andy Crabb 01626 832093 TREND: Declining PRINCIPAL VULNERABILITY: No CONTACT: Andy Crabb 01626 832093 TREND: Declining PRINCIPAL VULNERABILITY: No DESIGNATION: Scheduled Monument LIST ENTRY NUMBER: 1012747 CONDITION: Generally satisfactory but with significant localised problems PRINCIPAL VULNERABILITY: Plant growth NEW ENTRY: No	DESIGNATION:	Scheduled Monument	LIST ENTRY NUMBER:	1013106	
OWNER TYPE: Private CONTACT: Andy Crabb 01626 832093 SITE NAME: Hut circles and enclosure to south of Left Lake, Harford, South Hams DESIGNATION: Scheduled Monument LIST ENTRY NUMBER: 1004574 CONDITION: Generally satisfactory but with significant localised problems PRINCIPAL VULNERABILITY: Plant growth NEW ENTRY?: No OWNER TYPE: Stone row, cairn and enclosures near Hook Lane, Erme Valley, Harford, South Hams DESIGNATION: Scheduled Monument LIST ENTRY NUMBER: 1002493 CONDITION: Generally unsatisfactory with major localised problems PRINCIPAL VULNERABILITY: Plant growth NEW ENTRY?: No OWNER TYPE: Private CONTACT: Andy Crabb 01626 832093 SITE NAME: Declining PRINCIPAL VULNERABILITY: No OWNER TYPE: Private CONTACT: Andy Crabb 01626 832093 SITE NAME: Unenclosed stone hut settlement on the east side of the Erme Valley, North Harford Moor, Harford, Hams DESIGNATION: Scheduled Monument UST ENTRY NUMBER: 1012747 CONDITION: Generally satisfactory but with significant localised problems PRINCIPAL VULNERABILITY: Declining PRINCIPAL VULNERABILITY: Plant growth New ENTRY?: No	CONDITION:		TREND:	Declining	
SITE NAME: Hut circles and enclosure to south of Left Lake, Harford, South Hams DESIGNATION: Scheduled Monument LIST ENTRY NUMBER: 1004574 CONDITION: Generally satisfactory but with significant localised problems PRINCIPAL VULNERABILITY: Plant growth NEW ENTRYP: No OWNER TYPE: Private CONTACT: Andy Crabb 01626 832093 SITE NAME: Stone row, cairn and enclosures near Hook Lane, Erme Valley, Harford, South Hams DESIGNATION: Scheduled Monument LIST ENTRY NUMBER: 1002493 CONDITION: Generally unsatisfactory with major localised problems PRINCIPAL VULNERABILITY: Plant growth NEW ENTRYP: No OWNER TYPE: Private CONTACT: Andy Crabb 01626 832093 SITE NAME: Unenclosed stone hut settlement on the east side of the Erme Valley, North Harford Moor, Harford, Hams DESIGNATION: Scheduled Monument LIST ENTRY NUMBER: 1012747 CONDITION: Generally satisfactory but with significant localised problems PRINCIPAL VULNERABILITY: Plant growth With significant localised problems PRINCIPAL VULNERABILITY: Plant growth NEW ENTRYP: No PRINCIPAL VULNERABILITY: Plant growth NEW ENTRYP: No PRINCIPAL VULNERABILITY: Plant growth NEW ENTRYP: No	PRINCIPAL VULNERABILITY:	Plant growth	NEW ENTRY?:	No	
Designation: Scheduled Monument LIST ENTRY NUMBER: 1004574 CONDITION: Generally satisfactory but with significant localised problems PRINCIPAL VULNERABILITY: Plant growth NEW ENTRYP: No OWNER TYPE: Private CONTACT: Andy Crabb 01626 832093 SITE NAME: Stone row, cairn and enclosures near Hook Lane, Erme Valley, Harford, South Hams DESIGNATION: Scheduled Monument LIST ENTRY NUMBER: 1002493 CONDITION: Generally unsatisfactory with major localised problems PRINCIPAL VULNERABILITY: Plant growth NEW ENTRYP: No OWNER TYPE: Private Unenclosed stone hut settlement on the east side of the Erme Valley, North Harford Moor, Harford, Hams DESIGNATION: Scheduled Monument LIST ENTRY NUMBER: 1012747 CONDITION: Generally satisfactory but with significant localised problems PRINCIPAL VULNERABILITY: Plant growth NEW ENTRY NUMBER: 1012747 CONDITION: Generally satisfactory but with significant localised problems PRINCIPAL VULNERABILITY: Plant growth NEW ENTRYP: No	OWNER TYPE:	Private	CONTACT:	Andy Crabb 01626 832093	
Generally satisfactory but with significant localised problems PRINCIPAL VULNERABILITY: Plant growth Private Stone row, cairn and enclosures near Hook Lane, Erme Valley, Harford, South Hams DESIGNATION: Scheduled Monument Generally unsatisfactory with major localised problems PRINCIPAL VULNERABILITY: Plant growth Designation: Contact: Andy Crabb 01626 832093 TREND: Declining PRINCIPAL VULNERABILITY: Plant growth Designation: Contact: Andy Crabb 01626 832093 SITE NAME: Unenclosed stone hut settlement on the east side of the Erme Valley, North Harford Moor, Harford, Hams DESIGNATION: Scheduled Monument Declining PRINCIPAL VULNERABILITY: Declining PRINCIPAL VULNERABILITY: Declining PRINCIPAL VULNERABILITY: No Declining PRINCIPAL VULNERABILITY: Declining PRINCIPAL VULNERABILITY: Plant growth No	SITE NAME:	Hut circles and enclosure to south of Left Lake, H	arford, South Hams		
problems problems PRINCIPAL VULNERABILITY: Plant growth Private Private Stone row, cairn and enclosures near Hook Lane, Erme Valley, Harford, South Hams DESIGNATION: Scheduled Monument LIST ENTRY NUMBER: Private CONTACT: Andy Crabb 01626 832093 Declining PRINCIPAL VULNERABILITY: Plant growth Private CONTACT: Andy Crabb 01626 832093 TREND: Declining PRINCIPAL VULNERABILITY: Plant growth NEW ENTRY: NO CONTACT: Andy Crabb 01626 832093 Declining PRINCIPAL VULNERABILITY: Private Unenclosed stone hut settlement on the east side of the Erme Valley, North Harford Moor, Harford, Hams DESIGNATION: Scheduled Monument LIST ENTRY NUMBER: 1012747 CONDITION: Generally satisfactory but with significant localised problems PRINCIPAL VULNERABILITY: Plant growth NEW ENTRY: No	DESIGNATION:	Scheduled Monument	LIST ENTRY NUMBER:	1004574	
OWNER TYPE: Private CONTACT: Andy Crabb 01626 832093 SITE NAME: Stone row, cairn and enclosures near Hook Lane, Erme Valley, Harford, South Hams DESIGNATION: Scheduled Monument LIST ENTRY NUMBER: 1002493 CONDITION: Generally unsatisfactory with major localised problems PRINCIPAL VULNERABILITY: Plant growth New ENTRY?: No CONTACT: Andy Crabb 01626 832093 TREND: Declining Declining Private CONTACT: Andy Crabb 01626 832093 TREND: North Harford Moor, Harford, Hams DESIGNATION: Scheduled Monument LIST ENTRY NUMBER: 1012747 CONDITION: Generally satisfactory but with significant localised problems PRINCIPAL VULNERABILITY: Plant growth New ENTRY?: No	CONDITION:		TREND:	Declining	
Stone row, cairn and enclosures near Hook Lane, Erme Valley, Harford, South Hams DESIGNATION: Scheduled Monument LIST ENTRY NUMBER: 1002493 CONDITION: Generally unsatisfactory with major localised problems PRINCIPAL VULNERABILITY: Plant growth NEW ENTRY?: No CONTACT: Andy Crabb 01626 832093 Unenclosed stone hut settlement on the east side of the Erme Valley, North Harford Moor, Harford, Hams DESIGNATION: Scheduled Monument LIST ENTRY NUMBER: 1012747 Generally satisfactory but with significant localised problems PRINCIPAL VULNERABILITY: Plant growth NEW ENTRY?: No	PRINCIPAL VULNERABILITY:	Plant growth	NEW ENTRY?:	No	
DESIGNATION: Scheduled Monument LIST ENTRY NUMBER: 1002493 CONDITION: Generally unsatisfactory with major localised problems PRINCIPAL VULNERABILITY: Plant growth NEW ENTRY?: No OWNER TYPE: Private CONTACT: Andy Crabb 01626 832093 SITE NAME: Unenclosed stone hut settlement on the east side of the Erme Valley, North Harford Moor, Harford, Hams DESIGNATION: Scheduled Monument LIST ENTRY NUMBER: 1012747 CONDITION: Generally satisfactory but with significant localised problems PRINCIPAL VULNERABILITY: Plant growth NEW ENTRY?: No	OWNER TYPE:	Private	CONTACT:	Andy Crabb 01626 832093	
Generally unsatisfactory with major localised problems PRINCIPAL VULNERABILITY: Plant growth Private Private Unenclosed stone hut settlement on the east side of the Erme Valley, North Harford Moor, Harford, Hams DESIGNATION: Scheduled Monument LIST ENTRY NUMBER: Generally satisfactory but with significant localised problems PRINCIPAL VULNERABILITY: Plant growth New ENTRY?: No	SITE NAME:	Stone row, cairn and enclosures near Hook Lane,	Erme Valley, Harfo	rd, South Hams	
problems PRINCIPAL VULNERABILITY: Plant growth NEW ENTRY?: No OWNER TYPE: Private Unenclosed stone hut settlement on the east side of the Erme Valley, North Harford Moor, Harford, Hams DESIGNATION: Scheduled Monument LIST ENTRY NUMBER: 1012747 Generally satisfactory but with significant localised problems PRINCIPAL VULNERABILITY: Plant growth New ENTRY?: No	DESIGNATION:	Scheduled Monument	LIST ENTRY NUMBER:	1002493	
OWNER TYPE: Private CONTACT: Andy Crabb 01626 832093 Unenclosed stone hut settlement on the east side of the Erme Valley, North Harford Moor, Harford, Hams DESIGNATION: Scheduled Monument LIST ENTRY NUMBER: 1012747 CONDITION: Generally satisfactory but with significant localised problems PRINCIPAL VULNERABILITY: Plant growth NEW ENTRY?: No	CONDITION:		TREND:	Declining	
Unenclosed stone hut settlement on the east side of the Erme Valley, North Harford Moor, Harford, Hams DESIGNATION: Scheduled Monument LIST ENTRY NUMBER: 1012747 CONDITION: Generally satisfactory but with significant localised problems PRINCIPAL VULNERABILITY: Plant growth New ENTRY?: No	PRINCIPAL VULNERABILITY:	Plant growth	NEW ENTRY?:	No	
Hams DESIGNATION: Scheduled Monument LIST ENTRY NUMBER: 1012747 CONDITION: Generally satisfactory but with significant localised problems PRINCIPAL VULNERABILITY: Plant growth New Entry?: No	OWNER TYPE:	Private	CONTACT:	Andy Crabb 01626 832093	
Generally satisfactory but with significant localised problems PRINCIPAL VULNERABILITY: Generally satisfactory but with significant localised problems TREND: Declining New Entry: No	SITE NAME:		of the Erme Valley,	North Harford Moor, Harford, South	
problems PRINCIPAL VULNERABILITY: Plant growth New entry?: No	DESIGNATION:	Scheduled Monument	LIST ENTRY NUMBER:	1012747	
-	CONDITION:		TREND:	Declining	
OWNER TYPE: CONTACT: Andy Crabb 01626 832093	PRINCIPAL VULNERABILITY:	Plant growth	NEW ENTRY?:	No	
	OWNER TYPE:	Private	CONTACT:	Andy Crabb 01626 832093	

- Immediate risk of further rapid deterioration or loss of fabric; no
- B Immediate risk of further rapid deterioration or loss of fabric; solution agreed but not yet implemented.

 C Slow decay; no solution agreed.

- D Slow decay; solution agreed but F not yet implemented.

 E Under repair or in fair to good repair, but no user identified; or under threat of vacancy with no obvious new user (applicable only to buildings capable of beneficial use) use).

Repair scheme in progress and (where applicable) end use or user identified; or functionally redundant buildings with new use agreed but not yet implemented.

NOTE Last year's priority category is shown in brackets (otherwise, New Entry is noted).

ABBREVIATIONS

DESIGNATION: Scheduled Monument UST ENTRY NUMBER: 1012765 CONDITION: Generally unsatisfactory with major localised problems PRINCIPAL VULNERABILITY: Plant growth NIEWENTRY: NO OWNER TYPE: Private CONTACT: Andy Crabb 01626 8 SITE NAME: Enclosed prehistoric settlement and three round cairns 870 metres south east of Horn's Cratams DESIGNATION: Scheduled Monument UST ENTRY NUMBER: 1020096 CONDITION: Generally unsatisfactory with major localised problems PRINCIPAL VULNERABILITY: Plant growth NEW ENTRY: No OWNER TYPE: Utility CONTACT: Andy Crabb 01626 8 SITE NAME: Four cairns 560 metres east of Hapstead Ford and 1660 metres east of Ryder's Hill, forming cemetery in the Mardle Valley, Holne, South Hams DESIGNATION: Scheduled Monument UST ENTRY NUMBER: 1019270 CONDITION: Generally unsatisfactory with major localised problems PRINCIPAL VULNERABILITY: Plant growth NIEW ENTRY: No OWNER TYPE: Local authority CONTACT: Andy Crabb 01626 8 SITE NAME: Part of the Dartmeet coaxial field system and other archaeological remains on Holne Moor west of Venford Reservoir, Holne, South Hams DESIGNATION: Scheduled Monument UST ENTRY NUMBER: 1020487 SITE NAME: Part of the Dartmeet coaxial field system and other archaeological remains on Holne Moor west of Venford Reservoir, Holne, South Hams DESIGNATION: Scheduled Monument UST ENTRY NUMBER: 1020487 DESIGNATION: Scheduled Monument UST ENTRY NUMBER: 1020487 DESIGNATION: Scheduled Monument UST ENTRY NUMBER: 1020487 DESIGNATION: Scheduled Monument UST ENTRY NUMBER: 1019274 CONDITION: Plant growth NEW ENTRY: No OWNER TYPE: NO OWNE	ss, Holne, Soutl
PRINCIPAL VULNERABILITY: Plant growth Plant	ss, Holne, Soutl
DESIGNATION: Scheduled Monument LIST ENTRY NUMBER: 1020096 CONDITION: Generally unsatisfactory with major localised problems Plant growth New ENTRY: No OWNER TYPE: Utility Contact: Andy Crabb 01626 8 STE NAME: FOUR cairns 560 metres east of Hapstead Ford and 1660 metres east of Ryder's Hill, forming cemetery in the Mardle Valley, Holne, South Hams DESIGNATION: Scheduled Monument LIST ENTRY NUMBER: 1019270 CONTACT: Andy Crabb 01626 8 STE NAME: Four cairns 560 metres east of Hapstead Ford and 1660 metres east of Ryder's Hill, forming cemetery in the Mardle Valley, Holne, South Hams DESIGNATION: Scheduled Monument LIST ENTRY NUMBER: 1019270 CONDITION: Generally unsatisfactory with major localised problems PRINCIPAL VULNERABILITY: Plant growth NEW ENTRY: No OWNER TYPE: Local authority CONTACT: Andy Crabb 01626 8 SITE NAME: Part of the Dartmeet coaxial field system and other archaeological remains on Holne Moor west of Venford Reservoir, Holne, South Hams DESIGNATION: Scheduled Monument LIST ENTRY NUMBER: 1020487 TREND: Declining PRINCIPAL VULNERABILITY: Plant growth NEW ENTRY: No OWNER TYPE: Mixed, multiple owners CONTACT: Andy Crabb 01626 8 SITE NAME: Partially enclosed stone hut circle settlement 350 metres south west of Horn's Cross, Holne DESIGNATION: Scheduled Monument LIST ENTRY NUMBER: 1019274 CONDITION: And Crabb 01626 8	ss, Holne, Soutl
Enclosed prehistoric settlement and three round cairns 870 metres south east of Horn's Created Bams DESIGNATION: Scheduled Monument LIST ENTRY NUMBER: 1020096 CONDITION: Generally unsatisfactory with major localised problems PRINCIPAL VULNERABILITY: Plant growth NEWENTRY): No OWNER TYPE: Utility CONTACT: Andy Crabb 01626 8 SITE NAME: Four cairns 560 metres east of Hapstead Ford and 1660 metres east of Ryder's Hill, forming cemetery in the Mardle Valley, Holne, South Hams DESIGNATION: Scheduled Monument LIST ENTRY NUMBER: 1019270 CONDITION: Generally unsatisfactory with major localised problems PRINCIPAL VULNERABILITY: No OWNER TYPE: Local authority CONTACT: Andy Crabb 01626 8 SITE NAME: Part of the Dartmeet coaxial field system and other archaeological remains on Holne Moor west of Venford Reservoir, Holne, South Hams DESIGNATION: Scheduled Monument LIST ENTRY NUMBER: 1020487 CONDITION: Generally unsatisfactory with major localised problems PRINCIPAL VULNERABILITY: Plant growth NEW ENTRY: No OWNER TYPE: Mixed, multiple owners CONTACT: Andy Crabb 01626 8 SITE NAME: Partially enclosed stone hut circle settlement 350 metres south west of Horn's Cross, Holne DESIGNATION: Scheduled Monument LIST ENTRY NUMBER: 1019274 CONDITION: Generally satisfactory but with significant localised problems PRINCIPAL VULNERABILITY: No OWNER TYPE: No OWNER	ss, Holne, Soutl
DESIGNATION: Scheduled Monument UST ENTRY NUMBER: 1020096 CONDITION: Generally unsatisfactory with major localised problems PRINCIPAL VULNERABILITY: Plant growth NEW ENTRY: No OWNER TYPE: Utility CONTACT: Andy Crabb 01626 8 SITE NAME: Four cairns 560 metres east of Hapstead Ford and 1660 metres east of Ryder's Hill, forming cemetery in the Mardle Valley, Holne, South Hams DESIGNATION: Scheduled Monument UST ENTRY NUMBER: 1019270 CONDITION: Generally unsatisfactory with major localised problems PRINCIPAL VULNERABILITY: Plant growth NEW ENTRY: No OWNER TYPE: Local authority CONTACT: Andy Crabb 01626 8 SITE NAME: Part of the Dartmeet coaxial field system and other archaeological remains on Holne Moor west of Venford Reservoir, Holne, South Hams DESIGNATION: Scheduled Monument UST ENTRY NUMBER: 1020487 CONDITION: Generally unsatisfactory with major localised problems PRINCIPAL VULNERABILITY: No OWNER TYPE: No OWNER TYPE: No OWNER TYPE: Mixed, multiple owners CONTACT: Andy Crabb 01626 8 SITE NAME: Partially enclosed stone hut circle settlement 350 metres south west of Horn's Cross, Holne DESIGNATION: Scheduled Monument UST ENTRY NUMBER: 1019274 CONDITION: Generally satisfactory but with significant localised problems Partially enclosed stone hut circle settlement 350 metres south west of Horn's Cross, Holne DESIGNATION: Scheduled Monument UST ENTRY NUMBER: 1019274 CONDITION: Generally satisfactory but with significant localised problems PRINCIPAL VULNERABILITY: Plant growth NEW ENTRY: No CONTACT: Andy Crabb 01626 8 PRINCIPAL VULNERABILITY: Plant growth NEW ENTRY: No OWNER TYPE: Local authority CONTACT: Andy Crabb 01626 8	
Generally unsatisfactory with major localised problems PRINCIPAL VULNERABILITY: Plant growth NEW ENTRYP: No OWNER TYPE: Utility CONTACT: Andy Crabb 01626 8 SITE NAME: Four cairins 560 metres east of Hapstead Ford and 1 660 metres east of Ryder's Hill, forming cemetery in the Mardle Valley, Holne, South Hams DESIGNATION: Scheduled Monument CONDITION: Generally unsatisfactory with major localised problems Plant growth NEW ENTRYP: No CONTACT: Andy Crabb 01626 8 STIE NAME: Part of the Dartmeet coaxial field system and other archaeological remains on Holne Moor west of Venford Reservoir, Holne, South Hams DESIGNATION: Scheduled Monument UST ENTRY NUMBER: 1020487 DESIGNATION: Scheduled Monument UST ENTRY NUMBER: 1020487 CONDITION: Generally unsatisfactory with major localised problems PRINCIPAL VULNERABILITY: Plant growth NEW ENTRYP: No OWNER TYPE: Mixed, multiple owners CONTACT: Andy Crabb 01626 8 STIE NAME: Partially enclosed stone hut circle settlement 350 metres south west of Horn's Cross, Holne DESIGNATION: Scheduled Monument UST ENTRY NUMBER: 1019274 CONDITION: Scheduled Monument UST ENTRY NUMBER: 1019274 PRINCIPAL VULNERABILITY: Plant growth NEW ENTRYP: No OWNER TYPE: Mixed, multiple owners CONTACT: Andy Crabb 01626 8 STIE NAME: Partially enclosed stone hut circle settlement 350 metres south west of Horn's Cross, Holne DESIGNATION: Scheduled Monument UST ENTRY NUMBER: 1019274 CONDITION: Declining PRINCIPAL VULNERABILITY: Plant growth NEW ENTRYP: No OWNER TYPE: No OWNER TYP	2093
PRINCIPAL VULNERABILITY: Plant growth NEW ENTRYP: No OWNER TYPE: Utility CONTACT: Andy Crabb 01626 8 SITE NAME: Four cairns 560 metres east of Hapstead Ford and 1660 metres east of Ryder's Hill, forming cemetery in the Mardle Valley, Holne, South Hams DESIGNATION: Scheduled Monument LIST ENTRY NUMBER: 1019270 CONDITION: Generally unsatisfactory with major localised problems Plant growth NEW ENTRY: No OWNER TYPE: Local authority CONTACT: Andy Crabb 01626 8 SITE NAME: Part of the Dartmeet coaxial field system and other archaeological remains on Holne Moor west of Venford Reservoir, Holne, South Hams DESIGNATION: Scheduled Monument LIST ENTRY NUMBER: 1020487 CONDITION: Generally unsatisfactory with major localised problems PRINCIPAL VULNERABILITY: Plant growth NEW ENTRY: No OWNER TYPE: Mixed, multiple owners CONTACT: Andy Crabb 01626 8 SITE NAME: Partially enclosed stone hut circle settlement 350 metres south west of Horn's Cross, Holne DESIGNATION: Scheduled Monument LIST ENTRY NUMBER: 1019274 CONDITION: Generally satisfactory but with significant localised problems PRINCIPAL VULNERABILITY: Plant growth LIST ENTRY NUMBER: 1019274 CONDITION: Scheduled Monument LIST ENTRY NUMBER: 1019274 CONDITION: Generally satisfactory but with significant localised problems PRINCIPAL VULNERABILITY: Plant growth NEW ENTRY: No OWNER TYPE: Local authority Plant growth NEW ENTRY: No OWNER TYPE: Local authority CONTACT: Andy Crabb 01626 8	2093
OWNER TYPE: Utility CONTACT: Andy Crabb 01626 8 Four cairns 560 metres east of Hapstead Ford and 1660 metres east of Ryder's Hill, forming cemetery in the Mardle Valley, Holne, South Hams DESIGNATION: Scheduled Monument UST ENTRY NUMBER: 1019270 Generally unsatisfactory with major localised problems Plant growth NEW ENTRY: No OWNER TYPE: Local authority CONTACT: Andy Crabb 01626 8 SITE NAME: Part of the Dartmeet coaxial field system and other archaeological remains on Holne Moor west of Venford Reservoir, Holne, South Hams DESIGNATION: Scheduled Monument LIST ENTRY NUMBER: 1020487 CONDITION: Generally unsatisfactory with major localised problems PRINCIPAL VULNERABILITY: Plant growth NEW ENTRY: No OWNER TYPE: Mixed, multiple owners CONTACT: Andy Crabb 01626 8 SITE NAME: Partially enclosed stone hut circle settlement 350 metres south west of Horn's Cross, Holne DESIGNATION: Scheduled Monument LIST ENTRY NUMBER: 1019274 CONDITION: Generally satisfactory but with significant localised problems PRINCIPAL VULNERABILITY: Plant growth NEW ENTRY: No OWNER TYPE: No OWNER TYPE: Local authority Plant growth NEW ENTRY: No OWNER TYPE: No OWNER TYPE: Andy Crabb 01626 8	2093
Four cairns 560 metres east of Hapstead Ford and 1660 metres east of Ryder's Hill, forming cemetery in the Mardle Valley, Holne, South Hams DESIGNATION: Scheduled Monument CONDITION: Generally unsatisfactory with major localised problems PRINCIPAL VULNERABILITY: Plant growth Local authority Part of the Dartmeet coaxial field system and other archaeological remains on Holne Moor west of Venford Reservoir, Holne, South Hams DESIGNATION: Scheduled Monument CONDITION: Generally unsatisfactory with major localised problems PRINCIPAL VULNERABILITY: Plant growth NEW ENTRY: NO Declining PRINCIPAL VULNERABILITY: Mixed, multiple owners CONTACT: Andy Crabb 01626 8 SITE NAME: Partially enclosed stone hut circle settlement 350 metres south west of Horn's Cross, Holne DESIGNATION: Scheduled Monument LIST ENTRY NUMBER: 1020487 TREND: Declining PRINCIPAL VULNERABILITY: Plant growth Mixed, multiple owners CONTACT: Andy Crabb 01626 8 SITE NAME: Partially enclosed stone hut circle settlement 350 metres south west of Horn's Cross, Holne DESIGNATION: Scheduled Monument LIST ENTRY NUMBER: 1019274 Generally satisfactory but with significant localised problems PRINCIPAL VULNERABILITY: Plant growth NEW ENTRY: No OWNER TYPE: Local authority CONTACT: Andy Crabb 01626 8	2093
cemetery in the Mardle Valley, Holne, South Hams DESIGNATION: Scheduled Monument LIST ENTRY NUMBER: 1019270 CONDITION: Generally unsatisfactory with major localised problems PRINCIPAL VULNERABILITY: Plant growth NEW ENTRY?: No OWNER TYPE: Local authority CONTACT: Andy Crabb 01626 8 SITE NAME: Part of the Dartmeet coaxial field system and other archaeological remains on Holne Moor west of Venford Reservoir, Holne, South Hams DESIGNATION: Scheduled Monument LIST ENTRY NUMBER: 1020487 CONDITION: Generally unsatisfactory with major localised problems PRINCIPAL VULNERABILITY: Plant growth NEW ENTRY?: No OWNER TYPE: Mixed, multiple owners CONTACT: Andy Crabb 01626 8 SITE NAME: Partially enclosed stone hut circle settlement 350 metres south west of Horn's Cross, Holne DESIGNATION: Scheduled Monument LIST ENTRY NUMBER: 1019274 CONDITION: Generally satisfactory but with significant localised problems PRINCIPAL VULNERABILITY: Plant growth NEW ENTRY?: No OWNER TYPE: CONDITION: Scheduled Monument LIST ENTRY NUMBER: 1019274 CONDITION: Generally satisfactory but with significant localised problems PRINCIPAL VULNERABILITY: Plant growth NEW ENTRY?: No OWNER TYPE: Local authority CONTACT: Andy Crabb 01626 8	
Generally unsatisfactory with major localised problems PRINCIPAL VULNERABILITY: Plant growth New ENTRY?: No OWNER TYPE: Local authority SITE NAME: Part of the Dartmeet coaxial field system and other archaeological remains on Holne Moor west of Venford Reservoir, Holne, South Hams DESIGNATION: Scheduled Monument UST ENTRY NUMBER: 1020487 CONDITION: Generally unsatisfactory with major localised problems PRINCIPAL VULNERABILITY: Plant growth Mixed, multiple owners OWNER TYPE: Mixed, multiple owners Partially enclosed stone hut circle settlement 350 metres south west of Horn's Cross, Holne DESIGNATION: Scheduled Monument UST ENTRY NUMBER: 1020487 Declining PRINCIPAL VULNERABILITY: No OWNER TYPE: Mixed, multiple owners CONTACT: Andy Crabb 01626 8 SITE NAME: Partially enclosed stone hut circle settlement 350 metres south west of Horn's Cross, Holne DESIGNATION: Scheduled Monument UST ENTRY NUMBER: 1019274 CONDITION: Generally satisfactory but with significant localised problems PRINCIPAL VULNERABILITY: Plant growth NEW ENTRYP: No OWNER TYPE: Local authority CONTACT: Andy Crabb 01626 8	part of a cairn
problems PRINCIPAL VULNERABILITY: Plant growth Principal vulnerability: Plant growth Part of the Dartmeet coaxial field system and other archaeological remains on Holne Moor west of Venford Reservoir, Holne, South Hams DESIGNATION: Scheduled Monument CONDITION: Generally unsatisfactory with major localised problems Principal vulnerability: Plant growth Mixed, multiple owners Partially enclosed stone hut circle settlement 350 metres south west of Horn's Cross, Holne DESIGNATION: Scheduled Monument LIST ENTRY NUMBER: 10120487 Declining PRINCIPAL VULNERABILITY: No OWNER TYPE: Mixed, multiple owners CONTACT: Andy Crabb 01626 8 SITE NAME: Partially enclosed stone hut circle settlement 350 metres south west of Horn's Cross, Holne DESIGNATION: Scheduled Monument LIST ENTRY NUMBER: 1019274 CONDITION: Generally satisfactory but with significant localised problems PRINCIPAL VULNERABILITY: Plant growth New ENTRYY: No OWNER TYPE: Local authority CONTACT: Andy Crabb 01626 8	
OWNER TYPE: Local authority CONTACT: Andy Crabb 01626 8 SITE NAME: Part of the Dartmeet coaxial field system and other archaeological remains on Holne Moor west of Venford Reservoir, Holne, South Hams DESIGNATION: Scheduled Monument LIST ENTRY NUMBER: 1020487 CONDITION: Generally unsatisfactory with major localised problems PRINCIPAL VULNERABILITY: Plant growth Mixed, multiple owners CONTACT: Andy Crabb 01626 8 SITE NAME: Partially enclosed stone hut circle settlement 350 metres south west of Horn's Cross, Holne DESIGNATION: Scheduled Monument LIST ENTRY NUMBER: 1019274 CONDITION: Generally satisfactory but with significant localised problems PRINCIPAL VULNERABILITY: Plant growth New ENTRY?: No OWNER TYPE: Local authority CONTACT: Andy Crabb 01626 8	
Part of the Dartmeet coaxial field system and other archaeological remains on Holne Moor west of Venford Reservoir, Holne, South Hams DESIGNATION: Scheduled Monument LIST ENTRY NUMBER: 1020487 CONDITION: Generally unsatisfactory with major localised problems PRINCIPAL VULNERABILITY: Plant growth NEW ENTRY?: No OWNER TYPE: Mixed, multiple owners CONTACT: Andy Crabb 01626 8 SITE NAME: Partially enclosed stone hut circle settlement 350 metres south west of Horn's Cross, Holne DESIGNATION: Scheduled Monument LIST ENTRY NUMBER: 1019274 CONDITION: Generally satisfactory but with significant localised problems PRINCIPAL VULNERABILITY: Plant growth NEW ENTRY?: No OWNER TYPE: No OWNER TYPE: Local authority CONTACT: Andy Crabb 01626 8	
west of Venford Reservoir, Holne, South Hams DESIGNATION: Scheduled Monument LIST ENTRY NUMBER: 1020487 CONDITION: Generally unsatisfactory with major localised problems PRINCIPAL VULNERABILITY: Plant growth Mixed, multiple owners Declining Partially enclosed stone hut circle settlement 350 metres south west of Horn's Cross, Holne DESIGNATION: Scheduled Monument DESIGNATION: Scheduled Monument Generally satisfactory but with significant localised problems PRINCIPAL VULNERABILITY: Plant growth New ENTRY?: No Declining PRINCIPAL VULNERABILITY: Plant growth Local authority New ENTRY?: No Andy Crabb 01626 8	2093
Generally unsatisfactory with major localised problems PRINCIPAL VULNERABILITY: Plant growth Mixed, multiple owners Partially enclosed stone hut circle settlement 350 metres south west of Horn's Cross, Holne DESIGNATION: Scheduled Monument CONDITION: Generally satisfactory but with significant localised problems PRINCIPAL VULNERABILITY: Plant growth NEW ENTRY? Declining TREND: Declining TREND: Declining PRINCIPAL VULNERABILITY: No OWNER TYPE: Local authority CONTACT: Andy Crabb 01626 8	est and north
PRINCIPAL VULNERABILITY: Plant growth Mixed, multiple owners Partially enclosed stone hut circle settlement 350 metres south west of Horn's Cross, Holne DESIGNATION: Scheduled Monument CONDITION: Generally satisfactory but with significant localised problems PRINCIPAL VULNERABILITY: Plant growth No OWNER TYPE: Local authority Declining PRINCIPAL VULNERABILITY: No CONTACT: Andy Crabb 01626 8	
Mixed, multiple owners CONTACT: Andy Crabb 01626 8 SITE NAME: Partially enclosed stone hut circle settlement 350 metres south west of Horn's Cross, Holne DESIGNATION: Scheduled Monument CONDITION: Generally satisfactory but with significant localised problems PRINCIPAL VULNERABILITY: Plant growth Local authority CONTACT: Andy Crabb 01626 8	
Partially enclosed stone hut circle settlement 350 metres south west of Horn's Cross, Holne DESIGNATION: Scheduled Monument LIST ENTRY NUMBER: 1019274 CONDITION: Generally satisfactory but with significant localised problems PRINCIPAL VULNERABILITY: Plant growth No CONTACT: Andy Crabb 01626 8	
DESIGNATION: Scheduled Monument LIST ENTRY NUMBER: 1019274 CONDITION: Generally satisfactory but with significant localised problems PRINCIPAL VULNERABILITY: Plant growth New ENTRY?: No CONTACT: Andy Crabb 01626 8	2093
Generally satisfactory but with significant localised problems PRINCIPAL VULNERABILITY: Plant growth OWNER TYPE: Local authority Declining New ENTRY?: No CONTACT: Andy Crabb 01626 8	, South Hams
problems PRINCIPAL VULNERABILITY: Plant growth OWNER TYPE: Local authority PRINCIPAL VULNERABILITY: No CONTACT: Andy Crabb 01626 8	
OWNER TYPE: Local authority CONTACT: Andy Crabb 01626 8	
·	
Partially analoged stane but sirgle cattlement 420 matrice north west and 440 matrice west a	2093
Holne, South Hams	
DESIGNATION: Scheduled Monument LIST ENTRY NUMBER: 1020185	Horn's Cross,
Generally satisfactory but with significant localised TREND: Declining problems	Horn's Cross,
PRINCIPAL VULNERABILITY: Plant growth NEW ENTRY?: No	Horn's Cross,
OWNER TYPE: Local authority CONTACT: Andy Crabb 01626 8	Horn's Cross,
Barrow near Shaugh Cross, Shaugh Prior, South Hams	
DESIGNATION: Scheduled Monument LIST ENTRY NUMBER: 1003824	
Generally unsatisfactory with major localised TREND: Declining problems	
PRINCIPAL VULNERABILITY: Plant growth NEW ENTRY?: No	
OWNER TYPE: Private CONTACT: Andy Crabb 01626 8	

- Immediate risk of further rapid deterioration or loss of fabric; no
- B Immediate risk of further rapid deterioration or loss of fabric; solution agreed but not yet implemented.

 C Slow decay; no solution agreed.

- D Slow decay; solution agreed but not yet implemented.

 E Under repair or in fair to good repair, but no user identified; or under threat of vacancy with no obvious new user (applicable only to buildings capable of beneficial use) use).
 - Repair scheme in progress and (where applicable) end use or user identified; or functionally redundant buildings with new use agreed but not yet implemented.

NOTE Last year's priority category is shown in brackets (otherwise, New Entry is noted).

ABBREVIATIONS

TERRITOGE / CE TRISIC 2025 / SOC	STIT WEST / BARTITOOK (IVI)		
SITE NAME:	Prehistoric fields and settlements north east of Versystem, Holne, South Hams	nford Reservoir for	rming part of the Dartmeet coaxial fiel
DESIGNATION:	Scheduled Monument	LIST ENTRY NUMBER:	1020091
CONDITION:	Generally satisfactory but with significant localised problems	TREND:	Declining
PRINCIPAL VULNERABILITY:	Plant growth	NEW ENTRY?:	No
OWNER TYPE:	Local authority	CONTACT:	Andy Crabb 01626 832093
SITE NAME:	Cross Dyke reave, Shaugh Prior, South Hams		
DESIGNATION:	Scheduled Monument	LIST ENTRY NUMBER:	1010811
CONDITION:	Generally satisfactory but with significant localised problems	TREND:	Declining
PRINCIPAL VULNERABILITY:	Plant growth	NEW ENTRY?:	No
OWNER TYPE:	Charity (heritage)	CONTACT:	Andy Crabb 01626 832093
SITE NAME:	Prehistoric fields, settlements and cairn south east field system, Holne, South Hams	of Venford Reserv	oir forming part of the Dartmeet coax
DESIGNATION:	Scheduled Monument	LIST ENTRY NUMBER:	1020092
CONDITION:	Generally satisfactory but with significant localised problems	TREND:	Declining
PRINCIPAL VULNERABILITY:	Plant growth	NEW ENTRY?:	No
OWNER TYPE:	Mixed, multiple owners	CONTACT:	Andy Crabb 01626 832093
ITE NAME:	Hut circles west of Saddlesborough, Shaugh Prior,	South Hams	
DESIGNATION:	Scheduled Monument	LIST ENTRY NUMBER:	1002520
CONDITION:	Generally unsatisfactory with major localised problems	TREND:	Improving
PRINCIPAL VULNERABILITY:	Plant growth	NEW ENTRY?:	No
OWNER TYPE:	Private	CONTACT:	Andy Crabb 01626 832093
SITE NAME:	Multi-period remains at Hentor Warren, Shaugh P	rior, South Hams	
DESIGNATION:	Scheduled Monument	LIST ENTRY NUMBER:	1019082
CONDITION:	Generally satisfactory but with minor localised problems	TREND:	Declining
PRINCIPAL VULNERABILITY:	Plant growth	NEW ENTRY?:	No
OWNER TYPE:	Mixed, multiple owners	CONTACT:	Andy Crabb 01626 832093
SITE NAME:	Medieval farmstead and field system, post-medieva west of Gibby Coombe, West Buckfastleigh / Holn	I tinworks, prehisto ne, South Hams	oric settlements and cairns north and
DESIGNATION:	Scheduled Monument	LIST ENTRY NUMBER:	1019591
CONDITION:	Generally satisfactory but with significant localised problems	TREND:	Declining
PRINCIPAL VULNERABILITY:	Plant growth	NEW ENTRY?:	No
OWNER TYPE:	Local authority	CONTACT:	Andy Crabb 01626 832093
SITE NAME:	One of a number of cairns with cists south of Shav	rercombe Brook, St	naugh Prior, South Hams
DESIGNATION:	Scheduled Monument	LIST ENTRY NUMBER:	1012172
CONDITION:	Generally satisfactory but with minor localised problems	TREND:	Declining
PRINCIPAL VULNERABILITY:	Plant growth	NEW ENTRY?:	No
OWNER TYPE:	Charity (heritage)	CONTACT:	Andy Crabb 01626 832093

- Immediate risk of further rapid deterioration or loss of fabric; no
- B Immediate risk of further rapid deterioration or loss of fabric; solution agreed but not yet implemented.

 C Slow decay; no solution agreed.

- D Slow decay; solution agreed but F not yet implemented.

 E Under repair or in fair to good repair, but no user identified; or under threat of vacancy with no obvious new user (applicable only to buildings capable of beneficial use) use).

Repair scheme in progress and (where applicable) end use or user identified; or functionally redundant buildings with new use agreed but not yet implemented.

NOTE Last year's priority category is shown in brackets (otherwise, New Entry is noted).

SITE NAME:	One of a number of cairns with cists south of Shav	ercombe Brook, Sh	augh Prior, South Hams
DESIGNATION:	Scheduled Monument	LIST ENTRY NUMBER:	1012214
CONDITION:	Generally satisfactory but with significant localised problems	TREND:	Declining
PRINCIPAL VULNERABILITY:	Plant growth	NEW ENTRY?:	No
OWNER TYPE:	Charity (heritage)	CONTACT:	Andy Crabb 01626 832093
SITE NAME:	One of three stone hut circles 500 metres SSE of l	egis Tor, Shaugh P	rior, South Hams
DESIGNATION:	Scheduled Monument	LIST ENTRY NUMBER:	1012631
CONDITION:	Generally satisfactory but with significant localised problems	TREND:	Declining
PRINCIPAL VULNERABILITY:	Plant growth	NEW ENTRY?:	No
OWNER TYPE:	Charity (heritage)	CONTACT:	Andy Crabb 01626 832093
SITE NAME:	Pillow mound 100 metres south east of Great Tro Shaugh Prior, South Hams	wlesworthy Tor, fo	rming part of Trowlesworthy Warren,
DESIGNATION:	Scheduled Monument	LIST ENTRY NUMBER:	1014666
CONDITION:	Generally satisfactory but with significant localised problems	TREND:	Declining
PRINCIPAL VULNERABILITY:	Plant growth	NEW ENTRY?:	No
OWNER TYPE:	Mixed, multiple owners	CONTACT:	Andy Crabb 01626 832093
SITE NAME:	Pillow mound 160 metres south west of Great Trowlesworthy Tor, forming part of Trowlesworthy Warr Shaugh Prior, South Hams		
DESIGNATION:	Scheduled Monument	LIST ENTRY NUMBER:	1014665
CONDITION:	Generally unsatisfactory with major localised problems	TREND:	Declining
PRINCIPAL VULNERABILITY:	Plant growth	NEW ENTRY?:	No
OWNER TYPE:	Mixed, multiple owners	CONTACT:	Andy Crabb 01626 832093
SITE NAME:	Pillow mound 270 metres south east of Ditsworth Prior, South Hams	y Warren House fo	orming part of Hentor Warren, Shaugh
DESIGNATION:	Scheduled Monument	LIST ENTRY NUMBER:	1014477
CONDITION:	Generally unsatisfactory with major localised problems	TREND:	Declining
PRINCIPAL VULNERABILITY:	Plant growth	NEW ENTRY?:	No
OWNER TYPE:	Commercial company	CONTACT:	Andy Crabb 01626 832093
SITE NAME:	Pillow mound 610 metres SSW of Ditsworthy Wal Prior, South Hams	rren House forming	g part of Willings Walls Warren, Shaugh
DESIGNATION:	Scheduled Monument	LIST ENTRY NUMBER:	1014469
CONDITION:	Generally unsatisfactory with major localised problems	TREND:	Declining
PRINCIPAL VULNERABILITY:	Plant growth	NEW ENTRY?:	No
OWNER TYPE:	Mixed, multiple owners	CONTACT:	Andy Crabb 01626 832093
SITE NAME:	Pillow mound 620 metres ESE of Legis Tor forming	g part of Willings W	/alls Warren, Shaugh Prior, South Hams
DESIGNATION:	Scheduled Monument	LIST ENTRY NUMBER:	1014457
CONDITION:	Generally satisfactory but with significant localised problems	TREND:	Declining
PRINCIPAL VULNERABILITY:	Plant growth	NEW ENTRY?:	No
OWNER TYPE:	Commercial company	CONTACT:	Andy Crabb 01626 832093

- Immediate risk of further rapid deterioration or loss of fabric; no
- B Immediate risk of further rapid deterioration or loss of fabric; solution agreed but not yet implemented.

 C Slow decay; no solution agreed.

- D Slow decay; solution agreed but F not yet implemented.

 E Under repair or in fair to good repair, but no user identified; or under threat of vacancy with no obvious new user (applicable only to buildings capable of beneficial use) use).
 - Repair scheme in progress and (where applicable) end use or user identified; or functionally redundant buildings with new use agreed but not yet implemented.

NOTE Last year's priority category is shown in brackets (otherwise, New Entry is noted).

ABBREVIATIONS

SITE NAME:	Pillow mound 790 metres NNE of Blackaton Cro South Hams	ss, torming part of T	rowlesworthy Warren, Shaugh Prior,
DESIGNATION:	Scheduled Monument	LIST ENTRY NUMBER:	1014662
CONDITION:	Generally unsatisfactory with major localised problems	TREND:	Declining
PRINCIPAL VULNERABILITY:	Plant growth	NEW ENTRY?:	No
OWNER TYPE:	Mixed, multiple owners	CONTACT:	Andy Crabb 01626 832093
SITE NAME:	Prehistoric and historic archaeological landscape	at Trowlesworthy W	Varren, Shaugh Prior, South Hams
DESIGNATION:	Scheduled Monument	LIST ENTRY NUMBER:	1020323
CONDITION:	Generally satisfactory but with minor localised problems	TREND:	Declining
PRINCIPAL VULNERABILITY:	Plant growth	NEW ENTRY?:	No
OWNER TYPE:	Charity (heritage)	CONTACT:	Andy Crabb 01626 832093
SITE NAME:	Pillow mound 860 metres NNW of Blackaton Cr South Hams	oss, forming part of	Trowlesworthy Warren, Shaugh Prio
DESIGNATION:	Scheduled Monument	LIST ENTRY NUMBER:	1014664
CONDITION:	Generally unsatisfactory with major localised problems	TREND:	Declining
PRINCIPAL VULNERABILITY:	Plant growth	NEW ENTRY?:	No
OWNER TYPE:	Mixed, multiple owners	CONTACT:	Andy Crabb 01626 832093
SITE NAME:	Pillow mound 860 metres SSE of Trowlesworthy Shaugh Prior, South Hams	Warren House, forr	ming part of Trowlesworthy Warren,
DESIGNATION:	Scheduled Monument	LIST ENTRY NUMBER:	1014616
CONDITION:	Generally unsatisfactory with major localised problems	TREND:	Declining
PRINCIPAL VULNERABILITY:	Plant growth	NEW ENTRY?:	No
OWNER TYPE:	Mixed, multiple owners	CONTACT:	Andy Crabb 01626 832093
ITE NAME:	Pound and hut circles north of Hawk's Tor, Shaug	gh Prior, South Hams	s
DESIGNATION:	Scheduled Monument	LIST ENTRY NUMBER:	1002516
CONDITION:	Generally unsatisfactory with major localised problems	TREND:	Declining
PRINCIPAL VULNERABILITY:	Plant growth	NEW ENTRY?:	No
OWNER TYPE:	Private	CONTACT:	Andy Crabb 01626 832093
SITE NAME:	Rectangular building 420 metres north west of Ho Prior, South Hams	en Tor, forming an o	outlying part of Hentor Farm, Shaugh
DESIGNATION:	Scheduled Monument	LIST ENTRY NUMBER:	1020011
CONDITION:	Generally satisfactory but with significant localised problems	TREND:	Declining
PRINCIPAL VULNERABILITY:	Plant growth	NEW ENTRY?:	No
OWNER TYPE:	Mixed, multiple owners	CONTACT:	Andy Crabb 01626 832093
ITE NAME:	Stone hut circle north east of Hentor Brook, Sha	ugh Prior, South Har	ms
DESIGNATION:	Scheduled Monument	LIST ENTRY NUMBER:	1012175
CONDITION:	Generally satisfactory but with significant localised problems	TREND:	Declining
PRINCIPAL VULNERABILITY:	Plant growth	NEW ENTRY?:	No
OWNER TYPE:	Charity (heritage)	CONTACT:	Andy Crabb 01626 832093

- Immediate risk of further rapid deterioration or loss of fabric; no
- B Immediate risk of further rapid deterioration or loss of fabric; solution agreed but not yet implemented.

 C Slow decay; no solution agreed.

- D Slow decay; solution agreed but F not yet implemented.

 E Under repair or in fair to good repair, but no user identified; or under threat of vacancy with no obvious new user (applicable only to buildings capable of beneficial use) use).

Repair scheme in progress and (where applicable) end use or user identified; or functionally redundant buildings with new use agreed but not yet implemented.

NOTE Last year's priority category is shown in brackets (otherwise, New Entry is noted).

CA Conservation Area Listed Building LPA Local Planning Author NP National Park RPG Registered Park and G SM Scheduled Monumen UA Unitary Authority WHS World Heritage Site Conservation Area Listed Building Local Planning Authority National Park Registered Park and Garden Scheduled Monument

ABBREVIATIONS

HERITAGE AT RISK 2023 / SOU	JTH WEST / DARTMOOR (NP)		
SITE NAME:	Stone hut circle north of Hentor Brook, Shaugh Pr	ior, South Hams	
DESIGNATION:	Scheduled Monument	LIST ENTRY NUMBER:	1012083
CONDITION:	Generally satisfactory but with significant localised problems	TREND:	Declining
PRINCIPAL VULNERABILITY:	Plant growth	NEW ENTRY?:	No
OWNER TYPE:	Charity (heritage)	CONTACT:	Andy Crabb 01626 832093
SITE NAME:	Three pillow mounds and a linear gully 200 metres north of Great Trowlesworthy Tor forming part of Trowlesworthy Warren, Shaugh Prior, South Hams		
DESIGNATION:	Scheduled Monument	LIST ENTRY NUMBER:	1014481
CONDITION:	Generally satisfactory but with significant localised problems	TREND:	Declining
PRINCIPAL VULNERABILITY:	Plant growth	NEW ENTRY?:	No
OWNER TYPE:	Mixed, multiple owners	CONTACT:	Andy Crabb 01626 832093
SITE NAME:	Vermin trap 510 metres WSW of Great Trowlesw Prior, South Hams	orthy Tor forming	part of Trowlesworthy Warren, Shaug
DESIGNATION:	Scheduled Monument	LIST ENTRY NUMBER:	1014465
CONDITION:	Generally unsatisfactory with major localised problems	TREND:	Declining
PRINCIPAL VULNERABILITY:	Bracken	NEW ENTRY?:	No
OWNER TYPE:	Mixed, multiple owners	CONTACT:	Andy Crabb 01626 832093
SITE NAME:	Two pillow mounds and a small area of tin streams forming part of Willings Walls Warren, Shaugh Pri	work 510 metres so or, South Hams	outh west of Ditsworthy Warren House
DESIGNATION:	Scheduled Monument	LIST ENTRY NUMBER:	1014467
CONDITION:	Generally satisfactory but with significant localised problems	TREND:	Declining
PRINCIPAL VULNERABILITY:	Plant growth	NEW ENTRY?:	No
OWNER TYPE:	Commercial company	CONTACT:	Andy Crabb 01626 832093
SITE NAME:	Vermin trap 520 metres SSW of Trowlesworthy V Shaugh Prior, South Hams	Varren House form	ning part of Trowlesworthy Warren,
DESIGNATION:	Scheduled Monument	LIST ENTRY NUMBER:	1014466
CONDITION:	Generally satisfactory but with significant localised problems	TREND:	Declining
PRINCIPAL VULNERABILITY:	Plant growth	NEW ENTRY?:	No
OWNER TYPE:	Mixed, multiple owners	CONTACT:	Andy Crabb 01626 832093
SITE NAME:	Two pillow mounds and a small area of tin streams forming part of Trowlesworthy Warren, Shaugh Pr		70 metres north of Blackaton Cross,
DESIGNATION:	Scheduled Monument	LIST ENTRY NUMBER:	1014663
CONDITION:	Generally satisfactory but with significant localised problems	TREND:	Declining
PRINCIPAL VULNERABILITY:	Plant growth	NEW ENTRY?:	No
OWNER TYPE:	Mixed, multiple owners	CONTACT:	Andy Crabb 01626 832093

- Immediate risk of further rapid deterioration or loss of fabric; no
- B Immediate risk of further rapid deterioration or loss of fabric; solution agreed but not yet implemented.

 C Slow decay; no solution agreed.

- D Slow decay; solution agreed but F not yet implemented.

 E Under repair or in fair to good repair, but no user identified; or under threat of vacancy with no obvious new user (applicable only to buildings capable of beneficial use) use).

Repair scheme in progress and (where applicable) end use or user identified; or functionally redundant buildings with new use agreed but not yet implemented.

NOTE Last year's priority category is shown in brackets (otherwise, New Entry is noted).

ABBREVIATIONS

SITE NAME:	Vermin trap 800 metres south east of Trowleswork Warren, Shaugh Prior, South Hams	thy Warren House	e torming part of Trowlesworthy
DESIGNATION:	Scheduled Monument	LIST ENTRY NUMBER:	1014464
CONDITION:	Generally unsatisfactory with major localised problems	TREND:	Declining
PRINCIPAL VULNERABILITY:	Plant growth	NEW ENTRY?:	No
OWNER TYPE:	Mixed, multiple owners	CONTACT:	Andy Crabb 01626 832093
SITE NAME:	Vermin trap 350 metres south west of Great Trov Shaugh Prior, South Hams	vlesworthy Tor for	ming part of Trowlesworthy Warrer
DESIGNATION:	Scheduled Monument	LIST ENTRY NUMBER:	1014475
CONDITION:	Generally unsatisfactory with major localised problems	TREND:	Declining
PRINCIPAL VULNERABILITY:	Plant growth	NEW ENTRY?:	No
OWNER TYPE:	Mixed, multiple owners	CONTACT:	Andy Crabb 01626 832093
ITE NAME:	Cist with a retaining kerb north west of Corringdo	on Ball, South Brent	, South Hams
DESIGNATION:	Scheduled Monument	LIST ENTRY NUMBER:	1010180
CONDITION:	Generally satisfactory but with significant localised problems	TREND:	Declining
PRINCIPAL VULNERABILITY:	Plant growth	NEW ENTRY?:	No
OWNER TYPE:	Private	CONTACT:	Andy Crabb 01626 832093
SITE NAME:	Enclosure and hut circle north of Old Hill, South B	rent, South Hams	
DESIGNATION:	Scheduled Monument	LIST ENTRY NUMBER:	1003200
CONDITION:	Generally unsatisfactory with major localised problems	TREND:	Stable
PRINCIPAL VULNERABILITY:	Plant growth	NEW ENTRY?:	No
OWNER TYPE:	Utility	CONTACT:	Andy Crabb 01626 832093
SITE NAME:	Enclosure south east of Dockwell Hole, South Bre	nt, South Hams	
DESIGNATION:	Scheduled Monument	LIST ENTRY NUMBER:	1002665
CONDITION:	Generally unsatisfactory with major localised problems	TREND:	Declining
PRINCIPAL VULNERABILITY:	Plant growth	NEW ENTRY?:	No
OWNER TYPE:	Private	CONTACT:	Andy Crabb 01626 832093
ITE NAME:	Enclosure with hut circles and rectangular pens, so	outh of Bala Brook,	South Brent, South Hams
DESIGNATION:	Scheduled Monument	LIST ENTRY NUMBER:	1012775
CONDITION:	Generally unsatisfactory with major localised problems	TREND:	Declining
PRINCIPAL VULNERABILITY:	Plant growth	NEW ENTRY?:	No
OWNER TYPE:	Mixed, multiple owners	CONTACT:	Andy Crabb 01626 832093
SITE NAME:	Enclosure with hut circles north of Bala Brook inta	ike, South Brent, So	outh Hams
DESIGNATION:	Scheduled Monument	LIST ENTRY NUMBER:	1012776
CONDITION:	Generally unsatisfactory with major localised problems	TREND:	Declining
PRINCIPAL VULNERABILITY:	Plant growth	NEW ENTRY?:	No
	Mixed, multiple owners	CONTACT:	Andy Crabb 01626 832093

- B Immediate risk of further rapid deterioration or loss of fabric; solution agreed but not yet implemented.

 C Slow decay; no solution agreed.

- Immediate risk of further rapid deterioration or loss of fabric; no solution agreed.
 Immediate risk of further rapid deterioration or loss of fabric; solution agreed but not yet implemented.

 Slow decay; solution agreed but F not yet implemented.

 Under repair or in fair to good repair, but no user identified; or under threat of vacancy with no obvious new user (applicable only to buildings capable of beneficial slow decay; no solution agreed but F not yet implemented. use).

Repair scheme in progress and (where applicable) end use or user identified; or functionally redundant buildings with new use agreed but not yet implemented.

NOTE Last year's priority category is shown in brackets (otherwise, New Entry is noted).

ABBREVIATIONS

SITE NAME:	Enclosure with hut circles north of Bala Brook inta	ke, South Brent, So	outh Hams
DESIGNATION:	Scheduled Monument	LIST ENTRY NUMBER:	1012783
CONDITION:	Generally satisfactory but with significant localised problems	TREND:	Declining
PRINCIPAL VULNERABILITY:	Plant growth	NEW ENTRY?:	No
OWNER TYPE:	Private, multiple owners	CONTACT:	Andy Crabb 01626 832093
SITE NAME:	Enclosures and hut circles at Petre's Pits Bottom, South Brent, South Hams		
DESIGNATION:	Scheduled Monument	LIST ENTRY NUMBER:	1004557
CONDITION:	Generally satisfactory but with significant localised problems	TREND:	Declining
PRINCIPAL VULNERABILITY:	Plant growth	NEW ENTRY?:	No
OWNER TYPE:	Mixed, multiple owners	CONTACT:	Andy Crabb 01626 832093
SITE NAME:	Hut circle and fields, Bishop's Mead, South Brent, S	outh Hams	
DESIGNATION:	Scheduled Monument	LIST ENTRY NUMBER:	1002537
CONDITION:	Generally satisfactory but with significant localised problems	TREND:	Declining
PRINCIPAL VULNERABILITY:	Plant growth	NEW ENTRY?:	No
OWNER TYPE:	Utility	CONTACT:	Andy Crabb 01626 832093
SITE NAME:	Hut enclosure north of Old Hill, South Brent, Sout	h Hams	
DESIGNATION:	Scheduled Monument	LIST ENTRY NUMBER:	1002664
CONDITION:	Generally satisfactory but with significant localised problems	TREND:	Declining
PRINCIPAL VULNERABILITY:	Plant growth	NEW ENTRY?:	No
OWNER TYPE:	Mixed, multiple owners	CONTACT:	Andy Crabb 01626 832093
SITE NAME:	One of several stone hut circles north of Corringd	on Ball, South Bren	rt, South Hams
DESIGNATION:	Scheduled Monument	LIST ENTRY NUMBER:	1010202
CONDITION:	Generally satisfactory but with significant localised problems	TREND:	Declining
PRINCIPAL VULNERABILITY:	Plant growth	NEW ENTRY?:	No
OWNER TYPE:	Private	CONTACT:	Andy Crabb 01626 832093
SITE NAME:	Rider's Rings (The Rings), South Brent, South Ham	s	
DESIGNATION:	Scheduled Monument	LIST ENTRY NUMBER:	1002502
CONDITION:	Generally satisfactory but with minor localised problems	TREND:	Declining
PRINCIPAL VULNERABILITY:	Bracken	NEW ENTRY?:	No
OWNER TYPE:	Utility	CONTACT:	Andy Crabb 01626 832093
SITE NAME:	Three enclosed hut groups, Black Tor, Shipley Brid	ge, South Brent, Sc	outh Hams
DESIGNATION:	Scheduled Monument	LIST ENTRY NUMBER:	1002505
CONDITION:	Generally satisfactory but with significant localised problems	TREND:	Declining
PRINCIPAL VULNERABILITY:	Plant growth	NEW ENTRY?:	No
OWNER TYPE:	Utility	CONTACT:	Andy Crabb 01626 832093

- B Immediate risk of further rapid deterioration or loss of fabric; solution agreed but not yet implemented.

 C Slow decay; no solution agreed.

- Immediate risk of further rapid deterioration or loss of fabric; no solution agreed. Immediate risk of further rapid deterioration or loss of fabric; solution agreed but not yet implemented.

 D Slow decay; solution agreed but F not yet implemented. Under repair or in fair to good repair, but no user identified; or under threat of vacancy with no obvious new user (applicable only to buildings capable of beneficial like). use).

Repair scheme in progress and (where applicable) end use or user identified; or functionally redundant buildings with new use agreed but not yet implemented.

NOTE Last year's priority category is shown in brackets (otherwise, New Entry is noted).

ABBREVIATIONS

SITE NAME:	Two conjoined huts between two enclosures nor	th of Bala Brook into	ake, South Brent, South Hams
DESIGNATION:	Scheduled Monument	LIST ENTRY NUMBER:	1012778
CONDITION:	Generally unsatisfactory with major localised problems	TREND:	Declining
PRINCIPAL VULNERABILITY:	Plant growth	NEW ENTRY?:	No
OWNER TYPE:	Private, multiple owners	CONTACT:	Andy Crabb 01626 832093
SITE NAME:	Two hut circles on the right bank of Red Brook,	South Brent, South H	Hams
DESIGNATION:	Scheduled Monument	LIST ENTRY NUMBER:	1013035
CONDITION:	Generally unsatisfactory with major localised problems	TREND:	Declining
PRINCIPAL VULNERABILITY:	Plant growth	NEW ENTRY?:	No
OWNER TYPE:	Private, multiple owners	CONTACT:	Andy Crabb 01626 832093
SITE NAME:	Enclosure with hut circles north of Scad Brook, U	Jgborough, South Ha	ıms
DESIGNATION:	Scheduled Monument	LIST ENTRY NUMBER:	1012485
CONDITION:	Generally unsatisfactory with major localised problems	TREND:	Declining
PRINCIPAL VULNERABILITY:	Plant growth	NEW ENTRY?:	No
OWNER TYPE:	Private, multiple owners	CONTACT:	Andy Crabb 01626 832093
SITE NAME:	Hembury Castle, West Buckfastleigh, South Ham	s	
DESIGNATION:	Scheduled Monument	LIST ENTRY NUMBER:	1003859
CONDITION:	Generally satisfactory but with minor localised problems	TREND:	Stable
PRINCIPAL VULNERABILITY:	Plant growth	NEW ENTRY?:	No
OWNER TYPE:	Charity (heritage)	CONTACT:	Andy Crabb 01626 832093
SITE NAME:	Medieval strip field system, tinworks, part of a pr Down, Manaton, Teignbridge	ehistoric settlement,	a cairn and reave on Challacombe
DESIGNATION:	Scheduled Monument	LIST ENTRY NUMBER:	1021393
CONDITION:	Generally satisfactory but with minor localised problems	TREND:	Declining
PRINCIPAL VULNERABILITY:	Bracken	NEW ENTRY?:	No
OWNER TYPE:	Crown	CONTACT:	Andy Crabb 01626 832093
SITE NAME:	Cist on Whitehorse Hill, 910 metres south east of	of Taw Head, Dartmo	oor Forest, West Devon
DESIGNATION:	Scheduled Monument	LIST ENTRY NUMBER:	1020871
CONDITION:	Extensive significant problems	TREND:	Improving
PRINCIPAL VULNERABILITY:	Natural erosion - extensive	NEW ENTRY?:	No
OWNER TYPE:	Crown	CONTACT:	Andy Crabb 01626 832093
SITE NAME:	Prehistoric enclosed settlement known as Outer system, Dartmoor Forest, West Devon	Huccaby Ring and as	sociated irregular aggregate field
DESIGNATION:	Scheduled Monument	LIST ENTRY NUMBER:	1021050
CONDITION:	Generally satisfactory but with minor localised problems	TREND:	Improving
PRINCIPAL VULNERABILITY:	No known threat	NEW ENTRY?:	Yes
OWNER TYPE:	Crown	CONTACT:	Andy Crabb 01626 832093

- Immediate risk of further rapid deterioration or loss of fabric; no
- B Immediate risk of further rapid deterioration or loss of fabric; solution agreed but not yet implemented.

 C Slow decay; no solution agreed.

- D Slow decay; solution agreed but F not yet implemented.

 E Under repair or in fair to good repair, but no user identified; or under threat of vacancy with no obvious new user (applicable only to buildings capable of beneficial use) use).

Repair scheme in progress and (where applicable) end use or user identified; or functionally redundant buildings with new use agreed but not yet implemented.

NOTE Last year's priority category is shown in brackets (otherwise, New Entry is noted).

ABBREVIATIONS

SITE NAME:	One of a number of cairns at Black Pool, Ugborou	gh, South Hams	
DESIGNATION:	Scheduled Monument	LIST ENTRY NUMBER:	1012232
CONDITION:	Generally unsatisfactory with major localised problems	TREND:	Declining
PRINCIPAL VULNERABILITY:	Plant growth	NEW ENTRY?:	No
OWNER TYPE:	Private, multiple owners	CONTACT:	Andy Crabb 01626 832093
SITE NAME:	The North Teign coaxial field system (western par Hill and Long Ridge, Dartmoor Forest / Gidleigh /	t) and associated la Chagford, West De	ter remains at Shovel Down, Stoneto
DESIGNATION:	Scheduled Monument	LIST ENTRY NUMBER:	1017874
CONDITION:	Generally satisfactory but with significant localised problems	TREND:	Declining
PRINCIPAL VULNERABILITY:	Stock erosion - extensive	NEW ENTRY?:	No
OWNER TYPE:	Crown	CONTACT:	Andy Crabb 01626 832093
SITE NAME:	One of a number of cairns at Black Pool, Ugborou	gh, South Hams	
DESIGNATION:	Scheduled Monument	LIST ENTRY NUMBER:	1012285
CONDITION:	Generally unsatisfactory with major localised problems	TREND:	Declining
PRINCIPAL VULNERABILITY:	Plant growth	NEW ENTRY?:	No
OWNER TYPE:	Private, multiple owners	CONTACT:	Andy Crabb 01626 832093
SITE NAME:	Stone alignment and cairn south east of Western E	Beacon, Ugborough,	South Hams
DESIGNATION:	Scheduled Monument	LIST ENTRY NUMBER:	1017604
CONDITION:	Generally satisfactory but with significant localised problems	TREND:	Declining
PRINCIPAL VULNERABILITY:	Plant growth	NEW ENTRY?:	No
OWNER TYPE:	Private, multiple owners	CONTACT:	Andy Crabb 01626 832093
SITE NAME:	Cairn 240 metres north of Crownley Parks, Ilsington	on, Teignbridge	
DESIGNATION:	Scheduled Monument	LIST ENTRY NUMBER:	1019588
CONDITION:	Generally satisfactory but with significant localised problems	TREND:	Declining
PRINCIPAL VULNERABILITY:	Scrub/tree growth	NEW ENTRY?:	No
OWNER TYPE:	Other not for profit group	CONTACT:	Andy Crabb 01626 832093
SITE NAME:	Settlement on Smallacombe Rocks, Ilsington, Teign	bridge	
DESIGNATION:	Scheduled Monument	LIST ENTRY NUMBER:	1002531
CONDITION:	Generally satisfactory but with significant localised problems	TREND:	Declining
PRINCIPAL VULNERABILITY:	Plant growth	NEW ENTRY?:	No
OWNER TYPE:	Mixed, multiple owners	CONTACT:	Andy Crabb 01626 832093
SITE NAME:	Settlement west of Holwell Tor, Ilsington, Teignbr	idge	
DESIGNATION:	Scheduled Monument	LIST ENTRY NUMBER:	1002529
CONDITION:	Generally unsatisfactory with major localised problems	TREND:	Declining
PRINCIPAL VULNERABILITY:	Plant growth	NEW ENTRY?:	No
OWNER TYPE:	Local authority	CONTACT:	Andy Crabb 01626 832093

- Immediate risk of further rapid deterioration or loss of fabric; no
- B Immediate risk of further rapid deterioration or loss of fabric; solution agreed but not yet implemented.

 C Slow decay; no solution agreed.

- D Slow decay; solution agreed but F not yet implemented.

 E Under repair or in fair to good repair, but no user identified; or under threat of vacancy with no obvious new user (applicable only to buildings capable of beneficial use) use).

Repair scheme in progress and (where applicable) end use or user identified; or functionally redundant buildings with new use agreed but not yet implemented.

NOTE Last year's priority category is shown in brackets (otherwise, New Entry is noted).

ABBREVIATIONS

SITE NAME:	Prehistoric and medieval settlements and their field	l systems at Hound	Tor, Manaton, Teignbridge
DESIGNATION:	Scheduled Monument	LIST ENTRY NUMBER:	1016255
CONDITION:	Generally satisfactory but with significant localised problems	TREND:	Declining
PRINCIPAL VULNERABILITY:	Visitor erosion - extensive	NEW ENTRY?:	No
OWNER TYPE:	Private	CONTACT:	Andy Crabb 01626 832093
SITE NAME:	Medieval strip fields, tinworks, prehistoric settleme Down, Manaton / Widecombe in the Moor, Teignb		the lower western slopes of Hamel
DESIGNATION:	Scheduled Monument	LIST ENTRY NUMBER:	1021394
CONDITION:	Generally satisfactory but with minor localised problems	TREND:	Improving
PRINCIPAL VULNERABILITY:	Plant growth	NEW ENTRY?:	No
OWNER TYPE:	Crown	CONTACT:	Andy Crabb 01626 832093
SITE NAME:	Enclosure south west of Hingston Rocks, Moreton	hampstead, Teignbr	ridge
DESIGNATION:	Scheduled Monument	LIST ENTRY NUMBER:	1002496
CONDITION:	Generally unsatisfactory with major localised problems	TREND:	Declining
PRINCIPAL VULNERABILITY:	Scrub/tree growth	NEW ENTRY?:	No
OWNER TYPE:	Private, multiple owners	CONTACT:	Andy Crabb 01626 832093
SITE NAME:	Hut circles on Hedge Down, Widecombe in the M	oor, Teignbridge	
DESIGNATION:	Scheduled Monument	LIST ENTRY NUMBER:	1002620
CONDITION:	Generally unsatisfactory with major localised problems	TREND:	Declining
PRINCIPAL VULNERABILITY:	Plant growth	NEW ENTRY?:	No
OWNER TYPE:	Private	CONTACT:	Andy Crabb 01626 832093
SITE NAME:	Two cairns on Cator Common, Widecombe in the	Moor, Teignbridge	2
DESIGNATION:	Scheduled Monument	LIST ENTRY NUMBER:	1003297
CONDITION:	Generally satisfactory but with significant localised problems	TREND:	Declining
PRINCIPAL VULNERABILITY:	Plant growth	NEW ENTRY?:	No
OWNER TYPE:	Private, multiple owners	CONTACT:	Andy Crabb 01626 832093
SITE NAME:	Camp south east of Okehampton, Okehampton Ha	amlets, West Devo	n
DESIGNATION:	Scheduled Monument	LIST ENTRY NUMBER:	1003873
CONDITION:	Generally satisfactory but with significant localised problems	TREND:	Declining
PRINCIPAL VULNERABILITY:	Bracken	NEW ENTRY?:	No
OWNER TYPE:	Private	CONTACT:	Andy Crabb 01626 832093
SITE NAME:	Deserted medieval site 400 metres west of Okehai	mpton camp, Okeh	ampton Hamlets, West Devon
DESIGNATION:	Scheduled Monument	LIST ENTRY NUMBER:	1002654
CONDITION:	Generally satisfactory but with significant localised problems	TREND:	Declining
PRINCIPAL VULNERABILITY:	Plant growth - General	NEW ENTRY?:	No
OWNER TYPE:	Private	CONTACT:	Andy Crabb 01626 832093

- Immediate risk of further rapid deterioration or loss of fabric; no
- B Immediate risk of further rapid deterioration or loss of fabric; solution agreed but not yet implemented.

 C Slow decay; no solution agreed.

- D Slow decay; solution agreed but F not yet implemented.

 E Under repair or in fair to good repair, but no user identified; or under threat of vacancy with no obvious new user (applicable only to buildings capable of beneficial use) use).

Repair scheme in progress and (where applicable) end use or user identified; or functionally redundant buildings with new use agreed but not yet implemented.

NOTE Last year's priority category is shown in brackets (otherwise, New Entry is noted).

ABBREVIATIONS

HERITAGE AT RISK 2023 / SOU	JTH WEST / DARTMOOR (NP)		
SITE NAME:	Deserted medieval site north of Okehampton cam	p, Okehampton Ha	ımlets, West Devon
DESIGNATION:	Scheduled Monument	LIST ENTRY NUMBER:	1002630
CONDITION:	Generally satisfactory but with minor localised problems	TREND:	Stable
PRINCIPAL VULNERABILITY:	Vehicle damage/erosion - moderate	NEW ENTRY?:	No
OWNER TYPE:	Private	CONTACT:	Andy Crabb 01626 832093
SITE NAME:	Deserted medieval site north west of Okehampton	n camp, Okehampto	on Hamlets, West Devon
DESIGNATION:	Scheduled Monument	LIST ENTRY NUMBER:	1004602
CONDITION:	Extensive significant problems	TREND:	Declining
PRINCIPAL VULNERABILITY:	Plant growth - General	NEW ENTRY?:	No
OWNER TYPE:	Private	CONTACT:	Andy Crabb 01626 832093
SITE NAME:	A double stone hut circle and enclosure 280 metro	es south of Deadlak	e Foot, Dartmoor Forest, West Dev
DESIGNATION:	Scheduled Monument	LIST ENTRY NUMBER:	1011569
CONDITION:	Generally satisfactory but with significant localised problems	TREND:	Declining
PRINCIPAL VULNERABILITY:	Plant growth	NEW ENTRY?:	No
OWNER TYPE:	Crown	CONTACT:	Andy Crabb 01626 832093
SITE NAME:	Camp 325 yards (300 metres) south east of Archerton, Dartmoor Forest, West Devon		
DESIGNATION:	Scheduled Monument	LIST ENTRY NUMBER:	1002636
CONDITION:	Generally unsatisfactory with major localised problems	TREND:	Declining
PRINCIPAL VULNERABILITY:	Forestry	NEW ENTRY?:	No
OWNER TYPE:	Crown	CONTACT:	Andy Crabb 01626 832093
SITE NAME:	Round cairn on Standon Hill, Peter Tavy, West De	evon	
DESIGNATION:	Scheduled Monument	LIST ENTRY NUMBER:	1016253
CONDITION:	Generally unsatisfactory with major localised problems	TREND:	Stable
PRINCIPAL VULNERABILITY:	Visitor erosion - extensive	NEW ENTRY?:	No
OWNER TYPE:	Government or agency	CONTACT:	Andy Crabb 01626 832093
SITE NAME:	Coaxial fields, prehistoric settlement, two cairns a metres south east of Stannon Tor, Dartmoor Fore	nd a stone alignmer est, West Devon	nt in Little Stannon Newtake, 900
DESIGNATION:	Scheduled Monument	LIST ENTRY NUMBER:	1021339
CONDITION:	Generally satisfactory but with significant localised problems	TREND:	Declining
PRINCIPAL VULNERABILITY:	Plant growth	NEW ENTRY?:	No
OWNER TYPE:	Crown	CONTACT:	Andy Crabb 01626 832093
SITE NAME:	Medieval settlement 470 metres east of Hartyland,	Dartmoor Forest,	West Devon
DESIGNATION:	Scheduled Monument	LIST ENTRY NUMBER:	1021338
CONDITION:	Generally satisfactory but with significant localised problems	TREND:	Stable
PRINCIPAL VULNERABILITY:	Plant growth	NEW ENTRY?:	No
OWNER TYPE:	Crown	CONTACT:	Andy Crabb 01626 832093

- Immediate risk of further rapid deterioration or loss of fabric; no
- B Immediate risk of further rapid deterioration or loss of fabric; solution agreed but not yet implemented.

 C Slow decay; no solution agreed.

- D Slow decay; solution agreed but not yet implemented.

 E Under repair or in fair to good repair, but no user identified; or under threat of vacancy with no obvious new user (applicable only to buildings capable of beneficial use) use).

Repair scheme in progress and (where applicable) end use or user identified; or functionally redundant buildings with new use agreed but not yet implemented.

NOTE Last year's priority category is shown in brackets (otherwise, New Entry is noted).

SITE NAME:	Prehistoric enclosed settlement 740 metres north	west of Hartland T	or, Dartmoor Forest, West Devon
DESIGNATION:	Scheduled Monument	LIST ENTRY NUMBER:	1021335
CONDITION:	Generally unsatisfactory with major localised problems	TREND:	Declining
PRINCIPAL VULNERABILITY:	Plant growth	NEW ENTRY?:	No
OWNER TYPE:	Crown	CONTACT:	Andy Crabb 01626 832093
SITE NAME:	Hut circle and field system north west of Saddle B	ridge, Holne / Darti	moor Forest, West Devon
DESIGNATION:	Scheduled Monument	LIST ENTRY NUMBER:	1002601
CONDITION:	Generally unsatisfactory with major localised problems	TREND:	Stable
PRINCIPAL VULNERABILITY:	Plant growth	NEW ENTRY?:	No
OWNER TYPE:	Crown	CONTACT:	Andy Crabb 01626 832093
SITE NAME:	Prestonbury Castle (hillfort), Drewsteignton, Wes	t Devon	
DESIGNATION:	Scheduled Monument	LIST ENTRY NUMBER:	1003861
CONDITION:	Generally satisfactory but with significant localised problems	TREND:	Declining
PRINCIPAL VULNERABILITY:	Animal burrowing - moderate	NEW ENTRY?:	No
OWNER TYPE:	Private	CONTACT:	Andy Crabb 01626 832093
SITE NAME:	Part of a coaxial field system, prehistoric settlements and cairns on Buttern Hill, Gidleigh, West Devor		
DESIGNATION:	Scheduled Monument	LIST ENTRY NUMBER:	1021215
CONDITION:	Generally satisfactory but with significant localised problems	TREND:	Declining
PRINCIPAL VULNERABILITY:	Plant growth	NEW ENTRY?:	No
OWNER TYPE:	Private, multiple owners	CONTACT:	Andy Crabb 01626 832093
SITE NAME:	Stone hut circle 380 metres north west of North	Creaber, Gidleigh, \	West Devon
DESIGNATION:	Scheduled Monument	LIST ENTRY NUMBER:	1021220
CONDITION:	Generally satisfactory but with significant localised problems	TREND:	Declining
PRINCIPAL VULNERABILITY:	Plant growth	NEW ENTRY?:	No
OWNER TYPE:	Private	CONTACT:	Andy Crabb 01626 832093
SITE NAME:	The Remains of Longstone Manor House, Wind St	rew and associated	features, Sheepstor, West Devon
DESIGNATION:	Scheduled Monument	LIST ENTRY NUMBER:	1415430
CONDITION:	Generally satisfactory but with significant localised problems	TREND:	Declining
PRINCIPAL VULNERABILITY:	Vandalism	NEW ENTRY?:	Yes
OWNER TYPE:	Private	CONTACT:	Andy Crabb 01626 832093
SITE NAME:	Two stone hut circles and field system, 590 metres Buttern Hill, Gidleigh, West Devon	s south of Buttern,	forming part of a coaxial field system
DESIGNATION:	Scheduled Monument	LIST ENTRY NUMBER:	1021218
CONDITION:	Generally unsatisfactory with major localised problems	TREND:	Declining
PRINCIPAL VULNERABILITY:	Plant growth	NEW ENTRY?:	No
OWNER TYPE:	Private	CONTACT:	Andy Crabb 01626 832093

- Immediate risk of further rapid deterioration or loss of fabric; no
- B Immediate risk of further rapid deterioration or loss of fabric; solution agreed but not yet implemented.

 C Slow decay; no solution agreed.

- D Slow decay; solution agreed but F not yet implemented.

 E Under repair or in fair to good repair, but no user identified; or under threat of vacancy with no obvious new user (applicable only to buildings capable of beneficial use) use).

Repair scheme in progress and (where applicable) end use or user identified; or functionally redundant buildings with new use agreed but not yet implemented.

NOTE Last year's priority category is shown in brackets (otherwise, New Entry is noted).

ABBREVIATIONS

SITE NAME:	Enclosure, two stone hut circles and an alignment of Tor, LCPs of Bridestowe and Sourton, West Devo	oi uprignt stones 78 in	ou metres north west of Little Links
DESIGNATION:	Scheduled Monument	LIST ENTRY NUMBER:	1007648
CONDITION:	Generally satisfactory but with significant localised problems	TREND:	Declining
PRINCIPAL VULNERABILITY:	Plant growth	NEW ENTRY?:	No
OWNER TYPE:	Crown	CONTACT:	Andy Crabb 01626 832093
SITE NAME:	Hut circles and a length of enclosure wall, forming Nodden Gate, Lydford / LCPs of Bridestowe and S	part of a stone hut ourton, West Deve	circle settlement 600 metres east o
DESIGNATION:	Scheduled Monument	LIST ENTRY NUMBER:	1008638
CONDITION:	Generally satisfactory but with significant localised problems	TREND:	Declining
PRINCIPAL VULNERABILITY:	Plant growth	NEW ENTRY?:	No
OWNER TYPE:	Crown	CONTACT:	Andy Crabb 01626 832093
ITE NAME:	Stone hut circle 530 metres ESE of Nodden Gate forming an outlying part of a stone hut circle settlement, Lydford, West Devon		
DESIGNATION:	Scheduled Monument	LIST ENTRY NUMBER:	1008639
CONDITION:	Generally satisfactory but with significant localised problems	TREND:	Declining
PRINCIPAL VULNERABILITY:	Plant growth	NEW ENTRY?:	No
OWNER TYPE:	Crown	CONTACT:	Andy Crabb 01626 832093
SITE NAME:	Stone hut circle 610 metres ESE of Nodden Gate f Lydford, West Devon	orming an outlying	part of a stone hut circle settlement
DESIGNATION:	Scheduled Monument	LIST ENTRY NUMBER:	1008656
CONDITION:	Generally satisfactory but with significant localised problems	TREND:	Declining
PRINCIPAL VULNERABILITY:	Plant growth	NEW ENTRY?:	No
OWNER TYPE:	Crown	CONTACT:	Andy Crabb 01626 832093
ITE NAME:	Four round barrows on Wigford Down, Meavy, W	est Devon	
DESIGNATION:	Scheduled Monument	LIST ENTRY NUMBER:	1002522
CONDITION:	Generally satisfactory but with significant localised problems	TREND:	Declining
PRINCIPAL VULNERABILITY:	Plant growth	NEW ENTRY?:	No
OWNER TYPE:	Mixed, multiple owners	CONTACT:	Andy Crabb 01626 832093
SITE NAME:	Greenwell Girt socket stone 600 metres SSW of Lovaton hamlet, Meavy, West Devon		
DESIGNATION:	Scheduled Monument	LIST ENTRY NUMBER:	1008929
CONDITION:	Extensive significant problems	TREND:	Stable
PRINCIPAL VULNERABILITY:	Other	NEW ENTRY?:	No
OWNER TYPE:	Private	CONTACT:	Andy Crabb 01626 832093
ITE NAME:	Hut circles south east of Brisworthy, Meavy, West Devon		
DESIGNATION:	Scheduled Monument	LIST ENTRY NUMBER:	1004585
CONDITION:	Generally unsatisfactory with major localised problems	TREND:	Declining
PRINCIPAL VULNERABILITY:	Plant growth	NEW ENTRY?:	No
OWNER TYPE:	Commercial company	CONTACT:	Andy Crabb 01626 832093

- Immediate risk of further rapid deterioration or loss of fabric; no
- B Immediate risk of further rapid deterioration or loss of fabric; solution agreed but not yet implemented.

 C Slow decay; no solution agreed.

- D Slow decay; solution agreed but F not yet implemented.

 E Under repair or in fair to good repair, but no user identified; or under threat of vacancy with no obvious new user (applicable only to buildings capable of beneficial use) use).
 - Repair scheme in progress and (where applicable) end use or user identified; or functionally redundant buildings with new use agreed but not yet implemented.

NOTE Last year's priority category is shown in brackets (otherwise, New Entry is noted).

ABBREVIATIONS

1211171327111131120237301	STIT WEST / BARTHOOK (NI)		
SITE NAME:	Prehistoric enclosures on Dewerstone Hill, 500 m Devon	etres south east of	Dewerstone Cottage, Meavy, West
DESIGNATION:	Scheduled Monument	LIST ENTRY NUMBER:	1020241
CONDITION:	Generally unsatisfactory with major localised problems	TREND:	Declining
PRINCIPAL VULNERABILITY:	Plant growth	NEW ENTRY?:	No
OWNER TYPE:	Charity (heritage)	CONTACT:	Andy Crabb 01626 832093
SITE NAME:	Settlement on Wigford Down, Meavy, West Devo	n	
DESIGNATION:	Scheduled Monument	LIST ENTRY NUMBER:	1002550
CONDITION:	Generally satisfactory but with significant localised problems	TREND:	Declining
PRINCIPAL VULNERABILITY:	Plant growth	NEW ENTRY?:	No
OWNER TYPE:	Private	CONTACT:	Andy Crabb 01626 832093
SITE NAME:	Settlement on Wigford Down south of Durance, N	1eavy, West Devor	1
DESIGNATION:	Scheduled Monument	LIST ENTRY NUMBER:	1002523
CONDITION:	Generally satisfactory but with significant localised problems	TREND:	Declining
PRINCIPAL VULNERABILITY:	Plant growth	NEW ENTRY?:	No
OWNER TYPE:	Private	CONTACT:	Andy Crabb 01626 832093
SITE NAME:	Three hut circles north west of Cadworthy, Meavy	, West Devon	
DESIGNATION:	Scheduled Monument	LIST ENTRY NUMBER:	1003057
CONDITION:	Generally unsatisfactory with major localised problems	TREND:	Declining
PRINCIPAL VULNERABILITY:	Plant growth	NEW ENTRY?:	No
OWNER TYPE:	Private	CONTACT:	Andy Crabb 01626 832093
SITE NAME:	Two hut circles south of Catstor Down, Meavy, W	est Devon	
DESIGNATION:	Scheduled Monument	LIST ENTRY NUMBER:	1002548
CONDITION:	Generally satisfactory but with significant localised problems	TREND:	Declining
PRINCIPAL VULNERABILITY:	Plant growth	NEW ENTRY?:	No
OWNER TYPE:	Private	CONTACT:	Andy Crabb 01626 832093
SITE NAME:	An enclosed stone hut circle settlement, three rou Tor, Peter Tavy, West Devon	ınd cairns and a len	gth of reave 650 metres WSW of Ge
DESIGNATION:	Scheduled Monument	LIST ENTRY NUMBER:	1008711
CONDITION:	Generally unsatisfactory with major localised problems	TREND:	Declining
PRINCIPAL VULNERABILITY:	Plant growth	NEW ENTRY?:	No
OWNER TYPE:	Government or agency	CONTACT:	Andy Crabb 01626 832093
SITE NAME:	Cairnfield and two stone hut circles 490 metres ar Devon	nd 550 metres sout	h west of Cox Tor, Peter Tavy, Wes
DESIGNATION:	Scheduled Monument	LIST ENTRY NUMBER:	1020004
CONDITION:	Generally satisfactory but with significant localised problems	TREND:	Declining
PRINCIPAL VULNERABILITY:	Plant growth	NEW ENTRY?:	No
OWNER TYPE:	Crown	CONTACT:	Andy Crabb 01626 832093

- Immediate risk of further rapid deterioration or loss of fabric; no
- B Immediate risk of further rapid deterioration or loss of fabric; solution agreed but not yet implemented.

 C Slow decay; no solution agreed.

- D Slow decay; solution agreed but F not yet implemented.

 E Under repair or in fair to good repair, but no user identified; or under threat of vacancy with no obvious new user (applicable only to buildings capable of beneficial use) use).

Repair scheme in progress and (where applicable) end use or user identified; or functionally redundant buildings with new use agreed but not yet implemented.

NOTE Last year's priority category is shown in brackets (otherwise, New Entry is noted).

ABBREVIATIONS

SITE NAME:	Coaxial field system and prehistoric settlement 410) metres west of C	ox Tor, Peter Tavy, West Devon
DESIGNATION:	Scheduled Monument	LIST ENTRY NUMBER:	1020090
CONDITION:	Generally satisfactory but with significant localised problems	TREND:	Declining
PRINCIPAL VULNERABILITY:	Plant growth	NEW ENTRY?:	No
OWNER TYPE:	Crown	CONTACT:	Andy Crabb 01626 832093
ITE NAME:	Prehistoric settlement 610 metres south west of C	ox Tor, Peter Tavy	, West Devon
DESIGNATION:	Scheduled Monument	LIST ENTRY NUMBER:	1020002
CONDITION:	Generally satisfactory but with significant localised problems	TREND:	Declining
PRINCIPAL VULNERABILITY:	Plant growth	NEW ENTRY?:	No
OWNER TYPE:	Crown	CONTACT:	Andy Crabb 01626 832093
ITE NAME:	Stone alignment, five cairns, two stone hut circles a Walkhampton, West Devon	ınd a length of reav	re 600 metres north east of Horseyear
DESIGNATION:	Scheduled Monument	LIST ENTRY NUMBER:	1019566
CONDITION:	Generally unsatisfactory with major localised problems	TREND:	Declining
PRINCIPAL VULNERABILITY:	Scrub/tree growth	NEW ENTRY?:	No
OWNER TYPE:	Private	CONTACT:	Andy Crabb 01626 832093
ITE NAME:	Stone hut circle and a short length of boundary wall forming part of an unenclosed stone hut circle settlement on the north east slope of Cox Tor, Peter Tavy, West Devon		
DESIGNATION:	Scheduled Monument	LIST ENTRY NUMBER:	1011432
CONDITION:	Generally satisfactory but with significant localised problems	TREND:	Declining
PRINCIPAL VULNERABILITY:	Plant growth	NEW ENTRY?:	No
OWNER TYPE:	Crown	CONTACT:	Andy Crabb 01626 832093
ITE NAME:	Cairnfield 460 metres south east of Cox Tor, White	church / Peter Tav	y, West Devon
DESIGNATION:	Scheduled Monument	LIST ENTRY NUMBER:	1020005
CONDITION:	Generally satisfactory but with significant localised problems	TREND:	Declining
RINCIPAL VULNERABILITY:	Plant growth	NEW ENTRY?:	No
OWNER TYPE:	Crown	CONTACT:	Andy Crabb 01626 832093
TE NAME:	Cairn south west of Lower Hartor Tor, Sheepstor,	West Devon	
DESIGNATION:	Scheduled Monument	LIST ENTRY NUMBER:	1012293
CONDITION:	Generally satisfactory but with significant localised problems	TREND:	Stable
PRINCIPAL VULNERABILITY:	Plant growth	NEW ENTRY?:	No
OWNER TYPE:	Private	CONTACT:	Andy Crabb 01626 832093
ITE NAME:	Cairn with a cist north of Drizzlecombe stone align	ments, Sheepstor,	West Devon
DESIGNATION:	Scheduled Monument	LIST ENTRY NUMBER:	1010654
CONDITION:	Generally satisfactory but with significant localised problems	TREND:	Declining
PRINCIPAL VULNERABILITY:	Plant growth	NEW ENTRY?:	No
OWNER TYPE:	Private	CONTACT:	Andy Crabb 01626 832093

- Immediate risk of further rapid deterioration or loss of fabric; no
- B Immediate risk of further rapid deterioration or loss of fabric; solution agreed but not yet implemented.

 C Slow decay; no solution agreed.

- D Slow decay; solution agreed but F not yet implemented.

 E Under repair or in fair to good repair, but no user identified; or under threat of vacancy with no obvious new user (applicable only to buildings capable of beneficial use) use).

Repair scheme in progress and (where applicable) end use or user identified; or functionally redundant buildings with new use agreed but not yet implemented.

NOTE Last year's priority category is shown in brackets (otherwise, New Entry is noted).

ABBREVIATIONS

SITE NAME:	Cairn with cist north of Gutter Tor, Sheepstor, W	est Devon	
DESIGNATION:	Scheduled Monument	LIST ENTRY NUMBER:	1012473
CONDITION:	Generally unsatisfactory with major localised problems	TREND:	Declining
PRINCIPAL VULNERABILITY:	Plant growth	NEW ENTRY?:	No
OWNER TYPE:	Private	CONTACT:	Andy Crabb 01626 832093
SITE NAME:	Enclosed stone hut settlement south west of Gutte	er Tor, Sheepstor, \	West Devon
DESIGNATION:	Scheduled Monument	LIST ENTRY NUMBER:	1012251
CONDITION:	Generally satisfactory but with significant localised problems	TREND:	Declining
PRINCIPAL VULNERABILITY:	Plant growth	NEW ENTRY?:	No
OWNER TYPE:	Private	CONTACT:	Andy Crabb 01626 832093
SITE NAME:	Enclosure north west of Gutter Tor, Sheepstor, W	est Devon	
DESIGNATION:	Scheduled Monument	LIST ENTRY NUMBER:	1012032
CONDITION:	Generally satisfactory but with significant localised problems	TREND:	Declining
PRINCIPAL VULNERABILITY:	Plant growth	NEW ENTRY?:	No
OWNER TYPE:	Private	CONTACT:	Andy Crabb 01626 832093
SITE NAME:	Part of Eylesbarrow reave, Sheepstor, West Devor	1	
DESIGNATION:	Scheduled Monument	LIST ENTRY NUMBER:	1011958
CONDITION:	Generally satisfactory but with significant localised problems	TREND:	Declining
PRINCIPAL VULNERABILITY:	Plant growth	NEW ENTRY?:	No
OWNER TYPE:	Private	CONTACT:	Andy Crabb 01626 832093
SITE NAME:	Two stone alignments and a round cairn 390 metre	es north west of Sh	arpitor, Walkhampton, West Devon
DESIGNATION:	Scheduled Monument	LIST ENTRY NUMBER:	1007422
CONDITION:	Generally satisfactory but with minor localised problems	TREND:	Declining
PRINCIPAL VULNERABILITY:	Stock erosion - moderate	NEW ENTRY?:	No
OWNER TYPE:	Utility	CONTACT:	Andy Crabb 01626 832093
SITE NAME:	Prehistoric enclosed settlement 950 metres north Devon	east of Ditsworthy	Warren House, Sheepstor, West
DESIGNATION:	Scheduled Monument	LIST ENTRY NUMBER:	1021058
CONDITION:	Generally satisfactory but with significant localised problems	TREND:	Declining
PRINCIPAL VULNERABILITY:	Plant growth	NEW ENTRY?:	No
OWNER TYPE:	Private	CONTACT:	Andy Crabb 01626 832093
SITE NAME:	Prehistoric settlement, three round cairns and a po	ost-medieval rabbit	warren at Legis Tor, Sheepstor, West
DESIGNATION:	Scheduled Monument	LIST ENTRY NUMBER:	1019876
CONDITION:	Generally unsatisfactory with major localised problems	TREND:	Declining
PRINCIPAL VULNERABILITY:	Plant growth	NEW ENTRY?:	No

- Immediate risk of further rapid deterioration or loss of fabric; no
- B Immediate risk of further rapid deterioration or loss of fabric; solution agreed but not yet implemented.

 C Slow decay; no solution agreed.

- D Slow decay; solution agreed but F not yet implemented.

 E Under repair or in fair to good repair, but no user identified; or under threat of vacancy with no obvious new user (applicable only to buildings capable of beneficial use) use).

Repair scheme in progress and (where applicable) end use or user identified; or functionally redundant buildings with new use agreed but not yet implemented.

NOTE Last year's priority category is shown in brackets (otherwise, New Entry is noted).

ABBREVIATIONS

SITE NAME:	Round cairn east of Whittenknowles Rocks, 960 m	etres ENE of Gutt	er Tor, Sheepstor, West Devon
DESIGNATION:	Scheduled Monument	LIST ENTRY NUMBER:	1021052
CONDITION:	Generally satisfactory but with significant localised problems	TREND:	Declining
PRINCIPAL VULNERABILITY:	Plant growth	NEW ENTRY?:	No
OWNER TYPE:	Private	CONTACT:	Andy Crabb 01626 832093
SITE NAME:	Two enclosures and a length of the Eylesbarrow watershed reave 800 metres WSW of Eylesbarrow, Sheepstor, West Devon		
DESIGNATION:	Scheduled Monument	LIST ENTRY NUMBER:	1013474
CONDITION:	Generally satisfactory but with significant localised problems	TREND:	Declining
PRINCIPAL VULNERABILITY:	Plant growth	NEW ENTRY?:	No
OWNER TYPE:	Utility	CONTACT:	Andy Crabb 01626 832093
SITE NAME:	Unenclosed stone hut settlement south west of Gu	utter Tor, Sheepsto	or, West Devon
DESIGNATION:	Scheduled Monument	LIST ENTRY NUMBER:	1012239
CONDITION:	Generally satisfactory but with significant localised problems	TREND:	Declining
PRINCIPAL VULNERABILITY:	Plant growth	NEW ENTRY?:	No
OWNER TYPE:	Private	CONTACT:	Andy Crabb 01626 832093
SITE NAME:	Warren at Sheeps Tor, 520 metres north of Chubstone Cottage, Sheepstor, West Devon		
DESIGNATION:	Scheduled Monument	LIST ENTRY NUMBER:	1021391
CONDITION:	Generally satisfactory but with significant localised problems	TREND:	Stable
PRINCIPAL VULNERABILITY:	Plant growth	NEW ENTRY?:	No
OWNER TYPE:	Mixed, multiple owners	CONTACT:	Andy Crabb 01626 832093
SITE NAME:	Agglomerate enclosure and 15 stone hut circles 560 metres west of Cawsand Beacon, South Tawton, We Devon		Cawsand Beacon, South Tawton, West
DESIGNATION:	Scheduled Monument	LIST ENTRY NUMBER:	1010791
CONDITION:	Generally satisfactory but with significant localised problems	TREND:	Declining
PRINCIPAL VULNERABILITY:	Plant growth	NEW ENTRY?:	No
OWNER TYPE:	Crown	CONTACT:	Andy Crabb 01626 832093
SITE NAME:	Agglomerate enclosure and ten stone hut circles 500 metres west of Cawsand Beacon, South Tawton, W Devon		Cawsand Beacon, South Tawton, West
DESIGNATION:	Scheduled Monument	LIST ENTRY NUMBER:	1010790
CONDITION:	Generally satisfactory but with significant localised problems	TREND:	Declining
PRINCIPAL VULNERABILITY:	Plant growth	NEW ENTRY?:	No
OWNER TYPE:	Crown	CONTACT:	Andy Crabb 01626 832093
SITE NAME:	An agglomerated enclosed settlement 480 metres	west of Stoneyhurs	st, South Tawton, West Devon
DESIGNATION:	Scheduled Monument	LIST ENTRY NUMBER:	1017285
CONDITION:	Generally satisfactory but with significant localised problems	TREND:	Declining
PRINCIPAL VULNERABILITY:	Plant growth	NEW ENTRY?:	No
OWNER TYPE:	Crown	CONTACT:	Andy Crabb 01626 832093

- Immediate risk of further rapid deterioration or loss of fabric; no
- B Immediate risk of further rapid deterioration or loss of fabric; solution agreed but not yet implemented.

 C Slow decay; no solution agreed.

- D Slow decay; solution agreed but F not yet implemented.

 E Under repair or in fair to good repair, but no user identified; or under threat of vacancy with no obvious new user (applicable only to buildings capable of beneficial use) use).

Repair scheme in progress and (where applicable) end use or user identified; or functionally redundant buildings with new use agreed but not yet implemented.

NOTE Last year's priority category is shown in brackets (otherwise, New Entry is noted).

ABBREVIATIONS

	TH WEST / DANTI-TOOK (NF)		
SITE NAME:	A prehistoric settlement complex, length of reave, Cosdon Hill, Dartmoor Forest / South Tawton, W		d stamping mill on the western slopes o
DESIGNATION:	Scheduled Monument	LIST ENTRY NUMBER:	1015760
CONDITION:	Generally satisfactory but with significant localised problems	TREND:	Declining
PRINCIPAL VULNERABILITY:	Plant growth	NEW ENTRY?:	No
OWNER TYPE:	Crown	CONTACT:	Andy Crabb 01626 832093
SITE NAME:	Coaxial field system, associated and later remains at Throwleigh Common and Kennon Hill, Gidleigh / Throwleigh, West Devon		
DESIGNATION:	Scheduled Monument	LIST ENTRY NUMBER:	1018916
CONDITION:	Generally unsatisfactory with major localised problems	TREND:	Declining
PRINCIPAL VULNERABILITY:	Plant growth	NEW ENTRY?:	No
OWNER TYPE:	Mixed, multiple owners	CONTACT:	Andy Crabb 01626 832093
SITE NAME:	A length of the Great Western Reave, a prehistori Walkhampton Common, Walkhampton, West Dev		cairns and two field systems on
DESIGNATION:	Scheduled Monument	LIST ENTRY NUMBER:	1019589
CONDITION:	Generally satisfactory but with significant localised problems	TREND:	Declining
PRINCIPAL VULNERABILITY:	Plant growth	NEW ENTRY?:	No
OWNER TYPE:	Private	CONTACT:	Andy Crabb 01626 832093
SITE NAME:	An enclosed stone hut circle settlement and later tin working earthworks, 540 metres south east of Down Tor, Walkhampton, West Devon		
DESIGNATION:	Scheduled Monument	LIST ENTRY NUMBER:	1009088
CONDITION:	Generally satisfactory but with significant localised problems	TREND:	Declining
PRINCIPAL VULNERABILITY:	Plant growth	NEW ENTRY?:	No
OWNER TYPE:	Utility	CONTACT:	Andy Crabb 01626 832093
SITE NAME:	An enclosure, attached stone hut circle and length West Devon	of reave 180 metre	es NNE of Leather Tor, Walkhampton,
DESIGNATION:	Scheduled Monument	LIST ENTRY NUMBER:	1011248
CONDITION:	Generally satisfactory but with significant localised problems	TREND:	Declining
PRINCIPAL VULNERABILITY:	Plant growth	NEW ENTRY?:	No
OWNER TYPE:	Utility	CONTACT:	Andy Crabb 01626 832093
SITE NAME:	An enclosure containing one stone hut circle 460 r	metres west of Cro	ss Gate, Walkhampton, West Devon
DESIGNATION:	Scheduled Monument	LIST ENTRY NUMBER:	1009091
CONDITION:	Generally unsatisfactory with major localised problems	TREND:	Declining
PRINCIPAL VULNERABILITY:	Plant growth	NEW ENTRY?:	No
OWNER TYPE:	Utility	CONTACT:	Andy Crabb 01626 832093

- Immediate risk of further rapid deterioration or loss of fabric; no
- B Immediate risk of further rapid deterioration or loss of fabric; solution agreed but not yet implemented.

 C Slow decay; no solution agreed.

- D Slow decay; solution agreed but F not yet implemented.

 E Under repair or in fair to good repair, but no user identified; or under threat of vacancy with no obvious new user (applicable only to buildings capable of beneficial use) use).

Repair scheme in progress and (where applicable) end use or user identified; or functionally redundant buildings with new use agreed but not yet implemented.

NOTE Last year's priority category is shown in brackets (otherwise, New Entry is noted).

ABBREVIATIONS

SITE NAME:	An enclosure, six stone hut circles, a length of rea Leather Tor, Walkhampton, West Devon	ve and several pros	pecting pits 170 metres north east of
DESIGNATION:	Scheduled Monument	LIST ENTRY NUMBER:	1011247
CONDITION:	Generally satisfactory but with significant localised problems	TREND:	Declining
PRINCIPAL VULNERABILITY:	Plant growth	NEW ENTRY?:	No
OWNER TYPE:	Utility	CONTACT:	Andy Crabb 01626 832093
SITE NAME:	Eleven stone hut circles, a length of boundary wall settlement on the north east slope of Sharpitor, V		
DESIGNATION:	Scheduled Monument	LIST ENTRY NUMBER:	1007435
CONDITION:	Generally unsatisfactory with major localised problems	TREND:	Declining
PRINCIPAL VULNERABILITY:	Plant growth	NEW ENTRY?:	No
OWNER TYPE:	Utility	CONTACT:	Andy Crabb 01626 832093
SITE NAME:	Enclosure and stone hut circle 320 metres north e settlement, Walkhampton, West Devon	east of Sharpitor for	rming part of a stone hut circle
DESIGNATION:	Scheduled Monument	LIST ENTRY NUMBER:	1007434
CONDITION:	Generally unsatisfactory with major localised problems	TREND:	Declining
PRINCIPAL VULNERABILITY:	Plant growth	NEW ENTRY?:	No
OWNER TYPE:	Utility	CONTACT:	Andy Crabb 01626 832093
SITE NAME:	Enclosure and stone hut circle 700 metres west o	f Sharpitor, Walkhai	mpton, West Devon
DESIGNATION:	Scheduled Monument	LIST ENTRY NUMBER:	1019590
CONDITION:	Generally satisfactory but with significant localised problems	TREND:	Declining
PRINCIPAL VULNERABILITY:	Plant growth	NEW ENTRY?:	No
OWNER TYPE:	Private	CONTACT:	Andy Crabb 01626 832093
SITE NAME:	Medieval settlement on Peek Hill, 240 metres and West Devon	280 metres north 6	east of Lowery Tor, Walkhampton,
DESIGNATION:	Scheduled Monument	LIST ENTRY NUMBER:	1020237
CONDITION:	Generally satisfactory but with significant localised problems	TREND:	Declining
PRINCIPAL VULNERABILITY:	Plant growth	NEW ENTRY?:	No
OWNER TYPE:	Utility	CONTACT:	Andy Crabb 01626 832093
SITE NAME:	Prehistoric coaxial field system and cairns, an histoaround Peek Hill, Walkhampton, West Devon	oric enclosure and p	part of RAF Sharpitor, situated on and
DESIGNATION:	Scheduled Monument	LIST ENTRY NUMBER:	1020238
CONDITION:	Generally satisfactory but with significant localised problems	TREND:	Declining
PRINCIPAL VULNERABILITY:	Plant growth	NEW ENTRY?:	No
OWNER TYPE:	Mixed, multiple owners	CONTACT:	Andy Crabb 01626 832093
SITE NAME:	Round cairn 340 metres ESE of Norsworthy Bridg	ge, Walkhampton, V	Vest Devon
DESIGNATION:	Scheduled Monument	LIST ENTRY NUMBER:	1008651
CONDITION:	Generally unsatisfactory with major localised problems	TREND:	Declining
PRINCIPAL VULNERABILITY:	Plant growth	NEW ENTRY?:	No
OWNER TYPE:	Utility	CONTACT:	Andy Crabb 01626 832093

- Immediate risk of further rapid deterioration or loss of fabric; no
- B Immediate risk of further rapid deterioration or loss of fabric; solution agreed but not yet implemented.

 C Slow decay; no solution agreed.

- D Slow decay; solution agreed but F not yet implemented.

 E Under repair or in fair to good repair, but no user identified; or under threat of vacancy with no obvious new user (applicable only to buildings capable of beneficial use) use).
 - Repair scheme in progress and (where applicable) end use or user identified; or functionally redundant buildings with new use agreed but not yet implemented.

NOTE Last year's priority category is shown in brackets (otherwise, New Entry is noted).

SITE NAME:	Stone alignment, two round cairns and a length of Sharpitor and Leeden Tor, Walkhampton, West D	vvalknampton Con evon	nmon reave lying in a valley betweer
DESIGNATION:	Scheduled Monument	LIST ENTRY NUMBER:	1007433
CONDITION:	Generally satisfactory but with significant localised problems	TREND:	Declining
PRINCIPAL VULNERABILITY:	Plant growth	NEW ENTRY?:	No
OWNER TYPE:	Mixed, multiple owners	CONTACT:	Andy Crabb 01626 832093
SITE NAME:	Stone hut circle 155 metres east of Sharpitor, Wal	khampton, West D	evon
DESIGNATION:	Scheduled Monument	LIST ENTRY NUMBER:	1007421
CONDITION:	Generally satisfactory but with significant localised problems	TREND:	Declining
PRINCIPAL VULNERABILITY:	Plant growth	NEW ENTRY?:	No
OWNER TYPE:	Charity (non-heritage)	CONTACT:	Andy Crabb 01626 832093
SITE NAME:	Stone hut circle 240 metres south of Down Tor, V	Valkhampton, Wes	t Devon
DESIGNATION:	Scheduled Monument	LIST ENTRY NUMBER:	1008641
CONDITION:	Generally satisfactory but with significant localised problems	TREND:	Declining
PRINCIPAL VULNERABILITY:	Plant growth	NEW ENTRY?:	No
OWNER TYPE:	Utility	CONTACT:	Andy Crabb 01626 832093
SITE NAME:	Stone hut circle 315 metres north east of Sharpito Walkhampton, West Devon	r forming part of a	stone hut circle settlement,
DESIGNATION:	Scheduled Monument	LIST ENTRY NUMBER:	1007436
CONDITION:	Generally satisfactory but with significant localised problems	TREND:	Declining
PRINCIPAL VULNERABILITY:	Plant growth	NEW ENTRY?:	No
OWNER TYPE:	Utility	CONTACT:	Andy Crabb 01626 832093
SITE NAME:	Stone hut circle 350 metres north east of Sharpito Walkhampton, West Devon	r forming part of a	stone hut circle settlement,
DESIGNATION:	Scheduled Monument	LIST ENTRY NUMBER:	1007437
CONDITION:	Generally unsatisfactory with major localised problems	TREND:	Declining
PRINCIPAL VULNERABILITY:	Plant growth	NEW ENTRY?:	No
OWNER TYPE:	Utility	CONTACT:	Andy Crabb 01626 832093
SITE NAME:	Stone hut circle 370 metres north east of Sharpito Walkhampton, West Devon	r forming part of a	stone hut circle settlement,
DESIGNATION:	Scheduled Monument	LIST ENTRY NUMBER:	1007438
CONDITION:	Generally unsatisfactory with major localised problems	TREND:	Declining
PRINCIPAL VULNERABILITY:	Plant growth	NEW ENTRY?:	No
OWNER TYPE:	Utility	CONTACT:	Andy Crabb 01626 832093
SITE NAME:	Stone hut circle settlement 250 metres east of Cue	ckoo Rock, Walkha	mpton, West Devon
DESIGNATION:	Scheduled Monument	LIST ENTRY NUMBER:	1021057
CONDITION:	Generally satisfactory but with significant localised problems	TREND:	Declining
PRINCIPAL VULNERABILITY:	Plant growth	NEW ENTRY?:	No
	Utility	CONTACT:	Andy Crabb 01626 832093

- Immediate risk of further rapid deterioration or loss of fabric; no
- B Immediate risk of further rapid deterioration or loss of fabric; solution agreed but not yet implemented.

 C Slow decay; no solution agreed.

- D Slow decay; solution agreed but F not yet implemented.

 E Under repair or in fair to good repair, but no user identified; or under threat of vacancy with no obvious new user (applicable only to buildings capable of beneficial use) use).

Repair scheme in progress and (where applicable) end use or user identified; or functionally redundant buildings with new use agreed but not yet implemented.

NOTE Last year's priority category is shown in brackets (otherwise, New Entry is noted).

SITE NAME:	Stone hut circle settlement, irregular aggregate field medieval field system 700 metres SSW of Black To	d system, two long r, Walkhampton, V	houses and a medieval and post- Vest Devon
DESIGNATION:	Scheduled Monument	LIST ENTRY NUMBER:	1011170
CONDITION:	Generally satisfactory but with significant localised problems	TREND:	Declining
PRINCIPAL VULNERABILITY:	Plant growth	NEW ENTRY?:	No
OWNER TYPE:	Utility	CONTACT:	Andy Crabb 01626 832093
SITE NAME:	Tinworks and other archaeological remains in the Meavy valley at Stanlake, Black Tor, Hart Tor and Cramb Tor, Walkhampton, West Devon		
designation:	Scheduled Monument	LIST ENTRY NUMBER:	1020129
CONDITION:	Generally satisfactory but with significant localised problems	TREND:	Declining
PRINCIPAL VULNERABILITY:	Plant growth	NEW ENTRY?:	No
OWNER TYPE:	Utility	CONTACT:	Andy Crabb 01626 832093
SITE NAME:	Two stone hut circles 570 metres south west of D	own Tor, Walkhan	npton, West Devon
DESIGNATION:	Scheduled Monument	LIST ENTRY NUMBER:	1019572
CONDITION:	Generally unsatisfactory with major localised problems	TREND:	Declining
PRINCIPAL VULNERABILITY:	Plant growth	NEW ENTRY?:	No
OWNER TYPE:	Utility	CONTACT:	Andy Crabb 01626 832093
SITE NAME:	Two stone hut circles, a reave, round cairn and shelter south east of Sharpitor, Walkhampton, West Devoi		
DESIGNATION:	Scheduled Monument	LIST ENTRY NUMBER:	1011167
CONDITION:	Generally satisfactory but with significant localised problems	TREND:	Declining
PRINCIPAL VULNERABILITY:	Plant growth	NEW ENTRY?:	No
OWNER TYPE:	Utility	CONTACT:	Andy Crabb 01626 832093
SITE NAME:	Enclosure and stone hut circle 770 metres south o	f Cox Tor, Whitch	urch, West Devon
	Enclosure and stone hut circle 770 metres south of Scheduled Monument	f Cox Tor, Whitch	urch, West Devon
DESIGNATION:			
DESIGNATION: CONDITION: PRINCIPAL VULNERABILITY:	Scheduled Monument Generally satisfactory but with significant localised	LIST ENTRY NUMBER:	1020006
DESIGNATION: CONDITION: PRINCIPAL VULNERABILITY:	Scheduled Monument Generally satisfactory but with significant localised problems	LIST ENTRY NUMBER: TREND:	1020006 Declining
DESIGNATION: CONDITION: PRINCIPAL VULNERABILITY: DWNER TYPE:	Scheduled Monument Generally satisfactory but with significant localised problems Plant growth	LIST ENTRY NUMBER: TREND: NEW ENTRY?: CONTACT: d system together v	1020006 Declining No Andy Crabb 01626 832093 with other archaeological remains on
DESIGNATION: CONDITION: PRINCIPAL VULNERABILITY: DWNER TYPE: SITE NAME:	Scheduled Monument Generally satisfactory but with significant localised problems Plant growth Crown Eluvial tin streamworks and prehistoric coaxial field	LIST ENTRY NUMBER: TREND: NEW ENTRY?: CONTACT: d system together v	1020006 Declining No Andy Crabb 01626 832093 with other archaeological remains on
DESIGNATION: CONDITION: PRINCIPAL VULNERABILITY: DWNER TYPE: SITE NAME: DESIGNATION:	Scheduled Monument Generally satisfactory but with significant localised problems Plant growth Crown Eluvial tin streamworks and prehistoric coaxial field Whitchurch Common, Whitchurch / Peter Tavy / St	LIST ENTRY NUMBER: TREND: NEW ENTRY?: CONTACT: d system together v Sampford Spiney, V	1020006 Declining No Andy Crabb 01626 832093 with other archaeological remains on Vest Devon
DESIGNATION: CONDITION: PRINCIPAL VULNERABILITY: DWNER TYPE: SITE NAME: DESIGNATION: CONDITION:	Scheduled Monument Generally satisfactory but with significant localised problems Plant growth Crown Eluvial tin streamworks and prehistoric coaxial field Whitchurch Common, Whitchurch / Peter Tavy / S Scheduled Monument Generally satisfactory but with significant localised	LIST ENTRY NUMBER: TREND: NEW ENTRY?: CONTACT: d system together v Sampford Spiney, V LIST ENTRY NUMBER:	I 020006 Declining No Andy Crabb 01626 832093 with other archaeological remains on Vest Devon I 020089
DESIGNATION: CONDITION:	Scheduled Monument Generally satisfactory but with significant localised problems Plant growth Crown Eluvial tin streamworks and prehistoric coaxial field Whitchurch Common, Whitchurch / Peter Tavy / Scheduled Monument Generally satisfactory but with significant localised problems	LIST ENTRY NUMBER: TREND: NEW ENTRY?: CONTACT: d system together v Sampford Spiney, V LIST ENTRY NUMBER: TREND:	I 020006 Declining No Andy Crabb 01626 832093 with other archaeological remains on Vest Devon I 020089 Unknown

- Immediate risk of further rapid deterioration or loss of fabric; no
- B Immediate risk of further rapid deterioration or loss of fabric; solution agreed but not yet implemented.

 C Slow decay; no solution agreed.

- D Slow decay; solution agreed but F not yet implemented.

 E Under repair or in fair to good repair, but no user identified; or under threat of vacancy with no obvious new user (applicable only to buildings capable of beneficial use) use).

Repair scheme in progress and (where applicable) end use or user identified; or functionally redundant buildings with new use agreed but not yet implemented.

NOTE Last year's priority category is shown in brackets (otherwise, New Entry is noted).

ABBREVIATIONS

OWNER TYPE

LIST ENTRY NUMBER:

EAST DEVON



© Historic England

SITE NAME:	Church of St Michael, Honiton
DESIGNATION:	Listed Building grade II*
CONDITION:	Poor
OCCUPANCY:	Vacant/not in use
PRIORITY CATEGORY:	C (C)

1306112

Religious organisation

Former parish church, latterly a chapel of ease, and now closed for worship. Dates mainly from late C15. Interior destroyed by fire and rebuilt 1912. Metal corroding internally in arcaded capital heads. Leaking due to blocked valley gutters. The church was closed and, in early 2019, was handed to the Diocesan Board of Finance which has since arranged for urgent repairs to be undertaken. Historic England is in discussion with the diocese regarding the future of the building.

Contact: Matthew Knight 01179 750675

-

© Historic England

SITE NAME:	Poltimore House, Poltimore
DESIGNATION:	Listed Building grade II*
CONDITION:	Very bad
OCCUPANCY:	Vacant/not in use
PRIORITY CATEGORY:	A (A)
OWNER TYPE:	Charity (heritage)
LIST ENTRY NUMBER:	1098310

C16 country house with later additions. Acquired by a trust with funding from Historic England and the Local Planning Authority in 1997. Urgent works carried out in 1998 to make the building wind/weathertight. Emergency roof cover erected 2006. A feasibility study was undertaken in 2007 with grant-aid from the Architectural Heritage Fund and Historic England. Historic England is offering grant aid and further technical advice to the trust to undertake incremental repairs and project development for the house.

Contact: John Ette 0117 975 0687



SITE NAME:

5112.17.112.	Clyst St Mary, Sowton
DESIGNATION:	Listed Building grade I
CONDITION:	Very bad
OCCUPANCY:	Vacant/not in use
PRIORITY CATEGORY:	C (C)
OWNER TYPE:	Private

Stable block at Bishop's Court

Long early C16 range of stables attached to Bishop's Court tithe barn. Site is not in use. Historic England funded a feasibility study, which was completed in 2011.

© Historic England

LIST ENTRY NUMBER 1333998

Contact: Sarah Ball 0117 975 0666



SITE NAME:	Tithe barn at Bishop's Court, Clyst St Mary, Sowton
DESIGNATION:	Listed Building grade I
CONDITION:	Very bad
OCCUPANCY:	Vacant/not in use
PRIORITY CATEGORY:	C (C)
OWNER TYPE:	Private

Large mid-C14 barn with arch-braced base-cruck roof of seven bays, and long early C16 range of stables. The site is unused with a temporary corrugated roof. The owners undertook a Historic England grant-aided feasibility study into potential uses, completed 2011.

© Historic England

SITE NAME:	Church of St Michael and All
LIST ENTRY NUMBER:	1164637

Contact: Sarah Ball 0117 975 0666



© Historic England

SITE NAME:	Church of St Michael and All Angels, Awliscombe
DESIGNATION:	Listed Place of Worship grade I
CONDITION:	Fair
PRIORITY CATEGORY:	D (D)
OWNER TYPE:	Religious organisation
LIST ENTRY NUMBER:	1098097

Parish church. Largely late C15/early C16, mostly rebuilt in 1846 by Robert Medley Fulford. Mostly local flint with Beerstone dressings and a slate roof. Medieval and C19 features. Recent work by the congregation has rectified issues to the tower roof and valley gutter. Grant aid in 2020 from the Heritage Emergency Fund supported work to replace north aisle coping stones. Further work is planned to the unstable southern boundary wall and to deal with minor localised water ingress.

Contact: Matthew Knight 01179 750675

PRIORITY CATEGORIES

- Immediate risk of further rapid deterioration or loss of fabric; no
- solution agreed. Immediate risk of further rapid deterioration or loss of fabric; solution agreed but not yet implemented.
- Slow decay; no solution agreed.
- Under repair or in fair to good repair, but no user identified; or under threat of vacancy with no obvious new user (applicable only to buildings capable of beneficial
- Repair scheme in progress and (where applicable) end use or user identified; or functionally redundant buildings with new use agreed but not yet implemented.

Last year's priority category is shown in brackets (otherwise, New Entry is noted).

ABBREVIATIONS Conservation Area Listed Building Local Planning Authority National Park I PA ΝP RPG Registered Park and Garden Scheduled Monument Unitary Authority World Heritage Site



SITE NAME:	Church of St Lawrence, Clyst St. Lawrence
DESIGNATION:	Listed Place of Worship grade I
CONDITION:	Poor
PRIORITY CATEGORY:	A (A)
OWNER TYPE:	Religious organisation
LIST ENTRY NUMBER:	1333709

Small parish church probably Norman origins rebuilt in the C15. Coursed blocks of purple volcanic ashlar, Beerstone dressings, slate roof. Plan: small church. Nave with north porch, a narrower and lower chancel and tall three-stage west tower which dominates the church. The chancel arch has been altered in the past and has spread causing instability. Historic England has grant-aided emergency propping works but permanent repair is still required.

Contact: Matthew Knight 01179 750675

© Historic England



SITE NAME: Church of St Paul, High Street, Honiton Listed Place of Worship grade II, DESIGNATION: CONDITION: Poor PRIORITY CATEGORY: C (C) OWNER TYPE: Religious organisation

Parish church. Completed 1838 by architect Charles Fowler. Romanesque style with apse. Seven bays with round-arched aisle and clerestorey windows. Galleries. Restored 1849. Stone and plaster falling internally. Beerstone hoodmoulds are made of cement on nails which is causing decay problems. Windows are in need of repair and there are cracks in the tower.

LIST ENTRY NUMBER: 1116954 Contact: Matthew Knight 01179 750675 © Historic England

SITE NAME Newenham Abbey, Axminster LIST ENTRY NUMBER: DESIGNATION: 1011671 Scheduled Monument, 3 LBs CONDITION: TREND: Extensive significant problems Declining PRINCIPAL VULNERABILITY: NEW ENTRY?: Arable ploughing No OWNER TYPE: Private, multiple owners CONTACT: Charlotte Russell 07889 808138 SITE NAME Trinity Beacon, Axminster DESIGNATION: Scheduled Monument LIST ENTRY NUMBER: 1017950 Generally unsatisfactory with major localised CONDITION: TREND: Declining problems PRINCIPAL VULNERABILITY: Scrub/tree growth NEW ENTRY?: No CONTACT: OWNER TYPE: Private Charlotte Russell 07889 808138 SITE NAME: Hawkesdown Camp and associated outwork, Axmouth DESIGNATION: LIST ENTRY NUMBER: 1017775 Scheduled Monument Generally satisfactory but with significant localised CONDITION: TREND: Unknown problems NEW ENTRY?: PRINCIPAL VULNERABILITY: Nο **Forestry** OWNER TYPE: CONTACT: Charlotte Russell 07889 808138 Private SITE NAME: The Axe Boat, 22 metres north of the Axmouth Road Bridge, Axmouth DESIGNATION: Scheduled Monument LIST ENTRY NUMBER: 1433819 CONDITION: TREND: Unknown Unknown PRINCIPAL VULNERABILITY: NEW ENTRY? Deterioration - in need of management OWNER TYPE: CONTACT: Charlotte Russell 07889 808138 Private SITE NAME Bowl barrow in Long Plantation, 610 metres north east of Starved Oak Cross, Brampford Speke DESIGNATION: Scheduled Monument LIST ENTRY NUMBER: 1010636 CONDITION: Extensive significant problems TREND: Unknown PRINCIPAL VULNERABILITY: Scrub/tree growth **NEW ENTRY?** No OWNER TYPE: CONTACT: Charlotte Russell 07889 808138 Private, multiple owners

PRIORITY CATEGORIES

- Immediate risk of further rapid deterioration or loss of fabric; no
- solution agreed. Immediate risk of further rapid deterioration or loss of fabric; solution agreed but not yet implemented.
- Slow decay; no solution agreed.
- Slow decay; solution agreed but not yet implemented.
- Under repair or in fair to good repair, but no user identified; or under threat of vacancy with no obvious new user (applicable only to buildings capable of beneficial
- Repair scheme in progress and (where applicable) end use or user identified; or functionally redundant buildings with new use agreed but not yet implemented.

Last year's priority category is shown in brackets (otherwise. New Entry is noted).

ABBREVIATIONS

Conservation Area Listed Building Local Planning Authority National Park I PA ΝP Registered Park and Garden Scheduled Monument RPG Unitary Authority World Heritage Site

SITE NAME:	Bowl barrow in Long Plantation, 680 metres north	east of Starved Oa	k Cross, Brampford Speke
DESIGNATION:	Scheduled Monument	LIST ENTRY NUMBER:	1010634
CONDITION:	Extensive significant problems	TREND:	Declining
PRINCIPAL VULNERABILITY:	Plant growth - General	NEW ENTRY?:	No
OWNER TYPE:	Private, multiple owners	CONTACT:	Charlotte Russell 07889 808138
SITE NAME:	Two bowl barrows at Big Wood, 580 metres soutl Exmouth	h west and 470 me	tres south of Moorland Cottage,
DESIGNATION:	Scheduled Monument	LIST ENTRY NUMBER:	1017949
CONDITION:	Generally satisfactory but with significant localised problems	TREND:	Declining
PRINCIPAL VULNERABILITY:	Forestry	NEW ENTRY?:	No
OWNER TYPE:	Mixed, multiple owners	CONTACT:	Charlotte Russell 07889 808138
SITE NAME:	A cairn 450 metres WNW of Putts Corner, formin	ng part of a round b	parrow cemetery on Gittisham Hill,
DESIGNATION:	Scheduled Monument	LIST ENTRY NUMBER:	1014255
CONDITION:	Generally unsatisfactory with major localised problems	TREND:	Declining
PRINCIPAL VULNERABILITY:	Scrub/tree growth	NEW ENTRY?:	No
OWNER TYPE:	Commercial company	CONTACT:	Charlotte Russell 07889 808138
SITE NAME:	A bowl barrow 420 metres NNW of Ring-in-the-M Gittisham Hill, Honiton / Gittisham	lire, forming part o	f a round barrow cemetery on
DESIGNATION:	Scheduled Monument	LIST ENTRY NUMBER:	1014247
CONDITION:	Generally unsatisfactory with major localised problems	TREND:	Declining
PRINCIPAL VULNERABILITY:	Scrub/tree growth	NEW ENTRY?:	No
OWNER TYPE:	Private	CONTACT:	Charlotte Russell 07889 808138
SITE NAME:	Dumpdon Camp, Luppitt		
DESIGNATION:	Scheduled Monument	LIST ENTRY NUMBER:	1018851
CONDITION:	Generally satisfactory but with significant localised problems	TREND:	Declining
PRINCIPAL VULNERABILITY:	Scrub/tree growth	NEW ENTRY?:	No
OWNER TYPE:	Charity (heritage)	CONTACT:	Charlotte Russell 07889 808138
SITE NAME:	Cursus, long mortuary enclosure, ring ditch and ot Barton, Nether Exe	her associated crop	omarks 700 metres east of Netherex
DESIGNATION:	Scheduled Monument	LIST ENTRY NUMBER:	1014144
CONDITION:	Extensive significant problems	TREND:	Declining
PRINCIPAL VULNERABILITY:	Arable ploughing	NEW ENTRY?:	No
OWNER TYPE:	Private	CONTACT:	Charlotte Russell 07889 808138
SITE NAME:	Round barrow cemetery on Broad Down, Southlei	igh / Farway	
designation:	Scheduled Monument	LIST ENTRY NUMBER:	1017642
CONDITION:	Extensive significant problems	TREND:	Declining
PRINCIPAL VULNERABILITY:	Bracken	NEW ENTRY?:	No
OWNER TYPE:	Mixed, multiple owners	CONTACT:	Charlotte Russell 07889 808138

- implemented.

 C Slow decay; no solution agreed.
- A Immediate risk of further rapid deterioration or loss of fabric; no solution agreed.

 B Immediate risk of further rapid deterioration or loss of fabric; solution agreed but not yet implemented.

 C Slow decay: no solution agreed.

 D Slow decay; solution agreed but F not yet implemented.

 Under repair or in fair to good repair, but no user identified; or under threat of vacancy with no obvious new user (applicable only to buildings capable of beneficial uses). use).

Repair scheme in progress and (where applicable) end use or user identified; or functionally redundant buildings with new use agreed but not yet implemented.

NOTE Last year's priority category is shown in brackets (otherwise, New Entry is noted).

ABBREVIATIONS

HERITAGE AT RISK 2023 / SOUTH				
SITE NAME:	Stockland Great	Castle, Stockland		
DESIGNATION:	Scheduled Monu	ment	LIST ENTRY NUMBER:	1017952
CONDITION:	Extensive significa	ant problems	TREND:	Declining
PRINCIPAL VULNERABILITY:	Arable ploughing		NEW ENTRY?:	No
OWNER TYPE:	Mixed, multiple o	Mixed, multiple owners		Charlotte Russell 07889 808138
SITE NAME:	Bowl barrow 47	0 metres east of Fortescue, Stoke	Canon	
DESIGNATION:	Scheduled Monu	ment	LIST ENTRY NUMBER:	1016564
CONDITION:	Extensive significa	ant problems	TREND:	Declining
PRINCIPAL VULNERABILITY:	Arable ploughing		NEW ENTRY?:	No
OWNER TYPE:	Mixed, multiple o	owners	CONTACT:	Charlotte Russell 07889 808138
SITE NAME:	Roman villa 300	yards (270 metres) SSW of Holco	mbe Farm, Uplyme	
DESIGNATION:	Scheduled Monu	ment	LIST ENTRY NUMBER:	1002558
CONDITION:	Extensive significa	ant problems	TREND:	Declining
PRINCIPAL VULNERABILITY:	Other		NEW ENTRY?:	No
OWNER TYPE:	Private		CONTACT:	Charlotte Russell 07889 808138
SITE NAME:	Earthwork enclo	sure 330 yards (300 metres) south	west of Three Ho	rse Shoes Inn, Upton Pyne
DESIGNATION:	Scheduled Monu	ment	LIST ENTRY NUMBER:	1002645
CONDITION:	Unknown		TREND:	Declining
PRINCIPAL VULNERABILITY:	Other		NEW ENTRY?:	No
OWNER TYPE:	Private	Private		Charlotte Russell 07889 808138
SITE NAME:	Castle Hill, Wid	worthy		
DESIGNATION:	Castle Hill, Wide Scheduled Monu	·	LIST ENTRY NUMBER:	1017477
	Scheduled Monu	·	LIST ENTRY NUMBER:	1017477 Improving
DESIGNATION:	Scheduled Monu Generally satisfac	ment ctory but with significant localised		
DESIGNATION: CONDITION:	Scheduled Monu Generally satisfac problems	ment significant localised	TREND:	Improving
DESIGNATION: CONDITION: PRINCIPAL VULNERABILITY:	Scheduled Monu Generally satisfac problems Scrub/tree grow	ment ctory but with significant localised th	TREND: NEW ENTRY?:	Improving No
DESIGNATION: CONDITION: PRINCIPAL VULNERABILITY: OWNER TYPE:	Scheduled Monu Generally satisfactorioblems Scrub/tree grow Private, multiple	ment ctory but with significant localised th owners	TREND: NEW ENTRY?:	Improving No
DESIGNATION: CONDITION: PRINCIPAL VULNERABILITY: OWNER TYPE: SITE NAME:	Scheduled Monu Generally satisfac problems Scrub/tree grow Private, multiple Woodbury Cast	ment ctory but with significant localised th owners le, Woodbury ment	TREND: NEW ENTRY?: CONTACT:	Improving No Charlotte Russell 07889 808138
DESIGNATION: CONDITION: PRINCIPAL VULNERABILITY: OWNER TYPE: SITE NAME: DESIGNATION:	Scheduled Monu Generally satisfactoriollems Scrub/tree grow Private, multiple Woodbury Cast Scheduled Monu	ment ctory but with significant localised th owners le, Woodbury ment ant problems	TREND: NEW ENTRY?: CONTACT: LIST ENTRY NUMBER:	Improving No Charlotte Russell 07889 808138
DESIGNATION: CONDITION: PRINCIPAL VULNERABILITY: OWNER TYPE: SITE NAME: DESIGNATION: CONDITION:	Scheduled Monu Generally satisfac problems Scrub/tree grow Private, multiple Woodbury Cast Scheduled Monu Extensive signification	ment ctory but with significant localised th owners le, Woodbury ment ant problems th	TREND: NEW ENTRY?: CONTACT: LIST ENTRY NUMBER: TREND:	Improving No Charlotte Russell 07889 808138 1003862 Improving
DESIGNATION: CONDITION: PRINCIPAL VULNERABILITY: OWNER TYPE: SITE NAME: DESIGNATION: CONDITION: PRINCIPAL VULNERABILITY:	Scheduled Monu Generally satisfac problems Scrub/tree grow Private, multiple Woodbury Cast Scheduled Monu Extensive significat Scrub/tree grow	ment ctory but with significant localised th owners le, Woodbury ment ant problems th	TREND: NEW ENTRY?: CONTACT: LIST ENTRY NUMBER: TREND: NEW ENTRY?: CONTACT: C18 and C19 commanor. Large par	Improving No Charlotte Russell 07889 808138 1003862 Improving No Charlotte Russell 07889 808138 untry house estate developed from earlierly, important gardens and arboretum.
DESIGNATION: CONDITION: PRINCIPAL VULNERABILITY: OWNER TYPE: SITE NAME: DESIGNATION: CONDITION: PRINCIPAL VULNERABILITY:	Scheduled Monu Generally satisfac problems Scrub/tree grow Private, multiple Woodbury Cast Scheduled Monu Extensive significat Scrub/tree grow Commercial com	ment ctory but with significant localised th owners le, Woodbury ment ant problems th npany Bicton, Colaton Raleigh / East	TREND: NEW ENTRY?: CONTACT: LIST ENTRY NUMBER: TREND: NEW ENTRY?: CONTACT: C18 and C19 courselong the post-war era	Improving No Charlotte Russell 07889 808138 1003862 Improving No Charlotte Russell 07889 808138 untry house estate developed from earlier-k, important gardens and arboretum. In three main ownerships. The core of the principal house, has been developed in as a land-based college. Continuous
DESIGNATION: CONDITION: PRINCIPAL VULNERABILITY: OWNER TYPE: SITE NAME: DESIGNATION: CONDITION: PRINCIPAL VULNERABILITY:	Scheduled Monu Generally satisfac problems Scrub/tree grow Private, multiple Woodbury Cast Scheduled Monu Extensive significa Scrub/tree grow Commercial com	th owners le, Woodbury ment ant problems th npany Bicton, Colaton Raleigh / East Budleigh / Bicton Registered Park and Garden	TREND: NEW ENTRY?: CONTACT: LIST ENTRY NUMBER: TREND: NEW ENTRY?: CONTACT: C18 and C19 commanor. Large par Registered park is isite, including the the post-war erapressure for devetended to erode	Improving No Charlotte Russell 07889 808138 1003862 Improving No Charlotte Russell 07889 808138 untry house estate developed from earlier k, important gardens and arboretum. In three main ownerships. The core of the principal house, has been developed in as a land-based college. Continuous elopment as the college has expanded has the integrity of the designed landscape.
DESIGNATION: CONDITION: PRINCIPAL VULNERABILITY: OWNER TYPE: SITE NAME: DESIGNATION: CONDITION: PRINCIPAL VULNERABILITY:	Scheduled Monu Generally satisfac problems Scrub/tree grow Private, multiple Woodbury Cast Scheduled Monu Extensive significat Scrub/tree grow Commercial com SITE NAME: DESIGNATION:	ment ctory but with significant localised th owners le, Woodbury ment ant problems th hapany Bicton, Colaton Raleigh / East Budleigh / Bicton Registered Park and Garden grade I, 18 LBs, SM Generally unsatisfactory with	TREND: NEW ENTRY?: CONTACT: LIST ENTRY NUMBER: TREND: NEW ENTRY?: CONTACT: C18 and C19 cours manor. Large par Registered park i site, including the the post-war era pressure for deve tended to erode The absence of a	Improving No Charlotte Russell 07889 808138 1003862 Improving No Charlotte Russell 07889 808138 untry house estate developed from earlier k, important gardens and arboretum. In three main ownerships. The core of the principal house, has been developed in as a land-based college. Continuous elopment as the college has expanded has
DESIGNATION: CONDITION: PRINCIPAL VULNERABILITY: OWNER TYPE: SITE NAME: DESIGNATION: CONDITION: PRINCIPAL VULNERABILITY:	Scheduled Monu Generally satisfac problems Scrub/tree grow Private, multiple Woodbury Cast Scheduled Monu Extensive significat Scrub/tree grow Commercial com SITE NAME: DESIGNATION: CONDITION:	th owners le, Woodbury ment ant problems th pany Bicton, Colaton Raleigh / East Budleigh / Bicton Registered Park and Garden grade I, 18 LBs, SM Generally unsatisfactory with major localised problems	TREND: NEW ENTRY?: CONTACT: LIST ENTRY NUMBER: TREND: NEW ENTRY?: CONTACT: C18 and C19 cours manor. Large par Registered park i site, including the the post-war era pressure for deve tended to erode The absence of a	Improving No Charlotte Russell 07889 808138 1003862 Improving No Charlotte Russell 07889 808138 untry house estate developed from earlier k, important gardens and arboretum. In three main ownerships. The core of the principal house, has been developed in as a land-based college. Continuous elopment as the college has expanded has the integrity of the designed landscape. Improving
DESIGNATION: CONDITION: PRINCIPAL VULNERABILITY: OWNER TYPE: SITE NAME: DESIGNATION: CONDITION: PRINCIPAL VULNERABILITY:	Scheduled Monu Generally satisfac problems Scrub/tree grow Private, multiple Woodbury Cast Scheduled Monu Extensive significat Scrub/tree grow Commercial com SITE NAME: DESIGNATION: CONDITION: VULNERABILITY:	th owners le, Woodbury ment ant problems th hapany Bicton, Colaton Raleigh / East Budleigh / Bicton Registered Park and Garden grade I, 18 LBs, SM Generally unsatisfactory with major localised problems High	TREND: NEW ENTRY?: CONTACT: LIST ENTRY NUMBER: TREND: NEW ENTRY?: CONTACT: C18 and C19 cours manor. Large par Registered park i site, including the the post-war era pressure for deve tended to erode The absence of a	Improving No Charlotte Russell 07889 808138 1003862 Improving No Charlotte Russell 07889 808138 untry house estate developed from earlier k, important gardens and arboretum. In three main ownerships. The core of the principal house, has been developed in as a land-based college. Continuous elopment as the college has expanded has the integrity of the designed landscape. Imasterplan to guide and inform

- Immediate risk of further rapid deterioration or loss of fabric; no
- solution agreed. Immediate risk of further rapid deterioration or loss of fabric; solution agreed but not yet
- implemented.

 C Slow decay; no solution agreed.

LIST ENTRY NUMBER:

D Slow decay; solution agreed but not yet implemented.

E Under repair or in fair to good repair, but no user identified; or under threat of vacancy with no obvious new user (applicable only to buildings capable of beneficial use) use).

Repair scheme in progress and (where applicable) end use or user identified; or functionally redundant buildings with new use agreed but not yet implemented.

1000338

NOTE Last year's priority category is shown in brackets (otherwise, New Entry is noted).

Contact: Jo McAllister 0117 975 0696

ABBREVIATIONS

LIST ENTRY NUMBER:

EXETER



© Historic England

SITE NAME:	Church of St Thomas the Apostle, Cowick Street, Exeter
DESIGNATION:	Listed Place of Worship grade I, CA
CONDITION:	Poor
PRIORITY CATEGORY:	C (C)
OWNER TYPE:	Religious organisation

1169954

and east end of north aisle are C17. Due to poor original design and lack of maintenance, roofs were in poor condition, rainwater goods failed and water penetrated parapet walls and gutters damaging the structure and decorative detail. A National Lottery Heritage Fund and Historic England Repair Grant for Places of Worship funded a first phase of repairs (2013). Further NLHF Grants for Places of Worship funded additional phases (2015 and 2017). Additional work to the aisle roof and interior of the body of the church is still needed.

Contact: Matthew Knight 01179 750675



© Historic England

SITE NAME:	Church of St Mary Steps, West Street, Exeter
DESIGNATION:	Listed Place of Worship grade I, CA
CONDITION:	Poor
PRIORITY CATEGORY:	C (C)
OWNER TYPE:	Religious organisation
LIST ENTRY NUMBER:	1224263

C15 fabric. Restored 1868-72 by Edward Ashworth. Chancel re-ordered 1966 by Lawrence King. Nave, chancel, south west tower, south aisle and chapel, north west vestry. The church is very compact, which reflects its constricted site just within the walls of medieval Exeter. Slate roofs. Red Heavitree stone in large blocks with limestone dressings. A National Lottery Heritage Fund Grant for Places of Worship funded the repair of the tower, completed in early 2018. There are cracks in the south east corner and the aisle roof structure and covering are poor. A further phase of work will be needed.

Church largely rebuilt in 1657. The west tower, south aisle

Contact: Sarah Ball 0117 975 0666

SITE NAME:	Exeter city walls		
DESIGNATION:	Scheduled Monument, 2 RPGs, 4 CAs	LIST ENTRY NUMBER:	1003858
CONDITION:	Generally satisfactory but with minor localised problems	TREND:	Stable
PRINCIPAL VULNERABILITY:	Plant growth	NEW ENTRY?:	No
OWNER TYPE:	Local authority	CONTACT:	Charlotte Russell 07889 808138

EXMOOR (NP)



© Historic England

SITE NAME:	Church of St Brendan, Church Hill, Brendon and Countisbury, North Devon
DESIGNATION:	Listed Place of Worship grade II
CONDITION:	Poor
PRIORITY CATEGORY:	C (C)
OWNER TYPE:	Religious organisation

1289343

Parish church. Nave, chancel and south porch of 1738, tower rebuilt 1828; the whole restored and north aisle, north transept and vestry added in 1873. Dressed and roughly dressed stone with some brick dressings to vestry, the C19 work snecked with ashlar dressings. There are problems with the foundation beams and dampness in the tower. The gutters and drainage need repair and the external walls need repointing.

Contact: Matthew Knight 01179 750675



© Historic England

SITE NAME:	Church of St Martin, Martinhoe, North Devon
DESIGNATION:	Listed Place of Worship grade II*
CONDITION:	Poor
PRIORITY CATEGORY:	C (C)
OWNER TYPE:	Religious organisation
LIST ENTRY NUMBER:	1106778

Small parish church dating from C13 with later additions. Stone rubble, tower roughly coursed, with ashlar dressings and slate roofs. Some slipped slates, cracked cement, ground gutter and rainwater goods in bad condition. Cement pointing round tower arch, blistering paint on north aisle and south wall of chancel. Tower roof leaking with floors within tower rotten making access difficult.

Contact: Matthew Knight 01179 750675

PRIORITY CATEGORIES

- A Immediate risk of further rapid deterioration or loss of fabric; no solution agreed.
- solution agreed.

 B Immediate risk of further rapid deterioration or loss of fabric; solution agreed but not yet implemented.
- C Slow decay; no solution agreed.
- Slow decay; solution agreed but F not yet implemented.

 Fundamental for the good.

LIST ENTRY NUMBER:

- E Under repair or in fair to good repair, but no user identified; or under threat of vacancy with no obvious new user (applicable only to buildings capable of beneficial use).
- Repair scheme in progress and (where applicable) end use or user identified; or functionally redundant buildings with new use agreed but not yet implemented.

NOTE Last year's priority category is shown in brackets (otherwise, New Entry is noted).

ABBREVIATIONS CA Conservation Area LB Listed Building LPA Local Planning Authority NP National Park RPG Registered Park and Garden SM Scheduled Monument UA Unitary Authority WHS World Heritage Site

SITE NAME:	Padauanthy desented mediaval village Desna's He	aa Drandan and	Countishum, Namb Davon	
DESIGNATION:	Badgworthy deserted medieval village, Doone's Ho	LIST ENTRY NUMBER:		
CONDITION:	Scheduled Monument	TREND:	1003886	
	Extensive significant problems		Declining	
PRINCIPAL VULNERABILITY: OWNER TYPE:	Bracken Commercial company	NEW ENTRY?: CONTACT:	No Charlotte Russell 07889 808138	
SITE NAME:	Two round barrows on Cheriton Ridge, Brendon and Countisbury, North Devon			
DESIGNATION:	Scheduled Monument	LIST ENTRY NUMBER:	1002583	
CONDITION:	Extensive significant problems	TREND:	Declining	
PRINCIPAL VULNERABILITY:	Bracken	NEW ENTRY?:	No	
OWNER TYPE:	Commercial company	CONTACT:	Charlotte Russell 07889 808138	
SITE NAME: Earthwork defences of Countisbury Castle promontory fort (Wind Hill), Lynton and Lynmouth, North Devon				
DESIGNATION:	Scheduled Monument	LIST ENTRY NUMBER:	1020807	
CONDITION:	Generally satisfactory but with minor localised problems	TREND:	Declining	
PRINCIPAL VULNERABILITY:	Plant growth	NEW ENTRY?:	No	
DWNER TYPE:	Charity (heritage)	CONTACT:	Charlotte Russell 07889 808138	
Remains of leat serving former hydro-electric generating station, on the south bank of the East Lyn River, 210 metres east of Oxen Tor, Lynton and Lynmouth, North Devon				
DESIGNATION:	Scheduled Monument	LIST ENTRY NUMBER:	1020808	
CONDITION:	Generally unsatisfactory with major localised problems	TREND:	Declining	
PRINCIPAL VULNERABILITY:	Deterioration - in need of management	NEW ENTRY?:	No	
OWNER TYPE:	Charity (heritage)	CONTACT:	Charlotte Russell 07889 808138	
SITE NAME:	Two round barrows and cairn cemetery, Ilkerton F	Ridge, Lynton and L	ynmouth, North Devon	
DESIGNATION:	Scheduled Monument	LIST ENTRY NUMBER:	1002566	
CONDITION:	Generally satisfactory but with significant localised problems	TREND:	Declining	
PRINCIPAL VULNERABILITY:	Vehicle damage/erosion - extensive	NEW ENTRY?:	No	
OWNER TYPE:	Commercial company	CONTACT:	Charlotte Russell 07889 808138	
ITE NAME:	Two round barrows near Warcombe Water, Lynto	on and Lynmouth, I	North Devon	
DESIGNATION:	Scheduled Monument	LIST ENTRY NUMBER:	1003299	
CONDITION:	Extensive significant problems	TREND:	Declining	
RINCIPAL VULNERABILITY:	Stock erosion - extensive	NEW ENTRY?:	No	
OWNER TYPE:	Private	CONTACT:	Charlotte Russell 07889 808138	

MID DEVON



SITE NAME:

The Manor House Hotel, 2, Fore Street, Cullompton

DESIGNATION:

Listed Building grade II*, CA

CONDITION:

Poor

OCCUPANCY:

Part occupied/part in use

PRIORITY CATEGORY:

F (F)

OWNER TYPE:

Commercial company

1105901

Hotel in partial use, formerly early C17 merchant's house. Concerns regarding the structural condition and public safety led to a major phase of external and structural works in 2015-16 but subsequent concerns arose regarding the stability of the ornate shell hood porch and the hanging sign on the main facade. A listed building application was submitted to stabilise the hood and sign and undertake works to the rear facade, the site has been scaffolded and work was started but due to the impact of Covid-19 is still being completed.

Contact: Jenny Chesher 0117 975 0686

PRIORITY CATEGORIES

- A Immediate risk of further rapid deterioration or loss of fabric; no solution agreed.
- solution agreed.

 B Immediate risk of further rapid deterioration or loss of fabric; solution agreed but not yet implemented.
- C Slow decay; no solution agreed.
- D Slow decay; solution agreed but F not yet implemented.

LIST ENTRY NUMBER:

- Under repair or in fair to good repair, but no user identified; or under threat of vacancy with no obvious new user (applicable only to buildings capable of beneficial
- Repair scheme in progress and (where applicable) end use or user identified; or functionally redundant buildings with new use agreed but not yet implemented.

NOTE

Last year's priority category is shown in brackets (otherwise, New Entry is noted).

ABBREVIATIONS

CA Conservation Area
Listed Building
LPA Local Planning Authority
NP National Park
RPG Registered Park and Garden
SM Scheduled Monument
UA Unitary Authority
WHS World Heritage Site



© Historic England

SITE NAME:	Prescott Baptist Chapel, Culmstock
DESIGNATION:	Listed Building grade II*
CONDITION:	Poor
OCCUPANCY:	Part occupied/part in use
PRIORITY CATEGORY:	C (C)
OWNER TYPE:	Private
LIST ENTRY NUMBER:	1147714

Simple C18 church in an isolated rural location. There are two other Baptist churches within a five mile radius which are closer to centres of population. Its physical problems are putting historic window fabric at risk, and could rapidly escalate into more serious repair problems if not remedied. The chapel has been sold and is no longer in use as a place of worship. Historic England has had discussions with the owner but work is required.

Contact: Matthew Knight 01179 750675

No. of Concession, Name of Street, or other Designation of the last of the las	
STATE OF THE PARTY	
(C)	
	Middle Co.
200	
	3 4
Land to the state of the state	OR THE PARTY
CAST CONTRACT	1
	A CONTRACTOR
	A TAMES AND ADDRESS OF
The state of the s	
THE RESIDENCE OF THE PARTY OF T	A A STATE OF THE PARTY OF THE P

© Historic England

Old farmhouse with integral barn at East Barton, Exeter Road, Tiverton
Listed Building grade II*
Poor
Vacant/not in use
C (C)
Private

1384813

LIST ENTRY NUMBER:

The building dates from C16 and the house has not been occupied in liviing memory. It is a very rare example of a house with integral barn, being an evolved form of the longhouse. It retains considerable evidence of its form and function including important early features such as jointed cruck roof trusses, two internal jetties and substantial floor beams. The building is largely water tight, but there is slow structural failure of internal elements and deterioration of some external cob walls. A previous conversion scheme lapsed and there are no current proposals for its reuse or repair.

Contact: Jenny Chesher 0117 975 0686

SITE NAME:	Roman fort 300 metres north east of Cudmore Fa	rm, Bampton / Clay	hanger
DESIGNATION:	Scheduled Monument	LIST ENTRY NUMBER:	1011251
CONDITION:	Generally satisfactory but with significant localised problems	TREND:	Declining
PRINCIPAL VULNERABILITY:	Arable ploughing	NEW ENTRY?:	No
OWNER TYPE:	Private, multiple owners	CONTACT:	Charlotte Russell 07889 808138
SITE NAME:	Bowl barrow 80 metres south west of Hampson C	Cottage, Bow	
DESIGNATION:	Scheduled Monument	LIST ENTRY NUMBER:	1016189
CONDITION:	Extensive significant problems	TREND:	Unknown
PRINCIPAL VULNERABILITY:	Arable ploughing	NEW ENTRY?:	No
OWNER TYPE:	Private	CONTACT:	Charlotte Russell 07889 808138
SITE NAME:	Bowl barrow 140 metres south east of Burston Cr	ross, Bow	
DESIGNATION:	Scheduled Monument	LIST ENTRY NUMBER:	1015471
CONDITION:	Unknown	TREND:	Declining
PRINCIPAL VULNERABILITY:	Gardening	NEW ENTRY?:	No
OWNER TYPE:	Private	CONTACT:	Charlotte Russell 07889 808138
SITE NAME:	Bowl barrow 220 metres south west of Hampson Cottage, Bow		
DESIGNATION:	Scheduled Monument	LIST ENTRY NUMBER:	1015474
CONDITION:	Extensive significant problems	TREND:	Declining
PRINCIPAL VULNERABILITY:	Arable ploughing	NEW ENTRY?:	No
OWNER TYPE:	Private, multiple owners	CONTACT:	Charlotte Russell 07889 808138
SITE NAME:	Two bowl barrows 180 metres south west of Ham	npson Cottage, Bov	V
DESIGNATION:	Scheduled Monument	LIST ENTRY NUMBER:	1015475
CONDITION:	Unknown	TREND:	Unknown
PRINCIPAL VULNERABILITY:	Arable ploughing	NEW ENTRY?:	No
OWNER TYPE:	Private	CONTACT:	Charlotte Russell 07889 808138

PRIORITY CATEGORIES

- Immediate risk of further rapid deterioration or loss of fabric; no
- solution agreed. Immediate risk of further rapid deterioration or loss of fabric; solution agreed but not yet implemented.
- C Slow decay; no solution agreed.
- Slow decay; solution agreed but F not yet implemented.
- Under repair or in fair to good repair, but no user identified; or under threat of vacancy with no obvious new user (applicable only to buildings capable of beneficial
- Repair scheme in progress and (where applicable) end use or user identified; or functionally redundant buildings with new use agreed but not yet implemented.

Last year's priority category is shown in brackets (otherwise, New Entry is noted).

ABBREVIATIONS

Conservation Area Listed Building Local Planning Authority National Park LPA ΝP RPG Registered Park and Garden Scheduled Monument Unitary Authority World Heritage Site

SITE NAME:	Two bowl barrows 250 metres north of Natson Fa	arm, Bow	
DESIGNATION:	Scheduled Monument	LIST ENTRY NUMBER:	1015476
CONDITION:	Extensive significant problems	TREND:	Declining
PRINCIPAL VULNERABILITY:	Arable ploughing	NEW ENTRY?:	No
OWNER TYPE:	Private	CONTACT:	Charlotte Russell 07889 808138
SITE NAME:	Canonsleigh Abbey, Burlescombe		
DESIGNATION:	Scheduled Monument, LB grade II, CA	LIST ENTRY NUMBER:	1003830
CONDITION:	Generally unsatisfactory with major localised problems	TREND:	Unknown
PRINCIPAL VULNERABILITY:	Deterioration - in need of management	NEW ENTRY?:	No
OWNER TYPE:	Private, multiple owners	CONTACT:	Charlotte Russell 07889 808138
SITE NAME:	Millsome Castle, Coldridge		
DESIGNATION:	Scheduled Monument	LIST ENTRY NUMBER:	1016227
CONDITION:	Generally unsatisfactory with major localised problems	TREND:	Declining
PRINCIPAL VULNERABILITY:	Scrub/tree growth	NEW ENTRY?:	No
OWNER TYPE:	Private	CONTACT:	Charlotte Russell 07889 808138
SITE NAME:	Posbury camp, Castle Down, Crediton Hamlets		
DESIGNATION:	Scheduled Monument	LIST ENTRY NUMBER:	1003826
CONDITION:	Generally satisfactory but with significant localised problems	TREND:	Declining
PRINCIPAL VULNERABILITY:	Plant growth	NEW ENTRY?:	No
OWNER TYPE:	Private	CONTACT:	Charlotte Russell 07889 808138
SITE NAME:	Romano-British villa, Downes, near Crediton, Cred	diton Hamlets	
DESIGNATION:	Scheduled Monument	LIST ENTRY NUMBER:	1002668
CONDITION:	Extensive significant problems	TREND:	Declining
PRINCIPAL VULNERABILITY:	Other	NEW ENTRY?:	No
OWNER TYPE:	Private	CONTACT:	Charlotte Russell 07889 808138
SITE NAME:	Two Roman forts and two Roman camps at St And	drew's Hill, Cullom	pton
DESIGNATION:	Scheduled Monument	LIST ENTRY NUMBER:	1019543
CONDITION:	Extensive significant problems	TREND:	Declining
PRINCIPAL VULNERABILITY:	Arable ploughing	NEW ENTRY?:	No
OWNER TYPE:	Mixed, multiple owners	CONTACT:	Charlotte Russell 07889 808138
SITE NAME:	Bowl barrow 260 metres north west of Putson Cre	oss, Tiverton	
DESIGNATION:	Scheduled Monument	LIST ENTRY NUMBER:	1017132
CONDITION:	Generally satisfactory but with minor localised problems	TREND:	Improving
PRINCIPAL VULNERABILITY:	Arable clipping	NEW ENTRY?:	No
OWNER TYPE:	Mixed, multiple owners	CONTACT:	Charlotte Russell 07889 808138

- A Immediate risk of further rapid deterioration or loss of fabric; no
- B Immediate risk of further rapid deterioration or loss of fabric; solution agreed but not yet implemented.

 C Slow decay; no solution agreed.

- D Slow decay; solution agreed but F not yet implemented.

 E Under repair or in fair to good repair, but no user identified; or under threat of vacancy with no obvious new user (applicable only to buildings capable of beneficial use) use).

Repair scheme in progress and (where applicable) end use or user identified; or functionally redundant buildings with new use agreed but not yet implemented.

NOTE Last year's priority category is shown in brackets (otherwise, New Entry is noted).

ABBREVIATIONS

SITE NAME:	Eggesford Castle, 640 metres north east of E	ggesford House, Wembw	vorthy
DESIGNATION:	Scheduled Monument	LIST ENTRY NUMBER:	1016208
CONDITION:	Extensive significant problems	TREND:	Declining
PRINCIPAL VULNERABILITY:	Scrub/tree growth	NEW ENTRY?:	No
OWNER TYPE:	Private	CONTACT:	Charlotte Russell 07889 808 38
SITE NAME:	Bowl barrow 130 metres north east of Burst	on Cross, Zeal Monacho	rum
DESIGNATION:	Scheduled Monument	LIST ENTRY NUMBER:	1015152
CONDITION:	Extensive significant problems	TREND:	Declining
PRINCIPAL VULNERABILITY:	Other	NEW ENTRY?:	No
OWNER TYPE:	Private	CONTACT:	Charlotte Russell 07889 808 38
SITE NAME:	Bow		
DESIGNATION:	Conservation Area, 21 LBs	NEW ENTRY?:	No
CONDITION:	Very bad	TREND:	No significant change
VULNERABILITY:	Medium	CONTACT:	Sue Warren (LPA) 01884 234264
SITE NAME:	Cullompton		
DESIGNATION:	Conservation Area, 46 LBs	NEW ENTRY?:	No
CONDITION:	Very bad	TREND:	Deteriorating
VULNERABILITY:	Low	CONTACT:	Sue Warren (LPA) 01884 234264
SITE NAME:	Tiverton		
DESIGNATION:	Conservation Area, 194 LBs, 2 SMs	NEW ENTRY?:	No
CONDITION:	Very bad	TREND:	Deteriorating

NORTH DEVON



© Historic England

SITE NAME:	Old School Coffee House Formerly Horwoods School, Church Lane, Barnstaple
DESIGNATION:	Listed Building grade II*, CA
CONDITION:	Fair
OCCUPANCY:	Vacant/not in use
PRIORITY CATEGORY:	D (D)
OWNER TYPE:	Charity (non-heritage)

LIST ENTRY NUMBER: 1385105

This two storey grade II* listed school house has been in single use, first as a school and then as a coffee shop since the C17. Despite being restored at the beginning of the C20, it retains many original features and an intact internal layout. The building has not been in active use for approximately three years. The new owner initially planned to subdivide the building into two units which would cause harm, but current proposals are now to use the building as a single domestic unit.

Contact: Catherine Marlow 0117 975 0732



© Historic England

SITE NAME:	The Guildhall, High Street, Barnstaple
DESIGNATION:	Listed Building grade II*, CA
CONDITION:	Fair
OCCUPANCY:	Occupied/in use
PRIORITY CATEGORY:	C (C)
OWNER TYPE:	Local authority
LIST ENTRY NUMBER:	1385188

1826 Guild Hall. Courtroom with gallery at first floor. Council chamber. Mayor's room at ground floor. Civic building adjacent to pannier market at core of conservation area. Repairs required to architectural detailing on exterior; difficult junction with C20 first floor extension and pannier market makes maintenance in this area difficult. Structural movement of galleries currently unresolved. Uses restricted due to fixed furniture and layout, although potential improvements under discussion.

Contact: Catherine Marlow 0117 975 0732

PRIORITY CATEGORIES

- Immediate risk of further rapid deterioration or loss of fabric; no
- solution agreed. Immediate risk of further rapid deterioration or loss of fabric; solution agreed but not yet implemented.
- C Slow decay; no solution agreed.
- Slow decay; solution agreed but F not yet implemented.
- Under repair or in fair to good repair, but no user identified; or under threat of vacancy with no obvious new user (applicable only to buildings capable of beneficial
- Repair scheme in progress and (where applicable) end use or user identified; or functionally redundant buildings with new use agreed but not yet implemented.

Last year's priority category is shown in brackets (otherwise, New Entry is noted).

ABBREVIATIONS

Conservation Area Listed Building Local Planning Authority National Park I PA ΝP RPG Registered Park and Garden Scheduled Monument Unitary Authority World Heritage Site

LIST ENTRY NUMBER

LIST ENTRY NUMBER:

SITE NAME:

DESIGNATION:

CONDITION:

OWNER TYPE:

PRIORITY CATEGORY:

LIST ENTRY NUMBER:



© Historic England Archive

SITE NAME:	Hall House, Bishop's Tawton
DESIGNATION:	Listed Building grade II*
CONDITION:	Poor
OCCUPANCY:	Part occupied/part in use
PRIORITY CATEGORY:	C (C)
OWNER TYPE:	Private

1107730

Built circa 1846-50 by Philip Hardwick, with a rear range by RD Gould. The house lies within an estate, and there are several other listed structures within the vicinity. The main range is generally in a fair condition. The rear range is still in poor condition, though the roof is weathertight. The owners are very gradually addressing the repair issues.

Contact: Matthew Knight 01179 750675

	742
	Transfer of the Contract of th
	The second second
THE PROPERTY OF THE PARTY OF TH	57K V 30KK (II A
	Control of the Contro
The second secon	13872
AND THE RESERVE OF THE PARTY OF	100 March 1985
100mmの大学の大学の大学の大学の大学の大学の大学の大学の大学の大学の大学の大学の大学の	The state of the s
BUTCH HISBURY PARTIES	THE RESERVE AND ADDRESS OF THE PERSON NAMED IN COLUMN TO SERVE AND ADDRESS OF THE PERSON NAMED IN COLUMN TO SERVE AND ADDRESS OF THE PERSON NAMED IN COLUMN TO SERVE AND ADDRESS OF THE PERSON NAMED IN COLUMN TO SERVE AND ADDRESS OF THE PERSON NAMED IN COLUMN TO SERVE AND ADDRESS OF THE PERSON NAMED IN COLUMN TO SERVE AND ADDRESS OF THE PERSON NAMED IN COLUMN TO SERVE AND ADDRESS OF THE PERSON NAMED IN COLUMN TO SERVE AND ADDRESS OF THE PERSON NAMED IN COLUMN TO SERVE AND ADDRESS OF THE PERSON NAMED IN COLUMN TO SERVE AND ADDRESS OF THE PERSON NAMED IN COLUMN TO SERVE AND ADDRESS OF THE PERSON NAMED IN COLUMN TO SERVE AND ADDRESS OF THE PERSON NAMED IN COLUMN TO SERVE AND ADDRESS OF THE PERSON NAMED IN COLUMN TO SERVE AND ADDRESS OF THE PERSON NAMED IN COLUMN TO SERVE AND ADDRESS OF THE PERSON NAMED IN COLUMN TO SERVE AND ADDRESS OF THE PERSON NAMED IN COLUMN TO SERVE AND ADDRESS OF THE PERSON NAMED IN COLUMN TO SERVE AND ADDRESS OF THE PERSON NAMED IN COLUMN TO SERVE AND ADDRESS OF THE PERSON NAMED IN COLUMN TO SERVE AND ADDRESS OF THE PERSON NAMED IN COLUMN TO SERVE AND ADDRESS OF THE PERSON NAMED IN COLUMN TO SERVE AND ADDRESS OF THE PERSON NAMED IN COLUMN TO SERVE AND ADDRESS OF THE PERSON NAMED IN COLUMN TO SERVE AND ADDRESS OF THE PERSON NAMED IN COLUMN TO SERVE AND ADDRESS OF THE PERSON NAMED IN COLUMN TO SERVE AND ADDRESS OF THE PERSON NAMED IN COLUMN TO SERVE AND ADDRESS OF THE PERSON NAMED IN COLUMN TO SERVE AND ADDRESS OF THE PERSON NAMED IN COLUMN TO SERVE AND ADDRESS OF THE PERSON NAMED IN COLUMN TO SERVE AND ADDRESS OF THE PERSON NAMED IN COLUMN TO SERVE AND ADDRESS OF THE PERSON NAMED IN COLUMN TO SERVE AND ADDRESS OF THE PERSON NAMED IN COLUMN TO SERVE AND ADDRESS OF THE PERSON NAMED IN COLUMN TO SERVE AND ADDRESS OF THE PERSON NAMED IN COLUMN TO SERVE AND ADDRESS OF THE PERSON NAMED IN COLUMN TO SERVE AND ADDRESS OF THE PERSON NAMED IN COLUMN TO SERVE AND ADDRESS OF THE PERSON NAMED IN COLUMN TO SERVE AND ADDRESS OF THE PERSON NAMED IN COLUMN TO SERVE AND ADDRESS OF THE PERSON NAMED IN COLUMN TO
SIGNATURE OF THE PARTY AND THE	
STATE OF THE PARTY	THE RESERVE OF THE PARTY OF THE
TO SELECT THE RESERVE THE RESERVE TO SELECT THE RESERVE	THE RESERVE
The state of the s	
WATER SECTION AND ADDRESS OF THE PARTY OF TH	THE RESERVE OF THE PARTY OF THE
THE RESIDENCE OF THE PARTY OF T	COLUMN TO SERVICE STATE OF THE PARTY OF THE
SOURCE STATE OF THE SAME OF TH	THE RESERVE OF THE PERSON NAMED IN COLUMN TWO IS NOT THE PERSON NAMED IN COLUMN TWO IS NAMED IN COLUMN TW
COMMUNICATION OF A PARTY.	CONTRACTOR NAMED IN
The second state of the second second	11 14 10 PM
AND DESCRIPTION OF THE PERSON	(E)(A)(A)(2)(2)(4)
The state of the s	
A PERSON NEWSFILM	Section 1997. In Proceedings of the Party of
COLUMN CONTRACTOR OF THE PARTY	2000年10月1日
Every Comment of Comments And Comments	SHEET WATER AND THE SHEET
surple Strate - and the strate of the strate	Control of the Contro
STATE OF THE PERSON NAMED IN	The Alberta Control of the Control o
	AND AND DESCRIPTION OF THE PERSON OF THE PER
A Samuel Committee	
The second secon	THE RESERVE OF THE PARTY OF THE

© Historic England

SITE NAME:	Bunksland Farmhouse and attached outbuildings, East Anstey
DESIGNATION:	Listed Building grade II*
CONDITION:	Very bad
OCCUPANCY:	Vacant/not in use
PRIORITY CATEGORY:	D (C)
OWNER TYPE:	Private

1106670

A remarkably unspoilt medieval farmhouse, multiphased, with a surviving early roof structure and interesting plan form. The property was vacant from 2009 and suffered from deterioration and leaning of the external walls as well as the collapse of an internal cob partition. Historic England supported North Devon District Council to serve an Urgent Works Notice which enabled propping and protection work to be carried out. The building was sold and consent given for extensive repairs, however these have not been implemented and the property is now on the market again.

Contact: Matthew Knight 01179 750675



© Historic England Archive

SITE NAME:	Broomham Farmhouse, King's Nympton
DESIGNATION:	Listed Building grade II*
CONDITION:	Poor
OCCUPANCY:	Part occupied/part in use
PRIORITY CATEGORY:	F (F)
OWNER TYPE:	Private

Early C16 longhouse with later additions. The roof was rethatched with Historic England grant aid in 2013. Improvements have permitted the family to return to the house, and work is very gradually continuing, but further structural work is still required.

© Historic England

DESIGNATION.	Listed building grade it.
CONDITION:	Poor
OCCUPANCY:	Part occupied/part in use
PRIORITY CATEGORY:	F (F)
OWNER TYPE:	Private
LIST ENTRY NUMBER:	1152877

Poor

A(A)

1106820

Church of St James, Arlington

Religious organisation

Listed Place of Worship grade II*

Parish church. Late CI5 or early CI6 tower with some C19 work. Set in the landscape of Arlington Court, which is owned by the National Trust. Options are being explored by the very small congregation, possibly in conjunction with the neighbouring National Trust. Blocked

downpipes are causing significant damage to the interior and roofing repairs are also required. In 2022 it was noted that a significant programme of works had been carried out. To be inspected.

Contact: Matthew Knight 01179 750675

Contact: Matthew Knight 01179 750675



© Historic England

SITE NAME:	Church of the Good Chapel, Umberleigh, Chittlehampton
DESIGNATION:	Listed Place of Worship grade II
CONDITION:	Very bad
PRIORITY CATEGORY:	A (A)
OWNER TYPE:	Religious organisation
LIST ENTRY NUMBER:	1079492

Small timber framed and clad church built in 1874 as a temporary structure on land rented from the railway company, at the expense of the then rector, Revd. Robert Trefusis, bought for the village in 1948. single open hall with step up to Chancel, South Porch & Vestry to the north. Tiled roof and plain interior with simple arch-braced roof structure. In very poor condition due to water ingress and rot and at risk of collapse.

Contact: Matthew Knight 01179 750675

PRIORITY CATEGORIES

- Immediate risk of further rapid deterioration or loss of fabric; no
- solution agreed. Immediate risk of further rapid deterioration or loss of fabric; solution agreed but not yet implemented.
- Slow decay; no solution agreed.
- Slow decay; solution agreed but F not yet implemented.
- Under repair or in fair to good repair, but no user identified; or under threat of vacancy with no obvious new user (applicable only to buildings capable of beneficial
- Repair scheme in progress and (where applicable) end use or user identified; or functionally redundant buildings with new use agreed but not yet implemented.

Last year's priority category is shown in brackets (otherwise. New Entry is noted).

I PA ΝP RPG

ABBREVIATIONS Conservation Area Listed Building Local Planning Authority National Park Registered Park and Garden Scheduled Monument Unitary Authority World Heritage Site



© Historia	c Eng	land	

SITE NAME:	Church of St John the Baptist, East Down
DESIGNATION:	Listed Place of Worship grade II*
CONDITION:	Poor
PRIORITY CATEGORY:	A (A)
OWNER TYPE:	Religious organisation
LIST ENTRY NUMBER:	1163326

1163326

Parish church sited adjacent to the manor house. Surviving C13 fabric to tower, Ć15 south aisle and some C19 work. The congregation is steadily working through repairs. Roof repairs were completed under the National Lottery Heritage Fund and Historic England Repair Grants for Places of Worship scheme in 2005. Tower is very damp and has structural issues with significant cracking. Condition of windows also remains poor.

Contact: Matthew Knight 01179 750675

1			1	
. 60	A		A	À

© Historic England

© Historic England

© Historic England

SITE NAME:	Parish Church of Holy Trinity, Church Road, Ilfracombe
DESIGNATION:	Listed Place of Worship grade I, CA
CONDITION:	Poor
PRIORITY CATEGORY:	C (C)
OWNER TYPE:	Religious organisation
LIST ENTRY NUMBER:	1208207

Large parish church. Early tower with church enlarged in the 1320s and again in the C15. Problems with roof and gutters led to water penetration and subsequent damage of internal fabric. The congregation has been in discussions with Historic England and has repaired the eastern roofs with a Listed Places of Worship Roof Repairs Grant. However the tower (with Norman stonework) and west end of the church, including windows with notable Kempe glass, remain in poor condition.

Contact: Matthew Knight 01179 750675



SITE NAME:	Church of St Michael, Marwood
DESIGNATION:	Listed Place of Worship grade I, CA
CONDITION:	Poor
PRIORITY CATEGORY:	C (C)
OWNER TYPE:	Religious organisation
LIST ENTRY NUMBER:	1107157

Parish church. C13 fabric to chancel with two lancets to north side and pointed south doorway. South transept with single lancet in east wall and unmoulded pointed arch into nave. Battered plinth in north aisle indicates former north transept and original cruciform plan. Cracked ridge tiles and missing slates. Rainwater goods need overhauling. Internal damp staining to walls. Bench ends with active insect infestation. Vegetation growth on stonework to tower, vestry chimney and north aisle wall.

Contact: Matthew Knight 01179 750675



SITE NAME:	Church of St Rumon, Romansleigh
DESIGNATION:	Listed Place of Worship grade II
CONDITION:	Fair
PRIORITY CATEGORY:	C (C)
OWNER TYPE:	Religious organisation
LIST ENTRY NUMBER:	1171301

Anglican parish church of 1868 by Edward Ashworth, in Decorated and Perpendicular style. Coursed and squared local rubble, slate roofs with copings. Nave, chancel, north vestry, south porch; west tower rebuilt in 1887 but using some re-used earlier material. Good stained glass of 1953 and 1959 by James Peterson (Associate of the Royal College of Art) of Bideford. Tower is damp with consequent damage and falling stone from Beer stone dressings and stringcourses. Rainwater goods also poor.

Contact: Matthew Knight 01179 750675



© Historic England

SITE NAME:	Church of St John, Satterleigh and Warkleigh
DESIGNATION:	Listed Place of Worship grade II*
CONDITION:	Poor
PRIORITY CATEGORY:	C (C)
OWNER TYPE:	Religious organisation
LIST ENTRY NUMBER:	1258818

Parish church, sited in a farmyard. Damp has caused deterioration of the fabric and significant works are needed. The east end of the south aisle has cracking and there is some structural movement in the fabric.

Contact: Matthew Knight 01179 750675

PRIORITY CATEGORIES

- Immediate risk of further rapid deterioration or loss of fabric; no
- solution agreed. Immediate risk of further rapid deterioration or loss of fabric; solution agreed but not yet implemented.
- Slow decay; no solution agreed.
- Slow decay; solution agreed but F not yet implemented.
- Under repair or in fair to good repair, but no user identified; or under threat of vacancy with no obvious new user (applicable only to buildings capable of beneficial
- Repair scheme in progress and (where applicable) end use or user identified; or functionally redundant buildings with new use agreed but not yet implemented.

Last year's priority category is shown in brackets (otherwise. New Entry is noted).

ABBREVIATIONS Conservation Area Listed Building Local Planning Authority National Park I PA ΝP Registered Park and Garden Scheduled Monument RPG Unitary Authority World Heritage Site

LIST ENTRY NUMBER:



© Historic England

© Historic England

SITE NAME:	Church of St Mary Magdalene, The Churchyard, South Molton
DESIGNATION:	Listed Place of Worship grade I, CA
CONDITION:	Poor
PRIORITY CATEGORY:	C (C)
OWNER TYPE:	Religious organisation

1317855

Large parish church mainly C15, restored in C19. The stonework has started to decay and the roofs are in bad condition. Water ingress to the interior is causing continuing damage. The church was awarded a maximum Listed Places of Worship Roof Repairs Grant and during 2018 the south aisle, south transept and Lady Chapel roofs were re-slated. Timber flooring has also been repaired. Further funding is still required.

Contact: Matthew Knight 01179 750675

SITE NAME:	Church of St Bartholomew, Stoke Rivers
DESIGNATION:	Listed Place of Worship grade I
CONDITION:	Poor
PRIORITY CATEGORY:	C (C)
OWNER TYPE:	Religious organisation
LIST ENTRY NUMBER:	1107658

Parish church. Mainly late C15 to early C16 but may be some earlier fabric. Some C18 work survives. Main restoration in 1880s and in 1905, but possibly some earlier restoration work of 1831. Stone rubble with stone dressings. Slate roofs with coped gabled ends. West tower, nave, chancel, south aisle and south porch. There has been work to the chancel south gutter but an overhaul of other rainwater goods is still needed. Poor drainage. Roofs reported to be in a poor condition. Tower is damp with vegetation growth and tower internal timbers are also reported to be poor.

Contact: Matthew Knight 01179 750675

SITE NAME:	Barnstaple Castle, Barnstaple		
DESIGNATION:	Scheduled Monument, part in CA	LIST ENTRY NUMBER:	1020922
CONDITION:	Generally satisfactory but with significant localised problems	TREND:	Declining
PRINCIPAL VULNERABILITY:	Vandalism	NEW ENTRY?:	No
OWNER TYPE:	Local authority	CONTACT:	Charlotte Russell 07889 808138
SITE NAME:	Hillfort on Whitechapel Moors, 640 metres north	east of Garliford M	ill, Bishop's Nympton
DESIGNATION:	Scheduled Monument	LIST ENTRY NUMBER:	1016214
CONDITION:	Generally satisfactory but with minor localised problems	TREND:	Declining
PRINCIPAL VULNERABILITY:	Scrub/tree growth	NEW ENTRY?:	No
OWNER TYPE:	Private, multiple owners	CONTACT:	Charlotte Russell 07889 808138
SITE NAME:	Round barrow cemetery 500 metres east of Little Bray Cross, Bratton Fleming		
DESIGNATION:	Scheduled Monument	LIST ENTRY NUMBER:	1017137
DESIGNATION: CONDITION:	Scheduled Monument Generally unsatisfactory with major localised problems	LIST ENTRY NUMBER: TREND:	1017137 Declining
	Generally unsatisfactory with major localised		
CONDITION:	Generally unsatisfactory with major localised problems	TREND:	Declining
CONDITION: PRINCIPAL VULNERABILITY:	Generally unsatisfactory with major localised problems Stock erosion - extensive	TREND: NEW ENTRY?: CONTACT:	Declining No Charlotte Russell 07889 808138
CONDITION: PRINCIPAL VULNERABILITY: OWNER TYPE:	Generally unsatisfactory with major localised problems Stock erosion - extensive Private, multiple owners	TREND: NEW ENTRY?: CONTACT:	Declining No Charlotte Russell 07889 808138
CONDITION: PRINCIPAL VULNERABILITY: OWNER TYPE: SITE NAME:	Generally unsatisfactory with major localised problems Stock erosion - extensive Private, multiple owners Lynchets approximately 34 metres north west of St	TREND: NEW ENTRY?: CONTACT: aunton Sands Hote	Declining No Charlotte Russell 07889 808138 I, Braunton
CONDITION: PRINCIPAL VULNERABILITY: OWNER TYPE: SITE NAME: DESIGNATION:	Generally unsatisfactory with major localised problems Stock erosion - extensive Private, multiple owners Lynchets approximately 34 metres north west of Stocheduled Monument	TREND: NEW ENTRY?: CONTACT: aunton Sands Hote LIST ENTRY NUMBER:	Declining No Charlotte Russell 07889 808138 I, Braunton 1424711

PRIORITY CATEGORIES

- A Immediate risk of further rapid deterioration or loss of fabric; no solution agreed.
- solution agreed.

 B Immediate risk of further rapid deterioration or loss of fabric; solution agreed but not yet implemented.
- C Slow decay; no solution agreed.
- D Slow decay; solution agreed but F not yet implemented.
- E Under repair or in fair to good repair, but no user identified; or under threat of vacancy with no obvious new user (applicable only to buildings capable of beneficial use).
- Repair scheme in progress and (where applicable) end use or user identified; or functionally redundant buildings with new use agreed but not yet implemented.

Last year's priority category is shown in brackets (otherwise, New Entry is noted).

ABBREVIATIONS

CA Conservation Area
LB Listed Building
LPA Local Planning Authority
NP National Park
RPG Registered Park and Garden
SM Scheduled Monument
UA Unitary Authority
WHS World Heritage Site

SITE NAME:	Wayside cross known as Eastacott Cross or the St	onen Hammer, Ch	ittlehampton
designation:	Scheduled Monument, LB grade II	LIST ENTRY NUMBER:	1013727
CONDITION:	Generally satisfactory but with significant localised problems	TREND:	Declining
PRINCIPAL VULNERABILITY:	Vehicle damage/erosion - moderate	NEW ENTRY?:	No
OWNER TYPE:	Local authority	CONTACT:	Charlotte Russell 07889 808138
SITE NAME:	Hillfort 400 metres north west of Woodhouse, Qu	ieen's Nympton	
DESIGNATION:	Scheduled Monument	LIST ENTRY NUMBER:	1015463
CONDITION:	Extensive significant problems	TREND:	Declining
PRINCIPAL VULNERABILITY:	Arable ploughing	NEW ENTRY?:	No
OWNER TYPE:	Private	CONTACT:	Charlotte Russell 07889 808138
SITE NAME:	Two bowl barrows 100 metres east of Catkill Cros	ss, Rose Ash	
DESIGNATION:	Scheduled Monument	LIST ENTRY NUMBER:	1015145
CONDITION:	Generally satisfactory but with significant localised problems	TREND:	Declining
PRINCIPAL VULNERABILITY:	Animal burrowing - moderate	NEW ENTRY?:	No
OWNER TYPE:	Private	CONTACT:	Charlotte Russell 07889 808138
SITE NAME:	Bowl barrow 225 metres south east of Elworthy C	ross, Witheridge	
DESIGNATION:	Scheduled Monument	LIST ENTRY NUMBER:	1016650
CONDITION:	Generally satisfactory but with minor localised problems	TREND:	Declining
PRINCIPAL VULNERABILITY:	Scrub/tree growth	NEW ENTRY?:	No
OWNER TYPE:	Private	CONTACT:	Charlotte Russell 07889 808138
SITE NAME:	Bowl barrow 300 metres north west of Witheridge	e Moor Cross (wes	t), Witheridge
DESIGNATION:	Scheduled Monument	LIST ENTRY NUMBER:	1016652
CONDITION:	Extensive significant problems	TREND:	Declining
PRINCIPAL VULNERABILITY:	Bracken	NEW ENTRY?:	No
OWNER TYPE:	Private, multiple owners	CONTACT:	Charlotte Russell 07889 808138
SITE NAME:	Bowl barrow 610 metres south east of Elworthy C	ross, Witheridge	
DESIGNATION:	Scheduled Monument	LIST ENTRY NUMBER:	1016651
CONDITION:	Extensive significant problems	TREND:	Declining
PRINCIPAL VULNERABILITY:	Bracken	NEW ENTRY?:	No
OWNER TYPE:	Private, multiple owners	CONTACT:	Charlotte Russell 07889 808138
SITE NAME:	Bowl barrow on Dart Raffe Moor lying 550 metres	south west of Bro	adridge Farm, Witheridge
DESIGNATION:	Scheduled Monument	LIST ENTRY NUMBER:	1015150
CONDITION:	Extensive significant problems	TREND:	Declining
PRINCIPAL VULNERABILITY:	Other	NEW ENTRY?:	No
OWNER TYPE:	Private	CONTACT:	Charlotte Russell 07889 808138
SITE NAME:	llfracombe		
DESIGNATION:	Conservation Area, 119 LBs	NEW ENTRY?:	No
CONDITION:	Poor	TREND:	No significant change
VULNERABILITY:	High	CONTACT:	Collette Hall (LPA) 01271 388352

- Immediate risk of further rapid deterioration or loss of fabric; no
- B Immediate risk of further rapid deterioration or loss of fabric; solution agreed but not yet implemented.

 C Slow decay; no solution agreed.

- D Slow decay; solution agreed but F not yet implemented.

 E Under repair or in fair to good repair, but no user identified; or under threat of vacancy with no obvious new user (applicable only to buildings capable of beneficial use) use).

Repair scheme in progress and (where applicable) end use or user identified; or functionally redundant buildings with new use agreed but not yet implemented.

NOTE Last year's priority category is shown in brackets (otherwise, New Entry is noted).

SOUTH HAMS



© Historic England

SITE NAME:	Deer Park wall at Berry Pomeroy Castle, Berry Pomeroy
DESIGNATION:	Listed Building grade II*
CONDITION:	Poor
OCCUPANCY:	N/A
PRIORITY CATEGORY:	F (F)
OWNER TYPE:	Private

1108572

LIST ENTRY NUMBER:

Medieval deer park wall, extended in the C16. Neglected, heavily overgrown with ivy and partially collapsed in places. The estate has prepared a condition survey in order to understand and monitor mechanisms of décay and to prioritise repairs. A pilot repair scheme was undertaken in 2013/14 with funding from Natural England. This was extended in 2014/15 and a team from the estate continues to make repairs for a period every summer. There have been some further areas of collapse and as of 2020 work is still required to stabilise other sections, but steady progress is being made.

Contact: Matthew Knight 01179 750675



© Historic England

SITE NAME:	Week, Berry Pomeroy
DESIGNATION:	Listed Building grade II*
CONDITION:	Poor
OCCUPANCY:	Part occupied/part in use
PRIORITY CATEGORY:	D (D)
OWNER TYPE:	Private
LIST ENTRY NUMBER:	1108575

Small house reduced in size and now derelict. C16, date 1584 on interior plasterwork now removed to Totnes museum. Also barn at right angles. Stone rubble walls with gabled ends, new slate roof and concrete ring-beam replacing scantle roof. Originally L-shaped on plan but south wing replaced by a linhay. South east wall partly rebuilt in blockwork. No first floor, stair or glazing, wall footings concreted, ground level raised at north sides. Condition stable but vulnerable. Historic England is in discussion with owner and lessee regarding repair and

Contact: Matthew Knight 01179 750675



© South Hams District Council

SITE NAME:	Yarde Farmhouse, Malborough
DESIGNATION:	Listed Building grade I
CONDITION:	Fair
OCCUPANCY:	Part occupied/part in use
PRIORITY CATEGORY:	C (C)
OWNER TYPE:	Private

1108479

Late C16 evolved manor house. The house, its detached kitchen and also the early C18 chamber block are now wind and weathertight externally. The greatest area of uncertainty remains the interior of the lodging range and the important painted hangings whose conservation and future display are not resolved.

Contact: Matthew Knight 01179 750675



© Historic England

SITE NAME:	39, The High Street, Totnes
DESIGNATION:	Listed Building grade II*
CONDITION:	Poor
OCCUPANCY:	Part occupied/part in use
PRIORITY CATEGORY:	C (C)
OWNER TYPE:	Private
LIST ENTRY NUMBER:	1236133

Fine C17 plasterwork and interior threatened by poor condition of roof and opening up of floor on the second floor. Ground floor is a shop. Upper floors are unoccupied and in need of repair and new services. Recent work has addressed slipped slates and repaired windows to High Street frontage, although more work is required to address the roof and interiors. There is increased concern about the condition of the building and Historic England has been in discussion with the Local Authority.

Contact: Matthew Knight 01179 750675



© Historic England Archive

SITE NAME:	Fort Bovisand, Wembury
DESIGNATION:	Scheduled Monument, 2 LBs
CONDITION:	Poor
OCCUPANCY:	Vacant/not in use
PRIORITY CATEGORY:	D (D)
OWNER TYPE:	Charity (heritage)
LIST ENTRY NUMBER:	1002584

1002584

Major C19 fort complex forming part of the ring of defences around Plymouth. Most recently used as a base for training divers, it is now disused. A scheme for resdiential conversion with significant levels of public access and interpretation has been agreed and planning permission was granted in 2017. Groundworks have now commenced on site, and minor variations to the consented scheme are being made to accomodate recently uncovered geological constraints.

Contact: Simon Hickman 0117 975 0717

PRIORITY CATEGORIES

- Immediate risk of further rapid deterioration or loss of fabric; no
- solution agreed. Immediate risk of further rapid deterioration or loss of fabric: solution agreed but not yet implemented.
- Slow decay; no solution agreed.
- Slow decay; solution agreed but F not yet implemented.
- Under repair or in fair to good repair, but no user identified; or under threat of vacancy with no obvious new user (applicable only to buildings capable of beneficial
- Repair scheme in progress and (where applicable) end use or user identified; or functionally redundant buildings with new use agreed but not yet implemented.

Last year's priority category is shown in brackets (otherwise. New Entry is noted).

ABBREVIATIONS Conservation Area Listed Building Local Planning Authority National Park I PA ΝP Registered Park and Garden Scheduled Monument RPG Unitary Authority World Heritage Site

OWNER TYPE:

OWNER TYPE:

LIST ENTRY NUMBER:

LIST ENTRY NUMBER:



© Historic England

SITE NAME:	Garden wall, steps and gate piers south of Langdon Court Hotel, Langdon, Wembury
DESIGNATION:	Listed Building grade II*, RPG grade II
CONDITION:	Fair
OCCUPANCY:	N/A
PRIORITY CATEGORY:	F (F)

Private

1169143

Late C17 to early C18 formal terraced to Langdon Court, the layout little altered since the early C18. Terraces extend south from the house on rising ground, with central axial path and connecting steps. Enclosed by walls to the east, south and west. The northern (larger) terrace has C17 gate piers and gates in the east and west walls and a central pool. A programme of phased repairs to the walls was only partially completed by the time the property was put on the market in November 2020. At the beginning of June 2021 it was marked as being under offer.

Contact: Jenny Chesher 0117 975 0686



© Historic England

SITE NAME:	Pair of garden houses south of Langdon Court Hotel, Langdon, Wembury
DESIGNATION:	Listed Building grade II*, RPG grade II
CONDITION:	Fair
OCCUPANCY:	Vacant/not in use
PRIORITY CATEGORY:	F (F)

Private

1108587

Early C18 gazebos standing at the junction of the northern and southern terraces in the late C17 to early C18 formal terraced garden to the south of the house. Extensive repairs have been undertaken to the building exteriors and an application was made in 2014 for their alteration to be used as ancillary accommodation to the hotel in the main house. This was finally approved in July 2018 but has not yet been implemented. The hotel closed in April 2020 and was put on the market in November 2020. At the beginning of June 2021 it was recorded as being under offer.

Contact: Jenny Chesher 0117 975 0686



© Historic England

SITE NAME:	Watch House battery and ditch, Wembury
DESIGNATION:	Scheduled Monument, LB grade II
CONDITION:	Very bad
OCCUPANCY:	Vacant/not in use
PRIORITY CATEGORY:	A (A)
OWNER TYPE:	Government or agency

Constructed 1904 but utilising an 1860s ditch system, with First and Second World War additions. The site was leased to a private company until 2009, and since then has been vacant and subject to vandalism. Recording has been put in hand but no options for repair/reuse have been agreed.

LIST ENTRY NUMBER: 1002585 Contact: Matthew Knight 01179 750675



© Historic England

SITE NAME:	Church of St Mary, Berry Pomeroy
DESIGNATION:	Listed Place of Worship grade I
CONDITION:	Poor
PRIORITY CATEGORY:	C (C)
OWNER TYPE:	Religious organisation
LIST ENTRY NUMBER:	1108535

Parish church. Rebuilt in C15 restored in the late C17 and 1878 to 1879. Tower has C13 or C14 west doorway. Stone rubble with freestone dressings and slate roofs, tower rendered. Nave and chancel in one. The church is generally very well maintained and a number of significant repairs have been undertaken. Despite this, the tower remains damp with problems with the render, and the main roofs also need work. The congregation applied in the last round of grants for Places of Worship Scheme from the National Lottery Heritage Fund but was unsuccessful.

Contact: Matthew Knight 01179 750675



© Historic England

SITE NAME:	Church of St Lawrence, Bigbury
DESIGNATION:	Listed Place of Worship grade II*
CONDITION:	Poor
PRIORITY CATEGORY:	D (D)
OWNER TYPE:	Religious organisation
LIST ENTRY NUMBER:	1325078
PRIORITY CATEGORY: OWNER TYPE:	D (D) Religious organisation

A C14 and C15 church much rebuilt by Sedding in the C19. Nave, chancel, north aisle, south transept, south porch, west tower with spire. Re-pointing of the damp tower and spire is complete, and work to the interior of the tower are underway with rehanging of the bells. The congregation has done a lot of work to improve the fabric in recent years, although penetrating damp remains an issue to walls and floor. Rainwater goods again require attention.

Contact: Matthew Knight 01179 750675

PRIORITY CATEGORIES

- A Immediate risk of further rapid deterioration or loss of fabric; no
- solution agreed.

 Immediate risk of further rapid deterioration or loss of fabric; solution agreed but not yet implemented.
- C Slow decay; no solution agreed.
- Slow decay; solution agreed but F not yet implemented.

 F. Under repair or in fair to good.
- E Under repair or in fair to good repair, but no user identified; or under threat of vacancy with no obvious new user (applicable only to buildings capable of beneficial use).
- Repair scheme in progress and (where applicable) end use or user identified; or functionally redundant buildings with new use agreed but not yet implemented.

Last year's priority category is shown in brackets (otherwise, New Entry is noted).

ABBREVIATIONS CA Conservation Area LB Listed Building LPA Local Planning Authority NP National Park RPG Registered Park and Garden SM Scheduled Monument UA Unitary Authority WHS World Heritage Site



	SITE NAME:	Church of St Michael, Main Street, Blackawton
	DESIGNATION:	Listed Place of Worship grade I
	CONDITION:	Poor
	PRIORITY CATEGORY:	C (C)
	OWNER TYPE:	Religious organisation
	LIST ENTRY NUMBER:	1108023

Parish church. C14 chancel and possibly tower; nave and aisle rebuilt c later CI5 or early CI6. Restored in 1887, 1893, 1895 and 1898. Local shale rubble with granite and some red sandstone dressings slate roof. Church roofs are all in good condition following a 2010 programme of repair. However the tower masonry is damp and friable. Water penetration is causing damage to embedded timber beam ends and internal finishes. Steeplejacks have undertaken emergency tower repairs but it still needs further work.

Contact: Matthew Knight 01179 750675

© Historic England



SITE NAME:	Church of St Mary, Charleton
DESIGNATION:	Listed Place of Worship grade II
CONDITION:	Poor
PRIORITY CATEGORY:	C (C)
OWNER TYPE:	Religious organisation
LIST ENTRY NUMBER:	1108510

Parish church. C15 heavily restored in 1849-50. Slatestone rubble walls; windows largely of Caen stone, slate roofs. The fittings are all Victorian and the octagonal font, pulpit and desk are also of Caen stone. Tower masonry is very damp, although the parapet has been recently repointed. Rainwater goods rusting and undersized and failing to get the water away from the church resulting in cracking and staining to the interior. Internal decorations are poor. The church is generally well maintained but significant repairs need to be undertaken. The future of the building is uncertain.

Contact: Matthew Knight 01179 750675

© Historic England



SITE NAME:	Church of St Edmund, Fore Street, Kingsbridge
DESIGNATION:	Listed Place of Worship grade I
CONDITION:	Poor
PRIORITY CATEGORY:	D (D)
OWNER TYPE:	Religious organisation
LIST ENTRY NUMBER:	1165559

Large parish church of cruciform plan with transepts, north and south aisles to nave, chancel aisles and two-storey south porch. The CI3 tower remains, church was rebuilt and dedicated 1414. Restored and extended 1849 and 1896. Internal decorations are in poor condition and have staining in numerous places. The congregation has ensured regular maintenance of the valley gutter since dry rot outbreaks in 2015 and 2018. Windows and stonework problems are urgent, particularly to the west end and a programme of repairs are planned. The north boundary wall has a significant outward lean.

Contact: Matthew Knight 01179 750675



SITE NAME:	Church of the Blessed Virgin Mary, Rattery
DESIGNATION:	Listed Place of Worship grade I
CONDITION:	Poor
PRIORITY CATEGORY:	C (C)
OWNER TYPE:	Religious organisation
LIST ENTRY NUMBER:	1147626

Parish church. C13, enlarged in C15 by addition of aisles and enlargement of transepts. Restored probably c1860s. Roughcast stone with slate roofs. Internally the walls are entirely plastered with unique incised and painted decoration. This has been affected by previous high level roof leaks and more so from rising damp retained by hard cementitious external pointing which is causing significant salt damage internally. The congregation has begun to plan a campaign of repair and to consider sources of funding.

Contact: Matthew Knight 01179 750675

© Historic England



© Historic England

SITE NAME:	Church of St Paul, Staverton
DESIGNATION:	Listed Place of Worship grade I
CONDITION:	Poor
PRIORITY CATEGORY:	C (C)
OWNER TYPE:	Religious organisation
LIST ENTRY NUMBER:	1108524

Early C14 church, largely rebuilt in the C15, with north and south aisles, western tower and two-storey porch. Very damp throughout with damage and white salts to tile floors and evidence of beetle in pew platforms. High level water ingress, particularly at west end of aisles requires attention. Rainwater goods require further work, particularly blocked valley gutters at west end. Cracks in cement render. In need of stonework repair and repointing. Vestry roof poor.

Contact: Matthew Knight 01179 750675

PRIORITY CATEGORIES

- Immediate risk of further rapid deterioration or loss of fabric; no
- solution agreed. Immediate risk of further rapid deterioration or loss of fabric: solution agreed but not yet implemented.
- Slow decay; no solution agreed.
- Slow decay; solution agreed but F not yet implemented.
- Under repair or in fair to good repair, but no user identified; or under threat of vacancy with no obvious new user (applicable only to buildings capable of beneficial
- Repair scheme in progress and (where applicable) end use or user identified; or functionally redundant buildings with new use agreed but not yet implemented.

Last year's priority category is shown in brackets (otherwise, New Entry is noted).

ABBREVIATIONS

Conservation Area Listed Building Local Planning Authority National Park I PA ΝP RPG Registered Park and Garden Scheduled Monument Unitary Authority World Heritage Site



SITE NAME:	Church of St Michael, Strete
DESIGNATION:	Listed Place of Worship grade II
CONDITION:	Poor
PRIORITY CATEGORY:	C (C)
OWNER TYPE:	Religious organisation
LIST ENTRY NUMBER:	1165589

Parish church in Perpendicular Gothic style built in 1836 with older tower. Cementitious render over local slate rubble. Single span Welsh slate roof over nave and aisles with gabled ends and eaves brackets to moulded cast-iron gutters. Very damp tower. High level water penetration with salts and damage to interior plaster and decorations. Access to the tower is poor and the internal boarding no longer conceals water ingress. Other works to the church have been done but these issues have not been addressed.

Contact: Matthew Knight 01179 750675

© Historic England

SITE NAME:	Hilltop enclosure	known as Maristow Camp, 240 m	etres east of Midd	le Park House, Bickleigh
DESIGNATION:	Scheduled Monur	nent	LIST ENTRY NUMBER:	1019784
CONDITION:	Generally unsatisf problems	Generally unsatisfactory with major localised problems		Declining
PRINCIPAL VULNERABILITY:	Forestry		NEW ENTRY?:	No
OWNER TYPE:	Private		CONTACT:	Andy Crabb 01626 832093
SITE NAME:	Medieval holy we	ll known as St Ann's Well, 120 me	tres south of Holv	vell Farm, Bigbury
DESIGNATION:	Scheduled Monur	nent, LB grade II	LIST ENTRY NUMBER:	1019315
CONDITION:	Generally unsatisf problems	actory with major localised	TREND:	Declining
PRINCIPAL VULNERABILITY:	Scrub/tree growt	h	NEW ENTRY?:	No
OWNER TYPE:	Private		CONTACT:	Andy Crabb 01626 832093
And	SITE NAME:	Church of St Mary, High Street, Totnes	Former priory church rebuilt 1430-60. Random Devon rubble with red sandstone dressings, some pale limesto dressings and parapets, and sandstone tower. Tower stonework is poor, needing extensive repointing. North	
	DESIGNATION:	Listed Place of Worship grade I		
	CONDITION:	Poor	aisle parapet and	stonework decaying. Ground gutters goods need painting and vegetation
	PRIORITY CATEGORY:	C (C)	removed. Internal damage to windows from rus	al damage to windows from rusty
	OWNER TYPE:	Religious organisation	ferramenta (iron work) and deteriorating paint thro due to damp. A phase of high level repairs was com in 2021 focusing on the south elevation and tower pinnacles, but as of 2022 substantial repairs are still needed.	
	LIST ENTRY NUMBER:	1236065		
∋ Historic England				w Knight 01179 750675
SITE NAME:		known as Wasteberry Camp, med neham House, Brixton / Yealmpton		l post-medieval warren, 800 metres
DESIGNATION:	Scheduled Monur	nent	LIST ENTRY NUMBER:	1020160
CONDITION:	Generally unsatisf problems	actory with major localised	TREND:	Declining
PRINCIPAL VULNERABILITY:	Collapse		NEW ENTRY?:	No
OWNER TYPE:	Private		CONTACT:	Andy Crabb 01626 832093



© Le Page Architects

SITE NAME:	Church of St Peter, The Square, Ugborough
DESIGNATION:	Listed Place of Worship grade I
CONDITION:	Poor
PRIORITY CATEGORY:	C (C)
OWNER TYPE:	Religious organisation
LIST ENTRY NUMBER:	1168309

Hams'. The north aisle roof has become porous allowing significant water ingress, threatening the integrity of medieval carved roof bosses. The congregation has completed a phase of repair with a National Lottery
Heritage Fund Grant for Places of Worship but the church remains very damp. Further works are required, particularly to address penetrating damp in the tower and at the east end.

Contact: Matthew Knight 01179 750675

PRIORITY CATEGORIES

- Immediate risk of further rapid deterioration or loss of fabric; no
- solution agreed. Immediate risk of further rapid deterioration or loss of fabric; solution agreed but not yet implemented.
- C Slow decay; no solution agreed.
- Slow decay; solution agreed but F not yet implemented.
- Under repair or in fair to good repair, but no user identified; or under threat of vacancy with no obvious new user (applicable only to buildings capable of beneficial
- Repair scheme in progress and (where applicable) end use or user identified; or functionally redundant buildings with new use agreed but not yet implemented.

Last year's priority category is shown in brackets (otherwise, New Entry is noted).

ABBREVIATIONS

Conservation Area Listed Building Local Planning Authority National Park LPA ΝP RPG Registered Park and Garden Scheduled Monument Unitary Authority World Heritage Site

SITE NAME:	Three bowl barrows 310 metres west of Home Fa	rm, forming part of	a round barrow cemetery, Charleto
DESIGNATION:	Scheduled Monument	LIST ENTRY NUMBER:	1019788
CONDITION:	Extensive significant problems	TREND:	Declining
PRINCIPAL VULNERABILITY:	Arable ploughing	NEW ENTRY?:	No
OWNER TYPE:	Private	CONTACT:	Andy Crabb 01626 832093
ITE NAME:	Two round barrows on Ridding Down, Cornwood		
DESIGNATION:	Scheduled Monument	LIST ENTRY NUMBER:	1002586
CONDITION:	Extensive significant problems	TREND:	Unknown
PRINCIPAL VULNERABILITY:	Levelling	NEW ENTRY?:	No
OWNER TYPE:	Private	CONTACT:	Andy Crabb 01626 832093
ITE NAME:	Hilltop enclosure and woodbanks in Chacegrove V Dartington	Vood, 540 metres r	north west of Dartington Hall,
DESIGNATION:	Scheduled Monument	LIST ENTRY NUMBER:	1020553
CONDITION:	Generally satisfactory but with significant localised problems	TREND:	Declining
PRINCIPAL VULNERABILITY:	Collapse	NEW ENTRY?:	No
OWNER TYPE:	Charity (non-heritage)	CONTACT:	Andy Crabb 01626 832093
ITE NAME:	Hilltop enclosures in North Wood, 780 metres Ni	NW of Old Parsona	age Farm, Dartington
DESIGNATION:	Scheduled Monument	LIST ENTRY NUMBER:	1020381
CONDITION:	Extensive significant problems	TREND:	Declining
PRINCIPAL VULNERABILITY:	Forestry	NEW ENTRY?:	No
OWNER TYPE:	Charity (non-heritage)	CONTACT:	Andy Crabb 01626 832093
ITE NAME:	Hillfort and two bowl barrows at Halwell Camp, Halwell and Moreleigh		
DESIGNATION:	Scheduled Monument	LIST ENTRY NUMBER:	1019237
CONDITION:	Generally unsatisfactory with major localised problems	TREND:	Declining
RINCIPAL VULNERABILITY:	Arable ploughing	NEW ENTRY?:	No
OWNER TYPE:	Private, multiple owners	CONTACT:	Andy Crabb 01626 832093
ITE NAME:	D-Day landing craft maintenance site on the River Kingswear	Dart immediately t	o the south of Lower Noss Point,
DESIGNATION:	Scheduled Monument	LIST ENTRY NUMBER:	1021076
CONDITION:	Generally unsatisfactory with major localised problems	TREND:	Declining
PRINCIPAL VULNERABILITY:	Development requiring planning permission	NEW ENTRY?:	No
OWNER TYPE:	Private	CONTACT:	Andy Crabb 01626 832093
ITE NAME:	Gomerock Tower, Kingswear		
DESIGNATION:	Scheduled Monument	LIST ENTRY NUMBER:	1003852
CONDITION:	Generally satisfactory but with significant localised problems	TREND:	Stable
PRINCIPAL VULNERABILITY:	Other	NEW ENTRY?:	No
MINCHAE VOEIVEIVABIETT.			
OWNER TYPE:	Private	CONTACT:	Matthew Knight 01179 750675

- Immediate risk of further rapid deterioration or loss of fabric; no
- B Immediate risk of further rapid deterioration or loss of fabric; solution agreed but not yet implemented.

 C Slow decay; no solution agreed.

- D Slow decay; solution agreed but F not yet implemented.

 E Under repair or in fair to good repair, but no user identified; or under threat of vacancy with no obvious new user (applicable only to buildings capable of beneficial use) use).

Repair scheme in progress and (where applicable) end use or user identified; or functionally redundant buildings with new use agreed but not yet implemented.

NOTE Last year's priority category is shown in brackets (otherwise, New Entry is noted).

ABBREVIATIONS

SITE NAME:	Two ring cairns 330 metres south east of Coldhar	bour Cross, Loddis	well
DESIGNATION:	Scheduled Monument	LIST ENTRY NUMBER:	1014244
CONDITION:	Generally unsatisfactory with major localised problems	TREND:	Declining
PRINCIPAL VULNERABILITY:	Dumping	NEW ENTRY?:	No
OWNER TYPE:	Private, multiple owners	CONTACT:	Andy Crabb 01626 832093
SITE NAME:	Hilltop enclosure 380 metres east of Middle Soar,	Malborough	
DESIGNATION:	Scheduled Monument	LIST ENTRY NUMBER:	1019533
CONDITION:	Extensive significant problems	TREND:	Declining
PRINCIPAL VULNERABILITY:	Arable ploughing	NEW ENTRY?:	No
OWNER TYPE:	Private	CONTACT:	Andy Crabb 01626 832093
SITE NAME:	Two hut circles and associated field systems and e	nclosure at Mouseh	ill Brake, Malborough
DESIGNATION:	Scheduled Monument	LIST ENTRY NUMBER:	1020573
CONDITION:	Generally satisfactory but with significant localised problems	TREND:	Improving
PRINCIPAL VULNERABILITY:	Plant growth	NEW ENTRY?:	No
OWNER TYPE:	Charity (heritage)	CONTACT:	Andy Crabb 01626 832093
SITE NAME:	Dovecote 100 metres north of Pridhamsleigh, Stav	verton	
DESIGNATION:	Scheduled Monument, LB grade II*	LIST ENTRY NUMBER:	1019241
CONDITION:	Generally unsatisfactory with major localised problems	TREND:	Declining
PRINCIPAL VULNERABILITY:	Collapse	NEW ENTRY?:	Yes
OWNER TYPE:	Private	CONTACT:	Andy Crabb 01626 832093
SITE NAME:	Fort Charles, Salcombe		
DESIGNATION:	Scheduled Monument, LB grade II	LIST ENTRY NUMBER:	1020165
CONDITION:	Extensive significant problems	TREND:	Declining
PRINCIPAL VULNERABILITY:	Coastal erosion	NEW ENTRY?:	No
OWNER TYPE:	Private	CONTACT:	Matthew Knight 01179 750675
SITE NAME:	Hut circle 1000 yards (915 metres) east of Colelar	nd Bridge, Sparkwel	I
DESIGNATION:	Scheduled Monument	LIST ENTRY NUMBER:	1002596
CONDITION:	Generally satisfactory but with significant localised problems	TREND:	Declining
PRINCIPAL VULNERABILITY:	Plant growth	NEW ENTRY?:	No
OWNER TYPE:	Mixed, multiple owners	CONTACT:	Andy Crabb 01626 832093
SITE NAME:	Immersion bath associated with Leechwell holy we	ell, 40 metres north	east of Leechwell Cottage, Totnes
DESIGNATION:	Scheduled Monument	LIST ENTRY NUMBER:	1021390
CONDITION:	Generally unsatisfactory with major localised problems	TREND:	Declining
PRINCIPAL VULNERABILITY:	Plant growth - Notifiable plants	NEW ENTRY?:	No
OWNER TYPE:	Local authority	CONTACT:	Andy Crabb 01626 832093

- Immediate risk of further rapid deterioration or loss of fabric; no
- B Immediate risk of further rapid deterioration or loss of fabric; solution agreed but not yet implemented.

 C Slow decay; no solution agreed.

- D Slow decay; solution agreed but F not yet implemented.

 E Under repair or in fair to good repair, but no user identified; or under threat of vacancy with no obvious new user (applicable only to buildings capable of beneficial use) use).

Repair scheme in progress and (where applicable) end use or user identified; or functionally redundant buildings with new use agreed but not yet implemented.

NOTE Last year's priority category is shown in brackets (otherwise, New Entry is noted).

ABBREVIATIONS

	Description I describe and the Color and and a		
SITE NAME:	Post-medieval deer park, medieval fishpond, and a Park, Sparkwell	C19 lead mine, ore	works and smelt mill at Boringdon
DESIGNATION:	Scheduled Monument and Listed Building grade II*	LIST ENTRY NUMBER:	1020565 and 1386330
CONDITION:	Extensive significant problems	TREND:	Improving
PRINCIPAL VULNERABILITY:	Collapse	NEW ENTRY?:	No
OWNER TYPE:	Mixed, multiple owners	CONTACT:	Andy Crabb 01626 832093
SITE NAME:	Woodbury Camp, Stoke Fleming		
DESIGNATION:	Scheduled Monument	LIST ENTRY NUMBER:	1019783
CONDITION:	Extensive significant problems	TREND:	Stable
PRINCIPAL VULNERABILITY:	Arable ploughing	NEW ENTRY?:	No
OWNER TYPE:	Private	CONTACT:	Andy Crabb 01626 832093
SITE NAME:	Hillfort known as Slapton Castle, Stokenham		
DESIGNATION:	Scheduled Monument	LIST ENTRY NUMBER:	1019236
CONDITION:	Extensive significant problems	TREND:	Declining
PRINCIPAL VULNERABILITY:	Arable ploughing	NEW ENTRY?:	No
OWNER TYPE:	Mixed, multiple owners	CONTACT:	Andy Crabb 01626 832093
SITE NAME:	Roman settlement site at Bantham Ham, Thurlesto	ne	
DESIGNATION:	Scheduled Monument	LIST ENTRY NUMBER:	1019322
CONDITION:	Generally satisfactory but with significant localised problems	TREND:	Declining
PRINCIPAL VULNERABILITY:	Visitor erosion - moderate	NEW ENTRY?:	No
OWNER TYPE:	Private, multiple owners	CONTACT:	Andy Crabb 01626 832093
SITE NAME:	Hilltop enclosure at Yellowberries Copse, 430 metres west of Higher Turtley, Ugborough		
DESIGNATION:	Scheduled Monument	LIST ENTRY NUMBER:	1019325
CONDITION:	Generally satisfactory but with significant localised problems	TREND:	Declining
PRINCIPAL VULNERABILITY:	Other	NEW ENTRY?:	No
OWNER TYPE:	Private, multiple owners	CONTACT:	Andy Crabb 01626 832093

TEIGNBRIDGE



© Teignbridge District Council

SITE NAME:	Former stables to Stover House, Stover, Teigngrace
DESIGNATION:	Listed Building grade II*, RPG grade II
CONDITION:	Very bad
OCCUPANCY:	Vacant/not in use
PRIORITY CATEGORY:	D (D)
OWNER TYPE:	Commercial company
LIST ENTRY NUMBER:	1308968

Built as stables, 1779. The stables were stripped out when they were superseded by a larger stable block in 1843, and were converted to a magnificent backdrop to the newly laid out gardens for the 11th Duke of Somerset. They are a key feature of Stover's grade II designed landscape. Now in very bad condition due to the spread and distortion of single ashlar front, rusting cramps, and water and vegetation damage. Currently fenced off. Repairs are being discussed as part of a wider improvement scheme to the

adjoining park.

Contact: Matthew Knight 01179 750675

PRIORITY CATEGORIES

- Immediate risk of further rapid deterioration or loss of fabric; no
- solution agreed. Immediate risk of further rapid deterioration or loss of fabric; solution agreed but not yet implemented.
- C Slow decay; no solution agreed.
- Slow decay; solution agreed but F not yet implemented.
- Under repair or in fair to good repair, but no user identified; or under threat of vacancy with no obvious new user (applicable only to buildings capable of beneficial
- Repair scheme in progress and (where applicable) end use or user identified; or functionally redundant buildings with new use agreed but not yet implemented.

Last year's priority category is shown in brackets (otherwise, New Entry is noted).

ABBREVIATIONS

Conservation Area Listed Building Local Planning Authority National Park LPA NP RPG Registered Park and Garden Scheduled Monument UA Unitary Authority
WHS World Heritage Site



© Historic England

SITE NAME:	The Granite Lodge adjacent A38 approx 1550 metres NNW of Stover House, Teigngrace
DESIGNATION:	Listed Building grade II*, RPG grade II
CONDITION:	Poor
OCCUPANCY:	Vacant/not in use
PRIORITY CATEGORY:	D (D)
OWNER TYPE:	Local authority

Disused pedimented lodges, with linking screen, gates, and flank walls to former drive to Stover House. Likely c1830, possibly by Philip Hardwick. Banded rusticated granite ashlar with slate roofs. South west lodge has had urgent strucural repair carried out. North east lodge in better condition, but vacant with graffiti on the internal plaster wall. Connecting portico appears to be in reasonable condition but has not been closely inspected. Repairs are being discussed as part of a wider scheme of improvements to the park.

Contact: Matthew Knight 01179 750675

Church of St Mary the Virgin,
Bickington

DESIGNATION: Listed Place of Worship grade I
CONDITION: Poor

PRIORITY CATEGORY: C (C)

OWNER TYPE: Religious organisation

LIST ENTRY NUMBER: 1097150

1308943

LIST ENTRY NUMBER:

Parish church. C15 Nave, chancel, with early C16 north aisle, west tower restored in 1883-4 when the south wall, south porch, and east and west gables of north aisle were rebuilt. Devonian limestone, with granite detail in the medieval work and Ham stone used in the C19. Slated roofs with lots of tingles. Tall tower with cementitious pointing and vegetation growth. Black and green staining to east end at high level. There is some structural movement at the south east corner.

Contact: Matthew Knight 01179 750675



© Historic England

© Historic England

SITE NAME:	Church of St Michael, Ilsington, Teignbridge
DESIGNATION:	Listed Place of Worship grade I, CA
CONDITION:	Poor
PRIORITY CATEGORY:	C (C)
OWNER TYPE:	Religious organisation
LIST ENTRY NUMBER:	1240794

Sizeable Anglican parish church. Chancel and transepts late C13 or early C14, south transept may be earlier. Nave and aisles enlarged and partly rebuilt in C15 or early C16. Rendered stone walls where exposed, of granite and slatestone rubble. Tower of coursed granite rubble. Slated roofs. Nave, transepts and chancel wagon roofs intersect over crossing as a fine ribbed vault. Very damp; cementicious pointing and render trapping moisture in walls and roofs nearing the end of their lives. Condition of interior has declined since last inspection in 2014 so added to the Register in 2019.

Contact: Matthew Knight 01179 750675



SITE NAME:	Church of St Thomas, Mamhead
DESIGNATION:	Listed Place of Worship grade II*
CONDITION:	Fair
PRIORITY CATEGORY:	C (C)
OWNER TYPE:	Religious organisation
LIST ENTRY NUMBER:	1170048

Parish church. Probably C13 or earlier in origin with surviving early windows in the chancel, C15 three-bay north aisle, south transept (now the baptistery) probably C13 or C14 but much altered, C15 tower. C19 restorations including one attributable to Anthony Salvin. Red sandstone and grey limestone rubble and red sandstone dressings and slate roofs. Works to repair stonework and remove ivy were undertaken in 2017-2018; further work to high level stonework required.

Contact: Matthew Knight 01179 750675

© Historic England			
SITE NAME:	Earthwork (possibly civil war) on Bovey Heath, Bo	vey Tracey	
DESIGNATION:	Scheduled Monument	LIST ENTRY NUMBER:	1002657
CONDITION:	Generally satisfactory but with significant localised problems	TREND:	Declining
PRINCIPAL VULNERABILITY:	Scrub/tree growth	NEW ENTRY?:	No

PRIORITY CATEGORIES

OWNER TYPE:

- A Immediate risk of further rapid deterioration or loss of fabric; no solution agreed.
- solution agreed.

 B Immediate risk of further rapid deterioration or loss of fabric; solution agreed but not yet implemented.
- C Slow decay; no solution agreed.
- D Slow decay; solution agreed but F not yet implemented.

Private, multiple owners

- E Under repair or in fair to good repair, but no user identified; or under threat of vacancy with no obvious new user (applicable only to buildings capable of beneficial use).
- Repair scheme in progress and (where applicable) end use or user identified; or functionally redundant buildings with new use agreed but not yet implemented.

Last year's priority category is shown in brackets (otherwise, New Entry is noted).

CONTACT:

ABBREVIATIONS

Charlotte Russell 07889 808138

CA Conservation Area
LB Listed Building
LPA Local Planning Authority
NP National Park
RPG Registered Park and Garden
SM Scheduled Monument
UA Unitary Authority
WHS World Heritage Site

HERITAGE AT RISK 2023 / SOL	JTH WEST / TEIGNBRIDG	E		
SITE NAME:	Bishop's Palace,	Chudleigh		
DESIGNATION:	Scheduled Monu	ment, LB grade II*	LIST ENTRY NUMBER:	1008679
CONDITION:	Generally unsatis problems	factory with major localised	TREND:	Declining
PRINCIPAL VULNERABILITY:	Deterioration - i	n need of management	NEW ENTRY?:	No
OWNER TYPE:	Private		CONTACT:	Charlotte Russell 07889 808138
SITE NAME:	Castle Dyke, Da	wlish / Ashcombe		
DESIGNATION:	Scheduled Monu	ment	LIST ENTRY NUMBER:	1004582
CONDITION:	Generally unsatis problems	factory with major localised	TREND:	Declining
PRINCIPAL VULNERABILITY:	Visitor erosion -	moderate	NEW ENTRY?:	No
OWNER TYPE:	Private		CONTACT:	Charlotte Russell 07889 808138
SITE NAME:	Earthwork enclo	osure south of Blackall's Copse, E	xminster	
DESIGNATION:	Scheduled Monu	ment	LIST ENTRY NUMBER:	1004579
CONDITION:	Generally unsatis problems	factory with major localised	TREND:	Declining
PRINCIPAL VULNERABILITY:	Arable ploughing		NEW ENTRY?:	No
OWNER TYPE:	Private	Private		Charlotte Russell 07889 808138
SITE NAME:	Kingskerswell M	anor House, Kingskerswell		
DESIGNATION:	Scheduled Monu	ment, LB grade II, CA	LIST ENTRY NUMBER:	1020875
CONDITION:	Extensive signification	ant problems	TREND:	Declining
PRINCIPAL VULNERABILITY:	Collapse		NEW ENTRY?:	No
OWNER TYPE:	Private, multiple	owners	CONTACT:	Charlotte Russell 07889 808138
SITE NAME:	Prehistoric field	system and settlements on Kers	well Down and Whilt	porough Common, Kingskerswell
DESIGNATION:	Scheduled Monu	ment	LIST ENTRY NUMBER:	1021377
CONDITION:	Extensive signification	ant problems	TREND:	Declining
PRINCIPAL VULNERABILITY:	Scrub/tree grow	rth	NEW ENTRY?:	No
OWNER TYPE:	Mixed, multiple of	owners	CONTACT:	Charlotte Russell 07889 808138
	SITE NAME:	Oxton House, Kenton / Mamhead	parterres, shrubb	he picturesque grounds comprised lawns, peries, parkland and a lake. In the C20 the
	DESIGNATION:	Registered Park and Garden grade II, 7 LBs	property was occupied by a school before being di into apartments. The pleasure grounds are neglect much of the park is ploughed, with considerable logarkland planting.	The pleasure grounds are neglected and c is ploughed, with considerable loss of
	CONDITION:	Generally unsatisfactory with major localised problems		
	VULNERABILITY:	Medium		
	TREND:	Declining		
	NEW ENTRY?:	No		
	OWNER TYPE:	Private, multiple owners		
	LIST ENTRY NUMBER:	1001269	Contact: Jo McA	llister 0117 975 0696

- Immediate risk of further rapid deterioration or loss of fabric; no
- solution agreed. Immediate risk of further rapid deterioration or loss of fabric; solution agreed but not yet implemented.
- C Slow decay; no solution agreed.
- D Slow decay; solution agreed but not yet implemented.

 E Under repair or in fair to good repair, but no user identified; or under threat of vacancy with no obvious new user (applicable only to buildings capable of beneficial use)

Repair scheme in progress and (where applicable) end use or user identified; or functionally redundant buildings with new use agreed but not yet implemented.

NOTE Last year's priority category is shown in brackets (otherwise, New Entry is noted).

ABBREVIATIONS

LIST ENTRY NUMBER



© Historic England

SITE NAME:	Stover Park, Teigngrace
DESIGNATION:	Registered Park and Garden grade II, 7 LBs
CONDITION:	Generally unsatisfactory with major localised problems
VULNERABILITY:	High
TREND:	Improving
NEW ENTRY?:	No
OWNER TYPE:	Mixed, multiple owners

1001268

Late C18 gardens, pleasure grounds and park in divided ownership. A large area of the park is run by the County Council as a country park and other parts developed as mineral workings. The main house and environs are in use as a school. The setting is under threat from development, including road widening and housing allocation. A parkland plan was produced through a Natural England Stewardship Scheme in 2014. An application to the National Lottery Heritage Fund successfully secured funding for restoration works in 2020.

Contact: Jo McAllister 0117 975 0696

SITE NAME:	Bovey Tracey, Pottery Road, Bovey Tracey		
DESIGNATION:	Conservation Area, SM	NEW ENTRY?:	No
CONDITION:	Very bad	TREND:	No significant change
VULNERABILITY:	Low	CONTACT:	Maureen Pearce (LPA) 01626 215705

TORRIDGE



SITE NAME: Market House, South Street, **Great Torrington** DESIGNATION: Listed Building grade II*, CA CONDITION: Poor OCCUPANCY: Occupied/in use PRIORITY CATEGORY: D (D)

Local authority

Market building dating to 1842 facing onto High Street. Two storeys. Lower storey rusticated openings, upper storey has lonic pilasters and three round-head sash windows with glazing bars. Bell-cote with four Tuscan columns supporting small dome currently removed due to very poor condition, but reinstatement is not planned at present. Decoration poor.

© Historic England

LIST ENTRY NUMBER: 1104742

OWNER TYPE:

Contact: Catherine Marlow 0117 975 0732



© Historic England

SITE NAME:	Richmond Dock, Northam
DESIGNATION:	Listed Building grade II*
CONDITION:	Poor
OCCUPANCY:	Vacant/not in use
PRIORITY CATEGORY:	C (C)
OWNER TYPE:	Commercial company
LIST ENTRY NUMBER:	1140140

Dry dock, 1856. It is said to have been the largest dry dock in the Bristol Channel at the time it was built. The dock is now vacant. The gates are in poor condition, but the site has been cleared of some of the items stored there. The site has been sold and the new owner is exploring options for the storage of a small number of historic boats in the dock.

Contact: Catherine Marlow 0117 975 0732



© Historic England Archive

SITE NAME:	World War II air traffic control building 400 metres north west of Seckington Cross, on the former airfield of RAF Winkleigh, Winkleigh
DESIGNATION:	Scheduled Monument
CONDITION:	Poor
OCCUPANCY:	Vacant/not in use
PRIORITY CATEGORY:	A (A)
OWNER TYPE:	Commercial company

1020765

The monument is a World War II brick and concrete control tower. Although structurally sound, the tower has suffered from vandalism and lack of maintenance and has failing concrete as a result of oxidising steel reinforcement.

Contact: Charlotte Russell 07889 808138

PRIORITY CATEGORIES

- Immediate risk of further rapid deterioration or loss of fabric; no
- solution agreed. Immediate risk of further rapid deterioration or loss of fabric; solution agreed but not yet implemented.
- Slow decay; no solution agreed.

LIST ENTRY NUMBER:

- Under repair or in fair to good repair, but no user identified; or under threat of vacancy with no obvious new user (applicable only to buildings capable of beneficial
- Repair scheme in progress and (where applicable) end use or user identified; or functionally redundant buildings with new use agreed but not yet implemented.

Last year's priority category is shown in brackets (otherwise, New Entry is noted).

ABBREVIATIONS

Conservation Area Listed Building Local Planning Authority National Park I PA ΝP Registered Park and Garden Scheduled Monument RPG Unitary Authority World Heritage Site




© John Warlow. Source Historic England

SITE NAME:	Church of St Helen, Abbotsham
DESIGNATION:	Listed Place of Worship grade II*
CONDITION:	Poor
PRIORITY CATEGORY:	C (C)
OWNER TYPE:	Religious organisation
LIST ENTRY NUMBER:	1104408

Anglican parish church. Cruciform plan with early C13 nave and chancel; tower of c.1300 to north east and early C14 south chapel. Restored 1870. Coursed slatestone rubble with ashlar dressings; gabled slate roofs with C19 copings and kneelers. C15 waggon roofs, plastered walls. Pointed chamfered arches to transepts. Beautifully-carved reredos, and other good interior fittings. Water penetration through parapets and historic fractures to south tower wall causing rot to embedded timbers, fracturing and failure of masonry bonding to south transept gable end. Some work done since 2015.

Contact: Matthew Knight 01179 750675



© Historic England

© Historic England

SITE NAME:	Church of All Saints, Bradford
DESIGNATION:	Listed Place of Worship grade II*
CONDITION:	Poor
PRIORITY CATEGORY:	C (C)
OWNER TYPE:	Religious organisation
LIST ENTRY NUMBER:	1105088

Parish church with Norman origins, C14 chancel, C15 north aisle and porch, restored from a ruinous state in 1869 and between 1875 to 1889. The tower suffers from water ingress and damp. The rest of the church is damp. No gutters and downpipes. Roof slates in poor condition. Grounds overgrown.

Contact: Matthew Knight 01179 750675



SITE NAME: Church of St Bridget, Bridgerule
DESIGNATION: Listed Place of Worship grade I
CONDITION: Poor
PRIORITY CATEGORY: C (C)
OWNER TYPE: Religious organisation
LIST ENTRY NUMBER: 1104976

C13 origins, tower c1450. Church restored 1723. Attractive patterned slate roofing to South Aisle and porch. Tower has damp, movement and cracks with water in core of wall. Damp evident. There are no rainwater goods to south and areas of cement ribbon pointing.

Contact: Matthew Knight 01179 750675



© Historic England

SITE NAME:	Church of St Mary and St Gregory, Frithelstock
DESIGNATION:	Listed Place of Worship grade I, SM
CONDITION:	Poor
PRIORITY CATEGORY:	C (C)
OWNER TYPE:	Religious organisation
LIST ENTRY NUMBER:	1105177

Parish church. C13 north wall; chancel rebuilt and south aisle built in early C14; c1500 south-east chapel and roofs, and west tower rebuilt in C15. Coursed slatestone rubble; squared and coursed stone to tower; ashlar dressings. Stone-gabled and gabled slate roofs. This church is in need of external patch repointing and the overhaul and renewal of all of the rainwater goods is required.

Contact: Matthew Knight 01179 750675



© Historic England

SITE NAME:	Church of St Mary and St Benedict, Buckland Brewer
DESIGNATION:	Listed Place of Worship grade II*, CA
CONDITION:	Poor
PRIORITY CATEGORY:	C (C)
OWNER TYPE:	Religious organisation
LIST ENTRY NUMBER:	1105169

Parish church. C15; chancel with north chapel, nave, south aisle and porch to Norman south door of circa 1200; west tower. Heavily restored by S Hooper of Hatherleigh in 1878-80. Squared and coursed slatestone, with ashlar to tower. Slate roofs with copings. East end of south aisle is attached to a late C19 passage with crenellated wall leading to a parish schoolroom, of C15 date but restored in 1880. Considerable roof repair is needed together with renewal of the valley between the nave and south aisle and further high level works. The west walls of the aisle and chapel are very damp.

Contact: Matthew Knight 01179 750675

PRIORITY CATEGORIES

- A Immediate risk of further rapid deterioration or loss of fabric; no
- solution agreed.

 B Immediate risk of further rapid deterioration or loss of fabric; solution agreed but not yet implemented.
- C Slow decay; no solution agreed.
- Slow decay; solution agreed but F not yet implemented.
- E Under repair or in fair to good repair, but no user identified; or under threat of vacancy with no obvious new user (applicable only to buildings capable of beneficial use).
- Repair scheme in progress and (where applicable) end use or user identified; or functionally redundant buildings with new use agreed but not yet implemented.

Last year's priority category is shown in brackets (otherwise, New Entry is noted).

ABBREVIATIONS CA Conservation Area LB Listed Building LPA Local Planning Authority NP National Park RPG Registered Park and Garden SM Scheduled Monument UA Unitary Authority WHS World Heritage Site



SITE NAME:	Church of St Swithun, Littleham
DESIGNATION:	Listed Place of Worship grade I
CONDITION:	Poor
PRIORITY CATEGORY:	C (C)
OWNER TYPE:	Religious organisation
LIST ENTRY NUMBER:	1105152

Parish church. Mid C13 nave and chancel; late C13 north transept; early C15 south aisle and west tower which was restored in 1892. Rainwater goods do not appear to be installed. The tower shows signs of damp and general damp throughout.

Contact: Matthew Knight 01179 750675

© Historic England



SITE NAME:	Church of St Nectan, Hartland
DESIGNATION:	Listed Place of Worship grade I
CONDITION:	Poor
PRIORITY CATEGORY:	C (C)
OWNER TYPE:	Religious organisation
LIST ENTRY NUMBER:	1333125

Parish church C14 and C15 restored c1850 and 1910-11. Nave, chancel, north and south aisles, transept chapels and porches, west tower. Coursed rubble walls, gable ended slate roofs. Tall four-stage tower. Fine interior retaining early fabric and with early painted plaster, medieval wagon roofs, rood screen with evidence of ancient colouring, benches c1540 and C17, late Norman font. Water penetration through south aisle walls, affecting fine wall monuments internally, water penetration to tower walls, leaching and mortar wash-out, causing damp and rot to embedded timbers.

Contact: Matthew Knight 01179 750675

© Historic England



SITE NAME:	Church of Holy Trinity, Milton Damerel
DESIGNATION:	Listed Place of Worship grade II*
CONDITION:	Very bad
PRIORITY CATEGORY:	A (A)
OWNER TYPE:	Religious organisation
LIST ENTRY NUMBER:	1162778

Parish church. Late C13 origins with C14 fabric, remodelled in C16 restored c1900 to1910. Stone rubble walls. Gable-ended slate roof. Tower destroyed by lightning in 1879 and in ruins for 20 years but re-opened in 1904. Tower partly re-erected in 1892 and rebuilt 1910-1911. The church is generally well maintained, but needs a significant project to secure loose stones on top of the tower, tackle damp problems, and repair roofs. The congregation has made three applications for National Lottery Heritage Fund Grant for Places of Worship but has not been successful.

Contact: Matthew Knight 01179 750675

© Historic England



© Historic England

SITE NAME:	Church of St Margaret, Northam
DESIGNATION:	Listed Place of Worship grade I, CA
CONDITION:	Poor
PRIORITY CATEGORY:	D (D)
OWNER TYPE:	Religious organisation

1169270

Large parish church. Mainly C15 although lower part of tower is older. Thoroughly restored between 1849 and 1865. The roof slating is nearing the end of its life, and the ceilings are plastered to the underside of roofing battens. The church was awarded a National Lottery Heritage Fund Grant for Places of Worship in late 2016 for the repair of the nave and vestry roofs. Work was planned to start on site by the end of 2018 but has been delayed awaiting slate supply from the quarry. At least one further phase of work to the roofs will then be needed.

Contact: Matthew Knight 01179 750675



© Historic England

SITE NAME:	Church of St Petrock, Petrockstow
DESIGNATION:	Listed Place of Worship grade II
CONDITION:	Fair
PRIORITY CATEGORY:	C (C)
OWNER TYPE:	Religious organisation
LIST ENTRY NUMBER:	1333084

Parish church. C14 aisle and C15 tower, the rest rebuilt from 1878 to 1880. There are some problems with the roof covering, especially verges and eaves, parapets and flashings. The rainwater goods and drainage need repair and overhauling. This has led to water ingress and salt damage to the interior. Recent lightning strike has led to all electrics being disabled. Funding application under the National Lottery Heritage Fund Grant for Places of Worship scheme in 2017 but was not successful. The congregation has left and is jointly worshipping at the Methodist Church. Immediate risk of closure.

Contact: Matthew Knight 01179 750675

PRIORITY CATEGORIES

- A Immediate risk of further rapid deterioration or loss of fabric; no solution agreed.
- solution agreed.

 B Immediate risk of further rapid deterioration or loss of fabric; solution agreed but not yet implemented.
- C Slow decay; no solution agreed.
- D Slow decay; solution agreed but F not yet implemented.
- E Under repair or in fair to good repair, but no user identified; or under threat of vacancy with no obvious new user (applicable only to buildings capable of beneficial use).
- Repair scheme in progress and (where applicable) end use or user identified; or functionally redundant buildings with new use agreed but not yet implemented.

NOTE Last year's priority category is shown in brackets (otherwise, New Entry is noted).

ABBREVIATIONS CA Conservation Area LB Listed Building LPA Local Planning Authority NP National Park RPG Registered Park and Garden SM Scheduled Monument UA Unitary Authority WHS World Heritage Site



SITE NAME:	Church of St Michael, Shebbear
DESIGNATION:	Listed Place of Worship grade II*
CONDITION:	Poor
PRIORITY CATEGORY:	C (C)
OWNER TYPE:	Religious organisation
LIST ENTRY NUMBER:	1309558

Rural Devon church. Most significant feature is mid-C12 south doorway. Plain nave and south aisle; simple rendered tower. Damp interior with carpet hiding salt damage to floor. Prone to vegetation growth in the external ground gutter and there is a poor vestry valley gutter arrangement, worsening the internal problems. The roof is poor and is likely to require recovering in the forseeable future.

Contact: Matthew Knight 01179 750675

© Historic England

SITE NAME:	Bowl barrow 250 metres north east of Oak Cottag	ge, forming part of	a round barrow cemetery, Ashwater
DESIGNATION:	Scheduled Monument	LIST ENTRY NUMBER:	1020079
CONDITION:	Extensive significant problems	TREND:	Declining
PRINCIPAL VULNERABILITY:	Other	NEW ENTRY?:	No
OWNER TYPE:	Private	CONTACT:	Charlotte Russell 07889 808138
SITE NAME:	Bowl barrow 540 metres south east of Sandymoor Ashwater	Cross, forming par	rt of a round barrow cemetery,
DESIGNATION:	Scheduled Monument	LIST ENTRY NUMBER:	1020080
CONDITION:	Extensive significant problems	TREND:	Declining
PRINCIPAL VULNERABILITY:	Other	NEW ENTRY?:	No
OWNER TYPE:	Private	CONTACT:	Charlotte Russell 07889 808138
SITE NAME:	Bowl barrow 770 metres south east of Sandymoor Ashwater	Cross, forming par	rt of a round barrow cemetery,
DESIGNATION:	Scheduled Monument	LIST ENTRY NUMBER:	1020081
CONDITION:	Extensive significant problems	TREND:	Declining
PRINCIPAL VULNERABILITY:	Other	NEW ENTRY?:	No
OWNER TYPE:	Private	CONTACT:	Charlotte Russell 07889 808138
SITE NAME:	Holy well 480 metres north west of Beaford Mill, E	Beaford	
designation:	Scheduled Monument	LIST ENTRY NUMBER:	1015142
CONDITION:	Generally unsatisfactory with major localised problems	TREND:	Declining
PRINCIPAL VULNERABILITY:	Collapse	NEW ENTRY?:	No
OWNER TYPE:	Private	CONTACT:	Charlotte Russell 07889 808138
SITE NAME:	Hallsannery limekiln, Littleham		
DESIGNATION:	Scheduled Monument	LIST ENTRY NUMBER:	1004578
CONDITION:	Generally satisfactory but with significant localised problems	TREND:	Unknown
PRINCIPAL VULNERABILITY:	Other	NEW ENTRY?:	No
OWNER TYPE:	Private	CONTACT:	Charlotte Russell 07889 808138
SITE NAME:	Bowl barrow 420 metres north west of Dural Cro	ss, Bradworthy	
DESIGNATION:	Scheduled Monument	LIST ENTRY NUMBER:	1016643
CONDITION:	Extensive significant problems	TREND:	Declining
PRINCIPAL VULNERABILITY:	Arable ploughing	NEW ENTRY?:	No
	L		

PRIORITY CATEGORIES

- Immediate risk of further rapid deterioration or loss of fabric; no
- solution agreed. Immediate risk of further rapid deterioration or loss of fabric; solution agreed but not yet implemented.
- C Slow decay; no solution agreed.
- D
- Slow decay; solution agreed but F not yet implemented.
 Under repair or in fair to good repair, but no user identified; or under threat of vacancy with no obvious new user (applicable only to buildings capable of beneficial
 - Repair scheme in progress and (where applicable) end use or user identified; or functionally redundant buildings with new use agreed but not yet implemented.

Last year's priority category is shown in brackets (otherwise, New Entry is noted).

ABBREVIATIONS

Conservation Area Listed Building Local Planning Authority National Park LPA NP RPG Registered Park and Garden Scheduled Monument UA Unitary Authority
WHS World Heritage Site

SITE NAME:	Two bowl barrows 690 metres and 760 metres	south west of Lewort	thy, Clawton
DESIGNATION:	Scheduled Monument	LIST ENTRY NUMBER:	1017974
CONDITION:	Generally unsatisfactory with major localised problems	TREND:	Declining
PRINCIPAL VULNERABILITY:	Scrub/tree growth	NEW ENTRY?:	No
OWNER TYPE:	Private	CONTACT:	Charlotte Russell 07889 808 38
SITE NAME:	Four bowl barrows 110 metres and 360 metres cemetery, East Putford	west of Wrangworth	y Cross forming part of a round barro
DESIGNATION:	Scheduled Monument	LIST ENTRY NUMBER:	1018526
CONDITION:	Extensive significant problems	TREND:	Declining
PRINCIPAL VULNERABILITY:	Arable ploughing	NEW ENTRY?:	No
OWNER TYPE:	Private, multiple owners	CONTACT:	Charlotte Russell 07889 808138
SITE NAME:	Three fishponds at Winslade, East Putford		
DESIGNATION:	Scheduled Monument	LIST ENTRY NUMBER:	1017979
CONDITION:	Extensive significant problems	TREND:	Declining
PRINCIPAL VULNERABILITY:	Scrub/tree growth	NEW ENTRY?:	No
OWNER TYPE:	Private	CONTACT:	Charlotte Russell 07889 808 I 38
SITE NAME:	Two bowl barrows 600 metres and 750 metres cemetery, East Putford	west of Wrangworth	y Cross forming part of a round barro
DESIGNATION:	Scheduled Monument	LIST ENTRY NUMBER:	1018515
CONDITION:	Extensive significant problems	TREND:	Declining
PRINCIPAL VULNERABILITY:	Scrub/tree growth	NEW ENTRY?:	No
OWNER TYPE:	Mixed, multiple owners	CONTACT:	Charlotte Russell 07889 808 38
SITE NAME:	Two bowl barrows one immediately north and opart of a round barrow cemetery, East Putford	one 100 metres south	of Commonmoor Cottage forming
DESIGNATION:	Scheduled Monument	LIST ENTRY NUMBER:	1018516
CONDITION:	Extensive significant problems	TREND:	Declining
PRINCIPAL VULNERABILITY:	Scrub/tree growth	NEW ENTRY?:	No
OWNER TYPE:	Private, multiple owners	CONTACT:	Charlotte Russell 07889 808 I 38
SITE NAME:	Hembury Castle, Buckland Brewer		
DESIGNATION:	Scheduled Monument	LIST ENTRY NUMBER:	1002503
CONDITION:	Generally unsatisfactory with major localised problems	TREND:	Declining
PRINCIPAL VULNERABILITY:	Development requiring planning permission	NEW ENTRY?:	Yes
OWNER TYPE:	Private	CONTACT:	Charlotte Russell 07889 808138
SITE NAME:	Hender Barrow, Halwill		
DESIGNATION:	Scheduled Monument	LIST ENTRY NUMBER:	1019727
CONDITION:	Extensive significant problems	TREND:	Declining
PRINCIPAL VULNERABILITY:	Scrub/tree growth	NEW ENTRY?:	No
OWNER TYPE:	Private	CONTACT:	Charlotte Russell 07889 808138

- Immediate risk of further rapid deterioration or loss of fabric; no
- B Immediate risk of further rapid deterioration or loss of fabric; solution agreed but not yet implemented.

 C Slow decay; no solution agreed.

- D Slow decay; solution agreed but F not yet implemented.

 E Under repair or in fair to good repair, but no user identified; or under threat of vacancy with no obvious new user (applicable only to buildings capable of beneficial use) use).

Repair scheme in progress and (where applicable) end use or user identified; or functionally redundant buildings with new use agreed but not yet implemented.

NOTE Last year's priority category is shown in brackets (otherwise, New Entry is noted).

ABBREVIATIONS

SITE NAME:	Bowl barrow 520 metres west of Higher Welsford	l, Hartland	
DESIGNATION:	Scheduled Monument	LIST ENTRY NUMBER:	1017138
CONDITION:	Unknown	TREND:	Unknown
PRINCIPAL VULNERABILITY:	Arable ploughing	NEW ENTRY?:	No
OWNER TYPE:	Private	CONTACT:	Charlotte Russell 07889 808138
SITE NAME:	Ring cairn and bowl barrow 540 metres south wes	t of Higher Welsfo	ord, Hartland
DESIGNATION:	Scheduled Monument	LIST ENTRY NUMBER:	1017139
CONDITION:	Generally unsatisfactory with major localised problems	TREND:	Declining
PRINCIPAL VULNERABILITY:	Stock erosion - extensive	NEW ENTRY?:	No
OWNER TYPE:	Private	CONTACT:	Charlotte Russell 07889 808138
SITE NAME:	Bowl barrow on Ugworthy Moor 510 metres sout	h of West Ugwort	hy House, Holsworthy Hamlets
DESIGNATION:	Scheduled Monument	LIST ENTRY NUMBER:	1017977
CONDITION:	Extensive significant problems	TREND:	Declining
PRINCIPAL VULNERABILITY:	Arable ploughing	NEW ENTRY?:	No
OWNER TYPE:	Private	CONTACT:	Charlotte Russell 07889 808138
SITE NAME:	Bowl barrow 60 metres west of St James's Church	, Luffincott	
DESIGNATION:	Scheduled Monument	LIST ENTRY NUMBER:	1020476
CONDITION:	Extensive significant problems	TREND:	Declining
PRINCIPAL VULNERABILITY:	Arable ploughing	NEW ENTRY?:	No
OWNER TYPE:	Private	CONTACT:	Charlotte Russell 07889 808138
SITE NAME:	Cairn 325 metres north west of Tibbett's Lookout	, Lundy	
DESIGNATION:	Scheduled Monument	LIST ENTRY NUMBER:	1016019
CONDITION:	Generally satisfactory but with significant localised problems	TREND:	Improving
PRINCIPAL VULNERABILITY:	Bracken	NEW ENTRY?:	No
OWNER TYPE:	Charity (heritage)	CONTACT:	Charlotte Russell 07889 808138
SITE NAME:	Cairn 530 metres west of Quarterwall Cottages, L	undy	
DESIGNATION:	Scheduled Monument	LIST ENTRY NUMBER:	1016012
CONDITION:	Unknown	TREND:	Unknown
PRINCIPAL VULNERABILITY:	Bracken	NEW ENTRY?:	No
OWNER TYPE:	Charity (heritage)	CONTACT:	Charlotte Russell 07889 808138
SITE NAME:	Chambered tomb 165 metres north east of the Ro	ocket Pole Pond, Lu	ındy
DESIGNATION:	Scheduled Monument	LIST ENTRY NUMBER:	1015931
CONDITION:	Generally satisfactory but with significant localised problems	TREND:	Declining
PRINCIPAL VULNERABILITY:	Bracken	NEW ENTRY?:	No
OWNER TYPE:	Charity (heritage)	CONTACT:	Charlotte Russell 07889 808138

- Immediate risk of further rapid deterioration or loss of fabric; no
- B Immediate risk of further rapid deterioration or loss of fabric; solution agreed but not yet implemented.

 C Slow decay; no solution agreed.

- D Slow decay; solution agreed but not yet implemented.

 E Under repair or in fair to good repair, but no user identified; or under threat of vacancy with no obvious new user (applicable only to buildings capable of beneficial use) use).
 - Repair scheme in progress and (where applicable) end use or user identified; or functionally redundant buildings with new use agreed but not yet implemented.

NOTE Last year's priority category is shown in brackets (otherwise, New Entry is noted).

ABBREVIATIONS

HERITAGE AT RISK 2023 / SOL	JTH WEST / TORRIDGE		
SITE NAME:	Wreck at Westward Ho!, Northam		
DESIGNATION:	Scheduled Monument	LIST ENTRY NUMBER:	1432418
CONDITION:	Generally satisfactory but with significant localised problems	TREND:	Declining
PRINCIPAL VULNERABILITY:	Metal detecting - unlicensed	NEW ENTRY?:	Yes
OWNER TYPE:	Crown	CONTACT:	Charlotte Russell 07889 808138
SITE NAME:	Chapel remains, cemetery and prehistoric settleme	ent on Beacon Hill,	Lundy
DESIGNATION:	Scheduled Monument	LIST ENTRY NUMBER:	1016040
CONDITION:	Generally satisfactory but with significant localised problems	TREND:	Declining
PRINCIPAL VULNERABILITY:	Natural erosion - moderate	NEW ENTRY?:	No
OWNER TYPE:	Charity (heritage)	CONTACT:	Charlotte Russell 07889 808138
SITE NAME:	Wreck off Northam Burrows, Northam		
DESIGNATION:	Scheduled Monument	LIST ENTRY NUMBER:	1432949
CONDITION:	Generally satisfactory but with significant localised problems	TREND:	Declining
PRINCIPAL VULNERABILITY:	Metal detecting - unlicensed	NEW ENTRY?:	Yes
OWNER TYPE:	Unknown	CONTACT:	Charlotte Russell 07889 808138
SITE NAME:	Coastal defence platforms at the Mousehole and T	rap, Lundy	
DESIGNATION:	Scheduled Monument	LIST ENTRY NUMBER:	1016031
CONDITION:	Unknown	TREND:	Unknown
PRINCIPAL VULNERABILITY:	Bracken	NEW ENTRY?:	No
OWNER TYPE:	Mixed, multiple owners	CONTACT:	Charlotte Russell 07889 808138
SITE NAME:	Granite quarry on East Sidelands, Lundy		
DESIGNATION:	Scheduled Monument	LIST ENTRY NUMBER:	1016041
CONDITION:	Generally satisfactory but with significant localised problems	TREND:	Improving
PRINCIPAL VULNERABILITY:	Deterioration - in need of management	NEW ENTRY?:	No
OWNER TYPE:	Mixed, multiple owners	CONTACT:	Charlotte Russell 07889 808138
SITE NAME:	Hut circle and small enclosure 270 metres north w	vest of The Old Lig	hthouse, Lundy
DESIGNATION:	Scheduled Monument	LIST ENTRY NUMBER:	1016014
CONDITION:	Extensive significant problems	TREND:	Declining
PRINCIPAL VULNERABILITY:	Bracken	NEW ENTRY?:	No
OWNER TYPE:	Charity (heritage)	CONTACT:	Charlotte Russell 07889 808138
SITE NAME:	Long house and enclosure 160 metres north of W	idow's Tenement, l	_undy
DESIGNATION:	Scheduled Monument	LIST ENTRY NUMBER:	1018547
CONDITION:	Extensive significant problems	TREND:	Declining
PRINCIPAL VULNERABILITY:	Bracken	NEW ENTRY?:	No
OWNER TYPE:	Charity (heritage)	CONTACT:	Charlotte Russell 07889 808138

- Immediate risk of further rapid deterioration or loss of fabric; no
- B Immediate risk of further rapid deterioration or loss of fabric; solution agreed but not yet implemented.

 C Slow decay; no solution agreed.

- D Slow decay; solution agreed but F not yet implemented.

 E Under repair or in fair to good repair, but no user identified; or under threat of vacancy with no obvious new user (applicable only to buildings capable of beneficial use) use).

Repair scheme in progress and (where applicable) end use or user identified; or functionally redundant buildings with new use agreed but not yet implemented.

NOTE Last year's priority category is shown in brackets (otherwise, New Entry is noted).

HERITAGE AT RISK 2023 / SOL	JTH WEST / TORRIDGE / WEST DEVON		
SITE NAME:	Medieval settlement immediately south of Halfway	Wall, Lundy	
DESIGNATION:	Scheduled Monument	LIST ENTRY NUMBER:	1017647
CONDITION:	Generally satisfactory but with significant localised problems	TREND:	Declining
PRINCIPAL VULNERABILITY:	Bracken	NEW ENTRY?:	No
OWNER TYPE:	Mixed, multiple owners	CONTACT:	Charlotte Russell 07889 808138
SITE NAME:	Ruined cottages and well 190 metres north west o	of Quarterwall Cott	ages, Lundy
DESIGNATION:	Scheduled Monument	LIST ENTRY NUMBER:	1016027
CONDITION:	Generally unsatisfactory with major localised problems	TREND:	Unknown
PRINCIPAL VULNERABILITY:	Bracken	NEW ENTRY?:	No
OWNER TYPE:	Mixed, multiple owners	CONTACT:	Charlotte Russell 07889 808138
SITE NAME:	The Widow's Tenement medieval settlement and p	prehistoric settleme	ent sites, Lundy
DESIGNATION:	Scheduled Monument	LIST ENTRY NUMBER:	1017646
CONDITION:	Generally satisfactory but with significant localised problems	TREND:	Improving
PRINCIPAL VULNERABILITY:	Bracken	NEW ENTRY?:	No
OWNER TYPE:	Charity (heritage)	CONTACT:	Charlotte Russell 07889 808138
SITE NAME:	Moated site at Grange Farm, Merton		
DESIGNATION:	Scheduled Monument	LIST ENTRY NUMBER:	1017867
CONDITION:	Extensive significant problems	TREND:	Declining
PRINCIPAL VULNERABILITY:	Arable ploughing	NEW ENTRY?:	No
OWNER TYPE:	Commercial company	CONTACT:	Charlotte Russell 07889 808138
SITE NAME:	Bowl barrow 685 metres NNE of Moorfield, Shebl	bear / Peters Marlai	nd
DESIGNATION:	Scheduled Monument	LIST ENTRY NUMBER:	1017963
CONDITION:	Extensive significant problems	TREND:	Declining
PRINCIPAL VULNERABILITY:	Arable ploughing	NEW ENTRY?:	No
OWNER TYPE:	Private	CONTACT:	Charlotte Russell 07889 808 38
SITE NAME:	World War II air traffic control building 400 metre of RAF Winkleigh, Winkleigh	es north west of Se	ckington Cross, on the former airfield
DESIGNATION:	Scheduled Monument	LIST ENTRY NUMBER:	1020765
CONDITION:	Extensive significant problems	TREND:	Declining
PRINCIPAL VULNERABILITY:	Deterioration - in need of management	NEW ENTRY?:	No
OWNER TYPE:	Commercial company	CONTACT:	Charlotte Russell 07889 808138

WEST DEVON



SITE NAME:	Gawton Mine complex, Bere Ferrers / Gulworthy
DESIGNATION:	Scheduled Monument, WHS
CONDITION:	Very bad
OCCUPANCY:	N/A
PRIORITY CATEGORY:	A (A)
OWNER TYPE:	Private

Former copper and arsenic mine and processing complex, comprising a full range of buildings from cooperage to engine houses. The site has suffered damage from vehicles. Despite previous extensive clearance and emergency support works, vegetation has reclaimed extensive areas of the monument and the temporary propping is showing signs of failure. The structures remain at risk.

LIST ENTRY NUMBER: 1002667 Contact: Nick Russell 0117 975 0671 © Historic England

PRIORITY CATEGORIES

- Immediate risk of further rapid deterioration or loss of fabric; no
- solution agreed. Immediate risk of further rapid deterioration or loss of fabric; solution agreed but not yet implemented.
- C Slow decay; no solution agreed.
- Slow decay; solution agreed but F not yet implemented. D
 - Under repair or in fair to good repair, but no user identified; or under threat of vacancy with no obvious new user (applicable only to buildings capable of beneficial
- Repair scheme in progress and (where applicable) end use or user identified; or functionally redundant buildings with new use agreed but not yet implemented.

Last year's priority category is shown in brackets (otherwise, New Entry is noted).

ABBREVIATIONS



© Historic England

© Historic England

© Historic England

SITE NAME:	Kelly House, Kelly
DESIGNATION:	Listed Building grade I
CONDITION:	Poor
OCCUPANCY:	Part occupied/part in use
PRIORITY CATEGORY:	C (C)

Private

1318194

C18 house with serious maintenance issues. Roof is in need of renewal, rear medieval wing is partly propped. Main house is weathertight and maintenance is gradually being addressed.

Contact: Matthew Knight 01179 750675

SIT
DE
CC
00
PR

OWNER TYPE:

LIST ENTRY NUMBER

SITE NAME:	Stable block north of Kelly House, Kelly
DESIGNATION:	Listed Building grade II*
CONDITION:	Very bad
OCCUPANCY:	Part occupied/part in use
PRIORITY CATEGORY:	A (A)
OWNER TYPE:	Private

Stables, 1740. Part in use, part collapsed.

Contact: Matthew Knight 01179 750675

LIST ENTRY NUMBER: 1104813



SITE NAME:	Woolladon Farmhouse, Meeth
DESIGNATION:	Listed Building grade II*
CONDITION:	Very bad
OCCUPANCY:	Vacant/not in use
PRIORITY CATEGORY:	B (B)
OWNER TYPE:	Private
LIST ENTRY NUMBER:	1326490

Farmhouse. Dated 1666 and part of an unaltered farm complex. Plastered cob walls. Gable ended thatched roof. Three-room and through-passage plan, outshut and stairs, two-storey porch and adjoining outshut in front of lower end of hall. The property was a remarkably interesting single phase plan surviving unaltered since the C17 with much original internal joinery intact. A thatch fire in 2019 left extensive damage. New owner is progressing phased repairs in liaison with the local authority and Historic England.

Contact: Catherine Marlow 0117 975 0732



© Historic England

SITE NAME:	Greenslade Farmhouse, North Tawton
DESIGNATION:	Listed Building grade II*
CONDITION:	Poor
OCCUPANCY:	Occupied/in use
PRIORITY CATEGORY:	A (A)
OWNER TYPE:	Private
LIST ENTRY NUMBER:	1105370

Farmstead including farmhouse with medieval origins, attached jointed cruck barn, further barn probably C19 and southern range with large malthouse as well as further open fronted barns and stabling. Mainly cob-built. Roofing and roof structures in very poor condition. Historic England has been in discussion with the new owner regarding repairs and maintenance. Emergency repairs carried out and longer term plan for the site and other repairs are ongoing.

Contact: Matthew Knight 01179 750675



© Historic England

SITE NAME:	Tavistock Abbey, Tavistock
DESIGNATION:	Scheduled Monument, 16 LBs, CA, WHS
CONDITION:	Poor
OCCUPANCY:	N/A
PRIORITY CATEGORY:	C (C)
OWNER TYPE:	Mixed, multiple owners
LIST ENTRY NUMBER:	1020401

Tavistock Abbey is central to the history and character of the medieval town which developed around it. The Saxon foundation of the abbey places it amongst the earliest of the medieval religious houses founded in Britain. Its occupation from 974 to 1539 included continuous use by the same Benedictine order for over five and a half centuries. The ruins are suffering from water ingress and damaging vegetation growth. Historic England has offered a grant to carry out a full condition survey and conservation management plan for the West Gate House (Betsy Grimbals Tower) and the Still Tower.

Contact: Andy Crabb 01626 832093

PRIORITY CATEGORIES

- Immediate risk of further rapid deterioration or loss of fabric; no
- solution agreed. Immediate risk of further rapid deterioration or loss of fabric; solution agreed but not yet implemented.
- Slow decay; no solution agreed.
- Under repair or in fair to good repair, but no user identified; or under threat of vacancy with no obvious new user (applicable only to buildings capable of beneficial
- Repair scheme in progress and (where applicable) end use or user identified; or functionally redundant buildings with new use agreed but not yet implemented.

Last year's priority category is shown in brackets (otherwise. New Entry is noted).

OWNER TYPE:

LIST ENTRY NUMBER:



© West Devon Borough Council

SITE NAME:	Guildhall and police station, Abbey Place, Guildhall Square, Tavistock
DESIGNATION:	Listed Building grade II*, SM, CA, WHS
CONDITION:	Fair
OCCUPANCY:	Vacant/not in use
PRIORITY CATEGORY:	F (F)

Local authority

1309358

Completed 1848, incorporating medieval fabric in part. Use as court ended 1997 and police station has relocated. The first known example of a combined police station and magistrates' court. Roof in poor condition and fabric in general urgently needs attention. Tavistock Heritage Trust is working with the Town Council owners, who have been awarded a second National Lottery Heritage Fund grant to turn the building into a Mining Landscape WHS Interpretation Information Centre. The volunteers' work progressed well but paused due to Covid 19.

Contact: Matthew Knight 01179 750675



© Historic England

SITE NAME:	Church of St Mary, Bratton Clovelly
DESIGNATION:	Listed Place of Worship grade I, CA
CONDITION:	Poor
PRIORITY CATEGORY:	C (C)
OWNER TYPE:	Religious organisation
LIST ENTRY NUMBER:	1326312

Parish church. Mainly mid to late C14 although the chancel may be earlier, porch probably early C15; various repairs made in C19 and restored from 1891 to 1892. Granite and slate rubble walls with granite dressings, tower is constructed of coursed dressed granite blocks of irregular sizes. Medieval structure enhanced by the remarkable survival of a large number of wall paintings. The church suffers from water ingress and there is some structural movement at the east end.

Contact: Matthew Knight 01179 750675



© Historic England Archive

SITE NAME:	Church of All Saints, Dunterton
DESIGNATION:	Listed Place of Worship grade I
CONDITION:	Fair
PRIORITY CATEGORY:	C (C)
OWNER TYPE:	Religious organisation
LIST ENTRY NUMBER	1163476

Anglican parish church in remote location. Chantry to Tavistock Priory until 1460. Early to mid C14 origins. Chancel, nave, north aisle, south porch and dominant west tower. Coursed stone with moulded plinth and strings and ashlar tower. Condition satisfactory at present but at risk of closure. 2023 - 'Friends of' group has been formed to help avoid risk of closure but is in its infancy.

Contact: Matthew Knight 01179 750675



© Historic England Archive

SITE NAME:	Church of St German, Germansweek
DESIGNATION:	Listed Place of Worship grade II*, CA
CONDITION:	Fair
PRIORITY CATEGORY:	C (C)
OWNER TYPE:	Religious organisation
LIST ENTRY NUMBER:	1105609

Parish Church. Low unbuttressed tower is probably C13 fabric with C14 nave, chancel, south transept, and north aisle added in the early C16 and later chapel, and south porch. Restored in 1870 and 1875. Granite and local volcanic stone rubble walls, roughly coursed on the tower. Slate roofs with copings to gable ends. General condition satisfactory but damp, and future of the church is uncertain.

Contact: Matthew Knight 01179 750675



© Historic England

	Market Street, Hatherleigh
DESIGNATION:	Listed Place of Worship grade I, CA
CONDITION:	Poor
PRIORITY CATEGORY:	C (C)
OWNER TYPE:	Religious organisation
LIST ENTRY NUMBER:	1105250

Church of St John the Baptist,

Parish church. Late C15 and early C16, restored in 1884. Stone rubble walls, roughly coursed. Gable ended slate roof. Wood shingle spire to tower. Plan: nave, north and south aisles, north transept, three-stage west tower with spire and south porch. Noted for retaining much of its medieval fabric with an impressive interior. The tower masonry in particular is fractured and bulging and in poor condition. Repair and repointing of the eastern gables and gable parapets is also required together with repair of the rood stair roof, and rainwater goods.

Contact: Matthew Knight 01179 750675

PRIORITY CATEGORIES

- A Immediate risk of further rapid deterioration or loss of fabric; no
- solution agreed.

 B Immediate risk of further rapid deterioration or loss of fabric; solution agreed but not yet implemented.
- C Slow decay; no solution agreed.
- Slow decay; solution agreed but F not yet implemented.

 Lindar repair or in fair to good.
- Under repair or in fair to good repair, but no user identified; or under threat of vacancy with no obvious new user (applicable only to buildings capable of beneficial use).
- Repair scheme in progress and (where applicable) end use or user identified; or functionally redundant buildings with new use agreed but not yet implemented.

Last year's priority category is shown in brackets (otherwise, New Entry is noted).



SITE NAME:	Church of Holy Cross, Highampton
DESIGNATION:	Listed Place of Worship grade II*
CONDITION:	Poor
PRIORITY CATEGORY:	A (A)
OWNER TYPE:	Religious organisation
LIST ENTRY NUMBER:	1165844

Parish church. C12 origins with a late C15 tower and the rest of the church rebuilt in 1837. Restored in 1876. The church suffers from water ingress and damp possibly associated with its very exposed position. The tower walls are damp. Active insect infestation to ceiling timber ribs. Roof structure unstable in storms and some roof slates cracked and missing. North west window buckled and missing glass.

Contact: Matthew Knight 01179 750675

© Historic England



SITE NAME:	Church of St Mary, Walkhampton, West Devon
DESIGNATION:	Listed Place of Worship grade I, CA
CONDITION:	Poor
PRIORITY CATEGORY:	C (C)
OWNER TYPE:	Religious organisation
LIST ENTRY NUMBER:	1105371

Church in an elevated position on the edge of Dartmoor about a mile outside the village. Largely C14 but may be pre-conquest in foundation. Aisle and tower added in the C15. Local rubble with granite dressings. Cornish slate roofs. Tower is wet with large amounts of vegetation growth. Valley gutter and rainwater goods in need of work.

LIST ENTRY NUMBER: | 10537 | Contact: Matthew Knight 01179 750675

SITE NAME:	Gawton arsenic mine and flue, Bere Ferrers / Gulw	vorthy	
DESIGNATION:	Scheduled Monument, WHS	LIST ENTRY NUMBER:	1002667
CONDITION:	Extensive significant problems	TREND:	Declining
PRINCIPAL VULNERABILITY:	Vehicle damage/erosion - extensive	NEW ENTRY?:	No
OWNER TYPE:	Private, multiple owners	CONTACT:	Nick Russell 0117 975 0671
SITE NAME:	Iron Age defended settlement in Dunterue Wood,	570 metres south	of Castle Head, Dunterton
DESIGNATION:	Scheduled Monument, RPG grade I	LIST ENTRY NUMBER:	1020273
CONDITION:	Generally satisfactory but with significant localised problems	TREND:	Stable
PRINCIPAL VULNERABILITY:	Scrub/tree growth	NEW ENTRY?:	No
OWNER TYPE:	Commercial company	CONTACT:	Andy Crabb 01626 832093
SITE NAME:	Bowl barrow 375 metres north east of Higher Ewo	orthy, Germanswee	k
SITE NAME: DESIGNATION:	Bowl barrow 375 metres north east of Higher Ewo	orthy, Germanswee	k 1020084
	· · · · · · · · · · · · · · · · · · ·	•	
DESIGNATION:	Scheduled Monument Generally satisfactory but with significant localised	LIST ENTRY NUMBER:	1020084
DESIGNATION: CONDITION:	Scheduled Monument Generally satisfactory but with significant localised problems	LIST ENTRY NUMBER: TREND:	1020084 Declining
DESIGNATION: CONDITION: PRINCIPAL VULNERABILITY:	Scheduled Monument Generally satisfactory but with significant localised problems Arable ploughing	LIST ENTRY NUMBER: TREND: NEW ENTRY?: CONTACT:	1020084 Declining No
DESIGNATION: CONDITION: PRINCIPAL VULNERABILITY: OWNER TYPE:	Scheduled Monument Generally satisfactory but with significant localised problems Arable ploughing Private	LIST ENTRY NUMBER: TREND: NEW ENTRY?: CONTACT:	1020084 Declining No
DESIGNATION: CONDITION: PRINCIPAL VULNERABILITY: OWNER TYPE: SITE NAME:	Scheduled Monument Generally satisfactory but with significant localised problems Arable ploughing Private Bowl barrow 620 metres north of Higher Eworthy	LIST ENTRY NUMBER: TREND: NEW ENTRY?: CONTACT: , Germansweek	Declining No Andy Crabb 01626 832093
DESIGNATION: CONDITION: PRINCIPAL VULNERABILITY: OWNER TYPE: SITE NAME: DESIGNATION:	Scheduled Monument Generally satisfactory but with significant localised problems Arable ploughing Private Bowl barrow 620 metres north of Higher Eworthy Scheduled Monument Generally unsatisfactory with major localised	LIST ENTRY NUMBER: TREND: NEW ENTRY?: CONTACT: , Germansweek LIST ENTRY NUMBER:	1020084 Declining No Andy Crabb 01626 832093

PRIORITY CATEGORIES

- A Immediate risk of further rapid deterioration or loss of fabric; no solution agreed.
- solution agreed.

 B Immediate risk of further rapid deterioration or loss of fabric; solution agreed but not yet implemented.
- C Slow decay; no solution agreed.
- Slow decay; solution agreed but F not yet implemented.

 F. Under repair or in fair to good.
- Under repair or in fair to good repair, but no user identified; or under threat of vacancy with no obvious new user (applicable only to buildings capable of beneficial use).
- Repair scheme in progress and (where applicable) end use or user identified; or functionally redundant buildings with new use agreed but not yet implemented.

Last year's priority category is shown in brackets (otherwise, New Entry is noted).

ABBREVIATIONS

CA Conservation Area
LB Listed Building
LPA Local Planning Authority
NP National Park
RPG Registered Park and Garden
SM Scheduled Monument
UA Unitary Authority
WHS World Heritage Site

SITE NAME:	Morwellham Quay: transport infrastructure, part o Gulworthy	f the water contro	I system and a manganese mill,
DESIGNATION:	Scheduled Monument, 3 LBs, WHS	LIST ENTRY NUMBER:	1021461
CONDITION:	Generally satisfactory but with significant localised problems	TREND:	Stable
PRINCIPAL VULNERABILITY:	Development requiring planning permission	NEW ENTRY?:	No
OWNER TYPE:	Mixed, multiple owners	CONTACT:	Andy Crabb 01626 832093
SITE NAME:	Round barrow cemetery and beacon at Heathfield, / Brentor	650 metres west o	of Moorlands, Lamerton / Milton Abbo
DESIGNATION:	Scheduled Monument	LIST ENTRY NUMBER:	1020075
CONDITION:	Generally unsatisfactory with major localised problems	TREND:	Declining
PRINCIPAL VULNERABILITY:	Plant growth	NEW ENTRY?:	No
OWNER TYPE:	Private, multiple owners	CONTACT:	Andy Crabb 01626 832093
SITE NAME:	Roman forts, marching camps and associated monu	ıments, North Taw	rton
DESIGNATION:	Scheduled Monument	LIST ENTRY NUMBER:	1021151
CONDITION:	Generally satisfactory but with significant localised problems	TREND:	Declining
PRINCIPAL VULNERABILITY:	Arable ploughing	NEW ENTRY?:	No
OWNER TYPE:	Private, multiple owners	CONTACT:	Andy Crabb 01626 832093
SITE NAME:	Two bowl barrows 200 metres north east of New	land Cross, North	Tawton
DESIGNATION:	Scheduled Monument	LIST ENTRY NUMBER:	1017131
CONDITION:	Extensive significant problems	TREND:	Declining
PRINCIPAL VULNERABILITY:	Arable ploughing	NEW ENTRY?:	No
OWNER TYPE:	Private	CONTACT:	Andy Crabb 01626 832093
SITE NAME:	Guide post at Place Cross, Okehampton Hamlets		
DESIGNATION:	Scheduled Monument	LIST ENTRY NUMBER:	1020069
CONDITION:	Extensive significant problems	TREND:	Declining
PRINCIPAL VULNERABILITY:	Other	NEW ENTRY?:	No
OWNER TYPE:	Local authority	CONTACT:	Andy Crabb 01626 832093
SITE NAME:	Inscribed stones in vicarage garden, Tavistock		
DESIGNATION:	Scheduled Monument, CA, WHS	LIST ENTRY NUMBER:	1003871
CONDITION:	Generally unsatisfactory with major localised problems	TREND:	Declining
	Di	NIEWA (EN IEDA)	N.L.
PRINCIPAL VULNERABILITY:	Plant growth - General	NEW ENTRY?:	No
PRINCIPAL VULNERABILITY: OWNER TYPE:	Plant growth - General Religious organisation	CONTACT:	Andy Crabb 01626 832093

- Immediate risk of further rapid deterioration or loss of fabric; no
- B Immediate risk of further rapid deterioration or loss of fabric; solution agreed but not yet implemented.

 C Slow decay; no solution agreed.

- D Slow decay; solution agreed but F not yet implemented.

 E Under repair or in fair to good repair, but no user identified; or under threat of vacancy with no obvious new user (applicable only to buildings capable of beneficial use) use).

Repair scheme in progress and (where applicable) end use or user identified; or functionally redundant buildings with new use agreed but not yet implemented.

NOTE Last year's priority category is shown in brackets (otherwise, New Entry is noted).

ABBREVIATIONS

DORSET (UA)



© Historic England

SITE NAME: The dovecote, malthouse, outer gatehouse and walling, gateway, granary and tithe barn, St Peter's Abbey, Abbotsbury Scheduled Monument and Listed DESIGNATION: Buildings - 5 grade I; 5 grade II*; 4 grade II, LB grade II, part in CA

OCCUPANCY: Vacant/not in use

PRIORITY CATEGORY: D (D)

LIST ENTRY NUMBER:

CONDITION:

OWNER TYPE: Mixed, multiple owners

Poor

1015693 and 1305224; 1118743; 1305209; 1118706; 1118747; 1172244; 1118746; 1172220; 1324227; 1118741;

1118742; 1118744; 1118745;

1118748

This large scheduled site contains 12 individually listed buildings, six of which are in poor or very bad condition. Several of the buildings were included in a 2013/14 condition survey to inform a future repair strategy. The published photo shows the dovecote, which is disused and unstable. It has potential for low-key use in conjunction with a visitor attraction centred on the nearby Tithe Barn complex. In 2018/19, Historic England Repair Grants helped to fund project development work on the Tithe Barn and also works to the Granary.

Contact: Daniel Bashford 07824 103102



© Historic England

SITE NAME:	Parnham House, Beaminster
DESIGNATION:	Listed Building grade I, RPG grade II*
CONDITION:	Very bad
OCCUPANCY:	Part occupied/part in use
PRIORITY CATEGORY:	A (A)
OWNER TYPE:	Private
LIST ENTRY NUMBER:	1221178

Picturesque C16 country house, altered in 1810 by Nash and remodelled in early C20. Following a catastrophic fire in 2017 the roof and internal structure were largely destroyed leaving the external shell in a very fragile state, most of it unprotected. Plans to use Parnham as a hospitality venue have been under discussion since 2020. Applications for related new development have been approved and a phased repair approach commenced on the house with repairs undertaken to the west wing and started on the north stables in November 2021. A comprehensive repair and reuse scheme is still awaited.

Contact: Jenny Chesher 0117 975 0686



© Historic England

SITE NAME:	Messrs Norman goods warehouse, Station Road, West Bay, Bridport
DESIGNATION:	Listed Building grade II*, CA
CONDITION:	Fair
OCCUPANCY:	Part occupied/part in use
PRIORITY CATEGORY:	E (E)
OWNER TYPE:	Private
LIST ENTRY NUMBER:	1228722

C18, possibly older. Former bonded stores. The yard is being used as an antiques/pop-up market. Discussions between Dorset Council, the head lessee and Historic England regarding the repair of the listed building and use of the site stalled. In March 2021, a listed building consent application for retrospective works to provide access to the upper floors was refused by Dorset Council on the basis that it has caused harm to the listed building.

Contact: Eve Van Der Steen 01179750685



© Historic England

SITE NAME:	North Lodges, Lulworth Castle, Coombe Keynes
designation:	Scheduled Monument and Listed Building grade II*, part in RPG grade II, part in CA
CONDITION:	Poor
OCCUPANCY:	Vacant/not in use
PRIORITY CATEGORY:	C (C)
OWNER TYPE:	Private

1016685 and 1323333

Ornamental gate lodges and gateway to Lulworth Castle, 1785. The lodges and gates are stable but the flank walls and mock-fortifications are in poor condition. The estate is exploring possible funding for the repair of the lodges. It is hoped that with the Estate's newly appointed architect working on nearby Bindon, that the Estate's direct labour will be able to carry out repairs to the walls. They are currently successfully repairing outer walls.

Contact: Sasha Chapman 0117 975 1338

PRIORITY CATEGORIES

- Immediate risk of further rapid deterioration or loss of fabric; no
- solution agreed. Immediate risk of further rapid deterioration or loss of fabric: solution agreed but not yet implemented.
- Slow decay; no solution agreed.
- Slow decay; solution agreed but F not yet implemented.

LIST ENTRY NUMBER:

- Under repair or in fair to good repair, but no user identified; or under threat of vacancy with no obvious new user (applicable only to buildings capable of beneficial
- Repair scheme in progress and (where applicable) end use or user identified; or functionally redundant buildings with new use agreed but not yet implemented.

Last year's priority category is shown in brackets (otherwise, New Entry is noted).




SITE NAME: Marshwood Castle, Marshwood Scheduled Monument and Listed DESIGNATION: Building grade II*, LB grade II CONDITION: Poor N/A OCCUPANCY: PRIORITY CATEGORY: C (C) OWNER TYPE: Private

The site comprises a rectangular earthwork enclosure with a moat (partly filled). There are substantial remains of the internal ramparts and the motte. These masonry structures require consolidation and careful on-going management. The masonry is precarious and currently being eroded by both stock and vegetation.

© Historic England

LIST ENTRY NUMBER: 1002836 and 1324105 Contact: Daniel Bashford 07824 103102



SITE NAME:	Abbey Church of St Mary, St Sansom and St Branwalader, Milton Abbas
DESIGNATION:	Listed Building grade I, RPG grade II*, CA
CONDITION:	Fair
OCCUPANCY:	Occupied/in use
PRIORITY CATEGORY:	E (E)
OWNER TYPE:	Religious organisation

Formerly church of a Benedictine abbey now used as a school chapel. Mainly C14, upper part of tower and north transept C15. Restored c1790 by J Wyatt and 1865 by Sir Gilbert Scott. Walls of stone and flint with ashlar dressings. Nave and aisles were not rebuilt after fire in C14. Repairs to roofs, windows, floors and drainage has been completed with Viridor funding. Transept roofs and tower louvres remain vulnerable.

© Historic England

LIST ENTRY NUMBER: 1304822 Contact: Sarah Ball 0117 975 0666



SITE NAME:	Icehouse at Ringstead, 660 metres south west of Pit House, Osmington
DESIGNATION:	Scheduled Monument
CONDITION:	Very bad
OCCUPANCY:	Vacant/not in use
PRIORITY CATEGORY:	C (C)
OVA (N IED TVDE	District

A small C19 icehouse, built to serve the needs of the local fishing community. It is now in unmanaged woodland, with trees and ivy growing over it. The roots will have weakened the roof and there is a high risk of damage from falling trees.

© Historic England

OWNER TYPE: Private LIST ENTRY NUMBER: 1020358

Contact: Daniel Bashford 07824 103102



© Historic England Archive

SITE NAME:	Rufus Castle, Church Ope Road, Easton, Portland
DESIGNATION:	Scheduled Monument and Listed Buildings - I grade I; I grade II*, LB grade II, CA, WHS
CONDITION:	Poor
OCCUPANCY:	N/A
PRIORITY CATEGORY:	C (C)
OWNER TYPE:	Private

Present structure probably late C15, on site of earlier building captured in 1142 by Earl Robert of Gloucester. Ruinous and in need of conservative repair and consolidation. Scheme of repair and urgent works carried out in 2010 with Historic England grant although more work is still needed. The monument also includes the ruins of a C12 grade II* church, St Andrews, believed to stand on the site of an earlier Saxon church. Works to clear vegetation and consolidated masonry to St Andrew's were completed in 2022 with Historic England funding.

Private LIST ENTRY NUMBER: 1002698 and 1280727; 1205384

Contact: Sarah Ball 0117 975 0666



© Historic England Archive

SITE NAME:	Church of St Peter, Grove Road, Grove, Portland
DESIGNATION:	Listed Building grade II*, CA
CONDITION:	Poor
OCCUPANCY:	Vacant/not in use
PRIORITY CATEGORY:	C (C)
OWNER TYPE:	Private
LIST ENTRY NUMBER:	1205607

Former Church of England church in robust Romanesque style, erected in 1872. Designed by Major General Edmund du Cane, built by convict labour from Portland's prison and later transferred to the parish. No longer used for worship and in poor condition. Relatively complete interior of interest as an undivided space and with robust contemporary fittings. Local Authority considering taking action against owner.

Contact: Eve Van Der Steen 01179750685

PRIORITY CATEGORIES

- Immediate risk of further rapid deterioration or loss of fabric; no
- solution agreed. Immediate risk of further rapid deterioration or loss of fabric: solution agreed but not yet implemented.
- Slow decay; no solution agreed.
- Slow decay; solution agreed but F not yet implemented.
- Under repair or in fair to good repair, but no user identified; or under threat of vacancy with no obvious new user (applicable only to buildings capable of beneficial
- Repair scheme in progress and (where applicable) end use or user identified; or functionally redundant buildings with new use agreed but not yet implemented.

Last year's priority category is shown in brackets (otherwise. New Entry is noted).

LIST ENTRY NUMBER:

LIST ENTRY NUMBER:

LIST ENTRY NUMBER:

	moon				
					n)
					1
			f		
K		#		 L H	1.10

© Historic England Archive

SITE NAME:	Sherborne House, Newland, Sherborne
DESIGNATION:	Listed Building grade I, CA
CONDITION:	Fair
OCCUPANCY:	Vacant/not in use
PRIORITY CATEGORY:	F(E)
OWNER TYPE:	Charity (heritage)

Charity (heritage)

1110694

Grand town house of c1720 with earlier elements, formerly a school last used in the 1990s. Fine internal features include a grand stairhall decorated with Thornhill wall paintings. External repairs undertaken in 2012 were funded by development of part of the rear garden but the interior of the house remained unrestored. Following acquisition by a charitable trust in 2018 and extensive preapplication discussions, approval was granted in 2021 for its reuse and development as an arts and community centre. Work to the house is now nearing completion and the development to its rear is well advanced

Contact: Jenny Chesher 0117 975 0686



© Historic England

SITE NAME:	Sturminster Newton Castle, Sturminster Newton
DESIGNATION:	Scheduled Monument and Listed Building grade II*, CA
CONDITION:	Very bad
OCCUPANCY:	N/A
PRIORITY CATEGORY:	A (A)
OWNER TYPE:	Private

Ruins of C14 stone built manor house within Sturminster Newton Castle, a probable Iron Age promontory fort overlooking the River Stour. Upstanding remains are in a very precarious position and a considerable amount of consolidation work is urgently required to avoid significant areas of collapse. Historic England architectural survey team has recorded the structure. The site is up for sale and we hope to engage in discussions with the new owner as soon as possible to discuss the most urgent works.

Contact: Daniel Bashford 07824 103102

Contact: Sarah Ball 0117 975 0666



© Historic England

SITE NAME:	Tithe Barn, Church Lane, Sydling St. Nicholas
DESIGNATION:	Scheduled Monument and Listed Building grade II*, part in CA
CONDITION:	Very bad
OCCUPANCY:	Vacant/not in use
PRIORITY CATEGORY:	A (A)
OWNER TYPE:	Private

1003209 and 1119426

1002719 and 1324461

Impressive C16 barn. It has an interesting constructional history and is part of an important complex of historic buildings. Its gradual deterioration has recently shown signs of accelerating with the loss of an area of roof covering. Progress on finding a suitable use has stalled and part of the protective roof covering has become dislodged.



© Historic England

SITE NAME:	Barn and outbuilding range, Tarrant Abbey Farm, Tarrant Crawford
DESIGNATION:	Scheduled Monument and Listed Building grade II*
CONDITION:	Very bad
OCCUPANCY:	N/A
PRIORITY CATEGORY:	C (C)

C15 barn with C18 outbuildings and alterations. No longer in agricultural use. Works have been undertaken to support the structure but deterioration is on-going and part of the roof has collapsed.



Contact: Daniel Bashford 07824 103102



© Historic England

SITE NAME:	Stable Block immediately south east of Little Toller Farm, Toller Fratrum
DESIGNATION:	Listed Building grade II*
CONDITION:	Very bad
OCCUPANCY:	Vacant/not in use
PRIORITY CATEGORY:	C (C)
OWNER TYPE:	Private
LIST ENTRY NUMBER:	1228876

currently disused. The thatch is in a very degraded state leading to partial collapse of the roof and rear wall structure at the end of 2011. The stable building has been scaffolded with a temporary roof structure but it is not longer protecting the collapsed historic fabric. The long term repair of the structure needs to be explored along with possible funding sources.

Mid C16 stable building, forming part of a working farm but

Contact: Sarah Ball 0117 975 0666

PRIORITY CATEGORIES

- Immediate risk of further rapid deterioration or loss of fabric; no
- solution agreed. Immediate risk of further rapid deterioration or loss of fabric; solution agreed but not yet implemented.
- Slow decay; no solution agreed.
- Slow decay; solution agreed but F not yet implemented.
- Under repair or in fair to good repair, but no user identified; or under threat of vacancy with no obvious new user (applicable only to buildings capable of beneficial
- Repair scheme in progress and (where applicable) end use or user identified; or functionally redundant buildings with new use agreed but not yet implemented.

Last year's priority category is shown in brackets (otherwise. New Entry is noted).



© Historic England

Royal Naval Cordite Factory at SITE NAME: Holton Heath, Wareham St. Martin Scheduled Monument, LB grade DESIGNATION: CONDITION: Very bad OCCUPANCY: Vacant/not in use

A(A)

OWNER TYPE: Mixed, multiple owners

LIST ENTRY NUMBER: 1019151

PRIORITY CATEGORY:

LIST ENTRY NUMBER:

LIST ENTRY NUMBER:

The cordite factory was built in 1916, and continued to produce explosives until 1945. It covers a large area of land, with lots of small workshops surrounded by earth banks, to contain any accidental blasts. A large number of individual buildings and structures still remain, now in varying degrees of collapse, and a programme of works to identify and repair the most significant of these is urgently needed. Much of the site is within a nature reserve and only open to the public by prior arrangement. The area included in the scheduling was extended in 2016.

Contact: Daniel Bashford 07824 103102



© Historic England

SITE NAME: Maiden Street Methodist Church, Maiden Street, Weymouth, Weymouth DESIGNATION: Listed Building grade II*, CA CONDITION: Very bad OCCUPANCY: Vacant/not in use PRIORITY CATEGORY: D (D) OWNER TYPE: Private

1142294

Former Methodist church. Fire in January 2002 left the church a gutted, roofless ruin. Subsequent health and safety works completely cleared the interior. Consent was granted in 2007 but not implemented for conversion/ reconstruction to mixed residential and commercial use. The site changed hands in 2016. In November 2019, planning permission and listed building consent applications for residential conversion/reconstruction were granted, but works have not commenced as of May 2022.

Contact: Eve Van Der Steen 01179750685



© Historic England

SITE NAME: Sandsfoot Castle, Weymouth, Weymouth Scheduled Monument and Listed Building grade II*, WHS Fair N/A C (C) Local authority

Due to coastal erosion, the site is in imminent danger of collapse



© Historic England

DESIGNATION: CONDITION: OCCUPANCY: PRIORITY CATEGORY: OWNER TYPE: LIST ENTRY NUMBER: 1020062 and 1096763

Contact: John Ette 0117 975 0687

SITE NAME: Higher Abbott's Wootton Farmhouse, Abbott's Wootton Lane, Whitchurch Canonicorum DESIGNATION: Listed Building grade II* CONDITION: Fair OCCUPANCY: Vacant/not in use PRIORITY CATEGORY: C(C)OWNER TYPE: Private

Former monastic site, now farmhouse. Following sale in 2017, significant unauthorised works were undertaken internally. There was a partial collapse of the historic ceiling at first floor level and cracks were visible on the east gable. Following lengthy discussions with the owner's architect, contractor and Dorset Council, works to reverse the inappropriate unauthorised work and repair the building were underway in late 2020.

Contact: Eve Van Der Steen 01179750685 1216622



© Historic England

SITE NAME: Grotto 250 metres south east of St Giles House, Wimborne St. Giles Listed Building grade II*, RPG DESIGNATION: grade II* CONDITION: Poor OCCUPANCY: N/A PRIORITY CATEGORY: E (E) OWNER TYPE: Private

1120131

Grotto c1751-53, located 250 metres to the south east of the house, at the east end of a winding channel of water running towards the lake. One of several garden buildings situated in the C17 and C18 landscape. The Grotto was subject to a major programme of repair during 2014, under a Natural England Stewardship scheme. External consolidation and much of the internal shell decoration reinstated. A further and final phase of repair to the structural vaults which are largely below water level, is needed.

Contact: Sarah Ball 0117 975 0666

PRIORITY CATEGORIES

- Immediate risk of further rapid deterioration or loss of fabric; no
- solution agreed. Immediate risk of further rapid deterioration or loss of fabric: solution agreed but not yet implemented.
- Slow decay; no solution agreed.
- Slow decay; solution agreed but not yet implemented.

LIST ENTRY NUMBER:

- Under repair or in fair to good repair, but no user identified; or under threat of vacancy with no obvious new user (applicable only to buildings capable of beneficial
- Repair scheme in progress and (where applicable) end use or user identified; or functionally redundant buildings with new use agreed but not yet implemented.

Last year's priority category is shown in brackets (otherwise, New Entry is noted).



© Historic England

SITE NAME:	Manor Farm barn, Winterborne Clenston
DESIGNATION:	Listed Building grade I
CONDITION:	Very bad
OCCUPANCY:	N/A
PRIORITY CATEGORY:	A (C)
OWNER TYPE:	Mixed, multiple owners

1110166

LIST ENTRY NUMBER:

Huge late C16 tithe barn part used for storage. The hammerbeam roof may have been reused from a monastic building at Milton Abbey. Partial roof collapse resulted in Historic England funding the erection of scaffolding as a temporary roof support. These repair works were completed in 2008, but there has been no further progress and the building is now rapidly deteriorating with many of the roof tiles missing and large holes visible in the roof.

Contact: Sarah Ball 0117 975 0666



© Historic England

SITE NAME:	Bindon Abbey (site), Wool
DESIGNATION:	Scheduled Monument, LB grade I
CONDITION:	Fair
OCCUPANCY:	N/A
PRIORITY CATEGORY:	E (E)
OWNER TYPE:	Private
LIST ENTRY NUMBER:	1002703

Bindon Abbey was founded as a Cistercian monastic house in 1172 and converted to a fine house in 1539 following the Dissolution. Much of the building was burnt down during the English Civil War but some of the structure survives as a standing ruin of up to seven metres high. The masonry was very precarious, with several recent falls of stone, and supported by scaffolding. In 2018, the estate received a repair grant from Historic England and most of the main repairs are complete. Still some ivy removal and consolidation needed elsewhere on the site, but progressing well.

Contact: Daniel Bashford 07824 103102



© Marcus Chantrey, Benjamin Beauchamp Architects

SITE NAME:	Church of St Peter and St Paul, Market Place, Blandford Forum
DESIGNATION:	Listed Place of Worship grade I, CA
CONDITION:	Poor
PRIORITY CATEGORY:	F (F)
OWNER TYPE:	Religious organisation
LIST ENTRY NUMBER:	1251913

This church is a prime example of Georgian church architecture outside London. It was rebuilt after a fire between 1732 and 1739 to designs by John and William Bastard. The external stonework is in poor condition and there has been water ingress to the interior causing damage to the plaster work. A Development grant was awarded by the National Lottery Heritage Fund in January 2019 for repairs works to nave roof, parapet gutters, high level masonry and internal plasterwork. Repair work completed in Autumn 2022.

Contact: Sarah Ball 0117 975 0666



© Historic England

SITE NAME:	Church of St John, The Harbour, West Bay, Bridport
DESIGNATION:	Listed Place of Worship grade II, CA
CONDITION:	Fair
PRIORITY CATEGORY:	D (D)
OWNER TYPE:	Religious organisation
LIST ENTRY NUMBER:	1279418

This 1930s Arts and Crafts church is a simple, low building on the quayside, built to serve the local fishing community. Since it was added to the Heritage at Risk register in 2014, the congregation have made very good progress. Although there are still some areas of damp, and the leaded windows are leaking, the roofs have been repaired and the building is beginning to dry out. Some further work is needed but it is improving.

Contact: Daniel Bashford 07824 103102



© Marcus Chantrey, Benjamin Beauchamp Architects

SITE NAME:	Church of St Andrew, The Street, Charmouth
DESIGNATION:	Listed Place of Worship grade II, CA
CONDITION:	Poor
PRIORITY CATEGORY:	F (F)
OWNER TYPE:	Religious organisation
LIST ENTRY NUMBER:	1215162

Parish church. Entirely rebuilt 1836-8, by Charles Fowler in Gothic Revival style. Forest marble plinth, chert rubble walls with "long-and-short style" stone dressings. Window dressings of Beer stone. Boscastle slate roofs; nave has tiled ridge. Tower and church walls are cement pointed which is failing causing water ingress. Unsuccessful in attempts to secure funding from National Lottery Heritage Fund. Porch re-roofed in 2019. Works to repair stonework and repoint walls of nave and aisles completed in 2022 . Tower stonework remains vulnerable.

Contact: Sarah Ball 0117 975 0666

PRIORITY CATEGORIES

- A Immediate risk of further rapid deterioration or loss of fabric; no solution agreed.
- solution agreed.

 B Immediate risk of further rapid deterioration or loss of fabric; solution agreed but not yet implemented.
- C Slow decay; no solution agreed.
- D Slow decay; solution agreed but F not yet implemented.

 F. Under repair or in fair to good.
- E Under repair or in fair to good repair, but no user identified; or under threat of vacancy with no obvious new user (applicable only to buildings capable of beneficial use).
- Repair scheme in progress and (where applicable) end use or user identified; or functionally redundant buildings with new use agreed but not yet implemented.

Last year's priority category is shown in brackets (otherwise, New Entry is noted).

SITE NAME:	Abbotsbury Castle (camp), Abbotsbury			
DESIGNATION:	Scheduled Monument	LIST ENTRY NUMBER:	1002710	
CONDITION:	Generally satisfactory but with significant localised problems	TREND:	Declining	
PRINCIPAL VULNERABILITY:	Visitor erosion - extensive	NEW ENTRY?:	No	
OWNER TYPE:	Private	CONTACT:	Sasha Chapman 0117 975 1338	
SITE NAME:	Round barrow 230 yards (210 metres) east of Wh	ite Hill Plantation, A	Abbotsbury	
DESIGNATION:	Scheduled Monument	LIST ENTRY NUMBER:	1002824	
CONDITION:	Extensive significant problems	TREND:	Declining	
PRINCIPAL VULNERABILITY:	Arable ploughing	NEW ENTRY?:	No	
OWNER TYPE:	Private	CONTACT:	Sasha Chapman 0117 975 1338	
SITE NAME:	Bowl barrow in Piddle Wood, 530 metres north e	ast of Gate Barn, A	ffpuddle and Turnerspuddle	
DESIGNATION:	Scheduled Monument	LIST ENTRY NUMBER:	1015901	
CONDITION:	Extensive significant problems	TREND:	Declining	
PRINCIPAL VULNERABILITY:	Forestry	NEW ENTRY?:	No	
OWNER TYPE:	Commercial company	CONTACT:	Daniel Bashford 07824 103102	
SITE NAME:	The Double Barrow, a bowl barrow in Kite Hill Plantation 250 metres south east of Roger's Hill Cottages Affpuddle and Turnerspuddle			
DESIGNATION:	Scheduled Monument	LIST ENTRY NUMBER:	1015900	
CONDITION:	Generally satisfactory but with minor localised problems	TREND:	Improving	
PRINCIPAL VULNERABILITY:	Scrub/tree growth	NEW ENTRY?:	No	
OWNER TYPE:	Commercial company	CONTACT:	Daniel Bashford 07824 103102	
SITE NAME:	Length of deer park bank and ditch at Alderholt, A	lderholt		
DESIGNATION:	Scheduled Monument	LIST ENTRY NUMBER:	1002394	
CONDITION:	Generally unsatisfactory with major localised problems	TREND:	Declining	
PRINCIPAL VULNERABILITY:	Animal burrowing - extensive	NEW ENTRY?:	No	
OWNER TYPE:	Mixed, multiple owners	CONTACT:	Daniel Bashford 07824 103102	
SITE NAME:	Bowl barrow on Worgret Heath, 320 metres nort	h west of High Tor	, Arne	
DESIGNATION:	Scheduled Monument	LIST ENTRY NUMBER:	1018190	
CONDITION:	Extensive significant problems	TREND:	Declining	
PRINCIPAL VULNERABILITY:	Animal burrowing - extensive	NEW ENTRY?:	No	
OWNER TYPE:	Private	CONTACT:	Daniel Bashford 07824 103102	
SITE NAME:	Bowl barrow on Beaminster Down 530 metres so	uth east of East Axi	noller Farm, Beaminster	
DESIGNATION:	Scheduled Monument	LIST ENTRY NUMBER:	1015049	
CONDITION:	Generally unsatisfactory with major localised problems	TREND:	Declining	
PRINCIPAL VULNERABILITY:	Arable clipping	NEW ENTRY?:	No	
OWNER TYPE:	Mixed, multiple owners	CONTACT:	Daniel Bashford 07824 103102	

- Immediate risk of further rapid deterioration or loss of fabric; no
- B Immediate risk of further rapid deterioration or loss of fabric; solution agreed but not yet implemented.

 C Slow decay; no solution agreed.

- D Slow decay; solution agreed but F not yet implemented.

 E Under repair or in fair to good repair, but no user identified; or under threat of vacancy with no obvious new user (applicable only to buildings capable of beneficial use) use).

Repair scheme in progress and (where applicable) end use or user identified; or functionally redundant buildings with new use agreed but not yet implemented.

NOTE Last year's priority category is shown in brackets (otherwise, New Entry is noted).

ABBREVIATIONS

SITE NAME:	Bowl barrow on Beaminster Down 770 metres in	north east of Higher I	Meerhay Farm, Beaminster	
DESIGNATION:	Scheduled Monument	LIST ENTRY NUMBER:	1015050	
CONDITION:	Generally unsatisfactory with major localised problems	TREND:	Declining	
PRINCIPAL VULNERABILITY:	Arable clipping	NEW ENTRY?:	No	
OWNER TYPE:	Mixed, multiple owners	CONTACT:	Daniel Bashford 07824 103102	
SITE NAME:	Bell barrow on Blackhill Clump 470 metres nort	h of Mintern's Ferry,	Bere Regis	
DESIGNATION:	Scheduled Monument	LIST ENTRY NUMBER:	1015899	
CONDITION:	Generally unsatisfactory with major localised problems	TREND:	Declining	
PRINCIPAL VULNERABILITY:	Forestry	NEW ENTRY?:	No	
OWNER TYPE:	Private, multiple owners	CONTACT:	Daniel Bashford 07824 103102	
SITE NAME:	Bowl barrow 515 metres south of the southern	extent of Horse Clos	e Plantation, Bere Regis	
DESIGNATION:	Scheduled Monument	LIST ENTRY NUMBER:	1015386	
CONDITION:	Extensive significant problems	TREND:	Declining	
PRINCIPAL VULNERABILITY:	Arable ploughing	NEW ENTRY?:	No	
OWNER TYPE:	Private	CONTACT:	Daniel Bashford 07824 103102	
SITE NAME:	Bowl barrow 590 metres north east of Bere Down Farm, Bere Regis			
DESIGNATION:	Scheduled Monument	LIST ENTRY NUMBER:	1015378	
CONDITION:	Extensive significant problems	TREND:	Declining	
PRINCIPAL VULNERABILITY:	Arable ploughing	NEW ENTRY?:	No	
OWNER TYPE:	Private	CONTACT:	Daniel Bashford 07824 103102	
SITE NAME:	Bowl barrow 790 metres north east of Haywards Farm, Bere Regis			
DESIGNATION:	Scheduled Monument	LIST ENTRY NUMBER:	1015330	
CONDITION:	Extensive significant problems	TREND:	Declining	
PRINCIPAL VULNERABILITY:	Arable ploughing	NEW ENTRY?:	No	
OWNER TYPE:	Private	CONTACT:	Daniel Bashford 07824 103102	
SITE NAME:	Bowl barrow on Warren Heath, 350 metres sou	th west of Warren H	ouse, Bere Regis	
DESIGNATION:	Scheduled Monument	LIST ENTRY NUMBER:	1019367	
CONDITION:	Extensive significant problems	TREND:	Unknown	
PRINCIPAL VULNERABILITY:	Arable ploughing	NEW ENTRY?:	No	
OWNER TYPE:	Commercial company	CONTACT:	Daniel Bashford 07824 103102	
SITE NAME:	Long barrow on Bere Down, 1100 metres north	east of Roke Barn, B	ere Regis	
DESIGNATION:	Scheduled Monument	LIST ENTRY NUMBER:	1015329	
CONDITION:	Extensive significant problems	TREND:	Declining	
PRINCIPAL VULNERABILITY:	Arable ploughing	NEW ENTRY?:	No	
OWNER TYPE:	Private	CONTACT:	Daniel Bashford 07824 103102	
SITE NAME:	The End Barrow, a bowl barrow 320 metres sou	th west of White Ho	use, Bere Regis	
DESIGNATION:	Scheduled Monument	LIST ENTRY NUMBER:	1017462	
CONDITION:	Generally unsatisfactory with major localised problems	TREND:	Declining	
PRINCIPAL VULNERABILITY:	Arable clipping	NEW ENTRY?:	No	
OMANIED TYPE	Commercial company	CONTACT:	Daniel Bashford 07824 103102	
OWNER TYPE:	Commercial company		Daniel Basinoid 0702 i 103102	

- Immediate risk of further rapid deterioration or loss of fabric; no
- B Immediate risk of further rapid deterioration or loss of fabric; solution agreed but not yet implemented.

 C Slow decay; no solution agreed.

- D Slow decay; solution agreed but F not yet implemented.

 E Under repair or in fair to good repair, but no user identified; or under threat of vacancy with no obvious new user (applicable only to buildings capable of beneficial use) use).
 - Repair scheme in progress and (where applicable) end use or user identified; or functionally redundant buildings with new use agreed but not yet implemented.

NOTE Last year's priority category is shown in brackets (otherwise, New Entry is noted).

ABBREVIATIONS

SITE NAME:	Three bowl barrows 230 metres south west of Haywards Farm, Bere Regis		
DESIGNATION:	Scheduled Monument	LIST ENTRY NUMBER:	1015333
CONDITION:	Extensive significant problems	TREND:	Declining
PRINCIPAL VULNERABILITY:	Arable ploughing	NEW ENTRY?:	No
OWNER TYPE:	Private	CONTACT:	Daniel Bashford 07824 103102
SITE NAME:	Two bell barrows and a bowl barrow, 200 metr	es north east of Hayw	ards Farm, Bere Regis
DESIGNATION:	Scheduled Monument	LIST ENTRY NUMBER:	1015332
CONDITION:	Extensive significant problems	TREND:	Declining
PRINCIPAL VULNERABILITY:	Arable ploughing	NEW ENTRY?:	No
OWNER TYPE:	Private	CONTACT:	Daniel Bashford 07824 103102
SITE NAME:	Two bowl barrows both 350 metres north east	of Spring Garden Barı	n, Bere Regis
designation:	Scheduled Monument	LIST ENTRY NUMBER:	1015898
CONDITION:	Generally unsatisfactory with major localised problems	TREND:	Declining
PRINCIPAL VULNERABILITY:	Plant growth	NEW ENTRY?:	No
OWNER TYPE:	Private, multiple owners	CONTACT:	Daniel Bashford 07824 103102
SITE NAME:	Two bowl barrows on South Heath, 900 metres	SSE of The Bungalow	, Bere Regis
DESIGNATION:	Scheduled Monument	LIST ENTRY NUMBER:	1017694
CONDITION:	Generally unsatisfactory with major localised problems	TREND:	Declining
PRINCIPAL VULNERABILITY:	Scrub/tree growth	NEW ENTRY?:	No
OWNER TYPE:	Commercial company	CONTACT:	Daniel Bashford 07824 103102
SITE NAME:	Group of six bowl barrows, forming a round bar Turnerspuddle	row cemetery on Bla	ck Hill, Bere Regis / Affpuddle and
DESIGNATION:	Scheduled Monument	LIST ENTRY NUMBER:	1015897
CONDITION:	Generally unsatisfactory with major localised problems	TREND:	Declining
PRINCIPAL VULNERABILITY:	Plant growth	NEW ENTRY?:	No
OWNER TYPE:	Private, multiple owners	CONTACT:	Daniel Bashford 07824 103102
SITE NAME:	Bowl barrow 120 metres south of the southern Whitechurch	extent of Horse Clos	e Plantation, Bere Regis / Winterborr
DESIGNATION:	Scheduled Monument	LIST ENTRY NUMBER:	1015387
CONDITION:	Generally unsatisfactory with major localised problems	TREND:	Declining
PRINCIPAL VULNERABILITY:	Arable clipping	NEW ENTRY?:	No
OWNER TYPE:	Private	CONTACT:	Daniel Bashford 07824 103102
SITE NAME:	Roman villa south east of East Farm, Bradford A	bbas	
DESIGNATION:	Scheduled Monument	LIST ENTRY NUMBER:	1002414
CONDITION:	Generally unsatisfactory with major localised problems	TREND:	Declining
PRINCIPAL VULNERABILITY:	Arable ploughing	NEW ENTRY?:	No
	Educational (independent)		

- Immediate risk of further rapid deterioration or loss of fabric; no
- deterioration or loss of labric; is solution agreed. Immediate risk of further rapid deterioration or loss of fabric; solution agreed but not yet implemented.
- C Slow decay; no solution agreed.
- D Slow decay; solution agreed but F not yet implemented.

 E Under repair or in fair to good repair, but no user identified; or under threat of vacancy with no obvious new user (applicable only to buildings capable of beneficial use) use).

Repair scheme in progress and (where applicable) end use or user identified; or functionally redundant buildings with new use agreed but not yet implemented.

NOTE Last year's priority category is shown in brackets (otherwise, New Entry is noted).

ABBREVIATIONS

SITE NAME:	Bell barrow in Highfield Plantation and two bowl be Bradford Peverell	arrows immediately	y north west of Forty Acre Plantation
DESIGNATION:	Scheduled Monument	LIST ENTRY NUMBER:	1019415
CONDITION:	Generally unsatisfactory with major localised problems	TREND:	Declining
PRINCIPAL VULNERABILITY:	Arable ploughing	NEW ENTRY?:	No
OWNER TYPE:	Private	CONTACT:	Daniel Bashford 07824 103102
SITE NAME:	Group of barrows in Seven Barrow Plantation, Bra	dford Peverell	
designation:	Scheduled Monument	LIST ENTRY NUMBER:	1002812
CONDITION:	Generally unsatisfactory with major localised problems	TREND:	Declining
PRINCIPAL VULNERABILITY:	Animal burrowing - Badger - moderate	NEW ENTRY?:	No
OWNER TYPE:	Private	CONTACT:	Daniel Bashford 07824 103102
SITE NAME:	Long barrow and four bowl barrows 500 metres n	orth west of Whitf	ield Farm, Bradford Peverell
DESIGNATION:	Scheduled Monument	LIST ENTRY NUMBER:	1019416
CONDITION:	Extensive significant problems	TREND:	Declining
PRINCIPAL VULNERABILITY:	Arable ploughing	NEW ENTRY?:	No
OWNER TYPE:	Private	CONTACT:	Daniel Bashford 07824 103102
SITE NAME:	Two bowl barrows on Lord's Down 580 metres so	outh east of Crawth	horne Farm, Burleston
DESIGNATION:	Scheduled Monument	LIST ENTRY NUMBER:	1017277
CONDITION:	Extensive significant problems	TREND:	Declining
PRINCIPAL VULNERABILITY:	Arable ploughing	NEW ENTRY?:	No
OWNER TYPE:	Private, multiple owners	CONTACT:	Daniel Bashford 07824 103102
SITE NAME:	The Castle hillfort, Cattistock		
DESIGNATION:	Scheduled Monument	LIST ENTRY NUMBER:	1004545
CONDITION:	Generally satisfactory but with significant localised problems	TREND:	Declining
PRINCIPAL VULNERABILITY:	Other	NEW ENTRY?:	No
OWNER TYPE:	Private	CONTACT:	Daniel Bashford 07824 103102
SITE NAME:	Round barrow on Dickley Hill, Cerne Abbas		
DESIGNATION:	Scheduled Monument	LIST ENTRY NUMBER:	1002849
CONDITION:	Generally satisfactory but with minor localised problems	TREND:	Stable
PRINCIPAL VULNERABILITY:	Arable ploughing	NEW ENTRY?:	No
OWNER TYPE:	Private	CONTACT:	Daniel Bashford 07824 103102
SITE NAME:	Settlement on Dickley Hill, Cerne Abbas		
DESIGNATION:	Scheduled Monument	LIST ENTRY NUMBER:	1002852
CONDITION:	Generally unsatisfactory with major localised problems	TREND:	Declining
PRINCIPAL VULNERABILITY:	Arable ploughing	NEW ENTRY?:	No
OWNER TYPE:	Private	CONTACT:	Daniel Bashford 07824 103102

- Immediate risk of further rapid deterioration or loss of fabric; no
- B Immediate risk of further rapid deterioration or loss of fabric; solution agreed but not yet implemented.

 C Slow decay; no solution agreed.

- D Slow decay; solution agreed but F not yet implemented.

 E Under repair or in fair to good repair, but no user identified; or under threat of vacancy with no obvious new user (applicable only to buildings capable of beneficial use) use).

Repair scheme in progress and (where applicable) end use or user identified; or functionally redundant buildings with new use agreed but not yet implemented.

NOTE Last year's priority category is shown in brackets (otherwise, New Entry is noted).

ABBREVIATIONS

SITE NAME:	Bowl barrow 200 metres south east of Hill Barn	one of a group of th	ree barrows, Chaldon Herring		
DESIGNATION:	Scheduled Monument	LIST ENTRY NUMBER:	1008178		
CONDITION:	Extensive significant problems	TREND:	Declining		
PRINCIPAL VULNERABILITY:	Arable ploughing	NEW ENTRY?:	No		
OWNER TYPE:	Private	CONTACT:	Daniel Bashford 07824 103102		
SITE NAME:	Bowl barrow 470 metres south east of Down Ba	rn: an outlier of the (Chaldon Down barrow group, Chaldo		
DESIGNATION:	Scheduled Monument	LIST ENTRY NUMBER:	1008146		
CONDITION:	Extensive significant problems	TREND:	Declining		
PRINCIPAL VULNERABILITY:	Arable ploughing	NEW ENTRY?:	No		
OWNER TYPE:	Private	CONTACT:	Daniel Bashford 07824 103102		
SITE NAME:	Bowl barrow 650 metres south of Chaldon Dow cemetery, Chaldon Herring	Bowl barrow 650 metres south of Chaldon Down Buildings: part of the Chaldon Down round barrow cemetery, Chaldon Herring			
DESIGNATION:	Scheduled Monument	LIST ENTRY NUMBER:	1008523		
CONDITION:	Generally unsatisfactory with major localised problems	TREND:	Declining		
PRINCIPAL VULNERABILITY:	Scrub/tree growth	NEW ENTRY?:	No		
OWNER TYPE:	Private	CONTACT:	Daniel Bashford 07824 103102		
SITE NAME:	Two bowl barrows 200 metres south east of Hil	Barn: two of a group	o of three barrows, Chaldon Herring		
DESIGNATION:	Scheduled Monument	LIST ENTRY NUMBER:	1008162		
CONDITION:	Extensive significant problems	TREND:	Declining		
PRINCIPAL VULNERABILITY:	Arable ploughing	NEW ENTRY?:	No		
OWNER TYPE:	Private	CONTACT:	Daniel Bashford 07824 103102		
SITE NAME:	Wardstone Barrow: a bowl barrow on the Dors Chaldon Herring	et coastal ridge 300 n	netres south of Chideock Farm,		
DESIGNATION:	Scheduled Monument	LIST ENTRY NUMBER:	1008676		
CONDITION:	Generally unsatisfactory with major localised problems	TREND:	Declining		
PRINCIPAL VULNERABILITY:	Arable clipping	NEW ENTRY?:	No		
OWNER TYPE:	Private	CONTACT:	Daniel Bashford 07824 103102		
SITE NAME:	Bowl barrow 350 metres south of Gorcombe Fa	rm, Charlton Marsha	I		
DESIGNATION:	Scheduled Monument	LIST ENTRY NUMBER:	1014848		
CONDITION:	Extensive significant problems	TREND:	Declining		
PRINCIPAL VULNERABILITY:	Arable ploughing	NEW ENTRY?:	No		
OWNER TYPE:	Private	CONTACT:	Daniel Bashford 07824 103102		
SITE NAME:	Bowl barrow 500 metres south west of Gorcom	be Farm, Charlton M	arshall		
DESIGNATION:	Scheduled Monument	LIST ENTRY NUMBER:	1014847		
CONDITION:	Extensive significant problems	TREND:	Declining		
PRINCIPAL VULNERABILITY:	Arable ploughing	NEW ENTRY?:	No		
			Daniel Bashford 07824 103102		

- Immediate risk of further rapid deterioration or loss of fabric; no
- B Immediate risk of further rapid deterioration or loss of fabric; solution agreed but not yet implemented.

 C Slow decay; no solution agreed.

- D Slow decay; solution agreed but F not yet implemented.

 E Under repair or in fair to good repair, but no user identified; or under threat of vacancy with no obvious new user (applicable only to buildings capable of beneficial use) use).

Repair scheme in progress and (where applicable) end use or user identified; or functionally redundant buildings with new use agreed but not yet implemented.

NOTE Last year's priority category is shown in brackets (otherwise, New Entry is noted).

ABBREVIATIONS

SITE NAME:	Bowl barrow 650 metres south west of Gorcombe Farm, Charlton Marshall			
DESIGNATION:	Scheduled Monument	LIST ENTRY NUMBER:	1014849	
CONDITION:	Extensive significant problems	TREND:	Declining	
PRINCIPAL VULNERABILITY:	Arable ploughing	NEW ENTRY?:	No	
OWNER TYPE:	Private	CONTACT:	Daniel Bashford 07824 103102	
SITE NAME:	Bowl barrow 1020 metres south east of Charisv	vorth Cottages, Charl	ton Marshall	
DESIGNATION:	Scheduled Monument	LIST ENTRY NUMBER:	1014846	
CONDITION:	Generally unsatisfactory with major localised problems	TREND:	Declining	
PRINCIPAL VULNERABILITY:	Arable clipping	NEW ENTRY?:	No	
OWNER TYPE:	Private	CONTACT:	Daniel Bashford 07824 103102	
SITE NAME:	Bowl barrow on Wood Hill 310 metres north ea	ast of Cowden, Charr	ninster	
DESIGNATION:	Scheduled Monument	LIST ENTRY NUMBER:	1019395	
CONDITION:	Extensive significant problems	TREND:	Declining	
PRINCIPAL VULNERABILITY:	Arable ploughing	NEW ENTRY?:	No	
OWNER TYPE:	Private	CONTACT:	Daniel Bashford 07824 103102	
SITE NAME:	Round barrow east of Forston Farm, Charminst	er		
DESIGNATION:	Scheduled Monument	LIST ENTRY NUMBER:	1002851	
CONDITION:	Extensive significant problems	TREND:	Declining	
PRINCIPAL VULNERABILITY:	Arable ploughing	NEW ENTRY?:	No	
OWNER TYPE:	Private	CONTACT:	Daniel Bashford 07824 103102	
SITE NAME:	Round barrow on Cheselbourne West Down, C	Cheselbourne		
DESIGNATION:	Scheduled Monument	LIST ENTRY NUMBER:	1002878	
CONDITION:	Extensive significant problems	TREND:	Declining	
PRINCIPAL VULNERABILITY:	Arable ploughing	NEW ENTRY?:	No	
OWNER TYPE:	Private	CONTACT:	Daniel Bashford 07824 103102	
SITE NAME:	Earthwork and ancient fields south east of Lysco	mbe Bottom, Chesell	pourne / Melcombe Horsey	
DESIGNATION:	Scheduled Monument	LIST ENTRY NUMBER:	1002456	
CONDITION:	Generally unsatisfactory with major localised problems	TREND:	Declining	
PRINCIPAL VULNERABILITY:	Animal burrowing - extensive	NEW ENTRY?:	No	
OWNER TYPE:	Private	CONTACT:	Daniel Bashford 07824 103102	
SITE NAME:	Bowl barrow 360 metres south of Compton Bar	n, Compton Valence		
DESIGNATION:	Scheduled Monument	LIST ENTRY NUMBER:	1019741	
CONDITION:	Extensive significant problems	TREND:	Declining	
PRINCIPAL VULNERABILITY:	Arable ploughing	NEW ENTRY?:	No	
OWNER TYPE:	Private	CONTACT:	Daniel Bashford 07824 103102	
	The Rings: a ringwork and bailey and a Civil War battery 400 metres south west of Corfe Castle, Corfe Castle			
SITE NAME:			1011470	
	Scheduled Monument, part in CA	LIST ENTRY NUMBER:	1011479	
DESIGNATION:	Scheduled Monument, part in CA Extensive significant problems	LIST ENTRY NUMBER: TREND:	Declining	
SITE NAME: DESIGNATION: CONDITION: PRINCIPAL VULNERABILITY:	·			
DESIGNATION: CONDITION:	Extensive significant problems	TREND:	Declining	

- Immediate risk of further rapid deterioration or loss of fabric; no
- B Immediate risk of further rapid deterioration or loss of fabric; solution agreed but not yet implemented.

 C Slow decay; no solution agreed.

- D Slow decay; solution agreed but F not yet implemented.

 E Under repair or in fair to good repair, but no user identified; or under threat of vacancy with no obvious new user (applicable only to buildings capable of beneficial use) use).

Repair scheme in progress and (where applicable) end use or user identified; or functionally redundant buildings with new use agreed but not yet implemented.

NOTE Last year's priority category is shown in brackets (otherwise, New Entry is noted).

ABBREVIATIONS

TENTINGE / T TUSIC 2025 / 500					
SITE NAME:	Castle mound (or Castle Hill), Cranborne				
DESIGNATION:	Scheduled Monument	LIST ENTRY NUMBER:	1004560		
CONDITION:	Generally satisfactory but with significant localised problems	TREND:	Declining		
PRINCIPAL VULNERABILITY:	Scrub/tree growth	NEW ENTRY?:	Yes		
OWNER TYPE:	Private	CONTACT:	Daniel Bashford 07824 103102		
SITE NAME:	Bowl barrow 250 metres north west of Veiny Che	ese Pond, Crichel			
DESIGNATION:	Scheduled Monument	LIST ENTRY NUMBER:	1015191		
CONDITION:	Extensive significant problems	TREND:	Declining		
PRINCIPAL VULNERABILITY:	Arable ploughing	NEW ENTRY?:	No		
OWNER TYPE:	Private	CONTACT:	Daniel Bashford 07824 103102		
SITE NAME:	Two bowl barrows 165 metres west of Veiny Che	ese Pond, Crichel			
DESIGNATION:	Scheduled Monument	LIST ENTRY NUMBER:	1015785		
CONDITION:	Extensive significant problems	TREND:	Declining		
PRINCIPAL VULNERABILITY:	Arable ploughing	NEW ENTRY?:	No		
OWNER TYPE:	Private	CONTACT:	Daniel Bashford 07824 103102		
SITE NAME:	Bowl barrow 450 metres east of Dennet's Bottom Barn, Dewlish				
DESIGNATION:	Scheduled Monument	LIST ENTRY NUMBER:	1015427		
CONDITION:	Extensive significant problems	TREND:	Declining		
PRINCIPAL VULNERABILITY:	Arable ploughing	NEW ENTRY?:	No		
OWNER TYPE:	Private	CONTACT:	Daniel Bashford 07824 103102		
SITE NAME:	Bowl barrow 550 metres WNW of West End Barr	n, Dewlish			
DESIGNATION:	Scheduled Monument	LIST ENTRY NUMBER:	1015032		
CONDITION:	Extensive significant problems	TREND:	Declining		
PRINCIPAL VULNERABILITY:	Arable ploughing	NEW ENTRY?:	No		
OWNER TYPE:	Commercial company	CONTACT:	Daniel Bashford 07824 103102		
SITE NAME:	Three bowl barrows 380 metres west of West End	d Barn, Dewlish / M	1ilborne St. Andrew		
DESIGNATION:	Scheduled Monument	LIST ENTRY NUMBER:	1015031		
CONDITION:	Extensive significant problems	TREND:	Declining		
PRINCIPAL VULNERABILITY:	Arable ploughing	NEW ENTRY?:	No		
OWNER TYPE:	Private	CONTACT:	Daniel Bashford 07824 103102		
SITE NAME:	Enclosure on Mount Pleasant Hill, Dorchester / W	est Stafford			
DESIGNATION:	Scheduled Monument	LIST ENTRY NUMBER:	1002463		
CONDITION:	Extensive significant problems	TREND:	Declining		
PRINCIPAL VULNERABILITY:	Arable ploughing	NEW ENTRY?:	No		
OWNER TYPE:	Private	CONTACT:	Daniel Bashford 07824 103102		
SITE NAME:	Earthwork east of Stake Farm, East Chelborough				
DESIGNATION:	Scheduled Monument	LIST ENTRY NUMBER:	1002845		
CONDITION:	Generally unsatisfactory with major localised problems	TREND:	Declining		
PRINCIPAL VULNERABILITY:	Animal burrowing - extensive	NEW ENTRY?:	No		
OWNER TYPE:	Private	CONTACT:	Daniel Bashford 07824 103102		

- Immediate risk of further rapid deterioration or loss of fabric; no
- B Immediate risk of further rapid deterioration or loss of fabric; solution agreed but not yet implemented.

 C Slow decay; no solution agreed.

- D Slow decay; solution agreed but F not yet implemented.

 E Under repair or in fair to good repair, but no user identified; or under threat of vacancy with no obvious new user (applicable only to buildings capable of beneficial use) use).
 - Repair scheme in progress and (where applicable) end use or user identified; or functionally redundant buildings with new use agreed but not yet implemented.

NOTE Last year's priority category is shown in brackets (otherwise, New Entry is noted).

ABBREVIATIONS

SITE NAME:	Three bowl barrows in Holme Lane Plantation, 2	200 metres south wes	et of Squirrel's Cottages, East Holme
DESIGNATION:	Scheduled Monument	LIST ENTRY NUMBER:	1016728
CONDITION:	Generally unsatisfactory with major localised problems	TREND:	Declining
PRINCIPAL VULNERABILITY:	Plant growth	NEW ENTRY?:	No
OWNER TYPE:	Private	CONTACT:	Daniel Bashford 07824 103102
SITE NAME:	Two barrows known as 'Water Barrows' 650 m cemetery to the south east of East Lulworth, East	etres WNW of White st Lulworth	eway Farm: part of a round barrow
designation:	Scheduled Monument	LIST ENTRY NUMBER:	1008144
CONDITION:	Extensive significant problems	TREND:	Declining
PRINCIPAL VULNERABILITY:	Animal burrowing - extensive	NEW ENTRY?:	No
OWNER TYPE:	Government or agency	CONTACT:	Daniel Bashford 07824 103102
SITE NAME:	Bowl barrow 60 metres north east of Hethfelton	n Farm, East Stoke	
DESIGNATION:	Scheduled Monument	LIST ENTRY NUMBER:	1018192
CONDITION:	Generally unsatisfactory with major localised problems	TREND:	Declining
PRINCIPAL VULNERABILITY:	Scrub/tree growth	NEW ENTRY?:	No
OWNER TYPE:	Private	CONTACT:	Daniel Bashford 07824 103102
SITE NAME:	Bowl barrow on Farm Heath, 470 metres south	east of Hill Cottages,	East Stoke
DESIGNATION:	Scheduled Monument	LIST ENTRY NUMBER:	1016272
CONDITION:	Generally unsatisfactory with major localised problems	TREND:	Declining
PRINCIPAL VULNERABILITY:	Scrub/tree growth	NEW ENTRY?:	No
OWNER TYPE:	Private	CONTACT:	Daniel Bashford 07824 103102
SITE NAME:	Bowl barrow on Farm Heath, 480 metres south	east of Hill Cottages,	East Stoke
DESIGNATION:	Scheduled Monument	LIST ENTRY NUMBER:	1016271
CONDITION:	Generally unsatisfactory with major localised problems	TREND:	Declining
PRINCIPAL VULNERABILITY:	Animal burrowing - extensive	NEW ENTRY?:	No
OWNER TYPE:	Private	CONTACT:	Daniel Bashford 07824 103102
SITE NAME:	Section of Battery Bank on Binnegar Plain, 830 n	netres north east of S	tokeford Farm, East Stoke
DESIGNATION:	Scheduled Monument	LIST ENTRY NUMBER:	1018189
CONDITION:	Extensive significant problems	TREND:	Declining
PRINCIPAL VULNERABILITY:	Vehicle damage/erosion - extensive	NEW ENTRY?:	No
OWNER TYPE:	Private	CONTACT:	Daniel Bashford 07824 103102
SITE NAME:	Section of Battery Bank on South Heath, East St	oke	
DESIGNATION:	Scheduled Monument	LIST ENTRY NUMBER:	1016273
CONDITION:	Generally unsatisfactory with major localised problems	TREND:	Declining
PRINCIPAL VULNERABILITY:	Forestry	NEW ENTRY?:	No
OWNER TYPE:	Private	CONTACT:	Daniel Bashford 07824 103102

Immediate risk of further rapid deterioration or loss of fabric; no

B Immediate risk of further rapid deterioration or loss of fabric; solution agreed but not yet implemented.

C Slow decay; no solution agreed.

D Slow decay; solution agreed but F not yet implemented.

E Under repair or in fair to good repair, but no user identified; or under threat of vacancy with no obvious new user (applicable only to buildings capable of beneficial use) use).

Repair scheme in progress and (where applicable) end use or user identified; or functionally redundant buildings with new use agreed but not yet implemented.

NOTE Last year's priority category is shown in brackets (otherwise, New Entry is noted).

ABBREVIATIONS

SITE NAME:	Two bowl barrows on South Heath, 290 metres and 370 metres east of Binnegar Ha			
DESIGNATION:	Scheduled Monument	LIST ENTRY NUMBER:	1016276	
CONDITION:	Generally unsatisfactory with major localised problems	TREND:	Declining	
PRINCIPAL VULNERABILITY:	Forestry	NEW ENTRY?:	No	
OWNER TYPE:	Private	CONTACT:	Daniel Bashford 07824 103102	
SITE NAME:	Bell barrow 500 metres north east of Beacon Farn	n, Ferndown Town		
DESIGNATION:	Scheduled Monument	LIST ENTRY NUMBER:	1015995	
CONDITION:	Generally unsatisfactory with major localised problems	TREND:	Declining	
PRINCIPAL VULNERABILITY:	Animal burrowing - extensive	NEW ENTRY?:	No	
OWNER TYPE:	Private	CONTACT:	Daniel Bashford 07824 103102	
SITE NAME:	Bell barrow known as Belle Vue Barrow and a bowl barrow 250 metres north east of Hillamsland, Ferndo			
DESIGNATION:	Scheduled Monument	LIST ENTRY NUMBER:	1015994	
CONDITION:	Generally unsatisfactory with major localised problems	TREND:	Unknown	
PRINCIPAL VULNERABILITY:	Scrub/tree growth	NEW ENTRY?:	No	
OWNER TYPE:	Mixed, multiple owners	CONTACT:	Daniel Bashford 07824 103102	
SITE NAME:	Bowl barrow 250 metres west of Ferndown Upper School, Ferndown Town			
DESIGNATION:	Scheduled Monument	LIST ENTRY NUMBER:	1015791	
CONDITION:	Generally unsatisfactory with major localised problems	TREND:	Declining	
PRINCIPAL VULNERABILITY:	Deterioration - in need of management	NEW ENTRY?:	No	
OWNER TYPE:	Utility	CONTACT:	Daniel Bashford 07824 103102	
SITE NAME:	Dudsbury camp, Ferndown Town / West Parley			
DESIGNATION:	Scheduled Monument	LIST ENTRY NUMBER:	1003583	
CONDITION:	Generally unsatisfactory with major localised problems	TREND:	Declining	
PRINCIPAL VULNERABILITY:	Scrub/tree growth	NEW ENTRY?:	Yes	
OWNER TYPE:	Mixed, multiple owners	CONTACT:	Daniel Bashford 07824 103102	
SITE NAME:	Barrow on Parsonage Hill, Gussage St. Michael			
DESIGNATION:	Scheduled Monument	LIST ENTRY NUMBER:	1002783	
CONDITION:	Extensive significant problems	TREND:	Declining	
PRINCIPAL VULNERABILITY:	Arable ploughing	NEW ENTRY?:	No	
OWNER TYPE:	Commercial company	CONTACT:	Daniel Bashford 07824 103102	
SITE NAME:	Long mound 1500 yards (1370 metres) east of Hig	her Farm, Gussage	St. Michael	
DESIGNATION:	Scheduled Monument	LIST ENTRY NUMBER:	1002784	
CONDITION:	Generally satisfactory but with significant localised problems	TREND:	Declining	
PRINCIPAL VULNERABILITY:	Arable ploughing	NEW ENTRY?:	No	
OWNER TYPE:	Commercial company	CONTACT:	Daniel Bashford 07824 103102	

- C Slow decay; no solution agreed.
- Immediate risk of further rapid deterioration or loss of fabric; no solution agreed. Immediate risk of further rapid deterioration or loss of fabric; solution agreed but not yet implemented.

 D Slow decay; solution agreed but F not yet implemented. Under repair or in fair to good repair, but no user identified; or under threat of vacancy with no obvious new user (applicable only to buildings capable of beneficial list). use).
 - Repair scheme in progress and (where applicable) end use or user identified; or functionally redundant buildings with new use agreed but not yet implemented.

NOTE Last year's priority category is shown in brackets (otherwise, New Entry is noted).

TIERTINGE / TI NISIC 2025 / 500	STIT WEST / BORGET (GP)			
SITE NAME:	Two barrows near Ackling Dyke, Gussage St. Mich	nael		
DESIGNATION:	Scheduled Monument	LIST ENTRY NUMBER:	1002786	
CONDITION:	Extensive significant problems	TREND:	Declining	
PRINCIPAL VULNERABILITY:	Arable ploughing	NEW ENTRY?:	No	
OWNER TYPE:	Private	CONTACT:	Daniel Bashford 07824 103102	
SITE NAME:	Two long barrows on Gussage Hill, Gussage St. Mi	ichael		
DESIGNATION:	Scheduled Monument	LIST ENTRY NUMBER:	1002707	
CONDITION:	Generally satisfactory but with significant localised problems	TREND:	Declining	
PRINCIPAL VULNERABILITY:	Arable clipping	NEW ENTRY?:	No	
OWNER TYPE:	Commercial company	CONTACT:	Daniel Bashford 07824 103102	
SITE NAME:	Two round barrows on Gussage Down, Gussage S	St. Michael		
DESIGNATION:	Scheduled Monument	LIST ENTRY NUMBER:	1002741	
CONDITION:	Extensive significant problems	TREND:	Declining	
PRINCIPAL VULNERABILITY:	Arable ploughing	NEW ENTRY?:	No	
OWNER TYPE:	Private	CONTACT:	Daniel Bashford 07824 103102	
SITE NAME:	Round barrows near Thickthorn Farm, Gussage St. Michael / Tarrant Hinton			
DESIGNATION:	Scheduled Monument	LIST ENTRY NUMBER:	1002816	
CONDITION:	Extensive significant problems	TREND:	Declining	
PRINCIPAL VULNERABILITY:	Arable ploughing	NEW ENTRY?:	No	
OWNER TYPE:	Mixed, multiple owners	CONTACT:	Daniel Bashford 07824 103102	
SITE NAME:	Bowl barrow cemetery and a cross dyke on Horto	on Common 800 m	etres south of Bridge Farm, Horton	
DESIGNATION:	Scheduled Monument	LIST ENTRY NUMBER:	1018411	
CONDITION:	Generally unsatisfactory with major localised problems	TREND:	Unknown	
PRINCIPAL VULNERABILITY:	Scrub/tree growth	NEW ENTRY?:	No	
OWNER TYPE:	Private	CONTACT:	Daniel Bashford 07824 103102	
SITE NAME:	Causewayed camp on Hambledon Hill, Iwerne Co	urtney or Shroton	/ Child Okeford / Hanford	
DESIGNATION:	Scheduled Monument	LIST ENTRY NUMBER:	1002767	
CONDITION:	Extensive significant problems	TREND:	Declining	
PRINCIPAL VULNERABILITY:	Arable ploughing	NEW ENTRY?:	No	
OWNER TYPE:	Mixed, multiple owners	CONTACT:	Daniel Bashford 07824 103102	
SITE NAME:	Bowl barrow known as Folly Barrow, Iwerne Mins	ter		
DESIGNATION:	Scheduled Monument	LIST ENTRY NUMBER:	1020030	
CONDITION:	Generally unsatisfactory with major localised problems	TREND:	Declining	
PRINCIPAL VULNERABILITY:	Scrub/tree growth	NEW ENTRY?:	No	
OWNER TYPE:	Commercial company	CONTACT:	Daniel Bashford 07824 103102	
SITE NAME:	Two bowl barrows 350 metres south west of Kee	per's Lodge, south	east of Bareden Down, Iwerne Minster	
DESIGNATION:	Scheduled Monument	LIST ENTRY NUMBER:	1013745	
CONDITION:	Extensive significant problems	TREND:	Declining	
PRINCIPAL VULNERABILITY:	Arable ploughing	NEW ENTRY?:	No	
OWNER TYPE:	Private	CONTACT:	Daniel Bashford 07824 103102	

Immediate risk of further rapid deterioration or loss of fabric; no

solution agreed. Immediate risk of further rapid deterioration or loss of fabric; solution agreed but not yet implemented.

C Slow decay; no solution agreed.

D Slow decay; solution agreed but not yet implemented.

E Under repair or in fair to good repair, but no user identified; or under threat of vacancy with no obvious new user (applicable only to buildings capable of beneficial use) use).

Repair scheme in progress and (where applicable) end use or user identified; or functionally redundant buildings with new use agreed but not yet implemented.

NOTE Last year's priority category is shown in brackets (otherwise, New Entry is noted).

ABBREVIATIONS

SITE NAME:	Alum works, other multi-period industrial remains and an associated group of jetties and breakwaters, Kimmeridge Bay, Kimmeridge			
DESIGNATION:	Scheduled Monument, WHS	LIST ENTRY NUMBER:	1017307	
CONDITION:	Generally unsatisfactory with major localised problems	TREND:	Declining	
PRINCIPAL VULNERABILITY:	Vandalism	NEW ENTRY?:	No	
OWNER TYPE:	Private	CONTACT:	Daniel Bashford 07824 103102	
SITE NAME:	Bell barrow and five bowl barrows 1000 metres south east of Kingston Russell Farm, part of the Black Dow round barrow cemetery, Kingston Russell / Littlebredy			
DESIGNATION:	Scheduled Monument	LIST ENTRY NUMBER:	1011693	
CONDITION:	Extensive significant problems	TREND:	Declining	
PRINCIPAL VULNERABILITY:	Arable ploughing	NEW ENTRY?:	No	
OWNER TYPE:	Private, multiple owners	CONTACT:	Daniel Bashford 07824 103102	
SITE NAME:	Bowl barrow 550 metres north east of Pitcombe Kingston Russell / Littlebredy	e Farm, part of the Bla	ack Down round barrow cemetery,	
DESIGNATION:	Scheduled Monument	LIST ENTRY NUMBER:	1011694	
CONDITION:	Generally unsatisfactory with major localised problems	TREND:	Declining	
PRINCIPAL VULNERABILITY:	Arable clipping	NEW ENTRY?:	No	
OWNER TYPE:	Private	CONTACT:	Daniel Bashford 07824 103102	
SITE NAME:	Dyke on Haydon Down, Litton Cheney / Askers	well		
DESIGNATION:	Scheduled Monument	LIST ENTRY NUMBER:	1002735	
CONDITION:	Extensive significant problems	TREND:	Declining	
PRINCIPAL VULNERABILITY:	Arable ploughing	NEW ENTRY?:	No	
OWNER TYPE:	Private	CONTACT:	Daniel Bashford 07824 103102	
ITE NAME:	Bowl barrow 70 metres south east of West End	Barn, Milborne St. A	ndrew	
DESIGNATION:	Scheduled Monument	LIST ENTRY NUMBER:	1014854	
CONDITION:	Extensive significant problems	TREND:	Declining	
PRINCIPAL VULNERABILITY:	Arable ploughing	NEW ENTRY?:	No	
OWNER TYPE:	Private	CONTACT:	Daniel Bashford 07824 103102	
SITE NAME:	Bowl barrow 480 metres south east of West En	d Barn, Milborne St. A	Andrew	
DESIGNATION:	Scheduled Monument	LIST ENTRY NUMBER:	1014855	
CONDITION:	Extensive significant problems	TREND:	Declining	
PRINCIPAL VULNERABILITY:	Arable ploughing	NEW ENTRY?:	No	
OWNER TYPE:	Private, multiple owners	CONTACT:	Daniel Bashford 07824 103102	
ITE NAME:	Three bowl barrows on Milborne Down 520 me Castle hillfort, Milborne St. Andrew	tres and 585 metres	north east of obelisk on Weatherby	
DESIGNATION:	Scheduled Monument	LIST ENTRY NUMBER:	1019364	
CONDITION:	Extensive significant problems	TREND:	Declining	
PRINCIPAL VULNERABILITY:	Arable ploughing	NEW ENTRY?:	No	
OWNER TYPE:	Private	CONTACT:	Daniel Bashford 07824 103102	

- Immediate risk of further rapid deterioration or loss of fabric; no
- B Immediate risk of further rapid deterioration or loss of fabric; solution agreed but not yet implemented.

 C Slow decay; no solution agreed.

- D Slow decay; solution agreed but F not yet implemented.

 E Under repair or in fair to good repair, but no user identified; or under threat of vacancy with no obvious new user (applicable only to buildings capable of beneficial use) use).

Repair scheme in progress and (where applicable) end use or user identified; or functionally redundant buildings with new use agreed but not yet implemented.

NOTE Last year's priority category is shown in brackets (otherwise, New Entry is noted).

ABBREVIATIONS

SITE NAME:	Two bowl barrows and two ring ditches 450 me	tres north west of Ha	aywards Farm, Milborne St. Andrew	
DESIGNATION:	Scheduled Monument	LIST ENTRY NUMBER:	1019365	
CONDITION:	Extensive significant problems	TREND:	Declining	
PRINCIPAL VULNERABILITY:	Arable ploughing	NEW ENTRY?:	No	
OWNER TYPE:	Private	CONTACT:	Daniel Bashford 07824 103102	
SITE NAME:	Weatherby Castle, an Iron Age hillfort 1020 me	tres north west of As	hley Barn Farm, Milborne St. Andrew	
DESIGNATION:	Scheduled Monument, LB grade II	LIST ENTRY NUMBER:	1019360	
CONDITION:	Generally unsatisfactory with major localised problems	TREND:	Declining	
PRINCIPAL VULNERABILITY:	Scrub/tree growth	NEW ENTRY?:	No	
OWNER TYPE:	Commercial company	CONTACT:	Daniel Bashford 07824 103102	
SITE NAME:	Stable Barrow 230 metres NNE of Frogmore Fa	rm, Milton Abbas / M	ilborne St. Andrew	
DESIGNATION:	Scheduled Monument	LIST ENTRY NUMBER:	1014761	
CONDITION:	Generally unsatisfactory with major localised problems	TREND:	Declining	
PRINCIPAL VULNERABILITY:	Arable ploughing	NEW ENTRY?:	No	
OWNER TYPE:	Private, multiple owners	CONTACT:	Daniel Bashford 07824 103102	
SITE NAME:	Bowl barrow in Morden Park 350 metres south west of Hunting Bridge, Morden			
DESIGNATION:	Scheduled Monument	LIST ENTRY NUMBER:	1016281	
CONDITION:	Generally unsatisfactory with major localised problems	TREND:	Unknown	
PRINCIPAL VULNERABILITY:	Scrub/tree growth	NEW ENTRY?:	No	
OWNER TYPE:	Private	CONTACT:	Daniel Bashford 07824 103102	
SITE NAME:	Two bowl barrows 760 metres north east of Mi	ller's Farm, Morden		
Designation:	Scheduled Monument, RPG grade II*	LIST ENTRY NUMBER:	1016283	
CONDITION:	Extensive significant problems	TREND:	Declining	
PRINCIPAL VULNERABILITY:	Arable ploughing	NEW ENTRY?:	No	
OWNER TYPE:	Private	CONTACT:	Daniel Bashford 07824 103102	
SITE NAME:	Obelisk on Fir Hill, Moreton			
DESIGNATION:	Scheduled Monument, LB grade II, CA	LIST ENTRY NUMBER:	1002425	
CONDITION:	Generally unsatisfactory with major localised problems	TREND:	Declining	
PRINCIPAL VULNERABILITY:	Deterioration - in need of management	NEW ENTRY?:	No	
OWNER TYPE:	Private	CONTACT:	Daniel Bashford 07824 103102	
SITE NAME:	Ancient settlement south west of Incombe Woo	od, Nether Cerne		
DESIGNATION:	Scheduled Monument	LIST ENTRY NUMBER:	1002438	
CONDITION:	Generally unsatisfactory with major localised problems	TREND:	Declining	
PRINCIPAL VULNERABILITY:	Arable ploughing	NEW ENTRY?:	No	
OWNER TYPE:	Commercial company	CONTACT:	Sasha Chapman 0117 975 1338	

- Immediate risk of further rapid deterioration or loss of fabric; no
- B Immediate risk of further rapid deterioration or loss of fabric; solution agreed but not yet implemented.

 C Slow decay; no solution agreed.

- D Slow decay; solution agreed but not yet implemented.

 E Under repair or in fair to good repair, but no user identified; or under threat of vacancy with no obvious new user (applicable only to buildings capable of beneficial use) use).

Repair scheme in progress and (where applicable) end use or user identified; or functionally redundant buildings with new use agreed but not yet implemented.

NOTE Last year's priority category is shown in brackets (otherwise, New Entry is noted).

ABBREVIATIONS

SITE NAME:	Bowl barrow 230 metres north east of Great Stroe	de House, Netherb	ury
DESIGNATION:	Scheduled Monument	LIST ENTRY NUMBER:	1016372
CONDITION:	Generally unsatisfactory with major localised problems	TREND:	Declining
PRINCIPAL VULNERABILITY:	Arable clipping	NEW ENTRY?:	No
OWNER TYPE:	Private, multiple owners	CONTACT:	Daniel Bashford 07824 103102
SITE NAME:	Upton Fort, a coastal artillery battery and two sear	chlight emplaceme	nts, Osmington
DESIGNATION:	Scheduled Monument, LB grade II	LIST ENTRY NUMBER:	1021435
CONDITION:	Generally unsatisfactory with major localised problems	TREND:	Declining
PRINCIPAL VULNERABILITY:	Collapse	NEW ENTRY?:	No
OWNER TYPE:	Private, multiple owners	CONTACT:	Daniel Bashford 07824 103102
SITE NAME:	Four barrows on Moigns Down, Owermoigne		
designation:	Scheduled Monument	LIST ENTRY NUMBER:	1002774
CONDITION:	Generally unsatisfactory with major localised problems	TREND:	Declining
PRINCIPAL VULNERABILITY:	Arable clipping	NEW ENTRY?:	No
OWNER TYPE:	Private, multiple owners	CONTACT:	Daniel Bashford 07824 103102
SITE NAME:	Bradford Barrow, Pamphill		
DESIGNATION:	Scheduled Monument	LIST ENTRY NUMBER:	1002713
CONDITION:	Generally unsatisfactory with major localised problems	TREND:	Declining
PRINCIPAL VULNERABILITY:	Animal burrowing - extensive	NEW ENTRY?:	No
OWNER TYPE:	Private	CONTACT:	Daniel Bashford 07824 103102
SITE NAME:	Round barrow south west of Bourne Farm, Piddleh	ninton	
DESIGNATION:	Scheduled Monument	LIST ENTRY NUMBER:	1004550
CONDITION:	Extensive significant problems	TREND:	Declining
PRINCIPAL VULNERABILITY:	Arable ploughing	NEW ENTRY?:	No
OWNER TYPE:	Commercial company	CONTACT:	Daniel Bashford 07824 103102
SITE NAME:	Two barrows on Little Puddle Hill, Piddlehinton		
DESIGNATION:	Scheduled Monument	LIST ENTRY NUMBER:	1003224
CONDITION:	Generally satisfactory but with significant localised problems	TREND:	Declining
PRINCIPAL VULNERABILITY:	Arable clipping	NEW ENTRY?:	No
OWNER TYPE:	Private	CONTACT:	Daniel Bashford 07824 103102
SITE NAME:	Two barrows west of Little Piddle Down, Piddlehin	nton	
DESIGNATION:	Scheduled Monument	LIST ENTRY NUMBER:	1002805
CONDITION:	Extensive significant problems	TREND:	Declining
PRINCIPAL VULNERABILITY:	Arable ploughing	NEW ENTRY?:	No
OWNER TYPE:	Private	CONTACT:	Daniel Bashford 07824 103102

- Immediate risk of further rapid deterioration or loss of fabric; no
- B Immediate risk of further rapid deterioration or loss of fabric; solution agreed but not yet implemented.

 C Slow decay; no solution agreed.

- D Slow decay; solution agreed but not yet implemented.

 E Under repair or in fair to good repair, but no user identified; or under threat of vacancy with no obvious new user (applicable only to buildings capable of beneficial use) use).

Repair scheme in progress and (where applicable) end use or user identified; or functionally redundant buildings with new use agreed but not yet implemented.

NOTE Last year's priority category is shown in brackets (otherwise, New Entry is noted).

ABBREVIATIONS

SITE NAME:	Bowl barrow on Plush Hill 600 metres ESE of Low	er Farm Dluch Did	dletrenthide
DESIGNATION:	Scheduled Monument	LIST ENTRY NUMBER:	1015037
CONDITION:	Generally satisfactory but with significant localised problems	TREND:	Declining
PRINCIPAL VULNERABILITY:	Arable clipping	NEW ENTRY?:	No
OWNER TYPE:	Private	CONTACT:	Daniel Bashford 07824 103102
SITE NAME:	Bowl barrow on Pond Eweleaze 500 metres north	east of Dole's Ash	Farm, Piddletrenthide
DESIGNATION:	Scheduled Monument	LIST ENTRY NUMBER:	1015035
CONDITION:	Extensive significant problems	TREND:	Declining
PRINCIPAL VULNERABILITY:	Arable ploughing	NEW ENTRY?:	No
OWNER TYPE:	Commercial company	CONTACT:	Daniel Bashford 07824 103102
SITE NAME:	Round barrow on Hog Leaze, Piddletrenthide		
DESIGNATION:	Scheduled Monument	LIST ENTRY NUMBER:	1003238
CONDITION:	Generally unsatisfactory with major localised problems	TREND:	Declining
PRINCIPAL VULNERABILITY:	Arable clipping	NEW ENTRY?:	No
OWNER TYPE:	Private	CONTACT:	Daniel Bashford 07824 103102
SITE NAME:	Enclosure south of Pimperne Down, Pimperne		
DESIGNATION:	Scheduled Monument	LIST ENTRY NUMBER:	1002860
CONDITION:	Extensive significant problems	TREND:	Declining
PRINCIPAL VULNERABILITY:	Arable ploughing	NEW ENTRY?:	No
OWNER TYPE:	Commercial company	CONTACT:	Daniel Bashford 07824 103102
SITE NAME:	Hampton stone circle, Portesham		
DESIGNATION:	Scheduled Monument	LIST ENTRY NUMBER:	1002694
CONDITION:	Extensive significant problems	TREND:	Declining
PRINCIPAL VULNERABILITY:	Plant growth	NEW ENTRY?:	No
OWNER TYPE:	Private	CONTACT:	Sasha Chapman 0117 975 1338
SITE NAME:	Battery 200 yards (180 metres) east of the Naval o	emetery, Portland	
DESIGNATION:	Scheduled Monument, LB grade II	LIST ENTRY NUMBER:	1002412
CONDITION:	Generally unsatisfactory with major localised problems	TREND:	Declining
PRINCIPAL VULNERABILITY:	Scrub/tree growth	NEW ENTRY?:	No
OWNER TYPE:	Government or agency	CONTACT:	Daniel Bashford 07824 103102
SITE NAME:	East Weare rifle range, Portland		
DESIGNATION:	Scheduled Monument, WHS	LIST ENTRY NUMBER:	1428958
CONDITION:	Extensive significant problems	TREND:	Declining
PRINCIPAL VULNERABILITY:	Scrub/tree growth	NEW ENTRY?:	No
OWNER TYPE:	Commercial company	CONTACT:	Daniel Bashford 07824 103102

- Immediate risk of further rapid deterioration or loss of fabric; no
- deterioration or loss of labric; is solution agreed. Immediate risk of further rapid deterioration or loss of fabric; solution agreed but not yet implemented.
- C Slow decay; no solution agreed.
- D Slow decay; solution agreed but not yet implemented.

 E Under repair or in fair to good repair, but no user identified; or under threat of vacancy with no obvious new user (applicable only to buildings capable of beneficial use) use).

Repair scheme in progress and (where applicable) end use or user identified; or functionally redundant buildings with new use agreed but not yet implemented.

NOTE Last year's priority category is shown in brackets (otherwise, New Entry is noted).

ABBREVIATIONS

1EN(17/GE7/1 NISIC 2025 7 50 C			
SITE NAME:	The Verne Citadel, Portland		
DESIGNATION:	Scheduled Monument, 4 LBs	LIST ENTRY NUMBER:	1002411
CONDITION:	Generally satisfactory but with significant localised problems	TREND:	Improving
PRINCIPAL VULNERABILITY:	Vandalism	NEW ENTRY?:	No
OWNER TYPE:	Mixed, multiple owners	CONTACT:	Daniel Bashford 07824 103102
SITE NAME:	Barrow 500 yards (450 metres) east of village, Pox	well	
DESIGNATION:	Scheduled Monument	LIST ENTRY NUMBER:	1004565
CONDITION:	Unknown	TREND:	Declining
PRINCIPAL VULNERABILITY:	Scrub/tree growth	NEW ENTRY?:	No
OWNER TYPE:	Private	CONTACT:	Daniel Bashford 07824 103102
SITE NAME:	Bowl barrow on Little Puddle Hill, 920 metres nor	th west of Fidler's	Green Farm, Puddletown
DESIGNATION:	Scheduled Monument	LIST ENTRY NUMBER:	1017261
CONDITION:	Extensive significant problems	TREND:	Declining
PRINCIPAL VULNERABILITY:	Arable ploughing	NEW ENTRY?:	No
OWNER TYPE:	Private	CONTACT:	Daniel Bashford 07824 103102
SITE NAME:	Round barrow west of Druce Higher Barn, Puddle	town	
DESIGNATION:	Scheduled Monument	LIST ENTRY NUMBER:	1002874
CONDITION:	Extensive significant problems	TREND:	Declining
PRINCIPAL VULNERABILITY:	Arable ploughing	NEW ENTRY?:	No
OWNER TYPE:	Private	CONTACT:	Daniel Bashford 07824 103102
SITE NAME:	Three round barrows on Puddletown Down, Pudd	lletown	
DESIGNATION:	Scheduled Monument	LIST ENTRY NUMBER:	1002450
CONDITION:	Extensive significant problems	TREND:	Declining
PRINCIPAL VULNERABILITY:	Arable ploughing	NEW ENTRY?:	No
OWNER TYPE:	Private	CONTACT:	Daniel Bashford 07824 103102
SITE NAME:	Two bowl barrows 320 metres south west of Layo	ock Dairy Farm, Pu	ıddletown
DESIGNATION:	Scheduled Monument	LIST ENTRY NUMBER:	1017266
CONDITION:	Extensive significant problems	TREND:	Declining
PRINCIPAL VULNERABILITY:	Arable ploughing	NEW ENTRY?:	No
OWNER TYPE:	Private	CONTACT:	Daniel Bashford 07824 103102
SITE NAME:	Two round barrows south west of Well House Co	ottage, Puddletown	
designation:	Scheduled Monument	LIST ENTRY NUMBER:	1002875
CONDITION:	Extensive significant problems	TREND:	Declining
PRINCIPAL VULNERABILITY:	Arable ploughing	NEW ENTRY?:	No
OWNER TYPE:	Private	CONTACT:	Daniel Bashford 07824 103102
SITE NAME:	Bowl barrow 400 metres north east of Look Farm	, Puncknowle	
DESIGNATION:	Scheduled Monument	LIST ENTRY NUMBER:	1016370
CONDITION:	Generally unsatisfactory with major localised problems	TREND:	Declining
PRINCIPAL VULNERABILITY:	Animal burrowing - extensive	NEW ENTRY?:	No
OWNER TYPE:	Private	CONTACT:	Daniel Bashford 07824 103102

- Immediate risk of further rapid deterioration or loss of fabric; no
- B Immediate risk of further rapid deterioration or loss of fabric; solution agreed but not yet implemented.

 C Slow decay; no solution agreed.

- D Slow decay; solution agreed but F not yet implemented.

 E Under repair or in fair to good repair, but no user identified; or under threat of vacancy with no obvious new user (applicable only to buildings capable of beneficial use) use).

Repair scheme in progress and (where applicable) end use or user identified; or functionally redundant buildings with new use agreed but not yet implemented.

NOTE Last year's priority category is shown in brackets (otherwise, New Entry is noted).

ABBREVIATIONS

HERITAGE AT RISK 2023 / SOU	JTH WEST / DORSET (UA)		
SITE NAME:	Castle Hill, Shaftesbury		
DESIGNATION:	Scheduled Monument, CA	LIST ENTRY NUMBER:	1002724
CONDITION:	Generally unsatisfactory with major localised problems	TREND:	Declining
PRINCIPAL VULNERABILITY:	Scrub/tree growth	NEW ENTRY?:	No
OWNER TYPE:	Local authority	CONTACT:	Daniel Bashford 07824 103102
SITE NAME:	Earthwork on Shipton Hill, Shipton Gorge / Lode	rs	
DESIGNATION:	Scheduled Monument	LIST ENTRY NUMBER:	1002779
CONDITION:	Extensive significant problems	TREND:	Declining
PRINCIPAL VULNERABILITY:	Animal burrowing - localised/limited	NEW ENTRY?:	Yes
OWNER TYPE:	Private	CONTACT:	Daniel Bashford 07824 103102
SITE NAME:	Enclosure south of Humby's Stock Coppice, Sixpo	enny Handley and Pe	ntridge
DESIGNATION:	Scheduled Monument	LIST ENTRY NUMBER:	1005575
CONDITION:	Extensive significant problems	TREND:	Declining
PRINCIPAL VULNERABILITY:	Arable ploughing	NEW ENTRY?:	No
OWNER TYPE:	Commercial company	CONTACT:	Daniel Bashford 07824 103102
SITE NAME:	Long barrows and group of round barrows on Bo	okerley Down, Sixpe	nny Handley and Pentridge
Designation:	Scheduled Monument	LIST ENTRY NUMBER:	1002722
CONDITION:	Extensive significant problems	TREND:	Declining
PRINCIPAL VULNERABILITY:	Arable ploughing	NEW ENTRY?:	No
OWNER TYPE:	Private	CONTACT:	Daniel Bashford 07824 103102
SITE NAME:	Barrows in Salisbury Plantation, Sixpenny Handley	and Pentridge / Wi	mborne St. Giles
DESIGNATION:	Scheduled Monument	LIST ENTRY NUMBER:	1002817
CONDITION:	Generally unsatisfactory with major localised problems	TREND:	Declining
PRINCIPAL VULNERABILITY:	Arable clipping	NEW ENTRY?:	No
OWNER TYPE:	Private	CONTACT:	Daniel Bashford 07824 103102
SITE NAME:	Part of Dorset Cursus, Sixpenny Handley and Per	ntridge / Wimborne	St. Giles
DESIGNATION:	Scheduled Monument	LIST ENTRY NUMBER:	1003222
CONDITION:	Extensive significant problems	TREND:	Declining
PRINCIPAL VULNERABILITY:	Arable ploughing	NEW ENTRY?:	No
OWNER TYPE:	Private	CONTACT:	Daniel Bashford 07824 103102
SITE NAME:	Crawford Castle (or Spetisbury Rings), Spetisbury	y	
DESIGNATION:	Scheduled Monument	LIST ENTRY NUMBER:	1004563
CONDITION:	Generally satisfactory but with significant localised problems	TREND:	Declining
PRINCIPAL VULNERABILITY:	Animal burrowing - extensive	NEW ENTRY?:	No
OWNER TYPE:	Private	CONTACT:	Daniel Bashford 07824 103102

- Immediate risk of further rapid deterioration or loss of fabric; no
- B Immediate risk of further rapid deterioration or loss of fabric; solution agreed but not yet implemented.

 C Slow decay; no solution agreed.

- D Slow decay; solution agreed but F not yet implemented.

 E Under repair or in fair to good repair, but no user identified; or under threat of vacancy with no obvious new user (applicable only to buildings capable of beneficial use) use).

Repair scheme in progress and (where applicable) end use or user identified; or functionally redundant buildings with new use agreed but not yet implemented.

NOTE Last year's priority category is shown in brackets (otherwise, New Entry is noted).

ABBREVIATIONS

HERITAGE AT RISK 2023 / SOC	OTH WEST / DORSET (OA)		
SITE NAME:	Three bowl barrows in Avon Heath Country Park, Matcham's House, St. Leonards and St. Ives	, two 620 metres a	nd one 700 metres north west of
DESIGNATION:	Scheduled Monument	LIST ENTRY NUMBER:	1016095
CONDITION:	Generally unsatisfactory with major localised problems	TREND:	Improving
PRINCIPAL VULNERABILITY:	Scrub/tree growth	NEW ENTRY?:	No
OWNER TYPE:	Local authority	CONTACT:	Daniel Bashford 07824 103102
SITE NAME:	Bowl barrow on Creech Barrow Hill, Steeple with	Tyneham / Church	n Knowle
DESIGNATION:	Scheduled Monument, CA	LIST ENTRY NUMBER:	1014830
CONDITION:	Generally unsatisfactory with major localised problems	TREND:	Declining
PRINCIPAL VULNERABILITY:	Plant growth	NEW ENTRY?:	No
OWNER TYPE:	Commercial company	CONTACT:	Daniel Bashford 07824 103102
SITE NAME:	Flower's Barrow: a small multivallate hillfort and as East Lulworth	sociated outwork	on Rings Hill, Steeple with Tyneham
DESIGNATION:	Scheduled Monument, WHS	LIST ENTRY NUMBER:	1008141
CONDITION:	Extensive significant problems	TREND:	Declining
PRINCIPAL VULNERABILITY:	Coastal erosion	NEW ENTRY?:	No
OWNER TYPE:	Government or agency	CONTACT:	Daniel Bashford 07824 103102
SITE NAME:	Bell barrow 70 metres west of Fidler's Green, Stin	sford	
DESIGNATION:	Scheduled Monument	LIST ENTRY NUMBER:	1017262
CONDITION:	Generally unsatisfactory with major localised problems	TREND:	Declining
PRINCIPAL VULNERABILITY:	Animal burrowing - extensive	NEW ENTRY?:	No
OWNER TYPE:	Commercial company	CONTACT:	Daniel Bashford 07824 103102
SITE NAME:	Bowl barrow on Eype Down 275 metres east of Fr	rogmore Farm, Sym	nondsbury
DESIGNATION:	Scheduled Monument	LIST ENTRY NUMBER:	1016100
CONDITION:	Generally unsatisfactory with major localised problems	TREND:	Declining
PRINCIPAL VULNERABILITY:	Plant growth	NEW ENTRY?:	No
OWNER TYPE:	Private	CONTACT:	Daniel Bashford 07824 103102
SITE NAME:	Slight univallate hillfort 850 metres north east of B	usseys Stool Farm,	Tarrant Gunville
DESIGNATION:	Scheduled Monument	LIST ENTRY NUMBER:	1020611
CONDITION:	Generally satisfactory but with significant localised problems	TREND:	Declining
PRINCIPAL VULNERABILITY:	Animal burrowing - moderate	NEW ENTRY?:	No
OWNER TYPE:	Private	CONTACT:	Daniel Bashford 07824 103102
SITE NAME:	Bowl barrow 200 metres south east of Pimperne L	ong Barrow, Tarra	nt Hinton
DESIGNATION:	Scheduled Monument	LIST ENTRY NUMBER:	1013794
CONDITION:	Generally unsatisfactory with major localised problems	TREND:	Declining
PRINCIPAL VULNERABILITY:	Arable clipping	NEW ENTRY?:	No
OWNER TYPE:	Private	CONTACT:	Daniel Bashford 07824 103102

- Immediate risk of further rapid deterioration or loss of fabric; no
- B Immediate risk of further rapid deterioration or loss of fabric; solution agreed but not yet implemented.

 C Slow decay; no solution agreed.

- D Slow decay; solution agreed but F not yet implemented.

 E Under repair or in fair to good repair, but no user identified; or under threat of vacancy with no obvious new user (applicable only to buildings capable of beneficial use) use).

Repair scheme in progress and (where applicable) end use or user identified; or functionally redundant buildings with new use agreed but not yet implemented.

NOTE Last year's priority category is shown in brackets (otherwise, New Entry is noted).

ABBREVIATIONS

HERITAGE AT RISK 2023 / SOC	· , ,		
SITE NAME:	Prehistoric habitation site between north and so		
DESIGNATION:	Scheduled Monument	LIST ENTRY NUMBER:	1003235
CONDITION:	Extensive significant problems	TREND:	Declining
PRINCIPAL VULNERABILITY:	Arable ploughing	NEW ENTRY?:	No
OWNER TYPE:	Private	CONTACT:	Daniel Bashford 07824 103102
SITE NAME:	Roman villa on Little Barton Hill, Tarrant Hinton	n / Tarrant Gunville	
Designation:	Scheduled Monument	LIST ENTRY NUMBER:	1002424
CONDITION:	Extensive significant problems	TREND:	Declining
PRINCIPAL VULNERABILITY:	Arable ploughing	NEW ENTRY?:	No
OWNER TYPE:	Private	CONTACT:	Daniel Bashford 07824 103102
SITE NAME:	Bowl barrow 850 metres ESE of Hill Farm, Tarr	ant Keyneston	
DESIGNATION:	Scheduled Monument	LIST ENTRY NUMBER:	1015182
CONDITION:	Generally unsatisfactory with major localised problems	TREND:	Declining
PRINCIPAL VULNERABILITY:	Animal burrowing - extensive	NEW ENTRY?:	No
OWNER TYPE:	Private	CONTACT:	Daniel Bashford 07824 103102
SITE NAME:	Bowl barrow 600 metres south of Plantation Fal	rm, Tarrant Launcesto	on
DESIGNATION:	Scheduled Monument	LIST ENTRY NUMBER:	1015190
CONDITION:	Generally unsatisfactory with major localised problems	TREND:	Declining
PRINCIPAL VULNERABILITY:	Arable clipping	NEW ENTRY?:	No
OWNER TYPE:	Private	CONTACT:	Daniel Bashford 07824 103102
SITE NAME:	Bowl barrow on The Cliff 680 metres east of Lu	iton Farm, Tarrant Ra	wston
DESIGNATION:	Scheduled Monument	LIST ENTRY NUMBER:	1015187
CONDITION:	Extensive significant problems	TREND:	Declining
PRINCIPAL VULNERABILITY:	Arable ploughing	NEW ENTRY?:	No
OWNER TYPE:	Commercial company	CONTACT:	Daniel Bashford 07824 103102
SITE NAME:	Bowl barrow on The Cliff 680 metres NNW of	Smith's Cottages, Tar	rant Rawston
DESIGNATION:	Scheduled Monument	LIST ENTRY NUMBER:	1015186
CONDITION:	Extensive significant problems	TREND:	Declining
PRINCIPAL VULNERABILITY:	Arable ploughing	NEW ENTRY?:	No
OWNER TYPE:	Commercial company	CONTACT:	Daniel Bashford 07824 103102
SITE NAME:	Long barrow and two bowl barrows 140 metres	s north west of Dorm	y House, Tarrant Rawston
DESIGNATION:	Scheduled Monument	LIST ENTRY NUMBER:	1014572
CONDITION:	Generally unsatisfactory with major localised problems	TREND:	Declining
PRINCIPAL VULNERABILITY:	Scrub/tree growth	NEW ENTRY?:	No
OWNER TYPE:	Commercial company	CONTACT:	Daniel Bashford 07824 103102
SITE NAME:	Roman enclosure on Keyneston Down, Tarrant	Rawston	
DESIGNATION:	Scheduled Monument	LIST ENTRY NUMBER:	1002373
CONDITION:	Extensive significant problems	TREND:	Declining
PRINCIPAL VULNERABILITY:	Arable ploughing	NEW ENTRY?:	No
OWNER TYPE:	Commercial company	CONTACT:	Daniel Bashford 07824 103102

- Immediate risk of further rapid deterioration or loss of fabric; no
- B Immediate risk of further rapid deterioration or loss of fabric; solution agreed but not yet implemented.

 C Slow decay; no solution agreed.

- D Slow decay; solution agreed but F not yet implemented.

 E Under repair or in fair to good repair, but no user identified; or under threat of vacancy with no obvious new user (applicable only to buildings capable of beneficial use) use).
 - Repair scheme in progress and (where applicable) end use or user identified; or functionally redundant buildings with new use agreed but not yet implemented.

NOTE Last year's priority category is shown in brackets (otherwise, New Entry is noted).

ABBREVIATIONS

SITE NAME:	Four bowl barrows 710 metres north, 750 metres Tolpuddle	north west and 95	0 metres north west of Clyffe House
DESIGNATION:	Scheduled Monument	LIST ENTRY NUMBER:	1016378
CONDITION:	Extensive significant problems	TREND:	Declining
PRINCIPAL VULNERABILITY:	Arable ploughing	NEW ENTRY?:	No
OWNER TYPE:	Private	CONTACT:	Daniel Bashford 07824 103102
SITE NAME:	Stephen's Castle, a bowl barrow 720 metres east o	of Eastworth Farm,	Verwood
designation:	Scheduled Monument	LIST ENTRY NUMBER:	1021148
CONDITION:	Generally satisfactory but with significant localised problems	TREND:	Improving
PRINCIPAL VULNERABILITY:	Scrub/tree growth	NEW ENTRY?:	No
OWNER TYPE:	Local authority	CONTACT:	Daniel Bashford 07824 103102
SITE NAME:	Decoy pond and associated overnight shelter on D	Decoy Heath, Ware	ham St. Martin
DESIGNATION:	Scheduled Monument	LIST ENTRY NUMBER:	1016916
CONDITION:	Generally unsatisfactory with major localised problems	TREND:	Declining
PRINCIPAL VULNERABILITY:	Scrub/tree growth	NEW ENTRY?:	No
OWNER TYPE:	Mixed, multiple owners	CONTACT:	Daniel Bashford 07824 103102
SITE NAME:	Light Anti-aircraft battery on Holton Heath, 210 m	netres west of Sand	ford House, Wareham St. Martin
DESIGNATION:	Scheduled Monument	LIST ENTRY NUMBER:	1019153
CONDITION:	Extensive significant problems	TREND:	Declining
PRINCIPAL VULNERABILITY:	Collapse	NEW ENTRY?:	No
OWNER TYPE:	Private	CONTACT:	Daniel Bashford 07824 103102
SITE NAME:	Light Anti-aircraft battery on Holton Heath, 650 m	netres south east of	Sandford House, Wareham St. Mart
DESIGNATION:	Scheduled Monument	LIST ENTRY NUMBER:	1019152
CONDITION:	Generally unsatisfactory with major localised problems	TREND:	Declining
PRINCIPAL VULNERABILITY:	Deterioration - in need of management	NEW ENTRY?:	No
OWNER TYPE:	Commercial company	CONTACT:	Daniel Bashford 07824 103102
SITE NAME:	Royal Naval Cordite Factory at Holton Heath, Wa	reham St. Martin	
DESIGNATION:	Scheduled Monument, LB grade II	LIST ENTRY NUMBER:	1019151
CONDITION:	Generally unsatisfactory with major localised problems	TREND:	Declining
PRINCIPAL VULNERABILITY:	Scrub/tree growth	NEW ENTRY?:	No
OWNER TYPE:	Mixed, multiple owners	CONTACT:	Daniel Bashford 07824 103102
SITE NAME:	Two Gates (remains of chambered long barrow), \	West Compton	
DESIGNATION:	Scheduled Monument	LIST ENTRY NUMBER:	1002685
CONDITION:	Extensive significant problems	TREND:	Declining
PRINCIPAL VULNERABILITY:	Arable ploughing	NEW ENTRY?:	No
OWNER TYPE:	Private	CONTACT:	Daniel Bashford 07824 103102

- Immediate risk of further rapid deterioration or loss of fabric; no
- B Immediate risk of further rapid deterioration or loss of fabric; solution agreed but not yet implemented.

 C Slow decay; no solution agreed.

- D Slow decay; solution agreed but F not yet implemented.

 E Under repair or in fair to good repair, but no user identified; or under threat of vacancy with no obvious new user (applicable only to buildings capable of beneficial use) use).

Repair scheme in progress and (where applicable) end use or user identified; or functionally redundant buildings with new use agreed but not yet implemented.

NOTE Last year's priority category is shown in brackets (otherwise, New Entry is noted).

ABBREVIATIONS

SITE NAME:	Bindon Hill camp, West Lulworth / East Lulworth				
DESIGNATION:	Scheduled Monument, part in CA, WHS	LIST ENTRY NUMBER:	1002705		
CONDITION:	Generally unsatisfactory with major localised problems	TREND:	Declining		
PRINCIPAL VULNERABILITY:	Coastal erosion	NEW ENTRY?:	No		
OWNER TYPE:	Private	CONTACT:	Daniel Bashford 07824 103102		
SITE NAME:	Parley Barrow, a bowl barrow on the corner of Ellesfield Drive and Druid's Close, West Parley				
DESIGNATION:	Scheduled Monument	LIST ENTRY NUMBER:	1015792		
CONDITION:	Generally unsatisfactory with major localised problems	TREND:	Declining		
PRINCIPAL VULNERABILITY:	Animal burrowing - extensive	NEW ENTRY?:	No		
OWNER TYPE:	Private, multiple owners	CONTACT:	Daniel Bashford 07824 103102		
SITE NAME:	Sandsfoot Castle, Weymouth				
DESIGNATION:	Scheduled Monument and Listed Building grade II*, WHS	LIST ENTRY NUMBER:	1020062 and 1096763		
CONDITION:	Generally satisfactory but with significant localised problems	TREND:	Unknown		
PRINCIPAL VULNERABILITY:	Coastal erosion	NEW ENTRY?:	No		
OWNER TYPE:	Local authority	CONTACT:	John Ette 0117 975 0687		
SITE NAME:	Three bowl barrows 530 metres and 350 metres n	orth east of Whitc	ombe Barn, Whitcombe		
DESIGNATION:	Scheduled Monument	LIST ENTRY NUMBER:	1019413		
CONDITION:	Extensive significant problems	TREND:	Declining		
PRINCIPAL VULNERABILITY:	Arable ploughing	NEW ENTRY?:	No		
OWNER TYPE:	Private	CONTACT:	Daniel Bashford 07824 103102		
SITE NAME:	Culliford Tree long barrow and group of round bar	rows, Whitcombe	/ Broadmayne		
DESIGNATION:	Scheduled Monument	LIST ENTRY NUMBER:	1003304		
CONDITION:	Generally unsatisfactory with major localised problems	TREND:	Declining		
PRINCIPAL VULNERABILITY:	Arable ploughing	NEW ENTRY?:	No		
OWNER TYPE:	Mixed, multiple owners	CONTACT:	Daniel Bashford 07824 103102		
SITE NAME:	Oval barrow and three bowl barrows 250 metres a Broadmayne	and 330 metres sou	uth of Whitcombe Barn, Whitcombe		
DESIGNATION:	Scheduled Monument	LIST ENTRY NUMBER:	1019414		
CONDITION:	Extensive significant problems	TREND:	Declining		
PRINCIPAL VULNERABILITY:	Arable ploughing	NEW ENTRY?:	No		
OWNER TYPE:	Private	CONTACT:	Daniel Bashford 07824 103102		
SITE NAME:	Barrows near Water Lake, Wimborne St. Giles				
designation:	Scheduled Monument	LIST ENTRY NUMBER:	1002795		
CONDITION:	Unknown	TREND:	Declining		
PRINCIPAL VULNERABILITY:	Forestry	NEW ENTRY?:	No		
			Daniel Bashford 07824 103102		

- C Slow decay; no solution agreed.
- Immediate risk of further rapid deterioration or loss of fabric; no solution agreed. Immediate risk of further rapid deterioration or loss of fabric; solution agreed but not yet implemented.

 D Slow decay; solution agreed but F not yet implemented. Under repair or in fair to good repair, but no user identified; or under threat of vacancy with no obvious new user (applicable only to buildings capable of beneficial list). use).

Repair scheme in progress and (where applicable) end use or user identified; or functionally redundant buildings with new use agreed but not yet implemented.

NOTE Last year's priority category is shown in brackets (otherwise, New Entry is noted).

SITE NAME:	Barrows in and near St Giles Park, Wimborne St. C	Giles / Edmondsham	1
DESIGNATION:	Scheduled Monument, RPG grade II*	LIST ENTRY NUMBER:	1002782
CONDITION:	Generally satisfactory but with significant localised problems	TREND:	Declining
PRINCIPAL VULNERABILITY:	Animal burrowing - extensive	NEW ENTRY?:	No
OWNER TYPE:	Private	CONTACT:	Daniel Bashford 07824 103102
SITE NAME:	Two round barrows north of Came Farm, Winterb	orne Came	
DESIGNATION:	Scheduled Monument	LIST ENTRY NUMBER:	1002828
CONDITION:	Extensive significant problems	TREND:	Declining
PRINCIPAL VULNERABILITY:	Arable ploughing	NEW ENTRY?:	No
OWNER TYPE:	Private	CONTACT:	Daniel Bashford 07824 103102
SITE NAME:	Bowl barrow 150 metres north east of Dunbury, V	Vinterborne Hough	nton
DESIGNATION:	Scheduled Monument	LIST ENTRY NUMBER:	1014758
CONDITION:	Generally unsatisfactory with major localised problems	TREND:	Declining
PRINCIPAL VULNERABILITY:	Scrub/tree growth	NEW ENTRY?:	No
OWNER TYPE:	Private	CONTACT:	Daniel Bashford 07824 103102
SITE NAME:	Bowl barrow 500 metres south of West Down Bar	n, Winterborne Ki	ingston
DESIGNATION:	Scheduled Monument	LIST ENTRY NUMBER:	1020986
CONDITION:	Generally satisfactory but with significant localised problems	TREND:	Declining
PRINCIPAL VULNERABILITY:	Arable ploughing	NEW ENTRY?:	No
OWNER TYPE:	Private	CONTACT:	Daniel Bashford 07824 103102
SITE NAME:	Bowl barrow 550 metres north of North Down Ba	ırn, Winterborne K	Cingston
DESIGNATION:	Scheduled Monument	LIST ENTRY NUMBER:	1014852
CONDITION:	Extensive significant problems	TREND:	Declining
PRINCIPAL VULNERABILITY:	Arable ploughing	NEW ENTRY?:	No
OWNER TYPE:	Private	CONTACT:	Daniel Bashford 07824 103102
SITE NAME:	Bowl barrow 560 metres NNE of North Down Ba	rn, Winterborne K	ingston
DESIGNATION:	Scheduled Monument	LIST ENTRY NUMBER:	1014853
CONDITION:	Extensive significant problems	TREND:	Declining
PRINCIPAL VULNERABILITY:	Arable ploughing	NEW ENTRY?:	No
OWNER TYPE:	Private	CONTACT:	Daniel Bashford 07824 103102
SITE NAME:	Round barrow cemetery immediately south east of	Maiden Castle, W	interborne Monkton
DESIGNATION:	Scheduled Monument	LIST ENTRY NUMBER:	1015778
CONDITION:	Extensive significant problems	TREND:	Declining
PRINCIPAL VULNERABILITY:	Arable ploughing	NEW ENTRY?:	No
OWNER TYPE:	Private, multiple owners	CONTACT:	Daniel Bashford 07824 103102
SITE NAME:	Group of barrows south of Goldsmith's Plantation,	Winterborne St. N	1artin
DESIGNATION:	Scheduled Monument	LIST ENTRY NUMBER:	1002810
CONDITION:	Extensive significant problems	TREND:	Declining
DDINIGIDAL VILIA IEDA DILITY	Arable ploughing	NEW ENTRY?:	No
PRINCIPAL VULNERABILITY:	Al able ploughing		140
OWNER TYPE:	Mixed, multiple owners	CONTACT:	Daniel Bashford 07824 103102

- Immediate risk of further rapid deterioration or loss of fabric; no
- B Immediate risk of further rapid deterioration or loss of fabric; solution agreed but not yet implemented.

 C Slow decay; no solution agreed.

- D Slow decay; solution agreed but F not yet implemented.

 E Under repair or in fair to good repair, but no user identified; or under threat of vacancy with no obvious new user (applicable only to buildings capable of beneficial use) use).

Repair scheme in progress and (where applicable) end use or user identified; or functionally redundant buildings with new use agreed but not yet implemented.

NOTE Last year's priority category is shown in brackets (otherwise, New Entry is noted).

HERITAGE AT RISK 2023 / SOL	JTH WEST / DORSET (UA)		
SITE NAME:	Group of round barrows near Eweleaze Barn, V	Vinterborne St. Martir	1
DESIGNATION:	Scheduled Monument	LIST ENTRY NUMBER:	1002756
CONDITION:	Extensive significant problems	TREND:	Declining
PRINCIPAL VULNERABILITY:	Animal burrowing - extensive	NEW ENTRY?:	No
OWNER TYPE:	Mixed, multiple owners	CONTACT:	Daniel Bashford 07824 103102
SITE NAME:	Group of round barrows on and to east of Grea	t Hill, Winterborne S	t. Martin
DESIGNATION:	Scheduled Monument	LIST ENTRY NUMBER:	1004564
CONDITION:	Generally unsatisfactory with major localised problems	TREND:	Declining
PRINCIPAL VULNERABILITY:	Animal burrowing - extensive	NEW ENTRY?:	No
OWNER TYPE:	Commercial company, multiple owners	CONTACT:	Daniel Bashford 07824 103102
SITE NAME:	Round barrows on Grove Hill, Winterborne St.	Martin	
DESIGNATION:	Scheduled Monument	LIST ENTRY NUMBER:	1002757
CONDITION:	Extensive significant problems	TREND:	Declining
PRINCIPAL VULNERABILITY:	Arable ploughing	NEW ENTRY?:	No
OWNER TYPE:	Mixed, multiple owners	CONTACT:	Daniel Bashford 07824 103102
SITE NAME:	Three barrows south of Hart Hill Plantation, W	interborne St. Martin	
DESIGNATION:	Scheduled Monument	LIST ENTRY NUMBER:	1002814
CONDITION:	Extensive significant problems	TREND:	Declining
PRINCIPAL VULNERABILITY:	Arable ploughing	NEW ENTRY?:	No
OWNER TYPE:	Private	CONTACT:	Daniel Bashford 07824 103102
SITE NAME:	Bowl barrow 25 metres south of Whitechurch I	Hill Barn, Winterborn	e Whitechurch
DESIGNATION:	Scheduled Monument	LIST ENTRY NUMBER:	1013788
CONDITION:	Extensive significant problems	TREND:	Declining
PRINCIPAL VULNERABILITY:	Arable ploughing	NEW ENTRY?:	No
OWNER TYPE:	Private	CONTACT:	Daniel Bashford 07824 103102
SITE NAME:	Bell barrow 100 metres south of Winterbourne cemetery, Winterbourne Abbas	Poor Lot, part of the	Winterbourne Poor Lot round barrow
DESIGNATION:	Scheduled Monument	LIST ENTRY NUMBER:	1012027
CONDITION:	Generally unsatisfactory with major localised problems	TREND:	Declining
PRINCIPAL VULNERABILITY:	Arable clipping	NEW ENTRY?:	No
OWNER TYPE:	Private	CONTACT:	Daniel Bashford 07824 103102
SITE NAME:	Bowl barrow 400 metres north east of Manor F Winterbourne Abbas	arm, part of the Poun	d Hill round barrow cemetery,
DESIGNATION:	Scheduled Monument	LIST ENTRY NUMBER:	1011692
CONDITION:	Generally unsatisfactory with major localised problems	TREND:	Declining
PRINCIPAL VULNERABILITY:	Arable clipping	NEW ENTRY?:	No
OWNER TYPE:	Unknown	CONTACT:	Daniel Bashford 07824 103102

- Immediate risk of further rapid deterioration or loss of fabric; no
- B Immediate risk of further rapid deterioration or loss of fabric; solution agreed but not yet implemented.

 C Slow decay; no solution agreed.

- D Slow decay; solution agreed but F not yet implemented.

 E Under repair or in fair to good repair, but no user identified; or under threat of vacancy with no obvious new user (applicable only to buildings capable of beneficial use) use).
 - Repair scheme in progress and (where applicable) end use or user identified; or functionally redundant buildings with new use agreed but not yet implemented.

NOTE Last year's priority category is shown in brackets (otherwise, New Entry is noted).

SITE NAME:	Bowl barrow 450 metres north east of Manor Farr Winterbourne Abbas	n, part of the Poun	d Hill round barrow cemetery,
DESIGNATION:	Scheduled Monument	LIST ENTRY NUMBER:	1011691
CONDITION:	Generally unsatisfactory with major localised problems	TREND:	Declining
PRINCIPAL VULNERABILITY:	Scrub/tree growth	NEW ENTRY?:	No
OWNER TYPE:	Unknown	CONTACT:	Daniel Bashford 07824 103102
SITE NAME:	Bowl barrow 700 metres NNW of Whitefriars Bro	oiler Houses, Winte	erbourne Abbas
DESIGNATION:	Scheduled Monument	LIST ENTRY NUMBER:	1011690
CONDITION:	Generally satisfactory but with significant localised problems	TREND:	Stable
PRINCIPAL VULNERABILITY:	Arable ploughing	NEW ENTRY?:	No
OWNER TYPE:	Private	CONTACT:	Daniel Bashford 07824 103102
SITE NAME:	Bowl barrow 850 metres north west of Whitefrian	s Broiler Houses, \	Winterbourne Abbas
DESIGNATION:	Scheduled Monument	LIST ENTRY NUMBER:	1011689
CONDITION:	Generally satisfactory but with significant localised problems	TREND:	Stable
PRINCIPAL VULNERABILITY:	Arable ploughing	NEW ENTRY?:	No
OWNER TYPE:	Private	CONTACT:	Daniel Bashford 07824 103102
SITE NAME:	Bowl barrow and pond barrow within Well Bottor barrow cemetery, Winterbourne Abbas	m Wood, part of th	ne Winterbourne Poor Lot round
DESIGNATION:	Scheduled Monument	LIST ENTRY NUMBER:	1012028
CONDITION:	Extensive significant problems	TREND:	Declining
PRINCIPAL VULNERABILITY:	Scrub/tree growth	NEW ENTRY?:	No
OWNER TYPE:	Private	CONTACT:	Daniel Bashford 07824 103102
SITE NAME:	Triple barrow and bowl barrow forming part of a barrow and bowl barrow forming part of a barrow		nd part of an associated field system 2
DESIGNATION:	Scheduled Monument	LIST ENTRY NUMBER:	1012030
CONDITION:	Generally satisfactory but with significant localised problems	TREND:	Declining
PRINCIPAL VULNERABILITY:	Animal burrowing - extensive	NEW ENTRY?:	No
OWNER TYPE:	Unknown	CONTACT:	Daniel Bashford 07824 103102
SITE NAME:	Two bell barrows 15 metres north of Well Botton Winterbourne Abbas	n Wood, part of th	e Poor Lot round barrow cemetery,
DESIGNATION:	Scheduled Monument	LIST ENTRY NUMBER:	1012029
CONDITION:	Generally unsatisfactory with major localised problems	TREND:	Declining
PRINCIPAL VULNERABILITY:	Scrub/tree growth	NEW ENTRY?:	No
OWNER TYPE:	Unknown	CONTACT:	Daniel Bashford 07824 103102
SITE NAME:	Four round barrows north west of Blagdon Barn, \	Winterbourne Stee	pleton
DESIGNATION:	Scheduled Monument	LIST ENTRY NUMBER:	1002750
CONDITION:	Extensive significant problems	TREND:	Declining
PRINCIPAL VULNERABILITY:	Arable ploughing	NEW ENTRY?:	No
OWNER TYPE:	Commercial company	CONTACT:	Daniel Bashford 07824 103102

- Immediate risk of further rapid deterioration or loss of fabric; no
- B Immediate risk of further rapid deterioration or loss of fabric; solution agreed but not yet implemented.

 C Slow decay; no solution agreed.

- D Slow decay; solution agreed but F not yet implemented.

 E Under repair or in fair to good repair, but no user identified; or under threat of vacancy with no obvious new user (applicable only to buildings capable of beneficial use) use).

Repair scheme in progress and (where applicable) end use or user identified; or functionally redundant buildings with new use agreed but not yet implemented.

NOTE Last year's priority category is shown in brackets (otherwise, New Entry is noted).

ABBREVIATIONS

SITE NAME:	Round barrow on Pound Hill, Winterbourne Ste	oploton	
DESIGNATION:	Scheduled Monument	LIST ENTRY NUMBER:	1002870
CONDITION:	Extensive significant problems	TREND:	Declining
PRINCIPAL VULNERABILITY:	Arable ploughing	NEW ENTRY?:	No
OWNER TYPE:	Private	CONTACT:	Daniel Bashford 07824 103102
OWNER THE.	FIIVate	CONTACT.	Daniel Basillord 07624 103102
SITE NAME:	Round barrow south west of village, Winterbou	rne Steepleton	
DESIGNATION:	Scheduled Monument	LIST ENTRY NUMBER:	1002751
CONDITION:	Generally unsatisfactory with major localised problems	TREND:	Declining
PRINCIPAL VULNERABILITY:	Animal burrowing - moderate	NEW ENTRY?:	No
OWNER TYPE:	Commercial company	CONTACT:	Daniel Bashford 07824 103102
SITE NAME:	Round barrows on Sheep Down, Winterbourne	Steepleton	
DESIGNATION:	Scheduled Monument	LIST ENTRY NUMBER:	1003306
CONDITION:	Extensive significant problems	TREND:	Declining
PRINCIPAL VULNERABILITY:	Arable ploughing	NEW ENTRY?:	No
OWNER TYPE:	Private	CONTACT:	Daniel Bashford 07824 103102
SITE NAME:	Two conjoined bowl barrows 550 metres north	east of Manor Farm,	Pound Hill, Winterbourne Steepleton
DESIGNATION:	Scheduled Monument	LIST ENTRY NUMBER:	1002687
CONDITION:	Extensive significant problems	TREND:	Declining
PRINCIPAL VULNERABILITY:	Arable ploughing	NEW ENTRY?:	No
OWNER TYPE:	Private	CONTACT:	Daniel Bashford 07824 103102
SITE NAME:	Two round barrows on North Hill, Winterbour	ne Steepleton	
designation:	Scheduled Monument	LIST ENTRY NUMBER:	1002865
CONDITION:	Generally unsatisfactory with major localised problems	TREND:	Declining
PRINCIPAL VULNERABILITY:	Arable clipping	NEW ENTRY?:	No
OWNER TYPE:	Commercial company	CONTACT:	Daniel Bashford 07824 103102
SITE NAME:	Group of barrows near Big Wood, Winterbourn	ne Steepleton / Winte	rbourne Abbas
designation:	Scheduled Monument, part in RPG grade II	LIST ENTRY NUMBER:	1002696
CONDITION:	Generally unsatisfactory with major localised problems	TREND:	Declining
PRINCIPAL VULNERABILITY:	Scrub/tree growth	NEW ENTRY?:	No
	Scrub/tree growth Private	NEW ENTRY?: CONTACT:	No Daniel Bashford 07824 103102
OWNER TYPE:	•	CONTACT:	Daniel Bashford 07824 103102
OWNER TYPE: SITE NAME:	Private Group of henge monuments, an associated group	CONTACT:	Daniel Bashford 07824 103102
OWNER TYPE: SITE NAME: DESIGNATION:	Private Group of henge monuments, an associated grou at Knowlton, Woodlands	contact:	Daniel Bashford 07824 103102 a Saxon cemetery and a Norman church
PRINCIPAL VULNERABILITY: OWNER TYPE: SITE NAME: DESIGNATION: CONDITION: PRINCIPAL VULNERABILITY:	Private Group of henge monuments, an associated group at Knowlton, Woodlands Scheduled Monument, LB grade II*	CONTACT: p of round barrows, a LIST ENTRY NUMBER:	Daniel Bashford 07824 103102 Saxon cemetery and a Norman church 1020580

- B Immediate risk of further rapid deterioration or loss of fabric; solution agreed but not yet implemented.

 C Slow decay; no solution agreed.

- Immediate risk of further rapid deterioration or loss of fabric; no solution agreed. Immediate risk of further rapid deterioration or loss of fabric; solution agreed but not yet implemented.

 Slow decay: solution agreed but for yet implemented. Under repair or in fair to good repair, but no user identified; or under threat of vacancy with no obvious new user (applicable only to buildings capable of beneficial slow decay: no solution agreed. use).
 - Repair scheme in progress and (where applicable) end use or user identified; or functionally redundant buildings with new use agreed but not yet implemented.

NOTE Last year's priority category is shown in brackets (otherwise, New Entry is noted).

ABBREVIATIONS

SITE NAME:	Round barrow cemetery south of New Barn Farm	, associated with th	e Knowlton Circles, Woodlands
DESIGNATION:	Scheduled Monument	LIST ENTRY NUMBER:	1020582
CONDITION:	Extensive significant problems	TREND:	Declining
PRINCIPAL VULNERABILITY:	Arable ploughing	NEW ENTRY?:	No
OWNER TYPE:	Private, multiple owners	CONTACT:	Daniel Bashford 07824 103102
SITE NAME:	Bowl barrow 300 metres south east of Hyford Co	ttage, Wool	
DESIGNATION:	Scheduled Monument	LIST ENTRY NUMBER:	1015894
CONDITION:	Generally unsatisfactory with major localised problems	TREND:	Declining
PRINCIPAL VULNERABILITY:	Scrub/tree growth	NEW ENTRY?:	No
OWNER TYPE:	Private	CONTACT:	Daniel Bashford 07824 103102
SITE NAME:	Bowl barrow 380 metres north west of Hyford Co	ottage, Wool	
DESIGNATION:	Scheduled Monument	LIST ENTRY NUMBER:	1015895
CONDITION:	Generally unsatisfactory with major localised problems	TREND:	Declining
PRINCIPAL VULNERABILITY:	Scrub/tree growth	NEW ENTRY?:	No
OWNER TYPE:	Private	CONTACT:	Daniel Bashford 07824 103102
SITE NAME:	Bul Barrow, 750 metres east of Rawlsbury Camp, '	Woolland	
DESIGNATION:	Scheduled Monument	LIST ENTRY NUMBER:	1013787
CONDITION:	Generally unsatisfactory with major localised problems	TREND:	Declining
PRINCIPAL VULNERABILITY:	Scrub/tree growth	NEW ENTRY?:	No
OWNER TYPE:	Commercial company	CONTACT:	Daniel Bashford 07824 103102
SITE NAME:	Bowl barrow on Emmett's Hill, Worth Matravers		
DESIGNATION:	Scheduled Monument, WHS	LIST ENTRY NUMBER:	1017268
CONDITION:	Extensive significant problems	TREND:	Declining
PRINCIPAL VULNERABILITY:	Coastal erosion	NEW ENTRY?:	No
OWNER TYPE:	Private	CONTACT:	Daniel Bashford 07824 103102
SITE NAME:	Bowl barrow on North Hill, 400 metres north eas	t of Renscombe Far	m, Worth Matravers
DESIGNATION:	Scheduled Monument	LIST ENTRY NUMBER:	1017269
CONDITION:	Extensive significant problems	TREND:	Declining
PRINCIPAL VULNERABILITY:	Arable ploughing	NEW ENTRY?:	No
OWNER TYPE:	Private	CONTACT:	Daniel Bashford 07824 103102
SITE NAME:	Bowl barrow one kilometre south west of Manor	Farm, Wraxall	
DESIGNATION:	Scheduled Monument	LIST ENTRY NUMBER:	1015051
CONDITION:	Generally satisfactory but with significant localised problems	TREND:	Declining
PRINCIPAL VULNERABILITY:	Arable ploughing	NEW ENTRY?:	No
OWNER TYPE:	Private	CONTACT:	Daniel Bashford 07824 103102

- Immediate risk of further rapid deterioration or loss of fabric; no
- B Immediate risk of further rapid deterioration or loss of fabric; solution agreed but not yet implemented.

 C Slow decay; no solution agreed.

- D Slow decay; solution agreed but F not yet implemented.

 E Under repair or in fair to good repair, but no user identified; or under threat of vacancy with no obvious new user (applicable only to buildings capable of beneficial use) use).

Repair scheme in progress and (where applicable) end use or user identified; or functionally redundant buildings with new use agreed but not yet implemented.

NOTE Last year's priority category is shown in brackets (otherwise, New Entry is noted).

OWNER TYPE:

LIST ENTRY NUMBER:

SITE NAME:	Linear boundary and section of Roman road, 550 metres south east of Ashmore Farm, Tollard Royal / Ashmore			
DESIGNATION:	Scheduled Monur	ment	LIST ENTRY NUMBER:	1020728
CONDITION:	Extensive significa	nt problems	TREND:	Declining
PRINCIPAL VULNERABILITY:	Arable ploughing	Arable ploughing		No
OWNER TYPE:	Private, multiple o	owners	CONTACT:	Nick Croxson 07795 665645
	SITE NAME:	Kingston Maurward, Stinsford	Designed landsca	ape around early C18 house with notable



© Historic England

SITE NAME:	Kingston Maurward, Stinsford
DESIGNATION:	Registered Park and Garden grade II*, 8 LBs, part in SM, part in CA
CONDITION:	Generally unsatisfactory with major localised problems
VULNERABILITY:	Medium
TREND:	Stable
NEW ENTRY?:	No

1000719

Educational (state sector)

Edwardian gardens open to the public. House forms nucleus of expanding land-based college. Many post-war buildings which impact on view lines and appreciation of designed landscape. In 2011 Natural England grant-aided a restoration plan for part of the park. Historic England has been consulted on a new masterplan to guide future development of the college.

Contact: Jo McAllister 0117 975 0696

DORSET (OFF)

DORSET (OFF)

SITE NAME:	Valentine Tank Assemblage, Poole Bay		
DESIGNATION:	Scheduled Monument	LIST ENTRY NUMBER:	1459754
CONDITION:		TREND:	Stable
PRINCIPAL VULNERABILITY:	Other	NEW ENTRY?:	Yes
OWNER TYPE:	Government or agency	CONTACT:	Terence Newman 07425630236

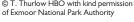
EXMOOR (NP)



© T. Thurlow HBO with kind permission

SITE NAME:	Dovecote at Little Blackford, Selworthy, Somerset Council (UA)
DESIGNATION:	Scheduled Monument, LB grade II*
CONDITION:	Poor
OCCUPANCY:	Vacant/not in use
PRIORITY CATEGORY:	A (A)

This dovecote which survives well requires some repointing, limewashing and repairs to the roof covering in order to secure it in good condition.



	"
CONDITION:	Poor
OCCUPANCY:	Vacant/not in use
PRIORITY CATEGORY:	A (A)
OWNER TYPE:	Charity (heritage)
LIST ENTRY NUMBER:	1020774

Contact: John Ette 0117 975 0687



© T. Thurlow HBO with kind permission of Exmoor National Park Authority

SITE NAME:	Packhorse Bridge about 50 metres west of Lyncombe, Winsford, Somerset Council (UA)
DESIGNATION:	Listed Building grade II*
CONDITION:	Poor
OCCUPANCY:	N/A
PRIORITY CATEGORY:	C (C)
OWNER TYPE:	Private
LIST ENTRY NUMBER:	1174159

Packhorse Bridge. C17-C18, possibly earlier. Lias. Dry stone flat bedded rubble; single span, pointed arch; rubble voussoirs; curved abutments; parapet of undressed stone set on end, ramped up to centre. Hump-backed bridge with remains of pebble pathway. A recent condition survey has identified loss or covering of cobble pathway, partial loss of parapet, cracking above the arch and extensive plant growth including ivy and large saplings rooting into fabric. Historic England has met the owners to discuss repairs.

Contact: Matthew Knight 01179 750675

PRIORITY CATEGORIES

- Immediate risk of further rapid deterioration or loss of fabric; no
- solution agreed. Immediate risk of further rapid deterioration or loss of fabric; solution agreed but not yet implemented.
- Slow decay; no solution agreed.
- Slow decay; solution agreed but F not yet implemented.
- Under repair or in fair to good repair, but no user identified; or under threat of vacancy with no obvious new user (applicable only to buildings capable of beneficial
- Repair scheme in progress and (where applicable) end use or user identified; or functionally redundant buildings with new use agreed but not yet implemented.

Last year's priority category is shown in brackets (otherwise, New Entry is noted).

ABBREVIATIONS

Conservation Area Listed Building Local Planning Authority National Park I PA ΝP Registered Park and Garden Scheduled Monument UA Unitary Authority
WHS World Heritage Site

CITE NIAME.		14)	
SITE NAME:	Bury Castle, Brompton Regis, Somerset Council (U		100/170
DESIGNATION:	Scheduled Monument	LIST ENTRY NUMBER:	1006170
CONDITION:	Generally satisfactory but with significant localised problems	TREND:	Declining
PRINCIPAL VULNERABILITY:	Bracken	NEW ENTRY?:	No
OWNER TYPE:	Private	CONTACT:	Charlotte Russell 07889 808138
SITE NAME:	Bat's Castle: a small multivallate hillfort and associa	ted outwork, Carh	ampton, Somerset Council (UA)
DESIGNATION:	Scheduled Monument, RPG grade II*	LIST ENTRY NUMBER:	1007667
CONDITION:	Generally unsatisfactory with major localised problems	TREND:	Declining
PRINCIPAL VULNERABILITY:	Bracken	NEW ENTRY?:	No
OWNER TYPE:	Crown	CONTACT:	Charlotte Russell 07889 808138
SITE NAME:	Mounsey Castle, Dulverton, Somerset Council (UA	A)	
DESIGNATION:	Scheduled Monument	LIST ENTRY NUMBER:	1021357
CONDITION:	Extensive significant problems	TREND:	Improving
PRINCIPAL VULNERABILITY:	Bracken	NEW ENTRY?:	No
OWNER TYPE:	Private	CONTACT:	Charlotte Russell 07889 808138
SITE NAME:	Black Ball Camp: a later prehistoric defended settle	ement on Gallox Hi	II, Dunster, Somerset Council (UA)
DESIGNATION:	Scheduled Monument, RPG grade II*	LIST ENTRY NUMBER:	1007668
CONDITION:	Extensive significant problems	TREND:	Declining
PRINCIPAL VULNERABILITY:	Bracken	NEW ENTRY?:	No
OWNER TYPE:	Crown	CONTACT:	Charlotte Russell 07889 808138
SITE NAME:	St Leonard's Well, Dunster, Somerset Council (UA	St Leonard's Well, Dunster, Somerset Council (UA)	
DESIGNATION:	Scheduled Monument	LIST ENTRY NUMBER:	1021154
CONDITION:	Generally satisfactory but with significant localised problems	TREND:	Improving
PRINCIPAL VULNERABILITY:	Deterioration - in need of management	NEW ENTRY?:	No
OWNER TYPE:	Crown	CONTACT:	Charlotte Russell 07889 808138
SITE NAME:	Almsworthy Common: a stone alignment 560 metr Council (UA)	es south west of C	hetsford Bridge, Exford, Somerset
DESIGNATION:	Scheduled Monument	LIST ENTRY NUMBER:	1015017
CONDITION:	Generally satisfactory but with minor localised problems	TREND:	Stable
PRINCIPAL VULNERABILITY:	Stock erosion - localised/limited	NEW ENTRY?:	No
OWNER TYPE:	Charity (heritage)	CONTACT:	Charlotte Russell 07889 808138
SITE NAME:	Cow Castle, Exmoor, Somerset Council (UA)		
DESIGNATION:	Scheduled Monument	LIST ENTRY NUMBER:	1002955
CONDITION:	Generally satisfactory but with significant localised problems	TREND:	Stable
PRINCIPAL VULNERABILITY:	Bracken	NEW ENTRY?:	No
OWNER TYPE:			

- Immediate risk of further rapid deterioration or loss of fabric; no
- B Immediate risk of further rapid deterioration or loss of fabric; solution agreed but not yet implemented.

 C Slow decay; no solution agreed.

- D Slow decay; solution agreed but F not yet implemented.

 E Under repair or in fair to good repair, but no user identified; or under threat of vacancy with no obvious new user (applicable only to buildings capable of beneficial use) use).

Repair scheme in progress and (where applicable) end use or user identified; or functionally redundant buildings with new use agreed but not yet implemented.

NOTE Last year's priority category is shown in brackets (otherwise, New Entry is noted).

ABBREVIATIONS

SITE NAME:	Kittuck stone setting and cairn, 200 metres south (UA)	west of Three Com	bes Foot, Exmoor, Somerset Council
DESIGNATION:	Scheduled Monument	LIST ENTRY NUMBER:	1014284
CONDITION:	Extensive significant problems	TREND:	Declining
PRINCIPAL VULNERABILITY:	Vehicle damage/erosion - extensive	NEW ENTRY?:	No
OWNER TYPE:	Local authority	CONTACT:	Charlotte Russell 07889 808138
SITE NAME:	Allerford packhorse bridge, immediately north of	Cross Lane Farm, So	elworthy, Somerset Council (UA)
DESIGNATION:	Scheduled Monument, CA	LIST ENTRY NUMBER:	1020776
CONDITION:	Generally satisfactory but with significant localised problems	TREND:	Declining
PRINCIPAL VULNERABILITY:	Deterioration - in need of management	NEW ENTRY?:	No
OWNER TYPE:	Mixed, multiple owners	CONTACT:	Charlotte Russell 07889 808138
SITE NAME:	Earthwork enclosure on Rodhuish Common, 300 metres west of Moor Barn, Withycombe, Somerset Council (UA)		
DESIGNATION:	Scheduled Monument	LIST ENTRY NUMBER:	1021122
CONDITION:	Generally unsatisfactory with major localised problems	TREND:	Declining
PRINCIPAL VULNERABILITY:	Bracken	NEW ENTRY?:	No
OWNER TYPE:	Crown	CONTACT:	Charlotte Russell 07889 808138
SITE NAME:	Brewer's Castle, Withypool and Hawkridge, Some	rset Council (UA)	
DESIGNATION:	Scheduled Monument	LIST ENTRY NUMBER:	1021358
CONDITION:	Generally unsatisfactory with major localised problems	TREND:	Declining
PRINCIPAL VULNERABILITY:	Scrub/tree growth	NEW ENTRY?:	No
OWNER TYPE:	Private	CONTACT:	Charlotte Russell 07889 808138

GLOUCESTERSHIRE

CHELTENHAM



SITE NAME:	Church of St Mark, Church Road, Cheltenham
DESIGNATION:	Listed Place of Worship grade II
CONDITION:	Poor
PRIORITY CATEGORY:	C (C)
OWNER TYPE:	Religious organisation
LIST ENTRY NUMBER:	1386790

Parish church built in 1860-6 by John Middleton, with transepts of 1888. Drilled Cotswold stone with Bath stone quoins and dressings, Forest of Dean stone forming alternating polychromy in voussoirs (wedge shaped stones), red tile roof. Gothic Revival, Decorated style. Nave roof is in poor condition. Plain clay tile loss on the north vestry and chancel roofs were repaired in 2015. Water ingress in some areas is exacerbating the poor condition of the interior.

Contact: Chris Miners 0117 975 1355



© Historic England

SITE NAME:	Church of St Luke, College Road, Cheltenham
DESIGNATION:	Listed Place of Worship grade II, CA
CONDITION:	Poor
PRIORITY CATEGORY:	D (D)
OWNER TYPE:	Religious organisation

LIST ENTRY NUMBER: 1387880

Church built in 1853-4 by Frederick W Ordish, partly intended for pupils from nearby Cheltenham College. Drilled Cotswold stone with ashlar quoins and dressings and with plain tile roof. Middle Pointed style. The roof covering remains in poor condition although the lady chapel, vestry and chancel roofs have been repaired with a cultural recovery fund grant. The most serious damage to the interiors caused by water ingress has been addressed. The rainwater goods were repaired in 2016 but clerestory rainwater goods are still to be repaired.

Contact: Chris Miners 0117 975 1355

PRIORITY CATEGORIES

- Immediate risk of further rapid deterioration or loss of fabric; no
- solution agreed. Immediate risk of further rapid deterioration or loss of fabric; solution agreed but not yet implemented.
- C Slow decay; no solution agreed.
- Slow decay; solution agreed but F not yet implemented.
- Under repair or in fair to good repair, but no user identified; or under threat of vacancy with no obvious new user (applicable only to buildings capable of beneficial
- Repair scheme in progress and (where applicable) end use or user identified; or functionally redundant buildings with new use agreed but not yet implemented.

Last year's priority category is shown in brackets (otherwise, New Entry is noted).

ABBREVIATIONS

Conservation Area Listed Building Local Planning Authority National Park LPA ΝP RPG Registered Park and Garden Scheduled Monument Unitary Authority World Heritage Site

LIST ENTRY NUMBER:



© Historic England

SITE NAME:	Church of the Holy Trinity, Portland Street, Cheltenham
DESIGNATION:	Listed Place of Worship grade II*, CA
CONDITION:	Poor
PRIORITY CATEGORY:	C (New entry)
OWNER TYPE:	Religious organisation

1387583

Large urban church built in 1820-23 in the Commissioners Gothic style by GA Underwood. Rectilinear on plan with a three-stage west tower, two-stage corner towers, a large nave with north and south aisles and a shallow sanctuary. Llimestone ashlar on a sandstone plinth with a shallowpitched roof of Welsh slate. Roof repairs and stonework repairs have been carried out recently. However, the parapet of the tower is now structurally problematic and has had temporary strapping added.

Commemorative monument (1770s) decaying on one side and the railings are displaced and in poor condition. Basic maintenance has been undertaken, but no significant

Contact: Chris Miners 0117 975 1355

COTSWOLD



© Historic England Archive

SITE NAME:	Elizabeth Pengree Memorial, The Square, Blockley
DESIGNATION:	Listed Building grade II*, CA
CONDITION:	Poor
OCCUPANCY:	N/A
PRIORITY CATEGORY:	C (C)
OWNER TYPE:	Unknown

1341728

Contact: Chris Miners 0117 975 1355

Contact: Stephen Guy 0117 975 0725

repairs.



© Historic England

SITE NAME:	Dollar Street House and attached Steps, Railing Bases and Ironwork, 30 and 32, Dollar Street, Cirencester
DESIGNATION:	Listed Building grade II*, CA
CONDITION:	Poor
OCCUPANCY:	Part occupied/part in use
PRIORITY CATEGORY:	C (C)
OWNER TYPE:	Private
LIST ENTRY NUMBER:	1280530

Dollar House has been unoccupied since 2008 when it was used as offices for J Rothschild Assurance Group. In 2015 consent was granted to convert the property into three residential dwellings, although the works have yet to be fully implemented. At the time of the previous applications the submitted information detailed the disrepair of the building's interior as a result of water ingress and this has continued to worsen since. We are working with Cotswold District Council to engage with the property owner.

© Historic England

SITE NAME:	Alfreds Hall, Cirencester Park, Cirencester
DESIGNATION:	Listed Building grade II*, RPG grade I
CONDITION:	Very bad
OCCUPANCY:	N/A
PRIORITY CATEGORY:	B (B)
OWNER TYPE:	Private
LIST ENTRY NUMBER:	1298719

Folly, begun 1721, designed by Lord Bathurst with Alexander Pope's advice, completed 1732. Probably the earliest C18 mock-Gothic castle; part former house, part banqueting house and part mock ruin. Located in Oakley Wood, with rides radiating from it through the wood. The building is in very bad condition and continues to deteriorate although some consolidation took place in 2021. Plans for full repairs are under discussion with the estate.

		T	
	6.07		
	J		
		48	

© Historic England

SITE NAME:	Dovecote at the Manor House, Lower Slaughter
DESIGNATION:	Listed Building grade II*, CA
CONDITION:	Poor
OCCUPANCY:	Vacant/not in use
PRIORITY CATEGORY:	C (C)
OWNER TYPE:	Commercial company

LIST ENTRY NUMBER: 1341062 A late C16 structure of coursed rubble and Cotswold stone roof. This large dovecote hosts two separate columbaria inside, built of nesting boxes from ground to the roof. It is currently without a use and in poor condition. Some emergency repairs to the roof coverings were carried out in 2018.

Contact: Katy Hoskyn 0117 975 1311

Contact: Katy Hoskyn 0117 975 1311

PRIORITY CATEGORIES

- Immediate risk of further rapid deterioration or loss of fabric; no
- solution agreed. Immediate risk of further rapid deterioration or loss of fabric; solution agreed but not yet implemented.
- Slow decay; no solution agreed.
- Slow decay; solution agreed but F not yet implemented.
- Under repair or in fair to good repair, but no user identified; or under threat of vacancy with no obvious new user (applicable only to buildings capable of beneficial
- Repair scheme in progress and (where applicable) end use or user identified; or functionally redundant buildings with new use agreed but not yet implemented.

Last year's priority category is shown in brackets (otherwise.

New Entry is noted).

I PA ΝP RPG

ABBREVIATIONS Conservation Area Listed Building Local Planning Authority National Park Registered Park and Garden Scheduled Monument Unitary Authority World Heritage Site



© Historic England

© Historic England

© Historic England

SITE NAME:	Church of St Peter, Daylesford, Adlestrop
DESIGNATION:	Listed Place of Worship grade I, CA
CONDITION:	Very bad
PRIORITY CATEGORY:	A (A)
OWNER TYPE:	Religious organisation

1341122

Parish church in the high Gothic style by JL Pearson 1863. Cruciform plan with a pyramidal spire. Limestone with red sandstone features, stone slate roofs. The stone slates are slipping or fractured and need renewal. The sandstone colonettes are heavily eroded on the outside and are structurally unsafe. The church is now owned by the St Peter's Daylesford Charitable Trust and shares services between the Church of England and the Roman Catholic church.

Contact: Chris Miners 0117 975 1355

		S.
1	THA	
		3

SITE NAME:	Church of St Mary, Barrington
DESIGNATION:	Listed Place of Worship grade II*, RPG grade II*, CA
CONDITION:	Poor
PRIORITY CATEGORY:	C (New entry)
OWNER TYPE:	Religious organisation
LIST ENTRY NUMBER:	1090369

Large parish church located in the grounds of Barrington Park. C16 nave/ north aisle and tower on C12/C13 core with C19 chancel. Cotswold stone ashlar walls and roof slates with welsh slates on shallow pitches. High level problems with leadwork to the roofs. Many masonry repair problems with damp walling at low level and around the chancel arch. Serious structural movement of the vestry.

Contact: Chris Miners 0117 975 1355



SITE NAME:	Church of St Edward, Evenlode
designation:	Listed Place of Worship grade II*, CA
CONDITION:	Poor
PRIORITY CATEGORY:	C (C)
OWNER TYPE:	Religious organisation
LIST ENTRY NUMBER:	1089794

Parish church. C12, C14, C19 vestry and porch, restoration by JEK Cutts 1879. Coursed squared and dressed limestone and sandstone. Stone slate roof. Plan: nave with north vestry, south aisle, projecting porch from west end of south aisle, west tower, chancel. The stone slate roofs, especially on the south side, have reached the end of their life and need renewal.

Contact: Chris Miners 0117 975 1355

The state of the s	

@ Historic	Fngland	

SITE NAME:	Church of St Michael, Withington
DESIGNATION:	Listed Place of Worship grade I, CA
CONDITION:	Poor
PRIORITY CATEGORY:	C (C)
OWNER TYPE:	Religious organisation

1302954

Large Anglican parish church. C12, C13, early C14, C15, restoration and minor additions by David Brandon 1872. Coursed squared and dressed limestone. Vestry; ashlar, stone slate roof. Plan; nave with projecting porch on south, central tower with chapel on south chancel with vestry on north. The roof structure over the nave has decayed to the level where it the church is now at risk

Contact: Chris Miners 0117 975 1355

SITE NAME:	Two bowl barrows 690 metres and 790 metres no	th of The Manor F	arm, Avening
DESIGNATION:	Scheduled Monument	LIST ENTRY NUMBER:	1017337
CONDITION:	Extensive significant problems	TREND:	Unknown
PRINCIPAL VULNERABILITY:	Arable ploughing	NEW ENTRY?:	No
OWNER TYPE:	Private	CONTACT:	Katy Hoskyn 0117 975 1311
SITE NAME:	West Barrow: a long barrow 200 metres west of Le	eighterton School,	Boxwell with Leighterton
SITE NAME: DESIGNATION:	West Barrow: a long barrow 200 metres west of Lo Scheduled Monument	eighterton School, LIST ENTRY NUMBER:	Boxwell with Leighterton
	Ţ	· ·	Ţ.
DESIGNATION:	Scheduled Monument Generally satisfactory but with significant localised	LIST ENTRY NUMBER:	1013590

PRIORITY CATEGORIES

- Immediate risk of further rapid deterioration or loss of fabric; no
- solution agreed. Immediate risk of further rapid deterioration or loss of fabric; solution agreed but not yet implemented.
- C Slow decay; no solution agreed.
- Slow decay; solution agreed but F not yet implemented.

LIST ENTRY NUMBER:

- Under repair or in fair to good repair, but no user identified; or under threat of vacancy with no obvious new user (applicable only to buildings capable of beneficial
- Repair scheme in progress and (where applicable) end use or user identified; or functionally redundant buildings with new use agreed but not yet implemented.

Last year's priority category is shown in brackets (otherwise. New Entry is noted).

ABBREVIATIONS

Conservation Area Listed Building Local Planning Authority National Park I PA ΝP RPG Registered Park and Garden Scheduled Monument UA Unitary Authority
WHS World Heritage Site

SITE NAME:	Chedworth Roman villa, Chedworth		
DESIGNATION:	Scheduled Monument	LIST ENTRY NUMBER:	1003324
CONDITION:	Generally satisfactory but with significant localised problems	TREND:	Declining
PRINCIPAL VULNERABILITY:	Rain entry	NEW ENTRY?:	No
OWNER TYPE:	Charity (heritage)	CONTACT:	Melanie Barge 0117 975 1300
ITE NAME:	Settlement south east of Chesterton Farm, Cirence	ester / Siddington	
DESIGNATION:	Scheduled Monument	LIST ENTRY NUMBER:	1003444
CONDITION:	Extensive significant problems	TREND:	Improving
PRINCIPAL VULNERABILITY:	Arable ploughing	NEW ENTRY?:	No
OWNER TYPE:	Mixed, multiple owners	CONTACT:	Katy Hoskyn 0117 975 1311
SITE NAME:	Three bowl barrows, known as Emma's Grove rou	nd barrows, Cobe	rley
DESIGNATION:	Scheduled Monument	LIST ENTRY NUMBER:	1017079
CONDITION:	Generally satisfactory but with significant localised problems	TREND:	Declining
PRINCIPAL VULNERABILITY:	Forestry	NEW ENTRY?:	No
OWNER TYPE:	Private	CONTACT:	Katy Hoskyn 0117 975 1311
ITE NAME:	Two bowl barrows, known as Crippet's Wood rou Dryhill Farm, Coberley	ınd barrows, 560 n	netres and 590 metres north east of
DESIGNATION:	Scheduled Monument	LIST ENTRY NUMBER:	1017041
CONDITION:	Extensive significant problems	TREND:	Declining
PRINCIPAL VULNERABILITY:	Arable ploughing	NEW ENTRY?:	No
OWNER TYPE:	Private, multiple owners	CONTACT:	Katy Hoskyn 0117 975 1311
SITE NAME:	Tump Barn bowl barrow, Didmarton		
DESIGNATION:	Scheduled Monument	LIST ENTRY NUMBER:	1016077
CONDITION:	Generally unsatisfactory with major localised problems	TREND:	Declining
PRINCIPAL VULNERABILITY:	Animal burrowing - extensive	NEW ENTRY?:	No
OWNER TYPE:	Private	CONTACT:	Katy Hoskyn 0117 975 1311
SITE NAME:	Camp at Upper Dowdeswell, Dowdeswell		
DESIGNATION:	Scheduled Monument, part in CA	LIST ENTRY NUMBER:	1003321
CONDITION:	Extensive significant problems	TREND:	Declining
PRINCIPAL VULNERABILITY:	Arable ploughing	NEW ENTRY?:	No
OWNER TYPE:	Mixed, multiple owners	CONTACT:	Katy Hoskyn 0117 975 1311
ITE NAME:	Hoar Stone long barrow, Duntisbourne Abbots		
DESIGNATION:	Scheduled Monument	LIST ENTRY NUMBER:	1018161
CONDITION:	Generally unsatisfactory with major localised problems	TREND:	Declining
PRINCIPAL VULNERABILITY:	Arable ploughing	NEW ENTRY?:	No
OWNER TYPE:	Private	CONTACT:	Katy Hoskyn 0117 975 1311

- Immediate risk of further rapid deterioration or loss of fabric; no
- B Immediate risk of further rapid deterioration or loss of fabric; solution agreed but not yet implemented.

 C Slow decay; no solution agreed.

- D Slow decay; solution agreed but F not yet implemented.

 E Under repair or in fair to good repair, but no user identified; or under threat of vacancy with no obvious new user (applicable only to buildings capable of beneficial use) use).

Repair scheme in progress and (where applicable) end use or user identified; or functionally redundant buildings with new use agreed but not yet implemented.

NOTE Last year's priority category is shown in brackets (otherwise, New Entry is noted).

ABBREVIATIONS

Bowl barrow in Three Ash Belt, 460 metres nor	th east of Westwood	Farm, Edgeworth
Scheduled Monument	LIST ENTRY NUMBER:	1016840
Generally unsatisfactory with major localised problems	TREND:	Declining
Arable ploughing	NEW ENTRY?:	No
Private	CONTACT:	Katy Hoskyn 0117 975 1311
Icomb camp, Icomb		
Scheduled Monument	LIST ENTRY NUMBER:	1003342
Extensive significant problems	TREND:	Declining
Arable ploughing	NEW ENTRY?:	No
Mixed, multiple owners	CONTACT:	Katy Hoskyn 0117 975 1311
The Chessalls Roman town, Kingscote / Wotton	-under-Edge	
Scheduled Monument	LIST ENTRY NUMBER:	1018607
Extensive significant problems	TREND:	Declining
Metal detecting - unlicensed	NEW ENTRY?:	No
Private, multiple owners	CONTACT:	Katy Hoskyn 0117 975 1311
Summerhill prehistoric site, Naunton		
Scheduled Monument	LIST ENTRY NUMBER:	1003339
Extensive significant problems	TREND:	Declining
Arable ploughing	NEW ENTRY?:	No
Mixed, multiple owners	CONTACT:	Katy Hoskyn 0117 975 1311
Perrott's Brook dykes, North Cerney / Bagendo	n	
Scheduled Monument	LIST ENTRY NUMBER:	1003436
Generally unsatisfactory with major localised problems	TREND:	Declining
Animal burrowing - extensive	NEW ENTRY?:	No
Private, multiple owners	CONTACT:	Katy Hoskyn 0117 975 1311
Bowl barrow in Inlands Plantation, 650 metres so	outh of Hazleton Man	or Farm, Rodmarton
Scheduled Monument	LIST ENTRY NUMBER:	1008788
Extensive significant problems	TREND:	Declining
Animal burrowing - extensive	NEW ENTRY?:	No
Private	CONTACT:	Katy Hoskyn 0117 975 1311
Hullasey Grove medieval village site, Rodmarton		
Scheduled Monument	LIST ENTRY NUMBER:	1003359
Generally unsatisfactory with major localised problems	TREND:	Declining
C 1.7.	NEW ENTRY?:	No
Scrub/tree growth		INO
Scrub/tree growth Private	CONTACT:	Katy Hoskyn 0117 975 1311
•	CONTACT:	
Private	CONTACT:	
Private Bowl barrow 120 metres north of Home Farm, S	contact: Sherborne	Katy Hoskyn 0117 975 1311
	Generally unsatisfactory with major localised problems Arable ploughing Private Icomb camp, Icomb Scheduled Monument Extensive significant problems Arable ploughing Mixed, multiple owners The Chessalls Roman town, Kingscote / Wotton Scheduled Monument Extensive significant problems Metal detecting - unlicensed Private, multiple owners Summerhill prehistoric site, Naunton Scheduled Monument Extensive significant problems Arable ploughing Mixed, multiple owners Perrott's Brook dykes, North Cerney / Bagendo Scheduled Monument Generally unsatisfactory with major localised problems Animal burrowing - extensive Private, multiple owners Bowl barrow in Inlands Plantation, 650 metres so Scheduled Monument Extensive significant problems Animal burrowing - extensive Private Hullasey Grove medieval village site, Rodmarton Scheduled Monument	Generally unsatisfactory with major localised problems Arable ploughing Private CONTACT: Icomb camp, Icomb Scheduled Monument Extensive significant problems Arable ploughing Mixed, multiple owners Contact: The Chessalls Roman town, Kingscote / Wotton-under-Edge Scheduled Monument Extensive significant problems TREND: The Chessalls Roman town, Kingscote / Wotton-under-Edge Scheduled Monument Extensive significant problems TREND: Metal detecting - unlicensed Private, multiple owners Contact: Summerhill prehistoric site, Naunton Scheduled Monument Extensive significant problems TREND: Arable ploughing Mixed, multiple owners Contact: Perrott's Brook dykes, North Cerney / Bagendon Scheduled Monument Generally unsatisfactory with major localised problems Animal burrowing - extensive Private, multiple owners Contact: Bowl barrow in Inlands Plantation, 650 metres south of Hazleton Man Scheduled Monument Extensive significant problems TREND: NEW ENTRY?: Private, multiple owners Contact: Bowl barrow in Inlands Plantation, 650 metres south of Hazleton Man Scheduled Monument Extensive significant problems Animal burrowing - extensive Private Contact: Hullasey Grove medieval village site, Rodmarton Scheduled Monument LIST ENTRY NUMBER:

- Immediate risk of further rapid deterioration or loss of fabric; no
- B Immediate risk of further rapid deterioration or loss of fabric; solution agreed but not yet implemented.

 C Slow decay; no solution agreed.

- D Slow decay; solution agreed but not yet implemented.

 E Under repair or in fair to good repair, but no user identified; or under threat of vacancy with no obvious new user (applicable only to buildings capable of beneficial use) use).
 - Repair scheme in progress and (where applicable) end use or user identified; or functionally redundant buildings with new use agreed but not yet implemented.

NOTE Last year's priority category is shown in brackets (otherwise, New Entry is noted).

ABBREVIATIONS

SITE NAME:	South Cerney castle, South Cerney		
DESIGNATION:	Scheduled Monument	LIST ENTRY NUMBER:	1003422
CONDITION:	Generally unsatisfactory with major localised problems	TREND:	Improving
PRINCIPAL VULNERABILITY:	Animal burrowing - extensive	NEW ENTRY?:	No
OWNER TYPE:	Private	CONTACT:	Katy Hoskyn 0117 975 1311
SITE NAME:	Four bowl barrows forming part of a round barrow Hill Farm, Upper Slaughter	cemetery, and a lo	ong barrow 550 metres NNE of Eyford
DESIGNATION:	Scheduled Monument	LIST ENTRY NUMBER:	1020987
CONDITION:	Extensive significant problems	TREND:	Declining
CONDITION: PRINCIPAL VULNERABILITY:	Extensive significant problems Arable ploughing	TREND: NEW ENTRY?:	Declining No

FOREST OF DEAN



© Historic England Archive

SITE NAME:	Blakeney United Reformed Church, Cinderford Road, Blakeney, Awre
DESIGNATION:	Listed Building grade II*
CONDITION:	Poor
OCCUPANCY:	N/A
PRIORITY CATEGORY:	C (C)
OWNER TYPE:	Private

LIST ENTRY NUMBER: 1186386

Former non-conformist chapel, dated 1849. Remarkably complete and architecturally distinctive example of its type. Stonework repairs required.



© Historic England Archive

SITE NAME:	Gunns Mill Furnace, Littledean
DESIGNATION:	Scheduled Monument and Listed Building grade II*
CONDITION:	Very bad
OCCUPANCY:	Vacant/not in use
PRIORITY CATEGORY:	B (B)
OWNER TYPE:	Charity (heritage)
LIST ENTRY NUMBER:	1002080 and 1186479

Formerly a C17 charcoal blast furnace and later an C18 paper mill. Now unused and in perilous condition, despite some emergency holding repairs. The Forest of Dean Building Preservation Trust is working with Historic England to secure the future of the building. Funding to date has completed various surveys and improved the landscape and setting. The mill wheel pit structure was repaired wth Historic England Repair grant aid in 2020 and the collapsing north wall in 2021. Surveys of the roof strructures are scheduled to develop the repair of the timber-framed elements.

Contact: Melanie Barge 0117 975 1300

Contact: Katy Hoskyn 0117 975 1311



© Historic England

SITE NAME:	Lydney Docks and Harbour, Naas Lane, Lydney
DESIGNATION:	Scheduled Monument and Listed Building grade II
CONDITION:	Poor
OCCUPANCY:	N/A
PRIORITY CATEGORY:	C (C)
OWNER TYPE:	Government or agency
LIST ENTRY NUMBER:	1002079 and 1338556

The docks and harbour date from c1810 to 1821 and were once the main commercial port serving industry in the district. The Inner Basin is still in poor condition and needs extensive repairs. The Environment Agency has advertised the site and selected a preferred bidder to take over the ownership of the site. The final details of this sale are still being resolved. A local partnership group through the Local Authority are looking for funding to repair some structures and enhance the visitor experience of the site. Work has also been on-going to clear and control vegetation on the site.

Contact: Melanie Barge 0117 975 1300

PRIORITY CATEGORIES

- A Immediate risk of further rapid deterioration or loss of fabric; no
- solution agreed.

 B Immediate risk of further rapid deterioration or loss of fabric; solution agreed but not yet implemented.
- C Slow decay; no solution agreed.
- Slow decay; solution agreed but F not yet implemented.

 F. Under repair or in fair to good.
- Under repair or in fair to good repair, but no user identified; or under threat of vacancy with no obvious new user (applicable only to buildings capable of beneficial use).
- Repair scheme in progress and (where applicable) end use or user identified; or functionally redundant buildings with new use agreed but not yet implemented.

NOTE
Last year's priority category is shown in brackets (otherwise, New Entry is noted).

ABBREVIATIONS CA Conservation Area LB Listed Building LPA Local Planning Authority NP National Park RPG Registered Park and Garden SM Scheduled Monument UA Unitary Authority WHS World Heritage Site



© Historic England Archive

SITE NAME:	Tithe Barn, Highleadon Court, Rudford and Highleadon
DESIGNATION:	Listed Building grade II*
CONDITION:	Poor
OCCUPANCY:	Part occupied/part in use
PRIORITY CATEGORY:	C (C)
OWNER TYPE:	Private

C15 or early C16 tithe barn built for the Abbey of St Peter, Gloucester. The roof is sound, but the framing and infill panels are deteriorating. Used for agricultural storage. Some maintenance has been undertaken.

Contact: Chris Miners 0117 975 1355



SITE NAME:	Church of St Michael and All Angels, Blaisdon
DESIGNATION:	Listed Place of Worship grade I
CONDITION:	Poor
PRIORITY CATEGORY:	C (C)
OWNER TYPE:	Religious organisation
LIST ENTRY NUMBER:	1299195

1152574

Parish church, C15 tower, the rest rebuilt 1867-9 by FR Kempson of Hereford in the Early English style. Tower thin coursed rubble, church squared red Forest stone with Bath stone ashlar dressings; slate roof. West tower, four-bay nave, with north aisle, chancel with vestry, south entrance porch. The damp penetration into the church stonework at both high and low level put the building at risk. A Listed Places of Worship Roof Repairs Grant was accepted in 2015 for repairs which have addressed some of the issues.

Contact: Chris Miners 0117 975 1355



© Historic England

© Historic England

© Historic England

SITE NAME:	Church of St Mary the Virgin, Flaxley, Blaisdon
DESIGNATION:	Listed Place of Worship grade II*
CONDITION:	Poor
PRIORITY CATEGORY:	D (D)
OWNER TYPE:	Religious organisation
LIST ENTRY NUMBER:	1186458

Parish church, 1856, by Sir George Gilbert Scott. Red sandstone ashlar, with grey sandstone ashlar dressings, timber porch, tiled roof with crested ridge, shingles to spire. Nave, north aisle, with tower at its west end, chancel, organ chamber and south porch. The nave roofs have had repairs, however the chancel and organ chamber roofs need urgent re-tiling. Covid Recovery Fund grant funding has repaired the chancel roof however the spire shingling needs renewing following woodpecker damage. Emergency repairs have now been carried out to the spire and roofs.

Contact: Chris Miners 0117 975 1355



1000	DESIGNATION
	CONDITION:
	PRIORITY CAT
量量	OWNER TYPE
	LIST ENTRY N

SITE NAME:	Church of St Saviour, Redbrook, Newland
DESIGNATION:	Listed Place of Worship grade II
CONDITION:	Poor
PRIORITY CATEGORY:	D (D)
OWNER TYPE:	Religious organisation
LIST ENTRY NUMBER:	1212814

Small parish church, now sharing community hall uses, by JP Seddon in 1873. Nave with south porch and chancel with south chapel and bellcote; in red sandstone with buff limestone dressings. The limestone and sandstone mix has been auto-destructive with severe erosion of the sandstone on the north wall and to the limestone on the dressings on the south side. The tiled roof on the south nave pitch has slipped or missing tiles. Stonework repairs are now ongoing.

Contact: Chris Miners 0117 975 1355

© HE staff copyright

SITE NAME:	Church of the Holy Trinity, Huntley Lane, Tibberton
DESIGNATION:	Listed Place of Worship grade I
CONDITION:	Poor
PRIORITY CATEGORY:	C (New entry)
OWNER TYPE:	Religious organisation
LIST ENTRY NUMBER:	1078582

Large parish church in a scattered village. West tower, nave and chancel. C12 origins. Rubble stone walling with ashlar dressings. Plaster falls have prompted an investigation that revealed more serious faults with the nave ceiling. The church has been temporarily closed as a result.

Contact: Chris Miners 0117 975 1355

PRIORITY CATEGORIES

- Immediate risk of further rapid deterioration or loss of fabric; no
- solution agreed. Immediate risk of further rapid deterioration or loss of fabric; solution agreed but not yet implemented.
- Slow decay; no solution agreed.
- Under repair or in fair to good repair, but no user identified; or under threat of vacancy with no obvious new user (applicable only to buildings capable of beneficial
- Repair scheme in progress and (where applicable) end use or user identified; or functionally redundant buildings with new use agreed but not yet implemented.

Last year's priority category is shown in brackets (otherwise. New Entry is noted).

ABBREVIATIONS

Conservation Area Listed Building Local Planning Authority National Park I PA ΝP Registered Park and Garden Scheduled Monument RPG Unitary Authority World Heritage Site

SITE NAME:	Whitecliff Iron Works, Coleford		
Designation:	Scheduled Monument	LIST ENTRY NUMBER:	1021420
CONDITION:	Extensive significant problems	TREND:	Declining
PRINCIPAL VULNERABILITY:	Deterioration - in need of management	NEW ENTRY?:	No
OWNER TYPE:	Charity (heritage)	CONTACT:	Melanie Barge 0117 975 1300
SITE NAME:	Offa's Dyke: section in Caswell Wood, 280 metres	west of Beeches F	arm, Tidenham
Designation:	Scheduled Monument	LIST ENTRY NUMBER:	1020601
CONDITION:	Generally satisfactory but with significant localised problems	TREND:	Declining
PRINCIPAL VULNERABILITY:	Visitor erosion - extensive	NEW ENTRY?:	No
OWNER TYPE:	Mixed, multiple owners	CONTACT:	Katy Hoskyn 0117 975 1311
SITE NAME:	Offa's Dyke: section in Chapelhouse Wood, 240 m	etres west of the R	ecreation Ground, Tidenham
DESIGNATION:	Scheduled Monument	LIST ENTRY NUMBER:	1020639
CONDITION:	Generally unsatisfactory with major localised problems	TREND:	Declining
PRINCIPAL VULNERABILITY:	Scrub/tree growth	NEW ENTRY?:	No
OWNER TYPE:	Private, multiple owners	CONTACT:	Katy Hoskyn 0117 975 1311
SITE NAME:	Offa's Dyke: section in Lippets Grove, 680 metres	WSW of Beeches I	arm, Tidenham
Designation:	Scheduled Monument	LIST ENTRY NUMBER:	1020602
CONDITION:	Generally unsatisfactory with major localised problems	TREND:	Declining
PRINCIPAL VULNERABILITY:	Animal burrowing - Badger - moderate	NEW ENTRY?:	No
OWNER TYPE:	Government or agency	CONTACT:	Katy Hoskyn 0117 975 1311
SITE NAME:	Offa's Dyke: section in Passage Grove, 660 metres	west of Sheepcot,	Tidenham
designation:	Scheduled Monument	LIST ENTRY NUMBER:	1020603
CONDITION:	Generally satisfactory but with significant localised problems	TREND:	Declining
PRINCIPAL VULNERABILITY:	Animal burrowing - extensive	NEW ENTRY?:	No
OWNER TYPE:	Mixed, multiple owners	CONTACT:	Katy Hoskyn 0117 975 1311
SITE NAME:	Offa's Dyke: section in Worgan's Wood, 800 metr	es west of Chase Fa	arm, Tidenham
DESIGNATION:	Scheduled Monument	LIST ENTRY NUMBER:	1020605
CONDITION:	Generally satisfactory but with significant localised problems	TREND:	Improving
PRINCIPAL VULNERABILITY:	Animal burrowing - moderate	NEW ENTRY?:	No
OWNER TYPE:	Government or agency	CONTACT:	Katy Hoskyn 0117 975 1311
SITE NAME:	Roman villa 600 yards (550 metres) south west of	Woolaston Station,	Woolaston
DESIGNATION:	Scheduled Monument	LIST ENTRY NUMBER:	1004860
CONDITION:	Extensive significant problems	TREND:	Declining
PRINCIPAL VULNERABILITY:	Arable ploughing	NEW ENTRY?:	No
OWNER TYPE:	Mixed, multiple owners	CONTACT:	Katy Hoskyn 0117 975 1311

- Immediate risk of further rapid deterioration or loss of fabric; no
- B Immediate risk of further rapid deterioration or loss of fabric; solution agreed but not yet implemented.

 C Slow decay; no solution agreed.

- D Slow decay; solution agreed but F not yet implemented.

 E Under repair or in fair to good repair, but no user identified; or under threat of vacancy with no obvious new user (applicable only to buildings capable of beneficial use) use).

Repair scheme in progress and (where applicable) end use or user identified; or functionally redundant buildings with new use agreed but not yet implemented.

NOTE Last year's priority category is shown in brackets (otherwise, New Entry is noted).

ABBREVIATIONS

GLOUCESTER



© Historic England

SITE NAME: Church of St Nicholas, Westgate Street DESIGNATION: Listed Building grade I, CA

Poor

OCCUPANCY: Vacant/not in use

PRIORITY CATEGORY: C (C)

CONDITION:

LIST ENTRY NUMBER:

LIST ENTRY NUMBER:

OWNER TYPE: Charity (heritage)

LIST ENTRY NUMBER: 1245083 Large urban church made redundant in 1971 and vested with the Churches Conservation Trust in 1975. Nave and flanking aisles with west tower sumounted by a truncated leaning stone spire. C12 origins with mostly C13 fabric and a CI5 tower. The roof structure needs urgent structural repair and slate roof coverings have come to the end of their life.

Contact: Chris Miners 0117 975 1355



© Historic England

SITE NAME: Folk Museum (Bishop Hoopers Lodging), 99 and 101, Westgate Street Listed Building grade II*, CA DESIGNATION: CONDITION: Poor OCCUPANCY: Part occupied/part in use PRIORITY CATEGORY: C (C) OWNER TYPE: Charity (heritage)

1245071

neighbouring no. 103 Westgate Street to a Local Authority Folk Museum, now in the care of Gloucester Civic Trust. Three storey jettied timber framed building, Two bays width with hipped tiled roofs with close studded wall framing to the street elevation. The timber framing needs repair and important internal wall paintings are at risk.

C17 town house and shop converted together with the

Contact: Chris Miners 0117 975 1355



© Historic England

SITE NAME:	Folk Museum, 103, Westgate Street
DESIGNATION:	Listed Building grade II*, CA
CONDITION:	Poor
OCCUPANCY:	Part occupied/part in use
PRIORITY CATEGORY:	C (C)
OWNER TYPE:	Charity (heritage)
LIST ENTRY NUMBER:	1245075

C17 town house and shop converted together with the neighbouring nos 99 & 101 Westgate Street, to a Local Authority Folk Museum, now in the care of Gloucester Civic Trust. Three storey jettied timber-framed building, Two bays width with gabled tiled roofs with close studded wall framing to the street elevation. The timber framing needs repair and important internal wall paintings are at

Contact: Chris Miners 0117 975 1355



© Gloucester City Council

SITE NAME:	New Inn, 16, 18 and 20, Northgate Street
DESIGNATION:	Listed Building grade I, CA
CONDITION:	Poor
OCCUPANCY:	Occupied/in use
PRIORITY CATEGORY:	C (C)
OWNER TYPE:	Commercial company

1245714

Mid C15 inn. Four timber-framed ranges around a central courtyard forming the most complete example of a medieval courtyard inn with galleries. In partial use but areas of the building are in poor repair due to long periods of neglect. Some repairs and maintenance ongoing with current owners. Repairs following a fire in 2018 have highlighted the poor condition of the building. Repairs are especially needed to the timber frame along the north elevation.

Contact: Chris Miners 0117 975 1355



© Historic England

SITE NAME:	Remains of Monastic Infirmary, Cathedral Precincts
DESIGNATION:	Listed Building grade I, CA
CONDITION:	Poor
OCCUPANCY:	N/A
PRIORITY CATEGORY:	C (New entry)
OWNER TYPE:	Religious organisation
LIST ENTRY NUMBER:	1271583

Remains of the former Infirmary of the Benedictine Abbey of St Peter. Early C13. In C17 the east end of the infirmary, formerly St Bridget's Chapel, demolished and the surviving C13 masonry exposed and consolidated in 1860. Limestone ashlar and rubble. The remains of the aisled infimary hall comprise the lower part of the wall at the west end, six western bays of the south arcade, and two western piers of the former north arcade. The ashlar mouldings of the arches are suffering from erosion and cracking.

Contact: Chris Miners 0117 975 1355

PRIORITY CATEGORIES

- Immediate risk of further rapid deterioration or loss of fabric; no
- solution agreed. Immediate risk of further rapid deterioration or loss of fabric: solution agreed but not yet implemented.
- Slow decay; no solution agreed.
- Slow decay; solution agreed but F not yet implemented.
- Under repair or in fair to good repair, but no user identified; or under threat of vacancy with no obvious new user (applicable only to buildings capable of beneficial
- Repair scheme in progress and (where applicable) end use or user identified; or functionally redundant buildings with new use agreed but not yet implemented.

Last year's priority category is

shown in brackets (otherwise, I PA ΝP New Entry is noted). RPG

ABBREVIATIONS Conservation Area Listed Building Local Planning Authority National Park Registered Park and Garden Scheduled Monument Unitary Authority World Heritage Site



© Historic England

SITE NAME:	Tower of the former Church o
	St Michael, Eastgate Street,
	Gloucester

Scheduled Monument, LB grade DESIGNATION: II*, CA

CONDITION: Poor

OCCUPANCY: Part occupied/part in use

PRIORITY CATEGORY: A (New entry)

OWNER TYPE: Local authority

LIST ENTRY NUMBER: 1002082 Tower of former parish church, C15. Church was demolished in 1849. Tower is both scheduled and listed at II*. It is now used as a visitor centre. In the first part of 2023, falling masonry led to part of the site being fenced off to protect passing shoppers. Investigations are underway and Historic England is in discussion with the council regarding the necessary repairs.

Contact: Katy Hoskyn 0117 975 1311



© Gloucester City Council

SITE NAME: Llanthony Priory, remains of precinct wall north of Inner Gatehouse, Llanthony Road, Gloucester

> Scheduled Monument and Listed Buildings - 6 grade I, LB grade II, part in CA

CONDITION: Poor

OCCUPANCY: N/A

PRIORITY CATEGORY:

C (C)

OWNER TYPE: Charity (heritage)

1002091 and 1271693; 1271697; 1271694; 1271696; LIST ENTRY NUMBER:

1271695; 1271698

Stone and brick wall on the west and north sides of the Outer Court of the former Augustinian Priory. Built in the C15, it was rebuilt or extended in the C17 and C18. The Llanthony Priory Trust successfully bid for National Lottery Heritage Fund grant and repair works to most of the Priory site are now complete. This length of wall will remain unrepaired for the short term due to budget constraints.

Contact: Chris Miners 0117 975 1355



© Historic England

SITE NAME:	St Oswald's Priory, Priory Road, Gloucester
DESIGNATION:	Scheduled Monument, LB grade I, CA
CONDITION:	Poor
OCCUPANCY:	Vacant/not in use
PRIORITY CATEGORY:	C (New entry)
OWNER TYPE:	Local authority

LIST ENTRY NUMBER: 1002103

Ruined remains of the north aisle of the Augustinian Priory of St Oswald, founded c900. Subject to repeated vandalism and anti-social behaviour and recent soft capping has failed with increasing summer temperatures. Historic England is discussing options with the council to protect the monument.

Contact: Katy Hoskyn 0117 975 1311



© Historic England

SITE NAME:	The Fleece Hotel, 19, Westgate Street, Gloucester
DESIGNATION:	Listed Building grade I, CA
CONDITION:	Poor
OCCUPANCY:	Vacant/not in use
PRIORITY CATEGORY:	D (D)
OWNER TYPE:	Local authority
LIST ENTRY NUMBER:	1245447

C15 timber-framed range most recently occupied as the Fleece Hotel. The building was vacant for some time. It is in poor repair, with some internal decay. A series of opening up works were carried out early summer 2010 to provide more information on the condition. Ownership passed to Gloucester City Council in 2011 and through the High Street Heritage Action Zone have secured funding including Levelling-Up for major conservation works and eventual conversion to a boutique hotel.

Contact: Stephen Guy 0117 975 0725

PRIORITY CATEGORIES

- Immediate risk of further rapid deterioration or loss of fabric; no
- solution agreed. Immediate risk of further rapid deterioration or loss of fabric: solution agreed but not yet implemented.
- Slow decay; no solution agreed.
- Slow decay; solution agreed but F not yet implemented.
- Under repair or in fair to good repair, but no user identified; or under threat of vacancy with no obvious new user (applicable only to buildings capable of beneficial
- Repair scheme in progress and (where applicable) end use or user identified; or functionally redundant buildings with new use agreed but not yet implemented.

Last year's priority category is shown in brackets (otherwise. New Entry is noted).

ABBREVIATIONS

Conservation Area Listed Building Local Planning Authority National Park I PA ΝP Registered Park and Garden Scheduled Monument RPG Unitary Authority World Heritage Site



© Historic England

SITE NAME:	Old Judges House, 26, Westgate Street, Gloucester
DESIGNATION:	Listed Building grade I, CA
CONDITION:	Poor
OCCUPANCY:	Part occupied/part in use
PRIORITY CATEGORY:	D (D)
OWNER TYPE:	Commercial company
LIST ENTRY NUMBER:	1245450

Late C15 timber-framed merchant house, greatly enlarged and remodelled in late C16/early C17. Refronted and altered internally c1815. Operated as seed merchant for c100 years until 1989, then partly occupied as bookshop, before becoming vacant. Whilst some repairs have been undertaken, there remain many areas which require attention, particularly the roof and significant joinery. The upper floors are now accessible via a new lift, The owners are seeking match funding for roof repairs through Gloucester's High Street Heritage Action Zone scheme.

Contact: Stephen Guy 0117 975 0725

	命	
1	Charle of the charles	

© Historic England

SITE NAME:	Christ Church, Brunswick Road, Gloucester
DESIGNATION:	Listed Place of Worship grade II, CA
CONDITION:	Poor
PRIORITY CATEGORY:	D (D)
OWNER TYPE:	Religious organisation

1245963

LIST ENTRY NUMBER:

Urban church built 1823 by Rickman and Hutchinson; West front remodelled iin the French Romanesque style with terra cotta detailing 1899-1900 by H A Prothero. Orientated north-west to south-east and includes a nave of seven bays, a sanctuary with projecting polygonal apse, north vestry and west gallery. The west front comprises an added wide bay. Stuccoed brick with vermilion terracotta and grey roughcast dressings. The roof is clad in slate. Long term water ingress has manifested itself with significant falls of plaster.at high level. A Covid Recovery Fund Grant has developed a repair project.

Contact: Chris Miners 0117 975 1355

SITE NAME:	Portion of remains of Roman wall known as King's Bastion, underneath King's Walk		
DESIGNATION:	Scheduled Monument, CA	LIST ENTRY NUMBER:	1002102
CONDITION:	Generally satisfactory but with significant localised problems	TREND:	Declining
PRINCIPAL VULNERABILITY:	Flooding	NEW ENTRY?:	Yes
OWNER TYPE:	Local authority	CONTACT:	John Ette 0117 975 0687
SITE NAME:	St Oswald's Priory (St Catherine's Church)		
DESIGNATION:	Scheduled Monument, LB grade I, CA	LIST ENTRY NUMBER:	1002103
CONDITION:	Generally satisfactory but with significant localised problems	TREND:	Declining
PRINCIPAL VULNERABILITY:	Scrub/tree growth	NEW ENTRY?:	Yes
OWNER TYPE:	Local authority	CONTACT:	Katy Hoskyn 0117 975 1311
SITE NAME:	Barton Street, Gloucester		
DESIGNATION:	Conservation Area, 5 LBs	NEW ENTRY?:	No
CONDITION:	Very bad	TREND:	Deteriorating
VULNERABILITY:	Medium	CONTACT:	Charlotte Bowles-Lewis (LPA) 01452 396855

STROUD



© Historic England

SITE NAME:	Main building at Stanley Mills, Ryeford, King's Stanley
DESIGNATION:	Listed Building grade I, CA
CONDITION:	Fair
OCCUPANCY:	Part occupied/part in use
PRIORITY CATEGORY:	D (D)
OWNER TYPE:	Commercial company
LIST ENTRY NUMBER:	1171285

Woollen mill, 1813. Ancillary building (grade II) is in poor condition and part occupied. Roof repaired with Historic England grant. A proposal for repair and conservation was granted consent in 2011. The planning permission has been implemented by a commencement on the factory building and the enabling development has now also started on site. Main works to the mill are yet to begin and condition is deteriorating. Temporary repairs were carried out to areas of the roof following heritage crime in 2017.

Contact: Stephen Guy 0117 975 0725

PRIORITY CATEGORIES

- A Immediate risk of further rapid deterioration or loss of fabric; no solution agreed.
- solution agreed.

 B Immediate risk of further rapid deterioration or loss of fabric; solution agreed but not yet implemented.
- C Slow decay; no solution agreed.
- D Slow decay; solution agreed but F not yet implemented.
- Under repair or in fair to good repair, but no user identified; or under threat of vacancy with no obvious new user (applicable only to buildings capable of beneficial use).
- Repair scheme in progress and (where applicable) end use or user identified; or functionally redundant buildings with new use agreed but not yet implemented.

Last year's priority category is shown in brackets (otherwise, New Entry is noted).

ABBREVIATIONS CA Conservation Area LB Listed Building LPA Local Planning Authority NP National Park RPG Registered Park and Garden SM Scheduled Monument UA Unitary Authority WHS World Heritage Site



© Historic England Archive

SITE NAME:	St Mary's House, London Road, Minchinhampton
DESIGNATION:	Listed Building grade II*, CA
CONDITION:	Poor
OCCUPANCY:	Part occupied/part in use
PRIORITY CATEGORY:	A (A)
OWNER TYPE:	Private
LIST ENTRY NUMBER:	1091156

Former mill owner's house and weavers' cottages, late C16 and late C17. Roof in exceptionally poor condition and has been covered with tarpaulin for over 30 years. There are signs of detachment of the shell hood over the front door and external joinery continues to deteriorate. The property has recently changed ownership and the local planning authority aims to engage with the owner to seek remedial and longer term repairs.

Centrepiece of an extensive industrial complex, from 1766. This is one of two buildings on site to remain vacant after a residential redevelopment that has refurbished and re-used the rest of the complex. Repairs and conservation

Contact: Stephen Guy 0117 975 0725



© Historic England

SITE NAME:	Old Mill Building at Longfords Mills, Avening Valley, Minchinhampton
DESIGNATION:	Listed Building grade II*, CA
CONDITION:	Fair
OCCUPANCY:	Vacant/not in use
PRIORITY CATEGORY:	D (D)
OWNER TYPE:	Commercial company

proposals are being explored by a local Trust.

LIST ENTRY NUMBER: 1305339

LIST ENTRY NUMBER:

CITE NIANAE

Contact: Katy Hoskyn 0117 975 1311



© Historic England

SITE NAME:	Woodchester Mansion, Woodchester
DESIGNATION:	Listed Building grade I, RPG grade II
CONDITION:	Very bad
OCCUPANCY:	Vacant/not in use
PRIORITY CATEGORY:	A (A)
OWNER TYPE:	Charity (heritage)

1340703

Mansion c1854-68 incorporating a magnificent private chapel. The Woodchester Mansion Trust was formed in 1989 to do a continuous programme of conservation and display of the uncompleted Gothic-style masterpiece. In 1991 a protective scaffold was built to cover the leaking roof of the chapel. The scaffold is now decaying and unsafe. Other adjacent roofs then developed serious faults. The east range roofs and north range chimneys have just been repaired with Historic England and Historic Houses Foundation grant aid but the chapel and other roofs are steadily deteriorating.

Contact: Chris Miners 0117 975 1355



© Historic England

SITE NAME:	Church of St Mary, Church Road, Arlingham
DESIGNATION:	Listed Place of Worship grade I, CA
CONDITION:	Poor
PRIORITY CATEGORY:	D (D)
OWNER TYPE:	Religious organisation

1340704

Large rural church in a small village. West tower, nave and east chancel with a south entrance porch. C14, restored c1868 and with north vestry of 1864. Roughcast faced, with ashlar tower and dressings. Stone slate roofs with coped verges. Three-stage tower with stepped diagonal buttresses, with parapet of pierced trefoils, and pitched roof. The south roof slopes are badly in need of repair. A Covid Recovery Fund Grant developed a repair project.

Contact: Chris Miners 0117 975 1355



© Historic England

SITE NAME:	Church of St Mary the Virgin, Church Lane, Berkeley
DESIGNATION:	Listed Place of Worship grade I, CA
CONDITION:	Very bad
PRIORITY CATEGORY:	C (C)
OWNER TYPE:	Religious organisation
LIST ENTRY NUMBER:	1304581

Parish church. C12 foundation on probable site of important early medieval minster church, altered in C13 and C15, and in C19. Random coursed rubblestone, roofs with coped verges and cross finials. Nave and aisles of seven bays with clerestory windows to south only, north porch, lower chancel with flanking chapels. The roof has been extensively repaired. The extensive interior wall paintings continue to decay.

Contact: Chris Miners 0117 975 1355

PRIORITY CATEGORIES

- A Immediate risk of further rapid deterioration or loss of fabric; no solution agreed.
- solution agreed.

 B Immediate risk of further rapid deterioration or loss of fabric; solution agreed but not yet implemented.
- C Slow decay; no solution agreed.
- D Slow decay; solution agreed but F not yet implemented.
- E Under repair or in fair to good repair, but no user identified; or under threat of vacancy with no obvious new user (applicable only to buildings capable of beneficial use).
- Repair scheme in progress and (where applicable) end use or user identified; or functionally redundant buildings with new use agreed but not yet implemented.

Last year's priority category is shown in brackets (otherwise, New Entry is noted).

ABBREVIATIONS CA Conservation Area LB Listed Building LPA Local Planning Authority NP National Park RPG Registered Park and Garden SM Scheduled Monument UA Unitary Authority WHS World Heritage Site



© HE staff copyright

SITE NAME:	Church of St Michael and Angels, Eastington
DESIGNATION:	Listed Place of Worship grade

II*, CA

CONDITION: Poor

PRIORITY CATEGORY: C (C)

OWNER TYPE: Religious organisation

LIST ENTRY NUMBER: | 1528||

LIST ENTRY NUMBER:

Anglican parish church. C14, Nave rebuilt circa 1500 and south aisle added in early C16 by Duke of Buckingham, north porch 1652, C19 vestry; restored 1851, including lengthening of chancel, and 1885. Valley gutters have been repaired but the roof finishes still require repair.

Contact: Chris Miners 0117 975 1355

Contact: Chris Miners 0117 975 1355



Church of St Mary, Fretherne with Saul

DESIGNATION: Listed Place of Worship grade II*

CONDITION: Poor

PRIORITY CATEGORY: D (D)

OWNER TYPE: Religious organisation

LIST ENTRY NUMBER: 1154542

Large mid-Victorian parish church in an isolated site. Ornate in the decorated style of sandstone with limestone dressings. There has been a loss of stonework with many falls of carved features.

© Historic England



© Historic	England

© Historic England

SITE NAME:	Church of St James, Fretherne with Saul
DESIGNATION:	Listed Place of Worship grade II*, CA
CONDITION:	Very bad
PRIORITY CATEGORY:	C (C)
OWNER TYPE:	Religious organisation

1090510

Church said to date originally from 1140, with elements from C15 and C16. Enlarged and restored at different times in C19. Roof coverings, which vary from stone slate on some areas to concrete tiles on others, are in very bad condition. The rainwater goods need repairing and replacing where previous patch repairs have failed. The stonework of the tower is delaminated in places.

Contact: Chris Miners 0117 975 1355



SITE NAME:	Church of St Giles, High Street, Hillesley, Hillesley and Tresham
DESIGNATION:	Listed Place of Worship grade II
CONDITION:	Poor
PRIORITY CATEGORY:	A (A)
OWNER TYPE:	Religious organisation
LIST ENTRY NUMBER:	1129364

Church, 1851 by Reverend B Perkins, Vicar of Wotton Under Edge, in Early English style. Coursed rubble with freestone dressing; Cotswold stone slate roofs. Nave with clerestory, north and south aisles, chancel and south porch. The roofs at east end of the church have stone slates in bad condition.

Contact: Chris Miners 0117 975 1355



© HE staff copyright

SITE NAME:	Church of St Swithin, Church Road, Leonard Stanley
DESIGNATION:	Listed Place of Worship grade I
CONDITION:	Poor
PRIORITY CATEGORY:	C (C)
OWNER TYPE:	Religious organisation
LIST ENTRY NUMBER:	1171487

Large priory church in the centre of a village. Cruciform plan with a castellated tower over the crossing. The walls are limestone ashlar and the roof is Cotswold stone slates. The roof slates are in a bad condition with falls necessitating fencing off an area of the churchyard for safety.

Contact: Chris Miners 0117 975 1355

PRIORITY CATEGORIES

- A Immediate risk of further rapid deterioration or loss of fabric; no solution agreed.
- solution agreed.

 B Immediate risk of further rapid deterioration or loss of fabric; solution agreed but not yet implemented.
- C Slow decay; no solution agreed.
- Slow decay; solution agreed but F not yet implemented.
- E Under repair or in fair to good repair, but no user identified; or under threat of vacancy with no obvious new user (applicable only to buildings capable of beneficial use).
- Repair scheme in progress and (where applicable) end use or user identified; or functionally redundant buildings with new use agreed but not yet implemented.

NOTE
Last year's priority category is shown in brackets (otherwise, New Entry is noted).

ABBREVIATIONS CA Conservation Area LB Listed Building LPA Local Planning Authority NP National Park RPG Registered Park and Garden SM Scheduled Monument

SM Scheduled Monument
UA Unitary Authority
WHS World Heritage Site



© HE staff copyright

SITE NAME:	Church of St Lawrence, The Market, Stroud
DESIGNATION:	Listed Place of Worship grade II*, 2 CAs
CONDITION:	Poor
PRIORITY CATEGORY:	C (New entry)

1267652

Religious organisation

Large urban chuch in the centre of Stroud. Cruciform plan with equal aisles and deep transepts; north and south chapels almost as long as the chancel. South porch, west tower, small south east vestry. Tower C14, the remainder a mid C19 rebuild. Limestone ashlar with plain clay tile roofs. The roofs now have rusted tile fixings, the rainwater goods are rusting and failed, the stonework is eroded and the stained glass windows need urgent repair.

Contact: Chris Miners 0117 975 1355

it.	600 N
Chief	1
War.	1
*	

SITE NAME:	Church of St Paul, The Plain, Whiteshill and Ruscombe
DESIGNATION:	Listed Place of Worship grade II
CONDITION:	Poor
PRIORITY CATEGORY:	C (New entry)
OWNER TYPE:	Religious organisation
LIST ENTRY NUMBER:	1340396

Large parish church circa 1840 in the neo-norman style. Entrance in the west tower with a large nave, opposing transpects and an aspsed chancel. Limestone ashlar walling and dressings and a plain tile roof. Water ingress problems and the gutters are missing from the north nave and transept eaves.

Contact: Chris Miners 0117 975 1355

. 1		
	À	
4		

	SH
- Lund	DE
	CC
	PR
	0\

SITE NAME:	Church of St Andrew, Whitminster
DESIGNATION:	Listed Place of Worship grade II*, CA
CONDITION:	Poor
PRIORITY CATEGORY:	A (A)
OWNER TYPE:	Religious organisation
LIST ENTRY NUMBER:	1303052

Small church. Cll foundation, earliest work probably of C14, altered and tower added late C15/early C16, north aisle added 1842, restored c1884-5 by Sir Arthur Blomfield. Random coursed and dressed stone, ashlar tower and part ashlar walls, stone slate roof with coped east verges with saddle stones and cross finials. West tower, nave with south porch and north aisle, chancel, with north vestry of 1880s. The stone slates have slipped or fallen on the nave and north aisle pitches and the porch.

Contact: Chris Miners 0117 975 1355

© Historic England

SITE NAME:	Bowl barrow 450 metres south east of Upper Hyde	Farm, Minchinhan	npton
DESIGNATION:	Scheduled Monument	LIST ENTRY NUMBER:	1008626
CONDITION:	Extensive significant problems	TREND:	Declining
PRINCIPAL VULNERABILITY:	Arable ploughing	NEW ENTRY?:	No
OWNER TYPE:	Commercial company	CONTACT:	Katy Hoskyn 0117 975 1311
SITE NAME:	Miserden Castle mound, Miserden		
DESIGNATION:	Scheduled Monument, RPG grade II*	LIST ENTRY NUMBER:	1004870
CONDITION:	Generally satisfactory but with significant localised problems	TREND:	Declining
PRINCIPAL VULNERABILITY:	Forestry	NEW ENTRY?:	No
OWNER TYPE:	Private	CONTACT:	Katy Hoskyn 0117 975 1311
SITE NAME:	Bowl barrow 330 metres north of Symonds' Hall Fa	ırm, Wotton-unde	r-Edge
DESIGNATION:	Scheduled Monument	LIST ENTRY NUMBER:	1017083
CONDITION:	Extensive significant problems	TREND:	Declining
PRINCIPAL VULNERABILITY:	Arable ploughing	NEW ENTRY?:	No
OWNER TYPE:	Private	CONTACT:	Katy Hoskyn 0117 975 1311

PRIORITY CATEGORIES

- Immediate risk of further rapid deterioration or loss of fabric; no
- solution agreed. Immediate risk of further rapid deterioration or loss of fabric; solution agreed but not yet implemented.
- C Slow decay; no solution agreed.
- Slow decay; solution agreed but F not yet implemented.
- Under repair or in fair to good repair, but no user identified; or under threat of vacancy with no obvious new user (applicable only to buildings capable of beneficial
- Repair scheme in progress and (where applicable) end use or user identified; or functionally redundant buildings with new use agreed but not yet implemented.

Last year's priority category is shown in brackets (otherwise, New Entry is noted).

ABBREVIATIONS

Conservation Area Listed Building Local Planning Authority National Park LPA ΝP RPG Registered Park and Garden Scheduled Monument Unitary Authority World Heritage Site

SITE NAME:	Stanley Mills, Kings Stanley, Stonehouse		
DESIGNATION:	Conservation Area, 7 LBs	NEW ENTRY?:	No
CONDITION:	Very bad	TREND:	Deteriorating
VULNERABILITY:	High	CONTACT:	Kate Russell (LPA) 01453 766321
Stroud Industrial Heritage (IHCA), Multiple parishes within Stroud District, Sapperton / Stonehouse / Stroud / Whitminster / Woodchester / Bisley-with-Lypiatt / Brimscombe and Thrupp / Cainscross / Chalford / Eastington / Frampton on Severn / Fretherne wi			
DESIGNATION:	Conservation Area, 188 LBs, part in SM	NEW ENTRY?:	No
CONDITION:	Poor	TREND:	Deteriorating
VULNERABILITY:	Medium	CONTACT:	Kate Russell (LPA) 01453 766321

TEWKESBURY



© Mr John Brookes. Source Historic

SITE NAME:	Dovecote approximately 75 metres south east of Manor Farm, Ashchurch, Ashchurch Rural
DESIGNATION:	Listed Building grade II*
CONDITION:	Poor
OCCUPANCY:	N/A
PRIORITY CATEGORY:	C (C)
OWNER TYPE:	Private

LIST ENTRY NUMBER:

LIST ENTRY NUMBER:

LIST ENTRY NUMBER:

Contact: Katy Hoskyn 0117 975 1311

works have taken place.



© Historic England

Dovecote three metres north of Bridge House, Bentham, Badgeworth
Listed Building grade II*
Poor
N/A
C (C)
Private

1091923

Dovecote, C17. Movement of structural timbers on south east and north east walls has caused joints to pull apart, leading to brick panels falling out. Wattle and daub panels are fragmenting. Some timber decay on the west side and cement repairs to the roof are also of concern.

Dovecote, 1637. Pointing eroded particularly on the north face. Occasional missing roof tiles, although some roofing



© Historic England

SITE NAME:	Southam tithe barn and shelter shed, Southam Lane, Southam
DESIGNATION:	Listed Building grade II*
CONDITION:	Poor
OCCUPANCY:	Vacant/not in use
PRIORITY CATEGORY:	A (A)
OWNER TYPE:	Private

1091668

1304753

Large late medieval tithe barn converted to assembly uses but now vacant. Weather boarded timber-framed walls on a high stone plinth. Artificial stone (concrete) moulded tile roof has holes. The roof truss frames have structural faults. One bay of the roof (east end) exhibits severe bowing due to failed purlins. Short term holding repairs have prevented an immediate collapse of the roof.

Contact: Chris Miners 0117 975 1355

Contact: Katy Hoskyn 0117 975 1311

PRIORITY CATEGORIES

- Immediate risk of further rapid deterioration or loss of fabric; no
- solution agreed. Immediate risk of further rapid deterioration or loss of fabric; solution agreed but not yet implemented.
- C Slow decay; no solution agreed.
- Slow decay; solution agreed but F not yet implemented.
- Under repair or in fair to good repair, but no user identified; or under threat of vacancy with no obvious new user (applicable only to buildings capable of beneficial
- Repair scheme in progress and (where applicable) end use or user identified; or functionally redundant buildings with new use agreed but not yet implemented.

Last year's priority category is shown in brackets (otherwise, New Entry is noted).

ABBREVIATIONS

Conservation Area Listed Building Local Planning Authority National Park I PA ΝP RPG Registered Park and Garden Scheduled Monument Unitary Authority World Heritage Site



© Historic England

SITE NAME:	Tewkesbury Museum and attached Railings, 64, Barton Street, Tewkesbury
DESIGNATION:	Listed Building grade II*, CA
CONDITION:	Very bad
OCCUPANCY:	Occupied/in use
PRIORITY CATEGORY:	A (A)
OWNER TYPE:	Local authority

1204935

Pair of mostly C17 timber framed houses, now combined and used as the town museum. The museum received a COVID recovery grant in 2021 for roof repairs but when the protective scaffolding was taken down it emerged that a new leak had formed, in a chimney previously screened from the elements by the scaffolding. There is active water ingress into the upper two floors and the roof space. In addition, the earlier leak has caused damage to an elaborate Jacobean plaster ceiling on the second floor. Historic England is working with the museum trustees and the town council to find a solution.

Contact: Katy Hoskyn 0117 975 1311



© Historic England

SITE NAME:	Mythe Bridge, A438, Tewkesbury
DESIGNATION:	Listed Building grade II*, part in CA
CONDITION:	Poor
OCCUPANCY:	N/A
PRIORITY CATEGORY:	C (C)
OWNER TYPE:	Local authority, multiple owners
LIST ENTRY NUMBER:	1282810

Road bridge over the River Severn. Built 1823-26 by Thomas Telford, cast iron bridge of six segmental arched latticed beams, latticed roadway beam with latticed ironwork filling the spandrels. Each abutment has outer and inner sandstone piers separated by six brick arched tunnel vaults with cast iron colonettes. Cast iron roadway balustrade between piers. The ironwork of the balustrades is rusting and some cracking at the connections. Sandstone piers, especially above roadway level, are severely fractured and eroded with some excessive vegetation growth.

Contact: John Ette 0117 975 0687



© Historic England Archive

SITE NAME:	Toddington Manor, Toddington
DESIGNATION:	Listed Building grade I, RPG grade II
CONDITION:	Fair
OCCUPANCY:	Vacant/not in use
PRIORITY CATEGORY:	F (F)
OWNER TYPE:	Private
LIST ENTRY NUMBER:	1340101

Manor house, 1820-35, set in C19 formal gardens, on the east side of a late C18 landscape park. The house was mothballed for more than 15 years, but has been purchased by a new owner who engaged in an extensive programme of urgent works and repairs in consultation with the Local Planning Authority and Historic England. Following extensive stabilisation work, a temporary protective roof was installed and is in good order. There is no apparent further deterioration to fabric. Discussions with the owner's agent regarding building repairs have yet to progress to a formal Listed Building Consent

Contact: Stephen Guy 0117 975 0725



© Historic England

SITE NAME:	Church of St John the Baptist, Oxenton
DESIGNATION:	Listed Place of Worship grade I
CONDITION:	Poor
PRIORITY CATEGORY:	C (C)
OWNER TYPE:	Religious organisation
LIST ENTRY NUMBER:	1303393

Parish church. C13, C14 and C15, restored 1905. Nave and chancel coursed limestone rubble except the south wall of chancel which is coursed squared and dressed limestone. Porch and north aisle also coursed squared and dressed limestone. Tower and mortuary chapel: ashlar; stone slate roof. Nave with north aisle with mortuary chapel at right angles, chancel and west tower. The key issue is the decay of the interior plaster and the threat that this poses to the wall paintings.

Contact: Chris Miners 0117 975 1355



© Historic England

SITE NAME:	Church of St Martin, Charlton Abbotts, Sudeley
DESIGNATION:	Listed Place of Worship grade II
CONDITION:	Poor
PRIORITY CATEGORY:	C (C)
OWNER TYPE:	Religious organisation
LIST ENTRY NUMBER:	1340100

Tiny parish church in a small hillside churchyard. Nave with south porch and north vestry and lower chancel all in limestone ashlar. All from an 1887 rebuild of a ruin, incorporating medieval features, except for the vestry added in 1933. Graduated limestone slate roofs which are in need of repair especially on the north side.

Contact: Chris Miners 0117 975 1355

PRIORITY CATEGORIES

- Immediate risk of further rapid deterioration or loss of fabric; no
- solution agreed. Immediate risk of further rapid deterioration or loss of fabric; solution agreed but not yet implemented.
- Slow decay; no solution agreed.
- Slow decay; solution agreed but F not yet implemented.
- Under repair or in fair to good repair, but no user identified; or under threat of vacancy with no obvious new user (applicable only to buildings capable of beneficial
- Repair scheme in progress and (where applicable) end use or user identified; or functionally redundant buildings with new use agreed but not yet implemented.

Last year's priority category is shown in brackets (otherwise. New Entry is noted).

ABBREVIATIONS

Conservation Area Listed Building Local Planning Authority National Park I PA ΝP Registered Park and Garden Scheduled Monument RPG Unitary Authority World Heritage Site

SITE NAME:	Great Witcombe Romano-British villa, Great Wi	tcombe	
ESIGNATION:	Scheduled Monument	LIST ENTRY NUMBER:	1014826
ONDITION:	Generally unsatisfactory with major localised problems	TREND:	Stable
PRINCIPAL VULNERABILITY:	Deterioration - in need of management	NEW ENTRY?:	No
OWNER TYPE:	Mixed, multiple owners	CONTACT:	Katy Hoskyn 0117 975 1311
ITE NAME:	Over earthwork, Highnam		
DESIGNATION:	Scheduled Monument	LIST ENTRY NUMBER:	1002092
CONDITION:	Generally unsatisfactory with major localised problems	TREND:	Declining
PRINCIPAL VULNERABILITY:	Scrub/tree growth	NEW ENTRY?:	No
OWNER TYPE:	Mixed, multiple owners	CONTACT:	Katy Hoskyn 0117 975 1311
SITE NAME:	Hailes Wood camp, Hailes, Stanway		
DESIGNATION:	Scheduled Monument	LIST ENTRY NUMBER:	1004843
CONDITION:	Generally unsatisfactory with major localised problems	TREND:	Declining
PRINCIPAL VULNERABILITY:	Scrub/tree growth	NEW ENTRY?:	No
OWNER TYPE:	Private	CONTACT:	Katy Hoskyn 0117 975 1311
ITE NAME:	Milhampost Roman site, Stanway		
DESIGNATION:	Scheduled Monument	LIST ENTRY NUMBER:	1004844
ONDITION:	Extensive significant problems	TREND:	Declining
RINCIPAL VULNERABILITY:	Arable ploughing	NEW ENTRY?:	No
OWNER TYPE:	Private	CONTACT:	Katy Hoskyn 0117 975 1311
ITE NAME:	Spoonley Wood Roman villa, Sudeley		
DESIGNATION:	Scheduled Monument	LIST ENTRY NUMBER:	1004847
CONDITION:	Generally satisfactory but with minor localised problems	TREND:	Unknown
PRINCIPAL VULNERABILITY:	Scrub/tree growth	NEW ENTRY?:	No
OWNER TYPE:	Private	CONTACT:	Melanie Barge 0117 975 1300
ITE NAME:	Wadfield Roman villa, Sudeley		
DESIGNATION:	Scheduled Monument	LIST ENTRY NUMBER:	1004846
CONDITION:	Extensive significant problems	TREND:	Declining
PRINCIPAL VULNERABILITY:	Scrub/tree growth	NEW ENTRY?:	No
OWNER TYPE:	Private, multiple owners	CONTACT:	Katy Hoskyn 0117 975 1311
SITE NAME:	Romano-British villa 170 metres south west of W	/inchcombe School, (Greet Road, Winchcombe
DESIGNATION:	Scheduled Monument	LIST ENTRY NUMBER:	1021449
CONDITION:	Extensive significant problems	TREND:	Stable
PRINCIPAL VULNERABILITY:	Other	NEW ENTRY?:	No
WNER TYPE:	Commercial company	CONTACT:	Katy Hoskyn 0117 975 1311
THIRD IT E.	Commercial company		,,

- A Immediate risk of further rapid deterioration or loss of fabric; no
- B Immediate risk of further rapid deterioration or loss of fabric; solution agreed but not yet implemented.

 C Slow decay; no solution agreed.

- D Slow decay; solution agreed but F not yet implemented.

 E Under repair or in fair to good repair, but no user identified; or under threat of vacancy with no obvious new user (applicable only to buildings capable of beneficial use) use).
 - Repair scheme in progress and (where applicable) end use or user identified; or functionally redundant buildings with new use agreed but not yet implemented.

NOTE Last year's priority category is shown in brackets (otherwise, New Entry is noted).

ABBREVIATIONS

OWNER TYPE:

LIST ENTRY NUMBER:

LIST ENTRY NUMBER:

ISLES OF SCILLY (UA)



© Historic England Archive

SITE NAME:	Late C19-early C20 Woolpack Battery on The Garrison, St. Mary's
DESIGNATION:	Scheduled Monument, LB grade II, CA
CONDITION:	Poor
OCCUPANCY:	Vacant/not in use
PRIORITY CATEGORY:	C (C)

Crown

1014783

Late C19/early C20 battery. Generally good condition and secure but unoccupied since 2015. Converted to volunteer hostel accommodation in late C20/early C21 but now suffering from problems with water ingress into the former magazines, now dormitories. Discussions regarding repair and potential new uses are underway with the site owner, and the Local Authority.

Contact: Phil McMahon 0117 975 0699

				_
	-			
Charles !	10000			
The state of the s	1000		William	
SECTION AND DESCRIPTION OF THE PERSON NAMED IN COLUMN TWO IS NOT THE PERSON NAMED IN COLUMN TWO IS NAMED IN COLU	ASSA-		THE RESERVE THE PARTY NAMED IN	
Service Co.		Service of	200	
A STREET				
AND DESIGNATION OF THE PERSON	CLASS			
	The same of			
200	C 900		A STATE OF THE PARTY.	
	PERSONAL PROPERTY.		THE RESERVE OF THE PERSON NAMED IN	
SERVICE STATE		COLUMN TOWN	S. Tropage	
CONTRACTOR OF THE PARTY OF THE	78	100	ALC: NO THE REAL PROPERTY.	8
APPLICATION TO SECURE				
10220-0149			DESCRIPTION OF THE PARTY OF THE	
(A) (B)				
485 CRV 186 F				8
OTTO A STATE OF	COLUMN TO SERVICE STATE			
THE RESERVE TO SERVE				1
THE RESERVE OF THE PARTY OF THE	1			
O'COURT OF	STATE OF THE PARTY.	No. of the last		
E 7 100			Part of the last	

© Historic England Archive

SITE NAME:	Post-medieval cottages, Samson, Tresco
DESIGNATION:	Scheduled Monument, part in CA
CONDITION:	Poor
OCCUPANCY:	N/A
PRIORITY CATEGORY:	C (C)
OWNER TYPE:	Crown

1016509

Fossilised C18/C19 landscape. The remains of the buildings are at risk from natural weathering, vegetation and erosion caused by visitors. A management plan has been devised and initial phase of consolidation grant-aided by Historic England is now complete. The results of the consolidation trials are being studied to ultimately inform a wider programme of repair.

Contact: Ann Preston-Jones 07917 642388

SITE NAME:	Civil War battery on The Green, Bryher		
DESIGNATION:	Scheduled Monument, CA	LIST ENTRY NUMBER:	1010176
CONDITION:	Generally unsatisfactory with major localised problems	TREND:	Declining
PRINCIPAL VULNERABILITY:	Vehicle damage/erosion - moderate	NEW ENTRY?:	No
OWNER TYPE:	Crown	CONTACT:	Ann Preston-Jones 07917 642388
SITE NAME:	Gig shed on the north coast of Great Porth, Bryhe	r	
DESIGNATION:	Scheduled Monument, CA	LIST ENTRY NUMBER:	1016173
CONDITION:	Generally unsatisfactory with major localised problems	TREND:	Declining
PRINCIPAL VULNERABILITY:	Dumping	NEW ENTRY?:	No
OWNER TYPE:	Crown	CONTACT:	Ann Preston-Jones 07917 642388
SITE NAME:	Post-medieval watch house and Coastguard lookout on Watch Hill, Bryher, Bryher		
DESIGNATION:	Scheduled Monument, CA	LIST ENTRY NUMBER:	1016171
CONDITION:	Generally satisfactory but with minor localised problems	TREND:	Declining
PRINCIPAL VULNERABILITY:	Scrub/tree growth	NEW ENTRY?:	Yes
OWNER TYPE:	Crown	CONTACT:	Phil McMahon 0117 975 0699
SITE NAME:	Prehistoric enclosure south east of The Brow, Bry	her	
DESIGNATION:	Scheduled Monument, CA	LIST ENTRY NUMBER:	1015649
CONDITION:	Generally satisfactory but with significant localised problems	TREND:	Declining
PRINCIPAL VULNERABILITY:	Other	NEW ENTRY?:	No
OWNER TYPE:	Crown	CONTACT:	Ann Preston-Jones 07917 642388

PRIORITY CATEGORIES

- A Immediate risk of further rapid deterioration or loss of fabric; no solution agreed.
- solution agreed.

 B Immediate risk of further rapid deterioration or loss of fabric; solution agreed but not yet implemented.
- C Slow decay; no solution agreed.
- D Slow decay; solution agreed but F not yet implemented.
- Under repair or in fair to good repair, but no user identified; or under threat of vacancy with no obvious new user (applicable only to buildings capable of beneficial use).
- Repair scheme in progress and (where applicable) end use or user identified; or functionally redundant buildings with new use agreed but not yet implemented.

NOTE

Last year's priority category is shown in brackets (otherwise, New Entry is noted).

ABBREVIATIONS

CA Conservation Area
LB Listed Building
LPA Local Planning Authority
NP National Park
RPG Registered Park and Garden
SM Scheduled Monument
UA Unitary Authority
WHS World Heritage Site

	Purkisser in field represented a set madicular results	Connet Davids Don't	
SITE NAME:	Prehistoric field system and post-medieval quay in	•	
DESIGNATION:	Scheduled Monument, part in CA	LIST ENTRY NUMBER:	1014987
CONDITION:	Generally satisfactory but with significant localised problems	TREND:	Declining
PRINCIPAL VULNERABILITY:	Coastal erosion	NEW ENTRY?:	No
OWNER TYPE:	Crown	CONTACT:	Ann Preston-Jones 07917 642388
SITE NAME:	Prehistoric field system and Romano-British cist in	Green Bay, Bryher	
DESIGNATION:	Scheduled Monument, CA	LIST ENTRY NUMBER:	1014989
CONDITION:	Generally satisfactory but with significant localised problems	TREND:	Declining
PRINCIPAL VULNERABILITY:	Collapse	NEW ENTRY?:	No
OWNER TYPE:	Crown	CONTACT:	Ann Preston-Jones 07917 642388
SITE NAME:	Prehistoric hut circle south of The Brow, Bryher		
DESIGNATION:	Scheduled Monument, CA	LIST ENTRY NUMBER:	1014990
CONDITION:	Generally satisfactory but with significant localised problems	TREND:	Declining
PRINCIPAL VULNERABILITY:	Other	NEW ENTRY?:	No
OWNER TYPE:	Crown	CONTACT:	Ann Preston-Jones 07917 642388
SITE NAME:	Prehistoric linear boundary and cairns south west	of The Bar, Bryher	
DESIGNATION:	Scheduled Monument, CA	LIST ENTRY NUMBER:	1016170
CONDITION:	Generally satisfactory but with significant localised problems	TREND:	Declining
PRINCIPAL VULNERABILITY:	Other	NEW ENTRY?:	No
OWNER TYPE:	Crown	CONTACT:	Ann Preston-Jones 07917 642388
SITE NAME:	Prehistoric linear boundary SSE of The Island, Bryh	er	
DESIGNATION:	Scheduled Monument, CA	LIST ENTRY NUMBER:	1014991
CONDITION:	Generally satisfactory but with significant localised problems	TREND:	Stable
PRINCIPAL VULNERABILITY:	Coastal erosion	NEW ENTRY?:	No
OWNER TYPE:	Crown	CONTACT:	Ann Preston-Jones 07917 642388
SITE NAME:	C19 gig-shed north east of Porth Askin, St. Agnes		
DESIGNATION:	Scheduled Monument, CA	LIST ENTRY NUMBER:	1009280
CONDITION:	Generally unsatisfactory with major localised problems	TREND:	Declining
PRINCIPAL VULNERABILITY:	Coastal erosion	NEW ENTRY?:	Yes
OWNER TYPE:	Crown	CONTACT:	Phil McMahon 0117 975 0699
SITE NAME:	Prehistoric cairns, entrance graves, field system and Gugh, St. Agnes	d settlements and p	oost-medieval kelp pits on Kittern Hill
DESIGNATION:	Scheduled Monument, CA	LIST ENTRY NUMBER:	1014792
CONDITION:	Generally unsatisfactory with major localised problems	TREND:	Stable
PRINCIPAL VULNERABILITY:	Scrub/tree growth	NEW ENTRY?:	No
OWNER TYPE:	Crown	CONTACT:	Nick Russell 0117 975 0671

- Immediate risk of further rapid deterioration or loss of fabric; no
- B Immediate risk of further rapid deterioration or loss of fabric; solution agreed but not yet implemented.

 C Slow decay; no solution agreed.

- D Slow decay; solution agreed but F not yet implemented.

 E Under repair or in fair to good repair, but no user identified; or under threat of vacancy with no obvious new user (applicable only to buildings capable of beneficial use) use).

Repair scheme in progress and (where applicable) end use or user identified; or functionally redundant buildings with new use agreed but not yet implemented.

NOTE Last year's priority category is shown in brackets (otherwise, New Entry is noted).

ABBREVIATIONS

SITE NAME:	Prehistoric entrance grave and two round cairns of	n the Clapper of W	orks, Gugh, St. Agnes
DESIGNATION:	Scheduled Monument, CA	LIST ENTRY NUMBER:	1008337
CONDITION:	Generally satisfactory but with significant localised problems	TREND:	Declining
PRINCIPAL VULNERABILITY:	Plant growth	NEW ENTRY?:	No
OWNER TYPE:	Crown	CONTACT:	Ann Preston-Jones 07917 642388
SITE NAME:	Prehistoric field system and post-medieval breastw	ork and maze on C	astella Down, St. Agnes
DESIGNATION:	Scheduled Monument, CA	LIST ENTRY NUMBER:	1015697
CONDITION:	Generally satisfactory but with significant localised problems	TREND:	Stable
PRINCIPAL VULNERABILITY:	Visitor erosion - extensive	NEW ENTRY?:	No
OWNER TYPE:	Crown	CONTACT:	Ann Preston-Jones 07917 642388
SITE NAME:	Kerbed round cairn with central cist on Gun Hill, S	St. Martin's	
DESIGNATION:	Scheduled Monument, CA	LIST ENTRY NUMBER:	1013809
CONDITION:	Generally unsatisfactory with major localised problems	TREND:	Declining
PRINCIPAL VULNERABILITY:	Plant growth - General	NEW ENTRY?:	No
OWNER TYPE:	Crown	CONTACT:	Ann Preston-Jones 07917 642388
SITE NAME:	Platform cairn on Turfy Hill, St. Martin's		
DESIGNATION:	Scheduled Monument, CA	LIST ENTRY NUMBER:	1018114
CONDITION:	Generally unsatisfactory with major localised problems	TREND:	Declining
PRINCIPAL VULNERABILITY:	Plant growth	NEW ENTRY?:	No
OWNER TYPE:	Crown	CONTACT:	Ann Preston-Jones 07917 642388
SITE NAME:	Prehistoric cairn cemetery and field system on Tinl	der's Hill, St. Marti	n's
DESIGNATION:	Scheduled Monument, CA	LIST ENTRY NUMBER:	1018109
CONDITION:	Generally satisfactory but with significant localised problems	TREND:	Declining
PRINCIPAL VULNERABILITY:	Scrub/tree growth	NEW ENTRY?:	No
OWNER TYPE:	Crown	CONTACT:	Ann Preston-Jones 07917 642388
SITE NAME:	Prehistoric entrance grave, the middle one of three	on Cruther's Hill,	St. Martin's
DESIGNATION:	Scheduled Monument, CA	LIST ENTRY NUMBER:	1013804
CONDITION:	Generally unsatisfactory with major localised problems	TREND:	Declining
PRINCIPAL VULNERABILITY:	Scrub/tree growth	NEW ENTRY?:	No
OWNER TYPE:	Crown	CONTACT:	Ann Preston-Jones 07917 642388
SITE NAME:	Prehistoric entrance grave, the northern one of the	ree on Cruther's H	ill, St. Martin's
DESIGNATION:	Scheduled Monument, CA	LIST ENTRY NUMBER:	1013803
CONDITION:	Generally satisfactory but with significant localised problems	TREND:	Declining
PRINCIPAL VULNERABILITY:	Scrub/tree growth	NEW ENTRY?:	No
OWNER TYPE:	Crown	CONTACT:	Ann Preston-Jones 07917 642388

- C Slow decay; no solution agreed.
- Immediate risk of further rapid deterioration or loss of fabric; no solution agreed. Immediate risk of further rapid deterioration or loss of fabric; solution agreed but not yet implemented.

 D Slow decay; solution agreed but F not yet implemented. Under repair or in fair to good repair, but no user identified; or under threat of vacancy with no obvious new user (applicable only to buildings capable of beneficial like). use).

Repair scheme in progress and (where applicable) end use or user identified; or functionally redundant buildings with new use agreed but not yet implemented.

NOTE Last year's priority category is shown in brackets (otherwise, New Entry is noted).

ABBREVIATIONS

SITE NAME:	Prehistoric entrance grave, the southern one of th Martin's	ree, and kerbed ro	und cairn with cist on Cruther's Hill, S
DESIGNATION:	Scheduled Monument, CA	LIST ENTRY NUMBER:	1013805
CONDITION:	Generally unsatisfactory with major localised problems	TREND:	Declining
PRINCIPAL VULNERABILITY:	Scrub/tree growth	NEW ENTRY?:	No
OWNER TYPE:	Crown	CONTACT:	Ann Preston-Jones 07917 642388
SITE NAME:	Prehistoric field system and kerbed cairn, with pos Island, St. Martin's	t-medieval kelp pit	and linear boundary on southern Wh
DESIGNATION:	Scheduled Monument, CA	LIST ENTRY NUMBER:	1014789
CONDITION:	Generally unsatisfactory with major localised problems	TREND:	Declining
PRINCIPAL VULNERABILITY:	Plant growth	NEW ENTRY?:	No
OWNER TYPE:	Crown	CONTACT:	Nick Russell 0117 975 0671
ITE NAME:	Civil War breastwork and battery 60 metres east	of Carn Nore, St M	ary's, St. Mary's
DESIGNATION:	Scheduled Monument, CA	LIST ENTRY NUMBER:	1014242
CONDITION:	Generally satisfactory but with significant localised problems	TREND:	Declining
PRINCIPAL VULNERABILITY:	Coastal erosion	NEW ENTRY?:	Yes
OWNER TYPE:	Crown	CONTACT:	Phil McMahon 0117 975 0699
SITE NAME:	Civil War breastwork and battery on Newford Isla	and, St Mary's, St. M	lary's
DESIGNATION:	Scheduled Monument, CA	LIST ENTRY NUMBER:	1015667
CONDITION:	Generally satisfactory but with significant localised problems	TREND:	Declining
PRINCIPAL VULNERABILITY:	Coastal erosion	NEW ENTRY?:	No
OWNER TYPE:	Crown	CONTACT:	Ann Preston-Jones 07917 642388
SITE NAME:	Ennor Castle, Old Town, St. Mary's		
DESIGNATION:	Scheduled Monument, CA	LIST ENTRY NUMBER:	1014994
CONDITION:	Generally unsatisfactory with major localised problems	TREND:	Declining
PRINCIPAL VULNERABILITY:	Scrub/tree growth	NEW ENTRY?:	No
OWNER TYPE:	Private	CONTACT:	Ann Preston-Jones 07917 642388
SITE NAME:	Hut circle settlement in Pendrathen, St. Mary's		
DESIGNATION:	Scheduled Monument, CA	LIST ENTRY NUMBER:	1015663
CONDITION:	Extensive significant problems	TREND:	Declining
PRINCIPAL VULNERABILITY:	Coastal erosion	NEW ENTRY?:	No
OWNER TYPE:	Crown	CONTACT:	Ann Preston-Jones 07917 642388
SITE NAME:	Post-medieval breastwork, curtain wall and associa St. Mary's	ted defensive struc	tures on the periphery of The Garris
DESIGNATION:	Scheduled Monument, LB grade I, CA	LIST ENTRY NUMBER:	1018370
CONDITION:	Generally unsatisfactory with major localised problems	TREND:	Declining
PRINCIPAL VULNERABILITY:	Coastal erosion	NEW ENTRY?:	No
OWNER TYPE:	Mixed, multiple owners	CONTACT:	Ann Preston-Jones 07917 642388

- B Immediate risk of further rapid deterioration or loss of fabric; solution agreed but not yet implemented.

 C Slow decay; no solution agreed.

- Immediate risk of further rapid deterioration or loss of fabric; no solution agreed.
 Immediate risk of further rapid deterioration or loss of fabric; solution agreed but not yet implemented.

 Slow decay; solution agreed but F not yet implemented.

 Under repair or in fair to good repair, but no user identified; or under threat of vacancy with no obvious new user (applicable only to buildings capable of beneficial slow decay; no solution agreed but F not yet implemented. use).

Repair scheme in progress and (where applicable) end use or user identified; or functionally redundant buildings with new use agreed but not yet implemented.

NOTE Last year's priority category is shown in brackets (otherwise, New Entry is noted).

ABBREVIATIONS

SITE NAME:	Post-medieval smugglers' cache at Porth Mellon, 11 Mary's	0 metres west of l	Harry's Walls Battery, St Mary's, St.
DESIGNATION:	Scheduled Monument, CA	LIST ENTRY NUMBER:	1015668
CONDITION:	Generally satisfactory but with significant localised problems	TREND:	Declining
PRINCIPAL VULNERABILITY:	Coastal erosion	NEW ENTRY?:	Yes
OWNER TYPE:	Crown	CONTACT:	Phil McMahon 0117 975 0699
SITE NAME:	Prehistoric hut circle and Civil War fieldworks on	eastern Toll's Hill,	St Mary's, St. Mary's
DESIGNATION:	Scheduled Monument, CA	LIST ENTRY NUMBER:	1015661
CONDITION:	Generally unsatisfactory with major localised problems	TREND:	Declining
PRINCIPAL VULNERABILITY:	Coastal erosion	NEW ENTRY?:	No
OWNER TYPE:	Crown	CONTACT:	Ann Preston-Jones 07917 642388
SITE NAME:	Prehistoric linear boundary and Civil War fieldwor	ks on north weste	rn Toll's Hill, St Mary's, St. Mary's
DESIGNATION:	Scheduled Monument, CA	LIST ENTRY NUMBER:	1015662
CONDITION:	Generally unsatisfactory with major localised problems	TREND:	Declining
PRINCIPAL VULNERABILITY:	Coastal erosion	NEW ENTRY?:	No
OWNER TYPE:	Crown	CONTACT:	Ann Preston-Jones 07917 642388
SITE NAME:	The Giant's Castle cliff castle, St. Mary's		
DESIGNATION:	Scheduled Monument, CA	LIST ENTRY NUMBER:	1011935
CONDITION:	Generally satisfactory but with significant localised problems	TREND:	Declining
PRINCIPAL VULNERABILITY:	Visitor erosion - moderate	NEW ENTRY?:	No
OWNER TYPE:	Crown	CONTACT:	Ann Preston-Jones 07917 642388
SITE NAME:	The Old Quay, Old Town Bay, St. Mary's		
DESIGNATION:	Scheduled Monument, part in CA	LIST ENTRY NUMBER:	1015656
CONDITION:	Generally satisfactory but with significant localised problems	TREND:	Declining
PRINCIPAL VULNERABILITY:	Coastal erosion	NEW ENTRY?:	No
OWNER TYPE:	Crown	CONTACT:	Ann Preston-Jones 07917 642388
SITE NAME:	Various monuments on Carn Morval Downs, St Ma	ary's, St. Mary's	
DESIGNATION:	Scheduled Monument, CA	LIST ENTRY NUMBER:	1013273
CONDITION:	Generally unsatisfactory with major localised problems	TREND:	Declining
PRINCIPAL VULNERABILITY:	Coastal erosion	NEW ENTRY?:	Yes
OWNER TYPE:	Mixed, multiple owners	CONTACT:	Phil McMahon 0117 975 0699
SITE NAME:	World War II pillbox between Thomas' Porth and	Porthaloo, St. Mar	y's
DESIGNATION:	Scheduled Monument, CA	LIST ENTRY NUMBER:	1016517
CONDITION:	Generally satisfactory but with significant localised problems	TREND:	Declining
PRINCIPAL VULNERABILITY:	Collapse	NEW ENTRY?:	No
OWNER TYPE:	Crown	CONTACT:	Ann Preston-Jones 07917 642388

- Immediate risk of further rapid deterioration or loss of fabric; no
- solution agreed. Immediate risk of further rapid deterioration or loss of fabric; solution agreed but not yet
- implemented.

 C Slow decay; no solution agreed.
- D Slow decay; solution agreed but F not yet implemented.

 E Under repair or in fair to good repair, but no user identified; or under threat of vacancy with no obvious new user (applicable only to buildings capable of beneficial use) use).

Repair scheme in progress and (where applicable) end use or user identified; or functionally redundant buildings with new use agreed but not yet implemented.

NOTE Last year's priority category is shown in brackets (otherwise, New Entry is noted).

ABBREVIATIONS

SITE NAME:	World War II pillbox west of Porth Hellick, 90 met	res north of Drum	n Rock, St. Mary's
DESIGNATION:	Scheduled Monument, CA	LIST ENTRY NUMBER:	1016516
CONDITION:	Extensive significant problems	TREND:	Stable
PRINCIPAL VULNERABILITY:	Plant growth	NEW ENTRY?:	No
OWNER TYPE:	Crown	CONTACT:	Ann Preston-Jones 07917 642388
SITE NAME:	Prehistoric cairn group on Abbey Hill, Tresco		
DESIGNATION:	Scheduled Monument, LB grade I, RPG grade I, CA	LIST ENTRY NUMBER:	1016183
CONDITION:	Generally satisfactory but with significant localised problems	TREND:	Stable
PRINCIPAL VULNERABILITY:	Visitor erosion - limited/localised	NEW ENTRY?:	No
OWNER TYPE:	Crown	CONTACT:	Ann Preston-Jones 07917 642388
SITE NAME:	Prehistoric field system and hut circle north of Cral	s's Ledge, Tresco	
DESIGNATION:	Scheduled Monument, CA	LIST ENTRY NUMBER:	1016422
CONDITION:	Generally unsatisfactory with major localised problems	TREND:	Declining
PRINCIPAL VULNERABILITY:	Coastal erosion	NEW ENTRY?:	No
OWNER TYPE:	Crown	CONTACT:	Ann Preston-Jones 07917 642388
SITE NAME:	Prehistoric field system and settlement in Bathingho	use Porth, Tresco	
DESIGNATION:	Scheduled Monument, CA	LIST ENTRY NUMBER:	1016423
CONDITION:	Generally satisfactory but with significant localised problems	TREND:	Declining
PRINCIPAL VULNERABILITY:	Coastal erosion	NEW ENTRY?:	No
OWNER TYPE:	Crown	CONTACT:	Ann Preston-Jones 07917 642388
SITE NAME:	Prehistoric field system and settlement north of Ap	pletree Point, Tres	sco
DESIGNATION:	Scheduled Monument, CA	LIST ENTRY NUMBER:	1016182
CONDITION:	Unknown	TREND:	Declining
PRINCIPAL VULNERABILITY:	Coastal erosion	NEW ENTRY?:	No
OWNER TYPE:	Crown	CONTACT:	Ann Preston-Jones 07917 642388
SITE NAME:	St Nicholas' Priory, Tresco		
DESIGNATION:	Scheduled Monument, LB grade I, RPG grade I, CA	LIST ENTRY NUMBER:	1016184
CONDITION:	Generally satisfactory but with significant localised problems	TREND:	Stable
PRINCIPAL VULNERABILITY:	Collapse	NEW ENTRY?:	No
OWNER TYPE:	Crown	CONTACT:	Ann Preston-Jones 07917 642388
SITE NAME:	Prehistoric to post-medieval funerary, field system and settlement remains, with post-medieval kelp pit and deer park on and adjacent to Samson, Tresco		
DESIGNATION:	Scheduled Monument, part in CA	LIST ENTRY NUMBER:	1016509
CONDITION:	Extensive significant problems	TREND:	Declining
PRINCIPAL VULNERABILITY:	Plant growth	NEW ENTRY?:	No
OWNER TYPE:	Crown	CONTACT:	Ann Preston-Jones 07917 642388

- Immediate risk of further rapid deterioration or loss of fabric; no
- B Immediate risk of further rapid deterioration or loss of fabric; solution agreed but not yet implemented.

 C Slow decay; no solution agreed.

- D Slow decay; solution agreed but not yet implemented.

 E Under repair or in fair to good repair, but no user identified; or under threat of vacancy with no obvious new user (applicable only to buildings capable of beneficial use) use).

Repair scheme in progress and (where applicable) end use or user identified; or functionally redundant buildings with new use agreed but not yet implemented.

NOTE Last year's priority category is shown in brackets (otherwise, New Entry is noted).

ABBREVIATIONS

LIST ENTRY NUMBER:

NORTH SOMERSET (UA)



© Historic England

SITE NAME:	Ashton Court, Long Ashton
DESIGNATION:	Listed Building grade I, RPG grade II*
CONDITION:	Very bad
OCCUPANCY:	Part occupied/part in use
PRIORITY CATEGORY:	C (C)
OWNER TYPE:	Local authority

1129841

Large country house with various elements dating from C15, C17, C18 and C19. House partly used but large part remains derelict and subject to slow but ongoing decay. The house has been the subject of negotiations between owners, Local Planning Authority, Historic England and other interested parties for many years. Historic England grant offered in 2011 for project development work, the majority of which was completed by 2013. Options Appraisal completed for Bristol City Council in May 2019. Historic England in ongoing discussions with Bristol City Council.

Contact: Sarah Ball 0117 975 0666

	<i>y</i>

© Historic England

SITE NAME:	Elms Colliery, Nailsea
DESIGNATION:	Scheduled Monument and Listed Building grade II
CONDITION:	Poor
OCCUPANCY:	Vacant/not in use
PRIORITY CATEGORY:	C (C)
OWNER TYPE:	Local authority

1004533 and 1320976

complete examples of an early C19 colliery in England. However the surviving structures are in a poor and vulnerable condition. In 2019 Historic England grant-aided a programme of investigations, recording and stabilisation to some of the most vulnerable structures on site.

Known locally as Middle Engine Pit, this is one of the most

Contact: Matthew Knight 01179 750675



© Historic England

SITE NAME:	Birnbeck Pier, Weston-Super- Mare
DESIGNATION:	Listed Building grade II*, CA
CONDITION:	Very bad
OCCUPANCY:	Vacant/not in use
PRIORITY CATEGORY:	A (A)
OWNER TYPE:	Commercial company
LIST ENTRY NUMBER:	1129718

Birnbeck Pier is a unique and nationally important structure connecting the mainland below the Prince Consort Gardens to Birnbeck Island. Enforcement action in the form of a Repairs Notice was served on the owners in September 2019 but has not been complied with. The Council is now working towards the potential Compulsary Purchase Order of the pier with guidance and funding from Historic England.

Contact: John Ette 0117 975 0687

SITE NAME:	St George's Church, Church Road, Easton in Gordano, Pill and Easton-in-Gordano
DESIGNATION:	Listed Place of Worship grade II
CONDITION:	Poor
PRIORITY CATEGORY:	C (C)
OWNER TYPE:	Religious organisation
LIST ENTRY NUMBER:	1129826

Anglican parish church. C14 and C15, restored in 1871-72 by Ewan Christian. West tower, nave with clerestorey, north and south aisle, south porch, chancel and vestry. Coursed rubble with freestone dressings; slate roofs behind embattled parapets. South roofs poor; walling and pointing in poor condition and spalling; drainage poor with damp and water ingress affecting floors.

Contact: Matthew Knight 01179 750675



© Historic England

SITE NAME:	St Mary's Church, Church Lane, Portbury
DESIGNATION:	Listed Place of Worship grade I
CONDITION:	Poor
PRIORITY CATEGORY:	C (C)
OWNER TYPE:	Religious organisation
LIST ENTRY NUMBER:	1311826

C12 parish church, altered and extended early C13 and C14/C15, restored 1870-5. The stone slate roofs of the chancel, vestry and associated lean-to roofs have come to the end of their life. Water has been getting in causing ceiling plaster falls. A National Lottery Heritage Fund Grant for Places of Worship enabled roof repairs completed in 2014. However, further problems with the poor state of the sandstone wall, especially on the south transept, keeps the church at risk. A further National Lottery Heritage Fund grant has been awarded and the project development is nearing completion.

Contact: Chris Miners 0117 975 1355

PRIORITY CATEGORIES

- A Immediate risk of further rapid deterioration or loss of fabric; no solution agreed.
- solution agreed.

 B Immediate risk of further rapid deterioration or loss of fabric; solution agreed but not yet implemented.
- C Slow decay; no solution agreed.
- Slow decay; solution agreed but F not yet implemented.
- E Under repair or in fair to good repair, but no user identified; or under threat of vacancy with no obvious new user (applicable only to buildings capable of beneficial use).
- Repair scheme in progress and (where applicable) end use or user identified; or functionally redundant buildings with new use agreed but not yet implemented.

NOTE Last year's priority category is shown in brackets (otherwise.

New Entry is noted).

ABBREVIATIONS CA Conservation Area LB Listed Building LPA Local Planning Authority NP National Park RPG Registered Park and Garden SM Scheduled Monument UA Unitary Authority WHS World Heritage Site

SITE NAME:	Slight univallate hillfort 150 metres east of Cleeve Court, Cleeve		
DESIGNATION:	Scheduled Monument	LIST ENTRY NUMBER:	1011263
CONDITION:	Extensive significant problems	TREND:	Declining
PRINCIPAL VULNERABILITY:	Forestry	NEW ENTRY?:	Yes
OWNER TYPE:	Local authority	CONTACT:	Matthew Knight 01179 750675
SITE NAME:	Worlebury Camp: a large multivallate hillfort on W	orlebury Hill, Wes	ton-Super-Mare
DESIGNATION:	Scheduled Monument, part in CA	LIST ENTRY NUMBER:	1011260
CONDITION:	Generally unsatisfactory with major localised problems	TREND:	Declining
PRINCIPAL VULNERABILITY:	Forestry	NEW ENTRY?:	No
OWNER TYPE:	Local authority	CONTACT:	Matthew Knight 01179 750675
SITE NAME:	Long barrow 350 metres south west of Cornerpoo	l Farm, Wrington	
DESIGNATION:	Scheduled Monument	LIST ENTRY NUMBER:	1008291
CONDITION:	Generally unsatisfactory with major localised problems	TREND:	Declining
PRINCIPAL VULNERABILITY:	Arable ploughing	NEW ENTRY?:	No
OWNER TYPE:	Private	CONTACT:	Matthew Knight 01179 750675

PLYMOUTH, CITY OF (UA)



Eggbuckland Keep SITE NAME: DESIGNATION: Listed Building grade II*, SM CONDITION: Very bad OCCUPANCY: Vacant/not in use PRIORITY CATEGORY: A(A)OWNER TYPE: Private

Problems with water ingress, thought to be due to deterioration of ashfelt membrane between earthen ramparts above and masonry vaults beneath. Owner is in discussion with Historic England.

© Historic England



	100 mg		能視
) Historic	Fngland	Archi	ve

LIST ENTRY NUMBER:	1390897
SITE NAME:	Knowle Battery
DESIGNATION:	Scheduled Monument
CONDITION:	Fair
OCCUPANCY:	Vacant/not in use
PRIORITY CATEGORY:	C (C)

OWNER TYPE: Local authority LIST ENTRY NUMBER:

1002614

Palmerston Fort; part of the site is now the grounds of a primary school. Historic England funded a Condition Survey of the structure with proposals for refurbishment in preparation for re-use of the guardhouse, and a five year Management Agreement to control vegetation. Funding from Historic England and Plymouth City Council addressed the most urgent repair issues and the shell is now in good repair, but there are still issues with water ingress from the land behind the guardhouse. Long-term use is still required. Until a new use is in place the site remains very vulnerable to vandalism.

Palmerston Fort, built between 1863 and 1869. Part of barrack block is in use as a social club, but the rest is empty. Remedial repairs have been undertaken and some of the heavy vegetation has recently been cleared. Site is

Contact: Matthew Knight 01179 750675

Contact: Phil McMahon 0117 975 0699



(C)	Historic	England

SITE NAME:	Woodland Fort, Crownhill Road, Crownhill
DESIGNATION:	Scheduled Monument
CONDITION:	Very bad
OCCUPANCY:	Part occupied/part in use
PRIORITY CATEGORY:	C (C)
OWNER TYPE:	Local authority
LIST ENTRY NUMBER:	1002615

prone to vandalism and rubbish dumping. Historic England grant-aided repair works in 2016-17 which has cleared part of the ditch and helped to drain the caponier, but considerable further work is still required.

Contact: Matthew Knight 01179 750675

PRIORITY CATEGORIES

- Immediate risk of further rapid deterioration or loss of fabric; no
- solution agreed. Immediate risk of further rapid deterioration or loss of fabric; solution agreed but not yet implemented.
- C Slow decay; no solution agreed.
- Slow decay; solution agreed but F not yet implemented.
- Under repair or in fair to good repair, but no user identified; or under threat of vacancy with no obvious new user (applicable only to buildings capable of beneficial
- Repair scheme in progress and (where applicable) end use or user identified; or functionally redundant buildings with new use agreed but not yet implemented.

Last year's priority category is shown in brackets (otherwise. New Entry is noted).

ABBREVIATIONS

Conservation Area Listed Building Local Planning Authority National Park I PA ΝP RPG Registered Park and Garden Scheduled Monument Unitary Authority World Heritage Site



© Historic England

SITE NAME:	Oddfellows Hall, Ker Street, Devonport
DESIGNATION:	Listed Building grade I, CA
CONDITION:	Very bad
OCCUPANCY:	Occupied/in use
PRIORITY CATEGORY:	A (A)
OWNER TYPE:	Private

Egyptian columns flank a central, recessed porch. Currently used as a social club and in poor repair. Historic England grant-aided a feasibility study and emergency repairs to the roof, completed in 2007. The ownership has transferred but the building remains in a very poor state with major leaking from the roof, and some windows boarded up. Historic England is in active discussion with the owner about the future of the building.

Palmerston Fort built between 1863 and 1869. Partially occupied, as the parade ground is used for seasonal accommodation whilst buildings are vacant or used for storage. Buildings are suffering from benign neglect with heavy vegetation growth on the ramparts which may lead to water penetration and structural problems. No solution

Sawmill built between 1856 and 1859. The saw mills ceased to be used as such in 1987, but the ground floor remained in light industrial and storage use until 1997. An options report was issued in 2010, but the building remains vacant with no identifiable use. The roof was provided with a large net in 2017 to prevent dislodged roofing materials

Hall built 1823 by John Foulston, in the Egyptian style. Part of a group with the Guildhall and Devonport Column.

Contact: Matthew Knight 01179 750675



© Plymouth City Council

SITE NAME:	Efford Fort and Emplacement, Military Road, Efford
DESIGNATION:	Scheduled Monument
CONDITION:	Very bad
OCCUPANCY:	Part occupied/part in use
PRIORITY CATEGORY:	Λ (Λ)

1322006

OWNER TYPE: Mixed, multiple owners

LIST ENTRY NUMBER: 1021135 Contact: Matthew Knight 01179 750675



© Historic England

SITE NAME:	South Saw Mills, South Yard, HM Naval Base, Plymouth
DESIGNATION:	Listed Building grade II*
CONDITION:	Poor
OCCUPANCY:	Vacant/not in use
PRIORITY CATEGORY:	E (E)

OWNER TYPE: Government or agency

LIST ENTRY NUMBER: | 13884|3

Contact: Simon Hickman 0117 975 0717

Contact: Simon Hickman 0117 975 0717

becoming flying projectiles.



© Historic England

SITE NAME:	South Smithery, South Yard, HM Naval Base, Plymouth
DESIGNATION:	Listed Building grade II*
CONDITION:	Very bad
OCCUPANCY:	Vacant/not in use
PRIORITY CATEGORY:	A (A)
OWNER TYPE:	Government or agency

LIST ENTRY NUMBER: | 1392692

Dockyard smithery built 1771, modified C19 and reconstructed c1897. It remained in use until 1987 when structural faults were discovered. There is continued deterioration of the roof, masonry and interiors. An options report was issued in 2010, but a repair strategy has not yet been put in place. In 2017 a large net was installed on the roof to prevent dislodged roofing materials falling in high winds.



© Historic England Archive

SITE NAME:	Agaton Fort, Plymouth
DESIGNATION:	Scheduled Monument
CONDITION:	Fair
OCCUPANCY:	Vacant/not in use
PRIORITY CATEGORY:	C (C)
OWNER TYPE:	Government or agency
LIST ENTRY NUMBER:	1002613

One of the ring of C19 land forts built to defend Plymouth. Overlooks River Tamar. Irregular pentagonal plan, with deep ditch on four sides protected by caponiers and a counterscarp gallery. Internally the officer's quarters, cookhouse and barracks, seven of twenty open gun positions, one Haxo casement, five expense magazines and two of previous six mortar batteries survive. Ceased military use in 1958 but was used as Heavy Goods Vehicle testing centre (partly in a modern building) until 2015. Vacancy is concerning and there are significant problems with dry rot and vegetation management.

Contact: Matthew Knight 01179 750675

PRIORITY CATEGORIES

- A Immediate risk of further rapid deterioration or loss of fabric; no
- solution agreed.

 B Immediate risk of further rapid deterioration or loss of fabric; solution agreed but not yet implemented.
- C Slow decay; no solution agreed.
- Slow decay; solution agreed but F not yet implemented.

 F. Under repair or in fair to good.
- E Under repair or in fair to good repair, but no user identified; or under threat of vacancy with no obvious new user (applicable only to buildings capable of beneficial use).
- Repair scheme in progress and (where applicable) end use or user identified; or functionally redundant buildings with new use agreed but not yet implemented.

NOTE
Last year's priority category is shown in brackets (otherwise, New Entry is noted).

ABBREVIATIONS

CA Conservation Area
LB Listed Building
LPA Local Planning Authority
NP National Park
RPG Registered Park and Garden
SM Scheduled Monument
UA Unitary Authority
WHS World Heritage Site

OWNER TYPE:

LIST ENTRY NUMBER:

LIST ENTRY NUMBER:



© Historic England

,
The coastal fortifications of Drake's Island, Plymouth
Scheduled Monument, LB grade
Poor
Vacant/not in use
D (D)

1010910

Mixed, multiple owners

The island incorporates numerous defences/military monuments from 1549 to C20. It was held for Parliament during the Civil War and used for defence purposes until 1958. All buildings and structures are in a derelict condition. A planning application for conversion to hotel use was granted in 2017, works are yet to commence.

Contact: Phil McMahon 0117 975 0699



© Historic England

SITE NAME:	Boringdon Arch, Plymbridge Road, Plymouth
DESIGNATION:	Listed Building grade II* and Scheduled Monument
CONDITION:	Poor
OCCUPANCY:	N/A
PRIORITY CATEGORY:	C (C)
OWNER TYPE:	Private, multiple owners

1386330 and 1020565

Designed by Robert Adam and built in 1783, built as a triumphal arch and eye-catcher to be viewed from Saltram House. Now within a golf course. It was advertised for sale in 2014 but was not sold, and remains in a state of slow decay. There is scope for limited reuse of the former lodges (now roofless ruins) behind the arch flank walls to be reused for beneficial purposes, but access remains a constraint.

Contact: Simon Hickman 0117 975 0717



© Historic England

SITE NAME:	Melville Building, Royal William Yard, Plymouth
DESIGNATION:	Listed Building grade I, CA
CONDITION:	Poor
OCCUPANCY:	Part occupied/part in use
PRIORITY CATEGORY:	F (F)
OWNER TYPE:	Local authority
LIST ENTRY NUMBER:	1378531

The Melville building was constructed c1826-1832 as stores and offices for the Victualling Board to the design of Sir John Rennie Jnr, and forms part of the impressive Royal William Yard. First phase of repair and conversion works to mixed use for pproximately a third of the building, including the north range, was completed in early 2020, with Historic England grant-aiding the repair of the roofs and external walls. A second phase, partly funded by the Cultural Recovery Fund, encompasses the west range and was completed in 2021. Half of the building has been repaired and is coming into use.

Contact: Sarah Ball 0117 975 0666



© Historic England

SITE NAME:	Old Cooperage, Royal William Yard, Plymouth
DESIGNATION:	Listed Building grade I, CA
CONDITION:	Poor
OCCUPANCY:	Vacant/not in use
PRIORITY CATEGORY:	C (C)
OWNER TYPE:	Local authority
LIST ENTRY NUMBER:	1378536

The Cooperage was built c1826-1832 for the Victualling Board, and forms part of the Royal William Yard. Part of the Cooperage has been successfully converted into artists' studios; Historic England grant-aided the stone conservation works. A sustainable future for the rest of the Cooperage is being explored by the leaseholder and Historic England have grant-aided urgent repairs to the rest of undeveloped sections of the building. Historic England is in a continuing dialogue with the leaseholder.

Contact: Sarah Ball 0117 975 0666



© Historic England

SITE NAME:	Amphitheatre in grounds of Saltram House, Merafield Road, Plympton
DESIGNATION:	Listed Building grade II*, RPG grade II*
CONDITION:	Poor
OCCUPANCY:	N/A
PRIORITY CATEGORY:	C (C)
OWNER TYPE:	Charity (heritage)
LIST ENTRY NUMBER:	1386231

the River Plym. Surrounding rock faces have become unstable and are subject to collapse. A condition survey of the structure has recently been undertaken, and the owners are in the process of updating their conservation management plan for the Saltram Estate. However, no physical repair works are believed to have been undertaken yet.

Late C18 screen wall fronting rock-cut grottos overlooking

Contact: Matthew Knight 01179 750675

PRIORITY CATEGORIES

- A Immediate risk of further rapid deterioration or loss of fabric; no solution agreed.
- solution agreed.

 B Immediate risk of further rapid deterioration or loss of fabric; solution agreed but not yet implemented.
- C Slow decay; no solution agreed.
- Slow decay; solution agreed but F not yet implemented.

 F. Under repair or in fair to good.
- E Under repair or in fair to good repair, but no user identified; or under threat of vacancy with no obvious new user (applicable only to buildings capable of beneficial use).
- Repair scheme in progress and (where applicable) end use or user identified; or functionally redundant buildings with new use agreed but not yet implemented.

Last year's priority category is shown in brackets (otherwise, New Entry is noted).

ABBREVIATIONS

CA Conservation Area
LB Listed Building
LPA Local Planning Authority
NP National Park
RPG Registered Park and Garden
SM Scheduled Monument
UA Unitary Authority
WHS World Heritage Site

OWNER TYPE:

LIST ENTRY NUMBER:



© Historic England Archive

77251 71211100111, GITT 01 (07.1)	
SITE NAME:	Academy Theatre and Great Western Hotel (Palace Theatre), Union Street, Stonehouse, Plymouth
DESIGNATION:	Listed Building grade II*, CA
CONDITION:	Very bad
OCCUPANCY:	Vacant/not in use
PRIORITY CATEGORY:	A (A)

Private

1386483

Former variety theatre and hotel, built 1898. A significant building in an area where major regeneration has been underway. Historic England has offered grant aid in the past, which was not taken up. Temporary repairs were undertaken in 2013 and 2015 to make the theatre weathertight. Further temporary weatherproofing has been put in place in the last few years but a full condition report and detailed scheme of repairs, and a business plan for reuse of the building, are still required.

Contact: Matthew Knight 01179 750675

SITE NAME:	Church of St Mary and All Saints, Church Road, Plymouth
DESIGNATION:	Listed Place of Worship grade II*
CONDITION:	Poor
PRIORITY CATEGORY:	D (D)
OWNER TYPE:	Religious organisation
LIST ENTRY NUMBER:	1330541

Anglican parish church mainly C15 Local rubble with granite dressings and slate roofs. Chancel and Nave, North and South Aisles, South Porch west tower. Roof coverings are desperately in need of renewal, particularly the nave and inner slopes of north and south aisle. Slates to these areas have previously been covered with bitumen-coated hessian and will not be reusable for repairs. Valley gutter also needs renewing. Interior suffers from condensation and poor ventilation. A bid to the last round of Listed Places of Worship Roof Repair Grants in 2016 was unsuccessful.

Contact: Matthew Knight 01179 750675

© Historic	England
------------	---------

SITE NAME:	Austin Fort and section of military road		
DESIGNATION:	Scheduled Monument	LIST ENTRY NUMBER:	1021380
CONDITION:	Generally satisfactory but with significant localised problems	TREND:	Stable
PRINCIPAL VULNERABILITY:	Scrub/tree growth	NEW ENTRY?:	No
OWNER TYPE:	Local authority	CONTACT:	Matthew Knight 01179 750675
SITE NAME:	Fort Stamford		
DESIGNATION:	Scheduled Monument	LIST ENTRY NUMBER:	1002544
CONDITION:	Generally unsatisfactory with major localised problems	TREND:	Declining
PRINCIPAL VULNERABILITY:	Permitted development	NEW ENTRY?:	No
OWNER TYPE:	Private	CONTACT:	Andy Crabb 01626 832093
SITE NAME:	Laira Battery		
SITE NAME: DESIGNATION:	Laira Battery Scheduled Monument	LIST ENTRY NUMBER:	1021134
	,	LIST ENTRY NUMBER:	1021134 Stable
DESIGNATION:	Scheduled Monument Generally satisfactory but with significant localised		
DESIGNATION: CONDITION:	Scheduled Monument Generally satisfactory but with significant localised problems	TREND:	Stable
DESIGNATION: CONDITION: PRINCIPAL VULNERABILITY:	Scheduled Monument Generally satisfactory but with significant localised problems Deterioration - in need of management	TREND: NEW ENTRY?: CONTACT:	Stable No
DESIGNATION: CONDITION: PRINCIPAL VULNERABILITY: OWNER TYPE:	Scheduled Monument Generally satisfactory but with significant localised problems Deterioration - in need of management Private, multiple owners	TREND: NEW ENTRY?: CONTACT:	Stable No
DESIGNATION: CONDITION: PRINCIPAL VULNERABILITY: OWNER TYPE: SITE NAME:	Scheduled Monument Generally satisfactory but with significant localised problems Deterioration - in need of management Private, multiple owners Laira Emplacement, immediately south west of Lair.	TREND: NEW ENTRY?: CONTACT: a Battery	Stable No Andy Crabb 01626 832093
DESIGNATION: CONDITION: PRINCIPAL VULNERABILITY: OWNER TYPE: SITE NAME: DESIGNATION:	Scheduled Monument Generally satisfactory but with significant localised problems Deterioration - in need of management Private, multiple owners Laira Emplacement, immediately south west of Lair Scheduled Monument Generally unsatisfactory with major localised	TREND: NEW ENTRY?: CONTACT: A Battery LIST ENTRY NUMBER:	Stable No Andy Crabb 01626 832093 1020686

PRIORITY CATEGORIES

- A Immediate risk of further rapid deterioration or loss of fabric; no solution agreed.
- solution agreed.

 B Immediate risk of further rapid deterioration or loss of fabric; solution agreed but not yet implemented.
- C Slow decay; no solution agreed.
- Slow decay; solution agreed but F not yet implemented.

 F. Under repair or in fair to good.
- E Under repair or in fair to good repair, but no user identified; or under threat of vacancy with no obvious new user (applicable only to buildings capable of beneficial use).
- Repair scheme in progress and (where applicable) end use or user identified; or functionally redundant buildings with new use agreed but not yet implemented.

Last year's priority category is shown in brackets (otherwise, New Entry is noted).

egory is LI erwise, LI N R

ABBREVIATIONS

CA Conservation

CA Conservation Area
LB Listed Building
LPA Local Planning Authority
NP National Park
RPG Registered Park and Garden
SM Scheduled Monument

SITE NAME:	Lee Moor Tramway Bridge		
DESIGNATION:	Scheduled Monument	LIST ENTRY NUMBER:	1002637
CONDITION:	Generally satisfactory but with significant localised problems	TREND:	Stable
PRINCIPAL VULNERABILITY:	Collapse	NEW ENTRY?:	No
OWNER TYPE:	Mixed, multiple owners	CONTACT:	Andy Crabb 01626 832093
SITE NAME:	Plympton Priory		
DESIGNATION:	Scheduled Monument	LIST ENTRY NUMBER:	1017594
CONDITION:	Extensive significant problems	TREND:	Declining
PRINCIPAL VULNERABILITY:	Development requiring planning permission	NEW ENTRY?:	No
OWNER TYPE:	Mixed, multiple owners	CONTACT:	Andy Crabb 01626 832093
SITE NAME:	Stonehouse Manor wall		
DESIGNATION:	Scheduled Monument, part in CA	LIST ENTRY NUMBER:	1003850
CONDITION:	Generally unsatisfactory with major localised problems	TREND:	Declining
PRINCIPAL VULNERABILITY:	Collapse	NEW ENTRY?:	No
OWNER TYPE:	Local authority	CONTACT:	Andy Crabb 01626 832093
SITE NAME:	Woodland Fort		
DESIGNATION:	Scheduled Monument	LIST ENTRY NUMBER:	1002615
CONDITION:	Generally unsatisfactory with major localised problems	TREND:	Stable
PRINCIPAL VULNERABILITY:	Deterioration - in need of management	NEW ENTRY?:	No
OWNER TYPE:	Local authority	CONTACT:	Matthew Knight 01179 750675
SITE NAME:	Efford Fort and Efford Emplacement, Military Road	, Efford	
DESIGNATION:	Scheduled Monument	LIST ENTRY NUMBER:	1021135
CONDITION:	Generally satisfactory but with significant localised problems	TREND:	Declining
PRINCIPAL VULNERABILITY:	Deterioration - in need of management	NEW ENTRY?:	No
OWNER TYPE:	Charity (non-heritage)	CONTACT:	Matthew Knight 01179 750675
SITE NAME:	The coastal fortifications of Drake's Island		
DESIGNATION:	Scheduled Monument, LB grade II	LIST ENTRY NUMBER:	1010910
CONDITION:	Generally satisfactory but with significant localised problems	TREND:	Declining
PRINCIPAL VULNERABILITY:	Development requiring planning permission	NEW ENTRY?:	No
OWNER TYPE:	Mixed, multiple owners	CONTACT:	Phil McMahon 0117 975 0699
SITE NAME:	Plympton Castle		
DESIGNATION:	Scheduled Monument, LB grade II*, CA	LIST ENTRY NUMBER:	1003865
CONDITION:	Generally unsatisfactory with major localised problems	TREND:	Declining
PRINCIPAL VULNERABILITY:	Scrub/tree growth	NEW ENTRY?:	No
OWNER TYPE:	Local authority	CONTACT:	Andy Crabb 01626 832093

- Immediate risk of further rapid deterioration or loss of fabric; no
- solution agreed. Immediate risk of further rapid deterioration or loss of fabric; solution agreed but not yet implemented.
- C Slow decay; no solution agreed.
- D Slow decay; solution agreed but not yet implemented.

 E Under repair or in fair to good repair, but no user identified; or under threat of vacancy with no obvious new user (applicable only to buildings capable of beneficial use) use).

Repair scheme in progress and (where applicable) end use or user identified; or functionally redundant buildings with new use agreed but not yet implemented.

NOTE Last year's priority category is shown in brackets (otherwise, New Entry is noted).

ABBREVIATIONS

LIST ENTRY NUMBER:

LIST ENTRY NUMBER:

LIST ENTRY NUMBER:

SOMERSET COUNCIL (UA)



© Historic England

SITE NAME: Sandhill Park, Bishop's Lydeard DESIGNATION: Listed Building grade II* CONDITION: Very bad OCCUPANCY: Vacant/not in use PRIORITY CATEGORY: B (A) OWNER TYPE: Private

1295317

Country house c1720. A fire in 2011 caused serious damage to the roof structure and top floor. In 2013 planning permission was granted for an enabling development scheme which has now been completed, although works to the house did not commence. A second phase of works for the conversion of the ancillary buildings and a new roof to the main house, commenced but were not completed. Series of emergency works have been agreed and commenced on site(2023). These works are ongoing.

Contact: Rhiannon Rhys 0117 975 0685



© South Somerset District Council

SITE NAME:	Top mill building, Higher Flax Mills, Torbay Road, Castle Cary
DESIGNATION:	Listed Building grade II*, CA
CONDITION:	Poor
OCCUPANCY:	Part occupied/part in use
PRIORITY CATEGORY:	F (F)
OWNER TYPE:	Private
LIST ENTRY NUMBER:	1056226

This mid C19 former mill has been sold and an application approved for conversion to one live/work unit in 2011. Works are underway and making slow but good progress. The southern roof is now complete. The building is mostly occupied. Work is still ongoing as of 2023.

Contact: Rhiannon Rhys 0117 975 0685



© Historic England

SITE NAME:	Chard School, Fore Street, Chard Town
DESIGNATION:	Listed Building grade II*, CA
CONDITION:	Poor
OCCUPANCY:	Occupied/in use
PRIORITY CATEGORY:	C (C)
OWNER TYPE:	Educational (independent)

1205594

The building dates to 1583. It became Chard Grammar School in 1671 and has been a school ever since. It has an L-Plan layout with five bays, a rear wing and two storeys with attics. The building was an advanced plan form for its date, notable for passage access to the main rooms. Features include squared chert Hamstone dressings, window hoods and mullions, plain tile roof and brick stacks. The rainwater goods are inadequate, areas of water ingress and structural issues where trusses have been altered.

Contact: Matthew Knight 01179 750675



© Historic England

SITE NAME:	Waterloo House and Manor Court House, 7A, 7B, 9, 11, 13 and 13A, Fore Street, Chard Town
DESIGNATION:	Listed Building grade I, CA
CONDITION:	Poor
OCCUPANCY:	Part occupied/part in use
PRIORITY CATEGORY:	C (C)
OWNER TYPE:	Mixed, multiple owners

1197449

Late C16/early C17 group of shops, offices, houses and flats with two prominent projecting two and three storey porches. A 2010 planning appeal refused a proposed subdivision to create smaller units. In 2014 the Local Authority commissioned a feasibility study with Historic England grant-aid. Work to repair the three-storey porch to 7A was completed in 2018 with Historic England grantaid. Discussions with the multiple owners over options for the building are continuing.

Contact: Matthew Knight 01179 750675



© Historic England

SITE NAME:	Gatehouse at Cothelstone Manor, Cothelstone
DESIGNATION:	Listed Building grade I, RPG grade II, CA
CONDITION:	Poor
OCCUPANCY:	N/A
PRIORITY CATEGORY:	D (D)
OWNER TYPE:	Private

1059192

A mid C16 gatehouse which is part of a much larger estate. Consent has been granted for the repair of the gatehouse in 2020 and a consent has also been submitted for its conversion. The expectation is that the work to repair the building will commence summer/ autumn 2023.

Contact: Rhiannon Rhys 0117 975 0685

PRIORITY CATEGORIES

- Immediate risk of further rapid deterioration or loss of fabric; no
- solution agreed. Immediate risk of further rapid deterioration or loss of fabric; solution agreed but not yet implemented.
- Slow decay; no solution agreed.
- Slow decay; solution agreed but not yet implemented.
- Under repair or in fair to good repair, but no user identified; or under threat of vacancy with no obvious new user (applicable only to buildings capable of beneficial
- Repair scheme in progress and (where applicable) end use or user identified; or functionally redundant buildings with new use agreed but not yet implemented.

Last year's priority category is shown in brackets (otherwise. New Entry is noted).

ABBREVIATIONS Conservation Area Listed Building Local Planning Authority National Park I PA ΝP RPG Registered Park and Garden Scheduled Monument Unitary Authority World Heritage Site

LIST ENTRY NUMBER:



© Historic England

SITE NAME:	Gatehouse to Cathanger, Cathanger Lane, Fivehead
DESIGNATION:	Listed Building grade II*
CONDITION:	Poor
OCCUPANCY:	Vacant/not in use
PRIORITY CATEGORY:	C (C)
OWNER TYPE:	Private

1249561

significant deflection to first floor and damage to partition and door jamb. Decay to main beam and joists on south. Thatch thin with water ingress. Historic England staff have provided advice and temporary roof repair has been

Late C16 gatehouse to Cathanger Manor, with central throughway and first floor over. Banded lias and Ham stone, thatched roof, wood coving to eaves. Principal trusses have spread and wall plates have moved outwards. Crude props inserted to support the collars are causing

carried out by the owners.

Contact: Matthew Knight 01179 750675



© C. Costelloe

SITE NAME:	The Jolliffe Column and Terraced Base, Kilmersdon
DESIGNATION:	Listed Building grade II*, RPG grade II*
CONDITION:	Fair
OCCUPANCY:	Vacant/not in use
PRIORITY CATEGORY:	C (New entry)
OWNER TYPE:	Private

1058687

No access to top or interior of this very exposed structure for inspection or maintenance. No lightning protection to the column, which is 50 metres high at the top of a prominent hill.

Contact: Christopher Costelloe



© Historic England

SITE NAME:	Kilmersdon Lodges, Kilmersdon
DESIGNATION:	Listed Building grade II*, RPG grade II*
CONDITION:	Poor
OCCUPANCY:	Vacant/not in use
PRIORITY CATEGORY:	E (E)
OWNER TYPE:	Private
LIST ENTRY NUMBER:	1307411

Pair of lodges, gate piers and gates, associated with Ammerdown House, built from 1788 to 1794, situated on the edge of late C18 to early C19 park. The lodges were ruinous when listed in the 1960s and their potential for reuse is limited by their size. A feasibility study has been undertaken but the scale of the project indicated was prohibitive. A schedule of work has been undertaken to stabilise the surviving fabric; however, the building has no roof and remains vulnerable (2023).

Contact: Rhiannon Rhys 0117 975 0685



© Historic England

SITE NAME:	Madey Mill, East Street, Martock
DESIGNATION:	Listed Building grade II*
CONDITION:	Poor
OCCUPANCY:	Part occupied/part in use
PRIORITY CATEGORY:	C (C)
OWNER TYPE:	Private
LIST ENTRY NUMBER:	1226550

Water mill with medieval origins, although current buildings are largely C17. The building is situated on a working farm, is under-used and is suffering from lack of maintenance. Viable new uses and/or funding opportunities need to be investigated to obtain adequate funding for repairs. A Historic England funded condition survey has been completed, identifying urgent repairs but as of 2019 the condition remains poor. Historic England hopes to work further with the owners regarding repair and reuse.

Contact: Chris Miners 0117 975 1355



© Historic England

SITE NAME:	Former Anglo-Bavarian Brewery, Commercial Road, Shepton Mallet	
DESIGNATION:	Listed Building grade II*, CA	
CONDITION:	Poor	
OCCUPANCY:	Part occupied/part in use	
PRIORITY CATEGORY:	A (A)	
OWNER TYPE:	Commercial company	
LIST ENTRY NUMBER:	1296561	

Brewery, now warehouses, built in 1864. Whilst partly occupied at ground floor level, most of the building has been vacant for many years. A feasibility study has been undertaken which has identified a substantial conservation deficit. A partial collapse has now been repaired. No further work has been undertaken as of 2023.

Contact: Rhiannon Rhys 0117 975 0685

PRIORITY CATEGORIES

- Immediate risk of further rapid deterioration or loss of fabric; no
- solution agreed. Immediate risk of further rapid deterioration or loss of fabric; solution agreed but not yet implemented.
- Slow decay; no solution agreed.
- Under repair or in fair to good repair, but no user identified; or under threat of vacancy with no obvious new user (applicable only to buildings capable of beneficial
- Repair scheme in progress and (where applicable) end use or user identified; or functionally redundant buildings with new use agreed but not yet implemented.

Last year's priority category is shown in brackets (otherwise. New Entry is noted).

ABBREVIATIONS Conservation Area Listed Building Local Planning Authority National Park I PA ΝP Registered Park and Garden Scheduled Monument RPG Unitary Authority World Heritage Site

OWNER TYPE:

LIST ENTRY NUMBER:

LIST ENTRY NUMBER:

OWNER TYPE:

LIST ENTRY NUMBER:



© Historic England

SITE NAME:	Church of StMary, Charlynch, Spaxton
DESIGNATION:	Listed Building grade I
CONDITION:	Poor
OCCUPANCY:	Vacant/not in use
PRIORITY CATEGORY:	C (C)
OWNER TYPE:	Private

1178212

Anglican parish church; now deconsecrated. CII, CI3, C15; tower probably of 1867; restored 1887. Rubble, coped verges, slate roofs. Chancel, nave, south porch and transeptal south chapel, vestry and organ chamber, west tower. Nave has late Norman south doorway, interior plastered; C15 moulded plaster ceiling; Norman responds to C13 chancel arch. Vegetation growth, roofs and rainwater goods in poor condition.

Contact: Matthew Knight 01179 750675



© Historic England

SITE NAME:	Secular college at Parsonage Farm, Stoke Sub Hamdon
DESIGNATION:	Scheduled Monument and Listed Buildings - I grade I; 6 grade II, CA
CONDITION:	Poor
OCCUPANCY:	Vacant/not in use
PRIORITY CATEGORY:	D (D)

Charity (heritage) 1020665 and 1260178;

1242240; 1260179; 1242150; 1260105; 1260180; 1242246

and unroofed. However others, such as the threshing barn, are capable of beneficial use. Owned by the National Trust, Historic England has had a number of meetings on site and funded an options appraisal to consider ways of bringing the buildings back into use. In 2020, Historic England and the National Trust jointly funded the first phase of repair work to the Dovecote. The National Trust is considering ways to improve the use of the site.

Attached to this chantry college is a group of medieval and C16 farm buildings, some of which are in poor condition

Contact: Matthew Knight 01179 750675



© Historic England

Cloth finishing works at Tone Mills, North Range, Wellington
Listed Building grade II*
Very bad
N/A
B (B)
Private

A near complete example of a C19 cloth dyeing and finishing works which developed between c1830 and c 1920. Somerset West and Taunton Council and Historic England are actively engaged in trying to find a solution to conserve the buildings. The site has asbestos contamination and has suffered from vandalism on multiple occasions during the last five years.

Eastern complex of an integrated multi-component wool textile factory, Split ownership with the eastern part in beneficial use, but western parts disused and in very poor condition. Enforcement Action was undertaken in 2018 to secure Tonedale House following unauthorised works. Some further work has been undertaken in 2019-20 but this has left buildings in worse condition. Discussions between owners, local authority and Historic England, concerning the future and conservation of the site, are

Contact: Matthew Knight 01179 750675



© Historic England

SITE NAME:	Tonedale Mills (east complex), Milverton Road, Wellington
DESIGNATION:	Listed Building grade II*
CONDITION:	Very bad
OCCUPANCY:	Part occupied/part in use
PRIORITY CATEGORY:	B (B)

1271246

Commercial company, multiple owners 1176514 Contact: Matthew Knight 01179 750675

ongoing.



© Historic England

SITE NAME:	Tonedale Mills (west complex), Wellington
DESIGNATION:	Listed Building grade II*
CONDITION:	Very bad
OCCUPANCY:	Vacant/not in use
PRIORITY CATEGORY:	A (A)
OWNER TYPE:	Private
LIST ENTRY NILIMBER	1051987

Western complex of an integrated multi-component wool textile factory, now largely disused. Consent was granted for mixed use redevelopment of the complex. Works halted on site in 2008 and previous owners went into receivership leaving some buildings in a very vulnerable condition. The site has had some work carried out but buildings are deteriorating rapidly. A section 215 notice has been served and as of early 2020 only partially complied with. Discussions between the local authority, Historic England and the owner concerning the future of the site and its conservation are ongoing

Contact: Matthew Knight 01179 750675

PRIORITY CATEGORIES

- Immediate risk of further rapid deterioration or loss of fabric; no
- solution agreed. Immediate risk of further rapid deterioration or loss of fabric; solution agreed but not yet implemented.
- Slow decay; no solution agreed.
- Slow decay; solution agreed but F not yet implemented.
- Under repair or in fair to good repair, but no user identified; or under threat of vacancy with no obvious new user (applicable only to buildings capable of beneficial
- Repair scheme in progress and (where applicable) end use or user identified; or functionally redundant buildings with new use agreed but not yet implemented.

Last year's priority category is shown in brackets (otherwise. New Entry is noted).

ADDREVIATIONS	
CA LB LPA NP RPG SM UA	Conservation Area Listed Building Local Planning Authority National Park Registered Park and Garden Scheduled Monument Unitary Authority
WHS	World Heritage Site

A DDDE\/IATIONIC

OWNER TYPE:

LIST ENTRY NUMBER:

LIST ENTRY NUMBER:



© Historic England

SITE NAME:	The east Rope Walk, at Job Gould's West of England Twine Works, East Street, West Coker
DESIGNATION:	Listed Building grade II*, CA
CONDITION:	Poor
OCCUPANCY:	Vacant/not in use
PRIORITY CATEGORY:	D (D)

Private

1057116

Early C19 Rope walk. Extremely long (97 metres) building of three-storeys, partly open at ground floor level, oak trusses with weatherboarding and windows along the east and west; later brick southern end; undulating double roman clay tile roof, five ropewalks on two levels, some original machinery. The building is fragile, roof has been patched but battens have slipped in numerous places allowing in water; trusses fractured and structure under stress. Historic England grant-aided works to support the structure in 2016 and since 2020 the building is being gradually repaired by a new owner.

Contact: Matthew Knight 01179 750675



© Mendip District Counci

SITE NAME:	Outbuilding about 30 metres west of Higher Southtown Farm, Southtown Lane, West Pennard
DESIGNATION:	Listed Building grade II*
CONDITION:	Poor
OCCUPANCY:	Part occupied/part in use
PRIORITY CATEGORY:	D (D)
OWNER TYPE:	Private
LIST ENTRY NUMBER:	1175928

Early C17 timber-framed brewhouse later utilised as a cottage, now part calf shed/hay store. In poor condition due to lack of maintenance and beneficial use for many years. Emergency clearance and stabilisation works to the building have been undertaken by Mendip District Council. The site passed into new ownership in Spring 2020. Basic but urgent structural repairs were completed in Autumn 2021 grant aided by the Covic 19 Emergency Heritage at Risk Response Fund. Futher works are required.

Contact: Sarah Ball 0117 975 0666



© Historic England

SITE NAME:	Westonzoyland Pumping Station, Westonzoyland
DESIGNATION:	Listed Building grade II*
CONDITION:	Poor
OCCUPANCY:	N/A
PRIORITY CATEGORY:	C (C)
OWNER TYPE:	Charity (heritage)

1174295

A former pumping station, built in the early C19, now preserved by the Westonzoyland Engine Trust. The first pumping station to be built to lift floodwater from the Somerset Levels and Moors, and the only one to survive with the steam engine still working and with the buildings intact. Much work has been done but further repair is needed, and the Trust has been working up a scheme for reuse of underused areas. Parts are under possible threat from rapid alteration of surrounding drainage. Historic England is grant aiding the investigation of cracking to the building close to the riverbank.

Contact: Matthew Knight 01179 750675



© Historic England

SITE NAME:	Gatehouse to west of Manor Farmhouse, Whatley
DESIGNATION:	Listed Building grade I
CONDITION:	Poor
OCCUPANCY:	Vacant/not in use
PRIORITY CATEGORY:	C (C)
OWNER TYPE:	Private
LIST ENTRY NUMBER:	1175158

Gatehouse, C15 built from random local limestone rubble with a plain tile roof. Two storeys, all window openings blocked apart from left side of ground floor. The arched entry is slightly left of centre and there is a Tudor arch doorway within the passage. Rear has stone steps to first floor doorway on the left side. The building is showing signs of structural movement to the south gable and significant deflection to the roof. Some areas of stone work are very weak, particularly around the small door under the arch. The vegetation to the east side needs to be removed.

Contact: Sarah Ball 0117 975 0666



© Historic England

SITE NAME:	White Horse Hotel, 4, High Street, Wincanton
DESIGNATION:	Listed Building grade II*, CA
CONDITION:	Poor
OCCUPANCY:	Vacant/not in use
PRIORITY CATEGORY:	F(C)
OWNER TYPE:	Commercial company
LIST ENTRY NUMBER:	1274102

style. Local stone cut and squared with painted ashlar dressings; plain clay tile roof behind parapet, simple gables; brick end chimney stacks. Three-storey and three bays to road. Building in poor condition with façade parting from roof, and floors decayed. Consent has been granted for the repair and conversion of the building. Works are underway as of spring 2023.

Inn dated 1733 built by Nathaniel Ireson in free baroque

Contact: Rhiannon Rhys 0117 975 0685

PRIORITY CATEGORIES

- Immediate risk of further rapid deterioration or loss of fabric; no
- solution agreed. Immediate risk of further rapid deterioration or loss of fabric; solution agreed but not yet implemented.
- Slow decay; no solution agreed.
- Slow decay; solution agreed but F not yet implemented.
- Under repair or in fair to good repair, but no user identified; or under threat of vacancy with no obvious new user (applicable only to buildings capable of beneficial
- Repair scheme in progress and (where applicable) end use or user identified; or functionally redundant buildings with new use agreed but not yet implemented.

Last year's priority category is

Conservation Area Listed Building shown in brackets (otherwise, Local Planning Authority National Park I PA ΝP New Entry is noted). Registered Park and Garden Scheduled Monument RPG Unitary Authority World Heritage Site

ABBREVIATIONS



© Historic England

SITE NAME: Fenny Castle Cross: a medieval wayside cross 20 metres north west of Castle Farm, Castle, Wookey

DESIGNATION: Scheduled Monument

CONDITION: Very bad OCCUPANCY: N/A

PRIORITY CATEGORY: A(A)

OWNER TYPE: Private, multiple owners

LIST ENTRY NUMBER: 1015797 A medieval stone cross thought to date back to the early C14. Despite the loss of its shaft, the rest of the structure survives in situ though in very bad condition. Several stones show signs of fracture, the joints are open and missing mortar and vegetation is slowly encroaching.

Contact: Matthew Knight 01179 750675



© Historic England

© Historic England

SITE NAME:	Church of St Andrew, Aller
DESIGNATION:	Listed Place of Worship grade II*
CONDITION:	Poor
PRIORITY CATEGORY:	C (C)
OWNER TYPE:	Religious organisation
LIST ENTRY NUMBER:	1227327

Small church of Saxon origin with C12/C13 and C15 additions and major restoration 1861 to 1862 by H John Norton. Tower stonework was repaired under the joint National Lottery Heritage Fund and Historic England Repair Grant for Places for Worship scheme in 2013. The church was offered a Listed Places of Worship Roof Repairs Grant and in 2017-18 the nave and south porch roofs were recovered, and ceilings repaired. The chancel, north aisle and north porch roofs remain in poor condition.

Contact: Matthew Knight 01179 750675



SITE NAME:	Church of the Holy Trinity, Main Street, Ash
DESIGNATION:	Listed Place of Worship grade I
CONDITION:	Poor
PRIORITY CATEGORY:	C (C)
OWNER TYPE:	Religious organisation
LIST ENTRY NUMBER:	1057286

Parish church built in 1841 by Sampson Kempthorne, chancel added 1887, and tower added 1919. Ham stone cut and squared with ashlar dressings and a Welsh slate roof between coped gables. The coping stones have become dangerous and the tower masonry is in poor condition.

Contact: Matthew Knight 01179 750675

Contact: Matthew Knight 01179 750675



SITE NAME:	Church of All Saints, High Street, Ashcott
DESIGNATION:	Listed Place of Worship grade II*
CONDITION:	Fair
PRIORITY CATEGORY:	C (C)
OWNER TYPE:	Religious organisation
LIST ENTRY NUMBER:	1058957

Parish church. Mainly C15 with alterations in the C19. The woodblock floor has lifted and is decayed in many places. This could be due to a leak from the buried C19 cast iron heating pipework. The vestry roof needs re-covering and significant masonry repairs to the tower and nave parapets will be needed in the near future.

© Historic England

SITE NAME:	Church of St Mary Magdalene, Church Lane, Barwick and Stoford
DESIGNATION:	Listed Place of Worship grade II*
CONDITION:	Poor
PRIORITY CATEGORY:	D (D)
OWNER TYPE:	Religious organisation

1057217

Parish church C13 and later. Ham stone roughly squared and coursed, with ashlar dressings; plain clay tiles between coped gables to chancel south aisle and nave, stone slates to south porch. Chancel is an 1885 rebuild incorporating earlier fragments. The tower roof is in poor condition, the bell frame needs work and the nave and aisle roofs are also in poor condition. The church has been awarded a National Lottery Heritage Fund Grant for Places of Worship and repairs started in 2019.

Contact: Matthew Knight 01179 750675



© Historic England

PRIORITY CATEGORIES

- Immediate risk of further rapid deterioration or loss of fabric; no
- solution agreed. Immediate risk of further rapid deterioration or loss of fabric; solution agreed but not yet implemented.
- Slow decay; no solution agreed.
- Slow decay; solution agreed but F not yet implemented.

LIST ENTRY NUMBER:

- Under repair or in fair to good repair, but no user identified; or under threat of vacancy with no obvious new user (applicable only to buildings capable of beneficial
- Repair scheme in progress and (where applicable) end use or user identified; or functionally redundant buildings with new use agreed but not yet implemented.

Last year's priority category is shown in brackets (otherwise. New Entry is noted).

ABBREVIATIONS Conservation Area Listed Building Local Planning Authority National Park I PA ΝP Registered Park and Garden Scheduled Monument RPG Unitary Authority World Heritage Site

LIST ENTRY NUMBER



© Historic England

© Historic England

S	ITE NAME:	Baptist Chapel, Frome Road, Beckington
С	DESIGNATION:	Listed Place of Worship grade II, CA
C	CONDITION:	Poor
Р	RIORITY CATEGORY:	C (C)
C	OWNER TYPE:	Religious organisation

1296104

Religious organisation

Chapel dated 1786 now converted to community use as a pre-school as well as a place of worship. Random rubble, with plain corner pilasters, pilasters between each bay and a central pediment with balustraded parapet to each side. Roof aging and some slate slippage. Stone balustraded parapet needs repair work. Some broken panes of glass.

Contact: Matthew Knight 01179 750675

SITE NAME:	Church of the Holy Trinity, Binegar
DESIGNATION:	Listed Place of Worship grade II*
CONDITION:	Poor
PRIORITY CATEGORY:	C (C)
OWNER TYPE:	Religious organisation
LIST ENTRY NUMBER:	1058641

Parish church rebuilt in the C15 with the tower dating from 1858. The building is generally well maintained but the slated roofs require complete recovering and new ceilings. The roofs are covered in asbestos cement slates with fibreboard ceilings below. The slates require annual attention to deal with leaks, which have significantly disfigured the ceilings. The floors also need work due to rotten joists.

Contact: Matthew Knight 01179 750675



Church of St Nicholas, Bratton Seymour

DESIGNATION: Listed Place of Worship grade II*

CONDITION: Poor

PRIORITY CATEGORY: C (C)

OWNER TYPE: Religious organisation

LIST ENTRY NUMBER: 1177220

Parish church with C13 origins. Two-cell plan, of two-bay chancel and three-bay nave, with west tower and south porch, and small north-east vestry. Interior with ceilings at risk of falling and some plaster already having fallen.

© Historic England

© Historic England



SITE NAME:	Church of St John the Baptist, Charcroft Hill, Brewham
DESIGNATION:	Listed Place of Worship grade II*
CONDITION:	Poor
PRIORITY CATEGORY:	C (C)
OWNER TYPE:	Religious organisation
LIST ENTRY NUMBER:	1056463

Parish church reputed to date from the C13 with much C19 rebuilding. The tower is inhabited by birds making inspection difficult. The church has been subject to heritage crime previously and the roofs are generally in need of repair. The rainwater goods are in poor condition.

Contact: Matthew Knight 01179 750675

Contact: Matthew Knight 01179 750675



© Mark Lidster

SITE NAME:	Christ Church Unitarian Chapel, Dampiet Street, Bridgwater
DESIGNATION:	Listed Place of Worship grade II*, CA
CONDITION:	Poor
PRIORITY CATEGORY:	C (New entry)
OWNER TYPE:	Religious organisation
LIST ENTRY NUMBER:	1197371

Unitarian Chapel, 1688, rebuilt1788. Flemish bond brick with stone cornice and pediment, pantile roof behind and shell hood over central doors. Rectangular plan with added late C19 schoolroom to rear right. Good late C18 interior. The oldest non-conformist chapel in Bridgwater, founded 1662. The first building was demolished by the authorities in 1683 and its contents burned on the Cornhill. Samuel Taylor Coleridge preached there in 1797 and 1798. Also contains a saddle pattern boiler serving cast iron floor troughs intended to heat the building. Issues with roofs, drainage and windows.

Contact: Matthew Knight 01179 750675

PRIORITY CATEGORIES

- A Immediate risk of further rapid deterioration or loss of fabric; no solution agreed.
- solution agreed.

 B Immediate risk of further rapid deterioration or loss of fabric; solution agreed but not yet implemented.
- C Slow decay; no solution agreed.
- D Slow decay; solution agreed but F not yet implemented.
- E Under repair or in fair to good repair, but no user identified; or under threat of vacancy with no obvious new user (applicable only to buildings capable of beneficial use).
- Repair scheme in progress and (where applicable) end use or user identified; or functionally redundant buildings with new use agreed but not yet implemented.

Last year's priority category is shown in brackets (otherwise, New Entry is noted).

ABBREVIATIONS

CA Conservation Area
LB Listed Building
LPA Local Planning Authority
NP National Park
RPG Registered Park and Garden
SM Scheduled Monument
UA Unitary Authority
WHS World Heritage Site

LIST ENTRY NUMBER:



© Historic England

© Historic England

© Historic England

© Historic England

SITE NAME:	Baptist Church, St Mary Street, Bridgwater
DESIGNATION:	Listed Place of Worship grade II*, CA
CONDITION:	Poor
PRIORITY CATEGORY:	C (C)
OWNER TYPE:	Religious organisation

1298798

Baptist church, built in 1837 by Edwin Down. Rectangular plan with schoolrooms to the rear. Classical frontage with Bath stone pediment and cornice, flight of steps up to central Egyptian style doors. High level stonework is in poor condition. Rainwater goods are also poor. Rear of the building has vegetation growth and the brickwork needs repointing.

Contact: Matthew Knight 01179 750675

h. a.	- 41		
		1	
		and V	

SITE NAME:	Church of St John the Baptist, Church Lane, Chilcompton
DESIGNATION:	Listed Place of Worship grade II*
CONDITION:	Poor
PRIORITY CATEGORY:	D (D)
OWNER TYPE:	Religious organisation
LIST ENTRY NUMBER:	1345096

Parish church dating from the C15 much rebuilt in the C19. The nave north parapet has been secured, and there was a significant problem in the eastward parts of the building which had severe frost damage to limestone copings and string courses and further problems with poor walling stone and pointing. A Listed Places of Worship Roof Repairs Grant awarded in 2015 enabled most work to be completed. Some very significant boundary wall repairs are still required and as of 2022 works are being proposed to address the issue.

Contact: Matthew Knight 01179 750675



SITE NAME:

Church of St Vincent, Chilton Cantelo

DESIGNATION:

Listed Place of Worship grade I

CONDITION:

Fair

PRIORITY CATEGORY:

C (C)

OWNER TYPE:

Religious organisation

LIST ENTRY NUMBER:

1345984

Parish church i tiny comm. C13 and later. Local stone with Ham stone dressings and banded clay tile roof. Nave and Chancel with south porch and western bell turret. C13 fenestration to chancel C15 traceried windows and door to nave. Reordered in 1878 but retaining C17 box pews, pulpit with tester and readers desk. The parish has managed to repair the roof and interior but the C15 bellcote is in poor structural condition and temporarily repaired with strapping. Very small parish with limited resources.

Contact: Matthew Knight 01179 750675



SITE NAME:	Church of St Edward, Church Lane, Chilton Polden
DESIGNATION:	Listed Place of Worship grade II
CONDITION:	Poor
PRIORITY CATEGORY:	C (C)
OWNER TYPE:	Religious organisation
LIST ENTRY NUMBER:	1060126

Parish church of C15 origin, largely rebuilt in 1889. Rubble, slate roofs with coped verges and bellcote at west end. Chancel and nave, north aisle, north transept, north and south porches and vestry. Neo-Perpendicular with some Perpendicular features remaining. There is cracking to the vestry wall and the roof covering is failing. The church was awarded a Listed Places of Worship Roof Repairs Grant in 2016 but more repairs are required.

Contact: Matthew Knight 01179 750675



© Historic England

SITE NAME:	Street, Donyatt
DESIGNATION:	Listed Place of Worship grade II*, CA
CONDITION:	Poor
PRIORITY CATEGORY:	D (D)
OWNER TYPE:	Religious organisation
LIST ENTRY NUMBER:	1057074

The current church dates primarily from the C15 and is a rebuild of an earlier church. Consists of nave, chancel, north and south aisles, south porch and west tower. Extensive works carried out in the C19 which included the nave and aisle roofs. The chancel is full width and height. There is severe cracking over the chancel arch and the east window, both full width of the walls.

Contact: Sarah Ball 0117 975 0666

PRIORITY CATEGORIES

- A Immediate risk of further rapid deterioration or loss of fabric; no solution agreed.
- solution agreed.

 B Immediate risk of further rapid deterioration or loss of fabric; solution agreed but not yet implemented.
- C Slow decay; no solution agreed.
- Slow decay; solution agreed but F not yet implemented.
- E Under repair or in fair to good repair, but no user identified; or under threat of vacancy with no obvious new user (applicable only to buildings capable of beneficial use).
- Repair scheme in progress and (where applicable) end use or user identified; or functionally redundant buildings with new use agreed but not yet implemented.

NOTE Last year's priority category is shown in brackets (otherwise, New Entry is noted).

ABBREVIATIONS CA Conservation Area LB Listed Building LPA Local Planning Authority NP National Park RPG Registered Park and Garden SM Scheduled Monument UA Unitary Authority WHS World Heritage Site



SITE NAME:	Church of All Saints, Pound Lane, Downhead
DESIGNATION:	Listed Place of Worship grade II*
CONDITION:	Poor
PRIORITY CATEGORY:	C (C)
OWNER TYPE:	Religious organisation
LIST ENTRY NUMBER:	1174065

Parish church with a perpendicular tower from the C14. Nave, chancel and south porch from the mid C18, the building also has some C19 restorations. The building is generally well maintained. However it is exposed and water penetration to the tower is now spreading and affecting the nave roof structure as well as the tower arch.

Contact: Matthew Knight 01179 750675

© Historic England

© Historic England



SITE NAME:	Christ Church, Christchurch Street West, Frome
DESIGNATION:	Listed Place of Worship grade II*, CA
CONDITION:	Poor
PRIORITY CATEGORY:	C (C)
OWNER TYPE:	Religious organisation
LIST ENITRY NILIMBER	1057053

Built 1817-1818 as an aisled nave, with crenellated east tower. Eastern extension built 1904-1905, the south transept in 1899, and the north transept 1929 Perpendicular style, with traceried openwork parapets, pinnacles and gargoyles over buttresses. The rainwater goods are in poor condition. There is detrimental external secondary glazing and large number of tingles (temporary repairs) on chancel roof.

Contact: Matthew Knight 01179 750675

Church of St Martin, Church SITE NAME: Street, Kingsbury Episcopi Listed Place of Worship grade I, DESIGNATION: CONDITION: Fair PRIORITY CATEGORY: A(A)OWNER TYPE: Religious organisation LIST ENTRY NUMBER:

1056885

Anglican parish church. C14, C15, with C19 restoration. Predominantly Perpendicular and symmetrical plan with aisles and chancel aisles. Dominant tower, with elaborate stonework. The church suffered from heritage crime in early 2020. Repairs have been made to part, but funding for the main repairs is still needed.

© Historic England



SITE NAME:	Church of St Giles, Church Walk, Leigh-on-Mendip
DESIGNATION:	Listed Place of Worship grade I
CONDITION:	Fair
PRIORITY CATEGORY:	C (C)
OWNER TYPE:	Religious organisation
LIST ENTRY NUMBER:	1058345

Road, Meare

Church of St Mary, St Mary's

Medieval parish church dating from c1350, rebuilt c1500. Well maintained. The chancel roof was repaired with Listed Places of Worship Roof Repairs Grant and in 2017 the congregation received National Lottery Heritage Fund Grant for Places of Worship to address the Nave roof. Some internal reordering has been undertaken. Iron cramps are pushing apart the joints in the parapets and the south aisle parapet is leaning so this work is still required.

Contact: Matthew Knight 01179 750675

Contact: Matthew Knight 01179 750675

© Historic England



DESIGNATION: Listed Place of Worship grade I CONDITION: Poor PRIORITY CATEGORY: A(A)OWNER TYPE: Religious organisation LIST ENTRY NUMBER: 1058750

SITE NAME:

Anglican parish church C14 of chancel, nave, north and south aisles, north vestry and west tower. Built of coursed lias stone with parapets partly missing. Chancel has queen post roof; wagon roofs elsewhere including good panelled roof to nave. Church suffered heritage crime in early 2020. Roof repairs have been carried out but the damage to the interior remains.

Contact: Matthew Knight 01179 750675

© Historic England Archive

PRIORITY CATEGORIES

- Immediate risk of further rapid deterioration or loss of fabric; no
- solution agreed. Immediate risk of further rapid deterioration or loss of fabric; solution agreed but not yet implemented.
- Slow decay; no solution agreed.
- Slow decay; solution agreed but F not yet implemented.
- Under repair or in fair to good repair, but no user identified; or under threat of vacancy with no obvious new user (applicable only to buildings capable of beneficial
- Repair scheme in progress and (where applicable) end use or user identified; or functionally redundant buildings with new use agreed but not yet implemented.

Last year's priority category is shown in brackets (otherwise. New Entry is noted).

ABBREVIATIONS Conservation Area Listed Building Local Planning Authority National Park I PA ΝP Registered Park and Garden Scheduled Monument RPG Unitary Authority World Heritage Site



SITE NAME:	Church of St Andrew, Mells
DESIGNATION:	Listed Place of Worship grade I, CA
CONDITION:	Poor
PRIORITY CATEGORY:	D (D)
OWNER TYPE:	Religious organisation
LIST ENTRY NUMBER:	1295876

Parish church. Predominantly late C15, tower of mid C16, mid C19 restoration. Doulting ashlar; low pitched roofs. Clerestoried nave with north and south aisles, continuing as chapels clasping the chancel and polygonal vestry of 1485. Important fixtures, fittings and furnishings. The church is generally very well maintained but the roofing materials are coming to the end of their lives. The poor condition classification therefore relates to the roof only.

Contact: Matthew Knight 01179 750675

© Historic England



SITE NAME:	Church of the Holy Cross, Church Road, Middlezoy
DESIGNATION:	Listed Place of Worship grade I
CONDITION:	Poor
PRIORITY CATEGORY:	A (A)
OWNER TYPE:	Religious organisation
LIST ENTRY NUMBER:	1344695

Anglican parish church. C13, C14, C15, C16, restored C19. Coursed and squared lias, slate and lead roofs, coped verges, finials. Chancel, nave, south aisle and a south porch, north transept. Tall three-stage C15 tower with canopied niches and pinnacles to buttresses. Suffered from heritage crime in early 2020. The aisle roof now has a temporary felt covering.

Contact: Matthew Knight 01179 750675

© Historic England

© Historic England



SITE NAME:	Church of St Mary, Fore Street, North Petherton
DESIGNATION:	Listed Place of Worship grade I
CONDITION:	Poor
PRIORITY CATEGORY:	F (F)
OWNER TYPE:	Religious organisation
LIST ENTRY NUMBER:	1058924

The church was mostly built in the late C14 and early C15 including the tower, in a Perpendicular style. Inside the tower at the height of the nave is a fine fan vault, unusual for a village church. The north aisle parapet and south aisle roof have been repaired with National Lottery Heritage Fund and Historic England Repair Grant for Places of Worship, completed in 2013. Further work to rainwater goods is now complete, funded by a Listed Places of Worship Roof Repairs Grant. Some unsafe stonework was removed by rope access masons in 2017, but the ornate tower is still in need of repair.

Contact: Matthew Knight 01179 750675

SITE NAME:	Church of St Michael and All Angels, Rye, Puriton
DESIGNATION:	Listed Place of Worship grade I
CONDITION:	Poor
PRIORITY CATEGORY:	C (C)
OWNER TYPE:	Religious organisation
LIST ENTRY NUMBER:	1344664

Parish church. C14 to C15 chancel nave and north aisle and early C13 unbuttressed west tower with lancet window. South porch, north vestry. Coursed rubble, freestone dressings, mixed material roofs, interior has Perpendicular rood screen. Tower render failing and falling from the tower. Historic England gave advice following removal of the render in late 2016. Additional issues with the vestry wall and aisle roof remain.

Contact: Matthew Knight 01179 750675

Contact: Matthew Knight 01179 750675

© Historic England



SITE NAME:	Church of St Leonard, Stoke Street, Rodney Stoke
DESIGNATION:	Listed Place of Worship grade I
CONDITION:	Poor
PRIORITY CATEGORY:	A (A)
OWNER TYPE:	Religious organisation
LIST ENTRY NUMBER:	1058592

Small Anglican parish church with C12 origins and later additions. Restored in 1879. Perpendicular style. The pierced parapet along the top of the nave is rapidly deteriorating.

© Historic England

PRIORITY CATEGORIES

- A Immediate risk of further rapid deterioration or loss of fabric; no solution agreed.
- solution agreed.

 B Immediate risk of further rapid deterioration or loss of fabric; solution agreed but not yet implemented.
- C Slow decay; no solution agreed.
- Slow decay; solution agreed but F not yet implemented.
- E Under repair or in fair to good repair, but no user identified; or under threat of vacancy with no obvious new user (applicable only to buildings capable of beneficial use).
- Repair scheme in progress and (where applicable) end use or user identified; or functionally redundant buildings with new use agreed but not yet implemented.

NOTE Last year's priority category is shown in brackets (otherwise, New Entry is noted).

ABBREVIATIONS CA Conservation Area LB Listed Building LPA Local Planning Authority NP National Park RPG Registered Park and Garden SM Scheduled Monument UA Unitary Authority WHS World Heritage Site



© Historic England Archive

SITE NAME: Church of St Thomas a Becket, South Cadbury, South Cadbury and Sutton Montis Listed Place of Worship grade DESIGNATION:

II*, CA

CONDITION: Fair PRIORITY CATEGORY: A(A)

LIST ENTRY NUMBER:

OWNER TYPE: Religious organisation

LIST ENTRY NUMBER: 1258922 Anglican parish church. C13 and C15, restored in 1850s and 1870s. Chancel nave and south aisle, with north porch, south-east vestry and west tower. Cary and lias stone, mostly ashlar, with some doulting stone dressings; plain clay tile roofs with stone slate base courses to chancel, slate over stone to nave, both between stepped coped gables. Interior has work of many periods. Church suffered heritage crime in early 2020. Temporary repairs have been made but re-roofing is still required.


Contact: Matthew Knight 01179 750675



Church of St Mary Magdalene, SITE NAME: Stockland Bristol DESIGNATION: Listed Place of Worship grade II CONDITION: Poor PRIORITY CATEGORY: C (C) OWNER TYPE: Religious organisation LIST ENTRY NUMBER: 1059049

Parish church built in 1865 of blue lias rubble stone. Designed by Arthur of Plymouth for the Daniel family of Stockland Manor. Roofs need re-covering and there are a number of slipped tiles. Structural stability is poor with cracking to window surrounds and major fracture through the tower, loose and bulging stonework. Some repairs to valley gutter and one window which was blown in, were carried out in 2017 and in 2019 the kneeler and copings to the vestry gable were reset. The parish is putting together proposals for repair but the church remains in a very poor state.

Contact: Matthew Knight 01179 750675



© Historic England

© Historic England

SITE NAME:	Church of St Mary the Virgin, Stoke Sub Hamdon
DESIGNATION:	Listed Place of Worship grade I, CA
CONDITION:	Poor
PRIORITY CATEGORY:	D (D)
OWNER TYPE:	Religious organisation

1260420

Parish church of mainly C12 and C13 with later additions. Water ingress problems leading to damp as evidenced by the algal growth on the north and south side of the nave (and in the porch). Vegetation needs clearing from between the coping stones and roof slates. Rainwater goods in need of repair. The congregation has been awarded a Listed Places of Worship Roof Repairs Grant and some work was carried out in 2016-17 but more repairs are needed.

Contact: Matthew Knight 01179 750675



© Historic England

SITE NAME:	Church of St Mary, West Charlton, The Charltons
DESIGNATION:	Listed Place of Worship grade II*, CA
CONDITION:	Poor
PRIORITY CATEGORY:	C (C)
OWNER TYPE:	Religious organisation
LIST ENTRY NUMBER:	1056728

Parish church. C13 origins, but restored in 1792-1794 and in 1847. Local lias stone cut and squared, with Ham stone ashlar dressings. Stone slate roof between coped gables. Signs in the churchyard warning of the danger of slipping roof slates. All roofs need recovering as the fixings have rusted and the stone tiles are laminating.

Contact: Matthew Knight 01179 750675



© Historic England

SITE NAME:	Church of St Peter, Hornblotton, West Bradley (DET)
DESIGNATION:	Listed Place of Worship grade I
CONDITION:	Poor
PRIORITY CATEGORY:	C (C)
OWNER TYPE:	Religious organisation
LIST ENTRY NUMBER:	1058789

Anglican Parish Church 1872-4 designed by Sir TG Jackson. Ham stone Doulting dressings, tile roofs with tilestone eaves, coped verges, tile hung tower and tiled broach spire. Nave, south porch, vestry and organ loft, chancel, west tower. Notable for its very unified high quality and unaltered interior; the first sgraffito revival interior, executed in two colours, also fine mosaic floor and good stained glass by Powell and Sons and first electric striking clock. Chancel reroofed in 2021. Emergency re-roofing of nave early 2023. Sgraffito badly cracked and detatching from the wall in places.

Contact: Matthew Knight 01179 750675

PRIORITY CATEGORIES

- Immediate risk of further rapid deterioration or loss of fabric; no
- solution agreed. Immediate risk of further rapid deterioration or loss of fabric: solution agreed but not yet implemented.
- Slow decay; no solution agreed.
- Slow decay; solution agreed but F not yet implemented.
- Under repair or in fair to good repair, but no user identified; or under threat of vacancy with no obvious new user (applicable only to buildings capable of beneficial
- Repair scheme in progress and (where applicable) end use or user identified; or functionally redundant buildings with new use agreed but not yet implemented.

Last year's priority category is shown in brackets (otherwise, New Entry is noted).

ABBREVIATIONS Conservation Area Listed Building Local Planning Authority National Park I PA ΝP Registered Park and Garden Scheduled Monument RPG Unitary Authority World Heritage Site



SITE NAME:	Church of St Peter, Church Lane, West Huntspill
DESIGNATION:	Listed Place of Worship grade I
CONDITION:	Poor
PRIORITY CATEGORY:	C (C)
OWNER TYPE:	Religious organisation
LIST ENTRY NUMBER:	1060138

Large parish church, with chancel, nave, quire aisles and nave aisles, two-storeyed south porch and western tower. Largely C14, lias with Ham stone dressings. The church was gutted by fire in 1878 and restored in neo-Gothic style. The aisle roofs leakand lias stone is problematic on the tower and north aisle. The church has been awarded a National Lottery Heritage Fund grant for the tower and interior improvements with work now underway.

Contact: Matthew Knight 01179 750675

© Historic England



SITE NAME:	Church of St Mary, Main Road, Westonzoyland
DESIGNATION:	Listed Place of Worship grade I
CONDITION:	Fair
PRIORITY CATEGORY:	F (F)
OWNER TYPE:	Religious organisation
LIST ENTRY NUMBER:	1174351

Parish church of C13, C14, C15, C16 and C19 with significant additions by WD Caroe 1933-1939. Notable for housing 500 defeated rebels following the Battle of Sedgemoor in 1685. The C15 timber roof structure is of considerable significance with carved angel corbels. The congregation undertook a large scheme of roof repair in 2016 with a Listed Places of Worship Roof Repairs Grant but there are concerns about the condition of the tower.

Contact: Matthew Knight 01179 750675

© Historic England



SITE NAME:	Church of St Matthew, High Street, Wookey
DESIGNATION:	Listed Place of Worship grade I
CONDITION:	Poor
PRIORITY CATEGORY:	C (C)
OWNER TYPE:	Religious organisation
LIST ENTRY NUMBER:	1295105

Parish church, dated predominantly from C15 but with C13 chancel. The building is well maintained, however the nave and aisle roofs are improperly fixed and thus split and leak annually letting water into the C15 roof structure.

Contact: Matthew Knight 01179 750675

© Historic England



SITE NAME:	Church of St Mary, Nettlecombe, Somerset Council (UA)
DESIGNATION:	Listed Place of Worship grade I, RPG grade II
CONDITION:	Poor
PRIORITY CATEGORY:	A (A)
OWNER TYPE:	Religious organisation

Church dates from C13-14 with later phases in C15, C16 and C19, and consists of nave, chancel, north and south aisles, chantry chapel and west tower. Its history and development are closed related to that of the families in possession of Nettlecombe Court, situated nearby. In February 2021 a primary beam to the tower's third floor dramatically failed at its west bearing. Emergency propping was erected in March 2021, but the tower interior remains roped off until a more permanent solution is put in place.

© Historic England LIST ENTRY NUMBER: | 173837 Contact: Sarah Ball 0117 975 0666

SITE NAME:	Medieval estate boundary earthwork on Shute Shelv	ve Hill, Axbridge /	Winscombe and Sandford
DESIGNATION:	Scheduled Monument	LIST ENTRY NUMBER:	1015495
CONDITION:	Generally satisfactory but with minor localised problems	TREND:	Declining
PRINCIPAL VULNERABILITY:	Scrub/tree growth	NEW ENTRY?:	No
OWNER TYPE:	Charity (heritage)	CONTACT:	Sasha Chapman 0117 975 1338
SITE NAME:	Bronze Age and Iron Age trackways 600 metres no	rth east of Northb	prook Farm, Ashcott / Shapwick
SITE NAME: DESIGNATION:	Bronze Age and Iron Age trackways 600 metres no Scheduled Monument	rth east of Northb	rook Farm, Ashcott / Shapwick
	,		,
DESIGNATION:	Scheduled Monument	LIST ENTRY NUMBER:	1014444

PRIORITY CATEGORIES

- A Immediate risk of further rapid deterioration or loss of fabric; no solution agreed.
- solution agreed.

 B Immediate risk of further rapid deterioration or loss of fabric; solution agreed but not yet implemented.
- C Slow decay; no solution agreed.
- Slow decay; solution agreed but F not yet implemented.

 F. Under repair on in fair to good.
- Under repair or in fair to good repair, but no user identified; or under threat of vacancy with no obvious new user (applicable only to buildings capable of beneficial use).
- Repair scheme in progress and (where applicable) end use or user identified; or functionally redundant buildings with new use agreed but not yet implemented.

Last year's priority category is shown in brackets (otherwise, New Entry is noted).

CA gory is LB rrwise, LPA NP RPG SM

ABBREVIATIONS CA Conservation Area LB Listed Building LPA Local Planning Authority NP National Park RPG Registered Park and Garden SM Scheduled Monument UA Unitary Authority WHS World Heritage Site

SITE NAME:	The Castles, Bathealton		
DESIGNATION:	Scheduled Monument	LIST ENTRY NUMBER:	1019150
CONDITION:	Generally satisfactory but with significant localised problems	TREND:	Declining
PRINCIPAL VULNERABILITY:	Scrub/tree growth	NEW ENTRY?:	No
OWNER TYPE:	Private, multiple owners	CONTACT:	John Ette 0117 975 0687
SITE NAME:	Horsey medieval settlement immediately north of l	Board's Farm, Bridg	water Without
DESIGNATION:	Scheduled Monument	LIST ENTRY NUMBER:	1020438
CONDITION:	Extensive significant problems	TREND:	Declining
PRINCIPAL VULNERABILITY:	Arable ploughing	NEW ENTRY?:	No
OWNER TYPE:	Private, multiple owners	CONTACT:	John Ette 0117 975 0687
ITE NAME:	Timber trackways 850 metres east of Catcott Burt	le Farm, Burtle	
DESIGNATION:	Scheduled Monument	LIST ENTRY NUMBER:	1014433
CONDITION:	Unknown	TREND:	Unknown
PRINCIPAL VULNERABILITY:	Drainage/dewatering	NEW ENTRY?:	No
OWNER TYPE:	Private	CONTACT:	Charlotte Russell 07889 808138
SITE NAME:	Cynwit Castle, Cannington		
DESIGNATION:	Scheduled Monument	LIST ENTRY NUMBER:	1006225
CONDITION:	Generally satisfactory but with significant localised problems	TREND:	Declining
PRINCIPAL VULNERABILITY:	Scrub/tree growth	NEW ENTRY?:	No
OWNER TYPE:	Private	CONTACT:	Sasha Chapman 0117 975 1338
SITE NAME:	Motte and bailey castle in Cockroad Wood, Charlt	on Musgrove	
DESIGNATION:	Scheduled Monument	LIST ENTRY NUMBER:	1008256
CONDITION:	Generally satisfactory but with minor localised problems	TREND:	Stable
PRINCIPAL VULNERABILITY:	Forestry	NEW ENTRY?:	Yes
OWNER TYPE:	Government or agency	CONTACT:	Matthew Knight 01179 750675
SITE NAME:	World War II anti-aircraft rocket battery and bom Ashridge Farm, Cheddar	bing decoy control	building 265 metres north east of
DESIGNATION:	Scheduled Monument	LIST ENTRY NUMBER:	1020994
CONDITION:	Generally unsatisfactory with major localised problems	TREND:	Declining
PRINCIPAL VULNERABILITY:	Permitted development	NEW ENTRY?:	No
OWNER TYPE:	Private	CONTACT:	John Ette 0117 975 0687
ITE NAME:	Small multivallate promontory fort on Blacker's Hil	I, Chilcompton	
DESIGNATION:	Scheduled Monument	LIST ENTRY NUMBER:	1015493
CONDITION:	Generally satisfactory but with significant localised problems	TREND:	Declining
PRINCIPAL VULNERABILITY:	Animal burrowing - moderate	NEW ENTRY?:	No

- Immediate risk of further rapid deterioration or loss of fabric; no
- B Immediate risk of further rapid deterioration or loss of fabric; solution agreed but not yet implemented.

 C Slow decay; no solution agreed.

- D Slow decay; solution agreed but not yet implemented.

 E Under repair or in fair to good repair, but no user identified; or under threat of vacancy with no obvious new user (applicable only to buildings capable of beneficial use) use).

Repair scheme in progress and (where applicable) end use or user identified; or functionally redundant buildings with new use agreed but not yet implemented.

NOTE Last year's priority category is shown in brackets (otherwise, New Entry is noted).

ABBREVIATIONS

SITE NAME:	Picken's Hole, Compton Bishop		
DESIGNATION:	Scheduled Monument	LIST ENTRY NUMBER:	1010715
CONDITION:	Generally satisfactory but with minor localised problems	TREND:	Improving
PRINCIPAL VULNERABILITY:	Scrub/tree growth	NEW ENTRY?:	Yes
OWNER TYPE:	Charity (heritage)	CONTACT:	Sasha Chapman 0117 975 1338
SITE NAME:	Bowl barrow and folly ruins on Cothelstone Hill, I	kilometre north ea	ast of St Agnes' Well, Cothelstone
DESIGNATION:	Scheduled Monument	LIST ENTRY NUMBER:	1015086
CONDITION:	Generally satisfactory but with significant localised problems	TREND:	Declining
PRINCIPAL VULNERABILITY:	Visitor erosion - limited/localised	NEW ENTRY?:	No
OWNER TYPE:			John Ette 0117 975 0687
SITE NAME:	Roman villa north of Dunnock's Lane, East Coker		
DESIGNATION:	Scheduled Monument	LIST ENTRY NUMBER:	1003029
CONDITION:	Extensive significant problems	TREND:	Declining
PRINCIPAL VULNERABILITY:	Arable ploughing	NEW ENTRY?:	No
OWNER TYPE:	Private, multiple owners	CONTACT:	John Ette 0117 975 0687
SITE NAME:	Bowl barrow 300 metres north east of Whitnell C	orner, Emborough	
DESIGNATION:	Scheduled Monument	LIST ENTRY NUMBER:	1011670
CONDITION:	Extensive significant problems	TREND:	Declining
PRINCIPAL VULNERABILITY:	Arable ploughing	NEW ENTRY?:	No
OWNER TYPE:	Private	CONTACT:	Matthew Knight 01179 750675
SITE NAME:	Drying house at The Coach House, Willow Vale, F	rome	
DESIGNATION:	Scheduled Monument, LB grade II, CA	LIST ENTRY NUMBER:	1016955
CONDITION:	Extensive significant problems	TREND:	Declining
PRINCIPAL VULNERABILITY:	Deterioration - in need of management	NEW ENTRY?:	No
OWNER TYPE:	Commercial company	CONTACT:	Matthew Knight 01179 750675
SITE NAME:	Glastonbury lake village, Godney		
DESIGNATION:	Scheduled Monument	LIST ENTRY NUMBER:	1006156
CONDITION:	Generally satisfactory but with significant localised problems	TREND:	Unknown
PRINCIPAL VULNERABILITY:	Drainage/dewatering	NEW ENTRY?:	No
OWNER TYPE:	Charity (heritage)	CONTACT:	Matthew Knight 01179 750675
SITE NAME:	Low Ham Roman villa, High Ham		
DESIGNATION:	Scheduled Monument	LIST ENTRY NUMBER:	1006192
CONDITION:	Generally unsatisfactory with major localised problems	TREND:	Stable
PRINCIPAL VULNERABILITY:	Animal burrowing - extensive	NEW ENTRY?:	No
PRINCIPAL VULNERABILITY:	Animal burrowing - extensive Commercial company	NEW ENTRY?: CONTACT:	No Matthew Knight 01179 750675

- Immediate risk of further rapid deterioration or loss of fabric; no
- solution agreed. Immediate risk of further rapid deterioration or loss of fabric; solution agreed but not yet implemented.
- C Slow decay; no solution agreed.
- D Slow decay; solution agreed but F not yet implemented.

 E Under repair or in fair to good repair, but no user identified; or under threat of vacancy with no obvious new user (applicable only to buildings capable of beneficial use) use).
 - Repair scheme in progress and (where applicable) end use or user identified; or functionally redundant buildings with new use agreed but not yet implemented.

NOTE Last year's priority category is shown in brackets (otherwise, New Entry is noted).

ABBREVIATIONS

HERITAGE AT RISK 2023 / SOU	ITH WEST / SOMERSET COUNCIL (UA)		
SITE NAME:	Barrow and cairn cemetery on Black Hill, 490 met	res north west of C	Crowcombe Park Gate, Holford
DESIGNATION:	Scheduled Monument	LIST ENTRY NUMBER:	1019381
CONDITION:	Generally satisfactory but with significant localised problems	TREND:	Declining
PRINCIPAL VULNERABILITY:	Vehicle damage/erosion - moderate	NEW ENTRY?:	No
OWNER TYPE:	Private	CONTACT:	John Ette 0117 975 0687
SITE NAME:	Dowsborough hillfort and associated round barro	w, Holford	
DESIGNATION:	Scheduled Monument	LIST ENTRY NUMBER:	1010494
CONDITION:	Generally satisfactory but with significant localised problems	TREND:	Declining
PRINCIPAL VULNERABILITY:	Vehicle damage/erosion - moderate	NEW ENTRY?:	No
OWNER TYPE:	Private	CONTACT:	John Ette 0117 975 0687
SITE NAME:	Entrenchment on Heydon Hill, Huish Champflowe	er	
DESIGNATION:	Scheduled Monument	LIST ENTRY NUMBER:	1006173
CONDITION:	Generally satisfactory but with significant localised problems	TREND:	Declining
PRINCIPAL VULNERABILITY:	Vehicle damage/erosion - moderate	NEW ENTRY?:	No
OWNER TYPE:	Private	CONTACT:	John Ette 0117 975 0687
SITE NAME:	Northover House, late Roman cemetery, lichester		
DESIGNATION:	Scheduled Monument, CA	LIST ENTRY NUMBER:	1006128
CONDITION:	Generally unsatisfactory with major localised problems	TREND:	Stable
PRINCIPAL VULNERABILITY:	Scrub/tree growth	NEW ENTRY?:	No
OWNER TYPE:	Charity (heritage)	CONTACT:	Matthew Knight 01179 750675
SITE NAME:	Lake villages north west of Oxenpill, Meare		
DESIGNATION:	Scheduled Monument	LIST ENTRY NUMBER:	1006160
CONDITION:	Extensive significant problems	TREND:	Declining
PRINCIPAL VULNERABILITY:	Drainage/dewatering	NEW ENTRY?:	No
OWNER TYPE:	Private, multiple owners	CONTACT:	Matthew Knight 01179 750675
SITE NAME:	Section of the Abbot's Way trackway, 500 metres	WSW of Honeygai	Farm, Meare
DESIGNATION:	Scheduled Monument	LIST ENTRY NUMBER:	1014432
CONDITION:	Extensive significant problems	TREND:	Declining
PRINCIPAL VULNERABILITY:	Drainage/dewatering	NEW ENTRY?:	No
OWNER TYPE:	Local authority	CONTACT:	Matthew Knight 01179 750675
SITE NAME:	Sections of the Sweet Track and Post Track, 240 r	metres south west o	of Sunnyside Farm, Meare
DESIGNATION:	Scheduled Monument	LIST ENTRY NUMBER:	1014440
CONDITION:	Unknown	TREND:	Unknown
PRINCIPAL VULNERABILITY:	Drainage/dewatering	NEW ENTRY?:	No
OWNER TYPE:	Private	CONTACT:	Matthew Knight 01179 750675

- Immediate risk of further rapid deterioration or loss of fabric; no
- B Immediate risk of further rapid deterioration or loss of fabric; solution agreed but not yet implemented.

 C Slow decay; no solution agreed.

- D Slow decay; solution agreed but not yet implemented.

 E Under repair or in fair to good repair, but no user identified; or under threat of vacancy with no obvious new user (applicable only to buildings capable of beneficial use) use).

Repair scheme in progress and (where applicable) end use or user identified; or functionally redundant buildings with new use agreed but not yet implemented.

NOTE Last year's priority category is shown in brackets (otherwise, New Entry is noted).

ABBREVIATIONS

SITE NAME:	Sections of the Sweet Track and Post Track, 250 m	netres ESE of Statio	n House, Meare
DESIGNATION:	Scheduled Monument	LIST ENTRY NUMBER:	1014831
CONDITION:	Unknown	TREND:	Unknown
PRINCIPAL VULNERABILITY:	Drainage/dewatering	NEW ENTRY?:	No
OWNER TYPE:	Private, multiple owners	CONTACT:	Matthew Knight 01179 750675
SITE NAME:	Timber trackway site, 700 metres west of Honeyga	ar Farm, Meare	
DESIGNATION:	Scheduled Monument	LIST ENTRY NUMBER:	1014434
CONDITION:	Unknown	TREND:	Unknown
PRINCIPAL VULNERABILITY:	Drainage/dewatering	NEW ENTRY?:	No
OWNER TYPE:	Private	CONTACT:	Matthew Knight 01179 750675
SITE NAME:	Fussell's Lower Works: an iron edge tool works, 2	10 metres south ea	st of Wadbury, Mells
DESIGNATION:	Scheduled Monument, LB grade II	LIST ENTRY NUMBER:	1019796
CONDITION:	Generally satisfactory but with significant localised problems	TREND:	Stable
PRINCIPAL VULNERABILITY:	Scrub/tree growth	NEW ENTRY?:	No
OWNER TYPE:	Private	CONTACT:	Melanie Barge 0117 975 1300
SITE NAME:	Four medieval fish weirs 500 metres east of the Ha	arbour, Minehead	
DESIGNATION:	Scheduled Monument	LIST ENTRY NUMBER:	1020017
CONDITION:	Generally satisfactory but with significant localised problems	TREND:	Declining
PRINCIPAL VULNERABILITY:	Vandalism	NEW ENTRY?:	No
OWNER TYPE:	Private, multiple owners	CONTACT:	Charlotte Russell 07889 808138
SITE NAME:	Duck decoy 250 metres north west of Moredon H	louse, North Curry	
Designation:	Scheduled Monument	LIST ENTRY NUMBER:	1014441
CONDITION:	Generally unsatisfactory with major localised problems	TREND:	Declining
PRINCIPAL VULNERABILITY:	Scrub/tree growth	NEW ENTRY?:	No
OWNER TYPE:	Private	CONTACT:	Charlotte Russell 07889 808138
SITE NAME:	Hamdon Hill camp, Norton Sub Hamdon / Stoke Sub Hamdon / Montacute		acute
DESIGNATION:	Scheduled Monument, LB grade II, part in CA	LIST ENTRY NUMBER:	1003678
CONDITION:	Generally satisfactory but with significant localised problems	TREND:	Improving
PRINCIPAL VULNERABILITY:	Mineral extraction/related subsidence	NEW ENTRY?:	No
OWNER TYPE:	Local authority	CONTACT:	Matthew Knight 01179 750675
SITE NAME:	Whatley Combe Roman villa, Nunney		
DESIGNATION:	Scheduled Monument	LIST ENTRY NUMBER:	1006188
CONDITION:	Extensive significant problems	TREND:	Declining
PRINCIPAL VULNERABILITY:	Arable ploughing	NEW ENTRY?:	No
OWNER TYPE:	Mixed, multiple owners	CONTACT:	Matthew Knight 01179 750675

- Immediate risk of further rapid deterioration or loss of fabric; no
- B Immediate risk of further rapid deterioration or loss of fabric; solution agreed but not yet implemented.

 C Slow decay; no solution agreed.

- D Slow decay; solution agreed but F not yet implemented.

 E Under repair or in fair to good repair, but no user identified; or under threat of vacancy with no obvious new user (applicable only to buildings capable of beneficial use) use).

Repair scheme in progress and (where applicable) end use or user identified; or functionally redundant buildings with new use agreed but not yet implemented.

NOTE Last year's priority category is shown in brackets (otherwise, New Entry is noted).

ABBREVIATIONS

SITE NAME:	Two bowl barrows 210 metres and 600 metres no	rth west of Brown	Down Cottage, Otterford
DESIGNATION:	Scheduled Monument	LIST ENTRY NUMBER:	1016414
CONDITION:	Extensive significant problems	TREND:	Declining
PRINCIPAL VULNERABILITY:	Arable ploughing	NEW ENTRY?:	No
OWNER TYPE:	Private	CONTACT:	Charlotte Russell 07889 808138
SITE NAME:	Poundisford Park Pale, Pitminster / Trull		
DESIGNATION:	Scheduled Monument, part in RPG grade II	LIST ENTRY NUMBER:	1002957
CONDITION:	Generally satisfactory but with significant localised problems	TREND:	Declining
PRINCIPAL VULNERABILITY:	Scrub/tree growth	NEW ENTRY?:	No
OWNER TYPE:	Mixed, multiple owners	CONTACT:	John Ette 0117 975 0687
SITE NAME:	Bowl barrow 250 metres north east of King Down	Farm, Priddy	
DESIGNATION:	Scheduled Monument	LIST ENTRY NUMBER:	1011530
CONDITION:	Generally satisfactory but with significant localised problems	TREND:	Declining
PRINCIPAL VULNERABILITY:	Arable clipping	NEW ENTRY?:	No
OWNER TYPE:	Commercial company, multiple owners	CONTACT:	Matthew Knight 01179 750675
SITE NAME:	Bowl barrow 300 metres south west of Moor View	v, Priddy	
DESIGNATION:	Scheduled Monument	LIST ENTRY NUMBER:	1009773
CONDITION:	Extensive significant problems	TREND:	Declining
PRINCIPAL VULNERABILITY:	Animal burrowing - extensive	NEW ENTRY?:	No
OWNER TYPE:	Private	CONTACT:	Matthew Knight 01179 750675
SITE NAME:	Bowl barrow 800 metres south of Townsend Farm	ı, Priddy	
DESIGNATION:	Scheduled Monument	LIST ENTRY NUMBER:	1009740
CONDITION:	Generally satisfactory but with significant localised problems	TREND:	Declining
PRINCIPAL VULNERABILITY:	Animal burrowing - extensive	NEW ENTRY?:	No
OWNER TYPE:	Private CONTACT: Matthew Knight 01179 7		Matthew Knight 01179 750675
SITE NAME:	Romano-British settlement on Stoke Moor, Rodne	y Stoke / Cheddar	
DESIGNATION:	Scheduled Monument	LIST ENTRY NUMBER:	1011125
CONDITION:	Generally unsatisfactory with major localised problems	TREND:	Declining
PRINCIPAL VULNERABILITY:	Arable ploughing	NEW ENTRY?:	No
OWNER TYPE:	Mixed, multiple owners	CONTACT:	Matthew Knight 01179 750675
SITE NAME:	Bronze Age and Iron Age timber trackways, 700 m	etres north west o	f Coppice Gate Farm, Shapwick
DESIGNATION:	Scheduled Monument	LIST ENTRY NUMBER:	1014431
CONDITION:	Unknown	TREND:	Unknown
PRINCIPAL VULNERABILITY:	Arable ploughing	NEW ENTRY?:	No
OWNER TYPE:	Private	CONTACT:	Charlotte Russell 07889 808138

- Immediate risk of further rapid deterioration or loss of fabric; no
- B Immediate risk of further rapid deterioration or loss of fabric; solution agreed but not yet implemented.

 C Slow decay; no solution agreed.

- D Slow decay; solution agreed but not yet implemented.

 E Under repair or in fair to good repair, but no user identified; or under threat of vacancy with no obvious new user (applicable only to buildings capable of beneficial use) use).

Repair scheme in progress and (where applicable) end use or user identified; or functionally redundant buildings with new use agreed but not yet implemented.

NOTE Last year's priority category is shown in brackets (otherwise, New Entry is noted).

ABBREVIATIONS

SITE NAME:	Round barrows 600 yards (550 metres) north wes	t of Longbottom Fa	rm, Shipham
DESIGNATION:	Scheduled Monument	LIST ENTRY NUMBER:	1006223
CONDITION:	Generally satisfactory but with minor localised problems	TREND:	Declining
PRINCIPAL VULNERABILITY:	Permitted development	NEW ENTRY?:	No
OWNER TYPE:	Private	CONTACT:	Charlotte Russell 07889 808138
SITE NAME:	Group of round barrows 750 metres north west o	f Ivy Cottage, St. C	uthbert Out
DESIGNATION:	Scheduled Monument	LIST ENTRY NUMBER:	1020494
CONDITION:	Extensive significant problems	TREND:	Declining
PRINCIPAL VULNERABILITY:	Arable ploughing	NEW ENTRY?:	No
OWNER TYPE:	Private	CONTACT:	Matthew Knight 01179 750675
SITE NAME:	Prehistoric timber trackways, 670 metres SSE of Pa	archey Bridge, Staw	rell
DESIGNATION:	Scheduled Monument	LIST ENTRY NUMBER:	1014430
CONDITION:	Unknown	TREND:	Unknown
PRINCIPAL VULNERABILITY:	Drainage/dewatering	NEW ENTRY?:	No
OWNER TYPE:	Government or agency	CONTACT:	Charlotte Russell 07889 808138
SITE NAME:	Curdon Wood Camp, Stogumber		
DESIGNATION:	Scheduled Monument	LIST ENTRY NUMBER:	1006158
CONDITION:	Generally satisfactory but with significant localised problems	TREND:	Declining
PRINCIPAL VULNERABILITY:	Forestry	NEW ENTRY?:	No
OWNER TYPE:	Private	CONTACT:	John Ette 0117 975 0687
SITE NAME:	Stringston churchyard cross, Stringston		
DESIGNATION:	Scheduled Monument, 2 LBs	LIST ENTRY NUMBER:	1006171
CONDITION:	Generally satisfactory but with significant localised problems	TREND:	Declining
PRINCIPAL VULNERABILITY:	Deterioration - in need of management	NEW ENTRY?:	No
OWNER TYPE:	Religious organisation	CONTACT:	John Ette 0117 975 0687
SITE NAME:	Marston Moat, Trudoxhill		
designation:	Scheduled Monument	LIST ENTRY NUMBER:	1016302
CONDITION:	Generally unsatisfactory with major localised problems	TREND:	Declining
PRINCIPAL VULNERABILITY:	Animal burrowing - moderate	NEW ENTRY?:	No
OWNER TYPE:	Commercial company	CONTACT:	Matthew Knight 01179 750675
SITE NAME:	Cairn 280 metres south of Triscombe Stone, West	: Bagborough	
DESIGNATION:	Scheduled Monument	LIST ENTRY NUMBER:	1016707
CONDITION:	Generally unsatisfactory with major localised problems	TREND:	Declining
PRINCIPAL VULNERABILITY:	Bracken	NEW ENTRY?:	No
OWNER TYPE:	Private	CONTACT:	Charlotte Russell 07889 808138

- Immediate risk of further rapid deterioration or loss of fabric; no
- B Immediate risk of further rapid deterioration or loss of fabric; solution agreed but not yet implemented.

 C Slow decay; no solution agreed.

- D Slow decay; solution agreed but not yet implemented.

 E Under repair or in fair to good repair, but no user identified; or under threat of vacancy with no obvious new user (applicable only to buildings capable of beneficial use) use).

Repair scheme in progress and (where applicable) end use or user identified; or functionally redundant buildings with new use agreed but not yet implemented.

NOTE Last year's priority category is shown in brackets (otherwise, New Entry is noted).

ABBREVIATIONS

SITE NAME:	Three round cairns on Wills Neck, West Bagborough			
DESIGNATION:	Scheduled Monum	nent	LIST ENTRY NUMBER:	1016502
CONDITION:	Generally satisfact problems	ory but with significant localised	TREND:	Declining
PRINCIPAL VULNERABILITY:	Visitor erosion - e	xtensive	NEW ENTRY?:	Yes
OWNER TYPE:	Private		CONTACT:	Charlotte Russell 07889 808138
SITE NAME:	Two bowl barrow	vs and a round cairn on Lydeard H	Hill, 750 metres no	rth of Tilbury Farm, West Bagborough
DESIGNATION:	Scheduled Monum	nent	LIST ENTRY NUMBER:	1016499
CONDITION:	Optimal/generally	v satisfactory	TREND:	Declining
PRINCIPAL VULNERABILITY:	Bracken		NEW ENTRY?:	No
OWNER TYPE:	Private		CONTACT:	John Ette 0117 975 0687
SITE NAME:	Round barrow ce	metery at Battle Gore immediate	ly west of North R	oad, Williton
DESIGNATION:	Scheduled Monum	nent	LIST ENTRY NUMBER:	1019032
CONDITION:	Generally unsatisfactory with major localised problems		TREND:	Declining
PRINCIPAL VULNERABILITY:	Arable clipping		NEW ENTRY?:	No
OWNER TYPE:	Private		CONTACT:	Sasha Chapman 0117 975 1338
SITE NAME:	Camp south of Manor Farm, Wiveliscombe			
DESIGNATION:	Scheduled Monum	nent	LIST ENTRY NUMBER:	1006167
CONDITION:	Extensive significat	nt problems	TREND:	Declining
PRINCIPAL VULNERABILITY:	Arable ploughing		NEW ENTRY?:	No
OWNER TYPE:	Commercial comp	pany	CONTACT:	Charlotte Russell 07889 808138
	SITE NAME:	Halswell Park, Broomfield / Goathurst	restored two im	pe park. Local preservation trusts have portant garden buildings but some other
	DESIGNATION:	Registered Park and Garden grade II, 17 LBs	the design, Mill V however it chang	n in poor condition. The centrepiece of Vood, was largely denuded of trees, ged hands in spring 2015 and was reunite
AT STI	CONDITION:	Extensive significant problems	with the house.	This has led to a major programme of pairs to structures including the listed Ba
	VULNERABILITY:	High	stone bridge. De	spite this, the majority of the park remai
	TREND:	Declining	under intensive of	cultivation.



© Historic England

SITE NAME:	Halswell Park, Broomfield / Goathurst
DESIGNATION:	Registered Park and Garden grade II, 17 LBs
CONDITION:	Extensive significant problems
VULNERABILITY:	High
TREND:	Declining
NEW ENTRY?:	No
OWNER TYPE:	Mixed, multiple owners

1001145

Contact: Jo McAllister 0117 975 0696



© Historic England

SITE NAME:	Redlynch Park, Shepton Montague / Bruton
DESIGNATION:	Registered Park and Garden grade II, 10 LBs
CONDITION:	Generally unsatisfactory with major localised problems
VULNERABILITY:	Medium
TREND:	Stable
NEW ENTRY?:	No
OWNER TYPE:	Private, multiple owners
LIST ENTRY NUMBER:	1000420

Formerly the principal seat of the Earls of Ilchester, Redlynch is a large landscape park near Wincanton. The main house has gone and the stables and ancillary buildings are now in multiple ownership. The majority of the parkland planting has disappeared, boundary walls and estate railings are generally in poor condition. There are also on-going development pressures. An C18 Gothic gatehouse, The Towers, was repaired in 2012 and is no longer at risk, and sections of the park wall have been repaired with a Natural England Stewardship Scheme.

Contact: Jo McAllister 0117 975 0696

PRIORITY CATEGORIES

- Immediate risk of further rapid deterioration or loss of fabric; no
- solution agreed. Immediate risk of further rapid deterioration or loss of fabric; solution agreed but not yet implemented.
- C Slow decay; no solution agreed.
- Slow decay; solution agreed but F not yet implemented.

LIST ENTRY NUMBER:

- Under repair or in fair to good repair, but no user identified; or under threat of vacancy with no obvious new user (applicable only to buildings capable of beneficial
- Repair scheme in progress and (where applicable) end use or user identified; or functionally redundant buildings with new use agreed but not yet implemented.

Last year's priority category is shown in brackets (otherwise, New Entry is noted).

ABBREVIATIONS

Conservation Area Listed Building Local Planning Authority National Park LPA NP RPG Registered Park and Garden Scheduled Monument UA Unitary Authority
WHS World Heritage Site

SITE NAME:	St Audries (House), Williton / West Quantoxhead
DESIGNATION:	Registered Park and Garden grade II, 16 LBs
CONDITION:	Generally satisfactory but with significant localised problems
VULNERABILITY:	Medium
TREND:	Improving
NEW ENTRY?:	No
OWNER TYPE:	Mixed, multiple owners
LIST ENTRY NUMBER:	1001155

C19 gardens and pleasure grounds, surrounding a C19 mansion, together with parkland developed from the mid-C18 and improved in the mid-C19. St Audries has had a succession of institutional uses. The parkland is mostly under cultivation and few parkland trees survive. St Audries house and gardens are in use as a wedding venue. In the walled garden, former school buildings have recently been converted to wedding accommodation.

Contact: Jo McAllister 0117 975 0696



© Historic England

SITE NAME:	Cricket House, Winsham / Cricket St. Thomas
DESIGNATION:	Registered Park and Garden grade II*, 8 LBs
CONDITION:	Generally satisfactory but with significant localised problems
VULNERABILITY:	Medium
TREND:	Stable
NEW ENTRY?:	No
OWNER TYPE:	Mixed, multiple owners
LIST ENTRY NUMBER:	1001142

C18 landscape park and pleasure grounds surrounding listed mansion, partly by Sir John Soane. Under multiple ownership, with pressure for development from a large hotel and from farm diversification into the leisure market. Parts of the park have been restored through a Natural England Stewardship Scheme.

Contact: Jo McAllister 0117 975 0696

SITE NAME:	Wellington		
DESIGNATION:	Conservation Area, 90 LBs	NEW ENTRY?:	No
CONDITION:	Very bad	TREND:	Deteriorating significantly
VULNERABILITY:	Low	CONTACT:	Nigel Pratt (LPA) 01823 356492

SOUTH GLOUCESTERSHIRE (UA)



© Historic	England Archive	

SITE NAME:	Whitfield Tabernacle, Park Road
DESIGNATION:	Listed Building grade I, CA
CONDITION:	Poor
OCCUPANCY:	Vacant/not in use
PRIORITY CATEGORY:	F (F)
OWNER TYPE:	Private
LIST ENTRY NUMBER:	1116201

Former chapel, built in 1741. The building has been redundant for many years and a fire has placed the building in an even more vulnerable position. In 2020 Historic England grant-aided a programme of emergency repairs and consolidation has now been completed. A programme of full repairs and conversion to the newly identified community and arts use is now underway.

Contact: Alessandra Perrone 0117 975 1345



© Historic England

SITE NAME:	Brandy Bottom Colliery, Emersons Green / Pucklechurch
DESIGNATION:	Scheduled Monument
CONDITION:	Poor
OCCUPANCY:	N/A
PRIORITY CATEGORY:	C (C)
OWNER TYPE:	Commercial company
LIST ENTRY NUMBER:	1019400

A former C19 steam-powered colliery built on the site of C18 colliery. The Avon Industrial Buildings Trust have taken on the site and run regular work parties. They have undertaken vegetation clearance and minor repairs to stabilise the structures. Historic England grant aided works since 2014 have included repairs to the chimney, the structures within the Old Pit and New Pit and some interpretation. A Heritage Partnership Agreement document forms the basis of an on-going programme of repair and research.

Contact: Matthew Knight 01179 750675

PRIORITY CATEGORIES

- A Immediate risk of further rapid deterioration or loss of fabric; no
- solution agreed.

 B Immediate risk of further rapid deterioration or loss of fabric; solution agreed but not yet implemented.
- C Slow decay; no solution agreed.
- Slow decay; solution agreed but F not yet implemented.

 F. Under repair or in fair to good.
- E Under repair or in fair to good repair, but no user identified; or under threat of vacancy with no obvious new user (applicable only to buildings capable of beneficial use).
- Repair scheme in progress and (where applicable) end use or user identified; or functionally redundant buildings with new use agreed but not yet implemented.

NOTE Last year's priority category is shown in brackets (otherwise, New Entry is noted).

ABBREVIATIONS CA Conservation Area LB Listed Building LPA Local Planning Authority NP National Park RPG Registered Park and Garden SM Scheduled Monument UA Unitary Authority WHS World Heritage Site

LIST ENTRY NUMBER:

LIST ENTRY NUMBER:

	-
4.	
A . A.	

© Historic England Archive

	, ,
SITE NAME:	Monument to Lord Robert Edward Somerset, Hawkesbury
DESIGNATION:	Listed Building grade II*, CA
CONDITION:	Poor
OCCUPANCY:	N/A
PRIORITY CATEGORY:	C (C)
OWNER TYPE:	Private

1320834

A tall tapering stone tower ashlar monument by Lewis Vulliamy dated 1846. Repairs needed at high-level to cast iron balcony and stonework.

Contact: Sarah Ball 0117 975 0666

Contact: Sarah Ball 0117 975 0666

	district.		
6			
		1	

© Historic England

SITE NAME:	Ragged Castle or Keeper's Lodge, Badminton Park, Hawkesbury
DESIGNATION:	Listed Building grade II*, RPG grade I
CONDITION:	Poor
OCCUPANCY:	Vacant/not in use
PRIORITY CATEGORY:	C (C)
OWNER TYPE:	Private

Folly Castle. Set on a motte at end of a main drive from Badminton House, c1750 by Thomas Wright of Durham. Largely hidden by trees. Shell of structure is in poor condition. Interior has been lost. There has been clearance of vegetation on and around the structure.



© Historic England

ITE NAME:	Outer Court of Thornbury Castle and Wall of Kitchen Court, Church Road, Thornbury
DESIGNATION:	Listed Building grade I, part in

1156209

RPG grade II, CA

CONDITION: Poor

OCCUPANCY: Vacant/not in use

PRIORITY CATEGORY: A(A)

OWNER TYPE: Commercial company

LIST ENTRY NUMBER: 1321132

Thornbury Castle outer court walls are currently in a poor condition. Vegetation overgrowth has gone unchecked. As a result ivy, brambles, and trees are growing out of the stonework and completely concealing certain features of the walls. It is also causing the portcullis archway to become increasingly unstable. Previously public access was allowed, however a fence has been installed which prevents people from experiencing the history of the site properly. Overall the condition of the walls requires urgent attention.

Contact: Chris Miners 0117 975 1355



© Historic England

SITE NAME:	Coach House and stables north east of Oxwick Farmhouse, Oxwick Lane, Yate, Wickwar
DESIGNATION:	Listed Building grade II*
CONDITION:	Very bad
OCCUPANCY:	N/A
PRIORITY CATEGORY:	D (D)
OWNER TYPE:	Private
LIST ENTRY NUMBER:	1312305

Coach house and stables, built 1722 in a mannered provincial baroque. The building is under a temporary roof. Listed Building Consent was approved in 2011 for substantial repair works. A separate application was made for a wind turbine which was approved in 2013 on the basis that the revenue generated from it should assist in funding the repairs to both listed properties on the site. Historic England provided structural advice in early 2018 on the condition of the scaffolding with the view of securing maintenance works to the temporary supporting structure.

Contact: Stephen Guy 0117 975 0725



© Historic England

SITE NAME:	Oxwick Farmhouse, Oxwick Lane, Yate, Wickwar
DESIGNATION:	Listed Building grade II*
CONDITION:	Poor
OCCUPANCY:	Part occupied/part in use
PRIORITY CATEGORY:	C (C)
OWNER TYPE:	Private
LIST ENTRY NUMBER:	1321124

Farmhouse dated 1722, in flamboyant artisan mannerist/baroque style. Part occupied. Vacant part has serious decay of floor structures and in areas is unsafe, but emergency repairs have been implemented. Discussions over full repair remain on-going. Some enabling development has been permitted in the form of renewable energy.

Contact: Stephen Guy 0117 975 0725

PRIORITY CATEGORIES

- Immediate risk of further rapid deterioration or loss of fabric; no
- solution agreed. Immediate risk of further rapid deterioration or loss of fabric; solution agreed but not yet implemented.
- Slow decay; no solution agreed.
- Under repair or in fair to good repair, but no user identified; or under threat of vacancy with no obvious new user (applicable only to buildings capable of beneficial
- Repair scheme in progress and (where applicable) end use or user identified; or functionally redundant buildings with new use agreed but not yet implemented.

Last year's priority category is shown in brackets (otherwise. New Entry is noted).

I PA ΝP RPG

ABBREVIATIONS Conservation Area Listed Building Local Planning Authority National Park Registered Park and Garden Scheduled Monument Unitary Authority World Heritage Site



Section 1	The same of	TO THE RES
		41
		al deal

SITE NAME: Parish Church of St Andrew, Church Lane, Cromhall DESIGNATION: Listed Place of Worship grade I CONDITION: Poor PRIORITY CATEGORY: A(A)OWNER TYPE: Religious organisation LIST ENTRY NUMBER: 1114974

Parish church. C12, rebuilt in C13/C14 and altered C15; restored 1852. Rubble with freestone dressings; stone slate roof with coped raised verges, slate to the nave. The sandstone slates have slipped or are missing. The rainwater system is rusted and leaking. There is structural cracking over the south aisle east window and over the west window.

Contact: Chris Miners 0117 975 1355

© Historic England



SITE NAME:	Church of St Mary the Virgin, Church Road, Yate
DESIGNATION:	Listed Place of Worship grade I
CONDITION:	Poor
PRIORITY CATEGORY:	C (C)
OWNER TYPE:	Religious organisation
LICT ENITRY NILIMBER.	1120752

Large urban parish church with a nave, chancel, aisles, transepts and west tower. Sandstone with limestone dressings and roofed with stone slates. Localised leaks over many years are steadily worsening over much of the roof. The north aisle and the south chancel roofs should be the first to be repaired.

Contact: Chris Miners 0117 975 1355 LIST ENTRY NUMBER: 1128753

© Historic England

SITE NAME:	Round barrow on Barrow Hill, Bitton			
DESIGNATION:	Scheduled Monument, CA		LIST ENTRY NUMBER:	1004521
CONDITION:	Extensive significant problems		TREND:	Declining
PRINCIPAL VULNERABILITY:	Animal burrowing - moderate		NEW ENTRY?:	No
OWNER TYPE:	Private	Private		Matthew Knight 01179 750675
SITE NAME:	Roman villa and earlier settlement remains in Badn Hawkesbury		ninton Park, 340 me	etres south of Hinnegar Lodges,
DESIGNATION:	Scheduled Monu	Scheduled Monument, RPG grade I		1021415
CONDITION:	Generally satisfar problems	Generally satisfactory but with minor localised		Unknown
PRINCIPAL VULNERABILITY:	Arable ploughing	Arable ploughing		No
OWNER TYPE:	Private		CONTACT:	Matthew Knight 01179 750675
SITE NAME:	Bury Hill camp, Moorend, Winterbourne			
DESIGNATION:	Scheduled Monument		LIST ENTRY NUMBER:	1007023
CONDITION:	Generally satisfactory but with significant localised problems		TREND:	Declining
PRINCIPAL VULNERABILITY:	Scrub/tree growth		NEW ENTRY?:	No
OWNER TYPE:	Private		CONTACT:	Matthew Knight 01179 750675
	SITE NAME:	Tortworth Court, Falfield / Tortworth / Cromhall	renowned arbor	rian house and grounds, including etum. House now a hotel and part of
	DESIGNATION:	Registered Park and Garden grade II*, 7 LBs, part in SM	redeveloped for Extensive loss of	eyhill Open Prison. Walled garden being light industrial use. Arboretum neglected. trees in park. The registered area is in
	CONDITION:	Generally unsatisfactory with major localised problems	management. In	nip and suffers from a lack of holistic 2016 a Conservation Management Plan fol ered park was produced with grant aid
	VULNERABILITY:	High	from Historic En	gland. This was followed in 2017 by a gran
100	TREND:	Stable		silting the lake (now completed), which piece of the design.
© Historic England	NEW ENTRY?:	No		



April 1980	1000
© Historic England	

SITE NAME:	Tortworth Court, Falfield / Tortworth / Cromhall
DESIGNATION:	Registered Park and Garden grade II*, 7 LBs, part in SM
CONDITION:	Generally unsatisfactory with major localised problems
VULNERABILITY:	High
TREND:	Stable
NEW ENTRY?:	No
OWNER TYPE:	Mixed, multiple owners
LIST ENTRY NUMBER:	1000394

Contact: Jo McAllister 0117 975 0696

PRIORITY CATEGORIES

- Immediate risk of further rapid deterioration or loss of fabric; no
- solution agreed. Immediate risk of further rapid deterioration or loss of fabric; solution agreed but not yet implemented.
- C Slow decay; no solution agreed.
- Slow decay; solution agreed but F not yet implemented.
- Under repair or in fair to good repair, but no user identified; or under threat of vacancy with no obvious new user (applicable only to buildings capable of beneficial
- Repair scheme in progress and (where applicable) end use or user identified; or functionally redundant buildings with new use agreed but not yet implemented.

Last year's priority category is shown in brackets (otherwise, New Entry is noted).

LPA ΝP

Conservation Area Listed Building Local Planning Authority National Park RPG Registered Park and Garden Scheduled Monument Unitary Authority World Heritage Site

ABBREVIATIONS



© Historic England

SITE NAME:	Stoke Park, Stoke Gifford
DESIGNATION:	Registered Park and Garden grade II, 10 LBs, SM, part in CA
CONDITION:	Generally unsatisfactory with major localised problems
VULNERABILITY:	Medium
TREND:	Improving
NEW ENTRY?:	No
OWNER TYPE:	Mixed, multiple owners
LIST ENTRY NUMBER:	1000129

Mid-C18 park laid out around crenellated Dower House. The park is in a dramatic location on a hill overlooking the city of Bristol and is embellished by monuments and eyecatchers. Now bisected by the M32 motorway. Setting compromised by dense residential development. Park under pressure from heavy and occasionally anti-social use, particularly affecting park structures. In 2012, the majority of the site was transferred to Bristol City Council who received Historic England grant towards a Conservation Management Plan in 2015-16 which is now being implemented under Natural England Stewardship.

Contact: Jo McAllister 0117 975 0696

SITE NAME:	Warmley, Siston / Oldland		
DESIGNATION:	Conservation Area, 9 LBs, RPG grade II, SM	NEW ENTRY?:	No
CONDITION:	Very bad	TREND:	Deteriorating
VULNERABILITY:	Low	CONTACT:	lan Gething (LPA) 01454 863578
SITE NAME:	Whitfield Tabernacle		
SITE NAME: DESIGNATION:	Whitfield Tabernacle Conservation Area, 3 LBs	NEW ENTRY?:	No
		NEW ENTRY?: TREND:	No Improving
DESIGNATION:	Conservation Area, 3 LBs		

SWINDON (UA)



SITE NAME: The Mechanics Institute, Emlyn Square, Central Swindon South DESIGNATION: Listed Building grade II*, CA CONDITION: Poor OCCUPANCY: Vacant/not in use PRIORITY CATEGORY: B (B) OWNER TYPE: Commercial company

Mechanics Institute, 1853-5; now vacant. Outstanding example at heart of railway village. The shell of the building has been stabilised and managed internal access is once again possible. The "Railway Village", of which the Mechanics forms the centrepiece, is now a Historic England Heritage Action Zone. An options appraisal for the future use of the building has now been completed and survey works to inform a project to restore the building are in progress.

LIST ENTRY NUMBER: 1198947 Contact: Simon Hickman 0117 975 0717 © Historic England Archive

SITE NAME:	Bowl barrow on Hinton Downs, Bishopstone		
DESIGNATION:	Scheduled Monument	LIST ENTRY NUMBER:	1010461
CONDITION:	Generally unsatisfactory with major localised problems	TREND:	Declining
PRINCIPAL VULNERABILITY:	Animal burrowing - extensive	NEW ENTRY?:	No
OWNER TYPE:	Private	CONTACT:	Nick Croxson 07795 665645
SITE NAME:	Remains of Holy Rood Church, The Lawn, Old Tow	vn, Central Swindo	on South
SITE NAME: DESIGNATION:	Remains of Holy Rood Church, The Lawn, Old Tow Scheduled Monument, 3 LBs	vn, Central Swindo	on South 1018057
	, · · · ·		
DESIGNATION:	Scheduled Monument, 3 LBs Generally unsatisfactory with major localised	LIST ENTRY NUMBER:	1018057

PRIORITY CATEGORIES

- Immediate risk of further rapid deterioration or loss of fabric; no
- solution agreed. Immediate risk of further rapid deterioration or loss of fabric; solution agreed but not yet implemented.
- Slow decay; no solution agreed.
- Under repair or in fair to good repair, but no user identified; or under threat of vacancy with no obvious new user (applicable only to buildings capable of beneficial
- Repair scheme in progress and (where applicable) end use or user identified; or functionally redundant buildings with new use agreed but not yet implemented.

Last year's priority category is shown in brackets (otherwise. New Entry is noted).

ABBREVIATIONS I PA

Conservation Area Listed Building Local Planning Authority National Park ΝP RPG Registered Park and Garden Scheduled Monument Unitary Authority World Heritage Site

HERITAGE AT RISK 2023 / SOL	JTH WEST / SWINDON (UA)		
SITE NAME:	Bowl barrow I kilometre west of Sheppard's Farm	Dairy, Chiseldon /	Ogbourne St. George
DESIGNATION:	Scheduled Monument	LIST ENTRY NUMBER:	1012439
CONDITION:	Extensive significant problems	TREND:	Declining
PRINCIPAL VULNERABILITY:	Animal burrowing - Badger - extensive	NEW ENTRY?:	No
OWNER TYPE:	Private	CONTACT:	Nick Croxson 07795 665645
SITE NAME:	Field system and earthwork enclosure on Burderop Down, Chiseldon / Ogbourne St. George		
DESIGNATION:	Scheduled Monument	LIST ENTRY NUMBER:	1016383
CONDITION:	Generally satisfactory but with significant localised problems	TREND:	Declining
PRINCIPAL VULNERABILITY:	Vehicle damage/erosion - extensive	NEW ENTRY?:	No
OWNER TYPE:	Private	CONTACT:	Nick Croxson 07795 665645
SITE NAME:	Four Highworth circles 150 metres north east of Pickett's Copse, Highworth		
DESIGNATION:	Scheduled Monument	LIST ENTRY NUMBER:	1016386
CONDITION:	Extensive significant problems	TREND:	Declining
PRINCIPAL VULNERABILITY:	Arable ploughing	NEW ENTRY?:	No
OWNER TYPE:	Private	CONTACT:	Nick Croxson 07795 665645
SITE NAME:	Three Highworth circles 600 metres east of North	n Leaze Farm, Highv	worth
DESIGNATION:	Scheduled Monument	LIST ENTRY NUMBER:	1018221
CONDITION:	Extensive significant problems	TREND:	Stable
PRINCIPAL VULNERABILITY:	Arable ploughing	NEW ENTRY?:	No
OWNER TYPE:	Mixed, multiple owners	CONTACT:	Nick Croxson 07795 665645
SITE NAME:	Bowl barrow 700 metres south west of Liddington	Warren Farm, Lid	dington
DESIGNATION:	Scheduled Monument	LIST ENTRY NUMBER:	1009634
CONDITION:	Generally satisfactory but with significant localised problems	TREND:	Declining
PRINCIPAL VULNERABILITY:	Arable clipping	NEW ENTRY?:	No
OWNER TYPE:	Private, multiple owners	CONTACT:	Nick Croxson 07795 665645
SITE NAME:	Long barrow 700 metres north of Liddington War	ren Farm, Liddingto	on / Wanborough
DESIGNATION:	Scheduled Monument	LIST ENTRY NUMBER:	1009631
CONDITION:	Extensive significant problems	TREND:	Declining
PRINCIPAL VULNERABILITY:	Arable clipping	NEW ENTRY?:	No
OWNER TYPE:	Private, multiple owners	CONTACT:	Nick Croxson 07795 665645
SITE NAME:	Site of Roman town, west of Wanborough House,	Wanborough / Co	vingham
DESIGNATION:	Scheduled Monument	LIST ENTRY NUMBER:	1004684
CONDITION:	Generally unsatisfactory with major localised problems	TREND:	Stable
PRINCIPAL VULNERABILITY:	Plant growth - General	NEW ENTRY?:	No
OWNER TYPE:	Mixed, multiple owners	CONTACT:	Nick Croxson 07795 665645

- Immediate risk of further rapid deterioration or loss of fabric; no
- B Immediate risk of further rapid deterioration or loss of fabric; solution agreed but not yet implemented.

 C Slow decay; no solution agreed.

- D Slow decay; solution agreed but not yet implemented.


 E Under repair or in fair to good repair, but no user identified; or under threat of vacancy with no obvious new user (applicable only to buildings capable of beneficial use) use).

Repair scheme in progress and (where applicable) end use or user identified; or functionally redundant buildings with new use agreed but not yet implemented.

NOTE Last year's priority category is shown in brackets (otherwise, New Entry is noted).

ABBREVIATIONS

TORBAY (UA)



© Historic England

SITE NAME: Oldway Mansion, Torquay Road, Oldway Mansion, Oldway Road Listed Building grade II*, RPG DESIGNATION: grade II CONDITION: Poor OCCUPANCY: Vacant/not in use PRIORITY CATEGORY: C (New entry) OWNER TYPE: Local authority

LIST ENTRY NUMBER:

LIST ENTRY NUMBER:

Large house built in 1873 to the designs of GS Bridgman for Isaac Singer, founder of the sewing machine company. Major remodelling in early C20 by Paris Singer, his son. Bought by the Borough Council (now Torbay Council) in 1945. Highly decorative French Renaissance style. Currently vacant. Water ingress at high levels has led to damp and mould internally. The building has suffered from some vandalism. Plans for future use are included in Torbay's Heritage Strategy but a clear strategy for the building (and site as a whole) has yet to be decided.

C18 and C19 country house remodelled by G Wightwick c 1840, with extensive ancillary buildings and fine Italianate garden. Altered after a fire in 1928. In use as a school from mid C20 to 2004. A charitable trust has acquired the house and parts are used for weddings and community health activities. Historic England grant-aided development work to the Italianate Garden in 2015, and a condition survey of the house and ancillary structures, and emergency repairs including a trial area of repair to the Italianate Garden, in 2017-18. Further major funding from other sources is still

Contact: Catherine Marlow 0117 975 0732



© Historic England

SITE NAME:	Lupton House (Gramercy Hall School)
DESIGNATION:	Listed Building grade II*, RPG grade II*
CONDITION:	Poor
OCCUPANCY:	Part occupied/part in use
PRIORITY CATEGORY:	C (C)
OWNER TYPE:	Charity (heritage)

1195173

1195207

Contact: Matthew Knight 01179 750675

required.



© Historic England

SITE NAME:	Ilsham Manor Oratory, Ilsham Road, Ilsham
DESIGNATION:	Listed Building grade II*
CONDITION:	Poor
OCCUPANCY:	Vacant/not in use
PRIORITY CATEGORY:	C (C)
OWNER TYPE:	Charity (non-heritage)
LIST ENTRY NUMBER:	1206789

Redundant oratory, part of the demolished medieval Ilsham Manor. Sited in the grounds of a school, which closed in 2015. Neglected and in poor condition, when assessed in 2012 the chapel was not in use. By 2015 large holes in the roof coverings had opened up and the rainwater goods were missing, causing significant water ingress. Historic England grant-aided a condition survey in 2016 and urgent repairs to the roof were completed with Historic England grant-aid in 2017. Repointing, window, and interior repairs remain to be tackled.

Contact: Matthew Knight 01179 750675

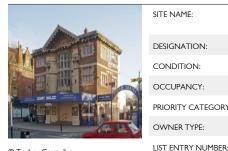


© Historic England

SITE NAME:	The Bishop's Palace, Tower Road, Paignton
DESIGNATION:	Scheduled Monument, 2 LBs, CA
CONDITION:	Poor
OCCUPANCY:	N/A
PRIORITY CATEGORY:	D (D)
OWNER TYPE:	Religious organisation
LIST ENTRY NUMBER:	1020764

C14 curtain wall and tower, forming part of the medieval fortified residence of the Bishop of Exeter. Vegetation growth, especially valerian on the wall tops and growing from crevices, threatens the medieval walls. Their root system grows to a large bulbous form within the wall, pushing stones out of line and leading to breakdown of the structure. Ivy has also taken hold and is rapidly spreading along the south wall. In 2016 Historic England grant-aided a programme of vegetation removal and door rerfubishment.

Contact: Charlotte Russell 07889 808138



© Torbay Council

SITE NAME:	Torbay Cinema, Torbay Road, Paignton
DESIGNATION:	Listed Building grade II*
CONDITION:	Poor
OCCUPANCY:	Vacant/not in use
PRIORITY CATEGORY:	C (C)
OWNER TYPE:	Charity (heritage)

1208209

Cinema first licensed in 1912 and frequented by Agatha Christie. An extremely well preserved example of an early purpose-built cinema which closed in 1999. In 2015 Historic England helped with the transfer of ownership of the building to a new Trust. Repairs to the front elevation and two-storey bay window have been completed in 2021 with grant aid from Historic England. Further feasibility work has been undertaken by the Trust to look at future uses within the building and the first phase of its re-use will be developed with money from the Future High Streets

Contact: Matthew Knight 01179 750675

PRIORITY CATEGORIES

- Immediate risk of further rapid deterioration or loss of fabric; no
- solution agreed. Immediate risk of further rapid deterioration or loss of fabric: solution agreed but not yet implemented.
- Slow decay; no solution agreed.
- Slow decay; solution agreed but not yet implemented.
- Under repair or in fair to good repair, but no user identified; or under threat of vacancy with no obvious new user (applicable only to buildings capable of beneficial
- Repair scheme in progress and (where applicable) end use or user identified; or functionally redundant buildings with new use agreed but not yet implemented.

Last year's priority category is shown in brackets (otherwise, New Entry is noted).

ABBREVIATIONS

Conservation Area Listed Building Local Planning Authority National Park I PA ΝP Registered Park and Garden Scheduled Monument RPG Unitary Authority World Heritage Site



© Historic England

SITE NAME:	Church of St Mary Magdalene Upper Union Street, Torquay
DESIGNATION:	Listed Place of Worship grade II*, CA
CONDITION:	Poor

PRIORITY CATEGORY: C (C)

OWNER TYPE: Religious organisation

LIST ENTRY NUMBER: 1219197

LIST ENTRY NUMBER:

Parish church built 1843-49 to the designs of A Salvin, by contractor Jacob Harvey. Altered and partly re-fitted under GG Scott 1881-82; further embellishment 1906 and 1927. Local grey limestone rubble with Bath stone dressings; slate roof. Recipient of a 2017 Listed Places of Worship Roof Repairs Grant when rainwater goods were overhauled. High level stonework is in poor condition and difficult to access. The clerestory stonework is spalling badly and windows require conservation. Quite a lot of work has been done but there is still more to complete.

Contact: Matthew Knight 01179 750675



© Historic England

SITE NAME:	Church of St Mary the Virgin, Drew Street, Brixham
DESIGNATION:	Listed Place of Worship grade II*, CA
CONDITION:	Poor
PRIORITY CATEGORY:	C (C)
OWNER TYPE:	Religious organisation

1195156

Parish church. C15, re-roofed 1867, restored by Tait and Harvey in 1905. Chancel, nave, north and south aisles, north and south transepts, north and south chancel chapels, west tower, south porch. Solid roughcast walls with Beer and red sandstone dresssings, slate roofs. Water penetration through exposed tower buttresses causing damage to exposed stonework and embedded timber beam ends. Further damp to north transept. Failing rainwater goods and lack of adequate below ground drainage. 2018 programme of repair to parapet gutters and rendering of stair turrets; further work required.

Contact: Matthew Knight 01179 750675

SITE NAME:	Prehistoric field system at Walls Hill, Babbacombe	Вау	
DESIGNATION:	Scheduled Monument	LIST ENTRY NUMBER:	1019134
CONDITION:	Generally satisfactory but with significant localised problems	TREND:	Declining
PRINCIPAL VULNERABILITY:	Visitor erosion - limited/localised	NEW ENTRY?:	No
OWNER TYPE:	Local authority	CONTACT:	Charlotte Russell 07889 808138
SITE NAME:	Ashhole Cavern, Brixham		
DESIGNATION:	Scheduled Monument, part in CA	LIST ENTRY NUMBER:	1019133
CONDITION:	Generally satisfactory but with significant localised problems	TREND:	Declining
PRINCIPAL VULNERABILITY:	Vandalism	NEW ENTRY?:	No
PRINCIPAL VULNERABILITY: OWNER TYPE:	Vandalism Local authority	NEW ENTRY?: CONTACT:	No Charlotte Russell 07889 808138



© Historic England

SITE NAME:	Oldway Mansion
DESIGNATION:	Registered Park and Garden grade II, 12 LBs
CONDITION:	Generally unsatisfactory with major localised problems
VULNERABILITY:	Medium
TREND:	Stable
NEW ENTRY?:	No
OWNER TYPE:	Private
LIST ENTRY NUMBER:	1001368

Formal gardens laid out to complement a grand house, apparently inspired by the Palace of Versailles. Built by the Singer sewing machine dynasty, the grounds have been steadily rationalised and simplified. Permission was granted in 2012 for mixed-use development, including a hotel in the main house and housing in the grounds, but this was never implemented. The property remains in Local Authority ownership, with no scheme identified.

Contact: Jo McAllister 0117 975 0696

PRIORITY CATEGORIES

- A Immediate risk of further rapid deterioration or loss of fabric; no solution agreed.
- solution agreed.

 B Immediate risk of further rapid deterioration or loss of fabric; solution agreed but not yet implemented.
- C Slow decay; no solution agreed.
- Slow decay; solution agreed but F not yet implemented.

 Lindar repair or in fair to good.
- Under repair or in fair to good repair, but no user identified; or under threat of vacancy with no obvious new user (applicable only to buildings capable of beneficial use).
- Repair scheme in progress and (where applicable) end use or user identified; or functionally redundant buildings with new use agreed but not yet implemented.

NOTE Last year's priority category is shown in brackets (otherwise, New Entry is noted).

egory is Lerwise, L R

ABBREVIATIONS

CA Conservation Area
LB Listed Building
LPA Local Planning Authority
NP National Park
RPG Registered Park and Garden
SM Scheduled Monument
UA Unitary Authority
WHS World Heritage Site

LIST ENTRY NUMBER:



© Historic England

SITE NAME:	Princess Gardens and Royal Terrace Gardens, Torquay
DESIGNATION:	Registered Park and Garden grade II, 4 LBs, 2 CAs
CONDITION:	Generally satisfactory but with significant localised problems
VULNERABILITY:	Medium
TREND:	Stable
NEW ENTRY?:	No
OWNER TYPE:	Local authority

1001507

Important formal Victorian seaside park with later phases and additions. Major development agreed, including a multi-storey, mixed-use building to be attached to the grade II listed Pavilion and the seasonal installation of a Ferris wheel. A condition report and management plan for the gardens was completed in early 2017.

Contact: Jo McAllister 0117 975 0696

DEVON

TORBAY (UA) / SOUTH HAMS



© Historic England

SITE NAME:	Lupton Park, Kingswear
DESIGNATION:	Registered Park and Garden grade II*, 7 LBs, part in CA
CONDITION:	Generally unsatisfactory with major localised problems
VULNERABILITY:	Medium
TREND:	Stable
NEW ENTRY?:	No
OWNER TYPE:	Mixed, multiple owners
LIST ENTRY NUMBER:	1000696

The designed landscape was principally developed from the late-C18 through to mid-C19. After World War II the house became a hotel, then a school. Today a trust occupies the house (at risk) with the degraded Italianate garden, while other owners occupy the park, walled garden, pleasure grounds and woodlands. In 2015 Historic England funded a condition report for the Italianate Garden and a further grant for development work on the house and garden was offered with work underway in 2017-19. The condition of the park is being tackled by a Natural England Stewardship Scheme.

Contact: Jo McAllister 0117 975 0696

WILTSHIRE (UA)



(C)	Historic	Fnglar	ιd

SITE NAME:	Rudloe Manor, Box
DESIGNATION:	Listed Building grade II*
CONDITION:	Poor
OCCUPANCY:	Vacant/not in use
PRIORITY CATEGORY:	F (F)
OWNER TYPE:	Commercial company

SITE NAME:	Rudloe Manor, Box	Late C17 manor house surrounded by ancillary buildings
DESIGNATION:	Listed Building grade II*	including a grade II listed barn. The house was part of a larger Ministry of Defence site which was vacated in 1998.
CONDITION:	Poor	The current owners have consent for a residential scheme with enabling development. Work has been undertaken to
OCCUPANCY:	Vacant/not in use	the exterior of the listed building to make it watertight but
PRIORITY CATEGORY:	F (F)	it remains vacant. The property has recently been sold and the new owner has begun works in a phased manner
OWNER TYPE:	Commercial company	starting with the outbuildings.
LIST ENTRY NUMBER:	1022808	Contact: Jacqueline Smith 0117 975 0667

		Mary Life	1
		136	
1	THE VALUE		

© Historic England

SITE NAME:	Nonsuch House, Bromham
DESIGNATION:	Listed Building grade II*
CONDITION:	Very bad
OCCUPANCY:	Vacant/not in use
PRIORITY CATEGORY:	A (New entry)
OWNER TYPE:	Private
LIST ENTRY NUMBER:	1033860

Nonsuch House is an early C18 country house. The original house on the site was thought to have been built in 1646 for Lord Digby, but the earliest parts of the current are thought to have been built in 1705 by William Norris. Extensive alterations were undertaken in the 1920's when teh house was in the ownership of the Bankier Family. The main house retains many C18 features with a C20 extension to the left in matching style. The building underwent a catastrophic fire in early 2022.

Contact: Jacqueline Smith 0117 975 0667

PRIORITY CATEGORIES

- Immediate risk of further rapid deterioration or loss of fabric; no
- solution agreed. Immediate risk of further rapid deterioration or loss of fabric; solution agreed but not yet implemented.
- Slow decay; no solution agreed.
- Under repair or in fair to good repair, but no user identified; or under threat of vacancy with no obvious new user (applicable only to buildings capable of beneficial
- Repair scheme in progress and (where applicable) end use or user identified; or functionally redundant buildings with new use agreed but not yet implemented.

Last year's priority category is shown in brackets (otherwise. New Entry is noted).

ABBREVIATIONS

Conservation Area Listed Building Local Planning Authority National Park I PA ΝP Registered Park and Garden Scheduled Monument RPG Unitary Authority World Heritage Site

OWNER TYPE:

LIST ENTRY NUMBER:



© Wiltshire Council

SITE NAME:	Buildings to the rear of the Lansdowne Arms Hotel, The Strand, Calne
DESIGNATION:	Listed Building grade II*, CA
CONDITION:	Poor
OCCUPANCY:	Vacant/not in use
PRIORITY CATEGORY:	C (C)

Private

1247495

Former coach house, stable and brewhouse to rear of Lansdowne Arms Hotel. Buildings range from mid C17 to mid C19. Condition of roofs and coverings are continuing to degenerate leading to further internal decay. Urgent Works Notices have previously been complied with; however, the condition of these buildings continues to decline. Pre-application discussions and assessment work on-going, with progress meetings having taken place in

Contact: Jacqueline Smith 0117 975 0667

	B.		
	BERTS.	A STATE OF	

© Historic England

SITE NAME:	The Lansdowne Monument, Calne Without
DESIGNATION:	Listed Building grade II*, SM
CONDITION:	Poor
OCCUPANCY:	N/A
PRIORITY CATEGORY:	A (A)
OWNER TYPE:	Charity (heritage)
LIST ENTRY NUMBER:	1253569

Obelisk constructed in 1845 by Sir Charles Barry for the 3rd Marguess of Lansdowne in memory of Sir William Petty, ancestor of the Petty-Fitzmaurice family. The condition of this monumental local landmark is in decline due to the effect of weathering on the stonework. Planning Permission and Listed Building Consent to maintain the temporary protection were granted in March 2020 on a temporary basis for five years. The National Trust are developing proposals for the repair of the monument. Project development work to inform its repair is underway partly funded by Historic England.

Contact: Sarah Ball 0117 975 0666



© Historic England

SITE NAME:	Former hangars at Yatesbury Airfield, Cherhill
DESIGNATION:	Listed Building grade II*, CA
CONDITION:	Poor
OCCUPANCY:	Vacant/not in use
PRIORITY CATEGORY:	E (E)
OWNER TYPE:	Private
LIST ENTRY NUMBER:	1283146

Two aircraft hangars, built c1917 as part of a training centre. Two hangars from the first years of military flying. One hangar has been repaired, though there is no current end use. The other hangar has been demolished. Previous application for development of the site not implemented. New application for redevelopment currently being reviewed by Wiltshire Council but application proposes use of hangar as storage only.

Contact: Jacqueline Smith 0117 975 0667



© Historic England Archive

SITE NAME:	Former Law Courts and County Police Station, Northgate Street, Devizes
DESIGNATION:	Listed Building grade II*, CA
CONDITION:	Very bad
OCCUPANCY:	Vacant/not in use
PRIORITY CATEGORY:	D (D)
OWNER TYPE:	Commercial company
LIST ENTRY NUMBER:	1251744

Law courts and police station, 1835. Wind and weather tight. Interior has been gutted. Several schemes have been granted consent, including residential and nightclub use, but none have been implemented. Planning Permission and Listed Building Consent granted in 2012 for a new residential scheme was renewed 2015 and expired 2018. Urgent works carried out in 2015. Purchase by Wiltshire Historic Buildings Trust completed in 2018 and site is now in ownership of Assize Courts Trust. Emergency work is largely complete. There are proposed plans to carry out conversion for use as a museum.

Contact: Jacqueline Smith 0117 975 0667



© Historic England Archive

SITE NAME:	Stable block to Tottenham House, Great Bedwyn
DESIGNATION:	Listed Building grade II*, RPG grade II*
CONDITION:	Fair
OCCUPANCY:	Vacant/not in use
PRIORITY CATEGORY:	F (F)
OWNER TYPE:	Private
LIST ENTRY NUMBER:	1365488

Impressive stable block of 1818, by Thomas Cundy, located 150 metres NNW of Tottenham House. Following neglect, the structure suffered a collapse in 2019. A new owner has now restored the main structure of the building and works to complete a schame approved underway. This scheme will see Tottenham House returned to a single family dwelling and the Stable Block converted ancillary use.

Contact: Jacqueline Smith 0117 975 0667

PRIORITY CATEGORIES

- Immediate risk of further rapid deterioration or loss of fabric; no
- solution agreed. Immediate risk of further rapid deterioration or loss of fabric; solution agreed but not yet implemented.
- Slow decay; no solution agreed.
- Under repair or in fair to good repair, but no user identified; or under threat of vacancy with no obvious new user (applicable only to buildings capable of beneficial
- Repair scheme in progress and (where applicable) end use or user identified; or functionally redundant buildings with new use agreed but not yet implemented.

Last year's priority category is shown in brackets (otherwise. New Entry is noted).

ABBREVIATIONS Conservation Area Listed Building Local Planning Authority National Park I PA ΝP Registered Park and Garden Scheduled Monument RPG Unitary Authority World Heritage Site



© Historic England Archive

`	,
SITE NAME:	Tottenham House, Great Bedwyn
DESIGNATION:	Listed Building grade I, RPG grade II*
CONDITION:	Fair
OCCUPANCY:	Vacant/not in use
PRIORITY CATEGORY:	F (F)
OWNER TYPE:	Private
LIST ENTRY NUMBER:	1183809

Country house 1825 by Thomas Cundy, situated in park, developed from C15 to C17 and landscaped by Lancelot 'Capability' Brown in the 1760s. Previously used as a preparatory school (from the 1950s) now vacant. Planning consent granted in early 2018 to return Tottenham House to a single family dwelling with some additional development and the conversion of the Stable Block for ancillary leisure use. The site is now under new ownership and good progress is being made on repairs and alterations that will result in the buildings being removed from the Heritage at Risk Register.

Contact: Jacqueline Smith 0117 975 0667



© Historic England

SITE NAME:	Three former World War I aircraft hangars at Old Sarum Airfield, Portway, Laverstock
DESIGNATION:	Listed Building grade II*, CA
CONDITION:	Very bad
OCCUPANCY:	Vacant/not in use
PRIORITY CATEGORY:	A (A)
OWNER TYPE:	Commercial company

1355710

LIST ENTRY NUMBER:

LIST ENTRY NUMBER:

One single and two paired aircraft storage hangars which were designed in 1917 and built in 1918. They are constructed with piers, curtain walls and gantries brickwork with 'Belfast' roof trusses. The hangars are deteriorating fast due to a sustained period of neglect. Recent planning applications relating to the wider Old Sarum Airfield proposed their restoration, but these were dismissed at appeal.

Contact: Jacqueline Smith 0117 975 0667



© Historic England

SITE NAME:	Chapel at Knowle House, Little Bedwyn
DESIGNATION:	Scheduled Monument
CONDITION:	Poor
OCCUPANCY:	Unknown
PRIORITY CATEGORY:	C (C)
OWNER TYPE:	Private

Early C15 former chapel in curtilage of a listed house. In poor condition and needs some work and repair to roof and gable wall.

SITE NAME: The Red House at Eastwell

1004708

Manor, Eastwell Road, Potterne

DESIGNATION: Listed Building grade II*

CONDITION: Poor

OCCUPANCY: N/A

PRIORITY CATEGORY: C (C)

Red brick garden building. Built c1700. One of several buildings on this site that are presently disused and in a decaying condition. An Enforcement Notice has been served in respect of unauthorised alterations. An appeal was lodged by the owner but was rejected by the planning

inspector. Access to the site is currently restricted.

OWNER TYPE: Private
LIST ENTRY NUMBER: 1258775

Contact: Jacqueline Smith 0117 975 0667

Contact: Sarah Ball 0117 975 0666



© Historic England

SITE NAME:	Courtfield House, Polebarn Road, Trowbridge
DESIGNATION:	Listed Building grade II*, CA
CONDITION:	Poor
OCCUPANCY:	Vacant/not in use
PRIORITY CATEGORY:	A (A)
OWNER TYPE:	Private
LIST ENTRY NUMBER:	1021635

Courtfield House is a clothier's house built c1754 with an earlier C17 building to rear. The house was used as a preparatory school which closed in April 2012. Adjoining the house is a relatively unaltered wool store. The roof structure of the house is in poor condition with a collapsing valley gutter. The property is currently vacant and subject to vandalism. Purchased in April 2016 by a developer to convert the main house to residential units with new build residential in the grounds. Planning permission was granted May 2022 subject to a \$106 Agreement which is being finalised.

Contact: Simon Hickman 0117 975 0717

PRIORITY CATEGORIES

- A Immediate risk of further rapid deterioration or loss of fabric; no solution agreed.
- solution agreed.

 B Immediate risk of further rapid deterioration or loss of fabric; solution agreed but not yet implemented.
- C Slow decay; no solution agreed.
- Slow decay; solution agreed but F not yet implemented.

 Full ladar repair on in fair to good.
- E Under repair or in fair to good repair, but no user identified; or under threat of vacancy with no obvious new user (applicable only to buildings capable of beneficial use).
- Repair scheme in progress and (where applicable) end use or user identified; or functionally redundant buildings with new use agreed but not yet implemented.

Last year's priority category is shown in brackets (otherwise, New Entry is noted).

ABBREVIATIONS CA Conservation Area LB Listed Building LPA Local Planning Authority NP National Park

RPG Registered Park and Garden SM Scheduled Monument UA Unitary Authority WHS World Heritage Site



© Salisbury District Council

ITE NAME:	Chapel, immediately north of
	Pythouse, Pythouse Park, Wes

Tisbury

DESIGNATION: Listed Building grade II*

CONDITION: Very bad

OCCUPANCY: Vacant/not in use

PRIORITY CATEGORY: A (A)

OWNER TYPE: Private

LIST ENTRY NUMBER:

LIST ENTRY NUMBER: | | 13 | 162

Former private chapel to country house, c1827. Built by John Bennett of Pythouse for his wife nee Lucy Lambert of Boyton. The chapel is derelict and overgrown and the stonework has been vandalised. The building is now scaffolded. Some of the vegetation has been removed.

Late C19 privately owned mausoleum, within a local authority municipal cemetery. The building is currently disused and continues to deteriorate. It is the subject of on-going vandalism but has been secured against break-ins.

Contact: Sarah Ball 0117 975 0666



© Historic England Archive

SITE NAME:	Phipps Mausoleum, Westbury Cemetery, Bratton Road, Westbury
DESIGNATION:	Listed Building grade II*
CONDITION:	Very bad
OCCUPANCY:	N/A
PRIORITY CATEGORY:	C (C)

Private

1364424

Contact: Sarah Ball 0117 975 0666



© Historic England

SITE NAME:	Roche Old Court, Winterslow
DESIGNATION:	Listed Building grade II*
CONDITION:	Poor
OCCUPANCY:	Vacant/not in use
PRIORITY CATEGORY:	A (A)
OWNER TYPE:	Private, multiple owners
LIST ENTRY NUMBER:	1300012

Roche Old Court is as an example of an unusually high-status late C17 farmhouse that is characteristic of the domestic architectural style of the period. It is the principal building in the farmstead group that includes the C17 barn and C18 stables, that by the early C19 formed part of the new Roche Court (Grade II*) estate of Francis Thomas Egerton Esq. The house is in a deteriorated state but has recently been sold to a new owner who proposes restoration and repair of the property, although no permissions have been granted as of June 2022.

Contact: Jacqueline Smith 0117 975 0667



© Historic England

SITE NAME:	Zeals House, Zeals
DESIGNATION:	Listed Building grade I
CONDITION:	Poor
OCCUPANCY:	Vacant/not in use
PRIORITY CATEGORY:	C (C)
OWNER TYPE:	Private
LIST ENTRY NUMBER:	1318497

Zeals House is a Grade I country house originally constructed in the late C14 with phases of alterations dated to the C17, C18 and 1860s, the latter for William Chafyn-Grove. The house is currently unoccupied and is falling into a state of disrepair that is exposing historic fabric to conditions that will expedite its deterioration. It is currently on the market but has not been sold.

Contact: Jacqueline Smith 0117 975 0667



© Historic England

SITE NAME:	Church of St Nicholas, Baydon
DESIGNATION:	Listed Place of Worship grade II*, CA
CONDITION:	Poor
PRIORITY CATEGORY:	A (A)
OWNER TYPE:	Religious organisation
LICT ENITDY NILIMBED.	1024125

Anglican parish church with fabric dating from C12, C13 and C15 with C19 restorations in 1857, 1876 and 1892. Consists of nave, north aisle, chancel, north vestry and west tower. East window by GE Street dated 1857-58. Severe vertical cracking in east and north walls of chancel. Emergency propping erected in February 2019 which remains in place whilst a repair solution is found.

Contact: Sarah Ball 0117 975 0666

PRIORITY CATEGORIES

- A Immediate risk of further rapid deterioration or loss of fabric; no
- solution agreed.

 B Immediate risk of further rapid deterioration or loss of fabric; solution agreed but not yet implemented.
- C Slow decay; no solution agreed.
- Slow decay; solution agreed but F not yet implemented.

 F. Under repair or in fair to good.
- E Under repair or in fair to good repair, but no user identified; or under threat of vacancy with no obvious new user (applicable only to buildings capable of beneficial use).
- Repair scheme in progress and (where applicable) end use or user identified; or functionally redundant buildings with new use agreed but not yet implemented.

Last year's priority category is shown in brackets (otherwise, New Entry is noted).

ABBREVIATIONS

CA Conservation Area
LB Listed Building
LPA Local Planning Authority
NP National Park
RPG Registered Park and Garden
SM Scheduled Monument
UA Unitary Authority
WHS World Heritage Site



SITE NAME:	Church of St Peter, Calne Without
DESIGNATION:	Listed Place of Worship grade II*
CONDITION:	Poor
PRIORITY CATEGORY:	B (B)
OWNER TYPE:	Religious organisation
LIST ENTRY NUMBER:	1261936

Parish church, probably C13, altered and extended 1859 and restored 1907 by CE Ponting. Rubble stone coped chancel gable and gabled stone slate hung west bellcote. The church has structural movement and monitoring was carried out for over a year to inform a specification for repair. Advice on repairs was given by Historic England in Spring 2018 following which the congregation are progressing a repair project.

Contact: Sarah Ball 0117 975 0666

© Historic England



SITE NAME:	Church of St Peter, Charlton
DESIGNATION:	Listed Place of Worship grade II*, CA
CONDITION:	Poor
PRIORITY CATEGORY:	C (C)
OWNER TYPE:	Religious organisation
LIST ENTRY NUMBER:	1365532

Church of St Mary, Church

Road, Kilmington

Parish church. C16 and 1857-8 by JL Pearson. Medieval work in ashlar limestone. C19 work in flint banded with limestone ashlar and brick. Tiled roof. North porch with tower over and north chapel, all C15-C16. Nave and chancel in one, rebuilding original work. The plain clay tiles to the roof are failing and although regular patching and repair is being undertaken, the roof will need renewing.

Contact: Sarah Ball 0117 975 0666

© Historic England



	DESIGNATION:	Listed Place of Worship grade II*
	CONDITION:	Poor
	PRIORITY CATEGORY:	D (D)
ý	OWNER TYPE:	Religious organisation
1	LIST ENTRY NUMBER:	1318459

SITE NAME:

Church of England parish church. C15 tower, chancel rebuilt 1864, complete rebuilding 1869, tower restored 1903 by CE Ponting. Dressed limestone, rubblestone, tiled roof with ceramic ridge cresting and coped verges. West tower and entrance, nave and north aisle, south transept, north vestry and chancel. Narrow three-stage tower of Somerset type. Roofs and masonry in poor condition, particularly tower. Unsuccessful in attempts to obtain National Lottery Heritage Fund grant. Repair of tower and chancel roofs have been completed.

Contact: Sarah Ball 0117 975 0666

© Marcus Chantrey, Benjamin Beauchamp Architects



© Marcus Chantrey, Benjamin Beauchamp Architects

SITE NAME:	Church of St Anne, Bowden Hill, Lacock
DESIGNATION:	Listed Place of Worship grade II, CA
CONDITION:	Poor
PRIORITY CATEGORY:	B (B)
OWNER TYPE:	Religious organisation
LIST ENTRY NUMBER:	1363962

Church of England parish church 1856-7 by SB Gabriel of Bristol. Consists of nave, chancel and north porch in Early English style with Romanesque style north east tower. There has been past structural movement in the church but since Summer 2018 this has accelerated and large cracks have opened around the chancel arch. Emergency propping was erected externally in the south-east corner of the nave in October 2018. The propping was increased in March 2020 following further structural movement and is still in place. A repair solution has been agreed and funding is being sought.

Contact: Sarah Ball 0117 975 0666



© Historic England

SITE NAME:	Church of St Peter, Swindon Road, Langley Burrell Without
DESIGNATION:	Listed Place of Worship grade I
CONDITION:	Poor
PRIORITY CATEGORY:	C (C)
OWNER TYPE:	Religious organisation

1199423

Parish church, c1200, c1300, C14 and C15, carefully restored 1890 (chancel) by CE Ponting and 1898 (nave and north aisle) by H Brakspear. Rubble stone with stone slate roofs and coped gables. Nave, north aisle, transeptal south tower with porch, chancel and south east chapel. Stone tiles to nave roof in poor condition and rainwater goods require overhauling.

Contact: Sarah Ball 0117 975 0666

PRIORITY CATEGORIES

- A Immediate risk of further rapid deterioration or loss of fabric; no solution agreed.
- solution agreed.

 B Immediate risk of further rapid deterioration or loss of fabric; solution agreed but not yet implemented.
- C Slow decay; no solution agreed.
- Slow decay; solution agreed but F not yet implemented.

 F. Under repair or in fair to good.

LIST ENTRY NUMBER:

- E Under repair or in fair to good repair, but no user identified; or under threat of vacancy with no obvious new user (applicable only to buildings capable of beneficial use).
- Repair scheme in progress and (where applicable) end use or user identified; or functionally redundant buildings with new use agreed but not yet implemented.

Last year's priority category is shown in brackets (otherwise, New Entry is noted).

ABBREVIATIONS CA Conservation Area LB Listed Building LPA Local Planning Authority NP National Park RPG Registered Park and Garden SM Scheduled Monument UA Unitary Authority WHS World Heritage Site



SITE NAME:	All Saints Chapel, Swan Lane, Leigh
DESIGNATION:	Listed Place of Worship grade II*
CONDITION:	Poor
PRIORITY CATEGORY:	C (C)
OWNER TYPE:	Religious organisation
LIST ENTRY NUMBER:	1356042

Church of England parish church. C14 and 1896 by CE Ponting. Squared limestone rubble, stone slate roof. Nave rebuilt from old church and new chancel added. C14 porch entrance with wave moulding and hood. Sundial above. Stone slate roof and rainwater goods are in poor condition. Render to bell turret is failing.

Contact: Sarah Ball 0117 975 0666

© Historic England

© Historic England



SITE NAME:	Abbey Church of St Mary and S Aldhelm, Market Cross, Malmesbury
DESIGNATION:	Listed Place of Worship grade I, SM, CA
CONDITION:	Poor
PRIORITY CATEGORY:	C (C)
OWNER TYPE:	Religious organisation
LIST ENTRY NUMBER:	1269316

Malmesbury Abbey (1160-1180) was a massive church with a CI4 spire taller than Salisbury Catherdral's but which collapsed in 1479. After the Dissolution everything east of the crossing became ruinous, some of which survives. The current church has six bays of the nave with clerestories, north and south aisles, and a south porch with exceptional Romanesque sculpture. Partial restoration by Goodridge, 1830 and Brakespear 1903. The nave and both aisle roofs are leaking and in need of reroofing and repair of their timber roof structures. Some Romanesque stonework is vulnerable.

Contact: Sarah Ball 0117 975 0666



SITE NAME:	Church of St Andrew, Church Lane, Melksham
DESIGNATION:	Listed Place of Worship grade II
CONDITION:	Poor
PRIORITY CATEGORY:	C (C)
OWNER TYPE:	Religious organisation
LIST ENTRY NUMBER:	1286098

Church of England parish church, 1876 by Charles Adye. Ashlar, decorative tiled roof with coped verges, cross finials and cresting. Nave and chancel with south door and north vestry. Early English style. The clay tiled roofs and rainwater goods to the nave and chancel are in poor condition. In 2017, a scheme was drawn up to redevelop the modern extension to provide community use as part of the church. Funding sources for this will be explored.

Contact: Sarah Ball 0117 975 0666

SITE NAME:	Wermere pond, Alvediston		
DESIGNATION:	Scheduled Monument	LIST ENTRY NUMBER:	1004774
CONDITION:	Generally unsatisfactory with major localised problems	TREND:	Declining
PRINCIPAL VULNERABILITY:	Arable clipping	NEW ENTRY?:	No
OWNER TYPE:	Private	CONTACT:	Nick Croxson 07795 665645
SITE NAME:	A bell barrow and two bowl barrows east of The A cemetery, Amesbury	venue on Countes	s Farm: part of a linear round barrow
DESIGNATION:	Scheduled Monument, WHS	LIST ENTRY NUMBER:	1010331
CONDITION:	Generally unsatisfactory with major localised problems	TREND:	Declining
PRINCIPAL VULNERABILITY:	Scrub/tree growth	NEW ENTRY?:	No
OWNER TYPE:	Private	CONTACT:	Nick Croxson 07795 665645
SITE NAME:	Bell barrow 550 metres east of New Barn, Earl's Fa	rm Down, Amesbu	ıry
DESIGNATION:	Scheduled Monument	LIST ENTRY NUMBER:	1009872
CONDITION:	Generally unsatisfactory with major localised problems	TREND:	Declining
PRINCIPAL VULNERABILITY:	Arable ploughing	NEW ENTRY?:	No
OWNER TYPE:	Private	CONTACT:	Nick Croxson 07795 665645

PRIORITY CATEGORIES

- Immediate risk of further rapid deterioration or loss of fabric; no
- solution agreed. Immediate risk of further rapid deterioration or loss of fabric; solution agreed but not yet implemented.
- Slow decay; no solution agreed.
- Slow decay; solution agreed but F not yet implemented.
- Under repair or in fair to good repair, but no user identified; or under threat of vacancy with no obvious new user (applicable only to buildings capable of beneficial
- Repair scheme in progress and (where applicable) end use or user identified; or functionally redundant buildings with new use agreed but not yet implemented.

Last year's priority category is shown in brackets (otherwise.

New Entry is noted).

ABBREVIATIONS

Conservation Area Listed Building Local Planning Authority National Park I PA ΝP Registered Park and Garden Scheduled Monument RPG Unitary Authority World Heritage Site

SITE NAME:	Bowl barrow 50 metres south of A303, Amesbu	ry	
DESIGNATION:	Scheduled Monument, WHS	LIST ENTRY NUMBER:	1012131
CONDITION:	Extensive significant problems	TREND:	Declining
PRINCIPAL VULNERABILITY:	Arable ploughing	NEW ENTRY?:	No
OWNER TYPE:	Private	CONTACT:	Nick Croxson 07795 665645
SITE NAME:	Bowl barrow 70 metres south of A303, Amesbu	ry	
Designation:	Scheduled Monument, WHS	LIST ENTRY NUMBER:	1012130
CONDITION:	Extensive significant problems	TREND:	Declining
PRINCIPAL VULNERABILITY:	Arable ploughing	NEW ENTRY?:	No
OWNER TYPE:	Private	CONTACT:	Nick Croxson 07795 665645
SITE NAME:	Bowl barrow 100 metres north of the A303 on	Countess Farm, Ames	sbury
DESIGNATION:	Scheduled Monument, WHS	LIST ENTRY NUMBER:	1009143
CONDITION:	Generally unsatisfactory with major localised problems	TREND:	Declining
PRINCIPAL VULNERABILITY:	Arable ploughing	NEW ENTRY?:	No
OWNER TYPE:	Private	CONTACT:	Nick Croxson 07795 665645
SITE NAME:	Bowl barrow 150 metres north of the A303 on	Countess Farm, Ames	sbury
DESIGNATION:	Scheduled Monument, WHS	LIST ENTRY NUMBER:	1009151
CONDITION:	Generally unsatisfactory with major localised problems	TREND:	Declining
PRINCIPAL VULNERABILITY:	Arable ploughing	NEW ENTRY?:	No
OWNER TYPE:	Private	CONTACT:	Nick Croxson 07795 665645
SITE NAME:	Bowl barrow 170 metres south east of Strangwa	ays on Countess Farm	, Amesbury
DESIGNATION:	Scheduled Monument, WHS	LIST ENTRY NUMBER:	1009145
CONDITION:	Generally unsatisfactory with major localised problems	TREND:	Declining
PRINCIPAL VULNERABILITY:	Arable ploughing	NEW ENTRY?:	No
OWNER TYPE:	Private	CONTACT:	Nick Croxson 07795 665645
SITE NAME:	Bowl barrow 200 metres north of the A303 on	Countess Farm, Ames	bury
DESIGNATION:	Scheduled Monument, WHS	LIST ENTRY NUMBER:	1009144
CONDITION:	Generally unsatisfactory with major localised problems	TREND:	Declining
PRINCIPAL VULNERABILITY:	Arable ploughing	NEW ENTRY?:	No
OWNER TYPE:	Private	CONTACT:	Nick Croxson 07795 665645
SITE NAME:	Bowl barrow 250 metres north of the A303 on	Countess Farm, Ames	sbury
designation:	Scheduled Monument, WHS	LIST ENTRY NUMBER:	1014087
CONDITION:	Generally unsatisfactory with major localised problems	TREND:	Declining
	F1 1 - 1 - 1 - 1 - 1 - 1 - 1 - 1 - 1		
	Arable ploughing	NEW ENTRY?:	No
PRINCIPAL VULNERABILITY: OWNER TYPE:		NEW ENTRY?: CONTACT:	No Nick Croxson 07795 665645

- Immediate risk of further rapid deterioration or loss of fabric; no
- B Immediate risk of further rapid deterioration or loss of fabric; solution agreed but not yet implemented.

 C Slow decay; no solution agreed.

- D Slow decay; solution agreed but not yet implemented.

 E Under repair or in fair to good repair, but no user identified; or under threat of vacancy with no obvious new user (applicable only to buildings capable of beneficial use) use).

Repair scheme in progress and (where applicable) end use or user identified; or functionally redundant buildings with new use agreed but not yet implemented.

NOTE Last year's priority category is shown in brackets (otherwise, New Entry is noted).

ABBREVIATIONS

SITE NAME:	Bowl barrow 260 metres north of the A303 on	Countess Farm, Ames	sbury		
DESIGNATION:	Scheduled Monument, WHS	LIST ENTRY NUMBER:	1009139		
CONDITION:	Generally unsatisfactory with major localised problems	TREND:	Declining		
PRINCIPAL VULNERABILITY:	Arable ploughing	NEW ENTRY?:	No		
OWNER TYPE:	Private	CONTACT:	Nick Croxson 07795 665645		
SITE NAME:	Bowl barrow 400 metres north of the A303 on Countess Farm, Amesbury				
DESIGNATION:	Scheduled Monument, WHS	LIST ENTRY NUMBER:	1009138		
CONDITION:	Generally unsatisfactory with major localised problems	TREND:	Declining		
PRINCIPAL VULNERABILITY:	Arable ploughing	NEW ENTRY?:	No		
OWNER TYPE:	Private	CONTACT:	Nick Croxson 07795 665645		
SITE NAME:	Bowl barrow 450 metres north of the A303, on	Countess Farm, Ame	sbury		
DESIGNATION:	Scheduled Monument, WHS	LIST ENTRY NUMBER:	1009137		
CONDITION:	Optimal/generally satisfactory	TREND:	Stable		
PRINCIPAL VULNERABILITY:	Arable ploughing	NEW ENTRY?:	No		
OWNER TYPE:	Private	CONTACT:	Nick Croxson 07795 665645		
SITE NAME:	Bowl barrow 500 metres north of the A303 on Countess Farm, Amesbury				
DESIGNATION:	Scheduled Monument, WHS	LIST ENTRY NUMBER:	1009150		
CONDITION:	Generally unsatisfactory with major localised problems	TREND:	Declining		
PRINCIPAL VULNERABILITY:	Arable ploughing	NEW ENTRY?:	No		
OWNER TYPE:	Private	CONTACT:	Nick Croxson 07795 665645		
SITE NAME:	Bowl barrow forming part of Normanton Down	round barrow cemet	ery, Amesbury		
DESIGNATION:	Scheduled Monument, WHS	LIST ENTRY NUMBER:	1010330		
CONDITION:	Generally unsatisfactory with major localised problems	TREND:	Declining		
PRINCIPAL VULNERABILITY:	Arable clipping	NEW ENTRY?:	No		
OWNER TYPE:	Charity (heritage)	CONTACT:	Nick Croxson 07795 665645		
SITE NAME:	Henge monument 400 metres south of Stoneher	ige Cottages, Amesbi	ıry		
DESIGNATION:	Scheduled Monument, WHS	LIST ENTRY NUMBER:	1012376		
CONDITION:	Generally unsatisfactory with major localised problems	TREND:	Declining		
PRINCIPAL VULNERABILITY:	Arable ploughing	NEW ENTRY?:	No		
OWNER TYPE:	Charity (heritage)	CONTACT:	Nick Croxson 07795 665645		
SITE NAME:	Linear boundary earthwork on Amesbury Down	west of Stock Botton	m, Amesbury		
DESIGNATION:	Scheduled Monument	LIST ENTRY NUMBER:	1015218		
CONDITION:	Generally unsatisfactory with major localised problems	TREND:	Unknown		
PRINCIPAL VULNERABILITY:	Arable ploughing	NEW ENTRY?:	No		
OWNER TYPE:	Private	CONTACT:	Nick Croxson 07795 665645		

- Immediate risk of further rapid deterioration or loss of fabric; no
- B Immediate risk of further rapid deterioration or loss of fabric; solution agreed but not yet implemented.

 C Slow decay; no solution agreed.

- D Slow decay; solution agreed but not yet implemented.

 E Under repair or in fair to good repair, but no user identified; or under threat of vacancy with no obvious new user (applicable only to buildings capable of beneficial use) use).

Repair scheme in progress and (where applicable) end use or user identified; or functionally redundant buildings with new use agreed but not yet implemented.

NOTE Last year's priority category is shown in brackets (otherwise, New Entry is noted).

ABBREVIATIONS

SITE NAME:	Lynchets at Southmill Hill, Amesbury				
DESIGNATION:	Scheduled Monument	LIST ENTRY NUMBER:	1015220		
CONDITION:	Generally unsatisfactory with major localised problems	TREND:	Declining		
PRINCIPAL VULNERABILITY:	Scrub/tree growth	NEW ENTRY?:	No		
OWNER TYPE:	Private	CONTACT:	Nick Croxson 07795 665645		
SITE NAME:	Part of Stonehenge Avenue and two adjacent round barrows, Amesbury				
DESIGNATION:	Scheduled Monument, LB grade II, part in CA, WHS	LIST ENTRY NUMBER:	1010140		
CONDITION:	Generally unsatisfactory with major localised problems	TREND:	Declining		
PRINCIPAL VULNERABILITY:	Arable ploughing	NEW ENTRY?:	No		
OWNER TYPE:	Mixed, multiple owners	CONTACT:	Nick Croxson 07795 665645		
SITE NAME:	Three bell barrows 300 metres north east of New	Barn, Earl's Farm [Down, Amesbury		
DESIGNATION:	Scheduled Monument	LIST ENTRY NUMBER:	1009572		
CONDITION:	Generally unsatisfactory with major localised problems	TREND:	Declining		
PRINCIPAL VULNERABILITY:	Arable clipping	NEW ENTRY?:	No		
OWNER TYPE:	Educational (state sector)	CONTACT:	Nick Croxson 07795 665645		
SITE NAME:	Three bowl barrows 220 metres west of Vespasian's Camp, Amesbury				
DESIGNATION:	Scheduled Monument, WHS	LIST ENTRY NUMBER:	1012132		
CONDITION:	Extensive significant problems	TREND:	Declining		
PRINCIPAL VULNERABILITY:	Arable ploughing	NEW ENTRY?:	No		
OWNER TYPE:	Private	CONTACT:	Nick Croxson 07795 665645		
SITE NAME:	Linear boundary earthwork 250 metres west of Sto	ockport, Amesbury	/ Idmiston		
designation:	Scheduled Monument	LIST ENTRY NUMBER:	1015689		
CONDITION:	Extensive significant problems	TREND:	Unknown		
PRINCIPAL VULNERABILITY:	Arable ploughing	NEW ENTRY?:	No		
OWNER TYPE:	Private	CONTACT:	Nick Croxson 07795 665645		
SITE NAME:	Bowl barrow forming part of the Normanton Dow	n round barrow ce	emetery, Amesbury / Wilsford cum Lake		
Designation:	Scheduled Monument, WHS	LIST ENTRY NUMBER:	1009616		
CONDITION:	Generally satisfactory but with significant localised problems	TREND:	Declining		
PRINCIPAL VULNERABILITY:	Arable clipping	NEW ENTRY?:	No		
OWNER TYPE:	Private	CONTACT:	Nick Croxson 07795 665645		
SITE NAME:	Beckhampton round barrow cemetery 150 metres	north east of the "	Waggon and Horses', Avebury		
DESIGNATION:	Scheduled Monument, WHS	LIST ENTRY NUMBER:	1008221		
CONDITION:	Generally satisfactory but with significant localised problems	TREND:	Declining		
PRINCIPAL VULNERABILITY:	Animal burrowing - extensive	NEW ENTRY?:	No		
OWNER TYPE:	Mixed, multiple owners	CONTACT:	Nick Croxson 07795 665645		

- Immediate risk of further rapid deterioration or loss of fabric; no
- B Immediate risk of further rapid deterioration or loss of fabric; solution agreed but not yet implemented.

 C Slow decay; no solution agreed.

- D Slow decay; solution agreed but not yet implemented.

 E Under repair or in fair to good repair, but no user identified; or under threat of vacancy with no obvious new user (applicable only to buildings capable of beneficial use) use).

Repair scheme in progress and (where applicable) end use or user identified; or functionally redundant buildings with new use agreed but not yet implemented.

NOTE Last year's priority category is shown in brackets (otherwise, New Entry is noted).

ABBREVIATIONS

SITE NAME:	Earthwork enclosure 950 metres SSE of Manor Fai	rm, Avebury	
DESIGNATION:	Scheduled Monument, WHS	LIST ENTRY NUMBER:	1014031
CONDITION:	Extensive significant problems	TREND:	Declining
PRINCIPAL VULNERABILITY:	Arable ploughing	NEW ENTRY?:	No
OWNER TYPE:	Charity (heritage)	CONTACT:	Nick Croxson 07795 665645
SITE NAME:	Pair of round barrows 200 metres SSE of Windmil Avebury	I Hill: part of the W	/indmill Hill round barrow cemetery.,
DESIGNATION:	Scheduled Monument, WHS	LIST ENTRY NUMBER:	1008447
CONDITION:	Generally satisfactory but with significant localised problems	TREND:	Declining
PRINCIPAL VULNERABILITY:	Animal burrowing - Badger - moderate	NEW ENTRY?:	No
OWNER TYPE:	Private	CONTACT:	Nick Croxson 07795 665645
ITE NAME:	Pair of round barrows 400 metres west of the Ridgon Avebury Down, Avebury	geway, forming part	t of a round barrow cemetery situate
DESIGNATION:	Scheduled Monument, WHS	LIST ENTRY NUMBER:	1008075
CONDITION:	Extensive significant problems	TREND:	Declining
PRINCIPAL VULNERABILITY:	Animal burrowing - extensive	NEW ENTRY?:	No
OWNER TYPE:	Charity (heritage)	CONTACT:	Nick Croxson 07795 665645
SITE NAME:	Pair of round barrows forming part of the Bronze Age round barrow cemetery 400 metres north east o West Kennett Farm, Avebury		
DESIGNATION:	Scheduled Monument, WHS	LIST ENTRY NUMBER:	1008101
CONDITION:	Extensive significant problems	TREND:	Declining
PRINCIPAL VULNERABILITY:	Arable ploughing	NEW ENTRY?:	No
OWNER TYPE:	Charity (heritage)	CONTACT:	Nick Croxson 07795 665645
SITE NAME:	Remains of 'Falkner's Circle', a Neolithic stone circ	le 180 metres east	of the West Kennet Avenue, Avebur
DESIGNATION:	Scheduled Monument, WHS	LIST ENTRY NUMBER:	1008109
CONDITION:	Extensive significant problems	TREND:	Declining
PRINCIPAL VULNERABILITY:	Arable ploughing	NEW ENTRY?:	No
OWNER TYPE:	Charity (heritage)	CONTACT:	Nick Croxson 07795 665645
SITE NAME:	Round barrow cemetery 400 metres south of Ave	bury henge monum	ent on Waden Hill, Avebury
DESIGNATION:	Scheduled Monument, WHS	LIST ENTRY NUMBER:	1008216
CONDITION:	Generally unsatisfactory with major localised problems	TREND:	Declining
PRINCIPAL VULNERABILITY:	Arable ploughing	NEW ENTRY?:	No
OWNER TYPE:	Charity (heritage)	CONTACT:	Nick Croxson 07795 665645
ITE NAME:	West Kennet Avenue and an earthwork bank east	of West Kennett F	arm, Avebury
DESIGNATION:	Scheduled Monument, LB grade II, 2 CAs, WHS	LIST ENTRY NUMBER:	1015547
CONDITION:	Generally satisfactory but with significant localised problems	TREND:	Declining
PRINCIPAL VULNERABILITY:	Vehicle damage/erosion - extensive	NEW ENTRY?:	No
	NAC 1 1 1 1	CONTACT	NI: 1 C 0770F ((F(4F
OWNER TYPE:	Mixed, multiple owners	CONTACT:	Nick Croxson 07795 665645

Immediate risk of further rapid deterioration or loss of fabric; no

B Immediate risk of further rapid deterioration or loss of fabric; solution agreed but not yet implemented.

C Slow decay; no solution agreed.

D Slow decay; solution agreed but not yet implemented.

E Under repair or in fair to good repair, but no user identified; or under threat of vacancy with no obvious new user (applicable only to buildings capable of beneficial use) use).

Repair scheme in progress and (where applicable) end use or user identified; or functionally redundant buildings with new use agreed but not yet implemented.

NOTE Last year's priority category is shown in brackets (otherwise, New Entry is noted).

ABBREVIATIONS

SITE NAME:	West Kennett Farm palisaded enclosures, Avebury	/ / East Kennett			
DESIGNATION:	Scheduled Monument, 2 LBs, part in CA, WHS	LIST ENTRY NUMBER:	1015157		
CONDITION:	Extensive significant problems	TREND:	Declining		
PRINCIPAL VULNERABILITY:	Arable ploughing	NEW ENTRY?:	No		
OWNER TYPE:	Mixed, multiple owners	CONTACT:	Nick Croxson 07795 665645		
SITE NAME:	A causewayed enclosure, the core of a round barrow cemetery, part of a prehistoric field system and an associated mortuary enclosure on Windmill Hill, Avebury / Winterbourne Monkton				
DESIGNATION:	Scheduled Monument, WHS	LIST ENTRY NUMBER:	1008446		
CONDITION:	Generally satisfactory but with significant localised problems	TREND:	Declining		
PRINCIPAL VULNERABILITY:	Animal burrowing - Badger - moderate	NEW ENTRY?:	No		
OWNER TYPE:	Charity (heritage)	CONTACT:	Nick Croxson 07795 665645		
SITE NAME:	Grovely Castle and earthworks north of Grovely Langford	Wood, Barford St. 1	Martin / Great Wishford / Steeple		
DESIGNATION:	Scheduled Monument	LIST ENTRY NUMBER:	1005604		
CONDITION:	Generally unsatisfactory with major localised problems	TREND:	Unknown		
PRINCIPAL VULNERABILITY:	Arable ploughing	NEW ENTRY?:	No		
OWNER TYPE:	Private	CONTACT:	Nick Croxson 07795 665645		
SITE NAME:	Bowl barrow 300 metres east of Furze Knoll, Bish	ops Cannings			
DESIGNATION:	Scheduled Monument	LIST ENTRY NUMBER:	1013068		
CONDITION:	Extensive significant problems	TREND:	Unknown		
PRINCIPAL VULNERABILITY:	Arable ploughing	NEW ENTRY?:	No		
OWNER TYPE:	Crown	CONTACT:	Nick Croxson 07795 665645		
SITE NAME:	Bowl barrow 550 metres north east of Baltic Farm	n, Bishops Cannings			
DESIGNATION:	Scheduled Monument	LIST ENTRY NUMBER:	1012629		
CONDITION:	Extensive significant problems	TREND:	Unknown		
PRINCIPAL VULNERABILITY:	Arable ploughing	NEW ENTRY?:	No		
OWNER TYPE:	Crown	CONTACT:	Nick Croxson 07795 665645		
SITE NAME:	Bowl barrow 950 metres SSW of Beckhampton Pl Horton Down, Bishops Cannings	antation, forming pa	art of a round barrow cemetery on		
DESIGNATION:	Scheduled Monument	LIST ENTRY NUMBER:	1012983		
CONDITION:	Extensive significant problems	TREND:	Unknown		
PRINCIPAL VULNERABILITY:	Arable ploughing	NEW ENTRY?:	No		
OWNER TYPE:	Crown	CONTACT:	Nick Croxson 07795 665645		
SITE NAME:	Bowl barrow situated 500 metres SSW of Shepher	rds' Shore, Bishops	Cannings		
DESIGNATION:	Scheduled Monument, RB	LIST ENTRY NUMBER:	1013756		
CONDITION:	Extensive significant problems	TREND:	Unknown		
PRINCIPAL VULNERABILITY:	Arable ploughing	NEW ENTRY?:	No		
OWNER TYPE:	Crown	CONTACT:	Nick Croxson 07795 665645		

- Immediate risk of further rapid deterioration or loss of fabric; no
- B Immediate risk of further rapid deterioration or loss of fabric; solution agreed but not yet implemented.

 C Slow decay; no solution agreed.

- D Slow decay; solution agreed but not yet implemented.

 E Under repair or in fair to good repair, but no user identified; or under threat of vacancy with no obvious new user (applicable only to buildings capable of beneficial use) use).

Repair scheme in progress and (where applicable) end use or user identified; or functionally redundant buildings with new use agreed but not yet implemented.

NOTE Last year's priority category is shown in brackets (otherwise, New Entry is noted).

ABBREVIATIONS

SITE NAME:	Enclosed Iron Age farmstead 450 metres south of	Down Barn on Bish	nop's Cannings Down, Bishops Cannin
DESIGNATION:	Scheduled Monument	LIST ENTRY NUMBER:	1013230
CONDITION:	Extensive significant problems	TREND:	Unknown
PRINCIPAL VULNERABILITY:	Arable ploughing	NEW ENTRY?:	No
OWNER TYPE:	Crown	CONTACT:	Nick Croxson 07795 665645
SITE NAME:	Four bowl barrows forming part of a cemetery 27 Cannings	0 metres east of lor	ng barrow on Roughridge Hill, Bishops
DESIGNATION:	Scheduled Monument	LIST ENTRY NUMBER:	1014027
CONDITION:	Extensive significant problems	TREND:	Unknown
PRINCIPAL VULNERABILITY:	Arable ploughing	NEW ENTRY?:	No
OWNER TYPE:	Crown	CONTACT:	Nick Croxson 07795 665645
SITE NAME:	Group of three bowl barrows 250 metres north e	east of Shepherds' Sh	nore, Bishops Cannings
DESIGNATION:	Scheduled Monument	LIST ENTRY NUMBER:	1013232
CONDITION:	Extensive significant problems	TREND:	Unknown
PRINCIPAL VULNERABILITY:	Arable ploughing	NEW ENTRY?:	No
OWNER TYPE:	Crown	CONTACT:	Nick Croxson 07795 665645
SITE NAME:	Kitchen Barrow: a long barrow on Kitchen Barrov	w Hill, Bishops Cann	ings
DESIGNATION:	Scheduled Monument	LIST ENTRY NUMBER:	1012519
CONDITION:	Generally unsatisfactory with major localised problems	TREND:	Declining
PRINCIPAL VULNERABILITY:	Animal burrowing - extensive	NEW ENTRY?:	No
OWNER TYPE:	Crown	CONTACT:	Nick Croxson 07795 665645
SITE NAME:	Long barrow 650 metres WSW of Shepherds' Sho	ore, Bishops Canning	gs
DESIGNATION:	Scheduled Monument, RB	LIST ENTRY NUMBER:	1014030
CONDITION:	Extensive significant problems	TREND:	Unknown
PRINCIPAL VULNERABILITY:	Arable ploughing	NEW ENTRY?:	No
OWNER TYPE:	Crown	CONTACT:	Nick Croxson 07795 665645
SITE NAME:	Long barrow on Easton Down, Bishops Cannings		
DESIGNATION:	Scheduled Monument	LIST ENTRY NUMBER:	1013366
CONDITION:	Generally satisfactory but with significant localised problems	TREND:	Declining
PRINCIPAL VULNERABILITY:	Animal burrowing - extensive	NEW ENTRY?:	No
OWNER TYPE:	Crown	CONTACT:	Nick Croxson 07795 665645
SITE NAME:	Saucer barrow 600 metres west of Beckhampton	Buildings, Bishops C	annings
Designation:	Scheduled Monument	LIST ENTRY NUMBER:	1012193
CONDITION:	Extensive significant problems	TREND:	Unknown
PRINCIPAL VULNERABILITY:	Arable ploughing	NEW ENTRY?:	No
OWNER TYPE:	Crown	CONTACT:	Nick Croxson 07795 665645

- Immediate risk of further rapid deterioration or loss of fabric; no
- solution agreed. Immediate risk of further rapid deterioration or loss of fabric; solution agreed but not yet
- implemented.

 C Slow decay; no solution agreed.
- D Slow decay; solution agreed but not yet implemented.

 E Under repair or in fair to good repair, but no user identified; or under threat of vacancy with no obvious new user (applicable only to buildings capable of beneficial use) use).

Repair scheme in progress and (where applicable) end use or user identified; or functionally redundant buildings with new use agreed but not yet implemented.

NOTE Last year's priority category is shown in brackets (otherwise, New Entry is noted).

ABBREVIATIONS

SITE NAME:	Two saucer barrows and a pair of bowl barrows 750 metres SSW of Beckhampton Plantation, forming p of a round barrow cemetery on Horton Down, Bishops Cannings			
DESIGNATION:	Scheduled Monument	LIST ENTRY NUMBER:	1012982	
CONDITION:	Extensive significant problems	TREND:	Unknown	
PRINCIPAL VULNERABILITY:	Arable clipping	NEW ENTRY?:	No	
OWNER TYPE:	Crown	CONTACT:	Nick Croxson 07795 665645	
SITE NAME:	A henge, four Bronze Age barrows and part of a F Cannings / Avebury	Roman road 500 me	tres south west of Fox Covert, Bisho	
DESIGNATION:	Scheduled Monument	LIST ENTRY NUMBER:	1007491	
CONDITION:	Extensive significant problems	TREND:	Unknown	
PRINCIPAL VULNERABILITY:	Arable ploughing	NEW ENTRY?:	No	
OWNER TYPE:	Mixed, multiple owners	CONTACT:	Nick Croxson 07795 665645	
SITE NAME:	Bowl barrow 85 metres north of Bishopstrow Ho	use, Bishopstrow		
DESIGNATION:	Scheduled Monument, CA	LIST ENTRY NUMBER:	1019507	
CONDITION:	Generally unsatisfactory with major localised problems	TREND:	Declining	
PRINCIPAL VULNERABILITY:	Animal burrowing - extensive	NEW ENTRY?:	No	
OWNER TYPE:	Mixed, multiple owners	CONTACT:	Nick Croxson 07795 665645	
SITE NAME:	Motte and double ringwork east of Bishopstrow F	arm, Bishopstrow		
DESIGNATION:	Scheduled Monument	LIST ENTRY NUMBER:	1009891	
CONDITION:	Extensive significant problems	TREND:	Declining	
PRINCIPAL VULNERABILITY:	Arable ploughing	NEW ENTRY?:	No	
OWNER TYPE:	Government or agency	CONTACT:	Nick Croxson 07795 665645	
SITE NAME:	Corton long barrow, Boyton			
DESIGNATION:	Scheduled Monument	LIST ENTRY NUMBER:	1010518	
CONDITION:	Generally unsatisfactory with major localised problems	TREND:	Declining	
PRINCIPAL VULNERABILITY:	Scrub/tree growth	NEW ENTRY?:	No	
OWNER TYPE:	Commercial company	CONTACT:	Nick Croxson 07795 665645	
SITE NAME:	Long barrow 250 metres east of Boyton Field Barr	n, Boyton / Sherring	gton	
DESIGNATION:	Scheduled Monument	LIST ENTRY NUMBER:	1010520	
CONDITION:	Extensive significant problems	TREND:	Declining	
PRINCIPAL VULNERABILITY:	Arable clipping	NEW ENTRY?:	No	
OWNER TYPE:	Commercial company	CONTACT:	Nick Croxson 07795 665645	
ITE NAME:	Long barrow on Cold Kitchen Hill, Brixton Dever	ill		
DESIGNATION:	Scheduled Monument	LIST ENTRY NUMBER:	1010416	
CONDITION:	Generally satisfactory but with significant localised problems	TREND:	Declining	
PRINCIPAL VULNERABILITY:	Animal burrowing - moderate	NEW ENTRY?:	No	
OWNER TYPE:	Private	CONTACT:	Nick Croxson 07795 665645	

- Immediate risk of further rapid deterioration or loss of fabric; no
- solution agreed. Immediate risk of further rapid deterioration or loss of fabric; solution agreed but not yet
- implemented.

 C Slow decay; no solution agreed.
- D Slow decay; solution agreed but not yet implemented.

 E Under repair or in fair to good repair, but no user identified; or under threat of vacancy with no obvious new user (applicable only to buildings capable of beneficial use) use).

Repair scheme in progress and (where applicable) end use or user identified; or functionally redundant buildings with new use agreed but not yet implemented.

NOTE Last year's priority category is shown in brackets (otherwise, New Entry is noted).

ABBREVIATIONS

SITE NAME:	Knowle Hill round barrow, Broad Chalke		
DESIGNATION:	Scheduled Monument	LIST ENTRY NUMBER:	1003033
CONDITION:	Extensive significant problems	TREND:	Declining
PRINCIPAL VULNERABILITY:	Arable ploughing	NEW ENTRY?:	No
OWNER TYPE:	Private	CONTACT:	Nick Croxson 07795 665645
SITE NAME:	Round barrow 860 yards (786 metres) south eas	t of Knighton Hill Bu	ildings, Broad Chalke
DESIGNATION:	Scheduled Monument	LIST ENTRY NUMBER:	1004771
CONDITION:	Generally unsatisfactory with major localised problems	TREND:	Declining
PRINCIPAL VULNERABILITY:	Arable clipping	NEW ENTRY?:	No
OWNER TYPE:	Private	CONTACT:	Nick Croxson 07795 665645
SITE NAME:	Knighton Roman road (stretching from Reddish	Gore to reservoir), B	road Chalke / Bishopstone
DESIGNATION:	Scheduled Monument	LIST ENTRY NUMBER:	1003728
CONDITION:	Generally unsatisfactory with major localised problems	TREND:	Declining
PRINCIPAL VULNERABILITY:	Arable ploughing	NEW ENTRY?:	No
OWNER TYPE:	Private, multiple owners	CONTACT:	Nick Croxson 07795 665645
SITE NAME:	Bowl barrow: one of a group of round barrows	south of Bulford, Bulf	ord
DESIGNATION:	Scheduled Monument	LIST ENTRY NUMBER:	1009545
CONDITION:	Extensive significant problems	TREND:	Declining
PRINCIPAL VULNERABILITY:	Arable ploughing	NEW ENTRY?:	No
OWNER TYPE:	Government or agency	CONTACT:	Nick Croxson 07795 665645
SITE NAME:	Bowl barrow: one of a group of round barrows	south of Bulford, Bulf	ord
DESIGNATION:	Scheduled Monument	LIST ENTRY NUMBER:	1009602
CONDITION:	Extensive significant problems	TREND:	Declining
PRINCIPAL VULNERABILITY:	Arable ploughing	NEW ENTRY?:	No
OWNER TYPE:	Government or agency	CONTACT:	Nick Croxson 07795 665645
SITE NAME:	Bowl barrow: one of a group of round barrows	south of Bulford, Bulf	ord
DESIGNATION:	Scheduled Monument	LIST ENTRY NUMBER:	1009604
CONDITION:	Extensive significant problems	TREND:	Declining
PRINCIPAL VULNERABILITY:	Arable ploughing	NEW ENTRY?:	No
OWNER TYPE:	Government or agency	CONTACT:	Nick Croxson 07795 665645
SITE NAME:	Bowl barrow: one of a group of round barrows	south of Bulford, Bulf	ord
DESIGNATION:	Scheduled Monument	LIST ENTRY NUMBER:	1009564
CONDITION:	Generally unsatisfactory with major localised problems	TREND:	Declining
PRINCIPAL VULNERABILITY:	Arable ploughing	NEW ENTRY?:	No
OWNER TYPE:	Government or agency	CONTACT:	Nick Croxson 07795 665645

- Immediate risk of further rapid deterioration or loss of fabric; no
- B Immediate risk of further rapid deterioration or loss of fabric; solution agreed but not yet implemented.

 C Slow decay; no solution agreed.

- D Slow decay; solution agreed but not yet implemented.

 E Under repair or in fair to good repair, but no user identified; or under threat of vacancy with no obvious new user (applicable only to buildings capable of beneficial use) use).

Repair scheme in progress and (where applicable) end use or user identified; or functionally redundant buildings with new use agreed but not yet implemented.

NOTE Last year's priority category is shown in brackets (otherwise, New Entry is noted).

ABBREVIATIONS

SITE NAME:	Bowl barrow: one of a group of round barrows so	uth of Bulford, Bulf	ord
DESIGNATION:	Scheduled Monument	LIST ENTRY NUMBER:	1009605
CONDITION:	Generally unsatisfactory with major localised problems	TREND:	Declining
PRINCIPAL VULNERABILITY:	Arable ploughing	NEW ENTRY?:	No
OWNER TYPE:	Government or agency	CONTACT:	Nick Croxson 07795 665645
SITE NAME:	Grovely Ditch, Burcombe Without / Great Wishfo	ord / Wilton / Barfo	rd St. Martin
DESIGNATION:	Scheduled Monument	LIST ENTRY NUMBER:	1005584
CONDITION:	Generally unsatisfactory with major localised problems	TREND:	Unknown
PRINCIPAL VULNERABILITY:	Arable ploughing	NEW ENTRY?:	No
OWNER TYPE:	Charity (heritage)	CONTACT:	Nick Croxson 07795 665645
SITE NAME:	Long barrow 240 metres south west of Green Bar	row Farm, Castle C	Combe
DESIGNATION:	Scheduled Monument	LIST ENTRY NUMBER:	1018419
CONDITION:	Extensive significant problems	TREND:	Declining
PRINCIPAL VULNERABILITY:	Arable ploughing	NEW ENTRY?:	No
OWNER TYPE:	Private	CONTACT:	Nick Croxson 07795 665645
SITE NAME:	Motte and bailey castle 600 metres north of Castle	e Combe, Castle Co	ombe
DESIGNATION:	Scheduled Monument, CA	LIST ENTRY NUMBER:	1009580
CONDITION:	Generally unsatisfactory with major localised problems	TREND:	Declining
PRINCIPAL VULNERABILITY:	Scrub/tree growth	NEW ENTRY?:	No
OWNER TYPE:	Private, multiple owners	CONTACT:	Nick Croxson 07795 665645
SITE NAME:	Bowl barrow 350 metres north east of White Hor	rse Plantation, Cher	hill
DESIGNATION:	Scheduled Monument	LIST ENTRY NUMBER:	1010134
CONDITION:	Generally unsatisfactory with major localised problems	TREND:	Declining
PRINCIPAL VULNERABILITY:	Arable clipping	NEW ENTRY?:	No
OWNER TYPE:	Private	CONTACT:	Nick Croxson 07795 665645
SITE NAME:	Bowl barrow 700 metres south east of Field Barn,	Chicklade	
DESIGNATION:	Scheduled Monument	LIST ENTRY NUMBER:	1015937
CONDITION:	Extensive significant problems	TREND:	Declining
PRINCIPAL VULNERABILITY:	Arable ploughing	NEW ENTRY?:	No
OWNER TYPE:	Commercial company	CONTACT:	Nick Croxson 07795 665645
SITE NAME:	Moated site and fishponds south east of Rowden F	arm, Chippenham	
DESIGNATION:	Scheduled Monument, CA	LIST ENTRY NUMBER:	1013876
CONDITION:	Generally satisfactory but with significant localised problems	TREND:	Declining
PRINCIPAL VULNERABILITY:	Plant growth	NEW ENTRY?:	No
OWNER TYPE:	Private	CONTACT:	Nick Croxson 07795 665645

- Immediate risk of further rapid deterioration or loss of fabric; no
- solution agreed. Immediate risk of further rapid deterioration or loss of fabric; solution agreed but not yet
- implemented.

 C Slow decay; no solution agreed.
- D Slow decay; solution agreed but not yet implemented.

 E Under repair or in fair to good repair, but no user identified; or under threat of vacancy with no obvious new user (applicable only to buildings capable of beneficial use) use).

Repair scheme in progress and (where applicable) end use or user identified; or functionally redundant buildings with new use agreed but not yet implemented.

NOTE Last year's priority category is shown in brackets (otherwise, New Entry is noted).

ABBREVIATIONS

SITE NAME:	Three bowl barrows in Colerne Park, 450 metres n	orth of Keeper's C	Cottage, Colerne
DESIGNATION:	Scheduled Monument	LIST ENTRY NUMBER:	1010758
CONDITION:	Generally unsatisfactory with major localised problems	TREND:	Unknown
PRINCIPAL VULNERABILITY:	Arable clipping	NEW ENTRY?:	No
OWNER TYPE:	Private	CONTACT:	Nick Croxson 07795 665645
SITE NAME:	Crowdown Clump earthwork (Godsbury), Collingbourne Kingston / Burbage		
DESIGNATION:	Scheduled Monument	LIST ENTRY NUMBER:	1004759
CONDITION:	Generally unsatisfactory with major localised problems	TREND:	Declining
PRINCIPAL VULNERABILITY:	Arable clipping	NEW ENTRY?:	No
OWNER TYPE:	Private	CONTACT:	Nick Croxson 07795 665645
SITE NAME:	Bowl barrow on Little Toyd Down, 650 metres sou	th west of Grims	Lodge Farm, Coombe Bissett
DESIGNATION:	Scheduled Monument	LIST ENTRY NUMBER:	1015704
CONDITION:	Extensive significant problems	TREND:	Declining
PRINCIPAL VULNERABILITY:	Arable ploughing	NEW ENTRY?:	No
OWNER TYPE:	Private	CONTACT:	Nick Croxson 07795 665645
SITE NAME:	Devizes Castle, Devizes		
DESIGNATION:	Scheduled Monument and Listed Building grade II, 3 LBs, part in CA	LIST ENTRY NUMBER:	1021375 and 1249362
CONDITION:	Extensive significant problems	TREND:	Stable
PRINCIPAL VULNERABILITY:	Collapse	NEW ENTRY?:	No
OWNER TYPE:	Private, multiple owners	CONTACT:	Nick Croxson 07795 665645
SITE NAME:	Berwick Coombe ditch, Donhead St. Andrew / Ber	wick St. John	
DESIGNATION:	Scheduled Monument	LIST ENTRY NUMBER:	1005587
CONDITION:	Generally satisfactory but with significant localised problems	TREND:	Declining
PRINCIPAL VULNERABILITY:	Arable clipping	NEW ENTRY?:	No
OWNER TYPE:	Private, multiple owners	CONTACT:	Nick Croxson 07795 665645
SITE NAME:	Long barrow on Ashmore Down, 775 metres north	of Ashgrove Cott	ages, Donhead St. Mary
DESIGNATION:	Scheduled Monument	LIST ENTRY NUMBER:	1015938
CONDITION:	Generally unsatisfactory with major localised problems	TREND:	Declining
PRINCIPAL VULNERABILITY:	Animal burrowing - extensive	NEW ENTRY?:	No
OWNER TYPE:	Mixed, multiple owners	CONTACT:	Nick Croxson 07795 665645
SITE NAME:	Ogbury camp, Durnford		
DESIGNATION:	Scheduled Monument	LIST ENTRY NUMBER:	1005677
CONDITION:	Generally satisfactory but with significant localised problems	TREND:	Improving
PRINCIPAL VULNERABILITY:	Arable ploughing	NEW ENTRY?:	No
OWNER TYPE:	Private	CONTACT:	Nick Croxson 07795 665645

- Immediate risk of further rapid deterioration or loss of fabric; no
- solution agreed. Immediate risk of further rapid deterioration or loss of fabric; solution agreed but not yet
- implemented.

 C Slow decay; no solution agreed.
- D Slow decay; solution agreed but not yet implemented.

 E Under repair or in fair to good repair, but no user identified; or under threat of vacancy with no obvious new user (applicable only to buildings capable of beneficial use) use).

Repair scheme in progress and (where applicable) end use or user identified; or functionally redundant buildings with new use agreed but not yet implemented.

NOTE Last year's priority category is shown in brackets (otherwise, New Entry is noted).

ABBREVIATIONS

SITE NAME:	Nine bowl barrows, two disc barrows and two sau cemetery on Durrington Down, Durrington	icer barrows formi	ng the majority of a round barrow
DESIGNATION:	Scheduled Monument, WHS	LIST ENTRY NUMBER:	1008943
CONDITION:	Generally satisfactory but with significant localised problems	TREND:	Declining
PRINCIPAL VULNERABILITY:	Animal burrowing - extensive	NEW ENTRY?:	No
OWNER TYPE:	Government or agency	CONTACT:	Nick Croxson 07795 665645
SITE NAME:	Nine round barrows forming a round barrow cem Durrington	etery 400 metres n	orth of the eastern end of The Cursu
designation:	Scheduled Monument, WHS	LIST ENTRY NUMBER:	1009067
CONDITION:	Generally satisfactory but with significant localised problems	TREND:	Improving
PRINCIPAL VULNERABILITY:	Animal burrowing - extensive	NEW ENTRY?:	No
OWNER TYPE:	Government or agency	CONTACT:	Nick Croxson 07795 665645
SITE NAME:	East Kennett long barrow, 600 metres south of East	st Kennett church,	East Kennett
DESIGNATION:	Scheduled Monument, WHS	LIST ENTRY NUMBER:	1012323
CONDITION:	Generally unsatisfactory with major localised problems	TREND:	Declining
PRINCIPAL VULNERABILITY:	Animal burrowing - extensive	NEW ENTRY?:	No
OWNER TYPE:	Private	CONTACT:	Nick Croxson 07795 665645
SITE NAME:	Edington Priory (site of), Edington		
DESIGNATION:	Scheduled Monument, LB grade I, CA	LIST ENTRY NUMBER:	1004709
CONDITION:	Generally satisfactory but with significant localised problems	TREND:	Stable
PRINCIPAL VULNERABILITY:	Collapse	NEW ENTRY?:	No
OWNER TYPE:	Private, multiple owners	CONTACT:	Nick Croxson 07795 665645
SITE NAME:	Long barrow, Tinhead Hill, Edington		
DESIGNATION:	Scheduled Monument	LIST ENTRY NUMBER:	1009783
CONDITION:	Generally unsatisfactory with major localised problems	TREND:	Declining
PRINCIPAL VULNERABILITY:	Animal burrowing - Badger - extensive	NEW ENTRY?:	No
OWNER TYPE:	Government or agency	CONTACT:	Nick Croxson 07795 665645
SITE NAME:	Bowl barrow 340 metres east of Holly Bush Farm,	Grittleton	
DESIGNATION:	Scheduled Monument	LIST ENTRY NUMBER:	1018418
CONDITION:	Extensive significant problems	TREND:	Unknown
PRINCIPAL VULNERABILITY:	Arable ploughing	NEW ENTRY?:	No
OWNER TYPE:	Private	CONTACT:	Nick Croxson 07795 665645
SITE NAME:	Bell barrow, three bowl barrows and gas testing tr	enches on Idmistor	n Down, Idmiston
DESIGNATION:	Scheduled Monument	LIST ENTRY NUMBER:	1014818
CONDITION:	Generally unsatisfactory with major localised problems	TREND:	Declining
PRINCIPAL VULNERABILITY:	Animal burrowing - extensive	NEW ENTRY?:	No
OWNER TYPE:	Government or agency	CONTACT:	Nick Croxson 07795 665645

- Immediate risk of further rapid deterioration or loss of fabric; no
- B Immediate risk of further rapid deterioration or loss of fabric; solution agreed but not yet implemented.

 C Slow decay; no solution agreed.

- D Slow decay; solution agreed but not yet implemented.

 E Under repair or in fair to good repair, but no user identified; or under threat of vacancy with no obvious new user (applicable only to buildings capable of beneficial use) use).

Repair scheme in progress and (where applicable) end use or user identified; or functionally redundant buildings with new use agreed but not yet implemented.

NOTE Last year's priority category is shown in brackets (otherwise, New Entry is noted).

ABBREVIATIONS

SITE NAME:	Bronze Age enclosure and two bowl barrows 52 Down, Idmiston	0 metres north east	of Moll Harris's Clump on Idmiston
DESIGNATION:	Scheduled Monument	LIST ENTRY NUMBER:	1014819
CONDITION:	Generally unsatisfactory with major localised problems	TREND:	Declining
PRINCIPAL VULNERABILITY:	Animal burrowing - extensive	NEW ENTRY?:	No
OWNER TYPE:	Government or agency	CONTACT:	Nick Croxson 07795 665645
SITE NAME:	Saucer barrow 400 metres north east of the spo Idmiston Down, Idmiston	rts ground: one of a g	group of round barrows north west
DESIGNATION:	Scheduled Monument	LIST ENTRY NUMBER:	1013970
CONDITION:	Generally unsatisfactory with major localised problems	TREND:	Declining
PRINCIPAL VULNERABILITY:	Animal burrowing - extensive	NEW ENTRY?:	No
OWNER TYPE:	Government or agency	CONTACT:	Nick Croxson 07795 665645
SITE NAME:	Two disc barrows and two bowl barrows 900 m	etres north of Moll H	Harris's Clump on Idmiston Down,
DESIGNATION:	Scheduled Monument	LIST ENTRY NUMBER:	1015557
CONDITION:	Generally unsatisfactory with major localised problems	TREND:	Declining
PRINCIPAL VULNERABILITY:	Animal burrowing - extensive	NEW ENTRY?:	No
OWNER TYPE:	Government or agency	CONTACT:	Nick Croxson 07795 665645
SITE NAME:	Bowl barrow on Keysley Down, 250 metres west of the A350 Warminster-Shaftesbury Road, Kingston Deverill		
DESIGNATION:	Scheduled Monument	LIST ENTRY NUMBER:	1013877
CONDITION:	Generally unsatisfactory with major localised problems	TREND:	Declining
PRINCIPAL VULNERABILITY:	Animal burrowing - extensive	NEW ENTRY?:	No
OWNER TYPE:	Private	CONTACT:	Nick Croxson 07795 665645
SITE NAME:	Settlement west of Latton, Latton		
DESIGNATION:	Scheduled Monument	LIST ENTRY NUMBER:	1004689
CONDITION:	Extensive significant problems	TREND:	Declining
PRINCIPAL VULNERABILITY:	Mineral extraction/related subsidence	NEW ENTRY?:	No
OWNER TYPE:	Commercial company	CONTACT:	Nick Croxson 07795 665645
SITE NAME:	Medieval pottery kilns, Milford Farm, Laverstock		
DESIGNATION:	Scheduled Monument	LIST ENTRY NUMBER:	1003252
CONDITION:	Extensive significant problems	TREND:	Unknown
PRINCIPAL VULNERABILITY:	Arable ploughing	NEW ENTRY?:	No
OWNER TYPE:	Mixed, multiple owners	CONTACT:	Nick Croxson 07795 665645
SITE NAME:	Bell barrow on Rook Hill, 200 metres west of Pertwood Wood, Longbridge Deverill		
DESIGNATION:	Scheduled Monument	LIST ENTRY NUMBER:	1010470
CONDITION:	Generally unsatisfactory with major localised problems	TREND:	Unknown
PRINCIPAL VULNERABILITY:	Arable clipping	NEW ENTRY?:	No

- Immediate risk of further rapid deterioration or loss of fabric; no
- solution agreed.
 Immediate risk of further rapid deterioration or loss of fabric; solution agreed but not yet
- implemented.

 C Slow decay; no solution agreed.
- D Slow decay; solution agreed but not yet implemented.

 E Under repair or in fair to good repair, but no user identified; or under threat of vacancy with no obvious new user (applicable only to buildings capable of beneficial use) use).

Repair scheme in progress and (where applicable) end use or user identified; or functionally redundant buildings with new use agreed but not yet implemented.

NOTE Last year's priority category is shown in brackets (otherwise, New Entry is noted).

ABBREVIATIONS

Two saucer barrows 775 metres south east of Rodmander Farm, Maiden Bradley with Yamfield Designations Scheduled Monument SET INTEXT NUMBER 1017697 1017697 1017697 1017697 1017697 1017697 1017697 1017697 1017697 1017697 1017697 1017697 1017697 1017697 1017697 1017697 1017697 1017697 1017697 1017697 1017697 1017697 1017697 1017697 1017697 1017697 1017697 1017697 1017697 1017697 1017697 1017697 1017697 1017697 1017697 1017697 1017697 1017697 1017697 1017697 1017697 1017697 1017697 1017697 1017697 1017697 1017697 1017697 1017697 1017697 101779 101779 101779 101779 101779 101779 101779 101779 101779 101779 101779 101779 101779 101779 101779 101779 101779 101779 101779 101779 101779 101779 101779 101779 101779 101779 101779 101779 101779 101779 101779 101779 101779 101779 101779 101779 101779 101779 101779 101779 101779 101779 101779 101779 101779 101779 101779 101779 101779 101779 101779 101779 101779 101779 101779 101779 101779 101779 101779 101779 101779 101779 101779 101779 101779 101779 101779 101779 101779 101779 101779 101779 101779 101779 101779 101779 101779 101779 101779 101779 101779 101779 101779 101779 101779 101779 101779 101779 101779 101779 101779 101779 101779 101779 101779 101779 101779 101779 101779 101779 101779 101779 101779 101779 101779 101779 101779 101779 101779 101779 101779 101779 101779 101779 101779 101779 101779 101779 101779 101779 101779 101779 101779 101779 101779 101779 101779 101779 101779 101779 101779 101779 101779 101779 101779 101779 101779 101779 101779 101779 101779 101779 101779 101779 101779 101779 101779 101779 101779 101779 101779 101779 101779 101779 101779 10177	HERITAGE AT RISK 2023 / SOL	JTH WEST / WILTSHIRE (UA)		
Extensive significant problems TREND: Unknown PRINCIPAL YULINEABULTY: Arable ploughing NEW DATACT: Nick Croxson 07795 665645 STENAME: Town defences, Malmesbury DERGINATION: Scheduled Monument, CA Generally unsatisfactory with major localised problems SRINCIPAL YULINEABULTY: No CONDITION: Scheduled Monument of Control of Contr	SITE NAME:	Two saucer barrows 775 metres south east of F	Rodmead Farm, Maide	n Bradley with Yarnfield
RENICIPAL VILLIERABILITY Arable ploughing NEW ENTRY: No OWNER TITYS: Commercial company CONTACT: Nick Croxson 07795 665645 STE NAME: Town defences, Malmesbury DESIGNATION: Scheduled Monument, CA LET ENTRY NUMBER: Declining PRENCIPAL VILLIERABILITY: Scrub/tree growth NEW ENTRY: No OWNER TITYS: Religious organisation CONTACT: Nick Croxson 07795 665645 STE NAME: Bowl barrow 190 metres north east of Burton Farm, Mere DESIGNATION: Scheduled Monument CONDITION: Generally unsatisfactory with major localised problems RENINCELL Bowl barrow 190 metres north east of Burton Farm, Mere DESIGNATION: Generally unsatisfactory with major localised problems RENINCELL Bowl barrow 190 metres north east of Burton Farm, Mere DESIGNATION: Generally unsatisfactory with major localised problems RENINCELL BOWL BARROW: No CONDITION: Generally unsatisfactory with major localised problems RENINCELL BARDOW: No CONTACT: Nick Croxson 07795 665645 NEW ENTRY: No CONNER TITE: No CONDITION: Extensive significant problems TEND: Stable RENICOLUL VILLE RENITY NUMBER: IOU 9830 NEW ENTRY: No CONNER TITE: No CONDITION: Extensive significant problems TEND: Stable RENICOLUL VILLE RENITY NUMBER: IOU 9835 NEW ENTRY: No CONDITION: Extensive significant problems TEND: Stable RENICOLUL VILL	DESIGNATION:	Scheduled Monument	LIST ENTRY NUMBER:	1017697
OWNER TITTE Commercial company CONTACT: Nick Croxson 07795 665645 STEENAME: Town defences, Malmesbury Scheduled Monument, CA Generally unsatisfactory with major localised problems RENINDAL VULNERMBULTY: Scrub/tree growth New INTEXT: No OWNER TITTE: Religious organisation CONTACT: Nick Croxson 07795 665645 STEENAME: Bowl barrow 190 metres north east of Burton Farm, Mere DESIGNATION: Scheduled Monument Generally unsatisfactory with major localised problems RENINDAL VULNERMBULTY: CONDITION: Generally unsatisfactory with major localised problems RENINDAL VULNERMBULTY: CONNETION: Generally unsatisfactory with major localised problems RENINDAL VULNERMBULTY: CONNETION: Generally unsatisfactory with major localised problems RENINDAL VULNERMBULTY: CONNETION: Generally unsatisfactory with major localised problems RENINDAL VULNERMBULTY: CONNETION: CONNETION: Generally unsatisfactory with major localised problems RENINDAL VULNERMBULTY: Arable clipping New FITTEY: No OWNER TITTE: Black Field Roman site, Mildenhall DESIGNATION: Scheduled Monument, part in CA UST ENTRY NUMBER: 1004726 CONDITION: Extensive significant problems TENDO CONTACT: Nick Croxson 07795 665645 STEENAME: ROMAN title and brick kiln site 1000 yards (900 metres) west of Tidling Converter, Minety DESIGNATION: CONDITION: Extensive significant problems TENDO Scheduled Monument UST ENTRY NUMBER: No OWNER TITTE: No OW	CONDITION:	Extensive significant problems	TREND:	Unknown
Town defences, Malmesbury DESIGNATION Scheduled Monument, CA Generally unsatisfactory with major localised problems PRINCIPAL WILNEARBUTY SCRUB/Tree growth Religious organisation CONTACT: Religious organisation Revents organisation CONTACT: Religious organisation CONTACT: Religious organisation Religious organisation CONTACT: Religious organisation Revents organisation Religious organist	PRINCIPAL VULNERABILITY:	Arable ploughing	NEW ENTRY?:	No
DESCRIATION Scheduled Monument, CA Generally unsatisfactory with major localised problems PRINCIPAL VULNERABILITY: SCRUB/Tree growth NEWENTRY: Religious organisation CONTACT: Nick Croxson 07795 665645 SITE NAME: Bowl barrow 190 metres north east of Burton Farm, Mere DESCRIATION Scheduled Monument LIST ENTRY NUMBER: 1017711 CONDITION: Generally unsatisfactory with major localised problems PRINCIPAL VULNERABILITY: Arable clipping Crown CONTACT: Nick Croxson 07795 665645 SITE NAME: Black Field Roman site, Midenhall DESCRIATION: Scheduled Monument, part in CA CONDITION: Extensive significant problems TREND: Declining PRINCIPAL VULNERABILITY: Arable ploughing NEW ENTRY: NO OWNER TYPE: Commercial company CONTACT: Nick Croxson 07795 665645 SITE NAME: Roman tile and brick kiln site 1000 yards (900 metres) west of Tidling Corner, Minety DESCRIATION: Scheduled Monument LIST ENTRY NUMBER: 1004702 CONDITION: Extensive significant problems TERND: Scheduled Monument LIST ENTRY NUMBER: 1004702 CONTACT: Nick Croxson 07795 665645 SITE NAME: Roman tile and brick kiln site 1000 yards (900 metres) west of Tidling Corner, Minety DESCRIATION: Scheduled Monument LIST ENTRY NUMBER: 1004702 CONDITION: Extensive significant problems TERND: Stable PRINCIPAL VULNERABILITY: Arable ploughing NEW ENTRY: No OWNER TYPE: Bowl barrow: one of a group of dispersed barrows South east of Norton Plantation, Norton Bavant DESCRIATION: Scheduled Monument LIST ENTRY NUMBER: 1009830 CONDITION: Extensive significant problems TERND: Stable PRINCIPAL VULNERABILITY: Arable ploughing NEW ENTRY: No OWNER TYPE: Government or agency CONTACT: Nick Croxson 07795 665645 SITE NAME: ROUND Bavant DESCRIATION: Scheduled Monument LIST ENTRY NUMBER: 1009830 CONTACT: Nick Croxson 07795 665645 STERNAME: ROUND Bavant DESCRIATION: Scheduled Monument LIST ENTRY NUMBER: 1009830 CONTACT: Nick Croxson 07795 665645	OWNER TYPE:	Commercial company	CONTACT:	Nick Croxson 07795 665645
Generally unsatisfactory with major localised problems RRINCIDAL VALNERABILITY: Scrub/tree growth Religious organisation CONTACT: Nick Crosson 07795 665645 SITE NAME: Bowl barrow 190 metres north east of Burton Farm, Mere DESIGNATION: Scheduled Monument CONDITION: Generally unsatisfactory with major localised problems RRINCIDE VALNERABILITY: Arable clipping CONTACT: Nick Crosson 07795 665645 SITE NAME: Black Field Roman site, Mildenhall DESIGNATION: Scheduled Monument, part in CA LIST ENTRY NUMBER: 1004726 CONTACT: Nick Crosson 07795 665645 SITE NAME: Black Field Roman site, Mildenhall DESIGNATION: Scheduled Monument, part in CA LIST ENTRY NUMBER: 1004726 CONTACT: Nick Crosson 07795 665645 SITE NAME: CONDITION: Part in CA LIST ENTRY NUMBER: 1004726 CONTACT: Nick Crosson 07795 665645 SITE NAME: CONDITION: Part in CA LIST ENTRY NUMBER: 1004726 CONTACT: Nick Crosson 07795 665645 SITE NAME: Roman tile and brick kiln site 1000 yards (900 metres) west of Tidling Corner, Minety DESIGNATION: Scheduled Monument LIST ENTRY NUMBER: 1004702 CONDITION: Extensive significant problems RRINCIPAL VALNERABILITY: Arable ploughing NEW ENTRY): No OWNER TYPE: No OWNER TYPE: No OWNER TYPE: No OWNER TYPE: No DESIGNATION: Scheduled Monument LIST ENTRY NUMBER: 1004702 STENAME: Bowl barrow: one of a group of dispersed barrows south east of Norton Plantation, Norton Bavant DESIGNATION: Scheduled Monument LIST ENTRY NUMBER: 1009830 CONTITION: Extensive significant problems RRINCIPAL VALNERABILITY: Arable ploughing NEW ENTRYP: No OWNER TYPE: NO	SITE NAME:	Town defences, Malmesbury		
PRINCIPAL VULNERABILITY: Scrub / tree growth NEW ENTRY: No COWNER TYPE: Religious organisation CONTACT: Nick Croxson 07795 665645 STE NAME: Bowl barrow 190 metres north east of Burton Farm, Mere DESIGNATION: Scheduled Monument LIST ENTRY NUMBER: 1017711 CONDITION: Generally unsatisfactory with major localised problems PRINCIPAL VULNERABILITY: Arable clipping NEW ENTRY: No CONTACT: Nick Croxson 07795 665645 STE NAME: Black Field Roman site, Mildenhall DESIGNATION: Scheduled Monument, part in CA LIST ENTRY NUMBER: 1004726 CONDITION: Extensive significant problems TREND: Declining PRINCIPAL VULNERABILITY: Arable ploughing NEW ENTRY: No CONTACT: Nick Croxson 07795 665645 STE NAME: Roman tile and brick kiln site 1000 yards (900 metres) west of Tidling Corner, Minety DESIGNATION: Scheduled Monument LIST ENTRY NUMBER: 1004702 CONDITION: Extensive significant problems TREND: Stable CONDITION: Extensive significant problems TREND: No CONTACT: Nick Croxson 07795 665645 STE NAME: Roman tile and brick kiln site 1000 yards (900 metres) west of Tidling Corner, Minety DESIGNATION: Scheduled Monument LIST ENTRY NUMBER: 1004702 CONDITION: Extensive significant problems TREND: Stable CONDITION: Extensive significant problems South east of Norton Plantation, Norton Bavant DESIGNATION: Scheduled Monument LIST ENTRY NUMBER: 1009830 CONNER TYPE: Bowl barrow: one of a group of dispersed barrows south east of Norton Plantation, Norton Bavant DESIGNATION: Scheduled Monument LIST ENTRY NUMBER: 1009830 CONNER TYPE: Government or agency CONTACT: Nick Croxson 07795 665645 STE NAME: Round barrow on the south side of Cotley Hill, Norton Bavant DESIGNATION: Scheduled Monument LIST ENTRY NUMBER: 1009835 CONDITION: Extensive significant problems TREND: Declining DESIGNATION: Scheduled Monument LIST ENTRY NUMBER: 1009835 STE NAME: Round barrow on the south side of Cotley Hill, Norton Bavant DESIGNATION: Scheduled Monument LIST ENTRY NUMBER: 1009835	DESIGNATION:	Scheduled Monument, CA	LIST ENTRY NUMBER:	1004681
OWNER TYPE Religious organisation CONTACT: Nick Croxson 07795 665645 SITE NAME Bowl barrow 190 metres north east of Burton Farm, Mere DESIGNATION: Scheduled Monument USTENTRY NUMBER 1017711 CONDITION: Generally unsatisfactory with major localised problems PRINCIPAL VULNERABILITY: Arable clipping NEW ENTRY: No OWNER TYPE Crown CONTACT: Nick Croxson 07795 665645 SITE NAME Black Field Roman site, Mildenhall DESIGNATION: Scheduled Monument, part in CA USTENTRY NUMBER 1004726 CONDITION: Extensive significant problems TREND: Declining PRINCIPAL VULNERABILITY: Arable ploughing NEW ENTRY: No OWNER TYPE: Commercial company CONTACT: Nick Croxson 07795 665645 SITE NAME Roman tile and brick kiln site 1000 yards (900 metres) west of Tidling Corner, Minety DESIGNATION: Scheduled Monument USTENTRY NUMBER 1004702 CONDITION: Extensive significant problems TREND: Stable PRINCIPAL VULNERABILITY: No OWNER TYPE: NO OW	CONDITION:		TREND:	Declining
Bowl barrow 190 metres north east of Burton Farm, Mere DESIGNATION: Scheduled Monument UST ENTRY NUMBER: 1017711 CONDITION: Generally unsatisfactory with major localised problems PRINCIPAL VULNERABILITY: Arable clipping NEW ENTRY: No OWNER TYPE: Crown CONTACT: Nick Croxson 07795 665645 SITE NAME: Black Field Roman site, Mildenhall DESIGNATION: Scheduled Monument, part in CA UST ENTRY NUMBER: 1004726 CONDITION: Extensive significant problems TREND: Declining PRINCIPAL VULNERABILITY: Arable ploughing NEW ENTRY: No OWNER TYPE: Commercial company CONTACT: Nick Croxson 07795 665645 SITE NAME: Roman tile and brick kiln site 1000 yards (900 metres) west of Tidling Corner, Minety DESIGNATION: Scheduled Monument UST ENTRY NUMBER: 1004702 CONDITION: Extensive significant problems TREND: Stable RRINCIPAL VULNERABILITY: Arable ploughing NEW ENTRY: No OWNER TYPE: Private CONTACT: Nick Croxson 07795 665645 SITE NAME: Roman tile and brick kiln site 1000 yards (900 metres) west of Tidling Corner, Minety DESIGNATION: Scheduled Monument UST ENTRY NUMBER: 1004702 CONDITION: Extensive significant problems TREND: Stable RRINCIPAL VULNERABILITY: No OWNER TYPE: Private CONTACT: Nick Croxson 07795 665645 SITE NAME: Bowl barrow: one of a group of dispersed barrows south east of Norton Plantation, Norton Bavant DESIGNATION: Scheduled Monument UST ENTRY NUMBER: 1009830 CONDITION: Extensive significant problems TREND: Nick Croxson 07795 665645 SITE NAME: Round barrow on the south side of Cotley Hill, Norton Bavant DESIGNATION: Scheduled Monument UST ENTRY NUMBER: 1009835 STE NAME: Round barrow on the south side of Cotley Hill, Norton Bavant DESIGNATION: Scheduled Monument UST ENTRY NUMBER: 1009835 Extensive significant problems TREND: Declining REW ENTRY: No	PRINCIPAL VULNERABILITY:	Scrub/tree growth	NEW ENTRY?:	No
DESIGNATION: Scheduled Monument UST ENTRY NUMBER: 1017711 CONDITION: Generally unsatisfactory with major localised problems PRINCIPAL VULNERABILITY: Arable clipping NEW ENTRY): No OWNER TYPE: Crown CONTACT: Nick Croxson 07795 665645 SITE NAME: Black Field Roman site, Mildenhall DESIGNATION: Scheduled Monument, part in CA UST ENTRY NUMBER: 1004726 CONDITION: Extensive significant problems TREND: Declining PRINCIPAL VULNERABILITY: Arable ploughing NEW ENTRY): No OWNER TYPE: Commercial company CONTACT: Nick Croxson 07795 665645 SITE NAME: Roman tile and brick kiln site 1000 yards (900 metres) west of Tidling Corner, Minety DESIGNATION: Scheduled Monument UST ENTRY NUMBER: 1004702 CONDITION: Extensive significant problems TREND: Stable PRINCIPAL VULNERABILITY: Arable ploughing NEW ENTRY): No OWNER TYPE: Private CONTACT: Nick Croxson 07795 665645 SITE NAME: Bowl barrow: one of a group of dispersed barrows south east of Norton Plantation, Norton Bavant DESIGNATION: Scheduled Monument UST ENTRY NUMBER: 1009830 CONDITION: Extensive significant problems TREND: Stable PRINCIPAL VULNERABILITY: Arable ploughing NEW ENTRY): No OWNER TYPE: Government or agency CONTACT: Nick Croxson 07795 665645 SITE NAME: Bowl barrow: one of a group of dispersed barrows south east of Norton Bavant DESIGNATION: Scheduled Monument UST ENTRY NUMBER: 1009830 CONDITION: Extensive significant problems TREND: Nick Croxson 07795 665645 SITE NAME: Round barrow on the south side of Cotley Hill, Norton Bavant DESIGNATION: Scheduled Monument UST ENTRY NUMBER: 1009835 SITE NAME: Round barrow on the south side of Cotley Hill, Norton Bavant DESIGNATION: Scheduled Monument UST ENTRY NUMBER: 1009835 SITE NAME: ROUND BAVE ENTRY: No DESIGNATION: Scheduled Monument UST ENTRY NUMBER: 1009835 SITE NAME: ROUND BAVE ENTRY: No DESIGNATION: Scheduled Monument UST ENTRY NUMBER: 1009835 SITE NAME: ROUND BAVE ENTRY NUMBER: 1009835	OWNER TYPE:	Religious organisation	CONTACT:	Nick Croxson 07795 665645
Generally unsatisfactory with major localised problems REND: Declining NEW ENTRY: No DOWNER TYPE: Crown CONTACT: Nick Croxson 07795 665645 RETENAME: Black Field Roman site, Mildenhall DESIGNATION: Scheduled Monument, part in CA LIST ENTRY NUMBER: 1004726 CONDITION: Extensive significant problems TREND: Declining REND: Declining REND: Declining NEW ENTRY: No DOWNER TYPE: No DOWNER TYPE: Commercial company CONTACT: Nick Croxson 07795 665645 RETENAME: Roman tile and brick kiln site 1000 yards (900 metres) west of Tidling Corner, Minety DESIGNATION: Scheduled Monument LIST ENTRY NUMBER: 1004702 DESIGNATION: Extensive significant problems TREND: Stable REND: Stable REND: Stable REND: Nick Croxson 07795 665645 RETENAME: Row Extensive significant problems TREND: Stable REND: Stable REND: Stable REND: Stable REND: Stable REND: Stable REND: No DOWNER TYPE: No REND: No DOWNER TYPE: NO DOWNE	SITE NAME:	Bowl barrow 190 metres north east of Burton F	arm, Mere	
PRINCIPAL VULNERABILITY: Arable clipping NEW ENTRY: No OWNER TYPE: Crown CONTACT: Nick Croxson 07795 665645 SITE NAME: Black Field Roman site, Mildenhall DESIGNATION: Scheduled Monument, part in CA LIST ENTRY NUMBER: 1004726 CONDITION: Extensive significant problems TREND: Declining PRINCIPAL VULNERABILITY: Arable ploughing NEW ENTRY!: No OWNER TYPE: Commercial company CONTACT: Nick Croxson 07795 665645 SITE NAME: Roman tile and brick kiln site 1000 yards (900 metres) west of Tidling Corner, Minety DESIGNATION: Scheduled Monument LIST ENTRY NUMBER: 1004702 CONDITION: Extensive significant problems TREND: Stable PRINCIPAL VULNERABILITY: Arable ploughing NEW ENTRY!: No OWNER TYPE: CONTACT: Nick Croxson 07795 665645 SITE NAME: Bowl barrow: one of a group of dispersed barrows south east of Norton Plantation, Norton Bavant DESIGNATION: Scheduled Monument LIST ENTRY NUMBER: 1009830 CONDITION: Extensive significant problems TREND: Stable PRINCIPAL VULNERABILITY: Arable ploughing NEW ENTRY!: No OWNER TYPE: Government or agency CONTACT: Nick Croxson 07795 665645 SITE NAME: Round barrow on the south side of Cotley Hill, Norton Bavant DESIGNATION: Scheduled Monument LIST ENTRY NUMBER: 1009835 GOVER TYPE: Round barrow on the south side of Cotley Hill, Norton Bavant DESIGNATION: Scheduled Monument LIST ENTRY NUMBER: 1009835 CONDITION: Extensive significant problems TREND: Declining PRINCIPAL VULNERABILITY: Arable ploughing NEW ENTRY!: No	DESIGNATION:	Scheduled Monument	LIST ENTRY NUMBER:	1017711
Crown Contact: Nick Croxson 07795 665645 SITE NAME: Black Field Roman site, Mildenhall DESIGNATION: Scheduled Monument, part in CA LIST ENTRY NUMBER: 1004726 CONDITION: Extensive significant problems TREND: Declining PRINCIPAL VULNERABILITY: Arable ploughing NEW ENTRYP: No OWNER TYPE: Commercial company Contact: Nick Croxson 07795 665645 SITE NAME: Roman tile and brick kiln site 1000 yards (900 metres) west of Tidling Corner, Minety DESIGNATION: Scheduled Monument LIST ENTRY NUMBER: 1004702 CONDITION: Extensive significant problems TREND: Stable PRINCIPAL VULNERABILITY: Arable ploughing NEW ENTRYP: No OWNER TYPE: Private CONTACT: Nick Croxson 07795 665645 SITE NAME: Bowl barrow: one of a group of dispersed barrows south east of Norton Plantation, Norton Bavant DESIGNATION: Scheduled Monument LIST ENTRY NUMBER: 1009830 CONDITION: Extensive significant problems TREND: Stable PRINCIPAL VULNERABILITY: Arable ploughing NEW ENTRYP: No CONDITION: Extensive significant problems TREND: Stable PRINCIPAL VULNERABILITY: Arable ploughing NEW ENTRYP: No CONDITION: Extensive significant problems TREND: Nick Croxson 07795 665645 SITE NAME: Round barrow on the south side of Cotley Hill, Norton Bavant DESIGNATION: Scheduled Monument LIST ENTRY NUMBER: 1009835 SITE NAME: Round barrow on the south side of Cotley Hill, Norton Bavant DESIGNATION: Scheduled Monument LIST ENTRY NUMBER: 1009835 SITE NAME: Round barrow on the south side of Cotley Hill, Norton Bavant DESIGNATION: Scheduled Monument LIST ENTRY NUMBER: 1009835 CONDITION: Extensive significant problems TREND: Declining PRINCIPAL VULNERABILITY: Arable ploughing NEW ENTRYP: No	CONDITION:		TREND:	Declining
Black Field Roman site, Mildenhall DESIGNATION: Scheduled Monument, part in CA UST ENTRY NUMBER: 1004726 CONDITION: Extensive significant problems TREND: Declining PRINCIPAL VULNERABILITY: Arable ploughing NEW ENTRY!: No OWNER TYPE: Commercial company CONTACT: Nick Croxson 07795 665645 SITE NAME: Roman tile and brick kiln site 1000 yards (900 metres) west of Tidling Corner, Minety DESIGNATION: Scheduled Monument UST ENTRY NUMBER: 1004702 CONDITION: Extensive significant problems TREND: Stable PRINCIPAL VULNERABILITY: Arable ploughing NEW ENTRY!: No OWNER TYPE: Private CONTACT: Nick Croxson 07795 665645 SITE NAME: Bowl barrow: one of a group of dispersed barrows south east of Norton Plantation, Norton Bavant DESIGNATION: Scheduled Monument UST ENTRY NUMBER: 1009830 CONDITION: Extensive significant problems TREND: Stable PRINCIPAL VULNERABILITY: Arable ploughing NEW ENTRY!: No OWNER TYPE: Government or agency CONTACT: Nick Croxson 07795 665645 SITE NAME: Round barrow on the south side of Cotley Hill, Norton Bavant DESIGNATION: Scheduled Monument UST ENTRY! NUMBER: 1009835 SITE NAME: Round barrow on the south side of Cotley Hill, Norton Bavant DESIGNATION: Scheduled Monument EXTENSIVE ROUNDERS SCHEDULED NORTON S	PRINCIPAL VULNERABILITY:	Arable clipping	NEW ENTRY?:	No
DESIGNATION: Scheduled Monument, part in CA LIST ENTRY NUMBER: 1004726 CONDITION: Extensive significant problems TREND: Declining PRINCIPAL VULNERABILITY: Arable ploughing NEW ENTRY?: No OWNER TYPE: Commercial company CONTACT: Nick Croxson 07795 665645 SITE NAME: Roman tile and brick kiln site 1000 yards (900 metres) west of Tidling Corner, Minety DESIGNATION: Scheduled Monument LIST ENTRY NUMBER: 1004702 CONDITION: Extensive significant problems TREND: Stable PRINCIPAL VULNERABILITY: Arable ploughing NEW ENTRY?: No OWNER TYPE: Bowl barrow: one of a group of dispersed barrows south east of Norton Plantation, Norton Bavant DESIGNATION: Scheduled Monument LIST ENTRY NUMBER: 1009830 CONDITION: Extensive significant problems TREND: Stable PRINCIPAL VULNERABILITY: Arable ploughing NEW ENTRY?: No OWNER TYPE: Government or agency CONTACT: Nick Croxson 07795 665645 SITE NAME: Bound barrow on the south side of Cotley Hill, Norton Bavant DESIGNATION: Scheduled Monument LIST ENTRY NUMBER: 1009835 SITE NAME: Round barrow on the south side of Cotley Hill, Norton Bavant DESIGNATION: Scheduled Monument LIST ENTRY NUMBER: 1009835 CONDITION: Extensive significant problems TREND: Declining PRINCIPAL VULNERABILITY: Arable ploughing NEW ENTRY?: No OWNER TYPE: Round barrow on the south side of Cotley Hill, Norton Bavant DESIGNATION: Scheduled Monument LIST ENTRY NUMBER: 1009835 CONDITION: Extensive significant problems TREND: Declining PRINCIPAL VULNERABILITY: Arable ploughing NEW ENTRY?: No	OWNER TYPE:	Crown	CONTACT:	Nick Croxson 07795 665645
Extensive significant problems TREND: Declining PRINCIPAL VULNERABILITY: Arable ploughing ROWNER TYPE: Commercial company CONTACT: Nick Croxson 07795 665645 STE NAME: Roman tile and brick kiln site 1000 yards (900 metres) west of Tidling Corner, Minety DESIGNATION: Scheduled Monument LIST ENTRY NUMBER: 1004702 CONDITION: Extensive significant problems TREND: Stable PRINCIPAL VULNERABILITY: Arable ploughing NEW ENTRYP: No OWNER TYPE: Bowl barrow: one of a group of dispersed barrows south east of Norton Plantation, Norton Bavant DESIGNATION: Scheduled Monument LIST ENTRY NUMBER: 1009830 CONDITION: Extensive significant problems TREND: Stable PRINCIPAL VULNERABILITY: Arable ploughing NEW ENTRYP: No OWNER TYPE: Government or agency CONTACT: Nick Croxson 07795 665645 STE NAME: Round barrow on the south side of Cotley Hill, Norton Bavant DESIGNATION: Scheduled Monument LIST ENTRY NUMBER: 1009835 CONDITION: Extensive significant problems TREND: Declining PRINCIPAL VULNERABILITY: Arable ploughing ROUND BAVANT ROUND B	SITE NAME:	Black Field Roman site, Mildenhall		
PRINCIPAL VULNERABILITY: Arable ploughing NEW ENTRY?: No OWNER TYPE: Commercial company CONTACT: Nick Croxson 07795 665645 SITE NAME: Roman tile and brick kiln site 1000 yards (900 metres) west of Tidling Corner, Minety DESIGNATION: Scheduled Monument LIST ENTRY NUMBER: 1004702 CONDITION: Extensive significant problems TREND: Stable PRINCIPAL VULNERABILITY: Arable ploughing NEW ENTRY?: No OWNER TYPE: Private CONTACT: Nick Croxson 07795 665645 SITE NAME: Bowl barrow: one of a group of dispersed barrows south east of Norton Plantation, Norton Bavant DESIGNATION: Scheduled Monument LIST ENTRY NUMBER: 1009830 CONDITION: Extensive significant problems TREND: Stable PRINCIPAL VULNERABILITY: Arable ploughing NEW ENTRY?: No OWNER TYPE: Government or agency CONTACT: Nick Croxson 07795 665645 SITE NAME: Round barrow on the south side of Cotley Hill, Norton Bavant DESIGNATION: Scheduled Monument LIST ENTRY NUMBER: 1009835 CONDITION: Extensive significant problems TREND: Declining PRINCIPAL VULNERABILITY: Arable ploughing NEW ENTRY?: No	DESIGNATION:	Scheduled Monument, part in CA	LIST ENTRY NUMBER:	1004726
CONTACT: Nick Croxson 07795 665645 Roman tile and brick kiln site 1000 yards (900 metres) west of Tidling Corner, Minety DESIGNATION: Scheduled Monument LIST ENTRY NUMBER: 1004702 CONDITION: Extensive significant problems TREND: Stable PRINCIPAL VULNERABILITY: No OWNER TYPE: Private CONTACT: Nick Croxson 07795 665645 STE NAME: Bowl barrow: one of a group of dispersed barrows south east of Norton Plantation, Norton Bavant DESIGNATION: Scheduled Monument LIST ENTRY NUMBER: 1009830 CONDITION: Extensive significant problems TREND: Stable PRINCIPAL VULNERABILITY: No OWNER TYPE: Government or agency CONTACT: Nick Croxson 07795 665645 STE NAME: Round barrow on the south side of Cotley Hill, Norton Bavant DESIGNATION: Scheduled Monument LIST ENTRY NUMBER: 1009830 CONTACT: Nick Croxson 07795 665645 STE NAME: Round barrow on the south side of Cotley Hill, Norton Bavant DESIGNATION: Scheduled Monument LIST ENTRY NUMBER: 1009835 CONDITION: Extensive significant problems TREND: Declining PRINCIPAL VULNERABILITY: No Declining PRINCIPAL VULNERABILITY: No	CONDITION:	Extensive significant problems	TREND:	Declining
Roman tile and brick kiln site 1000 yards (900 metres) west of Tidling Corner, Minety DESIGNATION: Scheduled Monument Extensive significant problems TREND: Stable PRINCIPAL VULNERABILITY: Arable ploughing New ENTRY: No CONTACT: Nick Croxson 07795 665645 SITE NAME: Bowl barrow: one of a group of dispersed barrows south east of Norton Plantation, Norton Bavant DESIGNATION: Scheduled Monument LIST ENTRY NUMBER: 1009830 CONDITION: Extensive significant problems TREND: Stable PRINCIPAL VULNERABILITY: Arable ploughing NEW ENTRY: No CONTACT: Nick Croxson 07795 665645 STE NAME: Round barrow on the south side of Cotley Hill, Norton Bavant DESIGNATION: Scheduled Monument LIST ENTRY NUMBER: 1009835 STE NAME: Round barrow on the south side of Cotley Hill, Norton Bavant DESIGNATION: Scheduled Monument LIST ENTRY NUMBER: 1009835 CONDITION: Extensive significant problems TREND: Declining PRINCIPAL VULNERABILITY: No	PRINCIPAL VULNERABILITY:	Arable ploughing	NEW ENTRY?:	No
DESIGNATION: Scheduled Monument LIST ENTRY NUMBER: 1004702 CONDITION: Extensive significant problems TREND: Stable PRINCIPAL VULNERABILITY: Arable ploughing NEW ENTRY?: No OWNER TYPE: Private CONTACT: Nick Croxson 07795 665645 SITE NAME: Bowl barrow: one of a group of dispersed barrows south east of Norton Plantation, Norton Bavant DESIGNATION: Scheduled Monument LIST ENTRY NUMBER: 1009830 CONDITION: Extensive significant problems TREND: Stable PRINCIPAL VULNERABILITY: Arable ploughing NEW ENTRY?: No OWNER TYPE: Government or agency CONTACT: Nick Croxson 07795 665645 SITE NAME: Round barrow on the south side of Cotley Hill, Norton Bavant DESIGNATION: Scheduled Monument LIST ENTRY NUMBER: 1009835 CONDITION: Extensive significant problems TREND: Declining PRINCIPAL VULNERABILITY: Arable ploughing NEW ENTRY?: No	OWNER TYPE:	Commercial company	CONTACT:	Nick Croxson 07795 665645
Extensive significant problems TREND: Stable PRINCIPAL VULNERABILITY: Arable ploughing NEW ENTRY?: No CONTACT: Nick Croxson 07795 665645 BOWNER TYPE: Bowl barrow: one of a group of dispersed barrows south east of Norton Plantation, Norton Bavant DESIGNATION: Scheduled Monument LIST ENTRY NUMBER: 1009830 CONDITION: Extensive significant problems TREND: Stable PRINCIPAL VULNERABILITY: Arable ploughing NEW ENTRY?: No CONTACT: Nick Croxson 07795 665645 BITE NAME: Round barrow on the south side of Cotley Hill, Norton Bavant DESIGNATION: Scheduled Monument LIST ENTRY NUMBER: 1009835 EXTENAME: Round barrow on the south side of Cotley Hill, Norton Bavant DESIGNATION: Scheduled Monument LIST ENTRY NUMBER: 1009835 CONDITION: Extensive significant problems TREND: Declining PRINCIPAL VULNERABILITY: Arable ploughing NEW ENTRY?: No	SITE NAME:	Roman tile and brick kiln site 1000 yards (900 metres) west of Tidling Corner, Minety		
PRINCIPAL VULNERABILITY: Arable ploughing NEW ENTRYP: No OWNER TYPE: Private CONTACT: Nick Croxson 07795 665645 Bowl barrow: one of a group of dispersed barrows south east of Norton Plantation, Norton Bavant DESIGNATION: Scheduled Monument LIST ENTRY NUMBER: 1009830 CONDITION: Extensive significant problems TREND: Stable PRINCIPAL VULNERABILITY: Arable ploughing NEW ENTRYP: No OWNER TYPE: Government or agency CONTACT: Nick Croxson 07795 665645 BITE NAME: Round barrow on the south side of Cotley Hill, Norton Bavant DESIGNATION: Scheduled Monument LIST ENTRY NUMBER: 1009835 CONDITION: Extensive significant problems TREND: Declining PRINCIPAL VULNERABILITY: Arable ploughing NEW ENTRYP: No	DESIGNATION:	Scheduled Monument	LIST ENTRY NUMBER:	1004702
Private Bowl barrow: one of a group of dispersed barrows south east of Norton Plantation, Norton Bavant DESIGNATION: Scheduled Monument LIST ENTRY NUMBER: LOOP830 CONDITION: Extensive significant problems TREND: Stable PRINCIPAL VULNERABILITY: Arable ploughing NEW ENTRY?: No CONTACT: Nick Croxson 07795 665645 No CONTACT: Nick Croxson 07795 665645 STE NAME: Round barrow on the south side of Cotley Hill, Norton Bavant DESIGNATION: Scheduled Monument LIST ENTRY NUMBER: LOOP835 CONDITION: Extensive significant problems TREND: Declining PRINCIPAL VULNERABILITY: Arable ploughing NEW ENTRY?: No	CONDITION:	Extensive significant problems	TREND:	Stable
Bowl barrow: one of a group of dispersed barrows south east of Norton Plantation, Norton Bavant DESIGNATION: Scheduled Monument LIST ENTRY NUMBER: 1009830 CONDITION: Extensive significant problems TREND: Stable PRINCIPAL VULNERABILITY: Arable ploughing NEW ENTRY?: No OWNER TYPE: Government or agency CONTACT: Nick Croxson 07795 665645 SITE NAME: Round barrow on the south side of Cotley Hill, Norton Bavant DESIGNATION: Scheduled Monument LIST ENTRY NUMBER: 1009835 CONDITION: Extensive significant problems TREND: Declining PRINCIPAL VULNERABILITY: Arable ploughing NEW ENTRY?: No	PRINCIPAL VULNERABILITY:	Arable ploughing	NEW ENTRY?:	No
DESIGNATION: Scheduled Monument LIST ENTRY NUMBER: 1009830 CONDITION: Extensive significant problems TREND: Stable PRINCIPAL VULNERABILITY: Arable ploughing NEW ENTRY?: No CONTACT: Nick Croxson 07795 665645 SITE NAME: Round barrow on the south side of Cotley Hill, Norton Bavant DESIGNATION: Scheduled Monument LIST ENTRY NUMBER: 1009835 CONDITION: Extensive significant problems TREND: Declining PRINCIPAL VULNERABILITY: Arable ploughing NEW ENTRY?: No	OWNER TYPE:	Private	CONTACT:	Nick Croxson 07795 665645
Extensive significant problems TREND: Stable PRINCIPAL VULNERABILITY: Arable ploughing New Entry?: No CONTACT: Nick Croxson 07795 665645 Round barrow on the south side of Cotley Hill, Norton Bavant DESIGNATION: Scheduled Monument Extensive significant problems TREND: Declining PRINCIPAL VULNERABILITY: Arable ploughing NEW ENTRY?: No	SITE NAME:	Bowl barrow: one of a group of dispersed barro	ows south east of Nor	ton Plantation, Norton Bavant
PRINCIPAL VULNERABILITY: Arable ploughing NEW ENTRY?: No OWNER TYPE: Government or agency CONTACT: Nick Croxson 07795 665645 SITE NAME: Round barrow on the south side of Cotley Hill, Norton Bavant DESIGNATION: Scheduled Monument LIST ENTRY NUMBER: 1009835 CONDITION: Extensive significant problems TREND: Declining PRINCIPAL VULNERABILITY: Arable ploughing NEW ENTRY?: No	Designation:	Scheduled Monument	LIST ENTRY NUMBER:	1009830
Government or agency CONTACT: Nick Croxson 07795 665645 Round barrow on the south side of Cotley Hill, Norton Bavant DESIGNATION: Scheduled Monument CONTACT: Nick Croxson 07795 665645 LIST ENTRY NUMBER: 1009835 CONDITION: Extensive significant problems TREND: Declining PRINCIPAL VULNERABILITY: No	CONDITION:	Extensive significant problems	TREND:	Stable
Round barrow on the south side of Cotley Hill, Norton Bavant DESIGNATION: Scheduled Monument LIST ENTRY NUMBER: 1009835 CONDITION: Extensive significant problems TREND: Declining PRINCIPAL VULNERABILITY: Arable ploughing NEW ENTRY?: No	PRINCIPAL VULNERABILITY:	Arable ploughing	NEW ENTRY?:	No
DESIGNATION: Scheduled Monument LIST ENTRY NUMBER: 1009835 CONDITION: Extensive significant problems TREND: Declining PRINCIPAL VULNERABILITY: Arable ploughing NEW ENTRY?: No	OWNER TYPE:	Government or agency	CONTACT:	Nick Croxson 07795 665645
CONDITION: Extensive significant problems TREND: Declining PRINCIPAL VULNERABILITY: Arable ploughing NEW ENTRY:: No	SITE NAME:	Round barrow on the south side of Cotley Hill,	Norton Bavant	
PRINCIPAL VULNERABILITY: Arable ploughing NEW ENTRY?: No	DESIGNATION:	Scheduled Monument	LIST ENTRY NUMBER:	1009835
	CONDITION:	Extensive significant problems	TREND:	Declining
OWNER TYPE: Government or agency CONTACT: Nick Croxson 07795 665645	PRINCIPAL VULNERABILITY:	Arable ploughing	NEW ENTRY?:	No
	OWNER TYPE:	Government or agency	CONTACT:	Nick Croxson 07795 665645

- Immediate risk of further rapid deterioration or loss of fabric; no
- B Immediate risk of further rapid deterioration or loss of fabric; solution agreed but not yet implemented.

 C Slow decay; no solution agreed.

- D Slow decay; solution agreed but not yet implemented.

 E Under repair or in fair to good repair, but no user identified; or under threat of vacancy with no obvious new user (applicable only to buildings capable of beneficial use) use).

Repair scheme in progress and (where applicable) end use or user identified; or functionally redundant buildings with new use agreed but not yet implemented.

NOTE Last year's priority category is shown in brackets (otherwise, New Entry is noted).

ABBREVIATIONS

SITE NAME:	Enclosure and linear earthworks between Bishop Warminster / Bishopstrow	ostrow Down and Soi	Ith Down Sieight, Norton Bavant /
DESIGNATION:	Scheduled Monument	LIST ENTRY NUMBER:	1010283
CONDITION:	Generally unsatisfactory with major localised problems	TREND:	Declining
PRINCIPAL VULNERABILITY:	Vehicle damage/erosion - extensive	NEW ENTRY?:	No
OWNER TYPE:	Government or agency	CONTACT:	Nick Croxson 07795 665645
SITE NAME:	Bell barrow 200 metres north of Rockley Planta	tion, Ogbourne St. Ar	ndrew
DESIGNATION:	Scheduled Monument	LIST ENTRY NUMBER:	1012195
CONDITION:	Extensive significant problems	TREND:	Declining
PRINCIPAL VULNERABILITY:	Animal burrowing - extensive	NEW ENTRY?:	No
OWNER TYPE:	Private	CONTACT:	Nick Croxson 07795 665645
SITE NAME:	Bowl barrow 375 metres east of Wick Bottom E	Barn, Ogbourne St. Aı	ndrew
DESIGNATION:	Scheduled Monument	LIST ENTRY NUMBER:	1015814
CONDITION:	Extensive significant problems	TREND:	Declining
PRINCIPAL VULNERABILITY:	Arable ploughing	NEW ENTRY?:	No
OWNER TYPE:	Commercial company	CONTACT:	Nick Croxson 07795 665645
SITE NAME:	Bowl barrow 630 metres north east of Wick Bo	ttom Barn, Ogbourne	St. Andrew
designation:	Scheduled Monument	LIST ENTRY NUMBER:	1015803
CONDITION:	Extensive significant problems	TREND:	Declining
PRINCIPAL VULNERABILITY:	Arable ploughing	NEW ENTRY?:	No
OWNER TYPE:	Commercial company	CONTACT:	Nick Croxson 07795 665645
SITE NAME:	Bowl barrow and a saucer barrow 200 metres north of Rockley Plantation, Ogbourne St. Andrew		
DESIGNATION:	Scheduled Monument	LIST ENTRY NUMBER:	1012197
CONDITION:	Extensive significant problems	TREND:	Declining
PRINCIPAL VULNERABILITY:	Animal burrowing - extensive	NEW ENTRY?:	No
OWNER TYPE:	Private	CONTACT:	Nick Croxson 07795 665645
SITE NAME:	The Spectacles, Pewsey		
DESIGNATION:	Scheduled Monument	LIST ENTRY NUMBER:	1005638
CONDITION:	Generally unsatisfactory with major localised problems	TREND:	Declining
PRINCIPAL VULNERABILITY:	Arable ploughing	NEW ENTRY?:	No
OWNER TYPE:	Private	CONTACT:	Nick Croxson 07795 665645
SITE NAME:	Moated site 300 metres north east of Potterne F	Park Farm, Potterne	
DESIGNATION:	Scheduled Monument	LIST ENTRY NUMBER:	1012152
CONDITION:	Generally unsatisfactory with major localised problems	TREND:	Declining
PRINCIPAL VULNERABILITY:	Animal burrowing - extensive	NEW ENTRY?:	No
OWNER TYPE:	Private	CONTACT:	Nick Croxson 07795 665645

- Immediate risk of further rapid deterioration or loss of fabric; no
- B Immediate risk of further rapid deterioration or loss of fabric; solution agreed but not yet implemented.

 C Slow decay; no solution agreed.

- D Slow decay; solution agreed but not yet implemented.

 E Under repair or in fair to good repair, but no user identified; or under threat of vacancy with no obvious new user (applicable only to buildings capable of beneficial use) use).

Repair scheme in progress and (where applicable) end use or user identified; or functionally redundant buildings with new use agreed but not yet implemented.

NOTE Last year's priority category is shown in brackets (otherwise, New Entry is noted).

ABBREVIATIONS

SITE NAME:	Bowl barrow 300 metres east of Ivy House Farm, F	Preshute	
DESIGNATION:	Scheduled Monument	LIST ENTRY NUMBER:	1012294
CONDITION:	Extensive significant problems	TREND:	Unknown
PRINCIPAL VULNERABILITY:	Arable ploughing	NEW ENTRY?:	No
OWNER TYPE:	Private	CONTACT:	Nick Croxson 07795 665645
ITE NAME:	Group of round barrows on Rough Hill, Preshute		
DESIGNATION:	Scheduled Monument	LIST ENTRY NUMBER:	1003034
CONDITION:	Extensive significant problems	TREND:	Declining
PRINCIPAL VULNERABILITY:	Arable ploughing	NEW ENTRY?:	No
OWNER TYPE:	Private	CONTACT:	Nick Croxson 07795 665645
ITE NAME:	Preshute Down field system, Preshute		
DESIGNATION:	Scheduled Monument	LIST ENTRY NUMBER:	1004763
CONDITION:	Extensive significant problems	TREND:	Declining
PRINCIPAL VULNERABILITY:	Arable ploughing	NEW ENTRY?:	No
OWNER TYPE:	Private	CONTACT:	Nick Croxson 07795 665645
ITE NAME:	Sharpridge field system, Preshute		
DESIGNATION:	Scheduled Monument	LIST ENTRY NUMBER:	1004764
CONDITION:	Extensive significant problems	TREND:	Declining
RINCIPAL VULNERABILITY:	Arable ploughing	NEW ENTRY?:	No
OWNER TYPE:	Private, multiple owners	CONTACT:	Nick Croxson 07795 665645
ITE NAME:	Bowl barrow 450 metres north of Cross Droves, S	Shalbourne	
DESIGNATION:	Scheduled Monument	LIST ENTRY NUMBER:	1012274
CONDITION:	Extensive significant problems	TREND:	Declining
PRINCIPAL VULNERABILITY:	Arable ploughing	NEW ENTRY?:	No
OWNER TYPE:	Private	CONTACT:	Nick Croxson 07795 665645
ITE NAME:	Bowl barrow on Rivar Down, Shalbourne		
DESIGNATION:	Scheduled Monument	LIST ENTRY NUMBER:	1012514
CONDITION:	Generally satisfactory but with significant localised problems	TREND:	Declining
PRINCIPAL VULNERABILITY:	Vehicle damage/erosion - extensive	NEW ENTRY?:	No
OWNER TYPE:	Private	CONTACT:	Nick Croxson 07795 665645
ITE NAME:	Wansdyke: Daniel's Lane section, Shalbourne		
DESIGNATION:	Scheduled Monument	LIST ENTRY NUMBER:	1005594
CONDITION:	Generally unsatisfactory with major localised problems	TREND:	Declining
PRINCIPAL VULNERABILITY:	Arable clipping	NEW ENTRY?:	No
OWNER TYPE:	Private, multiple owners	CONTACT:	Nick Croxson 07795 665645
ITE NAME:	Great Botley Copse long barrow, and disc barrow near it, Shalbourne / Grafton		: / Grafton
DESIGNATION:	Scheduled Monument	LIST ENTRY NUMBER:	1005692
CONDITION:	Generally unsatisfactory with major localised problems	TREND:	Declining
PRINCIPAL VULNERABILITY:	Arable clipping	NEW ENTRY?:	No
OWNER TYPE:	Mixed, multiple owners	CONTACT:	Nick Croxson 07795 665645

- Immediate risk of further rapid deterioration or loss of fabric; no
- B Immediate risk of further rapid deterioration or loss of fabric; solution agreed but not yet implemented.

 C Slow decay; no solution agreed.

- D Slow decay; solution agreed but not yet implemented.

 E Under repair or in fair to good repair, but no user identified; or under threat of vacancy with no obvious new user (applicable only to buildings capable of beneficial use) use).
 - Repair scheme in progress and (where applicable) end use or user identified; or functionally redundant buildings with new use agreed but not yet implemented.

NOTE Last year's priority category is shown in brackets (otherwise, New Entry is noted).

ABBREVIATIONS

SITE NAME:	Newton Barrow, South Newton		
designation:	Scheduled Monument	LIST ENTRY NUMBER:	1005687
CONDITION:	Generally satisfactory but with significant localised problems	TREND:	Stable
PRINCIPAL VULNERABILITY:	Arable clipping	NEW ENTRY?:	No
OWNER TYPE:	Private	CONTACT:	Nick Croxson 07795 665645
SITE NAME:	Early medieval settlement, palace, church and Bron Paul Malmesbury Without / Norton	ze Age ring ditches	340 metres east of Cowage Farm, S
designation:	Scheduled Monument	LIST ENTRY NUMBER:	1018389
CONDITION:	Extensive significant problems	TREND:	Unknown
PRINCIPAL VULNERABILITY:	Arable ploughing	NEW ENTRY?:	No
OWNER TYPE:	Mixed, multiple owners	CONTACT:	Nick Croxson 07795 665645
SITE NAME:	Stapleford Castle, Stapleford		
DESIGNATION:	Scheduled Monument	LIST ENTRY NUMBER:	1005686
CONDITION:	Extensive significant problems	TREND:	Declining
PRINCIPAL VULNERABILITY:	Arable ploughing	NEW ENTRY?:	No
OWNER TYPE:	Private	CONTACT:	Nick Croxson 07795 665645
SITE NAME:	Bowl barrow 240 metres east of The Penning, Steeple Langford		
DESIGNATION:	Scheduled Monument	LIST ENTRY NUMBER:	1015025
CONDITION:	Extensive significant problems	TREND:	Unknown
PRINCIPAL VULNERABILITY:	Arable ploughing	NEW ENTRY?:	No
OWNER TYPE:	Private	CONTACT:	Nick Croxson 07795 665645
SITE NAME:	Deptford Down round barrow, Steeple Langford		
DESIGNATION:	Scheduled Monument	LIST ENTRY NUMBER:	1005615
CONDITION:	Extensive significant problems	TREND:	Unknown
PRINCIPAL VULNERABILITY:	Arable ploughing	NEW ENTRY?:	No
OWNER TYPE:	Private, multiple owners	CONTACT:	Nick Croxson 07795 665645
SITE NAME:	Little Langford round barrow, north of Upper Farm Down, Steeple Langford		
DESIGNATION:	Scheduled Monument	LIST ENTRY NUMBER:	1005605
CONDITION:	Generally unsatisfactory with major localised problems	TREND:	Declining
PRINCIPAL VULNERABILITY:	Arable clipping	NEW ENTRY?:	No
OWNER TYPE:	Mixed, multiple owners	CONTACT:	Nick Croxson 07795 665645
SITE NAME:	Round barrow 230 yards (210 metres) north west of New Field Plantation, Steeple Langford		
DESIGNATION:	Scheduled Monument	LIST ENTRY NUMBER:	1004725
CONDITION:	Extensive significant problems	TREND:	Unknown
PRINCIPAL VULNERABILITY:	Arable ploughing	NEW ENTRY?:	No
OWNER TYPE:	Private	CONTACT:	Nick Croxson 07795 665645

- Immediate risk of further rapid deterioration or loss of fabric; no
- B Immediate risk of further rapid deterioration or loss of fabric; solution agreed but not yet implemented.

 C Slow decay; no solution agreed.

- D Slow decay; solution agreed but not yet implemented.

 E Under repair or in fair to good repair, but no user identified; or under threat of vacancy with no obvious new user (applicable only to buildings capable of beneficial use) use).

Repair scheme in progress and (where applicable) end use or user identified; or functionally redundant buildings with new use agreed but not yet implemented.

NOTE Last year's priority category is shown in brackets (otherwise, New Entry is noted).

ABBREVIATIONS

SITE NAME:	Bell barrow on Parsonage Down, 1.3 kilometres so	outh east of Lord's	Hill Farm, Sutton Veny
DESIGNATION:	Scheduled Monument	LIST ENTRY NUMBER:	1016677
CONDITION:	Generally satisfactory but with significant localised problems	TREND:	Declining
PRINCIPAL VULNERABILITY:	Arable clipping	NEW ENTRY?:	No
OWNER TYPE:	Private	CONTACT:	Nick Croxson 07795 665645
ITE NAME:	Bowl barrow on Littlecombe Down, Sutton Veny		
DESIGNATION:	Scheduled Monument	LIST ENTRY NUMBER:	1005683
CONDITION:	Extensive significant problems	TREND:	Declining
PRINCIPAL VULNERABILITY:	Arable ploughing	NEW ENTRY?:	No
OWNER TYPE:	Private	CONTACT:	Nick Croxson 07795 665645
SITE NAME:	Fosbury camp, Tidcombe and Fosbury		
DESIGNATION:	Scheduled Monument	LIST ENTRY NUMBER:	1005682
CONDITION:	Generally satisfactory but with significant localised problems	TREND:	Declining
PRINCIPAL VULNERABILITY:	Scrub/tree growth	NEW ENTRY?:	No
OWNER TYPE:	Private	CONTACT:	Nick Croxson 07795 665645
ITE NAME:	Castle Ditches camp, Tisbury		
DESIGNATION:	Scheduled Monument	LIST ENTRY NUMBER:	1005701
CONDITION:	Generally satisfactory but with significant localised problems	TREND:	Unknown
PRINCIPAL VULNERABILITY:	Arable ploughing	NEW ENTRY?:	No
OWNER TYPE:	Private, multiple owners	CONTACT:	Nick Croxson 07795 665645
SITE NAME:	Casterley Camp and associated monuments, Upavo	on	
DESIGNATION:	Scheduled Monument	LIST ENTRY NUMBER:	1010074
CONDITION:	Extensive significant problems	TREND:	Declining
PRINCIPAL VULNERABILITY:	Arable ploughing	NEW ENTRY?:	No
OWNER TYPE:	Government or agency	CONTACT:	Nick Croxson 07795 665645
SITE NAME:	Bowl barrow 500 metres south of Upton Scudamo	re, Upton Scudamo	ore
DESIGNATION:	Scheduled Monument	LIST ENTRY NUMBER:	1010398
CONDITION:	Generally satisfactory but with significant localised problems	TREND:	Declining
PRINCIPAL VULNERABILITY:	Arable clipping	NEW ENTRY?:	No
OWNER TYPE:	Private	CONTACT:	Nick Croxson 07795 665645
SITE NAME:	Bowl barrow in The Belt, 350 metres north east of	Hill Barn, West O	verton
DESIGNATION:	Scheduled Monument	LIST ENTRY NUMBER:	1019901
CONDITION:	Generally unsatisfactory with major localised problems	TREND:	Declining
PRINCIPAL VULNERABILITY:	Animal burrowing - extensive	NEW ENTRY?:	No
OWNER TYPE:	Commercial company	CONTACT:	Nick Croxson 07795 665645

- Immediate risk of further rapid deterioration or loss of fabric; no
- B Immediate risk of further rapid deterioration or loss of fabric; solution agreed but not yet implemented.

 C Slow decay; no solution agreed.

- D Slow decay; solution agreed but not yet implemented.

 E Under repair or in fair to good repair, but no user identified; or under threat of vacancy with no obvious new user (applicable only to buildings capable of beneficial use) use).

Repair scheme in progress and (where applicable) end use or user identified; or functionally redundant buildings with new use agreed but not yet implemented.

NOTE Last year's priority category is shown in brackets (otherwise, New Entry is noted).

ABBREVIATIONS

SITE NAME:	Bowl barrow 400 metres west of Normanton Gor	se, Wilsford cum L	ake
DESIGNATION:	Scheduled Monument, WHS	LIST ENTRY NUMBER:	1010831
CONDITION:	Generally unsatisfactory with major localised problems	TREND:	Declining
PRINCIPAL VULNERABILITY:	Arable ploughing	NEW ENTRY?:	No
OWNER TYPE:	Private	CONTACT:	Nick Croxson 07795 665645
SITE NAME:	Ten bowl barrows, five disc barrows, a bell barrow Wilsford round barrow cemetery, Wilsford cum L	v, a pond barrow ar ake	nd a saucer barrow forming the
DESIGNATION:	Scheduled Monument, WHS	LIST ENTRY NUMBER:	1010874
CONDITION:	Generally satisfactory but with significant localised problems	TREND:	Declining
PRINCIPAL VULNERABILITY:	Animal burrowing - extensive	NEW ENTRY?:	No
OWNER TYPE:	Private	CONTACT:	Nick Croxson 07795 665645
ITE NAME:	Hare Warren Control Station, Wilton		
DESIGNATION:	Scheduled Monument, RPG grade I	LIST ENTRY NUMBER:	1417594
CONDITION:	Generally unsatisfactory with major localised problems	TREND:	Declining
PRINCIPAL VULNERABILITY:	Vandalism	NEW ENTRY?:	No
OWNER TYPE:	Government or agency	CONTACT:	Nick Croxson 07795 665645
SITE NAME:	Horse Barrow, Winterbourne / Idmiston		
DESIGNATION:	Scheduled Monument	LIST ENTRY NUMBER:	1005610
CONDITION:	Generally unsatisfactory with major localised problems	TREND:	Declining
PRINCIPAL VULNERABILITY:	Arable clipping	NEW ENTRY?:	No
OWNER TYPE:	Government or agency	CONTACT:	Nick Croxson 07795 665645
SITE NAME:	Bell barrow 450 metres south east of Greenland Farm, forming part of a linear round barrow cemetery w of the Lesser Cursus, Winterbourne Stoke		
DESIGNATION:	Scheduled Monument, WHS	LIST ENTRY NUMBER:	1010899
CONDITION:	Generally satisfactory but with significant localised problems	TREND:	Declining
PRINCIPAL VULNERABILITY:	Animal burrowing - moderate	NEW ENTRY?:	No
OWNER TYPE:	Private	CONTACT:	Nick Croxson 07795 665645
ITE NAME:	Bowl barrow 350 metres north west of Greenland Farm, Winterbourne Stoke		
DESIGNATION:	Scheduled Monument	LIST ENTRY NUMBER:	1010892
CONDITION:	Extensive significant problems	TREND:	Unknown
PRINCIPAL VULNERABILITY:	Arable ploughing	NEW ENTRY?:	No
OWNER TYPE:	Private, multiple owners	CONTACT:	Nick Croxson 07795 665645
ITE NAME:	Bowl barrow 830 metres south west of Greenlands Bungalow, east of Shrewton, Winterbourne Stoke		
DESIGNATION:	Scheduled Monument	LIST ENTRY NUMBER:	1015217
CONDITION:	Generally unsatisfactory with major localised problems	TREND:	Declining
PRINCIPAL VULNERABILITY:	Arable ploughing	NEW ENTRY?:	No
OWNER TYPE:	Private	CONTACT:	Nick Croxson 07795 665645

- Immediate risk of further rapid deterioration or loss of fabric; no
- B Immediate risk of further rapid deterioration or loss of fabric; solution agreed but not yet implemented.

 C Slow decay; no solution agreed.

- D Slow decay; solution agreed but not yet implemented.

 E Under repair or in fair to good repair, but no user identified; or under threat of vacancy with no obvious new user (applicable only to buildings capable of beneficial use) use).

Repair scheme in progress and (where applicable) end use or user identified; or functionally redundant buildings with new use agreed but not yet implemented.

NOTE Last year's priority category is shown in brackets (otherwise, New Entry is noted).

ABBREVIATIONS

	()		
SITE NAME:	Bronze Age enclosure and bowl barrow 100 metres west of Longbarrow Cross Roads on Winterbourne Stoke Down, Winterbourne Stoke		
DESIGNATION:	Scheduled Monument	LIST ENTRY NUMBER:	1011048
CONDITION:	Extensive significant problems	TREND:	Unknown
PRINCIPAL VULNERABILITY:	Arable ploughing	NEW ENTRY?:	No
OWNER TYPE:	Private	CONTACT:	Nick Croxson 07795 665645
SITE NAME:	Disc barrow and pond barrow 350 metres NNV	v of Greenland Farm,	Winterbourne Stoke
DESIGNATION:	Scheduled Monument, WHS	LIST ENTRY NUMBER:	1010891
CONDITION:	Extensive significant problems	TREND:	Unknown
PRINCIPAL VULNERABILITY:	Arable ploughing	NEW ENTRY?:	No
OWNER TYPE:	Private, multiple owners	CONTACT:	Nick Croxson 07795 665645
SITE NAME:	Tithe barn, Roche Old Court, Winterslow		
DESIGNATION:	Scheduled Monument	LIST ENTRY NUMBER:	1002995
CONDITION:	Generally unsatisfactory with major localised problems	TREND:	Declining
PRINCIPAL VULNERABILITY:	Deterioration - in need of management	NEW ENTRY?:	No
OWNER TYPE:	Private	CONTACT:	Nick Croxson 07795 665645



© Historic England

SITE NAME:	Tottenham House and Savernake Forest, Burbage / Great Bedwyn / Little Bedwyn / Marlborough / Mildenhall / Savernake
DESIGNATION:	Registered Park and Garden grade II*, 20 LBs, 7 SMs
CONDITION:	Generally unsatisfactory with major localised problems
VULNERABILITY:	Medium
TREND:	Improving
NEW ENTRY?:	No
OWNER TYPE:	Mixed, multiple owners
LIST ENTRY NUMBER:	1000472

Extensive landscape of rides linking Savernake Forest with ornamental parkland and pleasure grounds around the house. Exemplifies the work of Burlington, Brown, Cundy and others. Planning permission for hotel development has lapsed. The house and core of the landscape have been sold to a private owner and the process of conservation and repair has begun, allied to major development proposals. The Forestry Commission manages Savernake Forest on a long lease. There is a Natural England Stewardship Scheme over part of the park.

Contact: Jo McAllister 0117 975 0696

PRIORITY CATEGORIES

- Immediate risk of further rapid deterioration or loss of fabric; no
- solution agreed. Immediate risk of further rapid deterioration or loss of fabric; solution agreed but not yet implemented.
- C Slow decay; no solution agreed.
- Slow decay; solution agreed but F not yet implemented. D
 - Under repair or in fair to good repair, but no user identified; or under threat of vacancy with no obvious new user (applicable only to buildings capable of beneficial
- Repair scheme in progress and (where applicable) end use or user identified; or functionally redundant buildings with new use agreed but not yet implemented.

Last year's priority category is shown in brackets (otherwise, New Entry is noted).

ABBREVIATIONS

Conservation Area Listed Building Local Planning Authority National Park LPA NP RPG Registered Park and Garden Scheduled Monument UA Unitary Authority
WHS World Heritage Site

This document is one in a series of regional registers produced as part of Historic England's national Heritage at Risk programme.

The registers for other regions and previous Heritage at Risk publications can be found at historicengland.org.uk/advice/heritage-at-risk/ registers-and-publications/

More information about Historic England's Heritage at Risk programme can be found at historicengland.org.uk/advice/heritage-at-risk/

Heritage at Risk
Published November 2023
4th Floor, Cannon Bridge House
25 Dowgate Hill
London EC4R 2YA
© Copyright Historic England 2023

Product code: HE0085

