Heritage at **Risk**



West Midlands Register 2017

Contents

Heritage at Risk	III
The Register	VII
Content and criteria	VII
Criteria for inclusion on the Register	IX
Reducing the risks	XI
Key statistics	XIV
Publications and guidance	XV
Key to the entries	XVII
Entries on the Register by local planning authority	XIX
Herefordshire, County of (UA)	I
Shropshire (UA)	13
Staffordshire	28
East Staffordshire	28
Lichfield	29
Newcastle-under-Lyme Peak District (NP)	30 31
South Staffordshire	31
Stafford	32
Staffordshire Moorlands	33
Tamworth Stoke-on-Trent, City of (UA)	35 35
Telford and Wrekin (UA)	38
Warwickshire	39
North Warwickshire	39
Nuneaton and Bedworth	42
Rugby	42
Stratford-on-Avon	44
Warwick	47
West Midlands	50
Birmingham	50
Coventry Dudley	54 57
Sandwell	59
Walsall	60
Wolverhampton, City of	61
Worcestershire	63
Bromsgrove	63
Malvern Hills Redditch	64 67
Worcester	67
Wychavon	68
Wyre Forest	71

Ш

Heritage at **Risk**



West Midlands Summary 2017



West Midlands Heritage at Risk team continues to work hard to reduce the number of heritage assets on the Register. This year the figure has been brought down to 416, which is 7.8% of the national total of 5,290. While we work to decrease the overall numbers we do, unfortunately, have to add individual sites each year and recognise the challenge posed by a number of long-standing cases. We look to identify opportunities to focus resources on these tough cases. This year we have grant-aided some £1.5m of conservation repairs, Management Agreements and capacity building, covering a wide range of sites. We are particularly pleased to have jointly funded a Places of Worship Support Officer with the Roman Catholic Archdiocese of Birmingham; the first Catholic Diocesan Places of Worship Support Officer in England.

Veryan Heal Planning Director, West Midlands



The 2017 Heritage at Risk Register for the West Midlands reflects the hard work of the local team, our partner organisations and owners of our locally designated heritage. We continue to follow the national trend and have reduced the overall

number of heritage assets on the West Midlands Register.

In last year's published Register we identified a number of priority sites for the regional team and we are encouraged with the progress made. Snodhill and Clifford castles have received significant grant aid and will be removed from the Register in the coming year. Conservation work is due to start at 31 High Street, Droitwich. Bedlam Furnace, in the Ironbridge Gorge World Heritage Site, has been removed from the Register.

We have also made significant progress on a number of long-standing cases. Pitchford Hall, Shropshire, has new owners and we are working closely with them as they carry out extensive conservation work. We are exploring options with the City of Stoke-on-Trent to tackle the issues at Price and Kensington Teapot Works and Chatterley Whitfield Colliery. The city walls of Hereford and the town walls of Shrewsbury have been removed from the Register. We have negotiated with Birmingham City Council to keep Moseley Road Baths open until April 2018 and we are working with the City Council, the Moseley Road Baths Action Group, the Friends of Moseley Road Baths and The National Trust to explore potential options for the future use of the building. Curzon Street Station, Birmingham, is another major building where we expect to see significant works commence in the coming year.

Using our grant aid, the Heritage at Risk team also develops and implements solutions for heritage at risk through Management Agreements. This approach provides owners with the support needed to achieve positive change in the management of archaeological sites at risk. In 2016/17 this funding has resulted in the removal of Nadbury Camp, Warmington, the moated sites at Baxterley and Moorgreen Farm, Alvechurch and the Roman Settlement at Bays Meadow, Droitwich Spa from our Register.

Regionally, there are 101 places of worship on the Register. This is an increase of one in the overall number, which doesn't reflect the fact that we have worked to remove 15 from the Register in the last year. Even with the dedication and hard work of congregations, volunteers and the Historic England funding for Places of Worship Support Officers, these numbers illustrate the pressures on this particular aspect of our heritage.

Rhodri Evans Principal Adviser, Heritage at Risk

Cover image: The Toll House, Stratford-upon-Avon, is a grade I listed building on Clopton Bridge. Built in 1814, it had sat empty for many years. With grant aid from Historic England and the Heritage Lottery Fund urgent conservation work has been carried out to the roof and stonework. Employing skilled craftsmen, the Stratford Historic Building Trust has breathed new life into the building. The Toll House has been transformed from an empty, dilapidated building with an unclear future into a modern office space. The project demonstrates how heritage conservation can be at the heart of supporting local communities, businesses and jobs.



Curzon Street Station Birmingham



Curzon Street Station, the original terminus of the London to Birmingham railway, was built in 1838 and has been unused for over a decade. It has become isolated on the eastern side of the city, a proud and intriguing relic of Birmingham's 19th century civic pride, welcoming visitors to the city as their trains come

into Birmingham New Street Station.

Considering the origins of the building at the cutting edge of railway technology, it is fitting that Curzon Street Station will be given a new lease of life as part of the developments that will see HS2 arrive in Birmingham.

While building works begin on the new HS2 station, Curzon Street Station will come back to life as a shared office building. In a wide ranging partnership HS2 Ltd will lease the building from the City Council, and will share its use with Birmingham City University and Historic England, who will occupy one floor as its West Midlands Regional Office. Historic England looks forward to being part of the medium term future of the building.

This new plan will ensure that the grade I listed building will come back into use while the wider area is redeveloped. The project will provide a striking example of how heritage conservation can play an integral part in major redevelopment projects by providing a short term solution while demonstrating a long term sustainable use.

An application for listed building consent has been submitted to Birmingham City Council and it is hoped that the building will be back in use by the end of 2018.

The Nag's Head Engine House Pontesford, Shropshire

The Nag's Head Engine House is the oldest and only surviving example of a group of early pumping engines built in the village of Pontesford. They were constructed to exploit the local coal field to facilitate the lead smelting industry which, in the late 18th century, was centred on this small Shropshire village. The Nag's Head is the only remaining engine house to survive demolition or significant alteration

The Engine House is rectangular on plan, measures 6.3m x 4.7m and was originally covered by a pitched roof where the ridge was 9.5m above ground level. The walls are constructed in squared buff coloured rubble. Apart from the large stone base used to secure the engine cylinder, nothing remains of the steam engine and its component parts. The Engine House became disused in the middle of the 19th century.

A scheme to consolidate the masonry remains was carried out this year with grant aid from Historic England and facilitated by the Stiperstones & Corndon Hill



Country Landscapes Partnership. The works included rebuilding part of one demolished wall to ensure structural stability, stone renewal, repointing and soft capping of exposed wall heads. The works were concluded in April 2017 and the structure removed from the Heritage at Risk Register.

Caring for Conservation Areas

This year we are celebrating the 50th anniversary of conservation areas. These come in all forms, from the quintessential English village to the urban heartland. They are united by a common theme – they are special places full of character and history, much loved by those who live and work in them. Because of their unique character they are also engines for economic regeneration and this is the key to tackling risk in many conservation areas. This year we have added more conservation areas to the Register than have been removed. But it's also the year we launched Heritage Action Zones, many of which include conservation areas at risk where we will unlock economic potential with our partners over the coming years.

For more information contact:

Rhodri Evans, Historic England West Midlands The Axis, 10 Holliday Street, Birmingham, B1 1TG Telephone: 0121 625 6870 Email: west.midlands@HistoricEngland.org.uk Twitter: @HE_WestMids For a different format of this document contact our customer services department on:

Telephone: 0370 333 0608 Textphone: 0800 015 0516 Email: customers@HistoricEngland.org.uk Product code: 52077

Find out what's at risk by searching or downloading the online Heritage at Risk Register at: HistoricEngland.org.uk/har

THE REGISTER Content and criteria

LISTING Definition

All the historic environment matters but there are some elements which warrant extra protection through the planning system. These are included in the <u>National</u> <u>Heritage List for England (NHLE)</u>, an online searchable database of listed assets. Since 1882, when the first Act protecting ancient monuments and archaeological remains was passed, government has been developing the system of statutory protection of heritage assets. Listing, which is applied to buildings, emerged from the post-Blitz 1940s Planning Acts. There are now nearly 400,000 assets on the NHLE including listed buildings, scheduled monuments, registered parks and gardens, registered battlefields and protected wreck sites.

Historic England, as the government's expert adviser, is responsible for making recommendations – but it is still the Secretary of State at the Department for Digital, Culture, Media and Sport who makes the decisions on whether an asset is listed. Understanding and appreciation develop constantly, which makes keeping the listing database up-to-date a never-ending challenge.

While still responding to threat-driven cases, our approach is now more strategic, based around thematic and area-based projects. Recent developments have seen a greater striving for openness and transparency in the process of listing a site, and better communication of what makes something special.

In June 2016 Historic England launched <u>Enriching the</u> <u>List</u>, a crowdsourcing initiative opening up the entries on the National Heritage List to contributions by users. Anyone can register as a volunteer and submit extra information about one of the assets on the List or submit photographs to illustrate it. This additional content will then be available for anyone to view with (but separate from) the official List Entry.

Alongside the nationally listed assets found on the National Heritage List for England are locally listed assets. Best known are conservation areas, but local authorities can also create lists of locally valued assets. Most archaeological sites of significance are not scheduled, but rely on local identification and management for their protection.

LISTED BUILDINGS

Listing is the most commonly encountered type of statutory protection of heritage assets. A listed building (or structure) is one that has been granted protection as being of special architectural or historic interest. The older and rarer a building is, the more likely it is to be listed. Buildings less than 30 years old are listed only if they are of very high quality and under threat. Listing is mandatory: if special interest is believed to be present, then the Department for Digital, Culture, Media and Sport has a duty to add the building to the List.

Listed buildings are graded I, II* and II. Grade I buildings are of outstanding interest, and II* are particularly important buildings of more than special interest; together they amount to 8% of all listed buildings. The remaining 92% are of special interest and are listed grade II. There are over 377,000 entries on the NHLE of buildings of special architectural or historic interest. Entries on the statutory list sometimes group together a number of separate buildings: a terrace will be counted as one entry, rather than as separate units. Entries on this Register reflect how buildings are grouped and recorded on the statutory List.

Structures can occasionally have dual List entries (be both listed as buildings and scheduled as monuments). In such cases, scheduling controls take precedence.

SCHEDULED MONUMENTS

Scheduled monuments include single archaeological sites and complex archaeological landscapes. Nearly 20,000 examples have been listed because of their national importance. Scheduled monuments are not graded. They cover human activity from the Paleolithic era, such as cave sites, to 20th century military and industrial remains. For the millennia before written history, archaeology is the only testament to innumerable generations of people of whom there is no other record. The later 20th century saw unprecedented changes to the landscape. As a result, some types of historic sites that once were commonplace began to become rare. Those that survive often represent just small islands of what once characterised broad sweeps of our towns and countryside.

Although protected by law, scheduled monuments are still at risk from a wide range of processes and intense pressures outside of the planning system. These include damage from cultivation, forestry and, often most seriously of all, wholly natural processes such as scrub growth, animal burrowing and coastal erosion. Scheduling is discretionary, and many archaeological sites of potential importance are not scheduled. Instead, they are managed through the planning system and other regimes.

REGISTERED PARKS AND GARDENS

There are over 1,600 landscapes on the current Historic England Register of Historic Parks and Gardens of Special Historic Interest. These registered landscapes are graded I, II* or II, and include private gardens, public parks and cemeteries, rural parkland and other green spaces. They are valued for their design and cultural importance, and are distinct from natural heritage designations.

Inclusion on the Historic England Register of Historic Parks and Gardens brings no statutory controls, but there is a clear presumption in favour of upholding their significance in government planning guidance, so they do gain protection. Local authorities are required to consult Historic England on applications affecting sites registered as grade I or II*, and the Gardens Trust on sites of all grades. The setting of other listed heritage assets can also protect registered landscapes.

REGISTERED BATTLEFIELDS

Historic England's Register of Historic Battlefields was set up in 1995, and is our youngest category of listing. Its aim is to protect and promote those sites where history was made through military engagement which can be securely identified on the ground. They range from the Battle of Maldon (991) to Sedgemoor (1685): almost half date from the period of the civil wars in the mid-17th century. These special places, where often thousands were killed, deserve our recognition and respect. Recently, additions have been made to the Register of Historic Battlefields for the first time since its creation. There are now 46 registered battlefields.

Protection is needed to prevent encroachment through inappropriate development, or insensitive (and damaging) metal detecting, which can permanently alter the archaeological record. As with registered parks and gardens, there is a clear presumption in favour of protecting registered battlefields in government planning policy.

PROTECTED WRECK SITES

There are over 50 protected wreck sites in England, which represent a tiny proportion of the 33,000 or so pre-1945 wrecks and recorded casualties that are known to lie in the territorial waters. Wreck sites can be of importance for different reasons: the distinctive design or construction of a ship, the story it can tell about its past, its association with notable people or events and its cargo. The Protection of Wrecks Act 1973 empowers the appropriate Secretary of State to list a restricted area around a vessel to protect it or its contents from unauthorised interference, and Historic England administers the attendant licensing scheme for divers seeking access.

CONSERVATION AREAS

Conservation areas are listed by local authorities and are areas of particular architectural or historic interest, the character or appearance of which it is desirable to preserve or enhance. For 50 years, ever since the 1967 Civic Amenities Act, conservation areas have proved a highly effective mechanism for managing change on an area-wide basis.

There are currently nearly 10,000 conservation areas in England including town and city centres, suburbs, industrial areas, rural landscapes, cemeteries and residential areas. They form the historic backcloth to national and local life and are a crucial component of local identity.

Criteria for inclusion on the Register

RISK ASSESSMENTS

Heritage assets included on the Register are risk assessed according to the nature of the site rather than the type of listing. Building or structure assessments are used for secular listed buildings and structural scheduled monuments, typically masonry remains. Archaeology assessments are used for scheduled earthworks and below-ground remains. Thus a scheduled monument may appear on the Register in either or both the building and structure and the archaeology sections, depending upon what puts it at risk. Listed buildings that are in use as places of worship are assessed using the places of worship assessment. Registered parks and gardens, conservation areas, battlefields and protected wreck sites have their own assessments because they each have their own particular characteristics and factors that may put them at risk.

BUILDINGS AND STRUCTURES

To be considered for inclusion on the Register, buildings or structures must be:

- listed on the National Heritage List for England;
- a grade I or II* listed building;
- a grade II listed building in London;
- a structural scheduled monument with upstanding remains;
- in secular (non-worship) use.

Buildings or structures are assessed on the basis of condition and, where applicable, occupancy (or use) reflecting the fact that a building which is occupied is generally less vulnerable than one that is not.

Occupancy (or use) is assessed as 'vacant', 'part occupied', 'occupied', 'not applicable', or occasionally, 'unknown'. Many structures fall into the 'not applicable' category, for example: ruins, walls, gates, headstones or boundary stones.

Condition is assessed as 'very bad', 'poor', 'fair' or 'good'. The condition of buildings or structures on the Register is typically very bad or poor, but can be fair or, very occasionally, good. This reflects the fact that some buildings or structures are vulnerable because they are empty, underused or face redundancy without a new use to secure their future. Assessing vulnerability in the case of buildings in fair condition necessarily involves judgement and discretion. A few buildings remain on the Register in good condition, having been repaired or mothballed, but still awaiting a new use or occupancy.

Buildings or structures are removed from the Register when they are fully repaired/consolidated, and their future secured either through occupation and use, or through the adoption of appropriate management.

PLACES OF WORSHIP

To be considered for inclusion on the Register, places of worship must be listed grade I, grade II* or grade II on the National Heritage List for England, and be used as a public place of worship at least six times a year.

Places of worship are assessed on the basis of condition only. If a place of worship is in very bad or poor condition, it is added to the Register. This includes places of worship which are generally in fair or good condition but have major problems with one key element, like the tower.

Historic England has visited and assessed listed places of worship considered to be in poor or very bad condition according to local assessments. Those that are identified as at risk are included on the Register.

Once on the Register, places of worship can move through the condition categories (e.g. from very bad to poor, to fair, even good) as repairs are implemented and the condition improves, until they are fully repaired and can be removed from the Register. This means that there are some places of worship in good condition on the Register but with outstanding issues still to be resolved at the time when they were assessed.

ARCHAEOLOGY

To be considered for inclusion on the Register, archaeological sites must be listed as scheduled monuments and included on the National Heritage List for England.

Archaeology assessments cover scheduled earthworks and buried archaeology. The risk assessment is based on their condition and vulnerability, the trend in their condition, and their likely future vulnerability. A site's condition is expressed in terms of the scale and severity of adverse effects on it, ranging from 'extensive significant problems' to 'minor localised problems'. Archaeological entries are removed from the Register once sufficient progress has been made to address the identified issues, and a significant reduction in the level of risk has been demonstrated.

PARKS AND GARDENS

To be considered for inclusion on the Register, parks and gardens must be listed as grade I, grade II* or grade II and included on the National Heritage List for England. Parks and gardens are assessed in terms of condition and vulnerability. Steps being taken by owners to address problems are also taken into consideration.

Parks and gardens assessed as being at risk are typically affected by development and neglect. They have frequently been altered by development or are faced with major change. The original function of these landscapes has often changed and divided ownership leads to the loss of their cohesive historic design.

Park and garden entries are removed from the Register once steps have been taken to address issues and positive progress is being made.

BATTLEFIELDS

To be considered for inclusion on the Register, battlefields must be listed and included on the National Heritage List for England. Battlefields deemed to be at risk of loss of cultural significance are included on the Register.

The principal risks and threats are:

- development pressure e.g. encroachment of buildings;
- pressures of particular use within the site e.g. arable cultivation;
- damage e.g. unregulated metal detecting.

Battlefields are removed from the Register either when damaging activities cease/are managed, or when threats recede due to effective planning.

WRECK SITES

To be considered for inclusion on the Register, wrecks must be listed and included on the National Heritage List for England. Wreck sites are assessed based on their current condition, vulnerability and the way they are being managed.

Wrecks are vulnerable to both environmental and human impacts. Risks that contribute to inclusion on the Register range from unauthorised access to erosion and fishing damage. The monitoring process ensures that the significance of the site is identified and maintained. In spite of the inherent difficulties in caring for this type of site, careful management must be maintained.

Wrecks are removed from the Register once an appropriate management and monitoring regime is operational.

CONSERVATION AREAS

Historic England has asked every local authority in England to complete (and update as appropriate) a survey of its conservation areas, highlighting current condition, threats and trends. Conservation areas that are deteriorating, or are in very bad or poor condition and not expected to change significantly in the next three years, are defined as being at risk.

The approach taken to assess conservation areas at risk has been refined since the first survey in 2008/2009. The information provides a detailed assessment of each conservation area. An overall category for condition, vulnerability and trend is included for each conservation area on this Register. Conservation areas identified as at risk in 2009, but not reassessed since using the revised methodology, are included on the Register but with limited information.

Conservation areas are removed from the Register once plans have been put in place to address the issues that led to the conservation area being at risk, and once positive progress is being made.

Reducing the risks

One of the primary aims of the <u>Historic England</u> <u>Corporate Plan 2017-2020</u> is protecting places through Heritage at Risk grants and advice, thereby reducing the risk to heritage assets. In order to achieve this aim we are working to:

- better understand the nature and extent of risk
- encourage others to save and re-use heritage at risk
- build the capacity of the sector to deliver solutions for heritage at risk
- provide advice and grant aid to help remove sites from the Register.

Dedicated Heritage at Risk teams in our nine regional offices are tasked with achieving this aim.

Whilst each type of heritage asset and individual site will require its own approach and solution, there are some general approaches that are relevant to all 'at risk' assets. Finding solutions for heritage at risk requires working in close partnership with owners, local planning authorities and a wide variety of other organisations. The provision of clear advice is essential to further understanding of heritage at risk.

Maintenance and occupation or use (where appropriate) are essential in preventing heritage from becoming at risk. Maintenance of assets already at risk can prevent them from decaying further. Without maintenance, the cost of repair and consolidation escalates, the challenge for owners and occupiers increases, and the scope for affordable solutions declines.

The Heritage at Risk Register helps us understand what factors lead to heritage assets becoming at risk, what action is most likely to influence their condition and where resources can be focused to best effect. Historic Environment Records and local heritage at risk registers, maintained by local authorities, are additional repositories of information on local historic assets. They underpin the work of local authority historic environment services and can help improve the protection, conservation and management of assets.

Historic England provides a wide range of published guidance on reducing the risks, including: finding partners, funding, new uses for heritage assets, and enforcing urgent works and repairs. These are available to download from our website, <u>www.historicengland.org.uk</u>. Key publications and guidance are listed on pages XV-XVI.

BUILDINGS AND STRUCTURES

Our nine regional teams can help owners, developers and Local Authorities better understand buildings and

structures at risk, and advise on necessary repairs. They can help commission specialist surveys, help with feasibility studies and with brokering solutions. In particularly difficult cases, they can draw on the expertise of Historic England's national advisers specialising in structural engineering, quantity surveying, development economics, enforcement and planning law.

Historic England can help with access to funding. We have two principal grant streams ourselves: Repair Grants for Heritage at Risk and Section 17 Management Agreements, which are smaller grants for scheduled monuments. More information on funding can be found on the <u>Historic England</u> website. The support of other grant providers, including the Heritage Lottery Fund, the Architectural Heritage Fund and Natural England, is also critical.

We know how useful our own Register is in managing risk, prioritising action and engaging partners. We are therefore working with local authorities to encourage them to develop strategies for tackling buildings in poor condition. These strategies should include the use of enforcement powers; '<u>Stopping the Rot</u>' is our published guidance on this. Our legal team can provide training and support for local authorities considering enforcement action. In certain circumstances we can also provide <u>grant aid</u> to underwrite the cost of serving Urgent Works and Repairs Notices.

Building preservation trusts (BPTs) offer a tried and tested way of saving buildings at risk. We have close links with the <u>Architectural Heritage Fund</u> and fund their regional support officers to work across the country. They help BPTs and other notfor-profit organisations to access funding, carry out feasibility studies and develop solutions for buildings at risk. The <u>Heritage Network Trust</u> also provides information about support officers and BPTs. Guidance and case studies are available on the <u>Historic England</u> website.

PLACES OF WORSHIP

Historic places of worship are cared for by thousands of volunteers throughout the country. Sometimes these treasured buildings will require major repairs. However, regular maintenance will help prevent minor problems developing into unnecessary crises. Keeping drains and gutters clear is essential: the overflowing gutter soon soaks the wall beneath, rots the roof timbers behind it and makes the whole building vulnerable. In some areas congregations group together to engage reputable contractors at competitive rates to clear gutters and rainwater goods. Such cooperation enables them to get good quality work carried out at

HERITAGE AT RISK 2017 / WEST MIDLANDS

reasonable prices by firms that understand historic buildings. The practical resources created by the <u>Maintenance</u> <u>Cooperatives Project</u> run by the Society for the Protection of Ancient Buildings are still available from their website. These are a great starting point for local groups wanting to work together to do basic, regular maintenance safely.

The Heritage Lottery Fund welcomes applications from places of worship seeking to do repairs, develop facilities or welcome more visitors. Grants of up to $\pounds 100k$ are available from Our Heritage and over $\pounds 100k$ from the Heritage Grants programme but congregations are free to apply to any of the <u>Heritage</u> <u>Lottery Fund programmes.</u>

The Government's Listed Places of Worship scheme, enabling the reclaiming of VAT on eligible repairs, maintenance and authorised alterations, is available to all listed places of worship, whether they have obtained grants or are funding work themselves. Local and national charities also offer grants.

Historic England supports congregations wanting to keep their places of worship in use and recognises the need for appropriate new facilities such as kitchens and toilets that are sensitive to the building's special character. Our <u>advice web pages</u> help congregations understand how changes can be achieved.

A network of support officers, employed locally but part-funded by Historic England, offers direct advice and encouragement to congregations. Projects to achieve repairs and develop necessary new facilities for both the community and visitors are breathing a new lease of life into these treasured parts of our heritage.

ARCHAEOLOGY

The continued excellent progress which is being made with reducing the number of scheduled monuments on the Register continues to demonstrate the value which owners and land managers are placing upon the positive management of archaeological sites.

The large majority of the 19,853 scheduled monuments in England are on land classified as agricultural. Effective information sharing with Natural England and Defra is therefore of great importance for prioritising management action and for targeting agrienvironment grant schemes to best effect. This has been especially important under the Countryside Stewardship Scheme, where our advice has resulted in the removal of 32 sites from being at risk this year. Historic England, Natural England and local authority curators have collaborated on developing a web portal for the scheme which provides local advice to support farmers and landowner applications. Our work in partnership with Natural England on agri-environment schemes has removed 801 scheduled monuments from the Register since 2009. We also continue to work closely with local trusts, volunteers and the Heritage Lottery Fund to identify the nationally important monuments for enhanced conservation, presentation and access projects.

Loss and damage as a consequence of arable cultivation remains the greatest source of risk to scheduled monuments on the Register, affecting 38% of archaeological entries on it. The Conservation of Scheduled Monuments in Cultivation (COSMIC) project has provided updated risk assessments for all sites affected by arable cultivation on the Register. It provides bespoke recommendations for each monument, enabling cultivation to continue where it does not present a risk. It will also be an important tool for advising owners on the longer term management of their monuments as the existing ten year Environmental Stewardship agreements expire.

Although great progress has been made, analysis of entries on the Register shows that unmanaged woodland, tree, scrub and bracken growth remains one of the most widespread causes of long-term damage to both urban and rural archaeological sites - even if the effects are not as visible or as immediately destructive as other processes. In most cases simple, low cost but regular maintenance is the key. The delivery of this will always be reliant upon the help and goodwill of landowners.

PARKS AND GARDENS

Although a statutory list, the Register of Historic Parks and Gardens of Special Historic Interest in England in itself brings no additional statutory powers, instead it is used in the development control process to provide a valuable tool for the protection of the sites it includes. The Government's National Planning Policy Framework (NPPF) stresses the desirability of sustaining and enhancing the significance of all heritage assets and finding viable uses consistent with their conservation.

The NPPF states that great weight must be given to the conservation of sites included on the Register of Historic Parks and Gardens of Special Historic Interest and that substantial harm or loss of such features can only be justified in exceptional cases.

A great many historic parks and gardens are either privately owned or held in trust. In addition, local authorities are responsible for nearly all the public parks and cemeteries in our towns and cities. Registered parks and gardens are typically large, complex heritage assets, many of them in multiple ownership. It can take years to identify and implement proposals to improve their condition and trajectory. To help reduce the risks, Historic England encourages and works with owners to develop conservation management strategies. Landscape architects working in our Heritage at Risk teams can help tailor conservation management plans and funding packages for individual landscape features or whole sites. We work with partners, such as Natural England and the Heritage Lottery Fund, to help source funding to secure sustainable futures for parks and gardens at risk.

BATTLEFIELDS

As with registered parks and gardens, the Register of Historic Battlefields brings no additional statutory controls to registered battlefields, but the NPPF makes it clear that registered battlefields are of equal significance to scheduled monuments, buildings listed grade I and II*, registered parks and gardens and protected wreck sites. Therefore, the positive conservation and management of registered battlefields is a core element of current heritage legislation.

Historic England continues to work with owners to develop management plans for registered battlefields and, in appropriate cases, contribute towards the cost of management plans. We work to develop positive landscape strategies with owners and partners such as Defra through Environmental Stewardship schemes. In some circumstances, we may encourage the conversion from arable to pasture of especially sensitive locations to protect battlefield archaeology from the effects of ploughing and as part of a wider drive to prevent unauthorised or damaging metal detecting.

Historic England also continues to encourage greater access to battlefields and the improvement of their amenity value and visitors' understanding of the impact these dramatic historic events had on our development as a nation.

Local authorities can also invite comments from the Battlefields Trust on planning applications affecting the setting of registered battlefield sites.

WRECK SITES

At the strategic level, the major sources of risk to protected wreck sites have been identified. In terms of high priority sites, practical requirements have also been implemented through conservation management plans and appropriate intervention.

Risks to protected historic wreck sites can often be reduced through education, provision of marker buoys, or planning policies that take full account of their national importance. However, some sites require significant resources to stabilise their condition or to carry out detailed archaeological assessments of their conservation requirements. Although Historic England has statutory power to allocate funds to promote the preservation and maintenance of protected wreck sites, its financial resources can solve only a small proportion of the problems.

In spite of the inherent difficulties with caring for this type of site, careful management must be maintained if we are to avoid the loss of wreck sites. It is therefore close cooperation between the owners of protected wreck sites (where known), authorised divers and all organisations charged with care for the marine and coastal environment, that will make the real difference to their long term survival. Practical advice on the management of historic wreck sites, whether at the coast edge or under water, is available from <u>Historic England</u>.

CONSERVATION AREAS

Looking after conservation areas is a responsibility shared by those of us who live, work or do business in them, as well as those of us whose job it is to manage them or make decisions about their future.

The reasons conservation areas become at risk are difficult to address as they can cover large areas of land; they include streets, spaces, archaeology and trees as well as buildings and structures and therefore involve many different owners and approaches to management.

Local authorities complete the Conservation Areas Survey, providing us with an understanding of what is particularly affecting the character and appearance of conservation areas, what is working well or what is putting them at risk. Strong planning policies, guidance and a clear management strategy for individual conservation areas, backed up by effective enforcement, are all critical in managing change in these areas. Local authorities across the country continue to see their resources reduced, and this is making their task more difficult to deliver. Armed with the information provided by conservation area surveys, we, local authorities and other partners will have the evidence to direct resources much more accurately towards those conservation areas at greatest risk.

There are opportunities for members of the local community to get involved with protecting and enhancing their conservation area, either individually or through groups. Some local groups have helped to prepare character appraisals and management plans for conservation areas whilst others have carried out their own assessments to identify management issues.

Key statistics

BUILDINGS AND STRUCTURES

- Nationally, 840 (3.8%) of grade I and II* listed buildings (excluding places of worship) are on the Register. In the West Midlands the percentage is 4.4% (85 listed secular buildings).
- 8 building or structure entries have been removed from the 2016 West Midlands Register because their futures have been secured, and 2 have been added.
- 62.4% of buildings or structures (118) on the West Midlands baseline 1999 Register have been removed because their futures have been secured, compared with the national figure of 62.4%.

PLACES OF WORSHIP

- Nationally, 6.3% of listed places of worship are on the Register. In the West Midlands, 6.9% (101) are on the Register.
- 15 places of worship have been removed from the West Midlands Register following repair work, and 16 have been added.

ARCHAEOLOGY

- 2,480 (12.5%) of England's 19,855 scheduled monuments are on the Register. 165 (11.7%) of the 1,408 scheduled monuments in the West Midlands are on the Register.
- 11 archaeology entries have been removed from the 2016 West Midlands Register for positive reasons, and 2 have been added.
- 50.8% of archaeology entries (132) on the West Midlands baseline 2009 Register have been removed for positive reasons, compared with the national figure of 45.7%.

• Nationally, damage from arable cultivation is the greatest cause of risk affecting 38.3% of archaeological entries on the Register. In the West Midlands the proportion is 34.1%.

PARKS AND GARDENS

- 96 (5.8%) of England's 1,652 registered parks and gardens are on the Register. Of the 154 registered parks and gardens in the West Midlands, 8 (5.2%) are on the Register.
- No park and garden entries were added or removed from the 2016 West Midlands Register.

BATTLEFIELDS

• Of the 46 registered battlefields in England, 4 (8.7%) are on the Register. Of the 6 registered battlefields in the West Midlands, none are on the Register.

WRECK SITES

• Of the 52 protected wreck sites around England's coast, 4 (7.7%) are on the Register. There are no protected wreck sites in the West Midlands.

CONSERVATION AREAS

- 8,494 of England's 9,868 conservation areas have been surveyed by local authorities and 512 (6.0%) are on the Register. Of the 798 conservation areas in the West Midlands, 726 have been surveyed and 57 (7.9%) are on the Register.
- 3 conservation areas have been removed from the 2016 West Midlands Register for positive reasons and 4 have been added.

HISTORIC ENGLAND FUNDING

• £1.51 million in grant was spent on 32 entries on the West Midlands Register during 2016/17.

Risk assessments of heritage assets are based on the nature of the site. Buildings and structures include listed buildings (excluding listed places of worship) and structural scheduled monuments; archaeology assessments cover earthworks and buried archaeology.

Publications and guidance

Historic England has produced the following publications relating to heritage at risk, including:

<u>Assessment of Heritage at Risk from</u> <u>Environmental Threat: Key Message (</u>2013)

COSMIC 3 – Grappling with a 140-Year-Old Conservation Problem (2014) – <u>Historic</u> <u>England Research News 21</u>, available online

<u>Counting our Heritage: a Heritage at Risk Survey</u> for High Peak Staffordshire Moorlands by <u>Community Volunteers</u> (2013)

Heritage at Risk 2010 - Report (2010)

Heritage at Risk: Conservation Areas (2009)

<u>Heritage at Risk 2017 – national summary leaflet</u> and regional summary leaflets for: East Midlands,

and <u>regional summary leaflets</u> for: East Midlands, East of England, London, North East, North West, South East, South West, West Midlands, and Yorkshire.

<u>Heritage at Risk Online Register</u> – detailed listings for: East Midlands, East of England, London, North East, North West, South East, South West, West Midlands, and Yorkshire can be downloaded from our website or viewed on an interactive database.

How to Assess the Condition of Historic Buildings – an online introduction to assessing condition.

<u>Monuments at Risk (2008)</u> – summary of scheduled monuments at risk for: East Midlands, East of England, London, North East, North West, South East, South West, West Midlands, and Yorkshire.

Protected Wreck Sites at Risk: A Risk Management Handbook (2008)

Stopping the Rot: A Guide to Enforcement Action to Save Historic Buildings (2016)

Vacant Historic Buildings: An Owner's Guide to Temporary Uses, Maintenance and Mothballing (2011)

HERITAGE AT RISK ON THE WEB

To find out more about the Heritage at Risk programme visit <u>Heritage at Risk</u> where you will find an interactive database providing detailed information on all heritage sites at risk nationally.

Details of all nationally designated historic places in England are available in one place on the <u>National Heritage List for England</u> online database. Further information about the different classes of designated heritage assets, including listed buildings, scheduled monuments, registered parks and gardens, registered battlefields and protected wreck sites can be viewed at the same address.

GUIDANCE NOTES AND APPLICATION FORMS FOR GRANTS

<u>Historic England Grant Schemes</u> – online overview of all our current grant schemes, including the Repair Grants for Heritage at Risk scheme.

<u>Grants to Local Authorities to Underwrite Urgent</u> <u>Works Notices</u>

Acquisition Grants to Local Authorities to Underwrite <u>Repairs Notices</u>

Repair Grants for Heritage at Risk

CONSERVATION ADVICE AND GUIDANCE

The following publications are among the numerous guidance documents available for free on our website – <u>Historic England Advice</u>.

Caring for Our Shipwreck Heritage: Guidelines on the First Aid Treatment and Conservation Management of Finds Recovered from Designated Wreck Sites Resulting from Licensed Investigations (2012)

<u>Conservation Area Designation, Appraisal</u> <u>and Management (2016)</u>

<u>Conservation Principles, Policies and Guidance</u> for the Sustainable Management of the <u>Historic Environment (</u>2008)

<u>Conservation and Management of War</u> <u>Memorial Landscapes (</u>2016)

The Conservation, Repair and Management of War Memorials (2015) Guidance on Constructive Conservation

Guidance on Improving Streets and Public Spaces

Guidance on Looking after Historic Buildings

<u>Guidance on Looking after Historic Cemeteries and</u> <u>Burial Grounds</u>

<u>Guidance on Looking after Historic Parks, Gardens</u> and Landscapes

Guidance on Looking after Places of Worship

<u>Guidance on Protecting the Rural Historic</u> <u>Environment</u>

Guidance on Tackling Heritage Crime

<u>Heritage Works: a Toolkit of Best Practice in</u> <u>Heritage Regeneration (2017)</u>

<u>Latest Advice and Guidance</u> – this page highlights our most recent advice and guidance on a wide range of heritage-related topics.

Managing Local Authority Heritage Assets: Some Guiding Principles for Decision Makers (2017)

<u>Metal Theft from Historic Buildings. Prevention,</u> <u>Response and Recovery</u> (2017)

<u>Practical Building Conservation</u> – revised ten-part series: Building Environment; Concrete; Conservation Basics; Earth, Brick & Terracotta; Roofing, Glass & Glazing; Metals; Mortars, Renders & Plasters; Stone; Timber (2012–2015)

<u>Pillars of the Community: the Transfer of Local</u> <u>Authority Heritage Assets (2015)</u>

Post-War Public Art: Protection, Care and Conservation (2016)

<u>Scheduled Monument Consents: A</u> <u>Guide for Owners and Occupiers</u> (2014)

<u>The Disposal of Heritage Assets: Guidance Note</u> <u>for Government Departments and</u> <u>Non Departmental Public Bodies (</u>2010)

<u>The Installation of Telecommunications Equipment,</u> <u>Including Broadband and Mobile, in Churches and</u> <u>Other Listed Places of Worship</u> (2017)

Key to the entries

The Register includes the following risk assessment types:

- Building or structure (grade I and II* listed buildings, grade II listed buildings in London and structural scheduled monuments)
- Place of worship
 - (grade I, II* and II listed buildings)
- Archaeology (scheduled monuments – earthworks and buried archaeology)
- Park and garden
 (Registered parks and gardens)
- Battlefield
 - (Registered battlefields)
- Wreck site
 - (Protected wreck sites)
- Conservation area
 - (Conservation areas)

Details are given here for all risk assessment types even if entries are not present in the Regional Register.

ORDER

Entries are grouped and ordered alphabetically, first by County (dark grey bands) or Unitary Authority (light grey bands), and then by Local Planning Authority (National Park/Unitary Authority/District or Borough).

A blank band denotes the end of a county and the beginning of a unitary authority.

Sites that straddle more than one local planning authority are included under the lead authority.

Within each planning authority, entries are grouped by risk assessment type in the following order:

- Buildings or structures
- Places of worship
- Archaeology
- Parks and gardens
- Battlefields
- Wreck sites
- Conservation areas

Within each risk assessment type, entries are ordered alphabetically by parish, locality and street/site name (except for conservation areas and protected wreck sites which are ordered by site name only).

LISTING

The principal listing type is noted for each entry and includes:

- Listed Building (LB) grade I or II*
- Listed Place of Worship grade I, II* or II
- Scheduled Monument (SM)
- Registered Park and Garden (RPG) grade I, II* or II
- Registered Battlefield (RB)
- Protected Wreck Site (PWS)
- Conservation Area (CA)

Other listing types that apply to a given site, including location within a World Heritage Site (WHS), are also noted.

If an entry is a dual list entry (both listed and scheduled), 'and' rather than a comma is used (eg 'Scheduled Monument and Listed Building grade I'). If a scheduled monument entry is a dual list entry with a number of listed buildings, each is separated by a semicolon.

The National Heritage List Entry Number is included for all entries (except conservation areas). If a site has dual list entries, all relevant List Entry Numbers are noted.

CONDITION

For buildings (including places of worship), condition is graded as: 'very bad', 'poor', 'fair' and 'good'.

For sites that cover areas (scheduled monuments (archaeology assessments), parks and gardens, battlefields and wreck sites) one overall condition category is recorded. The category may relate only to the part of the site or monument that is at risk and not the whole site:

- extensive significant problems
- generally unsatisfactory with major localised problems
- generally satisfactory but with significant localised problems
- generally satisfactory but with minor localised problems
- optimal
- unknown (noted for a number of scheduled monuments that are below-ground and where their condition cannot be established)

For conservation areas, condition is categorised as: 'very bad', 'poor', 'fair' and 'optimal'.

If a site has suffered from heritage crime it is noted in the summary. Heritage crime is defined as any offence which harms the heritage asset or its setting and includes arson, graffiti, lead theft and vandalism.

OCCUPANCY/USE

For buildings (excluding places of worship) that can be occupied or have a use, the main vulnerability is vacancy or under-use. Occupancy (or use) is noted as follows:

- vacant
- part occupied
- occupied
- unknown
- not applicable

VULNERABILITY

Principal vulnerability is noted for archaeology assessments and may relate only to the part of the site that is at risk, and include:

- animal burrowing
- arable ploughing
- coastal erosion
- collapse
- deterioration in need of management
- scrub/tree growth
- visitor erosion

For parks and gardens, battlefields, wreck sites and conservation areas, vulnerability is noted as high, medium or low.

PRIORITY CATEGORY

Priority for action is assessed on a scale of A to F, where 'A' is the highest priority for a site which is deteriorating rapidly with no solution to secure its future, and 'F' is the lowest priority.

For buildings and structures and places of worship the following priority categories are used as an indication of trend and as a means of prioritising action:

- A Immediate risk of further rapid deterioration or loss of fabric; no solution agreed
- B Immediate risk of further rapid deterioration or loss of fabric; solution agreed but not yet implemented
- C Slow decay; no solution agreed
- D Slow decay; solution agreed but not yet implemented
- E Under repair or in fair to good repair, but no user identified; or under threat of vacancy with no obvious new user (applicable only to buildings capable of beneficial use)
- F Repair scheme in progress and (where applicable) end use or user identified; or functionally redundant buildings with new use agreed but not yet implemented

For battlefields and wreck sites the following priority categories are used as a means of prioritising action:

- A No action/strategy identified or agreed (where trend is declining or unknown)
- B Action/strategy agreed but not yet implemented (where trend is declining or unknown)
- C No action/strategy identified or agreed (where trend is stable or improving)
- D Action/strategy agreed but not yet implemented (where trend is stable or improving)
- E Monitoring as appropriate (any trend)
- F Action implemented/strategy underway/scheme in progress (any trend)

Previous year priority categories are given in brackets, otherwise 'New entry' is noted.

'New entry – re-assessed' indicates an existing site on the Register that has been re-assessed using a different risk assessment methodology and is included on this year's Register under the new assessment type.

TREND

Trend for archaeology entries, parks and gardens, battlefields and wreck sites may relate only to the part of the site that is at risk and is categorised as:

- declining
- stable
- improving
- unknown

For conservation areas trend is categorised as:

- deteriorating
- deteriorating significantly
- no significant change
- improving
- improving significantly
- unknown

OWNERSHIP

A principal ownership category is given for each entry, and if sites are in divided ownership, a 'multiple' ownership category is noted.

CONTACT

This is the member of the Historic England local team who acts as a first point of contact for the case, and to whom enquiries should be addressed.

For conservation areas, the contact is the conservation/planning officer at the relevant local planning authority (indicated by 'LPA').

We are not in any sense agents for the owners of the sites included, but we will endeavour to put people in touch with them where appropriate.

- CA Conservation Area
- HE Historic England
- HLF Heritage Lottery Fund
- LB Listed Building
- LPA Local Planning Authority
- NP National Park
- PWS Protected Wreck Site
- RB Registered Battlefield
- RPG Registered Park and Garden
- SM Scheduled Monument
- UA Unitary Authority
- WHS World Heritage Site

Entries on the Register by local planning authority

Local planning authority	Building and structure entries	Place of worship entries	Archaeology entries	Park and garden entries	Battlefield entries	Wreck site entries	Conservation area entries
HEREFORDSHIRE, COUNTY	OF (UA)	1		-			
Herefordshire, County of (UA)	15	27	21	I	0	0	2
SHROPSHIRE (UA)			1	1	1		
Shropshire (UA)	25	21	42	0	0	0	I
STAFFORDSHIRE		1		1	1		
Cannock Chase	0	0	0	0	0	0	0
East Staffordshire	I	I	2	0	0	0	2
Lichfield	3	1	3	0	0	0	I
Newcastle-under-Lyme	3	0	1	0	0	0	0
Peak District (NP)	I	0	2	0	0	0	0
South Staffordshire	I	0	2	0	0	0	0
Stafford	2	0	3	0	0	0	3
Staffordshire Moorlands	6	2	2	0	0	0	2
Tamworth	I	0	0	0	0	0	0
STOKE-ON-TRENT, CITY O	F (UA)					-	
Stoke-on-Trent, City of (UA)	6	3	0	0	0	0	5
TELFORD AND WREKIN (U	A)						
Telford and Wrekin (UA)	2	2	5	0	0	0	0
WARWICKSHIRE							
North Warwickshire	9	1	5	0	0	0	0
Nuneaton and Bedworth	2	0	0	0	0	0	0
Rugby	0	0	9	I	0	0	0
Stratford-on-Avon	3	7	10	0	0	0	2
Warwick	3	2	7	2	0	0	0
WEST MIDLANDS							
Birmingham	10	6	1	0	0	0	9
Coventry	6	2	2	0	0	0	3
Dudley	I	5	2	0	0	0	4
Sandwell	2	0	2	0	0	0	2
Solihull	0	0	0	0	0	0	0
Walsall	0	2	0	0	0	0	6
Walsall / Sandwell [†]	0	0	0	I	0	0	0
Wolverhampton, City of	I	4	0	0	0	0	9
WORCESTERSHIRE							
Bromsgrove	I	4	0		0	0	I
Malvern Hills	3	5	3		0	0	1
Redditch	0		2	0		0	
Worcester	2	I	0			0	I
Wychavon	5		6	I	0	0	0
Wyre Forest	3						
TOTAL	7	101	132	8	0	0	57

 † Sites that cross local planning authority boundaries

HEREFORDSHIRE, COUNTY OF (UA) The remains of a late CI2 and CI4 abbey. The Gatehouse SITE NAME: Gatehouse buildings at Wigmore Abbey, Ğrange, comprises two buildings, one is without a roof and in very poor condition. Survey work to inform conservation is Adforton required. Structural assessment by Historic England in 2011 Scheduled Monument and Listed indicated that elements of collapse were likely, some DESIGNATION: Building grade I, 2 LBs collapse of the outer skin of stonework has since taken place. CONDITION: Very bad OCCUPANCY: N/A PRIORITY CATEGORY: A (A) © Historic England OWNER TYPE: Private LIST ENTRY NUMBER: 1005359 and 1179921 Contact: Aimee Henderson 0121 625 6854



	SITE NAME:	Ruined Church of St Mary, Avenbury	A ruined C12 church. The tower stands to full height, the roof survived to the mid C20 but has fallen in. The walls of
-	DESIGNATION:	Scheduled Monument and Listed Building grade II*	the nave and chancel are half collapsed and survive only to a few feet in places. Fragments of decorated interior plaster survive. Vegetation clearance has been carried out by the
-	CONDITION:	Very bad	owners under a Historic England Management Agreement. The walls are generally stable but are highly exposed.
	OCCUPANCY:	Vacant/not in use	
	PRIORITY CATEGORY:	A (A)	
	OWNER TYPE:	Private	
	LIST ENTRY NUMBER:	1005356 and 1349633	Contact: Bill Klemperer 0121 625 6847

© Historic England

	SITE NAME:	Belmont House, Clehonger	Late C18 country house by James Wyatt, extended and
	DESIGNATION:	Listed Building grade II*	remodelled by EW Pugin c1860. Some holding repairs have been carried out and the building is watertight. There
	CONDITION:	Fair	are some areas of weathering and deterioration. Resolution lies in finding and funding an appropriate and
	OCCUPANCY:	Part occupied/part in use	sustainable solution for the building, this should be encouraged through the planning process.
	PRIORITY CATEGORY:	E (E)	
	OWNER TYPE:	Commercial company	
	LIST ENTRY NUMBER:	1167079	Contact: Sarah Lewis 0121 625 6846
	EIST EIGHT HOUDER.	110/0/7	CONTACT. JAI AN LEWIS OT ZT 023 0070

© Historic England



© Historic England



Sec. 1	SITE NAME:	Clifford Castle, Clifford	Ruins of a late C13 Marcher castle. A repair scheme has
NA STATE	DESIGNATION:	Scheduled Monument and Listed Building grade I	been developed with a Historic England Repair Grant for repairs to the motte and gatehouse following earlier fencing and propping to some of the remains in 2013. Vegetation
	CONDITION:	Poor	clearance and masonry consolidation works are now ongoing and due to complete in the second half of 2017.
All and	OCCUPANCY:	N/A	
2	PRIORITY CATEGORY:	F (D)	
	OWNER TYPE:	Private	
	LIST ENTRY NUMBER:	1001774 and 1167903	Contact: Chris Miners 0121 625 6835

	SITE NAME:	Craswall Priory ruins, Craswall	The remains of one of only three Grandmontine houses in
	DESIGNATION:	Scheduled Monument and Listed Building grade II	England dating from 1220 to 1225. The severely exposed position has contributed to the priory's decline. An Historic England Management Agreement previously addressed
	CONDITION:	Poor	management of vegetation and urgent repairs to the piscina. Further consolidation and the repair of exposed
	OCCUPANCY:	N/A	and deteriorating architectural details have been
	PRIORITY CATEGORY:	E (D)	undertaken within a new Natural England stewardship scheme. Much of the fabric remains vulnerable and a future
	OWNER TYPE:	Private, multiple owners	phase of repairs is planned.
© Historic England	LIST ENTRY NUMBER:	1014536 and 1342128	Contact: Jez Bretherton 0121 625 6855

PRIORITY CATEGORIES

Immediate risk of further rapid deterioration or loss of fabric; no А

- solution agreed. Immediate risk of further rapid deterioration or loss of fabric; В solution agreed but not yet implemented.
- С Slow decay; no solution agreed.
- Slow decay; solution agreed but F not yet implemented.

D

Е

Under repair or in fair to good repair, but no user identified; or under threat of vacancy with no obvious new user (applicable only to buildings capable of beneficial use).

Repair scheme in progress and (where applicable) end use or user identified; or functionally redundant buildings with new use agreed but not yet implemented.

NOTE Last year's priority category is shown in brackets (otherwise, New Entry is noted).

- CA LB
- LPA
- Conservation Area Listed Building Local Planning Authority National Park NP
- RPG
- Registered Park and Garden Scheduled Monument SM
- UA WHS Unitary Authority World Heritage Site

ALT A	SITE NAME:	Huntington Castle, Huntington	Castle remains CI3 or earlier. The motte and inner bailey
	DESIGNATION:	Scheduled Monument and Listed Building grade II	are surrounded by a ditch and outer bailey. Traces of a curtain wall and CI3 semi circular tower have survived in a fair condition although they were very overgrown. Work
	CONDITION:	Poor	to control vegetation is being carried out by the owner an a new access track has been created. Unstable stonework
	OCCUPANCY:	N/A	needs consolidating following unsuccessful attempts to
	PRIORITY CATEGORY:	C (C)	secure funding for the site via environmental stewardship schemes.
	OWNER TYPE:	Private	
© Historic England	LIST ENTRY NUMBER:	1002939 and 1157544	Contact: Aimee Henderson 0121 625 6854
	SITE NAME:		C12 keep analoged by inner beiley and exten analogues
	DESIGNATION:	Lyonshall Castle, Lyonshall Scheduled Monument and Listed Building grade II	C13 keep enclosed by inner bailey and outer enclosures. The owners are undertaking maintenance of the earthworks in accordance with Historic England advice. Much vegetation control has been carried out. A survey
A MARCAN	CONDITION:	Poor	was carried out to inform masonry repair and consolidation. The first phase of which was completed in
Alani Street	OCCUPANCY:	N/A	late 2016, facilitated by an Historic England Management
	PRIORITY CATEGORY:	A (F)	Agreement. A second phase is planned for the keep and remaining sections at risk.
	OWNER TYPE:	Private	5
© Historic England	LIST ENTRY NUMBER:	1001720 and 1301287	Contact: Aimee Henderson 0121 625 6854
	SITE NAME:	Outbuilding east of Marstow Court (formerly listed as the	Reputedly associated with manor of the Knights Hospitallers who held lands in Marstow and probably

	SITE NAME:	Outbuilding east of Marstow Court (formerly listed as the Granary at Marstow), Marstow	Reputedly associated with manor of the Knights Hospitallers who held lands in Marstow and probably originally a house, C15. Built of sandstone rubble under a
	DESIGNATION:	Listed Building grade II*	Welsh slate roof with C18 and C19 alterations. The building is now in agricultural use. The stonework and
	CONDITION:	Poor	pointing are generally in poor condition, there are slipped and missing roof slates and the windows and doors are in
	OCCUPANCY:	Part occupied/part in use	poor condition. A scheme for conversion was approved
	PRIORITY CATEGORY:	D (D)	several years ago, but works are yet to take place.
	OWNER TYPE:	Private	
	LIST ENTRY NUMBER:	1214715	Contact: Aimee Henderson 0121 625 6854

	SITE NAME:	Barn and attached cowhouse built onto Glibes Farmhouse, Michaelchurch Escley	A four bay barn with an extra bay for a cow house, and further loft bay linking to farmhouse which has collapsed. Probably C18 in date. A temporary metal sheet roof
	DESIGNATION:	Listed Building grade II*	protects the building which is unused and in need of comprehensive repair. The owner has no proposals for the
	CONDITION:	Very bad	repair of the building, and its future is uncertain.
	OCCUPANCY:	Vacant/not in use	
	PRIORITY CATEGORY:	C (C)	
	OWNER TYPE:	Private	
© Historic England	LIST ENTRY NUMBER:	1223446	Contact: Rhodri Evans 0121 625 6886

SITE NAME: Glibes Farmhouse, Michaelchurch Escley DESIGNATION: Listed Building grade II* CONDITION: Poor OCCUPANCY: PRIORITY CATEGORY OWNER TYPE: LIST ENTRY NUMBER:

© Historic England

© Historic England

	Vacant/not in use	fallen masonry
ſ:	C (C)	stacks are dete necessary.
	Private	,
:	1223549	Contact: Rhod

A remote farmhouse probably C17 with C18 alterations. The walls are of thin coursed rubble stone. The roof was of stone tiles but has been temporarily replaced in metal sheet. The building is unoccupied and in need of comprehensive repair. A programme of urgent works including repair of the temporary roof and rebuilding of fallen masonry has improved its condition but the chimney eriorating and further long term repairs are

dri Evans 0121 625 6886

PRIORITY CATEGORIES

Immediate risk of further rapid deterioration or loss of fabric; no А

- solution agreed. Immediate risk of further rapid deterioration or loss of fabric; В solution agreed but not yet implemented.
- C Slow decay; no solution agreed.
- Slow decay; solution agreed but F not yet implemented. Under repair or in fair to good repair, but no user identified; or under threat of vacancy with no

D

Е

use).

Repair scheme in progress and (where applicable) end use or user identified; or functionally redundant buildings with new use agreed but not yet implemented. obvious new user (applicable only to buildings capable of beneficial

NOTE Last year's priority category is shown in brackets (otherwise, New Entry is noted).

- CA LB
- LPA
- Conservation Area Listed Building Local Planning Authority National Park NP RPG
 - Registered Park and Garden Scheduled Monument
- SM
- UA Unitary Authority WHS World Heritage Site

	SITE NAME:	Urishay Castle, Peterchurch	Remains of C12 motte castle, a ruined C17 house and a
	DESIGNATION:	Scheduled Monument and Listed Building grade II*	partly ruined C16 chapel. The chapel is stable and in good condition, the C17 house is not. Without a roof the masonry is disintegrating. Lintels are failing and in danger of
	CONDITION:	Poor	collapse. An assessment of the structure to establish the survival of medieval fabric and development of a strategy
	OCCUPANCY:	N/A	are required.
	PRIORITY CATEGORY:	A (A)	
	OWNER TYPE:	Private	
Historic England	LIST ENTRY NUMBER:	1014547 and 1099487	Contact: Bill Klemperer 0121 625 6847
1 E	SITE NAME:	Snodhill Castle, Snodhill, Peterchurch	Snodhill Castle was a key element in the Norman line of defence through the English and Welsh Marches.
ALL ALL	DESIGNATION:	Scheduled Monument and Listed Building grade II*	Ownership of the site has now transferred to the Snodhill Castle Preservation Trust. A Historic England Repair Grant has been awarded for recording and consolidation of the
	CONDITION:	Very bad	remains including the motte, gatehouse and bastion walls.
	OCCUPANCY:	N/A	A further Historic England Management Agreement is also in place to tackle the wider scrub issues and erect fencing.
	PRIORITY CATEGORY:	F (B)	Both grant aided projects are now on site with vegetation clearance and masonry consolidation due to be completed
	OWNER TYPE:	Charity (heritage)	during the second half of 2017.
Historic England	LIST ENTRY NUMBER:	1015168 and 1172756	Contact: Sarah Lewis 0121 625 6846
	SITE NAME:	Court Farmhouse, Preston Wynne	A former hall house dating from the CI4 which retains a spere truss and cruck truss of high architectural quality.
	DESIGNATION:	Listed Building grade II*	This building is now used for storage with residential accommodation in the later C17 house which was added
	CONDITION:	Poor	to the south end. Grant aid achieved essential stabilisation and roofing works but the condition of the building
	OCCUPANCY:	Part occupied/part in use	continues to decline.
- CANT	PRIORITY CATEGORY:	C (C)	
	OWNER TYPE:	Private	
Historic England	LIST ENTRY NUMBER:	1099380	Contact: Sarah Lewis 0121 625 6846
1	SITE NAME:	Post-Medieval house at Willey Court, Willey	This monument includes the buried, earthwork and upstanding remains of the post-medieval house and
Allen	DESIGNATION:	Scheduled Monument	gardens at Willey Court. The owners are in negotiations with Historic England to determine an appropriate strategy
	CONDITION:	Poor	for consolidation and management of the site, following or
The Section	OCCUPANCY:	N/A	from previous successful agreements. Countryside Stewardship was being considered to facilitate repairs to
	PRIORITY CATEGORY:	A (A)	the remaining stonework but the site is not eligible for the current Natural England scheme.
Contraction The state	OWNER TYPE:	Private	current Natural England scheme.
Historic England	LIST ENTRY NUMBER:	1017251	Contact: Aimee Henderson 0121 625 6854
Á	SITE NAME:	Church of St Andrew, Wolferlow	Early C12 church restored in 1863 by Kempson. Of stone construction under a clay tile roof with timber framed
	DESIGNATION:	Listed Building grade II*	tower and shingle spire. The church has not been used for worship since 2006 and sits in an isolated location.
	CONDITION:	Poor	Rainwater goods are absent and the roof has slipped and
W A	OCCUPANCY:	Vacant/not in use	broken tiles. A sale has now been agreed by The Church Commissioners and a proposal for re-use as a dwelling has
A REAL AND A			hear approved but not implemented

© Historic England

DESIGNATION:	Listed Building grade II*	worship since 2006 and sits in an isolated location.
CONDITION:	Poor	Rainwater goods are absent and the roof has slipped an broken tiles. A sale has now been agreed by The Churc
OCCUPANCY:	Vacant/not in use	Commissioners and a proposal for re-use as a dwelling
PRIORITY CATEGORY:	D (C)	been approved but not implemented.
OWNER TYPE:	Religious organisation	
LIST ENTRY NUMBER:	1217197	Contact: Sarah Lewis 0121 625 6846

PRIORITY CATEGORIES

- Immediate risk of further rapid deterioration or loss of fabric; no А
- B Immediate risk of further rapid deterioration or loss of fabric; solution agreed.
 C Slow decay; no solution agreed.

 D Slow decay; solution agreed but F not yet implemented.
 E Under repair or in fair to good repair, but no user latentified; or under threat of vacancy with no obvious new user (applicable only to buildings capable of beneficial use) use).

Repair scheme in progress and (where applicable) end use or user identified; or functionally redundant buildings with new use agreed but not yet implemented.

NOTE Last year's priority category is shown in brackets (otherwise, New Entry is noted).

- CA Conservation Area LB Listed Building LPA Local Planning Authon NP National Park RPG Registered Park and 0 SM Scheduled Monumen UA Unitary Authority WHS World Heritage Site
 - Conservation Area Listed Building Local Planning Authority National Park Registered Park and Garden Scheduled Monument



	SITE NAME:	Church of St Mary, Abbey Dore, Abbey Dore	Large parish church created in c1634 from the derelict Abbey church of the dissolved Cistercian Dore Abbey. The
	DESIGNATION:	Listed Place of Worship grade I, SM	c1220 transepts crossing and chancel remain with a C17 tower inserted on the south east angle of the crossing. There are repair issues with the roof and drainage from this
-	CONDITION:	Poor	tower as well as the sandstone ashlar walling. The sandstone slates of all the main roofs have been renewed
ł	PRIORITY CATEGORY:	C (C)	except the north transept chapel roof which still has the
	OWNER TYPE:	Religious organisation	original slates. These have failed and are leaking and need urgent re-slating.
	LIST ENTRY NUMBER:	1099794	Contact: Chris Miners 0121 625 6835

© Historic England



1	SITE NAME:	Church of St Peter, Birley, Birley with Upper Hill	Small parish church in a large level churchyard in the middle of a scattered village. CI2 and CI3 nave and chancel and
	DESIGNATION:	Listed Place of Worship grade I	late C14 south chapel. The west tower is c1200. Heritage Lottery Fund and Historic England Repair Grant for Places
	CONDITION:	Poor	of Worship funded repairs in 2004 have remedied tower roof problems and the stonework to the chancel and
1	PRIORITY CATEGORY:	A (A)	vestry. However the sandstone rubble stonework is still
A. CAR	OWNER TYPE:	Religious organisation	poor on the tower and south chapel gable.
	LIST ENTRY NUMBER:	1081970	Contact: Chris Miners 0121 625 6835

© Historic England

	SITE NAME:	Church of St Michael, Brampton Abbotts, Brampton Abbotts	A small rural C15 parish church. The sandstone roof slates over the nave and chancel are in a poor condition with water ingress causing falls of ceiling plaster. The building is currently closed for worship. However, the Churches ConservationTrust Regeneration Group is working with the Brampton Abbotts Regeneration Group to develop new uses for the building, alongside worship. A Heritage Lottery Fund Grant for Places of Worship was awarded in 2016 and project development is underway.
Mini M	DESIGNATION:	Listed Place of Worship grade II*	
	CONDITION:	Poor	
and all a second second	PRIORITY CATEGORY:	D (D)	
	OWNER TYPE:	Religious organisation	
Constant Section	LIST ENTRY NUMBER:	1099258	Contact: Chris Miners 0121 625 6835

© Historic England

SITE NAME:	Church of St Barnabas, Brampton Bryan	Small rural parish church notable for its construction duing the Civil War Commonwealth. Still Gothic in style it
DESIGNATION:	Listed Place of Worship grade I	incorporates a double hammerbeam trusses roof which creates a large hall space to house the traditional church
CONDITION:	Poor	spaces of nave and chancel. The tiled roof has come to th end of its life and urgent repairs are needed to limit the harm to the roof structure.
PRIORITY CATEGORY:	C (New entry)	
OWNER TYPE:	Religious organisation	
LIST ENTRY NUMBER:	79943	Contact: Chris Miners 0121 625 6835
	DESIGNATION: CONDITION: PRIORITY CATEGORY: OWNER TYPE:	Brampton BryanDESIGNATION:Listed Place of Worship grade ICONDITION:PoorPRIORITY CATEGORY:C (New entry)OWNER TYPE:Religious organisation

© Historic England



Tiny chapel in the grounds of Brockhampton Park. Built in SITE NAME: Chapel at Brockhampton Park, Brockhampton 1798 by Byfield in the Gothic Revival style of a nave and west tower. Grey sandstone ashlar with battlemented Listed Place of Worship grade parapets on the 'show' sides but coursed rubble and conventional eaves to the north. Structurally deflected slate DESIGNATION: II*, RPG grade II roof. The ashlar stone mouldings are heavily eroded. CONDITION: Poor PRIORITY CATEGORY: C (C) OWNER TYPE: Religious organisation LIST ENTRY NUMBER: 1349630 Contact: Chris Miners 0121 625 6835

© Historic England

PRIORITY	CATEGORIES

- Immediate risk of further rapid deterioration or loss of fabric; no А
- solution agreed. Immediate risk of further rapid deterioration or loss of fabric; В solution agreed but not yet implemented.
- C Slow decay; no solution agreed.
- Slow decay; solution agreed but F not yet implemented.

D

Е

Under repair or in fair to good repair, but no user identified; or under threat of vacancy with no obvious new user (applicable only to buildings capable of beneficial use).

Repair scheme in progress and (where applicable) end use or user identified; or functionally redundant buildings with new use agreed but not yet implemented.

NOTE Last year's priority category is shown in brackets (otherwise, New Entry is noted).

- CA
- LB LPA
- Conservation Area Listed Building Local Planning Authority National Park
- NP RPG
- Registered Park and Garden Scheduled Monument SM
- UA WHS Unitary Authority World Heritage Site

	SITE NAME:	Church of St Peter, Bromyard, Bromyard and Winslow	Large medieval civic church in the centre of Bromyard. The 2006 and 2011 Quinquennial Inspections identified
	DESIGNATION:	Listed Place of Worship grade I, CA	stonework and roof repairs as necessary. The roof valleys and slate roof have now been repaired with a Listed Place of Worship Roof Repairs Grant in 2016. A leaking flat roo to the vestry still needs repair.
	CONDITION:	Poor	
-	PRIORITY CATEGORY:	D (D)	
and the second s	OWNER TYPE:	Religious organisation	
	LIST ENTRY NUMBER:	1307758	Contact: Chris Miners 0121 625 6835

© Historic England

	SITE NAME:	Church of St James, Cradley, Cradley	Large parish church of sandstone with tiled roofs. Large west tower, six bay nave and lower chancel mostly C14 with north aisle added in 1869. The tower needs roof and masonry repair. The north aisle floor has structural faults due to timber decay. A Heritage Lottery Fund Grant for Places of Worship was awarded in 2016 and the project is being developed.
the h	DESIGNATION:	Listed Place of Worship grade II*, CA	
	CONDITION:	Poor	
1 / 1	PRIORITY CATEGORY:	D (C)	
- Andrews	OWNER TYPE:	Religious organisation	
	LIST ENTRY NUMBER:	1082298	Contact: Chris Miners 0121 625 6835
1			

© Historic England

	SITE NAME:	Church of St Mary, Craswall	Small rural parish church. Continuous nave and chancel
Tring	DESIGNATION:	Listed Place of Worship grade II*	with belfry and south entrance porch. Sandstone slate roofs with Welsh slate to the north pitch. Sandstone
<u>ل</u>	CONDITION:	Very bad	rubble walls partly rendered with sandstone ashlar window tracery. Timber boarded belfry. The walls have severe
и., и	PRIORITY CATEGORY:	A (A)	open jointing, structural cracking and the render is falling. The roof slates are failing. The rainwater goods have part fallen.
	OWNER TYPE:	Religious organisation	
	LIST ENTRY NUMBER:	1078203	Contact: Chris Miners 0121 625 6835

© Historic England

	SITE NAME:	Church of St Michael, Croft Park, Croft and Yarpole	Small parish church set next to Croft Castle on a National Trust site. Small sandstone rubble nave and chancel with a
	DESIGNATION:	Listed Place of Worship grade I, RPG grade II*	slate roof mostly from a 1515 rebuilding. The west end wa remodelled in late C17 with an ogee capped cupola. The cupola leadwork has fallen off and been neatly replaced
	CONDITION:	Poor	with a temporary felt covering. However, the felt has a short lifespan and urgent replacement of the lead is still
	PRIORITY CATEGORY:	C (C)	required.
No.	OWNER TYPE:	Religious organisation	
	LIST ENTRY NUMBER:	1166506	Contact: Chris Miners 0121 625 6835

© Historic England



	SITE NAME:	Chapel of St Silas, Bollingham, Eardisley	Small chapel of three bays, and a nave and chancel. Rebuilt between 1865 and 1867 with the addition of south porch
	DESIGNATION:	Listed Place of Worship grade II*	and bellcote. The nave roof is CI4 and the roof is covered with sandstone slates. These are heavily overgrown with
	CONDITION:	Very bad	moss and ferns, decaying the slates. Holes have appear in the slates covering both roof pitches. The interior is
	PRIORITY CATEGORY:	A (A)	netted to catch falls of plaster from the roof lining.
	OWNER TYPE:	Religious organisation	
	LIST ENTRY NUMBER:	1157325	Contact: Chris Miners 0121 625 6835

© Historic England

PRIORITY CATEGORIES

Immediate risk of further rapid deterioration or loss of fabric; no А

- Immediate risk of further rapid deterioration or loss of fabric; solution agreed but not yet В implemented.
- C Slow decay; no solution agreed.
- D Slow decay; solution agreed but F not yet implemented.
 E Under repair or in fair to good repair, but no user lidentified; or under threat of vacancy with no obvious new user (applicable only to buildings capable of beneficial use) use).

Repair scheme in progress and (where applicable) end use or user identified; or functionally redundant buildings with new use agreed but not yet implemented.

NOTE Last year's priority category is shown in brackets (otherwise, New Entry is noted).

- CA Conservation Area LB Listed Building LPA Local Planning Authon NP National Park RPG Registered Park and 0 SM Scheduled Monumen UA Unitary Authority WHS World Heritage Site
 - Conservation Area Listed Building Local Planning Authority National Park Registered Park and Garden Scheduled Monument

	SITE NAME:	Church of St John the Baptist, Upper Road, Eastnor, Eastnor	Large parish church. Rebuilt by GG Scott in 1852, with the exception of the C14 west tower, C13 arcade and C12
	DESIGNATION:	Listed Place of Worship grade I, CA	south doorway. Generally sandstone ashlar in the C13 style and with tiled roofs. The sandstone ashlar of the tower is ir poor condition with cracking, erosion and open jointing.
T	CONDITION:	Poor	
	PRIORITY CATEGORY:	C (C)	
Re-	OWNER TYPE:	Religious organisation	
101	LIST ENTRY NUMBER:	1266756	Contact: Chris Miners 0121 625 6835

© Historic England



1	SITE NAME:	Church of St Giles, Goodrich, Goodrich	Grade II* parish church in the centre of a small village. C13 core, a mid to late C14 slim west tower with a tall spire,
	DESIGNATION:	Listed Place of Worship grade II*	north aisle, south porch and chancel. Altered and restored in the late C19 with addition of the organ chamber. Major
-	CONDITION:	Poor	damp ingress problems which need urgent repairs to prevent further deterioration of the external stonework
1	PRIORITY CATEGORY:	F (D)	and the internal decay of the timber floors. A Heritage
	OWNER TYPE:	Religious organisation	Lottery Fund Grant for Places of Worship was awarded in 2016 and repair work is underway.
	LIST ENTRY NUMBER:	1157263	Contact: Chris Miners 0121 625 6835

© Historic England

	SITE NAME:	Church of St John the Baptist, Grendon Bishop, Grendon Bishop	Parish church built in the 1780s which now looks Victorian in character. The church has severe damp problems and slipped tiles are allowing water into the chancel.
	DESIGNATION:	Listed Place of Worship grade II	
	CONDITION:	Very bad	
	PRIORITY CATEGORY:	A (A)	
	OWNER TYPE:	Religious organisation	
	LIST ENTRY NUMBER:	I 307 4 07	Contact: Chris Miners 0121 625 6835

© Historic England

370	SITE NAME: Church of St Dubricius, Hentland, Hentland	Small rural parish church with CII vestiges, and a CI3 and CI4 nave and chancel. Restored by JP Seddon in 1853 with	
	DESIGNATION:	Listed Place of Worship grade II*	C19 vestry and porch. The late C14 tower has structural cracking on the west side. Internal plaster has fallen in the
	CONDITION:	Poor	nave and from the chancel west end roof. The sandstone rubble walls are heavily eroded. The sandstone slate roof
	PRIORITY CATEGORY:	B (A)	pitches and the plain clay tiled pitches have slipped or are
	OWNER TYPE:	Religious organisation	missing slates and tiles. A Heritage Lottery Fund Grant for Places of Worship was awarded in 2016 and project
and the second s	LIST ENTRY NUMBER:	1288593	development is underway.
			Contact: Chris Miners 0121 625 6835

© Historic England

Large urban parish church in the city centre of Hereford. A Church of St Peter, St Peter's SITE NAME: Square, Hereford, Hereford CI3 tower and four bay arcade, chancel and south chapel, all dating to c1300. Extensively rebuilt by Thomas Listed Place of Worship grade Nicholson between 1880 and 1885. The valley between DESIGNATION: II*, CA the nave and north aisle leaks and the south pitch slate roof needs urgent renewal. CONDITION: Poor PRIORITY CATEGORY: A (A) OWNER TYPE: Religious organisation LIST ENTRY NUMBER: 1196883 Contact: Chris Miners 0121 625 6835

© Historic England

PRI	OR	ITY	CAT	EGC	DRIES	

- Immediate risk of further rapid deterioration or loss of fabric; no А
- solution agreed. Immediate risk of further rapid deterioration or loss of fabric; В solution agreed but not yet implemented.
- C Slow decay; no solution agreed.
- Slow decay; solution agreed but F not yet implemented.

D

Е

Under repair or in fair to good repair, but no user identified; or under threat of vacancy with no obvious new user (applicable only to buildings capable of beneficial use).

Repair scheme in progress and (where applicable) end use or user identified; or functionally redundant buildings with new use agreed but not yet implemented.

NOTE Last year's priority category is shown in brackets (otherwise, New Entry is noted).

- Conservation Area Listed Building Local Planning Authority National Park CA LB
- LPA
- NP RPG
- Registered Park and Garden Scheduled Monument SM
- UA Unitary Authority WHS World Heritage Site

SITE NAME: Church of St Mary, Hope under Dinmore, Hope under Dinmore Kempson in 1877 and Small but lengthy parish church on a hillside setting the A49. Heavily restored by Kempson in 1877 and	1896,
DESIGNATION: Listed Place of Worship grade II* with the small west tower and north chapel still ret C12 and C13 fabric. The north chapel gable has str	uctural
CONDITION: Poor movement and the cast iron gutters are cracked, ru and leaking. The tower sandstone rubble is heavily	sting eroded
PRIORITY CATEGORY: C (C)	Jodea.
OWNER TYPE: Religious organisation	
LIST ENTRY NUMBER: 1301623 Contact: Chris Miners 0121 625 6835	

© Historic England

	SITE NAME:	Church of St Andrew and St Mary, How Caple, How Caple	Parish church in a hillside setting overlooking the River Wye. C14 chancel with a later low pitched roof. The
	DESIGNATION:	Listed Place of Worship grade II*	tower, nave and chancel date to between 1693 and 1695, and the windows are C19. The rainwater goods are
	CONDITION:	Poor	undersized and failing. The ashlar stonework of the tower is delaminating and falling. The parapet stonework of the
	PRIORITY CATEGORY:	C (C)	tower is structurally unsound next to the tower access
	OWNER TYPE:	Religious organisation	door.
	LIST ENTRY NUMBER:	166452	Contact: Chris Miners 0121 625 6835

© Historic England

	SITE NAME:	Church of St Mary, Kings Pyon, King's Pyon	Rural parish church set on an elevated tump. Sandstone walls with both tiled and stone slate roofs. Cruciform in
	DESIGNATION:	Listed Place of Worship grade I	plan, including a C12 nave, C13 south transept, C14 chancel and tower and a C19 north transept and porch.
	CONDITION:	Poor	The main problems are subsidence in the north transe damp in the south walls, deteriorated stone window
	PRIORITY CATEGORY:	D (D)	mullions, and the lead roof over the organ chamber. A
	OWNER TYPE:	Religious organisation	Heritage Lottery Fund Grant for Places of Worship was awarded for the repairs in 2015 and project development
	LIST ENTRY NUMBER:	1179970	has been completed.
			Contact: Chris Miners 0121 625 6835

© Historic England

C P	SITE NAME:	Church of St James, Kinnersley	Sandstone parish church predominantly of the CI3 and
	DESIGNATION:	Listed Place of Worship grade I	CI4. Noted for a late CI9 decorative scheme by GF Bodley. The church is in regular use but the roofs,
	CONDITION:	Poor	particularly to the north, are heavily overgrown with mosses and fern growth. The interior showed significant
	PRIORITY CATEGORY:	C (C)	signs of damp, possibly associated with the poor condition of the roof. This is affecting much of the CI9 decoration.
	OWNER TYPE:	Religious organisation	of the roof. This is affecting much of the CT9 decoration.
- May	LIST ENTRY NUMBER:	1157630	Contact: Chris Miners 0121 625 6835

© Historic England

İİ H

	SITE NAME:	Church of St Matthew, Marstow	Small Victorian rural parish church of nave chancel and
	DESIGNATION:	Listed Place of Worship grade II	porch. Sandstone and limestone dressings. The stone work of the south and east walls is decaying badly. A Heritage Lottery Fund Grant for Places of Worship was awarded for
	CONDITION:	Poor	Lottery Fund Grant for Places of Worship was awarded the repairs in 2017.
	PRIORITY CATEGORY:	D (New entry)	
	OWNER TYPE:	Religious organisation	
	LIST ENTRY NUMBER:	1288414	Contact: Chris Miners 0121 625 6835
And the second se			

© Historic England

- А
- Immediate risk of further rapid deterioration or loss of fabric; no solution agreed. Immediate risk of further rapid deterioration or loss of fabric; solution agreed but not yet implemented В implemented.
- C Slow decay; no solution agreed.
- D Slow decay; solution agreed but F not yet implemented.
 E Under repair or in fair to good repair, but no user latentified; or under threat of vacancy with no obvious new user (applicable only to buildings capable of beneficial use) use).

Repair scheme in progress and (where applicable) end use or user identified; or functionally redundant buildings with new use agreed but not yet implemented.

NOTE Last year's priority category is shown in brackets (otherwise, New Entry is noted).

- Conservation Area Listed Building Local Planning Authority National Park Registered Park and Garden Scheduled Monument
- CA Conservation Area LB Listed Building LPA Local Planning Authon NP National Park RPG Registered Park and 0 SM Scheduled Monumen UA Unitary Authority WHS World Heritage Site



TE NAME:	Church of St James, Ocle Pychard	Rural parish church. Coursed rubble walled continuous nave and chancel and partly integral west tower with a
SIGNATION:	Listed Place of Worship grade II*, CA	leaded broach spire. C19 decorative clay tile roof slopes are in very poor condition and need reroofing. The rainwater goods are inadequate and in poor condition, as
ONDITION:	Poor	are the surface water drains. There are low level open joints to the external walls and some damage to dressed
IORITY CATEGORY:	C (C)	stonework.
WNER TYPE:	Religious organisation	
T ENTRY NUMBER:	1276199	Contact: Chris Miners 0121 625 6835

© Historic England



	SITE NAME:	Church of St Peter, Pipe and Lyde, Pipe and Lyde	Small parish church set at the end of a village and facing the A49. Late C12 nave and C14 chancel largely rebuilt by F
1	DESIGNATION:	Listed Place of Worship grade II*	Kempson in 1874 who also added the broach spire to the C13 tower. The roof needs repair and work is also needed
	CONDITION:	Poor	to the tower. A Heritage Lottery Fund and Historic England Repair Grant for Places of Worship was awarded
C. AL	PRIORITY CATEGORY:	D (D)	in 2012 to enable repairs but works are yet to begin.
5	OWNER TYPE:	Religious organisation	
Sr.	LIST ENTRY NUMBER:	1172739	Contact: Chris Miners 0121 625 6835

© Historic England

	SITE NAME:	Church of St Andrew, Pixley, Pixley	Small single cell rural parish church in a farmyard setting. C13 core with C14 chancel and roof. The integral bellcote
	DESIGNATION:	Listed Place of Worship grade II*	is C19 with C17 windows. A Heritage Lottery Fund and Historic England Repair Grant for Places of Worship aided
	CONDITION:	Poor	project repaired the roof, bellcote and rainwater system. However, structural instability needs repair in the north
	PRIORITY CATEGORY:	C (C)	east corner, as well as the timber framed entrance porch.
	OWNER TYPE:	Religious organisation	
	LIST ENTRY NUMBER:	1098989	Contact: Chris Miners 0121 625 6835

© Historic England

SITE NAME:	Church of the Holy Trinity, Preston Wynne	Small isolated parish church. C18 single cell nave/chancel with west tower. Coursed and dressed sandstone walls
DESIGNATION:	Listed Place of Worship grade II*	with plain clay tile roofs. The east, south and tower walls require repairs, including bedding copings, pointing,
CONDITION:	Poor	grouting and repair to stone work. A Heritage Lottery Fund Grant for Places of Worship was awarded in 2016
PRIORITY CATEGORY:	C (C)	and project development is underway.
OWNER TYPE:	Religious organisation	
LIST ENTRY NUMBER:	1302088	Contact: Chris Miners 0121 625 6835
	DESIGNATION: CONDITION: PRIORITY CATEGORY: OWNER TYPE:	Preston Wynne Preston Wynne DESIGNATION: Listed Place of Worship grade II* CONDITION: Poor PRIORITY CATEGORY: C (C) OWNER TYPE: Religious organisation

© Historic England

	SITE NAME:	Church of St Mary, Staunton on Wye, Staunton on Wye	Large rural parish church high in a hillside village overlooking the River Wye. The nave has a C12 core, the
	DESIGNATION:	Listed Place of Worship grade I	west tower is CI3 and the chancel and porch date from CI8. The hipped tiled roof has holes and the nave
	CONDITION:	Poor	sandstone slate roof has slipped slates. The gutter on the north side has failed. The internal plaster is damp affected
	PRIORITY CATEGORY:	B (B)	and part fallen. A Heritage Lottery Fund Grant for Places of Worship was awarded in 2016 and is being developed.
	OWNER TYPE:	Religious organisation	of Worship was awarded in 2016 and is being developed.
	LIST ENTRY NUMBER:	1166457	Contact: Chris Miners 0121 625 6835

© Historic England

PRIORITY CATEGORIES

- Immediate risk of further rapid deterioration or loss of fabric; no А
- Immediate risk of further rapid deterioration or loss of fabric; solution agreed but not yet В implemented.
- C Slow decay; no solution agreed.
- D Slow decay; solution agreed but F not yet implemented.
 E Under repair or in fair to good repair, but no user latentified; or under threat of vacancy with no obvious new user (applicable only to buildings capable of beneficial use) use).

Repair scheme in progress and (where applicable) end use or user identified; or functionally redundant buildings with new use agreed but not yet implemented.

NOTE Last year's priority category is shown in brackets (otherwise, New Entry is noted).

- CA Conservation Area LB Listed Building LPA Local Planning Authon NP National Park RPG Registered Park and 0 SM Scheduled Monumen UA Unitary Authority WHS World Heritage Site Conservation Area Listed Building Local Planning Authority National Park Registered Park and Garden Scheduled Monument

	SITE NAME:	Church of St Mary, Stoke Edith, Stoke Edith	Large parish church, rebuilt by the Foleys of Stoke Edith Park in 1740 in the Palladian style by Henry Flitcroft. The
	DESIGNATION:	Listed Place of Worship grade I	C14 tower with truncated spire was retained. The roof leaks, causing rot in the nave beam and falls in the ornate
	CONDITION:	Very bad	plasterwork. The ashlar stone facings are eroding severely. A few stones have fallen from the tower and spire.
	PRIORITY CATEGORY:	A (A)	
	OWNER TYPE:	Religious organisation	
	LIST ENTRY NUMBER:	1099825	Contact: Chris Miners 0121 625 6835

© Historic England

39	SITE NAME:	Church of St Peter and St Paul, Church Road, Weobley, Weobley	Large parish church at the edge of the village of Weobley. C13 nave and flanking aisles with C14 chancel extension and north west tower. There is currently no solution to the
	DESIGNATION:	Listed Place of Worship grade I, CA	problem of flaking sandstone ashlar on the tower and spire, however it is being managed by high level metal guards and ground level fencing.
	CONDITION:	Poor	
	PRIORITY CATEGORY:	C (C)	
	OWNER TYPE:	Religious organisation	
© Historic England	LIST ENTRY NUMBER:	1301343	Contact: Chris Miners 0121 625 6835

SITE NAME:	Dinedor Camp, Dinedor		
DESIGNATION:	Scheduled Monument	LIST ENTRY NUMBER:	1001758
CONDITION:	Generally unsatisfactory with major localised problems	TREND:	Declining
PRINCIPAL VULNERABILITY:	Scrub/tree growth	NEW ENTRY?:	Yes
OWNER TYPE:	Other not for profit group	CONTACT:	Bill Klemperer 0121 625 6847
SITE NAME:	Blackfriars Friary, preaching cross and cemetery, ar	nd hospital and cha	pel of St John in Hereford, Hereford
DESIGNATION:	Scheduled Monument, 3 LBs, part in CA	LIST ENTRY NUMBER:	1010797
CONDITION:	Generally satisfactory but with significant localised problems	TREND:	Declining
PRINCIPAL VULNERABILITY:	Natural erosion - localised/limited	NEW ENTRY?:	Yes
OWNER TYPE:	Local authority	CONTACT:	Bill Klemperer 0121 625 6847
SITE NAME:	Promontory fort on Dorstone Hill, Dorstone		
DESIGNATION:	Scheduled Monument	LIST ENTRY NUMBER:	1014544
CONDITION:	Generally satisfactory but with significant localised problems	TREND:	Declining
PRINCIPAL VULNERABILITY:	Scrub/tree growth	NEW ENTRY?:	No
OWNER TYPE:	Private	CONTACT:	Aimee Henderson 0121 625 6854
SITE NAME:	Roman settlement, Ford and Stoke Prior / Humber		
DESIGNATION:	Scheduled Monument	LIST ENTRY NUMBER:	1005322
CONDITION:	Unknown	TREND:	Unknown
PRINCIPAL VULNERABILITY:	Arable ploughing	NEW ENTRY?:	No
OWNER TYPE:	Private	CONTACT:	Aimee Henderson 0121 625 6854

PRIORITY CATEGORIES

Immediate risk of further rapid deterioration or loss of fabric; no А

- Immediate risk of further rapid deterioration or loss of fabric; solution agreed but not yet В
- implemented. C Slow decay; no solution agreed.

 D Slow decay; solution agreed but F not yet implemented.
 E Under repair or in fair to good repair, but no user lidentified; or under threat of vacancy with no obvious new user (applicable only to buildings capable of beneficial use) use).

Repair scheme in progress and (where applicable) end use or user identified; or functionally redundant buildings with new use agreed but not yet implemented.

NOTE Last year's priority category is shown in brackets (otherwise, New Entry is noted).

- CA Conservation Area LB Listed Building LPA Local Planning Authon NP National Park RPG Registered Park and 0 SM Scheduled Monumen UA Unitary Authority WHS World Heritage Site
 - Conservation Area Listed Building Local Planning Authority National Park Registered Park and Garden Scheduled Monument

SITE NAME:	Moated site 360m north of Joanshill Farm, Fownhope / Mordiford			
DESIGNATION:	Scheduled Monument	LIST ENTRY NUMBER:	1019853	
CONDITION:	Generally unsatisfactory with major localised TREND: Decli problems		Declining	
PRINCIPAL VULNERABILITY:	Deterioration - in need of management	NEW ENTRY?:	No	
OWNER TYPE:	Unknown	CONTACT:	Aimee Henderson 0121 625 6854	
SITE NAME:	Bowl barrow 460 metres south of Milton Cross, P	embridge		
DESIGNATION:	Scheduled Monument	LIST ENTRY NUMBER:	1014103	
CONDITION:	Generally unsatisfactory with major localised problems	Declining		
PRINCIPAL VULNERABILITY:	Arable ploughing	NEW ENTRY?:	No	
OWNER TYPE:	Private	CONTACT:	Aimee Henderson 0121 625 6854	
SITE NAME:	Ring ditches and rectilinear enclosures east of Tup	sley, Hampton Bish	ор	
DESIGNATION:	Scheduled Monument	LIST ENTRY NUMBER:	1005348	
CONDITION:	Unknown	TREND:	Unknown	
PRINCIPAL VULNERABILITY:	Arable ploughing	NEW ENTRY?:	No	
OWNER TYPE:	Private	CONTACT:	Aimee Henderson 0121 625 6854	
SITE NAME:	Row Ditch (entrenchment), Hereford			
DESIGNATION:	Scheduled Monument, part in CA LIST ENTRY NUMBER: 100		1001780	
CONDITION:	Generally unsatisfactory with major localised TREND: problems		Declining	
PRINCIPAL VULNERABILITY:	Dumping	NEW ENTRY?:	No	
OWNER TYPE:	Private, multiple owners CONTACT: Jez Bre		Jez Bretherton 0121 625 6855	
SITE NAME:	Bowl barrow 490 metres south east of Milton Cro	ss, Pembridge		
DESIGNATION:	Scheduled Monument	LIST ENTRY NUMBER:	1014112	
CONDITION:	Generally unsatisfactory with major localised problems	TREND:	Declining	
PRINCIPAL VULNERABILITY:	Arable ploughing	NEW ENTRY?:	No	
OWNER TYPE:	Private	CONTACT:	Aimee Henderson 0121 625 6854	
SITE NAME:	Huntington Castle, Huntington			
DESIGNATION:	Scheduled Monument and Listed Building grade II	LIST ENTRY NUMBER:	1002939 and 1157544	
CONDITION:	Generally satisfactory but with significant localised problems	TREND:	Improving	
PRINCIPAL VULNERABILITY:	Scrub/tree growth	NEW ENTRY?:	No	
OWNER TYPE:	Private	CONTACT:	Aimee Henderson 0121 625 6854	
SITE NAME:	Bowl barrow 550 metres south east of Milton Cro	ss, Pembridge		
DESIGNATION:	Scheduled Monument	LIST ENTRY NUMBER:	1014895	
CONDITION:	Generally unsatisfactory with major localised problems	TREND:	Declining	
PRINCIPAL VULNERABILITY:	Arable ploughing	NEW ENTRY?:	No	
OWNER TYPE:	Private	CONTACT:	Aimee Henderson 0121 625 6854	

PRIORITY CATEGORIES

Immediate risk of further rapid deterioration or loss of fabric; no А

- Immediate risk of further rapid deterioration or loss of fabric; solution agreed but not yet В
- implemented. C Slow decay; no solution agreed.

 D Slow decay; solution agreed but F not yet implemented.
 E Under repair or in fair to good repair, but no user identified; or under threat of vacancy with no obvious new user (applicable only to buildings capable of beneficial use) use).

Repair scheme in progress and (where applicable) end use or user identified; or functionally redundant buildings with new use agreed but not yet implemented.

NOTE Last year's priority category is shown in brackets (otherwise, New Entry is noted).

- CA Conservation Area LB Listed Building LPA Local Planning Authon NP National Park RPG Registered Park and 0 SM Scheduled Monumen UA Unitary Authority WHS World Heritage Site Conservation Area Listed Building Local Planning Authority National Park Registered Park and Garden Scheduled Monument

HERITAGE AT RISK 2017 / VVE	ST MIDLANDS / HEREFORDSHIRE, COUNTY OF (UA)		
SITE NAME:	Kingsland Castle, Kingsland		
DESIGNATION:	Scheduled Monument, CA	LIST ENTRY NUMBER:	1007318
CONDITION:	Generally satisfactory but with significant localised _{TREND:} problems		Declining
PRINCIPAL VULNERABILITY:	Deterioration - in need of management	NEW ENTRY?:	No
OWNER TYPE:	Private	CONTACT:	Aimee Henderson 0121 625 6854
SITE NAME:	Offa's Dyke: section north west of Holme Marsh e	xtending 615 yards	(560 metres) to the railway, Lyonshall
DESIGNATION:	Scheduled Monument	LIST ENTRY NUMBER:	1001735
CONDITION:	Generally satisfactory but with significant localised problems	TREND:	Declining
PRINCIPAL VULNERABILITY:	Development requiring planning permission	NEW ENTRY?:	No
OWNER TYPE:	Private, multiple owners	CONTACT:	Alison MacDonald 0121 625 6827
SITE NAME:	North Herefordshire Rowe Ditch, Pembridge / Sta	unton on Arrow	
DESIGNATION:	Scheduled Monument	LIST ENTRY NUMBER:	1005382
CONDITION:	Generally satisfactory but with significant localised problems	TREND:	Declining
PRINCIPAL VULNERABILITY:	Scrub/tree growth	NEW ENTRY?:	No
OWNER TYPE:	Private, multiple owners	CONTACT:	Aimee Henderson 0121 625 6854
SITE NAME:	Shell keep castle and associated fishponds at Snodh	ill, Peterchurch	
DESIGNATION:	Scheduled Monument and Listed Building grade II*	LIST ENTRY NUMBER:	1015168 and 1172756
CONDITION:	Generally unsatisfactory with major localised problems	TREND:	Declining
PRINCIPAL VULNERABILITY:	Deterioration - in need of management	NEW ENTRY?:	No
OWNER TYPE:	Mixed, multiple owners	CONTACT:	Sarah Lewis 0121 625 6846
SITE NAME:	Sutton Walls (camp), Sutton / Marden		
DESIGNATION:	Scheduled Monument	LIST ENTRY NUMBER:	1001747
CONDITION:	Extensive significant problems	TREND:	Declining
PRINCIPAL VULNERABILITY:	Dumping	NEW ENTRY?:	No
OWNER TYPE:	Private	CONTACT:	Jez Bretherton 0121 625 6855
SITE NAME:	Roman fort at Coppice House, Tedstone Wafer		
DESIGNATION:	Scheduled Monument	LIST ENTRY NUMBER:	1005363
CONDITION:	Unknown	TREND:	Unknown
PRINCIPAL VULNERABILITY:	Gardening	NEW ENTRY?:	No
OWNER TYPE:	Private, multiple owners	CONTACT:	Aimee Henderson 0121 625 6854
SITE NAME:	Wall Hills Camp, Thornbury		
DESIGNATION:	Scheduled Monument	LIST ENTRY NUMBER:	1001748
CONDITION:	Generally unsatisfactory with major localised problems	TREND:	Declining
PRINCIPAL VULNERABILITY:	Arable clipping	NEW ENTRY?:	No
OWNER TYPE:	Mixed, multiple owners	CONTACT:	Jez Bretherton 0121 625 6855

PRIORITY CATEGORIES

А

- B Immediate risk of further rapid deterioration or loss of fabric; solution agreed.
 C Slow decay; no solution agreed.

 Immediate risk of further rapid deterioration or loss of fabric; no solution agreed.
 D
 Slow decay; solution agreed but not yet implemented.
 F

 Immediate risk of further rapid deterioration or loss of fabric; solution agreed but not yet implemented.
 D
 Slow decay; solution agreed but to yet implemented.
 F

 Slow decay; solution agreed but deterioration or loss of fabric; solution agreed but not yet implemented.
 D
 Slow decay; solution agreed but repair, but no user identified; or obvious new user (applicable only to buildings capable of beneficial user)

 use).

Repair scheme in progress and (where applicable) end use or user identified; or functionally redundant buildings with new use agreed but not yet implemented.

NOTE Last year's priority category is shown in brackets (otherwise, New Entry is noted).

- CA Conservation Area LB Listed Building LPA Local Planning Authon NP National Park RPG Registered Park and 0 SM Scheduled Monumen UA Unitary Authority WHS World Heritage Site Conservation Area Listed Building Local Planning Authority National Park Registered Park and Garden Scheduled Monument

SITE NAME:	Motte and bailey, west of St Mary's Church, Walterstone				
DESIGNATION:	Scheduled Monument		LIST ENTRY NUMBER:	1001778	
CONDITION:	Generally unsatis problems	factory with major localised	TREND:	Declining	
PRINCIPAL VULNERABILITY:	Scrub/tree grow	th	NEW ENTRY?:	No	
OWNER TYPE:	Private		CONTACT:	Aimee Henderson 0121 625 6854	
SITE NAME:	Roman town of <i>J</i>	Ariconium, Weston under Penyard	1		
DESIGNATION:	Scheduled Monu	ment	LIST ENTRY NUMBER:	1005364	
CONDITION:	Generally satisfactory but with significant localised problems		TREND:	Declining	
PRINCIPAL VULNERABILITY:	Arable ploughing		NEW ENTRY?:	No	
OWNER TYPE:	Private		CONTACT:	Aimee Henderson 0121 625 6854	
SITE NAME:	Offa's Dyke: Upp south from Yazo		ng 195 yards (180 i	netres) and 370 yards (340 metres)	
DESIGNATION:	Scheduled Monu	ment	LIST ENTRY NUMBER:	1001736	
CONDITION:	Generally satisfactory but with significant localised problems		TREND:	Declining	
PRINCIPAL VULNERABILITY:	Arable clipping		NEW ENTRY?:	No	
OWNER TYPE:	Private, multiple	owners	CONTACT:	Alison MacDonald 0121 625 6827	
	SITE NAME:	Shobdon		gardens (much modified) and mid-C18	
A A A A	DESIGNATION:	Registered Park and Garden grade II, 10 LBs, 3 SMs	landscape park, part of which is open to Although some garden buildings survive, much altered: commercial fruit growing.		
ALX.	CONDITION:	Extensive significant problems	chicken farm, co	mmercial forestry and intensive agriculture	
POP WE A N	VULNERABILITY:			naracterise the historic park. Recent improvements clude new estate railings and repairs to historic walls.	
	TREND:	Stable			
	NEW ENTRY?:	No			
© Historic England	OWNER TYPE:	Mixed, multiple owners			
	LIST ENTRY NUMBER:	1000894	Contact: Kim Au	iston 0117 975 0696	

SITE NAME:	Kington		
DESIGNATION:	Conservation Area, 124 LBs, SM	NEW ENTRY ?:	No
CONDITION:	Very bad	TREND:	Deteriorating
VULNERABILITY:	Low	CONTACT:	Matthew Knight (LPA) 01432 260321
SITE NAME:	Ross-on-Wye, Ross-on-Wye / Bridstow		
SITE NAME: DESIGNATION:	Ross-on-Wye, Ross-on-Wye / Bridstow Conservation Area, 153 LBs, 4 SMs	NEW ENTRY?:	No
		NEW ENTRY?: TREND:	No Deteriorating
DESIGNATION:	Conservation Area, 153 LBs, 4 SMs		

PRIORITY CATEGORIES

Immediate risk of further rapid deterioration or loss of fabric; no А

- Immediate risk of further rapid deterioration or loss of fabric; solution agreed but not yet В implemented.
- C Slow decay; no solution agreed.

 D Slow decay; solution agreed but F not yet implemented.
 E Under repair or in fair to good repair, but no user identified; or under threat of vacancy with no obvious new user (applicable only to buildings capable of beneficial use) use).

Repair scheme in progress and (where applicable) end use or user identified; or functionally redundant buildings with new use agreed but not yet implemented.

NOTE Last year's priority category is shown in brackets (otherwise, New Entry is noted).

- CA Conservation Area LB Listed Building LPA Local Planning Authon NP National Park RPG Registered Park and 0 SM Scheduled Monumen UA Unitary Authority WHS World Heritage Site Conservation Area Listed Building Local Planning Authority National Park Registered Park and Garden Scheduled Monument

SHROPSHIRE (UA)

	SITE NAME:	Barn to west of Hall	Used as a barn for many years, this building is in fact a
	LIST ENTRY NUMBER:	1020662 and 11753 44	Contact: John Tiernan 0121 625 6839
© Historic England	OWNER TYPE:	Private	
	PRIORITY CATEGORY:	A (A)	
	OCCUPANCY:	N/A	
	CONDITION:	Very bad	England funding may be available via an existing Stewardship scheme.
AT A A	DESIGNATION:	Scheduled Monument and Listed Building grade II, 2 LBs, CA	undermined masonry. A survey was commissioned by Historic England as a basis for designing a programme of urgent repair works for discussion with the owner. Natura
	SITE NAME:	Alberbury Castle, Alberbury, Alberbury with Cardeston	Remains of tower keep from C13 castle. Rapidly eroding with rampant ivy cover and mortar erosion and
	LIST ENTRY NUMBER:	1006285 and 1366883	Contact: John Tiernan 0121 625 6839
	OWNER TYPE:	Private	
© Historic England Archive	PRIORITY CATEGORY:	A (A)	
	OCCUPANCY:	N/A	
	CONDITION:	Poor	
	DESIGNATION:	Scheduled Monument and Listed Building grade I, part in LB grade II	some blocks of masonry have fallen from high level. The owner is considering consolidation and re-roofing for domestic use.
	SITE NAME:	Wattlesborough Castle (uninhabited parts), Alberbury with Cardeston	Remains of a large square tower of castle with fine quality detailing, now without roof. Probably late C13 for Sir Robert Corbet. The wall heads are particularly vulnerable,

A.	SITE NAME:	Barn to west of Hall Farmhouse, Aston Eyre	Used as a barn for many years, this building is in fact a medieval hall with a solar wing and dates from the C15.	
A	DESIGNATION:	Listed Building grade II*	Consent has been given for conversion back to residential use. The owner is carrying out repairs and has undertaken	
	CONDITION:	Poor	a detailed recording of the stonework. Structural repairs have been carried out. Further works to the roof, windows	
	OCCUPANCY:	Vacant/not in use	and doors are planned.	
	PRIORITY CATEGORY:	F (F)		
	OWNER TYPE:	Private		
	LIST ENTRY NUMBER:	1053205	Contact: Steven McLeish 0121 625 6884	

© Historic England

1.1



SITE NAME:

DESIGNATION:

CONDITION:

OCCUPANCY:

OWNER TYPE:

PRIORITY CATEGORY:

LIST ENTRY NUMBER:

© Historic England

	SITE NAME:	Rockley Farmhouse, Chirbury with Brompton	Early C17 farmhouse with mid C20 alterations. The farmhouse is run-down but watertight. It is in need of ba
	DESIGNATION:	Listed Building grade II*	repair and maintenance work.
	CONDITION:	Poor	
	OCCUPANCY:	Occupied/in use	
	PRIORITY CATEGORY:	C (C)	
	OWNER TYPE:	Commercial company	
Historic England Archive	LIST ENTRY NUMBER:	1054405	Contact: John Tiernan 0121 625 6839

48 Mill Street, Bridgnorth

Part occupied/part in use

Fair

E (E)

Private

1177762

Listed Building grade II*, CA

© His

PRIORITY CATEGORIES

Immediate risk of further rapid deterioration or loss of fabric; no А

D

Е

- solution agreed. Immediate risk of further rapid deterioration or loss of fabric; В solution agreed but not yet implemented.
- C Slow decay; no solution agreed.
- Slow decay; solution agreed but F not yet implemented.
- Under repair or in fair to good repair, but no user identified; or under threat of vacancy with no obvious new user (applicable only to buildings capable of beneficial use).
- Repair scheme in progress and (where applicable) end use or user identified; or functionally redundant buildings with new use agreed but not yet implemented.
- NOTE Last year's priority category is shown in brackets (otherwise, New Entry is noted).

This three storey building, c1675, forms part of a

Contact: John Tiernan 0121 625 6839

building fronting the road was in poor condition but extensive repairs have been completed with the benefit of

commercial premises used as an antique centre. The oldest

funding from Historic England. Some repairs to the return

vacant, but the owners have plans for re-use. The building will no longer be at risk when it is once more re-occupied.

elevation of the building range immediately behind the front remain outstanding. The front range of the property is still

- CA LB
- LPA
- Conservation Area Listed Building Local Planning Authority National Park NP
- RPG Registered Park and Garden Scheduled Monument
- SM
- UA Unitary Authority WHS World Heritage Site
- 13

PRIORITY CATEGORY:

LIST ENTRY NUMBER:

LIST ENTRY NUMBER:

LIST ENTRY NUMBER:

SITE NAME:

DESIGNATION:

CONDITION:

OCCUPANCY:

OWNER TYPE:

D

Е

PRIORITY CATEGORY:

LIST ENTRY NUMBER:

OWNER TYPE:

F (F) Private

1307787

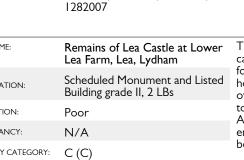
34 100	SITE NAME:	Trinity Hospital, Hospital Lane, Clun	Known as The Hospital of the Holy and Undivided Trinity, these almshouses were founded in 1607 by Henry
	DESIGNATION:	Listed Building grade II*, CA	Howard, Earl of Northampton and built in 1618. A Warden's house and chapel were added in the second half
	CONDITION:	Poor	of the C19. Parts of the perimeter wall, which incorporates a mortuary, are in very poor condition and some sections
	OCCUPANCY:	N/A	have collapsed. Large parts of the wall are colonised by
	PRIORITY CATEGORY:	D (D)	vegetation and saplings which threatens further instability and loss of integrity. A Historic England Repair Grant for
一、中国的社	OWNER TYPE:	Charity (non-heritage)	project development to quantify the repair works was accepted in 2016.
istoric England	LIST ENTRY NUMBER:	1054455	Contact: John Tiernan 0121 625 6839
	SITE NAME:	Old Hall and attached garden wall, Old Marton, Ellesmere Rural	Large farmhouse, mid to late CI6 with later additions and alterations. Timber framed with painted brick and rendered infill. The owner has repaired the roof and repairs to the
	DESIGNATION:	Listed Building grade II*	timber frame and infill panels have commenced. The adjoining C18 garden wall, of red brick with moulded stone
	CONDITION:	Poor	coping, has partially collapsed.
A MARINE WE	OCCUPANCY:	Vacant/not in use	

© Historic England

	SITE NAME:	Ludlow town walls, Ludlow	Medieval town walls in multiple ownership. Historic
	DESIGNATION:	Scheduled Monument and Listed Buildings - 8 grade II, 2 CAs	England has helped to fund a town walls management plan and the repair of substantial sections in local authority ownership. A Town Walls Trust has been established to
	CONDITION:	Poor	promote the protection and care of the walls. A major section of wall below the parish church collapsed in spring
	OCCUPANCY:	N/A	2013, Historic England has advised the Town Council of
	PRIORITY CATEGORY:	C (C)	repairs. Other small collapses have taken place on the east and west sections. Issues relating to ownership and liability
	OWNER TYPE:	Mixed, multiple owners	remain to be resolved which has delayed repair works being planned and implemented.
) Historic England		1006278 and 1219038;	Contact: John Tiernan 0121 625 6839

© Historic England

SITE NAME: DESIGNATION: CONDITION: OCCUPANCY: PRIORITY CATEGORY: OWNER TYPE:



1021064 and 1054509

Scheduled Monument

Charlcotte Furnace, Neenton

Private

Poor

N/A

C (D)

Private

1004785

1289747; 1291656; 1202827;

1202825; 1202826; 1219077;

This monument consists of fragmentary remains of a C12 castle surviving in the middle of a working farm. This was formerly a castle of the Bishops of Hereford. A Victorian house abuts the castle remains which are heavily overgrown. There is an urgent need to reduce ivy growth, to be followed by repair and consolidation of the masonry. An application for Historic England grant aid was encouraged more than three years ago but nothing has been submitted to date.

Contact: John Tiernan 0121 625 6839

Contact: Steven McLeish 0121 625 6884

CI7 blast furnace for the manufacture of pig iron from ironstone, using charcoal as fuel. A relic of the long extinct local iron industry. There are structural problems and areas of unconsolidated masonry in need of long term repair. Temporary propping has been carried out and Historic England Management Agreements have been used to control vegetation but a longer term repair solution is needed.

Contact: Jez Bretherton 0121 625 6855

© Historic England

© Historic England

PRIORITY CATEGORIES

- Immediate risk of further rapid deterioration or loss of fabric; no
- solution agreed. Immediate risk of further rapid В deterioration or loss of fabric; solution agreed but not yet implemented.
- C Slow decay; no solution agreed.
- Slow decay; solution agreed but $\ \ F$ not yet implemented. Under repair or in fair to good

repair, but no user identified; or under threat of vacancy with no obvious new user (applicable only to buildings capable of beneficial use).

Repair scheme in progress and (where applicable) end use or user identified; or functionally redundant buildings with new use agreed but not yet implemented.

NOTE Last year's priority category is shown in brackets (otherwise. New Entry is noted).

ABBREVIATIONS

- Conservation Area Listed Building CA LB
- I PA
- Local Planning Authority National Park NP
- RPG Registered Park and Garden Scheduled Monument
- SM

ŬA Unitary Authority World Heritage Site WHS

	SITE NAME:	Pentre Isaf, Oswestry	Pentre Isaf is a farm complex with an attractive courtyard
	DESIGNATION:	Listed Building grade II*	of outbuildings. The grade II* stone farmhouse is C17 but hides within it a C15 timber framed hall. The owner is
	CONDITION:	Fair	making good progress with a comprehensive programme of repairs.
	OCCUPANCY:	Vacant/not in use	
	PRIORITY CATEGORY:	F (F)	
	OWNER TYPE:	Private	
	LIST ENTRY NUMBER:	1054276	Contact: Julie Taylor 0121 625 6848

© Historic England

	SITE NAME:	Pitchford Hall, Pitchford	A large timber framed country house built c1560-70 for
	DESIGNATION:	Listed Building grade I, RPG grade II	Adam Ottley but with an earlier C14 or C15 core. This is an outstanding example of a timber framed building. Shropshire Council had undertaken a condition survey in
	CONDITION:	Fair	preparation for enforcement action. The property has now been sold and the new owners are embarking on a project
	OCCUPANCY:	Vacant/not in use	of repairs with the aim of restoring part of the building as a
	PRIORITY CATEGORY:	D (C)	family home and to convert further wings as holiday accommodation.
	OWNER TYPE:	Private	
	LIST ENTRY NUMBER:	1177907	Contact: Rhodri Evans 0121 625 6886

© Historic England

© Historic England



An elegant county house, mainly C18 extended in the C19; SITE NAME: Brogyntyn Hall, Brogyntyn Park, most of the interior is of this date. The property stands at Selattyn and Gobowen the centre of the grade II park with pleasure grounds, a Listed Building grade II*, RPG walled garden, lodges, cottages and model farm. Last used grade II, CA as offices the property has been out of use for over a decade. Planning permission for an enabling development CONDITION: Poor of housing in the grounds has been permitted to secure the OCCUPANCY: repair of the hall subject to a Section 106 agreement. Vacant/not in use Repairs to the hall have commenced and the building is PRIORITY CATEGORY: F (B) currently scaffolded. OWNER TYPE: Commercial company LIST ENTRY NUMBER: 1367373 Contact: Rhodri Evans 0121 625 6886

	SITE NAME:	Ditherington Flax Mill: Cross Building, Shrewsbury	Originally built in c1799, the cross building was rebuilt in c1812 after a fire. It comprises four storeys. The cast iron
	DESIGNATION:	Listed Building grade I, CA	frame represents the rapid development of the use of this material for fire-proofing in the first decade of the C19.
	CONDITION:	Poor	Outline planning approval was secured for the whole site in 2010, and this will form the basis of the masterplan and
	OCCUPANCY:	Vacant/not in use	future redevelopment proposals. Funding has been secured
	PRIORITY CATEGORY:	B (B)	for the first phase and works are underway; this building will be repaired in a later phase of works,
	OWNER TYPE:	Government or agency	
ngland	LIST ENTRY NUMBER:	1428700	Contact: Nick Molyneux 0121 625 6857

© Historic Engl



SITE NAME: DESIGNATION: CONDITION: OCCUPANCY: PRIORITY CATEG	SITE NAME:	Ditherington Flax Mill: Apprentice House, Shrewsbury	Former apprentice house for the Flax Mill c1812, now mothballed. Historic England is working in partnership with
	DESIGNATION:	Listed Building grade II*, CA	the local authority. Outline planning approval was secured for the whole site in 2010, and this will form the basis of
	CONDITION:	Poor	the masterplan and future redevelopment proposals. Work has commenced on the first phase of works, and this
	OCCUPANCY:	Vacant/not in use	building will form a part of a later phase.
	PRIORITY CATEGORY:	D (D)	
0	OWNER TYPE:	Government or agency	
	LIST ENTRY NUMBER:	1254855	Contact: Nick Molyneux 0121 625 6857

© Historic England

PRIORITY CATEGORIES

- Immediate risk of further rapid deterioration or loss of fabric; no А
- solution agreed. Immediate risk of further rapid deterioration or loss of fabric; В solution agreed but not yet implemented.
- C Slow decay; no solution agreed.
- Slow decay; solution agreed but F not yet implemented.

D

Е

Under repair or in fair to good repair, but no user identified; or under threat of vacancy with no obvious new user (applicable only to buildings capable of beneficial use).

Repair scheme in progress and (where applicable) end use or user identified; or functionally redundant buildings with new use agreed but not yet implemented.

NOTE Last year's priority category is shown in brackets (otherwise, New Entry is noted).

- CA
- LB LPA
- Conservation Area Listed Building Local Planning Authority National Park NP
- RPG Registered Park and Garden Scheduled Monument
- SM
- UA WHS Unitary Authority World Heritage Site

•	SITE NAME:	Ditherington Flax Mill: Flax Warehouse, Shrewsbury	Built c1810 as part of the mill's expansion, it comprises nine bays, four storeys and an attic. The cast iron frame
	DESIGNATION:	Listed Building grade I, CA	represents the rapid development of the use of this material in the first decade of the C19. Outline planning
	CONDITION:	Poor	approval was secured for the whole site in 2010, and this will form the basis of the masterplan and future
	OCCUPANCY:	Vacant/not in use	redevelopment proposals. Funding has been secured for
	PRIORITY CATEGORY:	B (B)	the first phase and works are underway; this building will be repaired in a later phase.
	OWNER TYPE:	Government or agency	
D Historic England	LIST ENTRY NUMBER:	42873	Contact: Nick Molyneux 0121 625 6857
	SITE NAME:	Ditherington Flax Mill: Spinning Mill, Shrewsbury	Former flax mill with five storeys, built in 1797 as the first iron frame structure in the world. Converted to maltings in
	DESIGNATION:	Listed Building grade I, CA	1897. Outline planning approval was secured for the whole site in 2010, and this will form the basis of the masterplan
in it	CONDITION:	Poor	and future redevelopment proposals. A masterplan for the
Line - Handred	OCCUPANCY:	Vacant/not in use	site was approved in 2010. Funding has been secured for the first phase of works and the building is now being
	PRIORITY CATEGORY:	E (B)	repaired.
	OWNER TYPE:	Government or agency	
	LIST ENTRY NUMBER:	1270576	Contact: Nick Molyneux 0121 625 6857
D Historic England		12/03/0	contact. Nick Holyneux 0121 025 0057
	SITE NAME:	Ditherington Flax Mill: Stove House and Dye House, Shrewsbury	Former drying stove house and dye house of flax mill, now disused. These buildings are an early and significant component of the flax mill complex. Historic England is
	DESIGNATION:	Listed Building grade II*, CA	working in partnership with the local authority. Outline planning approval was secured for the whole site in 2010,
	CONDITION:	Poor	and this will form the basis of the masterplan and future redevelopment proposals. Funding has been secured and
	OCCUPANCY:	Vacant/not in use	the first phase of repairs is underway; this building will be
	PRIORITY CATEGORY:	B (B)	tackled in a later phase.
	OWNER TYPE:	Government or agency	
D Historic England	LIST ENTRY NUMBER:	1270566	Contact: Nick Molyneux 0121 625 6857
	SITE NAME:	Hawkstone Windmill, Hawkstone Park, Weston- under-Redcastle	Late C18 windmill located just outside the registered park at Hawkstone Hall which was designed by William Emes in the mid C18. The windmill sits above the Hawk Lake in the
	SITE NAME: DESIGNATION:	Hawkstone Park, Weston-	at Hawkstone Hall which was designed by William Emes in the mid C18. The windmill sits above the Hawk Lake in the part of the park which is now a golf course and benefits
A		Hawkstone Park, Weston- under-Redcastle	at Hawkstone Hall which was designed by William Emes in the mid C18. The windmill sits above the Hawk Lake in the part of the park which is now a golf course and benefits from extensive views. The building is boarded up; internal machinery and floor structures have largely collapsed
	DESIGNATION:	Hawkstone Park, Weston- under-Redcastle Listed Building grade II* Poor	at Hawkstone Hall which was designed by William Emes in the mid C18. The windmill sits above the Hawk Lake in the part of the park which is now a golf course and benefits from extensive views. The building is boarded up; internal machinery and floor structures have largely collapsed though principal floor beams survive. A temporary roof
	DESIGNATION: CONDITION:	Hawkstone Park, Weston- under-Redcastle Listed Building grade II* Poor Vacant/not in use	at Hawkstone Hall which was designed by William Emes in the mid C18. The windmill sits above the Hawk Lake in the part of the park which is now a golf course and benefits from extensive views. The building is boarded up; internal machinery and floor structures have largely collapsed
	DESIGNATION: CONDITION: OCCUPANCY:	Hawkstone Park, Weston- under-Redcastle Listed Building grade II* Poor Vacant/not in use C (C)	at Hawkstone Hall which was designed by William Emes in the mid C18. The windmill sits above the Hawk Lake in the part of the park which is now a golf course and benefits from extensive views. The building is boarded up; internal machinery and floor structures have largely collapsed though principal floor beams survive. A temporary roof erected in 1996 has saved the building but its condition is
P Historic England	DESIGNATION: CONDITION: OCCUPANCY: PRIORITY CATEGORY:	Hawkstone Park, Weston- under-Redcastle Listed Building grade II* Poor Vacant/not in use	at Hawkstone Hall which was designed by William Emes in the mid C18. The windmill sits above the Hawk Lake in the part of the park which is now a golf course and benefits from extensive views. The building is boarded up; internal machinery and floor structures have largely collapsed though principal floor beams survive. A temporary roof erected in 1996 has saved the building but its condition is
Alistoric England	DESIGNATION: CONDITION: OCCUPANCY: PRIORITY CATEGORY: OWNER TYPE:	Hawkstone Park, Weston- under-Redcastle Listed Building grade II* Poor Vacant/not in use C (C) Commercial company	at Hawkstone Hall which was designed by William Emes in the mid C18. The windmill sits above the Hawk Lake in the part of the park which is now a golf course and benefits from extensive views. The building is boarded up; internal machinery and floor structures have largely collapsed though principal floor beams survive. A temporary roof erected in 1996 has saved the building but its condition is deteriorating. Contact: Jez Bretherton 0121 625 6855 The standing remains of a C12/C13 medieval castle in a largely restored C18 landscape. Recent research suggests
Filterric England	DESIGNATION: CONDITION: OCCUPANCY: PRIORITY CATEGORY: OWNER TYPE: LIST ENTRY NUMBER:	Hawkstone Park, Weston- under-Redcastle Listed Building grade II* Poor Vacant/not in use C (C) Commercial company 1264219 Red Castle, Hawkstone Park,	at Hawkstone Hall which was designed by William Emes in the mid C18. The windmill sits above the Hawk Lake in the part of the park which is now a golf course and benefits from extensive views. The building is boarded up; internal machinery and floor structures have largely collapsed though principal floor beams survive. A temporary roof erected in 1996 has saved the building but its condition is deteriorating. Contact: Jez Bretherton 0121 625 6855 The standing remains of a C12/C13 medieval castle in a largely restored C18 landscape. Recent research suggests that the remains were significantly adapted as part of the designed landscape which includes the adjacent Hawkstone Follies. The masonry is in vulnerable condition and deteriorating. Invasive vegetation needs to be brought
Filteric England	DESIGNATION: CONDITION: OCCUPANCY: PRIORITY CATEGORY: OWNER TYPE: LIST ENTRY NUMBER: SITE NAME:	Hawkstone Park, Weston- under-Redcastle Listed Building grade II* Poor Vacant/not in use C (C) Commercial company 1264219 Red Castle, Hawkstone Park, Weston-under-Redcastle Scheduled Monument and Listed	at Hawkstone Hall which was designed by William Emes in the mid C18. The windmill sits above the Hawk Lake in the part of the park which is now a golf course and benefits from extensive views. The building is boarded up; internal machinery and floor structures have largely collapsed though principal floor beams survive. A temporary roof erected in 1996 has saved the building but its condition is deteriorating. Contact: Jez Bretherton 0121 625 6855 The standing remains of a C12/C13 medieval castle in a largely restored C18 landscape. Recent research suggests that the remains were significantly adapted as part of the designed landscape which includes the adjacent Hawkstone Follies. The masonry is in vulnerable condition and deteriorating. Invasive vegetation needs to be brought under control. A management plan for the site has been
Filteric England	DESIGNATION: CONDITION: OCCUPANCY: PRIORITY CATEGORY: OWNER TYPE: IUST ENTRY NUMBER: SITE NAME: DESIGNATION:	Hawkstone Park, Weston- under-Redcastle Listed Building grade II* Poor Vacant/not in use C (C) Commercial company 1264219 Red Castle, Hawkstone Park, Weston-under-Redcastle Scheduled Monument and Listed Buildings - 2 grade II, RPG grade I	at Hawkstone Hall which was designed by William Emes in the mid C18. The windmill sits above the Hawk Lake in the part of the park which is now a golf course and benefits from extensive views. The building is boarded up; internal machinery and floor structures have largely collapsed though principal floor beams survive. A temporary roof erected in 1996 has saved the building but its condition is deteriorating. Contact: Jez Bretherton 0121 625 6855 The standing remains of a C12/C13 medieval castle in a largely restored C18 landscape. Recent research suggests that the remains were significantly adapted as part of the designed landscape which includes the adjacent Hawkstone Follies. The masonry is in vulnerable condition and deteriorating. Invasive vegetation needs to be brought
Filteric England	DESIGNATION: CONDITION: OCCUPANCY: PRIORITY CATEGORY: OWNER TYPE: UST ENTRY NUMBER: SITE NAME: SITE NAME: CONDITION:	Hawkstone Park, Weston- under-Redcastle Listed Building grade II* Poor Vacant/not in use C (C) Commercial company 1264219 Red Castle, Hawkstone Park, Weston-under-Redcastle Scheduled Monument and Listed Buildings - 2 grade II, RPG grade N/A	at Hawkstone Hall which was designed by William Emes in the mid C18. The windmill sits above the Hawk Lake in the part of the park which is now a golf course and benefits from extensive views. The building is boarded up; internal machinery and floor structures have largely collapsed though principal floor beams survive. A temporary roof erected in 1996 has saved the building but its condition is deteriorating. Contact: Jez Bretherton 0121 625 6855 The standing remains of a C12/C13 medieval castle in a largely restored C18 landscape. Recent research suggests that the remains were significantly adapted as part of the designed landscape which includes the adjacent Hawkstone Follies. The masonry is in vulnerable condition and deteriorating. Invasive vegetation needs to be brought under control. A management plan for the site has been completed and its recommendations will be implemented
Fistoric England	DESIGNATION: CONDITION: OCCUPANCY: PRIORITY CATEGORY: OWNER TYPE: OWNER TYPE: ILST ENTRY NUMBER: SITE NAME: SITE NAME: CONDITION: CONDITION:	Hawkstone Park, Weston- under-Redcastle Listed Building grade II* Poor Vacant/not in use C (C) Commercial company 1264219 Red Castle, Hawkstone Park, Weston-under-Redcastle Scheduled Monument and Listed Buildings - 2 grade II, RPG grade I	at Hawkstone Hall which was designed by William Emes in the mid C18. The windmill sits above the Hawk Lake in the part of the park which is now a golf course and benefits from extensive views. The building is boarded up; internal machinery and floor structures have largely collapsed though principal floor beams survive. A temporary roof erected in 1996 has saved the building but its condition is deteriorating. Contact: Jez Bretherton 0121 625 6855 The standing remains of a C12/C13 medieval castle in a largely restored C18 landscape. Recent research suggests that the remains were significantly adapted as part of the designed landscape which includes the adjacent Hawkstone Follies. The masonry is in vulnerable condition and deteriorating. Invasive vegetation needs to be brought under control. A management plan for the site has been completed and its recommendations will be implemented

PRIORITY CATEGORIES

Immediate risk of further rapid deterioration or loss of fabric; no А

- B Immediate risk of further rapid deterioration or loss of fabric; solution agreed.
 C Slow decay; no solution agreed.

 D Slow decay; solution agreed but F not yet implemented.
 E Under repair or in fair to good repair, but no user identified; or under threat of vacancy with no obvious new user (applicable only to buildings capable of beneficial use) use).

Repair scheme in progress and (where applicable) end use or user identified; or functionally redundant buildings with new use agreed but not yet implemented.

NOTE Last year's priority category is shown in brackets (otherwise, New Entry is noted).

- CA Conservation Area LB Listed Building LPA Local Planning Authon NP National Park RPG Registered Park and 0 SM Scheduled Monumen UA Unitary Authority WHS World Heritage Site Conservation Area Listed Building Local Planning Authority National Park Registered Park and Garden Scheduled Monument

		()	
	SITE NAME:	The Old Rectory, Claypit Street, Whitchurch Urban	An elegant Georgian rectory of 1749 which was used as a listening station during World War II. Urgent works were
	DESIGNATION:	Listed Building grade II*	undertaken to make the roof watertight and halt structural movement but the service wing remains in very poor
	CONDITION:	Poor	condition and property boundaries are an issue. Section 106 contributions have been secured for the repair of the
	OCCUPANCY:	Vacant/not in use	building. The owner has undertaken urgent works, clear
	PRIORITY CATEGORY:	C (C)	debris from the building and is exploring options for re-use.
	OWNER TYPE:	Private	
c England	LIST ENTRY NUMBER:	1056008	Contact: Rhodri Evans 0121 625 6886

	SITE NAME:	Cheney Longville Castle, Cheney Longville, Wistanstow	A fortified manor house complex dating from 1677 set around a courtyard. The north wing is in use as a
	DESIGNATION:	Listed Building grade II*, SM, CA	farmhouse and in fair condition but the rest of the buildings around the courtyard are only partially in use and are in a
	CONDITION:	Poor	vulnerable condition. Long term plans for a mixed use conversion to holiday accommodation and heritage
	OCCUPANCY:	Part occupied/part in use	interpretation have not yet been implemented. Emerge repairs have been carried out with Historic England gra and roof repairs completed under a Natural England
	PRIORITY CATEGORY:	D (D)	
	OWNER TYPE:	Private	stewardship scheme.
ngland	LIST ENTRY NUMBER:	1269816	Contact: Jez Bretherton 0121 625 6855

Hargreaves Farmhouse,

Winnington, Wollaston

© Historic Engl

© Historic



SITE NAME:

© Historic England

© Historic England

© Historic England

	DESIGNATION: CONDITION: OCCUPANCY: PRIORITY CATEGORY: OWNER TYPE:	Listed Building grade II* Very bad Vacant/not in use C (C) Private	been unoccupied for over 20 years and is very dilapidated. The roof has holes, many infill panels are missing and parts of the frame have collapsed. The erection of scaffolding has provided support and a temporary roof so that the structure is protected and dry. The property is currently for sale.
	LIST ENTRY NUMBER:	1055173	Contact: Steven McLeish 0121 625 6884
	SITE NAME:	Snailbeach New Smeltmill, Worthen with Shelve	The monument comprises a smelt mill and slag mill built in 1862 for the Snailbeach Mining Company. The slag mill has
	DESIGNATION:	Scheduled Monument and Listed Buildings - 2 grade II	been stabilised but standing remains of the smelt mill furnaces are in very poor condition due to invasive uncontrolled vegetation. Extensive vegetation clearance

		Buildings - 2 grade II	uncontrolled vegetation. Extensive vegetation clearance
	CONDITION:	Very bad	and emergency propping has been carried out under an Historic England Management Agreement.
	OCCUPANCY:	N/A	ristorie England Franzeniene / greeniene.
	PRIORITY CATEGORY:	B (B)	
	OWNER TYPE:	Private	
	LIST ENTRY NUMBER:	1017764 and 1307989; 1055031	Contact: Aimee Henderson 0121 625 6854



というというでしていた	SITE NAME:	Candle House, Snailbeach Lead Mine, Worthen with Shelve	This building is part of the scheduled site of the Snailbeach Lead Mine and was where miners collected their candles before going underground. It dates from the early C19 and is constructed from coursed rubble with brick dressings under the remains of a Welsh slate roof. The walls are substantially intact, but the roof has collapsed and the building is derelict. Subject to the owner's agreement, it is hoped that the building may be acquired by the Shropshire Mines Trust and reunited with the other mining structures which have already been restored with grant aid.
	DESIGNATION:	Scheduled Monument and Listed Buildings - 10 grade II, LB grade II, CA	
	CONDITION:	Very bad	
	OCCUPANCY:	Vacant/not in use	
	PRIORITY CATEGORY:	A (A)	
	OWNER TYPE:	Private	
	LIST ENTRY NUMBER:	1014866 and 1261135; 1055011; 1055012; 1176609; 1176636; 1176648; 1176660; 1366969; 1367007; 1055013	Contact: Aimee Henderson 0121 625 6854

PRIORITY CATEGORIES

Immediate risk of further rapid deterioration or loss of fabric; no А

- Immediate risk of further rapid deterioration or loss of fabric; solution agreed but not yet В implemented.
- C Slow decay; no solution agreed.

D

Е

Slow decay; solution agreed but F not yet implemented. Under repair or in fair to good repair, but no user identified; or under threat of vacancy with no obvious new user (applicable only to buildings capable of beneficial use) use).

Repair scheme in progress and (where applicable) end use or user identified; or functionally redundant buildings with new use agreed but not yet implemented.

NOTE Last year's priority category is shown in brackets (otherwise, New Entry is noted).

ABBREVIATIONS

Timber framed farmhouse dating from early C17 with C19

additions including a stone extension. The property has

- CA LB
- LPA NP RPG SM
- Conservation Area Listed Building Local Planning Authority National Park
 - Registered Park and Garden Scheduled Monument
- UA Unitary Authority WHS World Heritage Site

SITE NAME:

DESIGNATION:

CONDITION:

OWNER TYPE:

SITE NAME:

DESIGNATION:

CONDITION:

OWNER TYPE:

PRIORITY CATEGORY:

LIST ENTRY NUMBER:

PRIORITY CATEGORY:

LIST ENTRY NUMBER:

-	SITE NAME:	Church of St Margaret, Acton Scott	Although a medieval church consisting of a nave with a lower chancel and a west tower, subsequent additions
	DESIGNATION:	Listed Place of Worship grade II*	have included an C18 south porch and a C19 north chapel built for the Stackhouse family of Acton Scott Hall. This
	CONDITION:	Poor	addition has a fine Gothic plaster ceiling with ornate rib vaulting and square bosses but is at risk due to the poor
	PRIORITY CATEGORY:	C (C)	condition of the hipped slate roof above it. The chance
	OWNER TYPE:	Religious organisation	slate roof covering is also failing, the rainwater goods to both roofs require repair and the surface water drainage
and and the second	LIST ENTRY NUMBER:	1383212	system needs modification, if not complete renewal.
			Contact: John Tiernan 0121 625 6839

© Historic England

P	SITE NAME:	Church of St Mary, Bitterley	Late C13 church consisting of a nave, chancel and west
	DESIGNATION:	Listed Place of Worship grade II*	tower, heavily restored by Thomas Nicholson between 1880-88. He added the timber south porch and the timber
	CONDITION:	Poor	framed top stage of the tower and its short broad shingled spire. All of the roofs, cast iron rainwater goods and spire
	PRIORITY CATEGORY:	C (C)	coverings are failing and require renewal. The surface water
	OWNER TYPE:	Religious organisation	drainage system is largely ineffective and also needs to be replaced. Limited high level masonry repairs are also
	LIST ENTRY NUMBER:	1383652	required. An application to the Heritage Lottery Fund Grants for Places of Worship scheme was unsuccessful in
			2017.

Church of St Mary, Cleeton St

Listed Place of Worship grade II

Mary, Bitterley

Religious organisation

Poor

C (C)

CA

Poor

C (C)

1383416

1383665

© Historic England

© Historic England

© Historic England

Contact: John Tiernan 0121 625 6839

This church was built in 1876-8 and designed by Thomas Nicholson. It consists of a chancel with a lean-to north vestry and a nave with a tower built into its west end. Recent repairs to the north slope of the chancel and an assortment of construction defects have confirmed that the original roof coverings are failing and require stripping and relaying. All roofs are of the same date and so should be considered equally suspect. Cast iron rainwater goods require overhauling, if not complete renewal, as does the existing surface water drainage installation.

Contact: John Tiernan 0121 625 6839

This C12 church was mostly rebuilt between 1884 and Parish Church (dedication 1887 by Henry Curzon at the expense of Lord Northwick unknown), Boraston of Burford House. Built as a chapel of Burford, it consists of Listed Place of Worship grade II, a nave with a west tower and shingled spire, a south porch and an apsidal chancel. Differential settlement has occurred at the east end of the church and is thought to be the result of ineffective surface water drainage. Parts of the plain clay tile roof coverings need attention and the oak shingle covering to the spire requires renewal. Religious organisation

Contact: John Tiernan 0121 625 6839



SITE NAME:	Collegiate Church of St Mary Magdalene, Bridgnorth	The church of St Mary Magdalene was built in 1084-6. The original chancel survives as does the north west corner of
DESIGNATION:	Listed Place of Worship grade II*, CA	the CII nave but this was subsequently rebuilt in 1714 when the west tower was also added. Both were designed in a decorated Gothic style as were the south aisle and
CONDITION:	N Poor PC	porch which were added in 1857. The crown of the tower roof is defective and parts of the roof structure are rotten:
PRIORITY CATEGORY:	C (New entry)	timber repairs and re-roofing is required and makes the
OWNER TYPE:	Religious organisation	case for parapet gutter renewal. Extensive masonry repairs are also required to the tower pinnacles, parapet and bell
LIST ENTRY NUMBER:	1374848	stage.
		Contact: John Tiernan 0121 625 6839

© Historic England

PRIORITY	CATEGORIES
----------	------------

- Immediate risk of further rapid deterioration or loss of fabric; no А
- solution agreed. Immediate risk of further rapid В deterioration or loss of fabric; solution agreed but not yet implemented.
- С Slow decay; no solution agreed.
- Slow decay; solution agreed but F not yet implemented.

D

Е

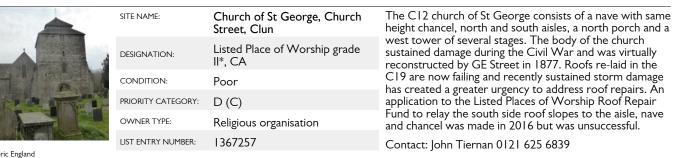
Under repair or in fair to good repair, but no user identified; or under threat of vacancy with no obvious new user (applicable only to buildings capable of beneficial use)

Repair scheme in progress and (where applicable) end use or user identified; or functionally redundant buildings with new use agreed but not yet implemented.

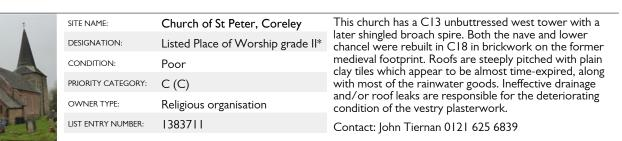
NOTE Last year's priority category is shown in brackets (otherwise, New Entry is noted).

ABBREVIATIONS

- Conservation Area Listed Building
- LB I PA
- Local Planning Authority National Park NP
- RPG Registered Park and Garden Scheduled Monument
- SM
- ŬA Unitary Authority World Heritage Site WHS



© Historic England



© Historic England

	SITE NAME:	Church of St Giles, Farlow	The church of St Giles was built in 1857-8 and consists of a
	DESIGNATION:	Listed Place of Worship grade II	nave with a west end bellcote and a lower chancel with a north side vestry and a south side porch. With the
	CONDITION:	Poor	exception of the south slope of the nave, all other roof slopes are failing and will require relaying in the near futu Plaster infill ceiling panels to the exposed roof structures
	PRIORITY CATEGORY:	C (C)	
	OWNER TYPE:	Religious organisation	are potentially unstable and their renewal should be considered as part of a comprehensive re-roofing scheme.
	LIST ENTRY NUMBER:	8865	Rainwater goods require increased capacity, together with a new surface water drainage system.
and the second se			a new surface water uraniage system.

© Historic England

SITE NAME: Church of St Mary, Highley Listed Place of Worship grade DESIGNATION: II*, CA CONDITION:

PRIORITY CATEGORY:

LIST ENTRY NUMBER:

OWNER TYPE:

Poor

C (C)

1188722

Although the nave and lower chancel of this church are Norman in origin, the addition of the west tower and other later alterations and insertions suggest that most of the existing building fabric dates from C15 and later. The church was restored in 1881 by Poultney Smith but the tiles covering the tower roof, the lead lined parapet gutter and areas of the tower staircase masonry are now either failing and/or require assorted repairs to address significant defects. An application to the Heritage Lottery Fund Grants for Places of Worship scheme was unsucessful in 2017.

Contact: John Tiernan 0121 625 6839

© Historic England



SITE NAME:	Church of St John the Baptist, Church Street, Ightfield	The CI5 chi with a west
DESIGNATION:	Listed Place of Worship grade II*	chancel. Des parapets, m
CONDITION:	Poor	is constructe
PRIORITY CATEGORY:	C (New entry)	and parapet
OWNER TYPE:	Religious organisation	complete re the tower ar
LIST ENTRY NUMBER:	1366502	drainage inst

Religious organisation

© Historic England

nurch of St John the Baptist consists of a nave tower and a south porch, a north aisle and a signed in Perpendicular Gothic with crenellated nulti-stepped buttresses and decorative finials, it ed in grey ashlar stone and has steeply pitched ed in plain clay tiles. The tower roof coverings t gutter linings are time-expired and require enewal. Assorted high level masonry repairs to re also needed. The existing surface water stallation is ineffective and requires complete renewal.

Contact: John Tiernan 0121 625 6839

Contact: John Tiernan 0121 625 6839

PRIORITY CATEGORIES

- Immediate risk of further rapid deterioration or loss of fabric; no
- solution agreed. Immediate risk of further rapid deterioration or loss of fabric; solution agreed but not yet implemented.
- Slow decay; no solution agreed. С
- Slow decay; solution agreed but F not yet implemented.

D

Е

Under repair or in fair to good repair, but no user identified; or under threat of vacancy with no obvious new user (applicable only to buildings capable of beneficial use)

Repair scheme in progress and (where applicable) end use or user identified; or functionally redundant buildings with new use agreed but not yet implemented.

NOTE Last year's priority category is shown in brackets (otherwise. New Entry is noted).

- Conservation Area Listed Building
- LB I PA
- Local Planning Authority National Park NP
- RPG
- Registered Park and Garden Scheduled Monument SM ΪA
- Unitary Authority World Heritage Site ŴĤS

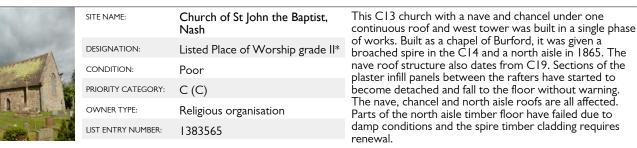
		. ,	
	SITE NAME:	Church of the Holy Trinity, Minsterley	Built as a chapel of Westbury between 1688-9, the church consists of a nave and chancel in one with a west end
	DESIGNATION:	Listed Place of Worship grade II*	bellcote and a south porch. The use of classical and baroque elements, the extensive use of brickwork, raking
	CONDITION:	Poor	buttresses without offsets and a steeply pitched tiled roof, creates an attractive if unusual composition. The use of
	PRIORITY CATEGORY:	D (C)	Portland cement based mortar in conjunction with soft r
	OWNER TYPE:	Religious organisation	bricks and Grinshill ashlar is causing the masonry to decay at an accelerated rate. A Heritage Lottery Fund Grant for
	LIST ENTRY NUMBER:	1055228	Places of Worship was awarded in 2016.
			Contact: John Tiernan 0121 625 6839

© Historic England



SITE NAME:	Church of St Bartholomew, Moreton Corbet and Lee Brockhurst	This C13 church consists of a nave and west tower, a chancel, south aisle and squire's pew. The church has steeply pitched plain clay tile roofs and walls of fine yellow
DESIGNATION:	Listed Place of Worship grade I	grey Grinshill ashlar. Although most of the roofs are in good order following repair works completed in 2013, the
CONDITION:	Poor	tower roof covering requires complete renewal as does the south slope of the south aisle and squire's pew.
PRIORITY CATEGORY:	A (New entry)	Extensive repointing of the tower walls and other areas of
OWNER TYPE:	Religious organisation	low level walling is required. Structural movement at the west end of the aisle requires monitoring as well as a new
LIST ENTRY NUMBER:	1307235	surface water drainage system.
		Contact: John Tiernan 0121 625 6839

© Historic England



© Historic England



Contact: John Tiernan 0121 625 6839 SITE NAME: The parish church of the Holy Cross was formed by the Abbey Church of the Holy nave and west tower of the former Benedictine Abbey Cross, Abbey Foregate, Church. C17 and C19 additions explain the present Shrewsbury configuration and appearance of the church which was Listed Place of Worship grade I, constructed in red sandstone. There are assorted defects DESIGNATION: CA associated with the variable quality of some of the particular building stones used. Parts of the chancel and CONDITION Poor transept parapets are in urgent need of repair and renewal. PRIORITY CATEGORY: F (D) The church has been awarded a Heritage Lottery Fund Grant for Places of Worship to address these defects and OWNER TYPE: Religious organisation repair works are due to start in 2017. LIST ENTRY NUMBER: 1246392

© Historic England



		-
SITE NAME:	Church of St Michael and All Angels, Smethcott	This isolated C12 church was largely rebuilt between 1849 and 1850 by JP Harrison in a decorated style and
DESIGNATION:	Listed Place of Worship grade II	incorporates medieval walling and some C12 features. The church consists of a chancel and a nave with a south porch
CONDITION:	Poor	and a west end bellcote. The roofs are covered by plain clay tiles interspersed with courses of scalloped tiles which
PRIORITY CATEGORY:	C (C)	are all now in need of re-laying. Rainwater goods are
OWNER TYPE:	Religious organisation	defective and in need of complete renewal. A new surface water drainage installation is also required. A grant
LIST ENTRY NUMBER:	777	application to the Heritage Lottery Fund is due to be made in 2017.

© Historic England

Contact: John Tiernan 0121 625 6839

Contact: John Tiernan 0121 625 6839

PRIORITY CATEGORIES

Immediate risk of further rapid deterioration or loss of fabric; no

- solution agreed. Immediate risk of further rapid В deterioration or loss of fabric; solution agreed but not yet implemented.
- С Slow decay; no solution agreed.
- Slow decay; solution agreed but F not yet implemented.

D

Е

Under repair or in fair to good repair, but no user identified; or under threat of vacancy with no obvious new user (applicable only to buildings capable of beneficial use)

Repair scheme in progress and (where applicable) end use or user identified; or functionally redundant buildings with new use agreed but not yet implemented.

NOTE Last year's priority category is shown in brackets (otherwise. New Entry is noted).

ABBREVIATIONS

- Conservation Area Listed Building
- LB I PA
- Local Planning Authority National Park NP
- Registered Park and Garden Scheduled Monument RPG
- SM ΪA

Unitary Authority World Heritage Site WHS

	SITE NAME:	Church of St Mary, Stottesdon	The church of St Mary consists of a nave with aisles, a west
	DESIGNATION:	Listed Place of Worship grade I, CA	tower and a chancel. Although there are fragments of Saxon masonry within the west wall of the nave, the tower and aisles are CI2. The church as seen today was largely
A TAMA	CONDITION:	Poor	completed by C14 and was restored in C19 by Thomas Blashill. The tile roof coverings date from C19 and require
	PRIORITY CATEGORY:	C (C)	re-laying if not renewal along with the rainwater goods. Assorted high level masonry repairs are also required as a new surface water drainage system. An unsuccessful
	OWNER TYPE:	Religious organisation	
	LIST ENTRY NUMBER:	1189978	application was made to the Heritage Lottery Fund Grants for Places of Worship in 2017.
			for traces of vvorship in 2017.
© Historic England			Contact: John Tiernan 0121 625 6839

Contact: John Tiernan 0121 625 6839

This church consists of a short CI2 nave with an asymmetrical west tower of similar date aligned with the north wall, a C14 chancel and a C16 porch. Walls are constructed in coursed and squared rubble reflecting the local geology and roofs are steeply pitched and covered with red plain clay tiles. The nave north wall has raking buttresses installed in the CI9 to address structural deficiencies. Extensive cracking to both nave and tower walls suggest inadequate bonding of the external facework and the presence of core voids. The extent and scope of

repairs has yet to be agreed.

Contact: John Tiernan 0121 625 6839



SITE NAME:	Church of St Bartholomew, Newport Road, Tong	The church of St Bartholomew dates from the early C15 and consists of a nave with aisles, a crossing tower with
DESIGNATION:	Listed Place of Worship grade I, CA	spire, transepts, a chancel, vestry, south east chapel and a south porch. The Perpendicular Gothic exterior remains largely unaltered with buttressed walls and crenelated
CONDITION:	Poor	parapets decorated with crocketted pinnacles. The spire crown stone is cracked due to corroding ferrous metal and
PRIORITY CATEGORY:	D (New entry)	parts of the tower parapet are displaced. Rust jacking has
OWNER TYPE:	Religious organisation	also caused damage to assorted window mullions and transoms. A Heritage Lottery Grant for Places of Worship
LIST ENTRY NUMBER:	1053606	was awarded in 2016.
		Contact: John Tiernan 0121 625 6839

© Historic England



This CI2 church has a chancel and a nave with a west Church of St Lucia, Upton SITE NAME: tower and a south porch. Some of the original masonry Magna survives in the chancel but the church was substantially Listed Place of Worship grade rebuilt and enriched by the architect GE Street DESIGNATION: II*, CA between 1860-1. The condition of the plaster infill ceiling panels to the nave and north aisle roofs is fragile and CONDITION Poor hazardous to those who use the church. There is water PRIORITY CATEGORY: C (C) ingress at the nave roof abutment to the tower and defective drainage is responsible for damp walls at a low OWNER TYPE: Religious organisation level. An application to the Heritage Lottery Fund Grants for Places of Worship scheme has been submitted. LIST ENTRY NUMBER: 1267600 Contact: John Tiernan 0121 625 6839

© Historic England

SITE NAME:	Church of St Michael, Wheathill	
DESIGNATION:	Listed Place of Worship grade II*	
CONDITION:	Poor	
PRIORITY CATEGORY:	A (New entry)	
OWNER TYPE:	Religious organisation	
LIST ENTRY NUMBER:	1383760	

© Historic England



SITE NAME:	Loughton Parish Church, Wheathill	This church was built in 1622 at the expense of Bonham Norton of Church Stretton to replace a C13 chapel.
DESIGNATION:	Listed Place of Worship grade II	Constructed in rubble stone with steeply pitched roofs covered by plain clay tiles, it consists of a nave with a west
CONDITION:	Poor	bellcote and a lower chancel. It was subsequently restored in 1904 when the south porch and north vestry were
PRIORITY CATEGORY:	C (C)	added. This was possibly the last occasion when all roofs
OWNER TYPE:	Religious organisation	were last re-laid and accounts for their poor condition. Rainwater goods are also failing and a new modified surface
LIST ENTRY NUMBER:	1383759	water drainage system is required.
		Contact: John Tiernan 0121 625 6839

© Historic England

PRIORITY CATEGORIES

- Immediate risk of further rapid deterioration or loss of fabric; no А
- solution agreed. Immediate risk of further rapid В deterioration or loss of fabric; solution agreed but not yet implemented.
- C Slow decay; no solution agreed.
- Slow decay; solution agreed but $\ \ F$ not yet implemented.

D

Е

Under repair or in fair to good repair, but no user identified; or under threat of vacancy with no obvious new user (applicable only to buildings capable of beneficial use)

Repair scheme in progress and (where applicable) end use or user identified; or functionally redundant buildings with new use agreed but not yet implemented.

NOTE Last year's priority category is shown in brackets (otherwise. New Entry is noted).

ABBREVIATIONS

- Conservation Area Listed Building CA
- LB I PA
- Local Planning Authority National Park NP
- RPG Registered Park and Garden Scheduled Monument
- SM ÍΙΑ
- Unitary Authority World Heritage Site WHS

	SITE NAME:	Church of St John the Baptist, Boot Street, Whittington	The earliest part of this red brick church is the west tower built in 1747: the neoclassical nave was designed by
11	DESIGNATION:	Listed Place of Worship grade II, CA	Thomas Harrison and built in 1805-6 and the pyramid roof added to the tower in 1894. The Early English chancel with south organ chamber and north chapel was added in 1861.
The ALLES	CONDITION:	Poor	Whilst proposed minor repairs to the north west corner of the nave roof should resolve issues of on-going water
	PRIORITY CATEGORY:	C (New entry)	ingress, all of the cast iron rainwater goods are time-
	OWNER TYPE:	Religious organisation	expired and need to be replaced. The surface water drainage system is also largely ineffective and complete
and the second se	LIST ENTRY NUMBER:	1367372	renewal should be anticipated.
Historic England			Contact: John Tiernan 0121 625 6839

©Ні ٦g

SITE NAME:	Little Shrawardine motte and bailey castle, Alberbu	ury with Cardeston			
DESIGNATION:	Scheduled Monument	LIST ENTRY NUMBER:	1019198		
CONDITION:	Generally unsatisfactory with major localised problems	Declining			
PRINCIPAL VULNERABILITY:	Natural erosion - extensive	NEW ENTRY?:	No		
OWNER TYPE:	Private	CONTACT:	Jez Bretherton 0121 625 6855		
SITE NAME:	Ringwork 540 metres north of Lane Farm, Alberbury with Cardeston				
DESIGNATION:	Scheduled Monument	LIST ENTRY NUMBER:	1019831		
CONDITION:	Generally unsatisfactory with major localised problems	TREND:	Unknown		
PRINCIPAL VULNERABILITY:	Arable ploughing	NEW ENTRY?:	No		
OWNER TYPE:	Private	CONTACT:	Jez Bretherton 0121 625 6855		
SITE NAME:	Standing cross in the churchyard of St Michael and	All Angels' Church	, Alberbury with Cardeston		
DESIGNATION:	Scheduled Monument, LB grade II*, CA	LIST ENTRY NUMBER:	1020663		
CONDITION:	Generally satisfactory but with significant localised problems	TREND:	Declining		
PRINCIPAL VULNERABILITY:	Collapse NEW ENTRY?: No		No		
OWNER TYPE:	Religious organisation	CONTACT:	Bill Klemperer 0121 625 6847		
SITE NAME:	Stanwardine moated site and associated fishpond,	Baschurch			
DESIGNATION:	Scheduled Monument	LIST ENTRY NUMBER:	1017240		
CONDITION:	Generally unsatisfactory with major localised problems	TREND:	Declining		
PRINCIPAL VULNERABILITY:	Scrub/tree growth	NEW ENTRY?:	No		
OWNER TYPE:	Private	CONTACT:	Jez Bretherton 0121 625 6855		
SITE NAME:	Lower Cleeton moat, a moat and fishponds 380 m	etres south east of	Cleeton Court, Bitterley		
DESIGNATION:	Scheduled Monument	LIST ENTRY NUMBER:	1010496		
CONDITION:	Generally satisfactory but with significant localised problems	TREND:	Declining		
PRINCIPAL VULNERABILITY:	Scrub/tree growth	NEW ENTRY?:	No		
OWNER TYPE:	Mixed, multiple owners	CONTACT:	Jez Bretherton 0121 625 6855		
SITE NAME:	White Ladies (St Leonard's) Priory, Boscobel				
DESIGNATION:	Scheduled Monument	LIST ENTRY NUMBER:	1015290		
CONDITION:	Generally satisfactory but with significant localised problems	TREND:	Stable		
PRINCIPAL VULNERABILITY:	Vandalism	NEW ENTRY?:	No		
OWNER TYPE:	Mixed, multiple owners	CONTACT:	Alison MacDonald 0121 625 6827		

PRIORITY CATEGORIES

Immediate risk of further rapid deterioration or loss of fabric; no А

Immediate risk of further rapid deterioration or loss of fabric; solution agreed but not yet В

implemented. C Slow decay; no solution agreed.

D Slow decay; solution agreed but F not yet implemented.
 E Under repair or in fair to good repair, but no user identified; or under threat of vacancy with no obvious new user (applicable only to buildings capable of beneficial use)

use).

Repair scheme in progress and (where applicable) end use or user identified; or functionally redundant buildings with new use agreed but not yet implemented.

NOTE Last year's priority category is shown in brackets (otherwise, New Entry is noted).

ABBREVIATIONS

CA Conservation Area LB Listed Building LPA Local Planning Authon NP National Park RPG Registered Park and 0 SM Scheduled Monumen UA Unitary Authority WHS World Heritage Site Conservation Area Listed Building Local Planning Authority National Park Registered Park and Garden Scheduled Monument

HERITAGE AT RISK 2017 / WES	ST MIDLANDS / SHROPSHIRE (UA)		
SITE NAME:	Bowl barrow 450 metres north west of Felton F	arm, Bromfield	
DESIGNATION:	Scheduled Monument	LIST ENTRY NUMBER:	1007712
CONDITION:	Unknown	TREND:	Unknown
PRINCIPAL VULNERABILITY:	Arable ploughing	NEW ENTRY?:	No
OWNER TYPE:	Commercial company	CONTACT:	Jez Bretherton 0121 625 6855
SITE NAME:	Roman camp north of Bromfield Farm, Bromfield	d	
DESIGNATION:	Scheduled Monument	LIST ENTRY NUMBER:	1006273
CONDITION:	Unknown	TREND:	Unknown
PRINCIPAL VULNERABILITY:	Mineral extraction/related subsidence	NEW ENTRY?:	No
OWNER TYPE:	Commercial company, multiple owners	CONTACT:	Jez Bretherton 0121 625 6855
SITE NAME:	Castle Tump, a motte castle and causeway, 150	metres west of Teme	Bridge, Burford
DESIGNATION:	Scheduled Monument	LIST ENTRY NUMBER:	1008392
CONDITION:	Generally unsatisfactory with major localised problems	TREND:	Declining
PRINCIPAL VULNERABILITY:	Stock erosion - extensive	NEW ENTRY?:	No
OWNER TYPE:	Private	CONTACT:	Jez Bretherton 0121 625 6855
SITE NAME:	Motte and bailey castle 150 metres north east o	f Wilmington, Chirbu	ry with Brompton
DESIGNATION:	Scheduled Monument	LIST ENTRY NUMBER:	1012864
CONDITION:	Generally unsatisfactory with major localised problems	TREND:	Declining
PRINCIPAL VULNERABILITY:	Animal burrowing - extensive	NEW ENTRY?:	No
OWNER TYPE:	Mixed, multiple owners	CONTACT:	Jez Bretherton 0121 625 6855
SITE NAME:	Offa's Dyke: section 2/3 mile (1170 metres) long with Brompton	, north from souther	n boundary of Rownal Covert, Chirbur
DESIGNATION:	Scheduled Monument, part in SM	LIST ENTRY NUMBER:	1003013
CONDITION:	Generally unsatisfactory with major localised problems	TREND:	Declining
PRINCIPAL VULNERABILITY:	Scrub/tree growth	NEW ENTRY ?:	No
OWNER TYPE:	Other not for profit group	CONTACT:	Alison MacDonald 0121 625 6827
SITE NAME:	Offa's Dyke: section one mile 750 yards (2290 m metres) north of Lack Brook - Also in Powys: W	netres) from Dudston /ales, Chirbury with B	Covert to a point 300 yards (274 Brompton
DESIGNATION:	Scheduled Monument	LIST ENTRY NUMBER:	1003797
CONDITION:	Generally unsatisfactory with major localised problems	TREND:	Declining
PRINCIPAL VULNERABILITY:	Deterioration - in need of management	NEW ENTRY ?:	No
OWNER TYPE:	Private	CONTACT:	Alison MacDonald 0121 625 6827
ITE NAME:	Offa's Dyke: two sections running 400 yards (37 Chirbury with Brompton	0 metres) south of Ca	amlad Stream - Also in Powys: Wales,
DESIGNATION:	Scheduled Monument, part in SM	LIST ENTRY NUMBER:	1006259
CONDITION:	Generally unsatisfactory with major localised problems	TREND:	Declining
	problems		
PRINCIPAL VULNERABILITY:	Deterioration - in need of management	NEW ENTRY ?:	No

PRIORITY CATEGORIES

Immediate risk of further rapid deterioration or loss of fabric; no А

- B Immediate risk of further rapid deterioration or loss of fabric; solution agreed.
 C Slow decay; no solution agreed.

 D Slow decay; solution agreed but F not yet implemented.
 E Under repair or in fair to good repair, but no user identified; or under threat of vacancy with no obvious new user (applicable only to buildings capable of beneficial use) use).

Repair scheme in progress and (where applicable) end use or user identified; or functionally redundant buildings with new use agreed but not yet implemented.

NOTE Last year's priority category is shown in brackets (otherwise, New Entry is noted).

- CA Conservation Area LB Listed Building LPA Local Planning Authon NP National Park RPG Registered Park and 0 SM Scheduled Monumen UA Unitary Authority WHS World Heritage Site Conservation Area Listed Building Local Planning Authority National Park Registered Park and Garden Scheduled Monument

SITE NAME:	Motte castle 80 metres north east of Home Farm,	Church Stretton	
DESIGNATION:	Scheduled Monument, CA	LIST ENTRY NUMBER:	1008396
CONDITION:	Extensive significant problems	TREND:	Declining
PRINCIPAL VULNERABILITY:	Scrub/tree growth	NEW ENTRY?:	No
OWNER TYPE:	Private	CONTACT:	Jez Bretherton 0121 625 6855
SITE NAME:	Norton Camp: a large multivallate hillfort, Culming	gton / Craven Arms	
DESIGNATION:	Scheduled Monument	LIST ENTRY NUMBER:	1021073
CONDITION:	Extensive significant problems	TREND:	Declining
PRINCIPAL VULNERABILITY:	Animal burrowing - extensive	NEW ENTRY?:	No
OWNER TYPE:	Mixed, multiple owners	CONTACT:	Jez Bretherton 0121 625 6855
SITE NAME:	The Mount motte and bailey castle, 120 metres no	orth east of Hill Hou	ise Farm, Diddlebury
DESIGNATION:	Scheduled Monument	LIST ENTRY NUMBER:	1012856
CONDITION:	Generally unsatisfactory with major localised problems	TREND:	Declining
PRINCIPAL VULNERABILITY:	Animal burrowing - extensive	NEW ENTRY?:	No
OWNER TYPE:	Private	CONTACT:	Jez Bretherton 0121 625 6855
SITE NAME:	Moated site and associated ridge and furrow cultive Church, Hadnall	ation remains, 145	metres south of St Mary Magdalene'
DESIGNATION:	Scheduled Monument	LIST ENTRY NUMBER:	1019650
CONDITION:	Generally unsatisfactory with major localised problems	TREND:	Declining
PRINCIPAL VULNERABILITY:	Deterioration - in need of management	NEW ENTRY ?:	No
OWNER TYPE:	Private	CONTACT:	Jez Bretherton 0121 625 6855
SITE NAME:	Offa's Dyke: section 90 metres south of Brynorgan	n, Llanfair Waterdin	e
DESIGNATION:	Scheduled Monument	LIST ENTRY NUMBER:	1020905
CONDITION:	Generally satisfactory but with significant localised problems	TREND:	Stable
PRINCIPAL VULNERABILITY:	Scrub/tree growth	NEW ENTRY ?:	No
OWNER TYPE:	Private	CONTACT:	Alison MacDonald 0121 625 6827
SITE NAME:	Offa's Dyke: section 890 metres north west and 32	20 metres west of L	ittle Selley, Llanfair Waterdine
DESIGNATION:	Scheduled Monument	LIST ENTRY NUMBER:	1020903
CONDITION:	Generally unsatisfactory with major localised problems	TREND:	Improving
PRINCIPAL VULNERABILITY:	Scrub/tree growth	NEW ENTRY?:	No
OWNER TYPE:	Mixed, multiple owners	CONTACT:	Alison MacDonald 0121 625 6827
SITE NAME:	Motte and bailey castle 100 metres west of Holy T	rinity Church, Lydh	am
DESIGNATION:	Scheduled Monument	LIST ENTRY NUMBER:	1013486
			• • • •
CONDITION:	Generally unsatisfactory with major localised problems	TREND:	Stable
		TREND: NEW ENTRY?:	Stable
CONDITION: PRINCIPAL VULNERABILITY: OWNER TYPE:	problems		

PRIORITY CATEGORIES

Immediate risk of further rapid deterioration or loss of fabric; no А

- B Immediate risk of further rapid deterioration or loss of fabric; solution agreed.
 C Slow decay; no solution agreed.

 D Slow decay; solution agreed but F not yet implemented.
 E Under repair or in fair to good repair, but no user identified; or under threat of vacancy with no obvious new user (applicable only to buildings capable of beneficial use) use).

Repair scheme in progress and (where applicable) end use or user identified; or functionally redundant buildings with new use agreed but not yet implemented.

NOTE Last year's priority category is shown in brackets (otherwise, New Entry is noted).

- CA Conservation Area LB Listed Building LPA Local Planning Authon NP National Park RPG Registered Park and 0 SM Scheduled Monumen UA Unitary Authority WHS World Heritage Site
 - Conservation Area Listed Building Local Planning Authority National Park Registered Park and Garden Scheduled Monument

SITE NAME:	Nickless moat, Milson			
DESIGNATION:	Scheduled Monument	LIST ENTRY NUMBER:	1009552	
CONDITION:	Generally unsatisfactory with major localised problems	sed TREND: Declining		
PRINCIPAL VULNERABILITY:	Deterioration - in need of management NEW ENTRY?: No		No	
OWNER TYPE:	Private, multiple owners CONTACT: Jez Bretherton 0		Jez Bretherton 0121 625 6855	
SITE NAME:	Callow Hill Camp: a small multivallate hillfort, Mins	terley		
DESIGNATION:	Scheduled Monument	LIST ENTRY NUMBER:	1019828	
CONDITION:	Generally unsatisfactory with major localised problems	TREND:	Stable	
PRINCIPAL VULNERABILITY:	Vandalism	NEW ENTRY?:	No	
OWNER TYPE:	Government or agency	CONTACT:	Jez Bretherton 0121 625 6855	
SITE NAME:	Roman villa at Linley Hall, More			
DESIGNATION:	Scheduled Monument, part in RPG grade II	LIST ENTRY NUMBER:	1006253	
CONDITION:	Unknown	TREND:	Unknown	
PRINCIPAL VULNERABILITY:	Arable ploughing	NEW ENTRY?:	No	
OWNER TYPE:	Mixed, multiple owners	CONTACT:	Jez Bretherton 0121 625 6855	
SITE NAME:	Offa's Dyke: section 175 metres east of Cefn Bronydd, Newcastle on Clun			
DESIGNATION:	Scheduled Monument	LIST ENTRY NUMBER:	1020899	
CONDITION:	Generally unsatisfactory with major localised problems	TREND:	Declining	
PRINCIPAL VULNERABILITY:	Stock erosion - moderate NEW ENTRY?:		No	
OWNER TYPE:	Mixed, multiple owners	CONTACT:	Alison MacDonald 0121 625 6827	
SITE NAME:	Small enclosed settlement on Fron, 340 metres we	st of St John's Chu	rch, Newcastle on Clun	
DESIGNATION:	Scheduled Monument	LIST ENTRY NUMBER:	1021069	
CONDITION:	Generally unsatisfactory with major localised problems	TREND:	Declining	
PRINCIPAL VULNERABILITY:	Scrub/tree growth	NEW ENTRY?:	No	
OWNER TYPE:	Private, multiple owners	CONTACT:	Jez Bretherton 0121 625 6855	
SITE NAME:	Offa's Dyke: section 400 metres south west of Spri Waterdine	inghill Farm, Newca	astle on Clun / Clun / Llanfair	
DESIGNATION:	Scheduled Monument	LIST ENTRY NUMBER:	1020901	
CONDITION:	Generally satisfactory but with significant localised problems	TREND:	Declining	
PRINCIPAL VULNERABILITY:	Stock erosion - extensive	NEW ENTRY?:	No	
OWNER TYPE:	Private, multiple owners	CONTACT:	Alison MacDonald 0121 625 6827	
SITE NAME:	Roman villa 150 yards (140 metres) south east of L	ea Hall, Pontesbury	y	
DESIGNATION:	Scheduled Monument	LIST ENTRY NUMBER:	1006246	
CONDITION:	Extensive significant problems	TREND:	Unknown	
PRINCIPAL VULNERABILITY:	Arable ploughing	NEW ENTRY?:	No	
OWNER TYPE:	Private, multiple owners	CONTACT:	Jez Bretherton 0121 625 6855	

PRIORITY CATEGORIES

Immediate risk of further rapid deterioration or loss of fabric; no А

- B Immediate risk of further rapid deterioration or loss of fabric; solution agreed.
 C Slow decay; no solution agreed.

 D Slow decay; solution agreed but F not yet implemented.
 E Under repair or in fair to good repair, but no user identified; or under threat of vacancy with no obvious new user (applicable only to buildings capable of beneficial use) use).

Repair scheme in progress and (where applicable) end use or user identified; or functionally redundant buildings with new use agreed but not yet implemented.

NOTE Last year's priority category is shown in brackets (otherwise, New Entry is noted).

- CA Conservation Area LB Listed Building LPA Local Planning Authon NP National Park RPG Registered Park and 0 SM Scheduled Monumen UA Unitary Authority WHS World Heritage Site
 - Conservation Area Listed Building Local Planning Authority National Park Registered Park and Garden Scheduled Monument

SITE NAME:	Wat's Dyke, 420m long section, 190m west of th Selattyn and Gobowen	e junction between I	Preeshenlle Lane and St Martin's Road
DESIGNATION:	Scheduled Monument	LIST ENTRY NUMBER:	1020617
CONDITION:	Generally satisfactory but with minor localised problems	TREND:	Declining
PRINCIPAL VULNERABILITY:	Stock erosion - moderate	NEW ENTRY?:	No
OWNER TYPE:	Private	CONTACT:	Jez Bretherton 0121 625 6855
SITE NAME:	Roman camps south west of Stoneyford Cottages	s, Shifnal	
DESIGNATION:	Scheduled Monument	LIST ENTRY NUMBER:	1006249
CONDITION:	Unknown	TREND:	Unknown
PRINCIPAL VULNERABILITY:	Arable ploughing	NEW ENTRY?:	No
OWNER TYPE:	Private	CONTACT:	Jez Bretherton 0121 625 6855
ITE NAME:	Roman fort 300 metres east of Drayton Lodge Fa	ırm, Shifnal	
DESIGNATION:	Scheduled Monument	LIST ENTRY NUMBER:	1020283
CONDITION:	Unknown	TREND:	Unknown
PRINCIPAL VULNERABILITY:	Arable ploughing	NEW ENTRY?:	No
OWNER TYPE:	Private	CONTACT:	Jez Bretherton 0121 625 6855
SITE NAME:	Uxacona Roman site (see also Telford and Wrek Lilleshall and Donnington	n Unitary Authority), Shifnal / St. Georges and Priorslee
DESIGNATION:	Scheduled Monument	LIST ENTRY NUMBER:	1003811
CONDITION:	Generally satisfactory but with significant localised problems	TREND:	Stable
PRINCIPAL VULNERABILITY:	Arable ploughing	NEW ENTRY?:	No
OWNER TYPE:	Private, multiple owners	CONTACT:	Alison MacDonald 0121 625 6827
SITE NAME:	Roman military site at Rhyn Park, St. Martin's		
DESIGNATION:	Scheduled Monument	LIST ENTRY NUMBER:	1003716
CONDITION:	Unknown	TREND:	Unknown
PRINCIPAL VULNERABILITY:	Arable ploughing	NEW ENTRY ?:	No
OWNER TYPE:	Private	CONTACT:	Jez Bretherton 0121 625 6855
SITE NAME:	Camp Ring motte and bailey castle, enclosure, fisl Farm, Stanton Lacy	npond and ridge and	furrow 400 metres east of Culmingt
DESIGNATION:	Scheduled Monument	LIST ENTRY NUMBER:	1012855
CONDITION:	Generally unsatisfactory with major localised problems	TREND:	Declining
PRINCIPAL VULNERABILITY:	Stock erosion - extensive	NEW ENTRY?:	No
OWNER TYPE:	Private	CONTACT:	Jez Bretherton 0121 625 6855
ITE NAME:	Medieval fishpond reservoir north east of Haughr Uffington / Upton Magna	nond Abbey and sou	th west of the hamlet of Haughton,
DESIGNATION:	Scheduled Monument	LIST ENTRY NUMBER:	1002953
CONDITION:	Extensive significant problems	TREND:	Declining
PRINCIPAL VULNERABILITY:	Animal burrowing - extensive	NEW ENTRY?:	No
	-	CONTACT:	Jez Bretherton 0121 625 6855
OWNER TYPE:	Private	contrict.	Jez Bretherton 0121 625 6655

PRIORITY CATEGORIES

Immediate risk of further rapid deterioration or loss of fabric; no А

- B Immediate risk of further rapid deterioration or loss of fabric; solution agreed.
 C Slow decay; no solution agreed.

 D Slow decay; solution agreed but F not yet implemented.
 E Under repair or in fair to good repair, but no user identified; or under threat of vacancy with no obvious new user (applicable only to buildings capable of beneficial use) use).

Repair scheme in progress and (where applicable) end use or user identified; or functionally redundant buildings with new use agreed but not yet implemented.

NOTE Last year's priority category is shown in brackets (otherwise, New Entry is noted).

- CA Conservation Area LB Listed Building LPA Local Planning Authon NP National Park RPG Registered Park and 0 SM Scheduled Monumen UA Unitary Authority WHS World Heritage Site
 - Conservation Area Listed Building Local Planning Authority National Park Registered Park and Garden Scheduled Monument
- 26

SITE NAME:	Robury Ring: a small enclosed settlement on Wentn	or Prolley Moor,	Wentnor
DESIGNATION:	Scheduled Monument	LIST ENTRY NUMBER:	1021072
CONDITION:	Unknown	TREND:	Unknown
PRINCIPAL VULNERABILITY:	Other	NEW ENTRY ?:	No
OWNER TYPE:	Private	CONTACT:	Jez Bretherton 0121 625 6855
SITE NAME:	Hawcocks Mount ringwork castle 200 metres north	east of Hawcocks	s Farm, Westbury
DESIGNATION:	Scheduled Monument	LIST ENTRY NUMBER:	1013494
CONDITION:	Generally unsatisfactory with major localised problems	Declining	
PRINCIPAL VULNERABILITY:	Deterioration - in need of management	NEW ENTRY?:	No
OWNER TYPE:	Private	CONTACT:	Jez Bretherton 0121 625 6855
SITE NAME:	Red Castle: an enclosure castle in Hawkstone Park,	Weston-under-Re	edcastle
DESIGNATION:	Scheduled Monument and Listed Buildings - 2 grade II, RPG grade I	LIST ENTRY NUMBER:	1020850 and 1237180; 1264271
CONDITION:	Extensive significant problems	TREND:	Improving
PRINCIPAL VULNERABILITY:	Scrub/tree growth	NEW ENTRY?:	No
OWNER TYPE:	Commercial company	Jez Bretherton 0121 625 6855	
SITE NAME:	Upper Barn moat, Wistanstow		
DESIGNATION:	Scheduled Monument	LIST ENTRY NUMBER:	1012455
CONDITION:	Generally unsatisfactory with major localised problems	TREND:	Declining
PRINCIPAL VULNERABILITY:	Scrub/tree growth	NEW ENTRY?:	No
OWNER TYPE:	Private	CONTACT:	Jez Bretherton 0121 625 6855
SITE NAME:	Bowl barrow 120 metres south west of Dorrington	Cottage, Pipe Gat	e, Woore
DESIGNATION:	Scheduled Monument	LIST ENTRY NUMBER:	1016829
CONDITION:	Unknown	TREND:	Unknown
PRINCIPAL VULNERABILITY:	Arable ploughing	NEW ENTRY?:	No
OWNER TYPE:	Private	CONTACT:	Jez Bretherton 0121 625 6855
SITE NAME:	Bowl barrow at The Napp, Worthen with Shelve		
DESIGNATION:	Scheduled Monument	LIST ENTRY NUMBER:	1017347
CONDITION:	Generally satisfactory but with significant localised problems	TREND:	Declining
PRINCIPAL VULNERABILITY:	Animal burrowing - extensive	NEW ENTRY?:	No
OWNER TYPE:	Private	CONTACT:	Jez Bretherton 0121 625 6855
SITE NAME:	Snailbeach New Smeltmill, 350 metres north east of	Green Acres, Wo	orthen with Shelve
DESIGNATION:	Scheduled Monument and Listed Buildings - 2 grade II	LIST ENTRY NUMBER:	1017764 and 1307989; 1055031
CONDITION:	Generally satisfactory but with significant localised problems	TREND:	Declining
PRINCIPAL VULNERABILITY:	Scrub/tree growth	NEW ENTRY?:	No
OWNER TYPE:	Private, multiple owners	CONTACT:	Aimee Henderson 0121 625 6854

PRIORITY CATEGORIES

Immediate risk of further rapid deterioration or loss of fabric; no А

- B Immediate risk of further rapid deterioration or loss of fabric; solution agreed.
 C Slow decay; no solution agreed.

 D Slow decay; solution agreed but F not yet implemented.
 E Under repair or in fair to good repair, but no user identified; or under threat of vacancy with no obvious new user (applicable only to buildings capable of beneficial use) use).

Repair scheme in progress and (where applicable) end use or user identified; or functionally redundant buildings with new use agreed but not yet implemented.

NOTE Last year's priority category is shown in brackets (otherwise, New Entry is noted).

- CA Conservation Area LB Listed Building LPA Local Planning Authon NP National Park RPG Registered Park and 0 SM Scheduled Monumen UA Unitary Authority WHS World Heritage Site
 - Conservation Area Listed Building Local Planning Authority National Park Registered Park and Garden Scheduled Monument

HERITAGE AT RISK 2017 / WEST MIDLANDS / SHROPSHIRE (UA) / EAST STAFFORDSHIRE

SITE NAME:	Whitchurch, Whitchurch Urban		
DESIGNATION:	Conservation Area, 92 LBs, SM	NEW ENTRY?:	Yes
CONDITION:	Very bad	TREND:	No significant change
VULNERABILITY:	Medium	CONTACT:	Andy Wigley (LPA) 01743 254605
SITE NAME:	Two bowl barrows 290 metres north of Upper Ho	ouse Farm, Worthe	n with Shelve
DESIGNATION:	Scheduled Monument	LIST ENTRY NUMBER:	1016666
DESIGNATION: CONDITION:	Scheduled Monument Unknown	LIST ENTRY NUMBER: TREND:	1016666 Unknown
CONDITION:	Unknown	TREND:	Unknown

STAFFORDSHIRE

EAST STAFFORDSHIRE

4	SITE NAME:	Sinai Park, Burton on Trent, Branston	Mid C17 timber framed house, one wing of which was repaired some years ago. The remainder is in very poor
	DESIGNATION:	Listed Building grade II*, SM	condition and continues to deteriorate. It is in critical condition with areas of partial collapse but no agreed plans
	CONDITION:	Very bad	for its repair. The owners have employed consultants to undertake an initial options appraisal, and are in discussion
	OCCUPANCY:	Part occupied/part in use	with the Heritage Lottery Fund with regard to bringing forward a scheme for its restoration.
	PRIORITY CATEGORY:	A (A)	forward a scheme for its restoration.
	OWNER TYPE:	Private	
© Historic England	LIST ENTRY NUMBER:	1038484	Contact: Julie Taylor 0121 625 6848

Angels, Tatenhill

A (New entry)

II*, CA

1038433

Poor



Church of St Michael and All The church dates from the CI3 and consists of a tall nave and chancel, a south porch and a west tower. It is constructed in buff/red sandstone and has steeply pitched Listed Place of Worship grade roofs covered in red plain clay tiles. Notwithstanding assorted alterations and changes made throughout its history - the tower is a CI5 addition - the church was restored towards the end of the CI9 by GF Bodley when the existing roofs were retiled. These are now time expired and renewal is urgently required: a Heritage Lottery Fund Grants for Places of Worship application has been made Religious organisation and a decision is due in September 2017. Contact: John Tiernan 0121 625 6839

© Historic England

SITE NAME:	Enclosures and cursus 300 yards (270 metres) south east of Efflinch, B	Barton-under-Needwood
DESIGNATION:	Scheduled Monument	LIST ENTRY NUMBER:	1006073
CONDITION:	Unknown	TREND:	Unknown
PRINCIPAL VULNERABILITY:	Arable ploughing	NEW ENTRY?:	No
OWNER TYPE:	Commercial company	CONTACT:	Bill Klemperer 0121 625 6847
SITE NAME:	Timber circle, hengi-form monument and par	t of a pit alignment at Ca	tholme, Barton-under-Needwood
DESIGNATION:	Scheduled Monument	LIST ENTRY NUMBER:	1019109
CONDITION:	Unknown	TREND:	Unknown
PRINCIPAL VULNERABILITY:	Mineral extraction/related subsidence	NEW ENTRY?:	No
OWNER TYPE:	Private, multiple owners	CONTACT:	Bill Klemperer 0121 625 6847
SITE NAME:	Clarence Street/Anglesey Road, Burton upon	Trent, Anglesey	
DESIGNATION:	Conservation Area, 2 LBs	NEW ENTRY?:	No
CONDITION:	Very bad	TREND:	Deteriorating
VULNERABILITY:	High	CONTACT:	Ben Williscroft (LPA) 01283 508624

PRIORITY CATEGORIES

Immediate risk of further rapid deterioration or loss of fabric; no А

D

Е

- solution agreed. Immediate risk of further rapid deterioration or loss of fabric; В solution agreed but not yet implemented.
- C Slow decay; no solution agreed.

Slow decay; solution agreed but F not yet implemented.

Under repair or in fair to good repair, but no user identified; or under threat of vacancy with no obvious new user (applicable only to buildings capable of beneficial use).

Repair scheme in progress and (where applicable) end use or user identified; or functionally redundant buildings with new use agreed but not yet implemented.

NOTE Last year's priority category is shown in brackets (otherwise, New Entry is noted).

ABBREVIATIONS

CA LB

LPA

Conservation Area Listed Building Local Planning Authority National Park

NP RPG

Registered Park and Garden Scheduled Monument SM

UA Unitary Authority WHS World Heritage Site

HERITAGE AT RISK 2017 / WEST MIDLANDS / EAST STAFFORDSHIRE / LICHFIELD

SITE NAME:	George Street, Burton, Burton upon Trent, Burton		
DESIGNATION:	Conservation Area, 8 LBs	NEW ENTRY ?:	No
CONDITION:	Very bad	TREND:	Improving
VULNERABILITY:	High	CONTACT:	Ben Williscroft (LPA) 01283 508624

LICHFIELD

SITE NAME:	Manor House, Hamstall Ridware	Porch, walls and gatehouse to timber framed C15 country house, substantially altered in C16 and C18 with brick hall,
DESIGNATION:	Scheduled Monument, 3 LBs, CA	tower and courtyard walls. The tower remains as a prominent garden folly with considerable structural issues. The house is still in use, but the tower is derelict and in
CONDITION:	Very bad	very bad condition. The owner is working with Historic England to manage vegetation and a detailed recording
OCCUPANCY:	N/A	survey has been completed. Further structural assessment
PRIORITY CATEGORY:	A (A)	of the site is needed.
OWNER TYPE:	Private	
LIST ENTRY NUMBER:	1006119	Contact: Jez Bretherton 0121 625 6855
	DESIGNATION: CONDITION: OCCUPANCY: PRIORITY CATEGORY: OWNER TYPE:	RidwareDESIGNATION:Scheduled Monument, 3 LBs, CACONDITION:Very badOCCUPANCY:N/APRIORITY CATEGORY:A (A)OWNER TYPE:Private

© Histor



34	SITE NAME:	Angel Croft Hotel, front railings and gates, Beacon Street, Lichfield	A fine three storey hotel, built c1750 in brick with ashlar dressings. The railings and gates are included in its listing and are also in poor condition. The building has been
	DESIGNATION:	Listed Building grade II*, CA	empty for some time. Permission was been granted for conversion to apartments with an agreement to secure the
	CONDITION:	Poor	repair of the gates and railings. We are hopeful that works will commence on site later in 2017.
	OCCUPANCY:	Vacant/not in use	
	PRIORITY CATEGORY:	B (B)	
	OWNER TYPE:	Commercial company	
	LIST ENTRY NUMBER:	1187354	Contact: Julie Taylor 0121 625 6848

© Historic England



i k	SITE NAME:	Church Tower north of Church of St John, St Johns Hill, Shenstone	This is a C13 derelict church tower with later alterations. There are no current plans for future use of the tower. Local Planning Authority Building Inspectors have visited in
	DESIGNATION:	Listed Building grade II*, CA	the past and the structure was considered stable at the time. A Historic England Architect visited approximately
ALC: NO	CONDITION:	Very bad	five years ago and advised on the removal of ivy. Previous proposals to agree a repair scheme between interested
1	OCCUPANCY: N/A	N/A	parties have not come to fruition.
	PRIORITY CATEGORY:	A (A)	
	OWNER TYPE:	Religious organisation	
	LIST ENTRY NUMBER:	1038830	Contact: John Tiernan 0121 625 6839

© Historic England



SITE NAME:	Church of St John the Baptist, Edingale	The church of St John the Baptist has C13 origins and consists of a nave with a west tower and a chancel with a
DESIGNATION:	Listed Place of Worship grade II*	north side organ chamber. Several phases of past repairs, remodelling and rebuilding are clearly evident but works to
CONDITION:	Poor	renew roof coverings, high level stonework and rainwater goods are urgently required. A Listed Places of Worship
PRIORITY CATEGORY:	F (B)	Roof Repairs Grant awarded in June 2016 has facilitated
OWNER TYPE:	Religious organisation	the renewal of the tower, nave and chancel roof coverings, parapet gutter linings, rainwater goods and new surface
LIST ENTRY NUMBER:	1188243	water drainage but extensive high level masonry repairs

© Historic England

remain outstanding. Contact: John Tiernan 0121 625 6839

PRIORITY CATEGORIES

- Immediate risk of further rapid deterioration or loss of fabric; no А
- Immediate risk of further rapid deterioration or loss of fabric; solution agreed but not yet В implemented.
- C Slow decay; no solution agreed.

D

Е

Slow decay: solution agreed but F not yet implemented. Under repair or in fair to good repair, but no user identified; or under threat of vacancy with no obvious new user (applicable only to buildings capable of beneficial use) use).

Repair scheme in progress and (where applicable) end use or user identified; or functionally redundant buildings with new use agreed but not yet implemented.

NOTE Last year's priority category is shown in brackets (otherwise, New Entry is noted).

ABBREVIATIONS

- CA LB
- LPA NP RPG SM
- Conservation Area Listed Building Local Planning Authority National Park Registered Park and Garden Scheduled Monument

UA Unitary Authority WHS World Heritage Site

HERITAGE AT RISK 2017 / WEST MIDLANDS / LICHFIELD / NEWCASTLE-UNDER-LYME

SITE NAME:	Site of round barrow near River Tame, Alrewas		
DESIGNATION:	Scheduled Monument	LIST ENTRY NUMBER:	1006090
CONDITION:	Generally satisfactory but with significant localised problems	TREND:	Declining
PRINCIPAL VULNERABILITY:	Gardening	NEW ENTRY?:	No
OWNER TYPE:	Charity (heritage)	CONTACT:	Aimee Henderson 0121 625 6854
SITE NAME:	Air photographic site south west of Elford, Fisherw	vick	
DESIGNATION:	Scheduled Monument	LIST ENTRY NUMBER:	1006100
CONDITION:	Unknown	TREND:	Unknown
PRINCIPAL VULNERABILITY:	Arable ploughing	NEW ENTRY?:	No
OWNER TYPE:	Local authority, multiple owners	CONTACT:	Aimee Henderson 0121 625 6854
SITE NAME:	Causewayed enclosure, Fradley and Streethay		
DESIGNATION:	Scheduled Monument	LIST ENTRY NUMBER:	1002964
CONDITION:	Unknown	TREND:	Unknown
PRINCIPAL VULNERABILITY:	Arable ploughing	NEW ENTRY?:	No
OWNER TYPE:	Private, multiple owners	CONTACT:	Aimee Henderson 0121 625 6854
site name:	Fazeley and Bonehill, Fazeley / Drayton Bassett		
DESIGNATION:	Conservation Area, 12 LBs	NEW ENTRY?:	No
CONDITION:	Very bad	TREND:	Deteriorating
VULNERABILITY:	Medium	CONTACT:	Claire Hines (LPA) 01543 308188

NEWCASTLE-UNDER-LYME



3	SITE NAME:	Model farm complex south west of Betley Old Hall, Main Street, Betley	Early C19 model farm including a range of cowhouses, a granary, cartshed, stables and watermill. The owner is currently repairing the buildings for agricultural and storage			
CONDIT OCCUPA PRIORITY	DESIGNATION:	Listed Building grade II*, CA	use. Repairs to the granary have been completed and the front range and vaults have been stabilised. Repairs are			
	CONDITION:	Fair	ongoing to the bottom yard range. Possible alternative uses for the buildings are being discussed with the Local Planning			
	OCCUPANCY:	Vacant/not in use	Authority.			
	PRIORITY CATEGORY:	E (E)				
	OWNER TYPE:	Private				
	LIST ENTRY NUMBER:	188395	Contact: Julie Taylor 0121 625 6848			



© Historic England

© Historic England

SITE NAME:	Heighley Castle, Heighley Lane, Madeley	Remains of a medieval castle dating mainly from the early C13. Only fragments of walling survive due to it being
DESIGNATION:	Scheduled Monument and Listed Building grade II	partly demolished in the Civil War. The castle is heavily overgrown with masonry eroding and is generally in a very poor condition. An Historic England Management
CONDITION:	Very bad	Agreement has been undertaken by the owner for vegetation clearance prior to undertaking a condition
OCCUPANCY:	N/A	survey and masonry consolidation which are ongoing.
PRIORITY CATEGORY:	A (A)	
OWNER TYPE:	Private	
LIST ENTRY NUMBER:	1011070 and 1353703	Contact: John Tiernan 0121 625 6839

PRIORITY CATEGORIES

Immediate risk of further rapid deterioration or loss of fabric; no А

- Immediate risk of further rapid deterioration or loss of fabric; solution agreed but not yet В implemented.
- C Slow decay; no solution agreed.
- D Slow decay; solution agreed but F not yet implemented.
 E Under repair or in fair to good repair, but no user identified; or under threat of vacancy with no obvious new user (applicable only to buildings capable of beneficial use) use).

Repair scheme in progress and (where applicable) end use or user identified; or functionally redundant buildings with new use agreed but not yet implemented.

NOTE Last year's priority category is shown in brackets (otherwise, New Entry is noted).

- CA LB LPA NP RPG SM
- Conservation Area Listed Building Local Planning Authority National Park Registered Park and Garden Scheduled Monument
- UA Unitary Authority WHS World Heritage Site

HERITAGE AT RISK 2017 / WEST MIDLANDS / NEWCASTLE-UNDER-LYME / PEAK DISTRICT (NP) / SOUTH STAFFORDSHIRE

SITE NAME:	Gatehouse, walls and bollards to Maer Hall, Maer	Late C18 gatehouse, walls and bollards forming the approach to Maer Hall. The Hall is set in an early C19 park
DESIGNATION:	Listed Building grade II*, CA	by John Webb. The property is associated with the Wedgwood and Darwin families. The condition of the
CONDITION:	Poor	gatehouse continues to deteriorate with repairs to the roof, gables and stonework required. Stabilising works have
OCCUPANCY:	N/A	taken place and further negotiations are underway
PRIORITY CATEGORY:	C (C)	regarding more permanent repairs.
OWNER TYPE:	Private	
LIST ENTRY NUMBER:	1027834	Contact: Julie Taylor 0121 625 6848
	DESIGNATION: CONDITION: OCCUPANCY: PRIORITY CATEGORY: OWNER TYPE:	to Maer Hall, MaerDESIGNATION:Listed Building grade II*, CACONDITION:PoorOCCUPANCY:N/APRIORITY CATEGORY:C (C)OWNER TYPE:Private

SITE NAME:	Heighley Castle, Madeley		
DESIGNATION:	Scheduled Monument and Listed Building grade II	LIST ENTRY NUMBER:	1011070 and 1353703
CONDITION:	Generally unsatisfactory with major localised problems	TREND:	Improving
PRINCIPAL VULNERABILITY:	Scrub/tree growth	NEW ENTRY ?:	No
OWNER TYPE:	Private	CONTACT:	John Tiernan 0121 625 6839

PEAK DISTRICT (NP)

	SITE NAME:	Critchlow Monument, Sheen, Staffordshire Moorlands	Chest tomb and railings to the Critchlow Family, c1853 with large aedicular Gothic stone chest and spike headed
	DESIGNATION:	Listed Building grade II*, CA	wrought iron railing surround. The north face of the tomb has suffered two fragment losses to the blind arcading
	CONDITION:	Very bad	panels at the west and east end. The surrounding railings on all four sides have deteriorated where they fix into the
	OCCUPANCY:	N/A	stone base, in some cases to a point of complete loss,
	PRIORITY CATEGORY:	C (C)	potentially jeopardising the long term stability of the monument. Historic England has contacted the
	OWNER TYPE:	Private	Churchwardens to discuss possible repairs.
d	LIST ENTRY NUMBER:	37455	Contact: Aimee Henderson 0121 625 6854

© Historic England

SITE NAME:	Bowl barrow 450 metres east of Stanshope, Alstonefield, Staffordshire Moorlands		
DESIGNATION:	Scheduled Monument	LIST ENTRY NUMBER:	1010798
CONDITION:	Generally unsatisfactory with major localised problems	TREND:	Declining
PRINCIPAL VULNERABILITY:	Animal burrowing - Badger - extensive	NEW ENTRY?:	No
OWNER TYPE:	Private	CONTACT:	Aimee Henderson 0121 625 6854
SITE NAME:	Copper mines on Ecton Hill, Wetton, Staffordshire	Moorlands	
DESIGNATION:	Scheduled Monument	LIST ENTRY NUMBER:	1021175
CONDITION:	Generally satisfactory but with minor localised	TREND:	less nov in a
	problems	THERE.	Improving
PRINCIPAL VULNERABILITY:	problems Scrub/tree growth	NEW ENTRY?:	No

SOUTH STAFFORDSHIRE

To at a	SITE NAME:
	DESIGNATIO
1.20 1.81	CONDITION
	OCCUPANO
	PRIORITY C
THE REAL PROPERTY AND A	OWNER TY

Е

use).

SITE NAME:	Stable Court at Four Ashes Hall, Four Ashes, Enville
DESIGNATION:	Listed Building grade II*
CONDITION:	Very bad
OCCUPANCY:	Vacant/not in use
PRIORITY CATEGORY:	A (A)
OWNER TYPE:	Commercial company
LIST ENTRY NUMBER:	1277027

Stable court incorporating extensive farm outbuilding ranges at Four Ashes Hall dating from the mid to late C18 with C20 alterations. One range has virtually collapsed and the roofs are in a very bad state. A programme of urgent repairs to the main frontage of the building was completed in 2006 with Historic England funding, but the rest of the building remains in very poor condition. An Historic England Repair Grant to develop a repairs project was accepted in 2016 and is expected to be complete in 2017.

Contact: John Tiernan 0121 625 6839

PRIORITY CATEGORIES

© Historic England

- Immediate risk of further rapid deterioration or loss of fabric; no А
- solution agreed. Immediate risk of further rapid deterioration or loss of fabric; В solution agreed but not yet implemented.
- C Slow decay; no solution agreed.
- D Slow decay; solution agreed but F not yet implemented. Under repair or in fair to good repair, but no user identified; or under threat of vacancy with no
- Repair scheme in progress and (where applicable) end use or user identified; or functionally redundant buildings with new use agreed but not yet implemented. obvious new user (applicable only to buildings capable of beneficial
- NOTE Last year's priority category is shown in brackets (otherwise, New Entry is noted).

- CA LB
- LPA
- Conservation Area Listed Building Local Planning Authority National Park NP RPG
- Registered Park and Garden Scheduled Monument
- SM
- UA Unitary Authority WHS World Heritage Site

HERITAGE AT RISK 2017 / WEST MIDLANDS / SOUTH STAFFORDSHIRE / STAFFORD

DESIGNATION:

CONDITION:

OCCUPANCY:

OWNER TYPE:

PRIORITY CATEGORY:

LIST ENTRY NUMBER:

SITE NAME:	Roman fort west of Eaton House, Brewood and Coven			
DESIGNATION:	Scheduled Monument	LIST ENTRY NUMBER:	1006098	
CONDITION:	Unknown	TREND:	Unknown	
PRINCIPAL VULNERABILITY:	Arable ploughing	NEW ENTRY?:	No	
OWNER TYPE:	Private	CONTACT:	Aimee Henderson 0121 625 6854	
SITE NAME:	Roman camp, Kinvaston, Penkridge / Lapley, Stretto	on and Wheaton A	ston	
SITE NAME: DESIGNATION:	Roman camp, Kinvaston, Penkridge / Lapley, Strette Scheduled Monument	on and Wheaton A	ston 1006104	
DESIGNATION:	Scheduled Monument	LIST ENTRY NUMBER:	1006104	

STAFFORD

© Historic

1	SITE NAME:	Engine House and Boiler House at Mill Meece Pumping Station, Standon	Former pumping station built around 1914 for the Staffordshire Potteries Waterworks Company. It now operates as a museum. The building was designed by
	DESIGNATION:	Listed Building grade II*	William Campbell and constructed by Thomas Godwin and Son. The engine house and boiler house form part of an
-	CONDITION:	Poor	exceptionally complete pumping station site in which the integrated process of water pumping is still readable.
	OCCUPANCY:	Occupied/in use	Repairs are in progress to address the remaining issue of
	PRIORITY CATEGORY:	С (В)	asbestos and enable the steam engines to be used once more. Roof repairs are needed.
	OWNER TYPE:	Utility	
ic England	LIST ENTRY NUMBER:	1039047	Contact: Aimee Henderson 0121 625 6854
	SITE NAME:	Remains of Trentham Hall, the Grand Entrance and Orangery, Park Drive, Trentham Gardens, Swynnerton	The remains of a country house dated beween 1833 and 1842 by Sir Charles Barry and an orangery of 1808, all situated in a C18 to C19 park by Lancelot Brown. Emergency repairs have been carried out and the adjacent
ATTER FROM L		Listed Building grade II* PDC	Italian gardens have been successfully restored. However,

Listed Building grade II*, RPG

grade II*, CA

Vacant/not in use

Commercial company

Very bad

A (A)

1190243

© Historic England Archive

SITE NAME:	Moated site in Reynold's Orchard, Eccleshall		
DESIGNATION:	Scheduled Monument	LIST ENTRY NUMBER:	1011051
CONDITION:	Generally unsatisfactory with major localised problems	TREND:	Declining
PRINCIPAL VULNERABILITY:	Animal burrowing - extensive	NEW ENTRY?:	No
OWNER TYPE:	Commercial company	CONTACT:	Jez Bretherton 0121 625 6855
SITE NAME:	Multivallate hillfort at Bury Bank, Stone Rural		
SITE NAME: DESIGNATION:	Multivallate hillfort at Bury Bank, Stone Rural Scheduled Monument	LIST ENTRY NUMBER:	1008548
	, .	LIST ENTRY NUMBER: TREND:	1008548 Declining
DESIGNATION:	Scheduled Monument Generally unsatisfactory with major localised		

PRIORITY CATEGORIES

Immediate risk of further rapid deterioration or loss of fabric; no А

D

Е

use).

solution agreed. Immediate risk of further rapid deterioration or loss of fabric; В solution agreed but not yet implemented.

C Slow decay; no solution agreed.

Slow decay: solution agreed but F not yet implemented. Under repair or in fair to good repair, but no user identified; or under threat of vacancy with no obvious new user (applicable only to buildings capable of beneficial use)

Repair scheme in progress and (where applicable) end use or user identified; or functionally redundant buildings with new use agreed but not yet implemented.

NOTE Last year's priority category is shown in brackets (otherwise, New Entry is noted).

ABBREVIATIONS

several heritage assets on the site are still in need of urgent

repair and viable new uses.

Contact: Julie Taylor 0121 625 6848

CA

- LB LPA NP RPG SM
- Conservation Area Listed Building Local Planning Authority National Park

 - Registered Park and Garden Scheduled Monument

UA Unitary Authority WHS World Heritage Site

HERITAGE AT RISK 2017 / WEST MIDLANDS / STAFFORD / STAFFORDSHIRE MOORLANDS

SITE NAME:	Bowl barrow north of Hargreaves Wood, Swy	nnerton	
DESIGNATION:	Scheduled Monument	LIST ENTRY NUMBER:	1009315
CONDITION:	Unknown	TREND:	Unknown
PRINCIPAL VULNERABILITY:	Arable ploughing	NEW ENTRY?:	No
OWNER TYPE:	Private	CONTACT:	Aimee Henderson 0121 625 6854
SITE NAME:	Foregate and St Georges		
DESIGNATION:	Conservation Area	NEW ENTRY?:	No
CONDITION:	Very bad	TREND:	Improving significantly
VULNERABILITY:	Medium	CONTACT:	Penny McKnight (LPA) 01785 619337
SITE NAME:	Trentham, Swynnerton		
DESIGNATION:	Conservation Area, 30 LBs, RPG grade II*	NEW ENTRY?:	No
CONDITION:	Very bad	TREND:	No significant change
VULNERABILITY:	Low	CONTACT:	Penny McKnight (LPA) 01785 619337
SITE NAME:	Walk Mill, Eccleshall		
DESIGNATION:	Conservation Area, LB grade II	NEW ENTRY?:	No
CONDITION:	Very bad	TREND:	Deteriorating significantly
VULNERABILITY:	Medium	CONTACT:	Penny McKnight (LPA) 01785 619337

STAFFORDSHIRE MOORLANDS

Spel	SITE NAME:	Biddulph Old Hall, Biddulph	Substantial remains of a mansion constructed in the 1580s
	DESIGNATION:	Scheduled Monument, part in LB grade II*	for Francis Biddulph. It came under siege by the Parliamentarians in 1643 when the east range was destroyed and the house fired. The tower and rest of the
No Com	CONDITION:	Poor	remains are in need of consolidation. Works were partially completed with the aid of Historic England funding but
MARIAN T	OCCUPANCY:	N/A	have stalled for some years now.
	PRIORITY CATEGORY:	C (C)	
1 st	OWNER TYPE:	Private	
© Historic England	LIST ENTRY NUMBER:	1014688	Contact: Rhodri Evans 0121 625 6886

Prospect Tower and attached

wing, Knypersley, Biddulph

Listed Building grade II*

Vacant/not in use

Poor

C (C)

1204735



SITE NAME:

DESIGNATION:

CONDITION:

OCCUPANCY:

D

Е

PRIORITY CATEGORY:

LIST ENTRY NUMBER:

© Historic England



OWNER TYPE:	Local authority	
LIST ENTRY NUMBER:	1037810	Contact: Aimee Henderson 0121 625 6854
SITE NAME:	Hales Hall, Oakamoor Road, Cheadle	Baroque style, small country house built in 1712 for Mrs Grosvenor the granddaughter of Sir Matthew Hale, Lord
DESIGNATION:	Listed Building grade II*	Chief Justice of England (1670 to 1676). The condition of the house has deteriorated, with water ingress from the
CONDITION:	Poor	roof being of particular concern. Hales Hall has recently been purchased by the adjacent land owner, who intends
OCCUPANCY:	Part occupied/part in use	to use the Hall as bar facilities for the camp site. Roof
PRIORITY CATEGORY:	F (F)	repairs are currently underway.
OWNER TYPE:	Commercial company	

developed.

© Historic England

PRIORITY CATEGORIES

- Immediate risk of further rapid deterioration or loss of fabric; no А
- solution agreed. Immediate risk of further rapid deterioration or loss of fabric; В solution agreed but not yet implemented.
- C Slow decay; no solution agreed.
- Slow decay; solution agreed but F not yet implemented.
- Under repair or in fair to good repair, but no user identified; or under threat of vacancy with no obvious new user (applicable only to buildings capable of beneficial use).
- Repair scheme in progress and (where applicable) end use or user identified; or functionally redundant buildings with new use agreed but not yet implemented.
- NOTE Last year's priority category is shown in brackets (otherwise, New Entry is noted).

Contact: Julie Taylor 0121 625 6848

Built in 1828 by John Bateman as a gamekeeper's house

this three storey octagonal tower constructed in red

and eye catcher on the Knypersley Hall estate landscape,

sandstone has been disused for more 25 years and is in a poor state of repair. The reoccupation of the building is

limited by the presence of bats. An options appraisal for

its recommendations are due to be taken forward and

the reuse of the building was completed in March 2017 and

- CA LB
- I PA
- Conservation Area Listed Building Local Planning Authority National Park NP
- RPG
- Registered Park and Garden Scheduled Monument SM
- UA WHS
 - Unitary Authority World Heritage Site

	SITE NAME:	Alton Towers and attached garden walls and gatehouse, Alton Park, Farley	Country house, walls and gatehouse, c1810, set in early C19 valley gardens. Derelict when listed. A complete condition survey was undertaken and emergency work
	DESIGNATION:	Listed Building grade II*, RPG grade I	completed. A conservation management plan for the whole site has been prepared and phased programme of small works is ongoing. However, no overall solution for the
Ler III	CONDITION:	Poor	whole site at present.
1, 1 1	OCCUPANCY:	Vacant/not in use	
	PRIORITY CATEGORY:	C (C)	
Historic England Archive	OWNER TYPE:	Commercial company	
	LIST ENTRY NUMBER:	1374685	Contact: Julie Taylor 0121 625 6848
	SITE NAME:	Sharpecliffe Hall, Ipstones	A large country house dated 1673 but restored and
	DESIGNATION:	Listed Building grade II*	enlarged in C19. It may hide earlier fabric. Some repairs have been undertaken in recent years but essential roof
	CONDITION:	Poor	repairs to the wings are still needed.
	OCCUPANCY:	Vacant/not in use	
	PRIORITY CATEGORY:	C (C)	
	OWNER TYPE:	Private	
) Historic England	LIST ENTRY NUMBER:	3746	Contact: Julie Taylor 0121 625 6848
-	SITE NAME:	The Gazebo west of Whitehough, Ipstones	An early C18 gazebo in the grounds of the C17 farmhouse at Whitehough. Some repairs were undertaken in the
	DESIGNATION:	Listed Building grade II*	1990s with grant assistance from Historic England. However, further repair works are now required to the
	CONDITION:	Fair	roof, stonework and joinery to complete the restoration.
	OCCUPANCY:	Vacant/not in use	
	PRIORITY CATEGORY:	C (C)	
1 de la compañía de	OWNER TYPE:	Private	
) Historic England	LIST ENTRY NUMBER:	1374612	Contact: Julie Taylor 0121 625 6848
	SITE NAME:	Church of St Chad, A 53, Longsdon	Designed by Gerald Horsley and built in 1903, this church consists of a west tower with spire, nave, north aisle and
1	DESIGNATION:	Listed Place of Worship grade II*	chancel and was inspired by Norman Shaw's All Saints at Leek. A Listed Places of Worship Roof Repair Grant
	CONDITION:	Poor	awarded in 2016 has facilitated the reroofing of the vestry,

A	DESIGNA
	CONDIT
- A PORTAL PERSON	PRIORITY
	OWNER
THE R. LANSING	LIST ENT

© Historic England

© Historic England

AME:	Church of St Chad, A 53, Longsdon	Designed by Gerald Horsley and built in 1903, this church consists of a west tower with spire, nave, north aisle and
NATION:	Listed Place of Worship grade II*	chancel and was inspired by Norman Shaw's All Saints at Leek. A Listed Places of Worship Roof Repair Grant
ITION:	Poor	awarded in 2016 has facilitated the reroofing of the vestry, the repair of defective rainwater goods and the installation
TY CATEGORY:	D (D)	of a new surface water drainage system. The nave/chancel
ER TYPE:	Religious organisation	and north aisle roofs are still in urgent need of renewal and the masonry to the spire broaches requires repointing
NTRY NUMBER:	1037805	following the previous removal of self seeded saplings.

Contact: John Tiernan 0121 625 6839

Built in 1839 and consists of a nave with a west end timber bellcote, a south porch and a short chancel with a north east vestry. The church has grey limestone rubble walls with buff gritstone dressings and roof's covered with blue plain clay tiles. The nave roof covering is practically time expired and needs to be stripped and re-laid: most of the roof tiles appear to be sound and should be capable of reuse. Timber repairs to the roof and ceiling structures should also be anticipated. A decision on a Heritage Lottery Fund Grants for Places of Worship application is expected in September 2017.

Contact: John Tiernan 0121 625 6839

NOTE

PRIORITY CATEGORIES

Immediate risk of further rapid deterioration or loss of fabric; no А

- solution agreed. Immediate risk of further rapid deterioration or loss of fabric; В solution agreed but not yet implemented.
- C Slow decay; no solution agreed.
- Slow decay; solution agreed but F not yet implemented.

SITE NAME:

DESIGNATION:

CONDITION:

OWNER TYPE:

D

Е

PRIORITY CATEGORY:

LIST ENTRY NUMBER:

Under repair or in fair to good repair, but no user identified; or under threat of vacancy with no obvious new user (applicable only to buildings capable of beneficial use).

Church of St Mary,

Listed Place of Worship grade II,

Waterhouses

C (New entry)

1286588

Religious organisation

CA

Poor

Repair scheme in progress and (where applicable) end use or user identified; or functionally redundant buildings with new use agreed but not yet implemented.

ABBREVIATIONS CA Last year's priority category is shown in brackets (otherwise, New Entry is noted). LB

- LPA
- Conservation Area Listed Building Local Planning Authority National Park NP RPG
- Registered Park and Garden Scheduled Monument
- SM
- UA Unitary Authority WHS World Heritage Site

HERITAGE AT RISK 2017 / WEST MIDLANDS / STAFFORDSHIRE MOORLANDS / TAMWORTH / STOKE-ON-TRENT, CITY OF (UA)

SITE NAME:	Paynsley Hall moated site and outer enclosure, Draycott in the Moors			
DESIGNATION:	Scheduled Monument, LB grade II LIST ENTRY NUMBER: 1011050			
CONDITION:	Extensive significant problems TREND: Declining			
PRINCIPAL VULNERABILITY:	Stock erosion - localised/limited	NEW ENTRY ?:	No	
OWNER TYPE:	Private	CONTACT:	Aimee Henderson 0121 625 6854	
SITE NAME:	Dieu-la-Cres Abbey (remains of), Leek			
DESIGNATION:	Scheduled Monument, 2 LBs	LIST ENTRY NUMBER:	1006107	
CONDITION:	Generally unsatisfactory with major localised problems	TREND:	Declining	
PRINCIPAL VULNERABILITY:	Stock erosion - moderate	NEW ENTRY?:	No	
OWNER TYPE:	Private	CONTACT:	Aimee Henderson 0121 625 6854	
SITE NAME:	Alton and Farley, Staffordshire Moorlands			
DESIGNATION:	Conservation Area	NEW ENTRY ?:	No	
CONDITION:	Poor	TREND:	Deteriorating	
VULNERABILITY:	Low	CONTACT:	Gill Bayliss (LPA) 01538 395400	
SITE NAME:	Cheadle			
DESIGNATION:	Conservation Area	NEW ENTRY?:	No	
CONDITION:	Very bad	TREND:	Deteriorating	
VULNERABILITY:	Low	CONTACT:	Gill Bayliss (LPA) 01538 395400	

TAMWORTH

	SITE NAME:	Deanery wall, Lower Gungate, Tamworth	A CI4 masonry wall which was part of St Editha's Deanery. An Historic England engineer has inspected the three
	DESIGNATION:	Scheduled Monument and Listed Buildings - 2 grade II, 3 LBs, CA	surviving sections of wall, parts of which are in urgent need of maintenance and repair. The removal of plant growth, repointing and resetting of stones to wall tops are all
416-64-19	CONDITION:	Poor	required. As a boundary wall, the ownership is uncertain, and liability for repair unclear.
	OCCUPANCY:	N/A	and hability for repair unclear.
The second second	PRIORITY CATEGORY:	C (C)	
	OWNER TYPE:	Unknown	
© Historic England	LIST ENTRY NUMBER:	1006059 and 1197033; 1207833	Contact: Aimee Henderson 0121 625 6854

STOKE-ON-TRENT, CITY OF (UA)



SITE NAME:	Former Wedgwood Institute (Public Library), Queen Street, Burslem	An art school, gallery and library built in 1869 and constructed in brick and terracotta with a richly ornamented facade. The Institute has been transferred t
DESIGNATION:	Listed Building grade II*	the UK Historic Buildings Preservation Trust who is now the process of bringing the building back into use as an
CONDITION:	Poor	enterprise hub and centre for start-up businesses. The fiphase of repair work was completed in autumn 2016.
OCCUPANCY:	Part occupied/part in use	Subject to funding, the second phase of work to enlarge
PRIORITY CATEGORY:	F (F)	and refurbish the Institute is due to start in autumn 2018 with completion anticipated in April 2020.
OWNER TYPE:	Charity (heritage)	
LIST ENTRY NUMBER:	1195840	Contact: John Tiernan 0121 625 6839

© Historic England

DITION:	Poor	phase of repair work w
UPANCY:	Part occupied/part in use	Subject to funding, the
RITY CATEGORY:	F (F)	and refurbish the Institu with completion anticip
IER TYPE:	Charity (heritage)	
ENTRY NUMBER:	1195840	Contact: John Tiernan

to w in first e 8

PRIORITY CATEGORIES

- Immediate risk of further rapid deterioration or loss of fabric; no А
- solution agreed. Immediate risk of further rapid deterioration or loss of fabric; В solution agreed but not yet implemented.
- C Slow decay; no solution agreed.
- D Slow decay; solution agreed but F not yet implemented.
 E Under repair or in fair to good repair, but no user identified; or under threat of vacancy with no obvious new user (applicable only to buildings capable of beneficial use)

use).

Repair scheme in progress and (where applicable) end use or user identified; or functionally redundant buildings with new use agreed but not yet implemented.

NOTE Last year's priority category is shown in brackets (otherwise, New Entry is noted).

ABBREVIATIONS

- CA LB
- LPA NP RPG SM
- Conservation Area Listed Building Local Planning Authority National Park Registered Park and Garden Scheduled Monument

UA Unitary Authority WHS World Heritage Site

HERITAGE AT RISK 2017 / WEST MIDLANDS / STOKE-ON-TRENT, CITY OF (UA)

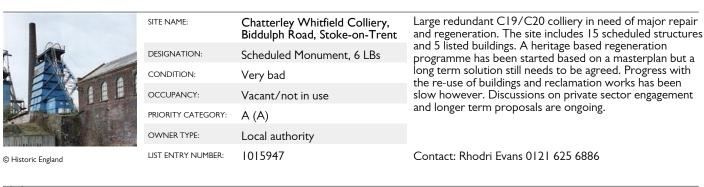
© Historic Englar

© Historic

© Histo

2	SITE NAME:	Bottle oven and factory, Price	An early C19 pottery complex with a bottle oven that has
and	LIST ENTRY NUMBER:	1195821	Contact: Rhodri Evans 0121 625 6886
	OWNER TYPE:	Charity (heritage)	
	PRIORITY CATEGORY:	F (F)	looking at options for increased use of the building.
	OCCUPANCY:	Vacant/not in use	undertaken repairs to the stained glass. The Trust is
	CONDITION:	Poor	Lottery Fund. Further repairs have also been undertaken to some of the outbuildings. The Friends group has
ATA	DESIGNATION:	Listed Building grade II*	Historic Chapels Trust has completed external repairs with the help of grants from Historic England and the Heritage
Trann	SITE NAME:	Bethesda Methodist Chapel, Albion Street, Hanley	A former Methodist chapel built in the C19 with intact interiors known as "the Cathedral of the Potteries". The

tre England		and Kensington Teapot Works, Newcastle Street, Longport	been repaired and only one range now occupied. A fire in the three storey range has resulted in the demolition of
	DESIGNATION:	Listed Building grade II*	walls above the second floor and the removal of the roof structure. Theft of slates and tiles from the roofs of many
	CONDITION:	Very bad	of the other buildings means that the complex is exposed and highly vulnerable. The site is rapidly deteriorating.
	OCCUPANCY:	Part occupied/part in use	Urgent works are required to stabilise the buildings whil
	PRIORITY CATEGORY:	A (A)	new use is sought.
	OWNER TYPE:	Commercial company	
	LIST ENTRY NUMBER:	1290799	Contact: Rhodri Evans 0121 625 6886



toric England	SITE NAME:	Chatterley Whitfield: pithead baths complex (18-21), Biddulph Road, Stoke-on-Trent	Originally opened in the 1860s, Chatterley Whitfield became the first mine in Britain to draw more than a million tons of coal in a year in 1937. The pithead baths and
	DESIGNATION:	Listed Building grade II*, SM	canteen were erected at this time and are of special interest as an example of large scale provision for miners in
	CONDITION:	Very bad	the early C20. On the closure of the mine, the buildings were used to accommodate a museum which has since
	OCCUPANCY:	Vacant/not in use	closed. The whole colliery site is now vacant and these
	PRIORITY CATEGORY:	A (A)	buildings are in very poor condition.
	OWNER TYPE:	Local authority	
	LIST ENTRY NUMBER:	1260223	Contact: Rhodri Evans 0121 625 6886

SITE NAME: Mausoleum, Stone Road, A mausoleum built for the Dukes of Sutherland around 1808 and set opposite one of the entrances to Trentham Trentham Park. A package of urgent roof repairs was carried out with DESIGNATION: Listed Building grade I funding from Historic England and the local planning authority. Further repairs to doors and the rear window CONDITION: Fair have also been completed. The fabric is now generally sound, but the building remains at risk until responsibility OCCUPANCY: N/A for future upkeep is clearly established. PRIORITY CATEGORY: E (E) OWNER TYPE: Religious organisation LIST ENTRY NUMBER: 1210451 Contact: Aimee Henderson 0121 625 6854 © Historic England

PRIORITY CATEGORIES

- Immediate risk of further rapid deterioration or loss of fabric; no А
- solution agreed. Immediate risk of further rapid В deterioration or loss of fabric; solution agreed but not yet implemented.
- C Slow decay; no solution agreed.
- Slow decay; solution agreed but $\ \ F$ not yet implemented. Under repair or in fair to good

D

Е

repair, but no user identified; or under threat of vacancy with no obvious new user (applicable only to buildings capable of beneficial use)

Repair scheme in progress and (where applicable) end use or user identified; or functionally redundant buildings with new use agreed but not yet implemented.

NOTE Last year's priority category is shown in brackets (otherwise, New Entry is noted).

- Conservation Area Listed Building CA
- LB I PA
- Local Planning Authority National Park NP
- RPG
- Registered Park and Garden Scheduled Monument SM
- ŬA Unitary Authority World Heritage Site WHS

HERITAGE AT RISK 2017 / WEST MIDLANDS / STOKE-ON-TRENT, CITY OF (UA)

	SITE NAME:	Church of St John the Baptist, Cross Hill, Burslem	This church was largely rebuilt in 1717 but retains its medieval tower. Non-breathable paint on the nave
	DESIGNATION:	Listed Place of Worship grade II	external walls is trapping moisture causing significant levels of damp internally and the deterioration of the outer brick
	CONDITION:	Poor	face. Outbreaks of dry rot have occurred in the past and reroofing with inappropriate and heavy concrete tiles on
	PRIORITY CATEGORY:	C (C)	the hipped nave roof is leading to structural problems. The
	OWNER TYPE:	Religious organisation	building has multiple fabric defects and has been the victim of heritage crime. Protracted negotiations to lease this
	LIST ENTRY NUMBER:	1291065	place of worship to the New Testament Church of God have yet to be concluded.
© Historic England			-
© Elistoric Eligiano			Contact: John Tiernan 0121 625 6839

Contact: John Tiernan 0121 625 6839

This Arts and Crafts Gothic church was designed by Gerald Horsley in 1910. Built with red brick buttressed walls and sandstone dressings, it has steeply pitched roofs that have

plain clay and replacement concrete tiles. Failed abutment flashings at the east end of the church and defective rainwater goods threaten the integrity of this largely unaltered building. A scheme to create an enclosed place of worship within the unheated church is now proposed. A Heritage Lottery Fund Grant for Places of Worship was awarded in 2015 and repair work is anticipated to start on

SITE NAME:	All Saints Church, Leek Road, Hanley
DESIGNATION:	Listed Place of Worship grade II
CONDITION:	Poor
PRIORITY CATEGORY:	D (D)
OWNER TYPE:	Religious organisation
LIST ENTRY NUMBER:	1245925

© Historic England

			Contact: John Tiernan 0121 625 6839
	SITE NAME:	Church of St Mark, Broad Street, Stoke-on-Trent	This Commissioners' church was built c1830 and consists of a nave with galleries and a west tower; the chancel was
	DESIGNATION:	Listed Place of Worship grade II	added in 1868. The buttressed tower is tall and remarkably decorative for a building where economy would have been
	CONDITION:	Poor	a primary consideration. The clock stage to the tower is subdivided by blind pointed panels with engaged shafts
	PRIORITY CATEGORY:	A (New entry)	secured by ferrous metal fixings and several of these have
	OWNER TYPE:	Religious organisation	failed and fallen to the ground. Panelled plaster ceilings above the galleries have had emergency holding repairs
	LIST ENTRY NUMBER:	1220134	initiated which are connected to defective roof coverings and parapet gutter linings.
			Contact: John Tiernan 0121 625 6839

site in 2017.

© Historic England

SITE NAME:	Caldon Canal, Stoke-on-Trent		
DESIGNATION:	Conservation Area	NEW ENTRY?:	No
CONDITION:	Very bad	TREND:	Improving
VULNERABILITY:	Medium	CONTACT:	Jane Corfield (LPA) 01782 236680
SITE NAME:	Longton Town Centre, Longton		
DESIGNATION:	Conservation Area	NEW ENTRY ?:	No
CONDITION:	Very bad	TREND:	Improving
VULNERABILITY:	Medium	CONTACT:	Jane Corfield (LPA) 01782 236680
SITE NAME:	Newcastle Street, Middleport		
DESIGNATION:	Conservation Area	NEW ENTRY ?:	No
CONDITION:	Poor	TREND:	No significant change
VULNERABILITY:	High	CONTACT:	Jane Corfield (LPA) 01782 236680
SITE NAME:	Stoke Town, Stoke		
DESIGNATION:	Conservation Area, LB grade II	NEW ENTRY ?:	No
CONDITION:	Very bad	TREND:	No significant change
VULNERABILITY:	Medium	CONTACT:	Jane Corfield (LPA) 01782 236680

PRIORITY CATEGORIES

Immediate risk of further rapid deterioration or loss of fabric; no А

- solution agreed. Immediate risk of further rapid deterioration or loss of fabric; В solution agreed but not yet implemented.
- C Slow decay; no solution agreed.

Slow decay; solution agreed but F not yet implemented.

D

Е

Under repair or in fair to good repair, but no user identified; or under threat of vacancy with no obvious new user (applicable only to buildings capable of beneficial use).

Repair scheme in progress and (where applicable) end use or user identified; or functionally redundant buildings with new use agreed but not yet implemented.

NOTE Last year's priority category is shown in brackets (otherwise, New Entry is noted).

ABBREVIATIONS

- CA
- LB LPA
- Conservation Area Listed Building Local Planning Authority National Park NP
- RPG Registered Park and Garden Scheduled Monument
- SM

UA Unitary Authority WHS World Heritage Site

HERITAGE AT RISK 2017 / WEST MIDLANDS / STOKE-ON-TRENT, CITY OF (UA) / TELFORD AND WREKIN (UA)

SITE NAME:	Trent & Mersey Canal, Stoke-on-Trent		
DESIGNATION:	Conservation Area	NEW ENTRY ?:	No
CONDITION:	Very bad	TREND:	Improving
VULNERABILITY:	Medium	CONTACT:	Jane Corfield (LPA) 01782 236680

TELFORD AND WREKIN	(UA)		
Ø Historic England	SITE NAME:	Site of pumping engine at Muxton Bridge colliery, Lilleshall and Donnington	The monument is situated in Granville Country Park near Telford. The condition of the engine house is deteriorating with loose joints in the brickwork causing bricks to become
	DESIGNATION:	Scheduled Monument	dislodged. Remedial action has been agreed in principle but a timetable for implementation of repairs has not yet been
	CONDITION:	Poor	agreed with Telford and Wrekin Council.
	OCCUPANCY:	Vacant/not in use	
	PRIORITY CATEGORY:	B (B)	
	OWNER TYPE:	Local authority	
	LIST ENTRY NUMBER:	1018468	Contact: Bill Klemperer 0121 625 6847

the second	SITE NAME:	Charlton Castle, Wrockwardine	A medieval moated site which is very overgrown and has
	DESIGNATION:	Scheduled Monument	several uprooted trees damaging the earthworks. There are some elements of standing masonry exposed. The site
	CONDITION:	Very bad	needs an assessment of condition and the development of an appropriate management regime. There is potential to
	OCCUPANCY:	N/A	fund this through an Historic England Management
	PRIORITY CATEGORY:	C (C)	Agreement.
	OWNER TYPE:	Private	
and the second	LIST ENTRY NUMBER:	1019649	Contact: Jez Bretherton 0121 625 6855

© Historic England Archive

	SITE NAME:	Church of St Peter, Church Road, Oakengates	The church of St Peter was designed by Francis Halley of Shifnal and built between 1825 and 1827 to replace a C12
	DESIGNATION:	Listed Place of Worship grade II	chapel which consisted of the present nave and west tower to which the chancel was added in 1903. The church is
	CONDITION:	Poor	constructed in brindle brickwork with stone dressings and has slate covered roofs. Concealed ferrous metal dowels
	PRIORITY CATEGORY:	A (A)	have disrupted the masonry to the tower bell lights which
	OWNER TYPE:	Religious organisation	has resulted in sections of masonry shearing off. The vestry has settled and rotated away from the chancel wall. All of
	LIST ENTRY NUMBER:	1033297	the roofs require re-laying and the rainwater goods overhauling and repairing.

© Historic England



SITE NAME:

DESIGNATION:

© Historic England

SITE NAME:

	Enclosed Iron Age	e farmstead immediately adjacent t	to The Croft, Pave Lane, Chetwynd Aston and Wo	
			Contact: John Tie	ernan 0121 625 6839
SEADEAN S	LIST ENTRY NUMBER:	1030939	2015, with work	due to complete in 2017.
	OWNER TYPE:	Religious organisation		nt for Places of Worship for high level to the crossing tower was awarded in
	PRIORITY CATEGORY:	F (D)	rainwater goods a	and high level stonework. A Heritage
V	CONDITION:	Poor	restoration and re	epair schemes, assorted works are now to address defective tiled roof coverings,

		-		•
I	DESIGNATION:	Scheduled Monument	LIST ENTRY NUMBER:	1020275
	CONDITION:	Unknown	TREND:	Unknown
1	PRINCIPAL VULNERABILITY:	Arable ploughing	NEW ENTRY?:	No
	OWNER TYPE:	Private, multiple owners	CONTACT:	Jez Bretherton 0121 625 6855
		, 1		,

PRIORITY CATEGORIES

- Immediate risk of further rapid deterioration or loss of fabric; no А
- solution agreed. Immediate risk of further rapid deterioration or loss of fabric; В solution agreed but not yet implemented.
- C Slow decay; no solution agreed.
- Slow decay; solution agreed but F not yet implemented. Under repair or in fair to good repair, but no user identified; or under threat of vacancy with no

D

Е

use).

obvious new user (applicable only to buildings capable of beneficial

Church of St Peter,

Listed Place of Worship grade I,

Wrockwardine

CA

Repair scheme in progress and (where applicable) end use or user identified; or functionally redundant buildings with new use agreed but not yet implemented.

NOTE Last year's priority category is shown in brackets (otherwise, New Entry is noted).

Contact: John Tiernan 0121 625 6839

This CI2 cruciform church has a nave and chancel, transepts and a crossing tower with later medieval chapels

added to the north and south sides of the chancel. Much

form of angle buttresses to the tower and by subsequent

altered with prominent structural reinforcement in the

ABBREVIATIONS

- CA
- LB LPA
- Conservation Area Listed Building Local Planning Authority National Park
- NP RPG Registered Park and Garden Scheduled Monument
- SM

UA Unitary Authority WHS World Heritage Site

HERITAGE AT RISK 2017 / WEST MIDLANDS / TELFORD AND WREKIN (UA) / NORTH WARWICKSHIRE

SITE NAME:	Roman camp on Red Hill, Lilleshall and Donnington	n	
DESIGNATION:	Scheduled Monument	LIST ENTRY NUMBER:	1006269
CONDITION:	Unknown	TREND:	Unknown
PRINCIPAL VULNERABILITY:	Development requiring planning permission	NEW ENTRY?:	No
OWNER TYPE:	Private	CONTACT:	Jez Bretherton 0121 625 6855
SITE NAME:	Canal aqueduct over River Tern, Rodington		
DESIGNATION:	Scheduled Monument, LB grade I	LIST ENTRY NUMBER:	1006275
CONDITION:	Extensive significant problems	TREND:	Declining
PRINCIPAL VULNERABILITY:	Collapse	NEW ENTRY?:	No
OWNER TYPE:	Private	CONTACT:	Aimee Henderson 0121 625 6854
SITE NAME:	Uxacona Roman site (See also Shropshire Unitary and Donnington	Authority), Shifnal /	St. Georges and Priorslee / Lilleshall
DESIGNATION:	Scheduled Monument	LIST ENTRY NUMBER:	1006272
CONDITION:	Generally satisfactory but with significant localised problems	TREND:	Stable
PRINCIPAL VULNERABILITY:	Development requiring planning permission	NEW ENTRY ?:	No
OWNER TYPE:	Private, multiple owners	CONTACT:	Alison MacDonald 0121 625 6827
SITE NAME:	Moated site and a fishpond 160 metres and 280 me	etres south of The	Farm, Charlton, Wrockwardine
DESIGNATION:	Scheduled Monument	LIST ENTRY NUMBER:	1019649
CONDITION:	Generally satisfactory but with significant localised problems	TREND:	Declining
PRINCIPAL VULNERABILITY:	Plant growth	NEW ENTRY?:	No
OWNER TYPE:	Mixed, multiple owners	CONTACT:	Jez Bretherton 0121 625 6855

WARWICKSHIRE

NORTH WARWICKSHIRE

	SITE NAME:	Beech House, 19 Market Street, Atherstone	A fine town house in the Queen Anne style dated 1708. The interiors are largely unaltered and most of the original
	DESIGNATION:	Listed Building grade II*, CA	features are intact. The property has been vacant for several years and is slowly decaying. A scheme for the
-,	CONDITION:	Poor	repair and refurbishment of the building has been agreed following discussions between the owner and the Local
	OCCUPANCY:	Vacant/not in use	Planning Authority. It is hoped that works will commence
	PRIORITY CATEGORY:	D (C)	in the second half of 2017.
	OWNER TYPE:	Commercial company	
listoric England	LIST ENTRY NUMBER:	1185175	Contact: Nick Molyneux 0121 625 6857

© Hist



	SITE NAME:	Grendon Bridge, Grendon / Polesworth	Stone bridge, probably C15 constructed in sandstone. Now in poor condition with parts of the parapet missir		
	DESIGNATION:	Scheduled Monument and Listed Building grade II*	condition survey is needed to assess the scale of repairs. Discussions are ongoing with the owners about a possible Historic England Management Agreement.		
	CONDITION:	Poor			
	OCCUPANCY:	N/A			
Service -	PRIORITY CATEGORY:	C (C)			
1	OWNER TYPE:	Private			
	LIST ENTRY NUMBER:	1005756 and 1186247	Contact: Aimee Henderson 0121 625 6854		

© Historic England

- Immediate risk of further rapid deterioration or loss of fabric; no А
- Immediate risk of further rapid deterioration or loss of fabric; solution agreed but not yet В implemented.
- C Slow decay; no solution agreed.

 D Slow decay; solution agreed but F not yet implemented.
 E Under repair or in fair to good repair, but no user identified; or under threat of vacancy with no obvious new user (applicable only to buildings capable of beneficial use) use).

Repair scheme in progress and (where applicable) end use or user identified; or functionally redundant buildings with new use agreed but not yet implemented.

NOTE Last year's priority category is shown in brackets (otherwise, New Entry is noted).

- CA Conservation Area LB Listed Building LPA Local Planning Authon NP National Park RPG Registered Park and 0 SM Scheduled Monumen UA Unitary Authority WHS World Heritage Site Conservation Area Listed Building Local Planning Authority National Park Registered Park and Garden Scheduled Monument

HERITAGE AT RISK 2017 / WEST MIDLANDS / NORTH WARWICKSHIRE

	SITE NAME:	Hartshill Castle, Castle Road, Hartshill	C13 castle ruins. Steady decay of surviving masonry due to erosion, structural problems and vandalism. The owner ha
And the second	DESIGNATION:	Scheduled Monument and Listed Building grade II	set up a trust to look after the castle. Vegetation clearance and emergency repairs were carried out some time ago. Discussions are ongoing with the owner for a condition
ALC: NO	CONDITION:	Poor	survey prior to masonry repairs.
Bernard Bally	OCCUPANCY: PRIORITY CATEGORY:	N/A	
		C (C)	
	OWNER TYPE:	Private	
listoric England	LIST ENTRY NUMBER:	1011197 and 1034748	Contact: Rhodri Evans 0121 625 6886

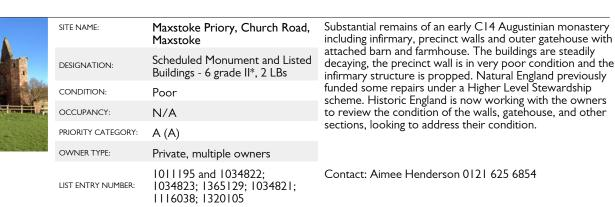


	SITE NAME:	Kingsbury Hall , Kingsbury	A manor house of c1500 with late C16 and C18 rebuilding
	DESIGNATION:	Scheduled Monument and Listed Buildings - I grade II*; I grade II, CA	and early C19 wing. A scheme for the residential conversion of the building has commenced. Final repairs and reuse have yet to be achieved.
	CONDITION:	Very bad	
	OCCUPANCY:	Vacant/not in use	
	PRIORITY CATEGORY:	E (E)	
	OWNER TYPE:	Private	
	LIST ENTRY NUMBER:	1019978 and 1116550; 1034721	Contact: Rhodri Evans 0121 625 6886



© Historic England

© Historic England



	SITE NAME:	Merevale Abbey, a Cistercian monastery, associated water control features and industrial remains, Merevale	Mid C12 Cistercian monastery retaining several visible fragments of major monastic buildings but also earthwork and buried remains which illustrate the development of the monastery. Stonework in the refectory is eroding and
	DESIGNATION:	Scheduled Monument, 6 LBs, part in RPG grade II*	needs addressing through a condition assessment to inform conservation. The Estate is working with Historic England to address the site.
	CONDITION:	Poor	
diame are	OCCUPANCY:	N/A	
© Historic England	PRIORITY CATEGORY:	C (New entry)	
C Filotorie England	OWNER TYPE:	Private	
	LIST ENTRY NUMBER:	1014682	Contact: Aimee Henderson 0121 625 6854

PRIORITY CATEGORIES

Immediate risk of further rapid deterioration or loss of fabric; no А

D

Е

- solution agreed. Immediate risk of further rapid deterioration or loss of fabric; В solution agreed but not yet implemented.
- C Slow decay; no solution agreed.

Slow decay; solution agreed but F not yet implemented.

Under repair or in fair to good repair, but no user identified; or under threat of vacancy with no obvious new user (applicable only to buildings capable of beneficial use).

Repair scheme in progress and (where applicable) end use or user identified; or functionally redundant buildings with new use agreed but not yet implemented.

NOTE Last year's priority category is shown in brackets (otherwise, New Entry is noted).

- CA
- LB LPA
- Conservation Area Listed Building Local Planning Authority National Park NP
- RPG
- Registered Park and Garden Scheduled Monument SM
- UA Unitary Authority WHS World Heritage Site

H

HERITAGE AT RISK 2017 / WEST N	MIDLANDS / NORTH V	ARWICKSHIRE				
	SITE NAME: Stables range north east of Middleton Hall, Middleton		Originally stables and lodging block c1570. Timber framed with brick infill panels. Consists of a four bay main range			
k.	DESIGNATION:	Listed Building grade II*	storey gabled po	ross wing at the north end and a two orch to the left of the centre. Courtyard of		
the second	CONDITION:	CONDITION: Poor		farm buildings to rear. The structure is in need of		
A Long a row man 1	OCCUPANCY:	Vacant/not in use	stabilisation. The building is vacant and a condition surve has been undertaken.			
E the married	PRIORITY CATEGORY:	C (C)				
	OWNER TYPE:	Charity (heritage)				
© Historic England	LIST ENTRY NUMBER:	1365197	Contact: Nick M	lolyneux 0121 625 6857		
	SITE NAME:	Moat, footbridge and gatepiers to Shustoke Hall Farmhouse, Moat House Lane, Shustoke	Homestead moat, footbridge and gate piers c168 late C18 service wing which is in poor condition. Substantial sections of overgrown walls and buttre			
States	DESIGNATION:	Listed Building grade II*		leaning outwards and required rebuilding. rk has been carried out, most recently the		
	CONDITION:	Poor	Estate has rebuilt	t the brick upper parapet to the south arm. en made since 2013 with repointing to the		
	OCCUPANCY:	N/A	moat walls, but f	urther work is needed to remove the site		
HAR / LO	PRIORITY CATEGORY:	A (C)	from the Registe	r.		
	OWNER TYPE:	Private				
© Historic England	LIST ENTRY NUMBER:	1226189	Contact: Aimee	Henderson 0121 625 6854		
80 Tak	SITE NAME:	Alvecote priory and dovecote, Shuttington	The listed and scheduled remains of a C12 Benedictine Monastery; the primary structure on site represents the			
TT THE	DESIGNATION:	Scheduled Monument, 2 LBs		g of the building and has been subject to nd natural deterioration. An associated		
	CONDITION:	Poor	medieval dovecc	ote is also affected by issues with its roof ter penetration. Historic England is		
	OCCUPANCY:	N/A	encouraging the	Local Authority to establish a management		
	PRIORITY CATEGORY:	C (C)		and carry out repairs to the standing riory and dovecote.		
Pages Prin	OWNER TYPE:	Local authority, multiple owners		,		
© Historic England Archive	LIST ENTRY NUMBER:	LIST ENTRY NUMBER: 1020623 Contact: Aimee Henderson 0121 62		Henderson 0121 625 6854		
4	SITE NAME:	Church of St Mary, Sheepy		hurch constructed in two parts with a hancel may date from C12 as an		
	DESIGNATION:	DESIGNATION: Listed Place of Worship grade II*, CA		independent chapel, and then remodelled c1383 when the nave was added. Older parts are built in rubble. Nave and aisles were rebuilt in 1849 in rubble granite, wagon roof		
	CONDITION:	Poor	with moulded br	races and purlins. The octagonal tower was		
	PRIORITY CATEGORY:	F (D)		nal chapel, although of a later period, vas remodelled. The roof, rainwater goods		
	OWNER TYPE:	Religious organisation	and high level ma	asonry are in poor condition. Repair works		
	LIST ENTRY NUMBER:	1365164		itage Lottery Fund Grant for Places of gin in summer 2017.		
© Historic England			Contact: Cristina Gardiner 0121 625 6850			
		nivellase hillsens I have hill				
		nivallate hillfort, Hartshill				
DESIGNATION:	Scheduled Monur		LIST ENTRY NUMBER:	1018855		
CONDITION:	Generally satisfac problems	tory but with significant localised	TREND:	Declining		
PRINCIPAL VULNERABILITY:	Scrub/tree grow	:h	NEW ENTRY?:	No		
OWNER TYPE:	Utility		CONTACT:	Aimee Henderson 0121 625 6854		
SITE NAME:	Roman Camp, M	ancetter				
DESIGNATION:	Scheduled Monur		LIST ENTRY NUMBER:	1005736		
CONDITION:	Unknown		TREND:	Unknown		
PRINCIPAL VULNERABILITY:	Other		NEW ENTRY?:	No		
OWNER TYPE:	Mixed, multiple o	wners	CONTACT:	Aimee Henderson 0121 625 6854		
	•					
PRIORITY CATEGORIES				ABBREVIATIONS		

PRIORITY CATEGORIES

A Immediate risk of further rapid deterioration or loss of fabric; no

B Immediate risk of further rapid deterioration or loss of fabric; solution agreed.
 C Slow decay; no solution agreed.

D Slow decay; solution agreed but F not yet implemented.
 E Under repair or in fair to good repair, but no user lacentified; or under threat of vacancy with no obvious new user (applicable only to buildings capable of beneficial use)

use).

Repair scheme in progress and (where applicable) end use or user identified; or functionally redundant buildings with new use agreed but not yet implemented.

NOTE Last year's priority category is shown in brackets (otherwise, New Entry is noted).

ABBREVIATIONS

CA Conservation Area LB Listed Building LPA Local Planning Authon NP National Park RPG Registered Park and 0 SM Scheduled Monumen UA Unitary Authority WHS World Heritage Site

- Conservation Area Listed Building Local Planning Authority National Park Registered Park and Garden Scheduled Monument

HERITAGE AT RISK 2017 / WEST MIDLANDS / NORTH WARWICKSHIRE / NUNEATON AND BEDWORTH / RUGBY

SITE NAME:	Manduessedum Roman villa and settlement with as	ociated industrial	complex, Mancetter / Witherley
DESIGNATION:	Scheduled Monument	LIST ENTRY NUMBER:	1017585
CONDITION:	Generally satisfactory but with significant localised problems	TREND:	Improving
PRINCIPAL VULNERABILITY:	Scrub/tree growth	NEW ENTRY?:	No
OWNER TYPE:	Private	CONTACT:	Aimee Henderson 0121 625 6854
SITE NAME:	Merevale Abbey, a Cistercian monastery, associated	l water control fea	tures and industrial remains, Merevale
DESIGNATION:	Scheduled Monument, 6 LBs, part in RPG grade II*	LIST ENTRY NUMBER:	1014682
CONDITION:	Generally unsatisfactory with major localised problems	TREND:	Declining
PRINCIPAL VULNERABILITY:	Deterioration - in need of management	NEW ENTRY?:	No
OWNER TYPE:	Mixed, multiple owners	CONTACT:	Aimee Henderson 0121 625 6854
SITE NAME:	Alvecote priory and dovecote, Shuttington		
DESIGNATION:	Scheduled Monument, 2 LBs	LIST ENTRY NUMBER:	1020623
CONDITION:	Generally satisfactory but with significant localised problems	TREND:	Stable
PRINCIPAL VULNERABILITY:	Scrub/tree growth	NEW ENTRY?:	No
OWNER TYPE:	Local authority	CONTACT:	Aimee Henderson 0121 625 6854

NUNEATON AND BEDWORTH



SITE NAME:	Park Farmhouse, Arbury Park, Nuneaton	Late C15 farmhouse with C16 and C17 alterations, to the north west of Arbury Park. Following a building survey,
DESIGNATION:	Listed Building grade II*	works were carried out to support and protect the structure while schemes and options for future use were
CONDITION:	Very bad	considered and discussed by the Estate with Historic England. Temporary measures have subsequently begun to
OCCUPANCY:	Vacant/not in use	fail and the Estate is now looking to undertake further
PRIORITY CATEGORY:	A (A)	urgent action to protect the building, particularly its vulnerable timber frame, from further deterioration.
OWNER TYPE:	Private	
LIST ENTRY NUMBER:	1365048	Contact: Aimee Henderson 0121 625 6854

© Historic England



SITE NAME:	The Tea House, Arbury Park, Nuneaton	Mid C18 summerhouse located c500 metres east of Arbury Hall. The Tea House is situate
DESIGNATION:	Listed Building grade II*, RPG grade II*	north east shore of a small lake on the easter C18 park. The roof has collapsed and it is in state of repair and continues to deteriorate.
CONDITION:	Very bad	needed urgently to halt decay and save what building. There are currently no plans to repa
OCCUPANCY:	Vacant/not in use	structure.
PRIORITY CATEGORY:	A (A)	
OWNER TYPE:	Private	
LIST ENTRY NUMBER:	1299615	Contact: Aimee Henderson 0121 625 6854

1id C18 summerhouse located c500 metres east north ast of Arbury Hall. The Tea House is situated on the orth east shore of a small lake on the eastern edge of the CI8 park. The roof has collapsed and it is in a very bad tate of repair and continues to deteriorate. Action is eeded urgently to halt decay and save what is left of the uilding. There are currently no plans to repair the tructure.

© Historic England

RUGBY

SITE NAME:	Brandon Castle, Brandon and Bretford		
DESIGNATION:	Scheduled Monument, CA	LIST ENTRY NUMBER:	1011371
CONDITION:	Generally unsatisfactory with major localised problems	TREND:	Declining
PRINCIPAL VULNERABILITY:	Scrub/tree growth	NEW ENTRY ?:	No
OWNER TYPE:	Commercial company	CONTACT:	Aimee Henderson 0121 625 6854

PRIORITY CATEGORIES

Immediate risk of further rapid deterioration or loss of fabric; no А

D

Е

use).

- solution agreed. Immediate risk of further rapid deterioration or loss of fabric; в solution agreed but not yet implemented.
- C Slow decay; no solution agreed.

Slow decay; solution agreed but F not yet implemented.

Under repair or in fair to good repair, but no user identified; or under threat of vacancy with no obvious new user (applicable only to buildings capable of beneficial

Repair scheme in progress and (where applicable) end use or user identified; or functionally redundant buildings with new use agreed but not yet implemented.

NOTE Last year's priority category is shown in brackets (otherwise, New Entry is noted).

ABBREVIATIONS

CA

- LB LPA
- Conservation Area Listed Building Local Planning Authority National Park
- NP RPG
- Registered Park and Garden Scheduled Monument SM
- UA Unitary Authority WHS World Heritage Site

HERITAGE AT RISK 2017 / WEST MIDLANDS / RUGBY

SITE NAME:	Barrow cemetery 400 metres north east of Bret	tord, Brandon and Br	ettord / King's Newnham
DESIGNATION:	Scheduled Monument	LIST ENTRY NUMBER:	1005722
CONDITION:	Unknown	TREND:	Unknown
PRINCIPAL VULNERABILITY:	Arable ploughing	NEW ENTRY?:	No
OWNER TYPE:	Private, multiple owners	CONTACT:	Aimee Henderson 0121 625 6854
ITE NAME:	Prehistoric pit alignment and associated features Farm, Church Lawford / Thurlaston	on Lawford Heath, a	djacent to the northernmost Blue Bo
DESIGNATION:	Scheduled Monument	LIST ENTRY NUMBER:	1020937
CONDITION:	Unknown	TREND:	Unknown
PRINCIPAL VULNERABILITY:	Arable ploughing	NEW ENTRY?:	No
OWNER TYPE:	Private	CONTACT:	Aimee Henderson 0121 625 6854
ITE NAME:	Bowl barrow 470 metres south west of Coton H	louse, Churchover	
DESIGNATION:	Scheduled Monument	LIST ENTRY NUMBER:	1016883
CONDITION:	Generally unsatisfactory with major localised problems	TREND:	Declining
PRINCIPAL VULNERABILITY:	Deterioration - in need of management	NEW ENTRY?:	No
OWNER TYPE:	Private	CONTACT:	Aimee Henderson 0121 625 6854
SITE NAME:	Tripontium Roman Station, Churchover		
DESIGNATION:	Scheduled Monument	LIST ENTRY NUMBER:	1005759
CONDITION:	Unknown	TREND:	Declining
PRINCIPAL VULNERABILITY:	Metal detecting - unlicensed	NEW ENTRY?:	No
OWNER TYPE:	Commercial company, multiple owners	owners CONTACT: Aimee Hender	
SITE NAME:	Prehistoric circular earthworks, King's Newnhan	ı	
DESIGNATION:	Scheduled Monument	LIST ENTRY NUMBER:	1005717
CONDITION:	Unknown	TREND:	Unknown
PRINCIPAL VULNERABILITY:	Arable ploughing	NEW ENTRY?:	No
OWNER TYPE:	Private	CONTACT:	Aimee Henderson 0121 625 6854
ITE NAME:	Bowl barrow on Lammas Hill, Wolston		
DESIGNATION:	Scheduled Monument	LIST ENTRY NUMBER:	1016885
CONDITION:	Generally unsatisfactory with major localised problems	TREND:	Declining
PRINCIPAL VULNERABILITY:	Arable clipping	NEW ENTRY?:	No
OWNER TYPE:	Private	CONTACT:	Aimee Henderson 0121 625 6854
ITE NAME:	Bowl barrow 490 metres north west of Abbey F	arm, Wolvey	
DESIGNATION:	Scheduled Monument	LIST ENTRY NUMBER:	1016845
CONDITION:	Unknown	TREND:	Unknown
PRINCIPAL VULNERABILITY:	Arable ploughing	NEW ENTRY?:	No
OWNER TYPE:	Private	CONTACT:	Aimee Henderson 0121 625 6854
SITE NAME:	Bowl barrow 900 metres north of Copston Farn	n, Wolvey	
DESIGNATION:	Scheduled Monument	LIST ENTRY NUMBER:	1016846
CONDITION:	Unknown	TREND:	Unknown
PRINCIPAL VULNERABILITY:	Arable ploughing	NEW ENTRY?:	No
OWNER TYPE:	Private	CONTACT:	Aimee Henderson 0121 625 6854

A Immediate risk of further rapid deterioration or loss of fabric; no solution agreed.
 B Immediate risk of further rapid deterioration or loss of fabric; solution agreed but not yet implemented.
 C Slow decay; no solution agreed.

D Slow decay; solution agreed but F not yet implemented.
 E Under repair or in fair to good repair, but no user identified; or under threat of vacancy with no obvious new user (applicable only to buildings capable of beneficial use)

use).

Repair scheme in progress and (where applicable) end use or user identified; or functionally redundant buildings with new use agreed but not yet implemented.

NOTE Last year's priority category is shown in brackets (otherwise, New Entry is noted).

CA Conservation Area LB Listed Building LPA Local Planning Author NP National Park RPG Registered Park and 0 SM Scheduled Monumen UA Unitary Authority WHS World Heritage Site

Conservation Area Listed Building Local Planning Authority National Park Registered Park and Garden Scheduled Monument

HERITAGE AT RISK 2017 / WEST MIDLANDS / RUGBY / STRATFORD-ON-AVON

	SITE NAME:	Ryton House, Ryton-on- Dunsmore	Small Regency landscape surrounding the shell of a grade II listed Regency villa. Late C20 extensions to the villa extend
	DESIGNATION:	Registered Park and Garden grade II, LB grade II	over the gardens. Longstanding lack of regular maintenance has left the boundary belt, historic drive, shrubberies and lakes in poor condition. The setting is compromised by
	CONDITION:	Generally unsatisfactory with major localised problems	roads and residential development. Its future is uncertain
	VULNERABILITY:	High	
The second second	TREND:	Declining	
c England	NEW ENTRY ?:	No	
	OWNER TYPE:	Mixed, multiple owners	
	LIST ENTRY NUMBER:	1001343	Contact: Kim Auston 0117 975 0696

STRATFORD-ON-AVO



N			
S	SITE NAME:	St Nicholas' Church, Ettington Park, Ettington	The ruined chapel of St Nicholas is the family mausoleum of the Shirley family. It has suffered from natural erosion
diam.	DESIGNATION:	Scheduled Monument, LB grade I	and other threats including birds nesting in the tower, structural decay of standing masonry and other issues associated with rainwater goods and cementitious repair
	CONDITION:	Poor	The owners are in discussions with Historic England about repairs and management options.
	OCCUPANCY:	N/A	
	PRIORITY CATEGORY:	C (D)	
	OWNER TYPE:	Private	
	LIST ENTRY NUMBER:	1005744	Contact: Aimee Henderson 0121 625 6854

© Historic England

© Historic



Former toll house built in 1814 on the C15 Clopton Bridge SITE NAME Toll House, Clopton Bridge, in the centre of Stratford-upon-Avon. The building had not Stratford-upon-Avon been used for many years, with roof and stonework in DESIGNATION: Listed Building grade I, SM poor condition. In 2015 Stratford Historic Buildings Trust was awarded grant aid by Historic England and the CONDITION: Poor Heritage Lottery Fund for repairs and conversion to office OCCUPANCY: Vacant/not in use use. The works are due to be completed in September 2017. PRIORITY CATEGORY: F (D) OWNER TYPE: Local authority LIST ENTRY NUMBER: 1204167 Contact: Cristina Gardiner 0121 625 6850

© Historic England



Exceptionally fine Nonconformist estate chapel of 1877 by SITE NAME: Umberslade Baptist Chapel, George Ingall for GF Muntz of Umberslade Park. The Spring Lane, Tanworth-in-Arden chapel has not been used as a place of worship for many DESIGNATION: Listed Building grade II* years and has been acquired by the Historic Chapels Trust. Roof repairs have been carried out and the building is CONDITION: Fair drying out, a condition survey has been completed and a OCCUPANCY. Vacant/not in use management plan with options for use is planned. PRIORITY CATEGORY: F (F) OWNER TYPE: Charity (heritage) LIST ENTRY NUMBER: 1382428 Contact: Steven McLeish 0121 625 6884

© Historic England



	SITE NAME:	Roman Catholic Church of St Peter Paul and Elizabeth, Coughton	In 1851-3 the Throckmorton family built a substantial church and presbytery on the edge of their estate, from designs by Charles Hansom. The Throckmorton family has
	DESIGNATION:	Listed Place of Worship grade II*	been at Coughton Court since C15, and the house was a Catholic recusant centre from the 1570s. The terracotta
and and	CONDITION:	Poor tiled roof appears to be a	tiled roof appears to be at the end of its life with several tiles dislodged and damp showing internally. Poor
	PRIORITY CATEGORY:	C (A)	cementitious repairs, some recent, may further erode and
	OWNER TYPE:	Religious organisation	damage the limestone. Historic England has met with the owner who is keen to rectify the situation.
1.1	LIST ENTRY NUMBER:	1355381	Contact: Cristina Gardiner 0121 625 6850

© Historic England

PRIORITY CATEGORIES

Immediate risk of further rapid deterioration or loss of fabric; no А

D

Е

- solution agreed. Immediate risk of further rapid В deterioration or loss of fabric; solution agreed but not yet implemented.
- С Slow decay; no solution agreed.
- Slow decay; solution agreed but F not yet implemented.
- Under repair or in fair to good repair, but no user identified; or under threat of vacancy with no obvious new user (applicable only to buildings capable of beneficial use)

Repair scheme in progress and (where applicable) end use or user identified; or functionally redundant buildings with new use agreed but not yet implemented.

NOTE Last year's priority category is shown in brackets (otherwise, New Entry is noted).

- Conservation Area Listed Building CA
- LB I PA
- Local Planning Authority National Park NP
- RPG
- Registered Park and Garden Scheduled Monument SM
- UA Unitary Authority WHS World Heritage Site

HERITAGE AT RISK 2017 / WEST MIDLANDS / STRATFORD-ON-AVON

	SITE NAME:	Church of St Botolph, Church Lane, Farnborough	The church is set close to Farnborough Hall. It is in poor condition; the roof shows slipped slates, the gutters have
	DESIGNATION:	Listed Place of Worship grade II*	vegetation growing in them and some have become detached. Stonework at high level is also in bad condition.
	CONDITION:	Poor	
	PRIORITY CATEGORY:	C (C)	
	OWNER TYPE:	Religious organisation	
	LIST ENTRY NUMBER:	1299775	Contact: Cristina Gardiner 0121 625 6850

© Historic England



	SITE NAME:	Church of St Giles, Church Lane, Gaydon	Small ironstone ashlar church with moulded cornices, designed by Squirrill of Learnington and dating from 1852.
	DESIGNATION:	Listed Place of Worship grade II	The church is modest in size but in poor condition externally due to the friability of the Horton Stone. Some
	CONDITION:	Poor	parts of the church appear in poor structural condition especially on the east gable. There are large cracks in the
	PRIORITY CATEGORY:	A (A)	masonry and the one on the south west corner is
	OWNER TYPE:	Religious organisation	particularly bad. The gutters are also in bad condition.
	LIST ENTRY NUMBER:	84784	Contact: Cristina Gardiner 0121 625 6850

© Historic England

	SITE NAME:	Church of St Peter, Warwick Road, Kineton	The prominently located Church of St Peter, Kineton dates from the CI3, with alterations from the CI4, CI5 and
	DESIGNATION:	Listed Place of Worship grade II*	C18. It was remodelled and repaired in 1873-89 but the soft local iron stone has not lasted well. A Heritage Lottery
	CONDITION:	Poor	Fund and Historic England Repair Grant for Places of Worship awarded in 2012 has repaired the high level and tower's stonework which was extremely poor. Further
	PRIORITY CATEGORY:	F (F)	
	OWNER TYPE:	Religious organisation	repairs are needed to poor stonework on the nave's elevations and to rainwater items.
	LIST ENTRY NUMBER:	1381924	Contact: Cristina Gardiner 0121 625 6850

© Historic England

	SITE NAME:	Church of St Peter, Tysoe Road, Radway	Small parish church built in 1866 to replace a medieval church which was located in a different part of the village of
	DESIGNATION:	Listed Place of Worship grade II	Radway, at the base of the Edge Hill battlefield site. The church was built in Gothic Revival style and has a three bay
	CONDITION:	Poor	chancel, nave and aisles. It is built in local Hornton ironstone and regularly coursed with terracotta plain tiled roofs. The tower has four stages with string courses, a moulded cornice and a broach spire. The roof, which is st original, is in very poor condition because of poor detailin
	PRIORITY CATEGORY:	C (C)	
	OWNER TYPE:	Religious organisation	
	LIST ENTRY NUMBER:	1184627	despite maintenance. The condition of the rainwater goods is poor.
			13 poor.
ngland			Contact: Cristina Gardiner 0121 625 6850

© Historic Eng



SITE NAME:	Church of St Michael, Church Hill, Warmington	This church dates from the late C12 with additions in the C13 and a mid C14 north aisle, chancel, vestry and west
DESIGNATION:	Listed Place of Worship grade I	tower. The church was restored in 1850 and 1876 by Sir GG Scott. It is constructed in coursed local ironstone with
CONDITION:	Poor	ashlar stone tower, spire and dressing with a terracotta tiles roof. The roof to the nave is in extremely poor
PRIORITY CATEGORY:	A (A)	condition and a large number of tiles have slipped. Water
OWNER TYPE:	Religious organisation	leaking into the interior is affecting the supporting timber structure. The gutters and flashings are also in poor
LIST ENTRY NUMBER:	1355583	condition.

Contact: Cristina Gardiner 0121 625 6850

© Historic England

PRIORITY CATEGORIES

- Immediate risk of further rapid deterioration or loss of fabric; no А
- Immediate risk of further rapid deterioration or loss of fabric; solution agreed but not yet В implemented.
- C Slow decay; no solution agreed.

 D Slow decay; solution agreed but F not yet implemented.
 E Under repair or in fair to good repair, but no user identified; or under threat of vacancy with no obvious new user (applicable only to buildings capable of beneficial use) use).

Repair scheme in progress and (where applicable) end use or user identified; or functionally redundant buildings with new use agreed but not yet implemented.

NOTE Last year's priority category is shown in brackets (otherwise, New Entry is noted).

- CA Conservation Area LB Listed Building LPA Local Planning Authon NP National Park RPG Registered Park and 0 SM Scheduled Monumen UA Unitary Authority WHS World Heritage Site
 - Conservation Area Listed Building Local Planning Authority National Park Registered Park and Garden Scheduled Monument

HERITAGE AT RISK 2017 / WEST MIDLANDS / STRATFORD-ON-AVON

	SITE NAME:	Church of St Peter, Wormleighton	This church has C12 and C13 origins, although the aisles were largely rebuilt in the C14 together with the chancel.
	DESIGNATION:	Listed Place of Worship grade I	The east and south walls were rebuilt in the CI8. Constructed in squared rubble and coursed ironstone with
	CONDITION:	Poor	slate roofs. The tower and north and south aisle roofs are in very poor condition and drainage from the tower is
	PRIORITY CATEGORY:	F (D)	inadequate and unsightly. The church was awarded a
All and a second	OWNER TYPE:	Religious organisation	Heritage Lottery Fund Grant for Places of Worship in 2014. Repairs started in 2016 and are to be completed in
	LIST ENTRY NUMBER:	1299347	2017.
den d			Contact: Cristina Gardiner 0121 625 6850

© Historic England

SITE NAME:	Oversley Castle, Alcester		
DESIGNATION:	Scheduled Monument	LIST ENTRY NUMBER:	1005750
CONDITION:	Unknown	TREND:	Unknown
PRINCIPAL VULNERABILITY:	Arable ploughing	NEW ENTRY?:	No
OWNER TYPE:	Commercial company	CONTACT:	Aimee Henderson 0121 625 6854
SITE NAME:	Castle Hill Motte, Brailes		
DESIGNATION:	Scheduled Monument	LIST ENTRY NUMBER:	1018858
CONDITION:	Generally satisfactory but with significant localised problems	TREND:	Declining
PRINCIPAL VULNERABILITY:	Stock erosion - extensive	NEW ENTRY?:	No
OWNER TYPE:	Commercial company	CONTACT:	Jez Bretherton 0121 625 6855
SITE NAME:	Double ditched enclosure east of Thornton Farm,	Ettington	
DESIGNATION:	Scheduled Monument	LIST ENTRY NUMBER:	1002990
CONDITION:	Unknown	TREND:	Unknown
PRINCIPAL VULNERABILITY:	Arable ploughing	NEW ENTRY?:	No
OWNER TYPE:	Private	CONTACT:	Aimee Henderson 0121 625 6854
SITE NAME:	Enclosures north of Old Pasture Farm, Hampton L	ucy	
DESIGNATION:	Scheduled Monument	LIST ENTRY NUMBER:	1005714
CONDITION:	Unknown	TREND:	Unknown
PRINCIPAL VULNERABILITY:	Arable ploughing	NEW ENTRY?:	No
OWNER TYPE:	Private	CONTACT:	Aimee Henderson 0121 625 6854
SITE NAME:	Site of building and enclosure 460 metres east of H	latton Rock Farm, I	Hampton Lucy
DESIGNATION:	Scheduled Monument	LIST ENTRY NUMBER:	1005741
CONDITION:	Unknown	TREND:	Unknown
PRINCIPAL VULNERABILITY:	Arable ploughing	NEW ENTRY?:	No
OWNER TYPE:	Commercial company, multiple owners	CONTACT:	Aimee Henderson 0121 625 6854
SITE NAME:	Medieval settlement remains at Hodnell Manor, He	odnell and Wills Pas	stures
DESIGNATION:	Scheduled Monument	LIST ENTRY NUMBER:	1020421
CONDITION:	Generally satisfactory but with minor localised problems	TREND:	Improving
PRINCIPAL VULNERABILITY:	Gardening	NEW ENTRY?:	No
OWNER TYPE:	Private	CONTACT:	Aimee Henderson 0121 625 6854

PRIORITY CATEGORIES

А

- В
- implemented. C Slow decay; no solution agreed.

Immediate risk of further rapid deterioration or loss of fabric; no solution agreed. Immediate risk of further rapid deterioration or loss of fabric; solution agreed but not yet implemented. Slow decay; solution agreed but F Under repair or in fair to good repair, but no user identified; or under threat of vacancy with no obvious new user (applicable only to buildings capable of beneficial user. use).

Repair scheme in progress and (where applicable) end use or user identified; or functionally redundant buildings with new use agreed but not yet implemented.

NOTE Last year's priority category is shown in brackets (otherwise, New Entry is noted).

- CA Conservation Area LB Listed Building LPA Local Planning Authon NP National Park RPG Registered Park and 0 SM Scheduled Monumen UA Unitary Authority WHS World Heritage Site

 - Conservation Area Listed Building Local Planning Authority National Park Registered Park and Garden Scheduled Monument

HERITAGE AT RISK 2017 / WEST MIDLANDS / STRATFORD-ON-AVON / WARWICK

SITE NAME:	Rectangular Earthwork on Nebsworth, Ilmingtor	ı	
DESIGNATION:	Scheduled Monument	LIST ENTRY NUMBER:	1005734
CONDITION:	Generally unsatisfactory with major localised problems	TREND:	Declining
PRINCIPAL VULNERABILITY:	Animal burrowing - Rabbit - extensive	NEW ENTRY?:	No
OWNER TYPE:	Private	CONTACT:	Aimee Henderson 0121 625 6854
SITE NAME:	Multivallate hillfort on Meon Hill, Quinton		
DESIGNATION:	Scheduled Monument	LIST ENTRY NUMBER:	1011372
CONDITION:	Unknown	TREND:	Unknown
PRINCIPAL VULNERABILITY:	Arable ploughing	NEW ENTRY?:	No
OWNER TYPE:	Mixed, multiple owners	CONTACT:	Jez Bretherton 0121 625 6855
SITE NAME:	Enclosures 1200 metres north of Salford Priors,	Salford Priors	
DESIGNATION:	Scheduled Monument	LIST ENTRY NUMBER:	1005721
CONDITION:	Unknown	TREND:	Unknown
PRINCIPAL VULNERABILITY:	Arable ploughing	NEW ENTRY ?:	No
OWNER TYPE:	Private	CONTACT:	Aimee Henderson 0121 625 6854
SITE NAME:	Enclosures 550 metres east of King's Mead, Wel	lesbourne	
DESIGNATION:	Scheduled Monument	LIST ENTRY NUMBER:	1005716
CONDITION:	Unknown	TREND:	Unknown
PRINCIPAL VULNERABILITY:	Other	NEW ENTRY?:	No
OWNER TYPE:	Mixed, multiple owners	CONTACT:	Aimee Henderson 0121 625 6854
SITE NAME:	Lower Shuckburgh		
DESIGNATION:	Conservation Area	NEW ENTRY?:	No
CONDITION:	Poor	TREND:	No significant change
VULNERABILITY:	High	CONTACT:	Clare Eynon (LPA) 01789 260326
SITE NAME:	Southam		
DESIGNATION:	Conservation Area	NEW ENTRY?:	No
CONDITION:	Poor	TREND:	Deteriorating
VULNERABILITY:	High	CONTACT:	Clare Eynon (LPA) 01789 260326

WARWICK



Hunningham Bridge, Hunningham / Weston under Wetherley DESIGNATION: Scheduled Monument, 2 LBs CONDITION: Good OCCUPANCY: N/A PRIORITY CATEGORY: F (F) OWNER TYPE: Local authority 1005770 LIST ENTRY NUMBER:

Hunningham Bridge is a mid C17 structure of sandstone ashlar spanning the river Leam and is currently in use as a public highway. The structure has now had extensive repairs following two incidents in 2015 which resulted in two demolished sections of the parapet. Unfortunately the bridge has been hit again since these repairs were completed. The bridge remains at risk until traffic management systems can be reviewed and installed at the site to protect the bridge from further incidents.

Contact: Aimee Henderson 0121 625 6854

PRIORITY CATEGORIES

- Immediate risk of further rapid deterioration or loss of fabric; no А
- solution agreed. Immediate risk of further rapid deterioration or loss of fabric; В solution agreed but not yet implemented.
- C Slow decay; no solution agreed.
- Slow decay; solution agreed but F not yet implemented.

D

Е

SITE NAME:

Under repair or in fair to good repair, but no user identified; or under threat of vacancy with no obvious new user (applicable only to buildings capable of beneficial use).

Repair scheme in progress and (where applicable) end use or user identified; or functionally redundant buildings with new use agreed but not yet implemented.

NOTE Last year's priority category is shown in brackets (otherwise, New Entry is noted).

- CA
- LB LPA
- Conservation Area Listed Building Local Planning Authority National Park
- NP RPG Registered Park and Garden Scheduled Monument
- SM
- UA WHS
 - Unitary Authority World Heritage Site

HERITAGE AT RISK 2017	/ WEST MIDLANDS / WARWICK
TILINITAGE AT NOR 2017	

HERITAGE AT RISK 2017 / WEST I	MIDLANDS / WARWICH	<	
a de la compañía de l	SITE NAME:	Remains of Old Castle Bridge, Mill Street, Warwick	Late medieval bridge. Ownership of the remains is split three ways. Earlier proposals for stabilisation were very
A A A BEAR	DESIGNATION:	Scheduled Monument and Listed Building grade II*, RPG grade I	costly and beyond available resources. It has been proposed that ownership should be transferred to a trust who would co-ordinate restoration and funding package
COLOR BOR	CONDITION:	Very bad	but this has not progressed. A fresh survey of condition and repair costs has been suggested to move things
	OCCUPANCY:	N/A	forward.
A REAL PROPERTY.	PRIORITY CATEGORY:	C (C)	
	OWNER TYPE:	Mixed, multiple owners	
© Historic England Archive	LIST ENTRY NUMBER:	1005772 and 1035499	Contact: Aimee Henderson 0121 625 6854
	SITE NAME:	Masters House, Warwick	The Leper Hospital of St Michael was founded in the C12.
	DESIGNATION:	Listed Building grade II*, SM	The Master's House survives and is a timber framed building of C15 date built upon C12 foundations. The
A	CONDITION:	Very bad	timber frame and roof are in very poor condition and there are general structural problems throughout the building
	OCCUPANCY:	Vacant/not in use	which has been propped to prevent collapse and covered
	PRIORITY CATEGORY:	A (A)	in tarpaulins. Following the compilation of a repairs specification and cost plan to inform decision making, a
	OWNER TYPE:	Private	viability appraisal by the West Midlands Building Preservation Trust to develop the Master's House and
	LIST ENTRY NUMBER:	1364850	surrounding site for social housing is now underway.
Historic England Archive			Contact: John Tiernan 0121 625 6839
	SITE NAME:	Church of St Mary including Beauchamp Chapel, Warwick	St. Mary's is a Grade I parish church which was founded as Collegiate Church in 1123. The nave, aisles, transept and
	DESIGNATION:	Listed Place of Worship grade I	tower were rebuilt by Sir W Wilson after the great fire of 1694, although the chancel, dating from the C14 remained
igin h	CONDITION:	Poor	The Beauchamp Chapel, built in 1442-63, also escaped the fire and is an excellent example of Perpendicular design.
ELLE AND A	PRIORITY CATEGORY:	D (New entry)	The Church has remarkable stained glass windows, fan
	OWNER TYPE:	Religious organisation	vaulted ceilings and stone carvings. St Mary has undergone much repair in recent years but the stonework is soft
	LIST ENTRY NUMBER:	1035500	Arden stone and the tower requires urgent repair as it suffers from falling masonry.
D Historic England			Contact: Cristina Gardiner 0121 625 6850
	SITE NAME:	Church of St Michael, Rugby Road, Weston under Wetherley	Parish church in red sandstone ashlar situated in an elevated position with evidence of a C12 church in the north and south walls of the chancel. The red sandstone
	DESIGNATION:	Listed Place of Worship grade I	stonework is in extremely poor condition at all levels with delamination, open joints and hollow sections, erosion,
	CONDITION:	Poor	cracking and inappropriate repairs. Some structural cracks
	PRIORITY CATEGORY:	A (A)	are present. Deformation on the south elevation appears stable.
	OWNER TYPE:	Religious organisation	
	LIST ENTRY NUMBER:	1325524	Contact: Cristina Gardiner 0121 625 6850
) Historic England			

SITE NAME: Roman settlement at Glasshouse Wood, Ashow / Kenilworth LIST ENTRY NUMBER: DESIGNATION: Scheduled Monument, part in RPG grade II* 1005723 Generally unsatisfactory with major localised CONDITION: TREND: Declining problems PRINCIPAL VULNERABILITY: NEW ENTRY ?: No Digging CONTACT: OWNER TYPE: Mixed, multiple owners Aimee Henderson 0121 625 6854 SITE NAME: Circular ditches enclosures south west of Wiggerland Wood Farm, Bishop's Tachbrook DESIGNATION: LIST ENTRY NUMBER: 1003740 Scheduled Monument CONDITION: Unknown TREND: Unknown PRINCIPAL VULNERABILITY: NEW ENTRY ?: No Arable ploughing OWNER TYPE: CONTACT: Aimee Henderson 0121 625 6854 Private

PRIORITY CATEGORIES

Immediate risk of further rapid deterioration or loss of fabric; no А

solution agreed. Immediate risk of further rapid deterioration or loss of fabric; В solution agreed but not yet implemented.

C Slow decay; no solution agreed.

Slow decay; solution agreed but F not yet implemented.

D

Е

Under repair or in fair to good repair, but no user identified; or under threat of vacancy with no obvious new user (applicable only to buildings capable of beneficial use).

Repair scheme in progress and (where applicable) end use or user identified; or functionally redundant buildings with new use agreed but not yet implemented.

NOTE Last year's priority category is shown in brackets (otherwise, New Entry is noted).

ABBREVIATIONS

CA

- LB LPA
- Conservation Area Listed Building Local Planning Authority National Park
- NP RPG
- Registered Park and Garden Scheduled Monument SM

UA Unitary Authority WHS World Heritage Site

HERITAGE AT RISK 2017 / WEST MIDLANDS / WARWICK

HERITAGE AT RISK 2017 / WES		CK		
SITE NAME:	Guy's Cave her	mitage and other rock cut chamber	rs at Guy's Cliffe, Le	eek Wootton and Guy's Cliffe
DESIGNATION:	Scheduled Mon	ument, LB grade II*, RPG grade II	LIST ENTRY NUMBER:	1019129
CONDITION:	Generally unsat problems	isfactory with major localised	TREND:	Declining
PRINCIPAL VULNERABILITY:	Deterioration -	in need of management	NEW ENTRY?:	No
OWNER TYPE:	Religious organi	sation	CONTACT:	Neil Rimmington 0121 625 6856
SITE NAME:		k pale, dam, two watermill sites, bri potton and Guy's Cliffe	dge and hollow way	v 200 metres north east of Goodrest
DESIGNATION:	Scheduled Mon	ument	LIST ENTRY NUMBER:	1013159
CONDITION:	Generally satisfa problems	actory but with significant localised	TREND:	Declining
PRINCIPAL VULNERABILITY:	Stock erosion -	extensive	NEW ENTRY?:	No
OWNER TYPE:	Private		CONTACT:	Aimee Henderson 0121 625 6854
SITE NAME:	Enclosures 410	metres north east of Sherbourne p	arish church, Shert	oourne
DESIGNATION:	Scheduled Mon	ument	LIST ENTRY NUMBER:	1005711
CONDITION:	Unknown		TREND:	Unknown
PRINCIPAL VULNERABILITY:	Arable ploughin	g	NEW ENTRY?:	No
OWNER TYPE:	Private		CONTACT:	Aimee Henderson 0121 625 6854
SITE NAME:	Warwick Castle	e (uninhabited parts), Warwick		
DESIGNATION:	Scheduled Mon	ument, RPG grade I	LIST ENTRY NUMBER:	1005757
CONDITION:	Generally unsat problems	isfactory with major localised	TREND:	Declining
PRINCIPAL VULNERABILITY:	Visitor erosion	- moderate	NEW ENTRY?:	No
OWNER TYPE:	Local authority		CONTACT:	Neil Rimmington 0121 625 6856
SITE NAME:	Enclosures and	drove road 90 metres south of Ma	nor House Farm, V	Vasperton
DESIGNATION:	Scheduled Mon	ument	LIST ENTRY NUMBER:	1005712
CONDITION:	Unknown		TREND:	Unknown
PRINCIPAL VULNERABILITY:	Arable ploughin	g	NEW ENTRY?:	No
OWNER TYPE:	Mixed, multiple	owners	CONTACT:	Aimee Henderson 0121 625 6854
	SITE NAME:	Stoneleigh Abbey, Stoneleigh / Ashow	deer park and w	hase landscape, incorporating mediev ork by Repton, Nesfield and Percy Ca
	DESIGNATION:	Registered Park and Garden grade II*, 30 LBs, 2 SMs, part in	enclaves built wi	a golf course. Business park and reside thin historic landscape. Impressive estoration of cascades, bridges and oth

© Historic England

SITE NAME:	Stoneleigh Abbey, Stoneleigh / Ashow	Complex multi-phase landscape, incorporating medieval deer park and work by Repton, Nesfield and Percy Cane.
DESIGNATION:	Registered Park and Garden grade II*, 30 LBs, 2 SMs, part in CA	Deer park now a golf course. Business park and residential enclaves built within historic landscape. Impressive programme of restoration of cascades, bridges and other water features through Natural England's Environmental
CONDITION:	Generally satisfactory but with significant localised problems	Stewardship scheme, with a further phase of work under way. Other parts of the historic estate remain vulnerable.
VULNERABILITY:	High	
TREND:	Improving	
NEW ENTRY?:	No	
OWNER TYPE:	Mixed, multiple owners	
LIST ENTRY NUMBER:	1000377	Contact: Kim Auston 0117 975 0696

PRIORITY CATEGORIES

- Immediate risk of further rapid deterioration or loss of fabric; no А
- Immediate risk of further rapid deterioration or loss of fabric; solution agreed but not yet В
- implemented. C Slow decay; no solution agreed.

 D Slow decay; solution agreed but F not yet implemented.
 E Under repair or in fair to good repair, but no user lidentified; or under threat of vacancy with no obvious new user (applicable only to buildings capable of beneficial use) use).

Repair scheme in progress and (where applicable) end use or user identified; or functionally redundant buildings with new use agreed but not yet implemented.

NOTE Last year's priority category is shown in brackets (otherwise, New Entry is noted).

- CA Conservation Area LB Listed Building LPA Local Planning Authon NP National Park RPG Registered Park and 0 SM Scheduled Monumen UA Unitary Authority WHS World Heritage Site Conservation Area Listed Building Local Planning Authority National Park Registered Park and Garden Scheduled Monument

HERITAGE AT RISK 2017 / WEST MIDLANDS / WARWICK / BIRMINGHAM

	SITE NAME:	Guy's Cliffe, Warwick / Leek Wootton and Guy's Cliffe / Old Milverton	Picturesque landscape either side of the River Avon. Main house is a ruinous shell. Chapel now a Masonic temple. Derelict gardens periodically cleared by volunteers. Most of
A	DESIGNATION:	Registered Park and Garden grade II, 9 LBs, SM	the park has been ploughed and the majority of parkland trees lost. Previous risk of the local planning authority allocating intrusive urban expansion has now receded.
1	CONDITION:	Extensive significant problems	
2 March	VULNERABILITY:	High	
1 march 1 march	TREND:	Declining	
	NEW ENTRY ?:	No	
	OWNER TYPE:	Mixed, multiple owners	
	LIST ENTRY NUMBER:	1001602	Contact: Kim Auston 0117 975 0696

WEST MIDLANDS

BIRMINGHAM

© Historic England

© Historic England

© Historic England

	SITE NAME:	British Rail Goods Office (Curzon Street Station), Birmingham	Original terminus of the London to Birmingham railway by Philip Hardwick. Built in 1838 in the lonic style. The building is owned by the City Council and has been vacant
	DESIGNATION:	Listed Building grade I	for over 10 years. Repairs to the roof have been undertaken, but water ingress is still a problem and there
	CONDITION:	Fair	have been stonework falls from the cornice. Potential for redevelopment in association with HS2 exists; the building
	OCCUPANCY:	Vacant/not in use	is included in the Birmingham Curzon HS2 Masterplan in
	PRIORITY CATEGORY:	E (E)	the 'Visit' quarter. A planning application has been approved for its re-use as offices and as part of HS2.
	OWNER TYPE:	Local authority	
1	LIST ENTRY NUMBER:	1343086	Contact: Katriona Byrne 0121 625 6858
	SITE NAME:	Grand Hotel, Colmore Row, Birmingham	A large Victorian hotel, shops and offices dating from 1875. Following a major refurbishment the building is watertight
	DESIGNATION:	Listed Building grade II*, CA	and the shops and offices are occupied. The hotel remains vacant and requires very substantial investment. The
	CONDITION:	Poor	decorative plaster ceiling in the Grosvenor Suite which contributes much to the significance of the building is in
	OCCUPANCY:	Part occupied/part in use	very poor condition. Plans are in place for its repair as it
	PRIORITY CATEGORY:	F (F)	will be a key part of the hotel.
	OWNER TYPE:	Commercial company	
1	LIST ENTRY NUMBER:	1391246	Contact: Nick Molyneux 0121 625 6857
	SITE NAME:	Methodist Central Hall,	A substantial building constructed in 1903-4 by E and JA
-		Corporation Street, Birmingham	Harper in red brick and terracotta. The ground floor is in various retail uses, some vacant, the upper floors are
A FEEL	DESIGNATION:	Listed Building grade II*, CA	vacant. Planning approval and Listed Building Consent was previously granted for conversion to mixed
1 1 1 martin	CONDITION:	Fair	office/residential use, but this was not implemented and

© Historic England

	Corporation Street, Birmingham	Harper in red brick and terracotta. The ground floor is in various retail uses, some vacant, the upper floors are
DESIGNATION:	Listed Building grade II*, CA	vacant. Planning approval and Listed Building Consent was previously granted for conversion to mixed
CONDITION:	Fair	office/residential use, but this was not implemented and has now expired. Birmingham City Council negotiated with
OCCUPANCY:	Part occupied/part in use	the owner to undo unauthorised works, but the building
PRIORITY CATEGORY:	C (C)	continues to deteriorate with extensive vegetation at upper levels.
OWNER TYPE:	Commercial company	
LIST ENTRY NUMBER:	1075607	Contact: Katriona Byrne 0121 625 6858

PRIORITY CATEGORIES

- Immediate risk of further rapid deterioration or loss of fabric; no А
- Immediate risk of further rapid deterioration or loss of fabric; solution agreed but not yet В implemented.
- C Slow decay; no solution agreed.
- D Slow decay: solution agreed but F not yet implemented.
 E Under repair or in fair to good repair, but no user identified; or under threat of vacancy with no obvious new user (applicable only to buildings capable of beneficial use) use).

Repair scheme in progress and (where applicable) end use or user identified; or functionally redundant buildings with new use agreed but not yet implemented.

NOTE Last year's priority category is shown in brackets (otherwise, New Entry is noted).

- CA LB LPA NP RPG SM
- Conservation Area Listed Building Local Planning Authority National Park Registered Park and Garden Scheduled Monument
- UA Unitary Authority WHS World Heritage Site

HERITAGE AT RISK 2017 / WEST MIDLANDS / BIRMINGHAM
--

. A. t	SITE NAME:	The Red Lion Public House, Soho Road, Birmingham	Public house, built 1901-2 by James & Lister Lea for the Holt Brewery Company. Built of red brick with terracotta
LANDA	DESIGNATION:	Listed Building grade II*	facade, the building is of unusual richness and completeness with interior detailing comparable with best surviving
	CONDITION:	Fair	examples nationally. Leaking roofs and windows and
	OCCUPANCY:	Vacant/not in use	ingress of pigeons have caused significant problems. A new owner undertook urgent works, including repairs to roof,
	PRIORITY CATEGORY:	C (C)	and gained Listed Building Consent for re-use as a public house restaurant. It was sold again in 2016 and the new
	OWNER TYPE:	Commercial company	owner is seeking permission for a cafe, restaurant and
© Historic England	LIST ENTRY NUMBER:	1276278	media centre. Contact: Katriona Byrne 0121 625 6858
	SITE NAME:	Perrott's Folly, Waterworks Road, Edgbaston	Built in 1758 by John Perrott as a folly adjacent to his house (long demolished). A six storey structure with circular stair
TP UM	DESIGNATION:	Listed Building grade II*	tower attached. Adjoining waterworks tower said to be inspiration for Tolkien's 'The Two Towers'. Urgent repairs
	CONDITION:	Fair	to address immediate structural problems have been
	OCCUPANCY:	Vacant/not in use	completed. A business plan for long-term future use and completion of repairs is necessary.
	PRIORITY CATEGORY:	C (C)	
	OWNER TYPE:	Other not for profit group	
© Historic England	LIST ENTRY NUMBER:	1076123	Contact: Cristina Gardiner 0121 625 6850
1	SITE NAME:	303 Icknield Street, Hockley	Built 1883, by Martin and Chamberlain, in brick and
	DESIGNATION:	Listed Building grade II*	terracotta with tiled roof as the master's house to the Icknield Street School. Now derelict and in poor repair
	CONDITION:	Very bad	with risk of rapid deterioration. The upper storey windows
ETD.	OCCUPANCY:	Vacant/not in use	and door are now boarded up and remained vacant for some years. In July 2017 the lessees contacted the Local
	PRIORITY CATEGORY:	B (A)	Authority and Historic England to suggest ways to repair Icknield Street School. The plan is for 303 to house an on-
	OWNER TYPE:	Local authority, multiple owners	site caretaker who will look after both assets. A Listed
	LIST ENTRY NUMBER:	1291556	Building Consent application for the repairs of the property will be submitted in 2017.
© Historic England			Contact: Cristina Gardiner 0121 625 6850
	SITE NAME:	Horseshoe shaped former stables and stores (City of Birmingham Engineers Depot), 23 Sheepcote Street, Ladywood	Former stables, originally a Corporation Depot built in 1873, the design was the winning competition entry by WH Ward. All four buildings are in poor condition. The Roundhouse is mainly vacant and clearly deteriorating. The
1 States	DESIGNATION:	Listed Building grade II*	Canal and River Trust is working with the National Trust on a mixed use scheme for re-use with a visitor centre and
	CONDITION:	Poor	canal related activities. The project has been awarded a Heritage Lottery Fund grant and is in the development
	OCCUPANCY:	Part occupied/part in use	stage.
and the second sec	PRIORITY CATEGORY:	D (D)	
© Historic England	OWNER TYPE:	Private	
	LIST ENTRY NUMBER:	1220997	Contact: Cristina Gardiner 0121 625 6850
R m	SITE NAME:	Public Baths, Moseley	Municipal baths with lavish terracotta decoration and
	DESIGNATION:	Listed Building grade II*	complete interiors. The baths were opened in 1907 as an addition to the Free Library (1895) forming an impressive
AN KAL	CONDITION:	Poor	group of public buildings. Threat of closure is pending and the building continues to deteriorate. Historic England
	OCCUPANCY:	Part occupied/part in use	provided grant aid in 2016 for the Moseley Road Baths
	OCCUPANCY: PRIORITY CATEGORY:	Part occupied/part in use A (A)	provided grant aid in 2016 for the Moseley Road Baths Action Group to undertake an options appraisal. A Moseley Road Baths Coalition group has been formed, which includes the National Trust. The condition survey

© Historic England

and the costs of repair are being updated in 2017 by Birmingham City Council.

Contact: Rhodri Evans 0121 625 6886

PRIORITY CATEGORIES

Immediate risk of further rapid deterioration or loss of fabric; no А

LIST ENTRY NUMBER:

- Immediate risk of further rapid deterioration or loss of fabric; solution agreed but not yet В implemented.
- C Slow decay; no solution agreed.

 D Slow decay: solution agreed but F not yet implemented.
 E Under repair or in fair to good repair, but no user identified; or under threat of vacancy with no obvious new user (applicable only to buildings capable of beneficial use) use).

1076274

Repair scheme in progress and (where applicable) end use or user identified; or functionally redundant buildings with new use agreed but not yet implemented.

NOTE Last year's priority category is shown in brackets (otherwise, New Entry is noted).

ABBREVIATIONS

- CA LB
- LB LPA NP RPG SM
- Conservation Area Listed Building Local Planning Authority National Park Registered Park and Garden Scheduled Monument
- UA Unitary Authority WHS World Heritage Site

51

HERITAGE AT RISK 2017 / WEST MIDLANDS / BIRMINGHAM

	SITE NAME:	Former School of Art, 496-500 Moseley Road, Moseley	Moseley School of Art was designed by Bidlake and built in 1899. It was bought from the Council in the 1980s by the	
	DESIGNATION:	Listed Building grade II*	Moseley Muslim Community Association (MMCA). The building is now suffering from neglect; spalling stonework	
	CONDITION:	Poor	and leaking roofs are problems. Historic England and the Architectural Heritage Fund have worked with the MMCA	
	OCCUPANCY:	Occupied/in use	to take a project for more intensive use forward and a	
	PRIORITY CATEGORY:	D (D)	stage one Heritage Lottery Fund grant has been awarded	
· · · · · · · · · · · · · · · · · · ·	OWNER TYPE:	Religious organisation		
© Historic England	LIST ENTRY NUMBER:	1343102	Contact: Cristina Gardiner 0121 625 6850	
	SITE NAME:	100 Sampson Road, Sparkhill	Built in 1901 as the vicarage to St Agatha's Church in	
	DESIGNATION:	Listed Building grade II*	Sparkbrook and designed in an Arts and Crafts style by local Birmingham architect, WH Bidlake. Formerly	
	CONDITION:	Fair	converted to flats by a housing association, the building now in private ownership but has been subject to heritz	
	OCCUPANCY:	Part occupied/part in use	crime and is now suffering from dry rot and isolated structural issues. Localised repairs have been carried o but more needs to be done; meanwhile it continues to exhibit a lack of maintenance with missing tiles, decayir windows and other issues.	
	PRIORITY CATEGORY:	E (E)		
	OWNER TYPE:	Private		
	LIST ENTRY NUMBER:	1076179	Contact: Katriona Byrne 0121 625 6858	
© Historic England			Contact. Rationa Byrne 0121 025 0050	
*	SITE NAME:	Edward Road Baptist Church,	This is a good example of the Birmingham Terracotta	
		Edward Road, Birmingham	School's work which combines Romanesque and Perpendicular details. There is evidence of damp at high	
	DESIGNATION:	Listed Place of Worship grade II	level, the roof needs attention, the gutters need cleaning	
	CONDITION:	Poor	and the joints to brick and terracotta blocks are badly eroded.	
	PRIORITY CATEGORY:	C (C)		
	OWNER TYPE:	Religious organisation		
	LIST ENTRY NUMBER:	1343405	Contact: Cristina Gardiner 0121 625 6850	

© Historic England

	SITE NAME:	Parish Church of St Aidan, Herbert Road B10, Birmingham	Designed by TF Proud in 1893, this church is a striking example of local red bricks and buff terracotta, designed in
	DESIGNATION:	Listed Place of Worship grade II*	the Perpendicular style with a lofty nave and clearstory windows. Two further bays and the apsidal baptistery were
	CONDITION:	Poor	added in 1898. The nave north roof is in poor condition with many slipped tiles. Rainwater goods are also in poor
	PRIORITY CATEGORY:	C (C)	condition. The church building also suffers from dampness
	OWNER TYPE:	Religious organisation	and the base of some of the columns show the presence of salt efflorescence.
	LIST ENTRY NUMBER:	1343050	Contact: Cristina Gardiner 0121 625 6850

© Historic England



_					
	SITE NAME:	Church of St George, Westbourne Crescent, Edgbaston, Birmingham	Constructed in three separate phases to the design of JJ Scoles (1836-38), Charles Edge (1855-7) and JA Chatwin (1884-5) in a light coloured Alvechurch sandstone and a		
	DESIGNATION:	Listed Place of Worship grade II, CA	slate roof. The two southern aisles were part of the original first phase and the chancel north east vestry and tower were added to these in the second phase. The current large nave and chancel replaced the former south aisle. The high level' stonework is in poor condition and in need of		
	CONDITION:	Poor			
	PRIORITY CATEGORY:	F (C)	urgent repairs because of expanding iron fixings. A Grant		
	OWNER TYPE:	Religious organisation	for Places of Worship is currently addressing repairs and will be completed by Autmn.		
LIST ENTRY NUMBER:	1211414	Contact: Cristina Gardiner 0121 625 6850			

© Historic England

	Edgbaston, Birmingham	(1884-5) in a light coloured Alvechurch sandstone a
DESIGNATION:	Listed Place of Worship grade II, CA	slate roof. The two southern aisles were part of the first phase and the chancel north east vestry and to were added to these in the second phase. The curr
CONDITION:	Poor	large nave and chancel replaced the former south a high level' stonework is in poor condition and in ne
PRIORITY CATEGORY:	F(C)	urgent repairs because of expanding iron fixings. A
OWNER TYPE:	Religious organisation	for Places of Worship is currently addressing repair will be completed by Autmn.
LIST ENTRY NUMBER:	1211414	Contact: Cristina Gardiner 0121 625 6850

PRIORITY CATEGORIES

- Immediate risk of further rapid deterioration or loss of fabric; no А
- Immediate risk of further rapid deterioration or loss of fabric; solution agreed but not yet В implemented.
- C Slow decay; no solution agreed.

 D Slow decay; solution agreed but F not yet implemented.
 E Under repair or in fair to good repair, but no user lidentified; or under threat of vacancy with no obvious new user (applicable only to buildings capable of beneficial use) use).

Repair scheme in progress and (where applicable) end use or user identified; or functionally redundant buildings with new use agreed but not yet implemented.

NOTE Last year's priority category is shown in brackets (otherwise, New Entry is noted).

- CA Conservation Area LB Listed Building LPA Local Planning Authon NP National Park RPG Registered Park and 0 SM Scheduled Monumen UA Unitary Authority WHS World Heritage Site Conservation Area Listed Building Local Planning Authority National Park Registered Park and Garden Scheduled Monument

HERITAGE AT RISK 2017 / WEST MIDLANDS / BIRMINGHAM

SITE NAME:	Church of St Alban the Martyr, Conybere Street, Highgate	Large church designed by JL Pearson in 1879-81 in the Early English style constructed in red brick with sandstone
DESIGNATION:	Listed Place of Worship grade II*	ashlar. The terracotta tiled roof has passed the point of repair and needs to be replaced urgently. The C20
CONDITION:	Poor	extensions are also in poor condition and in need of repair. Rainwater goods need attention and there is work to be
PRIORITY CATEGORY:	C (C)	done to the perimeter of the apse because the external
OWNER TYPE:	Religious organisation	ground level is higher that the internal level.
LIST ENTRY NUMBER:	1290539	Contact: Cristina Gardiner 0121 625 6850
	DESIGNATION: CONDITION: PRIORITY CATEGORY: OWNER TYPE:	Conybere Street, HighgateDESIGNATION:Listed Place of Worship grade II*CONDITION:PoorPRIORITY CATEGORY:C (C)OWNER TYPE:Religious organisation

© Historic England

	SITE NAME:	lcknield Street School, Icknield Street, Hockley	School designed in 1883 by Martin and Chamberlain. The building is occupied as a Hindu temple for the purpose of
	DESIGNATION:	Listed Place of Worship grade II*	worship and community use. The roof to the fire-damaged area has been repaired, but more comprehensive repair of
	CONDITION:	Poor	the building is needed. Rainwater goods are in poor shape, resulting in rainwater entry affecting both roof and walls.
	PRIORITY CATEGORY:	A (A)	Negotiations between the owners and the Council to
	OWNER TYPE:	Local authority, multiple owners	determine how the building can be protected are taking place.
	LIST ENTRY NUMBER:	1076315	Contact: Cristina Gardiner 0121 625 6850

© Historic England

	SITE NAME:	Bishop Latimer Memorial Church of All Saints, Handsworth New Road, Winson Green	A very large brick church designed by Bidlake and erected in 1903, with important interior. The church is now occupied by the Seventh Day Adventist Church under a lease from the Church of England. Since 2015 it has carried
	DESIGNATION:	Listed Place of Worship grade II*	out some repairs. Historic England provided a Repair Grant for the development phase in 2015 to prepare drawings
	CONDITION:	Poor	and specifications. A further Historic England Repair Grant was accepted in 2016 and repairs are due to complete in
	PRIORITY CATEGORY:	F (D)	2017.
	OWNER TYPE:	Religious organisation	
© Historic England	LIST ENTRY NUMBER:	1343061	Contact: Cristina Gardiner 0121 625 6850

SITE NAME:	Kent's Moat		
DESIGNATION:	Scheduled Monument	LIST ENTRY NUMBER:	1020538
CONDITION:	Generally satisfactory but with significant localised problems	TREND:	Declining
PRINCIPAL VULNERABILITY:	Deterioration - in need of management	NEW ENTRY?:	No
OWNER TYPE:	Local authority	CONTACT:	Aimee Henderson 0121 625 6854
SITE NAME:	Austin Village		
DESIGNATION:	Conservation Area	NEW ENTRY ?:	Yes
CONDITION:	Very bad	TREND:	Deteriorating significantly
VULNERABILITY:	Medium	CONTACT:	Simon Delahunty-Forrest (LPA) 0121 464 8258
SITE NAME:	Barnsley Road		
DESIGNATION:	Conservation Area, 4 LBs	NEW ENTRY?:	No
CONDITION:	Very bad	TREND:	Deteriorating significantly
VULNERABILITY:	Medium	CONTACT:	Simon Delahunty-Forrest (LPA) 0121 464 8258

PRIORITY CATEGORIES

Immediate risk of further rapid deterioration or loss of fabric; no А

- Immediate risk of further rapid deterioration or loss of fabric; solution agreed but not yet В
- implemented. C Slow decay; no solution agreed.

 D Slow decay; solution agreed but F not yet implemented.
 E Under repair or in fair to good repair, but no user identified; or under threat of vacancy with no obvious new user (applicable only to buildings capable of beneficial use) use).

Repair scheme in progress and (where applicable) end use or user identified; or functionally redundant buildings with new use agreed but not yet implemented.

NOTE Last year's priority category is shown in brackets (otherwise, New Entry is noted).

- CA Conservation Area LB Listed Building LPA Local Planning Authon NP National Park RPG Registered Park and 0 SM Scheduled Monumen UA Unitary Authority WHS World Heritage Site

 - Conservation Area Listed Building Local Planning Authority National Park Registered Park and Garden Scheduled Monument

HERITAGE AT RISK 2017 / WEST MIDLANDS / BIRMINGHAM / COVENTRY

SITE NAME:	Digbeth / Deritend		
DESIGNATION:	Conservation Area, 12 LBs	NEW ENTRY?:	No
CONDITION:	Very bad	TREND:	Improving
/ULNERABILITY:	Low	CONTACT:	Simon Delahunty-Forrest (LPA) 012 464 8258
GITE NAME:	Four Oaks		
DESIGNATION:	Conservation Area, 28 LBs	NEW ENTRY ?:	No
CONDITION:	Poor	TREND:	Deteriorating
/ULNERABILITY:	Medium	CONTACT:	Simon Delahunty-Forrest (LPA) 012 464 8258
SITE NAME:	Ideal Village, Bordesley Green		
DESIGNATION:	Conservation Area	NEW ENTRY ?:	No
CONDITION:	Very bad	TREND:	Deteriorating significantly
/ULNERABILITY:	Medium	CONTACT:	Simon Delahunty-Forrest (LPA) 012 464 8258
SITE NAME:	Lozells and Soho Hill		
DESIGNATION:	Conservation Area, 38 LBs	NEW ENTRY ?:	No
CONDITION:	Very bad	TREND:	Deteriorating significantly
/ULNERABILITY:	High	CONTACT:	Simon Delahunty-Forrest (LPA) 012 464 8258
SITE NAME:	School Road		
DESIGNATION:	Conservation Area, 2 LBs	NEW ENTRY ?:	No
CONDITION:	Poor	TREND:	Deteriorating
/ULNERABILITY:	Low	CONTACT:	Simon Delahunty-Forrest (LPA) 012 464 8258
SITE NAME:	Steelhouse		
DESIGNATION:	Conservation Area, 8 LBs	NEW ENTRY?:	No
CONDITION:	Very bad	TREND:	Unknown
/ULNERABILITY:	Medium	CONTACT:	Simon Delahunty-Forrest (LPA) 012 464 8258
ITE NAME:	Warwick Bar		
	Conservation Area, 7 LBs NEW ENTRY?: No		
DESIGNATION:	Conservation Area, 7 LBs		110
DESIGNATION: CONDITION:	Conservation Area, 7 LBs Poor	TREND:	Deteriorating

COVENTRY



SITE NAME:	Cook Street Gate	TI
DESIGNATION:	Scheduled Monument, LB grade I, part in RPG grade II, CA	cr vu
CONDITION:	Poor	iss C
OCCUPANCY:	Vacant/not in use	of
PRIORITY CATEGORY:	D (D)	ot th
OWNER TYPE:	Local authority	ac fa
LIST ENTRY NUMBER:	1005908	C

he construction of this gate began in the early C14 and vas completed later that century following a licence to renellate in 1363. Inappropriate historic repairs, rulnerability to vehicle damage and stone erosion are all ssues. The gatehouse is due to be transferred from Coventry City Council to Historic Coventry Trust as part f a heritage partnership to address the repair and re-use of heritage assets that are no longer of strategic value to he City Council. An Historic England Repair Grant was ccepted in 2016 to address assorted external building abric repairs.

Contact: John Tiernan 0121 625 6839

PRIORITY CATEGORIES

© Historic England

- Immediate risk of further rapid deterioration or loss of fabric; no А
- solution agreed. Immediate risk of further rapid deterioration or loss of fabric; В solution agreed but not yet implemented.
- C Slow decay; no solution agreed.
- Slow decay; solution agreed but F not yet implemented.

D

Е

Under repair or in fair to good repair, but no user identified; or under threat of vacancy with no obvious new user (applicable only to buildings capable of beneficial use).

Repair scheme in progress and (where applicable) end use or user identified; or functionally redundant buildings with new use agreed but not yet implemented.

NOTE Last year's priority category is shown in brackets (otherwise, New Entry is noted).

- CA
- LB LPA
- Conservation Area Listed Building Local Planning Authority National Park NP RPG
- Registered Park and Garden Scheduled Monument SM
- UA WHS
 - Unitary Authority World Heritage Site

	SITE NAME:	Coventry City Walls	The remains of Coventry City walls include several lengths
	DESIGNATION:	Scheduled Monument, 2 LBs, part in RPG grade II, 2 CAs	of C14 city defences. Historic England funded a conservation management plan for the walls in 2010 which the City Council is now in the process of implementing. An
	CONDITION:	Poor	Historic England Repair Grant was accepted in 2016 to address assorted building fabric repairs to both Swanswell
	OCCUPANCY:	N/A	and Cook Street gatehouses and the connecting length of
FALL M	PRIORITY CATEGORY:	D (B)	wall between them: project development works are due to take place this year with repair works planned for 2018.
	OWNER TYPE:	Local authority	
© Historic England Archive	LIST ENTRY NUMBER:	1002979	Contact: John Tiernan 0121 625 6839
			Late medieval college of an ing new incomponented in the Civic
	SITE NAME:	Basement on site of Old Star Inn, Earl Street, Coventry	Late medieval cellar of an inn now incorporated in the Civic Centre. Significant erosion of the sandstone took place as a
	DESIGNATION:	Listed Building grade II*	result of water damage. The stone vault was temporarily propped in 2008 and damaged stonework repaired. Since
	CONDITION:	Fair	then the stone structure has been steadily drying out. The next phase of work will be to replace the eroded ribs on
	OCCUPANCY:	Vacant/not in use	the vault.
A CLARK	PRIORITY CATEGORY:	D (D)	
	OWNER TYPE:	Local authority	
© Historic England	LIST ENTRY NUMBER:	1115642	Contact: Steven McLeish 0121 625 6884
	SITE NAME:	The Charterhouse, London Road	Founded as a Carthusian Monastery dedicated to St Anne, the surviving building is a mixture of stone, brick and timber
	DESIGNATION:	Listed Building grade I and	frame construction incorporating centuries of change and adaptation. Exceptional and vulnerable wall paintings

Scheduled Monument, CA

Part occupied/part in use

Charity (heritage)

1076621 and 1005901

Nonconformist Chapel to the Cemetery, London Road,

Listed Building grade II*, RPG

Poor

D (D)

Coventry

grade I, CA

Vacant/not in use

Local authority

Fair

E (E)

1076624

..... 1 The

CONDITION

OCCUPANCY:

OWNER TYPE:

SITE NAME

DESIGNATION:

CONDITION:

OCCUPANCY:

OWNER TYPE:

PRIORITY CATEGORY

LIST ENTRY NUMBER:

PRIORITY CATEGORY:

LIST ENTRY NUMBER:

© Historic England



© Historic England



© Coventry HER 2014

			j
SITE NAME:		Numbers 36 and 37 and archway in between (Whitefriars Gate), Much Park Street	This C14 postern gate of sandstone and tile v building was subject to repaired: it has remain
	DESIGNATION:	Listed Building grade II*	deteriorating. Inappro sandstone and mortar
CONDITION: OCCUPANCY:	CONDITION:	Poor	crime and rotting timb all issues to be addres
	OCCUPANCY:	Vacant/not in use	plans to re-use the bu
	PRIORITY CATEGORY:	C (C)	Enterprise grant from
	OWNER TYPE:	Local authority	
	LIST ENTRY NUMBER:	1087114	Contact: John Tiernan

ehouse of the Carmelite Friary is built with later repairs in brickwork. The o heritage crime in 2008 and later ined vacant since then and is slowly opriate window coverings, erosion of r joints, continuing threat of heritage bers in the ceiling of the archway are ssed. The Historic Coventry Trust uilding and is to apply for a Heritage n the Heritage Lottery Fund.

survive from the CI5 and CI6. The clay tile roof is in poor condition and there is evidence of water damage within the

building. Now in the ownership of the Historic Coventry

Trust, the building is part of a major regeneration project

Cemetery chapel 1846-47, probably by GH Stokes, at southern end of the mid C19 cemetery, landscaped by Joseph Paxton in an informal style. The building remains

without a use and in a vulnerable condition. The Historic

of a Heritage Park, their options appraisal completed as part of these plans has identified potential for re-use of the

chapel as an office. The Trust is in negotiations with the

City Council regarding asset transfer for the cemetery and

the chapel. An application to the Heritage Lottery Fund is

Coventry Trust has plans for the cemetery to become part

supported by a Heritage Lottery Fund grant.

Contact: John Tiernan 0121 625 6839

Contact: John Tiernan 0121 625 6839

proposed.

ntact: John Tiernan 0121 625 6839

PRIORITY CATEGORIES

Immediate risk of further rapid deterioration or loss of fabric; no

- solution agreed. Immediate risk of further rapid В deterioration or loss of fabric; solution agreed but not yet implemented.
- C Slow decay; no solution agreed.
- Slow decay; solution agreed but F not yet implemented. Under repair or in fair to good

D

Е

repair, but no user identified; or under threat of vacancy with no obvious new user (applicable only to buildings capable of beneficial use)

Repair scheme in progress and (where applicable) end use or user identified; or functionally redundant buildings with new use agreed but not yet implemented.

NOTE Last year's priority category is shown in brackets (otherwise. New Entry is noted).

- Conservation Area Listed Building CA LB
- I PA
- Local Planning Authority National Park NP
- RPG Registered Park and Garden Scheduled Monument
- SM ΪA
- Unitary Authority World Heritage Site WHS

HERITAGE AT RISK 2017 / WEST MIDLANDS / COVENTRY

	SITE NAME:	Church of St Mark and boundary walls to Stoney Stanton Lane and Bird Street	The church of St Mark was built in 1869 and consists of a clerestoried nave with aisles, a chancel, north porch and south vestry: a tall bellcote is located at the west end of the
	DESIGNATION:	Listed Place of Worship grade II	north aisle. A church hall extension was added to the south side in 1962. Following closure in 1973, the church was
	CONDITION:	Poor	internally remodelled and converted to a hospital outpatient's department. Now relicensed for public
	PRIORITY CATEGORY:	C (New entry)	worship, it has a catalogue of building fabric defects that
	OWNER TYPE:	Religious organisation	require urgent attention including reroofing works, the renewal of rainwater goods, drainage and assorted high
	LIST ENTRY NUMBER:	1104904	level masonry repairs.
© Historic England			Contact: John Tiernan 0121 625 6839

	SITE NAME:	Church of St John the Baptist, Fleet Street, Coventry	The Church of St John the Baptist is located at the head of Spon Street in the city centre. Built in the mid C14, it was a
	DESIGNATION:	Listed Place of Worship grade I, CA	collegiate church and is largely Perpendicular in appearance with a crossing tower, transepts, clerestories to nave and chancel and aisles. Changes of plan are visible in several
	CONDITION:	Poor	places together with alterations to the fabric. The red sandstone used in its construction is of variable quality and
	PRIORITY CATEGORY:	C (C)	its repair is an on-going issue, in particular, the condition of
	OWNER TYPE:	Religious organisation	the nave clerestory. Transept roof coverings will shortly require renewal due to material failure.
	LIST ENTRY NUMBER:	1342889	Contact: John Tiernan 0121 625 6839
land			

© Historic Englar

SITE NAME:	Allesley Castle		
DESIGNATION:	Scheduled Monument	LIST ENTRY NUMBER:	1005907
CONDITION: Generally unsatisfactory with major localised problems		TREND:	Declining
PRINCIPAL VULNERABILITY:	Deterioration - in need of management	NEW ENTRY?:	No
OWNER TYPE:	Local authority	CONTACT:	Aimee Henderson 0121 625 6854
SITE NAME:	Priory ruins		
DESIGNATION:	Scheduled Monument, 2 LBs, CA	LIST ENTRY NUMBER:	1005902
CONDITION:	Generally satisfactory but with minor localised problems	TREND:	Declining
PRINCIPAL VULNERABILITY:	Deterioration - in need of management	NEW ENTRY?:	No
OWNER TYPE:	Local authority	CONTACT:	Aimee Henderson 0121 625 6854
SITE NAME:	Lady Herbert's Garden, Coventry		
DESIGNATION:	Conservation Area, 8 LBs, RPG grade II, 2 SMs	NEW ENTRY?:	No
CONDITION:	Very bad		Deteriorating significantly
VULNERABILITY:	Low		Chris Patrick (LPA) 02476831271
SITE NAME:	London Road, Coventry		
DESIGNATION:	Conservation Area, 8 LBs, part in RPG grade I, SM	NEW ENTRY?:	No
CONDITION:	Very bad	TREND:	Improving
VULNERABILITY:	Low	CONTACT:	Chris Patrick (LPA) 02476831271
SITE NAME:	Naul's End, Coventry		
DESIGNATION:	Conservation Area, 2 LBs	NEW ENTRY?:	No
CONDITION:	Poor	TREND:	Deteriorating
VULNERABILITY:	Low	CONTACT:	Chris Patrick (LPA) 02476831271

PRIORITY CATEGORIES

Immediate risk of further rapid deterioration or loss of fabric; no А

- Immediate risk of further rapid deterioration or loss of fabric; solution agreed but not yet В implemented.
- C Slow decay; no solution agreed.

 D Slow decay; solution agreed but F not yet implemented.
 E Under repair or in fair to good repair, but no user identified; or under threat of vacancy with no obvious new user (applicable only to buildings capable of beneficial use) use).

Repair scheme in progress and (where applicable) end use or user identified; or functionally redundant buildings with new use agreed but not yet implemented.

NOTE Last year's priority category is shown in brackets (otherwise, New Entry is noted).

ABBREVIATIONS

- CA LB LPA NP RPG SM
- Conservation Area Listed Building Local Planning Authority National Park Registered Park and Garden Scheduled Monument
- UA Unitary Authority WHS World Heritage Site

DUDLEY



SITE NAME:	Triangular Crane, Bumble Hole Boat Yard, Dudley	C19 triangular boat crane, in very poor condition. Historic England funded a report on the condition and repair of the
DESIGNATION:	Scheduled Monument, CA	monument in 1997. An application for Historic England funding was made but later withdrawn as no match funding
CONDITION:	Poor	was available for the repairs. The crane collapsed in 2002 and sections of structure remained stored in the yard. A
OCCUPANCY:	N/A	joint initiative between Historic England, Canal and River
PRIORITY CATEGORY:	A (A)	Trust and the Black Country Museum is currently investigating repair/reinstatement of the structure.
OWNER TYPE:	Private	
LIST ENTRY NUMBER:	1005884	Contact: Cristina Gardiner 0121 625 6850

© Historic England



strate	SITE NAME:	Church of St John, Leys Road, Brockmoor	A good example of a neo-Norman Commissioners' Church built in 1844-5 by Thomas Smith. Built in dark brick with
	DESIGNATION:	Listed Place of Worship grade II	yellow dressings it has sandstone carved faces to the kneelers, stone coped shallow pitched gables and a Welsh
	CONDITION:	Poor	slate roof. The church is in poor condition. The gutters and downpipes are in poor condition. The brickwork shows
	PRIORITY CATEGORY:	D (D)	open joints as do the sandstone copings to the gables. The
	OWNER TYPE:	Religious organisation	church applied for a Heritage Lottery Fund Grant for Places of Worship and was awarded a Development Grant in June
-	LIST ENTRY NUMBER:	1229092	2016.
			Contact: Cristina Gardiner 0121 625 6850

© Historic England

	SITE NAME:	Church of St Edmund, Castle Street, Dudley	Situated in the centre of Dudley, this is a red brick church built in the Palladian style in the 1720s. Shallow tile roofs
V . James	DESIGNATION:	Listed Place of Worship grade II*, CA	slope to parapets finished with stone dressings which are also a distinctive feature of the round headed windows ar the tower. Vegetation growing out of the tower is impacting on high level stonework and is a significant caus for concern. A Heritage Lottery Fund Grant for Places of Worship was awarded in 2015. Stage 1 of the grant has
1 AND	CONDITION:	Poor	
	PRIORITY CATEGORY:	D (D)	
	OWNER TYPE:	Religious organisation	been completed and works are expected to start in 2018.
	LIST ENTRY NUMBER:	1287455	Contact: Cristina Gardiner 0121 625 6850
© Historic England			

	SITE NAME:	Parish Church of St Thomas, High Street, Dudley	Large Georgian church built in Perpendicular style designed by William Brooks from 1815 to 1818. The current church
	DESIGNATION:	Listed Place of Worship grade II*, CA	is a replacement of a medieval chapel, the remains of which are visible in the crypt. The church was awarded a Heritage Lottery Fund Grants for Places of Worship in 2014 for high
	CONDITION:	Poor	level stonework which is shaling away in large sections and these repairs have been completed although there are
	PRIORITY CATEGORY:	D (D)	more repairs needed to the pinnacles and parapet walls.
	OWNER TYPE:	Religious organisation	
	LIST ENTRY NUMBER:	1075998	Contact: Cristina Gardiner 0121 625 6850

© Historic England



SITE NAME:	Church of St James the Great, Salop Street, Dudley	A Commissioners' Church of the mid C19, designed by William Bourner. Sister church to St John the Evangelist,	
DESIGNATION:	Listed Place of Worship grade II	stone di essingsi Emergene, roor opans carned out in	
 CONDITION:	Poor	2015 have revealed extensive significant problems with the	
PRIORITY CATEGORY:	A (C)	roof of the nave.	
OWNER TYPE:	Religious organisation		
LIST ENTRY NUMBER:	1270305	Contact: Cristina Gardiner 0121 625 6850	

© Historic England

PRIORITY CATEGORIES

- Immediate risk of further rapid deterioration or loss of fabric; no А
- Immediate risk of further rapid deterioration or loss of fabric; solution agreed but not yet В implemented.
- C Slow decay; no solution agreed.

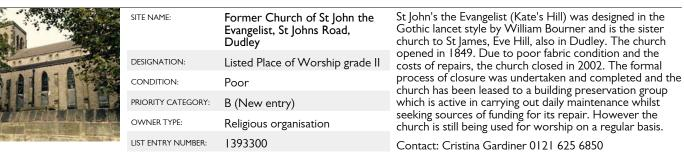
 D Slow decay; solution agreed but F not yet implemented.
 E Under repair or in fair to good repair, but no user identified; or under threat of vacancy with no obvious new user (applicable only to buildings capable of beneficial use) use).

Repair scheme in progress and (where applicable) end use or user identified; or functionally redundant buildings with new use agreed but not yet implemented.

NOTE Last year's priority category is shown in brackets (otherwise, New Entry is noted).

- CA LB
- LB LPA NP RPG SM
- Conservation Area Listed Building Local Planning Authority National Park Registered Park and Garden Scheduled Monument
- UA Unitary Authority WHS World Heritage Site

HERITAGE AT RISK 2017 / WEST MIDLANDS / DUDLEY



© Historic England

SITE NAME:	The Redhouse, Whitehouse and Newhouse glas	sworks		
DESIGNATION:	Scheduled Monument, LB grade II*, CA	LIST ENTRY NUMBER:	1021378	
CONDITION:	Generally unsatisfactory with major localised problems	TREND:	Declining	
PRINCIPAL VULNERABILITY:	Deterioration - in need of management	NEW ENTRY?:	No	
OWNER TYPE:	Mixed, multiple owners	CONTACT: Rhodri Evans 0121 625 6886		
SITE NAME:	Wychbury Camp (see also Bromsgrove, Worces	stershire), Hagley		
DESIGNATION:	Scheduled Monument	LIST ENTRY NUMBER:	1005900	
CONDITION:	Generally unsatisfactory with major localised problems	n major localised TREND: Declining		
PRINCIPAL VULNERABILITY:	Deterioration - in need of management	NEW ENTRY?:	No	
OWNER TYPE:	Private, multiple owners	CONTACT:	Aimee Henderson 0121 625 6854	
SITE NAME:	Brierley Hill High Street			
DESIGNATION:	Conservation Area, 3 LBs	NEW ENTRY?:	No	
CONDITION:	Very bad	TREND:	Improving	
VULNERABILITY:	Low	CONTACT: Jayne Pilkington, CMIFA, IHBC 01384 814168		
SITE NAME:	Stourbridge Branch Canal (Canal Street)			
DESIGNATION:	Conservation Area, 4 LBs	NEW ENTRY ?:	No	
CONDITION:	Very bad	TREND:	Improving	
VULNERABILITY:	Low	CONTACT:	Jayne Pilkington, CMIFA, IHBC (LPA) 01384 814168	
SITE NAME:	Wollaston			
DESIGNATION:	Conservation Area, 4 LBs	NEW ENTRY ?:	No	
CONDITION:	Very bad	TREND:	Deteriorating	
VULNERABILITY:	Medium	CONTACT:	Jayne Pilkington, CMIFA, IHBC (LPA) 01384 814168	
SITE NAME:	Wordsley Church			
DESIGNATION:	Conservation Area, 4 LBs	NEW ENTRY?:	No	
CONDITION:	Poor	TREND:	Deteriorating	
VULNERABILITY:	Medium	CONTACT:	Jayne Pilkington, CMIFA, IHBC (LPA) 01384 814168	

PRIORITY CATEGORIES

Immediate risk of further rapid deterioration or loss of fabric; no А

D

Е

- solution agreed. Immediate risk of further rapid deterioration or loss of fabric; В solution agreed but not yet implemented.
- C Slow decay; no solution agreed.
- Slow decay; solution agreed but F not yet implemented.

Under repair or in fair to good repair, but no user identified; or under threat of vacancy with no obvious new user (applicable only to buildings capable of beneficial use).

Repair scheme in progress and (where applicable) end use or user identified; or functionally redundant buildings with new use agreed but not yet implemented.

NOTE Last year's priority category is shown in brackets (otherwise, New Entry is noted).

ABBREVIATIONS

- CA
- LB LPA
- Conservation Area Listed Building Local Planning Authority National Park NP
- RPG
- Registered Park and Garden Scheduled Monument SM
- UA WHS

Unitary Authority World Heritage Site

HERITAGE AT RISK 2017 / WEST MIDLANDS / SANDWELL

PRIORITY CATEGORY:

SANDWELL

SANDIVELL				
	SITE NAME:	Soho Foundry, Foundry Lane, Smethwick	Foundry built in 1795: the world's first integrated steam engine manufactory, established by Boulton & Watt.	
	DESIGNATION:	Listed Building grade II*, SM	Historic England and the Local Authority grant aided a temporary roof to stabilise the structure in 2009.	
- With Martin Proces	CONDITION: Poor Discussions continue	Discussions continue with the owners and the Local Authority to ensure maintenance of the temporary roof		
	OCCUPANCY:	Vacant/not in use	and to find a new use.	
	PRIORITY CATEGORY:	C (C)		
the second second	OWNER TYPE:	Commercial company		
© Historic England Archive	LIST ENTRY NUMBER:	1268451	Contact: Nick Molyneux 0121 625 6857	
a third a	SITE NAME:	Waterloo Hotel, Shireland Road, Smethwick	The Waterloo Hotel was built in 1907 by Wood and Kendrick for local brewers, Mitchells & Butler, in the	
		complete example of an Edwardian showpiece pub and		
		commercial hotel, which retains many interior features		

E (E)

	OWNER TYPE:	Commercial company	C C	, C
© Historic England	LIST ENTRY NUMBER:	1261644	Contact: Sarah L	ewis 0121 625 6846
SITE NAME:	Chances Glasswo	orks, Smethwick		
DESIGNATION:	Scheduled Monu	ment, 5 LBs	LIST ENTRY NUMBER:	1021387
CONDITION:	Generally unsatis problems	factory with major localised	TREND: Declining	
PRINCIPAL VULNERABILITY:	Deterioration - ir	n need of management	NEW ENTRY?: No	
OWNER TYPE:	Commercial com	ipany, multiple owners	CONTACT: Rhodri Evans 0121 625 6886	
SITE NAME:	Engine Arm Aqu	educt, Warley		
DESIGNATION:	Scheduled Monu	ment, LB grade II*	LIST ENTRY NUMBER:	1005904
CONDITION:	Generally unsatis problems	factory with major localised	TREND:	Improving
PRINCIPAL VULNERABILITY:	Deterioration - ir	n need of management	NEW ENTRY?:	No
OWNER TYPE:	Utility		CONTACT: Cristina Gardiner 0121 625 6850	
SITE NAME:	High Street, We	st Bromwich, Black Country		
DESIGNATION:	Conservation Ar	ea	NEW ENTRY ?:	No
CONDITION:	Very bad		TREND:	No significant change
VULNERABILITY:	Low		CONTACT:	Mark Stretton (LPA) 0121 569 4033
SITE NAME:	Market Place, W	ednesbury, Black Country		
DESIGNATION:	Conservation Are	ea	NEW ENTRY?:	No
CONDITION:	Very bad		TREND:	Improving
VULNERABILITY:	Low		CONTACT:	Mark Stretton (LPA) 0121 569 4033

PRIORITY CATEGORIES

Immediate risk of further rapid deterioration or loss of fabric; no А

- Immediate risk of further rapid deterioration or loss of fabric; solution agreed but not yet В implemented.
- C Slow decay; no solution agreed.

 D Slow decay: solution agreed but F not yet implemented.
 E Under repair or in fair to good repair, but no user identified; or under threat of vacancy with no obvious new user (applicable only to buildings capable of beneficial use) use).

Repair scheme in progress and (where applicable) end use or user identified; or functionally redundant buildings with new use agreed but not yet implemented.

NOTE Last year's priority category is shown in brackets (otherwise, New Entry is noted).

ABBREVIATIONS

occupied. Discussions are underway with potential users

for the ground floor and basement grill room.

- CA LB
- LPA NP RPG SM
- Conservation Area Listed Building Local Planning Authority National Park Registered Park and Garden Scheduled Monument
- UA Unitary Authority WHS World Heritage Site

WALSALL

© Historic England	LIST ENTRY NUMBER:	1116151	Contact: Cristina Gardiner 0121 625 6850
	OWNER TYPE:	Religious organisation	2015. Other sections of the church are also in need of repair.
	PRIORITY CATEGORY:	C (C)	repairs to the north aisle and east end to be completed in
	CONDITION:	Poor	this complex building. À Heritage Lottery Fund and Historic England Repair Grants for Places of Worship enabled
	DESIGNATION:	Listed Place of Worship grade II*, CA	facades stand out in the street scene. The style of the church is predominantly Perpendicular, but C13 remains survive in the crypt. High level repairs are needed all over
	SITE NAME:	Church of St Matthew, Church Hill, Walsall	St Matthew's was rebuilt in the 1820s by Francis Goodwin. Its soaring spire is a local landmark and its Bath stone

© Historic England	1

SITE NAME: DESIGNATION: CONDITION: VULNERABILITY:

SITE NAME: DESIGNATION: CONDITION: VULNERABILITY:

Low		CONTACT:	John Somers (LPA) 01922 655537	
Very bad		TREND:	No significant change	
Conservation Are	a	NEW ENTRY ?:	No	
Bloxwich High Str	reet			
LIST ENTRY NUMBER:	1077170	Contact: Cristina	Gardiner 0121 625 6850	
OWNER TYPE:	Religious organisation			
PRIORITY CATEGORY:	C (C)			
CONDITION:	Poor			
DESIGNATION:	SIGNATION: Listed Place of Worship grade II, CA		to enter the building.	
SITE NAME:	Life and Light Mission Church (former Trinity Methodist Church), Union Street, Willenhall	rendered church windows and pila frontage. The ren	list church in the 1860s, this large is in the Classical style, with round heade isters, making it prominent on the street der is loose in many areas allowing water	

Bradford Street, Walsall		
Conservation Area, 5 LBs	NEW ENTRY ?:	No
Very bad	TREND:	Deteriorating
Medium	CONTACT:	John Somers (LPA) 01922 655537

SITE NAME:	Bridge Street, Walsall		
DESIGNATION:	Conservation Area, 12 LBs	NEW ENTRY?: No	
CONDITION:	Very bad	TREND:	Improving
VULNERABILITY:	Low	CONTACT:	John Somers (LPA) 01922 655537
SITE NAME:	Caldmore Green, Walsall		
DESIGNATION:	Conservation Area, LB grade II	NEW ENTRY?:	No
DESIGNATION: CONDITION:	Conservation Area, LB grade II Very bad	NEW ENTRY?: TREND:	No No significant change
CONDITION:	Very bad	TREND:	No significant change
CONDITION:	Very bad	TREND:	No significant change

	, , 8		
CONDITION:	Very bad	TREND:	Improving
VULNERABILITY:	Low	CONTACT:	John Somers (LPA) 01922 655537
SITE NAME:	Elmore Green, Bloxwich		
DESIGNATION:	Conservation Area, 3 LBs, SM	NEW ENTRY?:	No
CONDITION:	Very bad	TREND:	No significant change
VULNERABILITY:	Low	CONTACT:	John Somers (LPA) 01922 655537

PRIORITY CATEGORIES

Immediate risk of further rapid deterioration or loss of fabric; no А

Immediate risk of further rapid deterioration or loss of fabric; solution agreed but not yet В implemented.

C Slow decay; no solution agreed.

 D Slow decay: solution agreed but F not yet implemented.
 E Under repair or in fair to good repair, but no user identified; or under threat of vacancy with no obvious new user (applicable only to buildings capable of beneficial use) use).

Repair scheme in progress and (where applicable) end use or user identified; or functionally redundant buildings with new use agreed but not yet implemented.

NOTE Last year's priority category is shown in brackets (otherwise, New Entry is noted).

ABBREVIATIONS

CA LB

LB LPA NP RPG SM

Conservation Area Listed Building Local Planning Authority National Park Registered Park and Garden Scheduled Monument

UA Unitary Authority WHS World Heritage Site

OWNER TYPE:

LIST ENTRY NUMBER:

WALSALL / SANDWELL

RK RK	SITE NAME:	Great Barr Hall, Walsall	Parkland and pleasure grounds, partly by Humphry Repton
	DESIGNATION:	Registered Park and Garden grade II, 3 LBs, part in CA	and John Nash. Much of historic park was built over as a hospital in C20, in turn replaced by a modern housing estate circa 2005. Due to longstanding lack of regular
	CONDITION:	Extensive significant problems	maintenance, the pleasure grounds and planting around the lakes are completely overgrown. The remaining area of the
	VULNERABILITY:	High	park is also in poor condition, and the banks of the lakes
and the state of the state of the state of the state of the state of the state of the state of the state of the	TREND:	Declining	are being eroded around the outfalls and spillways. The hall is dilapidated and at risk. Proposals for enabling
10 100 - 10 - 10 - 10 - 10 - 10 - 10 -	NEW ENTRY?:	No	development remain under consideration by the Local Authority.
istoric England	OWNER TYPE:	Mixed, multiple owners	Autony.
	LIST ENTRY NUMBER:	1001202	Contact: Kim Auston 0117 975 0696

WOLVERHAMPTON, CITY OF

© Hist

DESIGNATION: Listed Building grade II* solution. An Historic England engineer has prepared a preliminary report. A more detailed structural survey and investigation needs to be carried out to establish the most		
investigation needs to be carried out to establish the most		
appropriate method of repair.		
OCCUPANCY: Occupied/in use		
PRIORITY CATEGORY: C (C)		
© Historic England OWNER TYPE: Commercial company	© Historic England	
LIST ENTRY NUMBER: 1201819 Contact: Cristina Gardiner 0121 625 6850		
SITE NAME: Church of St Leonard, Church Street, Wolverhampton This church was built in 1825 to designs by Francis Goodwin, and restored in the 1880s by Ewan Christian. It		
DESIGNATION: Listed Place of Worship grade II is in the neoclassical style, finished in render with elegant round headed windows and a fine octagonal tower. The		
CONDITION: Poor interior has decorative plaster ceilings and balconies. Leaking parapet gutters are affecting the render externally		
PRIORITY CATEGORY: C (C)		

© Historic England



	SITE NAME:	Church of St Martin and attached cloister and vicarage, Dixon Street, Wolverhampton	Church, cloister and vicarage built 1938-9 by Lavander and Twentyman. Brick Modernist church with pantile roofs, coped gables and parapets. The elevations are plain except
	DESIGNATION:	Listed Place of Worship grade II	for the statue of St Martin by Donald Potter on the west facade above the entrance. The interior is remarkably
	CONDITION:	Poor	intact. The church was originally lined with asbestos, which is still in place. The roof and gutters are in need of repair so
	PRIORITY CATEGORY:	C (C)	that leaks do not disturb the asbestos below. Previous
	OWNER TYPE:	Religious organisation	water ingress meant the building was closed until the source of the leaks was repaired. Subsequently a
	LIST ENTRY NUMBER:	1282500	comprehensive repair is needed.
			Contact: Cristina Gardiner 0121 625 6850

© Historic England



	SITE NAME:	Catholic Church of St Mary and St John, Snow Hill, Wolverhampton	Roman Catholi and extended roof, it has an a
	DESIGNATION:	Listed Place of Worship grade II*	It has a rich into of a mid-Victor
	CONDITION:	Poor	stonework is ve and rain water
	PRIORITY CATEGORY:	F (D)	Lottery Fund
	OWNER TYPE:	Religious organisation	2015.
	LIST ENTRY NUMBER:	1208140	Contact: Cristi

Religious organisation

1282492

lic church built 1851-5 by Charles Hansom 1879-80. Built in ashlar stone with a slate apsidal chancel and French Gothic treatment. terior with fine fittings and is a good example rian Roman Catholic church. High level very poor, causing a hazard and the gutters r pipes are also in need of repair. A Heritage Grant for Places of Worship was accepted in

tina Gardiner 0121 625 6850

Contact: Cristina Gardiner 0121 625 6850

© Historic England

PRIORITY CATEGORIES

- Immediate risk of further rapid deterioration or loss of fabric; no А
- solution agreed. Immediate risk of further rapid в deterioration or loss of fabric; solution agreed but not yet implemented.
- C Slow decay; no solution agreed.
- Slow decay; solution agreed but F not yet implemented.

D

Е

use).

Under repair or in fair to good repair, but no user identified; or under threat of vacancy with no obvious new user (applicable only to buildings capable of beneficial

Repair scheme in progress and (where applicable) end use or user identified; or functionally redundant buildings with new use agreed but not yet implemented.

NOTE Last year's priority category is shown in brackets (otherwise, New Entry is noted).

- CA LB
- LPA
- Conservation Area Listed Building Local Planning Authority National Park NP RPG
- Registered Park and Garden Scheduled Monument
- SM
- UA WHS Unitary Authority World Heritage Site

HERITAGE AT RISK 2017 / WEST MIDLANDS / WOLVERHAMPTON, CITY OF

	SITE NAME:	Church of St Luke, Upper Villiers Street, Wolverhampton	Gothic Revival church by GT Robinson of Leamington built in polychromatic brickwork in 1860. The church is large
	DESIGNATION:	Listed Place of Worship grade II*	and its soaring, decorated spire is a local landmark in the Blakenhall area. Dry rot was addressed some years ago,
E E LANG	CONDITION:	Very bad	however many other issues remain for this very large building.
	PRIORITY CATEGORY:	A (A)	building.
-A-ALITA	OWNER TYPE:	Religious organisation	
	LIST ENTRY NUMBER:	1293038	Contact: Cristina Gardiner 0121 625 6850

© Historic England

SITE NAME:	Bilston Canal Corridor		
DESIGNATION:	Conservation Area	NEW ENTRY?:	No
CONDITION:	Very bad	TREND:	No significant change
VULNERABILITY:	Low	CONTACT:	Jon Beesley (LPA) 01902 555622
SITE NAME:	Bilston Town Centre		
DESIGNATION:	Conservation Area	NEW ENTRY?:	No
CONDITION:	Very bad	TREND:	Deteriorating
VULNERABILITY:	Low	CONTACT:	Jon Beesley (LPA) 01902 555622
SITE NAME:	Bushbury Hill		
DESIGNATION:	Conservation Area	NEW ENTRY?:	No
CONDITION:	Very bad	TREND:	Deteriorating
VULNERABILITY:	Medium	CONTACT:	Jon Beesley (LPA) 01902 555622
SITE NAME:	Cleveland Road		
DESIGNATION:	Conservation Area	NEW ENTRY?:	No
CONDITION:	Very bad	TREND:	Improving
VULNERABILITY:	High	CONTACT:	Jon Beesley (LPA) 01902 555622
SITE NAME:	Park		
DESIGNATION:	Conservation Area	NEW ENTRY?:	No
CONDITION:	Poor	TREND:	Deteriorating
VULNERABILITY:	Medium	CONTACT:	Jon Beesley (LPA) 01902 555622
SITE NAME:	Springfield Brewery		
	Spiningheid Dieweiy		
DESIGNATION:	Conservation Area	NEW ENTRY?:	No
		NEW ENTRY?: TREND:	No Improving significantly
CONDITION:	Conservation Area		
CONDITION: VULNERABILITY:	Conservation Area Very bad	TREND:	Improving significantly
CONDITION: VULNERABILITY: SITE NAME:	Conservation Area Very bad High	TREND:	Improving significantly
CONDITION: VULNERABILITY: SITE NAME: DESIGNATION:	Conservation Area Very bad High The Oaks (Merridale Road)	TREND: CONTACT:	Improving significantly Jon Beesley (LPA) 01902 555622
CONDITION: VULNERABILITY: SITE NAME: DESIGNATION: CONDITION:	Conservation Area Very bad High The Oaks (Merridale Road) Conservation Area	TREND: CONTACT: NEW ENTRY?:	Improving significantly Jon Beesley (LPA) 01902 555622 No
CONDITION: VULNERABILITY: SITE NAME: DESIGNATION: CONDITION: VULNERABILITY:	Conservation Area Very bad High The Oaks (Merridale Road) Conservation Area Very bad	TREND: CONTACT: NEW ENTRY?: TREND:	Improving significantly Jon Beesley (LPA) 01902 555622 No Improving
DESIGNATION: CONDITION: VULNERABILITY: SITE NAME: DESIGNATION: CONDITION: VULNERABILITY: SITE NAME: DESIGNATION:	Conservation Area Very bad High The Oaks (Merridale Road) Conservation Area Very bad High	TREND: CONTACT: NEW ENTRY?: TREND:	Improving significantly Jon Beesley (LPA) 01902 555622 No Improving
CONDITION: VULNERABILITY: SITE NAME: DESIGNATION: CONDITION: VULNERABILITY: SITE NAME:	Conservation Area Very bad High The Oaks (Merridale Road) Conservation Area Very bad High Union Mill	TREND: CONTACT: NEW ENTRY?: TREND: CONTACT:	Improving significantly Jon Beesley (LPA) 01902 555622 No Improving Jon Beesley (LPA) 01902 555622

PRIORITY CATEGORIES

Immediate risk of further rapid deterioration or loss of fabric; no А

Immediate risk of further rapid deterioration or loss of fabric; solution agreed but not yet В

implemented. C Slow decay; no solution agreed.

 D Slow decay; solution agreed but F not yet implemented.
 E Under repair or in fair to good repair, but no user identified; or under threat of vacancy with no obvious new user (applicable only to buildings capable of beneficial use) use).

Repair scheme in progress and (where applicable) end use or user identified; or functionally redundant buildings with new use agreed but not yet implemented.

NOTE Last year's priority category is shown in brackets (otherwise, New Entry is noted).

- CA Conservation Area LB Listed Building LPA Local Planning Authon NP National Park RPG Registered Park and 0 SM Scheduled Monumen UA Unitary Authority WHS World Heritage Site Conservation Area Listed Building Local Planning Authority National Park Registered Park and Garden Scheduled Monument

HERITAGE AT RISK 2017 / WEST MIDLANDS / WOLVERHAMPTON, CITY OF / BROMSGROVE

SITE NAME:	Worcester Street		
DESIGNATION:	Conservation Area	NEW ENTRY ?:	No
CONDITION:	Very bad	TREND:	Deteriorating
VULNERABILITY:	Medium	CONTACT:	Jon Beesley (LPA) 01902 555622

WORCESTERSHIRE

BRO	MSGR	OVE
-----	------	-----

	SITE NAME:	Temple of Theseus, Hagley Hall, Hagley	Doric temple of 1758 designed by James 'Athenian' Stewart. It stands in a Grade I registered landscape park
TIM	DESIGNATION:	Listed Building grade I, RPG grade I	800 metres north of Hagley Hall. It is separated from the rest of the estate by the A456; this relatively isolated location has rendered it vulnerable to vandalism so security
	CONDITION:	Poor	fencing has been erected. Discussions continue with the owner on a strategy to secure the future of the building. A
	OCCUPANCY:	N/A	new visitor centre on the estate gained planning permission
98-00-2005	PRIORITY CATEGORY:	C (C)	in 2014 but works have not started yet.
	OWNER TYPE:	Private	
ic England	LIST ENTRY NUMBER:	1348599	Contact: Katriona Byrne 0121 625 6858

~	SITE NAME:	Church of St Laurence, Bear Hill, Alvechurch, Alvechurch	Large parish church. Mostly rebuilt between 1860 and 186 by W Butterfield retaining only a C15 tower which was
	DESIGNATION:	Listed Place of Worship grade II*, CA	remodelled in 1676. Bady eroded sandstone is affected by damp, especially on the north side and in the tower. Rainwater goods are in poor condition and the leaded
	CONDITION:	Poor	windows are also deteriorating. The church was awarde Heritage Lottery Fund Grant for Places of Worship in
	PRIORITY CATEGORY:	D (C)	February 2017 to fund repairs which is currently in
- (FG-mass	OWNER TYPE:	Religious organisation	development.
	LIST ENTRY NUMBER:	1100225	Contact: Chris Miners 0121 625 6835
Ingland			

© Historic Engl

© Historic

	SITE NAME:	Christ Church, Catshill, Catshill and North Marlbrook	Large suburban parish church. Nave and west tower built in 1838 by Harvey Eginton and the east end of chancel and
	DESIGNATION:	Listed Place of Worship grade II	flanking chapels rebuilt by J A Chatwin in 1887, mostly in the Early English style. Red sandstone ashlar with slate
1	CONDITION:	Poor	roofs. The sandstone is heavily eroded with harmful vegetation growth. Many leaks have sprung from the faili parapet gutters.
Fall	PRIORITY CATEGORY:	A (A)	
11 11	OWNER TYPE:	Religious organisation	
	LIST ENTRY NUMBER:	1099541	Contact: Chris Miners 0121 625 6835

© Historic England



	SITE NAME:	Church of St Michael, Hanbury Road, Stoke	Large rural parish church. Nave with flanking aisles, chancel with four-stage south tower and north chapel. C12 core
3	DESIGNATION:	Listed Place of Worship grade I	with C13 additions and C19 rebuilding of north and west walls, and additions of entrance porch and vestry. Mostly
	CONDITION:	Poor	sandstone ashlar walls with plain tile roofs. The tower has structural problems with missing stonework on the south
1	PRIORITY CATEGORY:	C (C)	east corner and the shingled spire has bird damage holes. A
	OWNER TYPE:	Religious organisation	Heritage Lottery Fund Grant for Places of Worship has been applied for and a decision is due in September 2017.
LI	LIST ENTRY NUMBER:	1100179	Contact: Chris Miners 0121 625 6835

© Historic England

PRIORITY CATEGORIES

- Immediate risk of further rapid deterioration or loss of fabric; no А
- Immediate risk of further rapid deterioration or loss of fabric; solution agreed but not yet В implemented.
- C Slow decay; no solution agreed.
- D Slow decay; solution agreed but F not yet implemented.
 E Under repair or in fair to good repair, but no user identified; or under threat of vacancy with no obvious new user (applicable only to buildings capable of beneficial use) use).

Repair scheme in progress and (where applicable) end use or user identified; or functionally redundant buildings with new use agreed but not yet implemented.

NOTE Last year's priority category is shown in brackets (otherwise, New Entry is noted).

- CA Conservation Area LB Listed Building LPA Local Planning Authon NP National Park RPG Registered Park and 0 SM Scheduled Monumen UA Unitary Authority WHS World Heritage Site
 - Conservation Area Listed Building Local Planning Authority National Park Registered Park and Garden Scheduled Monument

HERITAGE AT RISK 2017 / WEST MIDLANDS / BROMSGROVE / MALVERN HILLS

	SITE NAME:	Church of St Bartholomew, Church Lane, Tardebigge, Tutnall and Cobley	Parish church. Nave, west tower and spire with Baroque bell stage from 1777 by Francis Hiorn. The chancel was added in 1880. The sandstone ashlar is heavily eroded. The
	DESIGNATION:	Listed Place of Worship grade II*	downpipes have leaked and seriously degraded the stone behind them.
m-P.	CONDITION:	Poor	
	PRIORITY CATEGORY:	C (C)	
	OWNER TYPE:	Religious organisation	
	LIST ENTRY NUMBER:	1100167	Contact: Chris Miners 0121 625 6835

© Historic England

© Historic England

	SITE NAME:	Hewell Grange, Tutnall and Cobley / Bentley Pauncefoot	Multi-phase landscape, including work influenced by 'Capability' Brown and Humphry Repton. Another major
	DESIGNATION:	Registered Park and Garden grade II*, 20 LBs, CA	period of activity took place towards the end of C19 when the current house was built. Post-war development by the Prison Service has had a major impact on the legibility of
	CONDITION:	Extensive significant problems	the design. A management plan and partnership with the County Gardens Trust has led to renewed interest in and
	VULNERABILITY:	High	care for the designed landscape, including restoration of a
	TREND:	Stable	bridge and the commissioning of a Statement of Significance for the earlier, ruined mansion at the heart of the
	NEW ENTRY ?:	No	landscape.
	OWNER TYPE:	Mixed, multiple owners	
	LIST ENTRY NUMBER:	1000886	Contact: Kim Auston 0117 975 0696

SITE NAME: Bromsgrove Town Centre, Centred on the High Street/Worcester Road, DESIGNATION: Conservation Area, 53 LBs NEW ENTRY ?: No CONDITION: TREND: Very bad Improving Mary Worsfold (LPA) 01527 881329 VULNERABILITY: Low CONTACT:

MALVERN HILLS

DE CC O PR	SITE NAME:	Stone Farmhouse and attached Hop Kiln, Bromyard Road, Broadwas	An attractive C15 timber framed farmhouse which originated as a cruck framed hall house and was enlarged in the C16 and C19; there is a late C19 brick hop kiln
	DESIGNATION:	Listed Building grade II*	attached on the rear gable. The building has a high quality medieval roof and timber framing. The condition of the
	CONDITION:	Very bad	hop kiln roof is very bad. The house roof tiling is very bad in places and the timber framing has frame members
	OCCUPANCY:	Part occupied/part in use	missing from the south gable and is in poor external
	PRIORITY CATEGORY:	A (A)	condition elsewhere.
	OWNER TYPE:	Private	
	LIST ENTRY NUMBER:	1082977	Contact: Katriona Byrne 0121 625 6858



SITE NAME:	Mythe Bridge (that part in Civil Parish of Bushley), Tewkesbury Road, Bushley	Road bridge over the River Severn. Built 1823-26 by Thomas Telford. Cast iron bridge of six segmental arched lattice beams, latticed roadway beam with latticed
DESIGNATION:	Listed Building grade II*	ironwork filling the spandrels. Each abutment has inner and outer sandstone piers separated by six brick arched tunnel
CONDITION:	Poor	vaults with cast iron colonettes. The ironwork of the balustrades is rusting at the connections. The sandstone
OCCUPANCY:	N/A	piers, especially above the roadway level, are severely
PRIORITY CATEGORY:	C (C)	fractured and eroded, and some have been covered in excessive and harmful ivy growth. Also included in the
OWNER TYPE:	Local authority	South West Heritage at Risk Register.
LIST ENTRY NUMBER:	1238445	Contact: John Ette 0117 975 0687

© Historic England

© Historic England

N:	Listed Building grade II*	ironwork filling the spandrels. Each abutr outer sandstone piers separated by six b
:	Poor	vaults with cast iron colonettes. The iron balustrades is rusting at the connections.
ť:	N/A	piers, especially above the roadway level
TEGORY:	C (C)	fractured and eroded, and some have be excessive and harmful ivy growth. Also ir
E:	Local authority	South West Heritage at Risk Register.
NUMBER:	1238445	Contact: John Ette 0117 975 0687

PRIORITY CATEGORIES

- Immediate risk of further rapid deterioration or loss of fabric; no А
- solution agreed. Immediate risk of further rapid deterioration or loss of fabric; В solution agreed but not yet implemented.
- C Slow decay; no solution agreed.

D

Е

use).

Slow decay: solution agreed but F not yet implemented. Under repair or in fair to good repair, but no user identified; or under threat of vacancy with no obvious new user (applicable only to buildings capable of beneficial use)

Repair scheme in progress and (where applicable) end use or user identified; or functionally redundant buildings with new use agreed but not yet implemented.

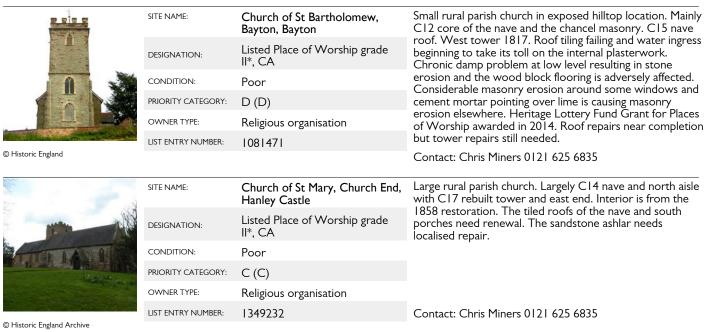
NOTE Last year's priority category is shown in brackets (otherwise, New Entry is noted).

- CA LB
- LPA
- NP RPG SM
- Conservation Area Listed Building Local Planning Authority National Park Registered Park and Garden Scheduled Monument
- UA Unitary Authority WHS World Heritage Site

HERITAGE AT RISK 2017 / WEST MIDLANDS / MALVERN HILLS

	SITE NAME:	Chapel and Cloister at the Convent of the Holy Name, Ranelagh Road, Malvern	Former chapel designed by Comper & Bucknell in 1891-3 which forms part of a complex of buildings associated with the former Convent of the Holy Name. The building has
LA A A ATT	DESIGNATION:	Listed Building grade II*, CA	been redundant for some years following the closure of the convent. The site is subject to applications for residential
	CONDITION:	Poor	redevelopment, however the chapel is suffering from
	OCCUPANCY:	Vacant/not in use	blocked gutters and poor roofs. The future of the chapel will be an integral part of any successful proposals for the
	PRIORITY CATEGORY:	C (C)	redevelopment of the area.
	OWNER TYPE:	Commercial company	
© Historic England	LIST ENTRY NUMBER:	1082736	Contact: Steven McLeish 0121 625 6884
	SITE NAME:	Church of St John, Mamble	The Blount Chapel on the north side of the chancel has
	DESIGNATION:	Listed Place of Worship grade I	been roofless for a long while. The bricks are starting to show severe effervescence (crystalline deposits on the
	CONDITION:	Poor	bricks) at high level possibly as a result of the rebuilding of the brick and tile coping of the wall head. Harmful ivy
	PRIORITY CATEGORY:	C (C)	growth is a problem on the north side of this chapel.
	OWNER TYPE:	Religious organisation	
	LIST ENTRY NUMBER:	1081406	Contact: Chris Miners 0121 625 6835

© Historic England Archive



© Historic England Archive

	SITE NAME:	Priory Church of St Mary and St Michael, Church Street, Malvern	Large medieval priory church which dominates the centre of Malvern. Overall in fair condition but there is a major
	DESIGNATION:	Listed Place of Worship grade I, CA	problem with the medieval stained glass which needs urgent repair. Other problems are the high level stonework of the tower and the high level masonry of the
	CONDITION:	Very bad	windows on the south side.
	PRIORITY CATEGORY:	C (New entry)	
11	OWNER TYPE:	Religious organisation	
	LIST ENTRY NUMBER:	1082794	Contact: Chris Miners 0121 625 6835

© Historic England

PRIORITY CATE	GORIES
---------------	--------

- Immediate risk of further rapid deterioration or loss of fabric; no
- solution agreed. Immediate risk of further rapid В deterioration or loss of fabric; solution agreed but not yet implemented.
- C Slow decay; no solution agreed.
- Slow decay; solution agreed but $\ \ F$ not yet implemented.

D

Е

Under repair or in fair to good repair, but no user identified; or under threat of vacancy with no obvious new user (applicable only to buildings capable of beneficial use)

Repair scheme in progress and (where applicable) end use or user identified; or functionally redundant buildings with new use agreed but not yet implemented.

NOTE Last year's priority category is shown in brackets (otherwise, New Entry is noted).

- Conservation Area Listed Building CA
- LB I PA
- Local Planning Authority National Park NP
- RPG Registered Park and Garden Scheduled Monument
- SM
- UA WHS Unitary Authority World Heritage Site

HERITAGE AT RISK 2017 / WEST MIDLANDS / MALVERN HILLS

	SITE NAME:	Church of St James, Norton, Norton Juxta Kempsey	Rural parish church. The nave and chancel are Norman, the lower parts of the west tower are CI4. Restored in
	DESIGNATION:	Listed Place of Worship grade II*	1874-75 with a modern church hall added on the north side. The lias stonework on the south west diagonal
	CONDITION:	Poor	buttress of the tower has fallen and further stone falls present a danger to the public.
	PRIORITY CATEGORY:	A (A)	
	OWNER TYPE:	Religious organisation	
	LIST ENTRY NUMBER:	1242858	Contact: Chris Miners 0121 625 6835

© Historic England

SITE NAME:	Enclosure 110 yards (100 metres) north of St Bartholomew's Church, Grimley			
DESIGNATION:	Scheduled Monu	ment	LIST ENTRY NUMBER:	1005296
CONDITION:	Unknown		TREND:	Unknown
PRINCIPAL VULNERABILITY:	Arable ploughing		NEW ENTRY?:	No
OWNER TYPE:	Religious organisation		CONTACT:	Aimee Henderson 0121 625 6854
SITE NAME:	Enclosure west o	of Church Farm, Grimley		
DESIGNATION:	Scheduled Monu	ment	LIST ENTRY NUMBER:	1005315
CONDITION:	Unknown		TREND:	Unknown
PRINCIPAL VULNERABILITY:	Arable ploughing		NEW ENTRY?:	No
OWNER TYPE:	Religious organisa	ation	CONTACT:	Aimee Henderson 0121 625 6854
SITE NAME:	Moated site at Earl's Court, Rushwick			
DESIGNATION:	Scheduled Monument		LIST ENTRY NUMBER:	1017229
CONDITION:	Generally unsatisfactory with major localised problems		TREND:	Declining
PRINCIPAL VULNERABILITY:	Scrub/tree grow	rth	NEW ENTRY?:	No
OWNER TYPE:	Other not for pro	ofit group	CONTACT:	Aimee Henderson 0121 625 6854
	SITE NAME:	Witley Court, Great Witley / Hillhampton / Little Witley	Pre-eminent C19 landscape in multiple ownership. Pa the registered park and garden are well cared for but	
	DESIGNATION:	Registered Park and Garden grade II*, 18 LBs, SM	are concerns about intrusive development in the park loss of parkland trees. The park is lacking in a Conserv Management Plan to inform future land management a	trees. The park is lacking in a Conservatio n to inform future land management and
	CONDITION:	Generally unsatisfactory with major localised problems	potential develop	oment.
Chines K	VULNERABILITY:	High		
Contractor and	TREND:	Declining		
© Historic England	NEW ENTRY ?:	No		
	OWNER TYPE:	Mixed, multiple owners		
	LIST ENTRY NUMBER:	1000901	Contact: Kim Au	iston 0117 975 0696

SITE NAME:	Tenbury Wells, Tenbury		
DESIGNATION:	Conservation Area, 55 LBs, part in SM	NEW ENTRY?:	No
CONDITION:	Very bad	TREND:	Improving
VULNERABILITY:	Medium	CONTACT:	Nicky Wardroper (LPA) 01684 862257

PRIORITY CATEGORIES

Immediate risk of further rapid deterioration or loss of fabric; no А

- Immediate risk of further rapid deterioration or loss of fabric; solution agreed but not yet В
- implemented. C Slow decay; no solution agreed.

 D Slow decay; solution agreed but F not yet implemented.
 E Under repair or in fair to good repair, but no user lidentified; or under threat of vacancy with no obvious new user (applicable only to buildings capable of beneficial use) use).

Repair scheme in progress and (where applicable) end use or user identified; or functionally redundant buildings with new use agreed but not yet implemented.

NOTE Last year's priority category is shown in brackets (otherwise, New Entry is noted).

- CA Conservation Area LB Listed Building LPA Local Planning Authon NP National Park RPG Registered Park and 0 SM Scheduled Monumen UA Unitary Authority WHS World Heritage Site
 - Conservation Area Listed Building Local Planning Authority National Park Registered Park and Garden Scheduled Monument

HERITAGE AT RISK 2017 / WEST MIDLANDS / REDDITCH / WORCESTER

REDDITCH			
SITE NAME:	Park Wood Camp, Ipsley		
DESIGNATION:	Scheduled Monument	LIST ENTRY NUMBER:	1005334
CONDITION:	Generally satisfactory but with significant localised problems	TREND:	Declining
PRINCIPAL VULNERABILITY:	Scrub/tree growth	NEW ENTRY?:	No
OWNER TYPE:	Local authority	CONTACT:	Neil Rimmington 0121 625 6856
SITE NAME:	Feckenham manorial moated site, Feckenham		
SITE NAME: DESIGNATION:	Feckenham manorial moated site, Feckenham Scheduled Monument	LIST ENTRY NUMBER:	1018361
	•	LIST ENTRY NUMBER:	1018361 Improving
DESIGNATION:	Scheduled Monument Generally satisfactory but with significant localised		

WORCESTER

	SITE NAME:	City walls: section extending 130 feet (40 metres) from the back of No. 27 New Street to Windsor Row	Single section of the medieval city walls. A variety of repair and maintenance has taken place along the city walls in the past. A conservation management plan for the medieval defences has also been completed. Sections of the wall
	DESIGNATION:	Scheduled Monument, CA	have been repaired with Historic England grant aid. The section which remains at risk is affected by damaging plant
	CONDITION:	Poor	growth, it extends 40 metres from the back of number 27 New Street to Windsor Row.
and a surely	OCCUPANCY:	N/A	
- Contractor	PRIORITY CATEGORY:	A (A)	
© Historic England	OWNER TYPE:	Mixed, multiple owners	
	LIST ENTRY NUMBER:	1005282	Contact: Aimee Henderson 0121 625 6854

© Historic England	SITE NAME:	Edgar Tower entrance to the Cathedral Close	Gatehouse at the east side of the College Green part of the Worcester Cathedral Precincts. The monument survives as
	DESIGNATION:	Scheduled Monument, LB grade I, CA	a gatehouse tower that was rebuilt between 1300 and 1335, remodelled in 1369 and restored during the late 19th century. The gatehouse is constructed from coursed red
	CONDITION:	Poor	sandstone with a concealed tile roof. It is rectangular in plan with octagonal embattled towers at each corner. There have been falls of sandstone and structural instabil
	OCCUPANCY:	Occupied/in use	
	PRIORITY CATEGORY:	B (B)	in the towers. The south side is under repair. An application for Historic England grant aid has been
	OWNER TYPE:	Religious organisation	submitted for repairs to the north side.
	LIST ENTRY NUMBER:	1005306	Contact: Chris Miners 0121 625 6835



SITE NAME:	Church of St Helen, Fish Street, Worcester	Although its foundation predates that of the Anglo Saxon Diocese of c675, the church of St Helen dates primarily
DESIGNATION:	Listed Place of Worship grade II*, CA	from C15 and consists of a nave and chancel with aisles, a south porch and a west tower. Several campaigns of repai and alteration were carried out in C19 which accounts for
CONDITION:	Very bad	its existing Decorated Gothic exterior. The presence of iron metal cramps in conjunction with the red sandstone
PRIORITY CATEGORY:	D (D)	used for rebuilding is causing accelerated deterioration and
OWNER TYPE:	Religious organisation	failure of the facework. A Heritage Lottery Fund Grant for Places of Worship to assist with funding repair work was
LIST ENTRY NUMBER:	1389795	awarded in 2016.

© Historic England

Contact: John Tiernan 0121 625 6839

PRIORITY CATEGORIES

Immediate risk of further rapid deterioration or loss of fabric; no А

- Immediate risk of further rapid deterioration or loss of fabric; solution agreed but not yet В implemented.
- C Slow decay; no solution agreed.

 D Slow decay; solution agreed but F not yet implemented.
 E Under repair or in fair to good repair, but no user identified; or under threat of vacancy with no obvious new user (applicable only to buildings capable of beneficial use) use).

Repair scheme in progress and (where applicable) end use or user identified; or functionally redundant buildings with new use agreed but not yet implemented.

NOTE Last year's priority category is shown in brackets (otherwise, New Entry is noted).

- CA LB

- Conservation Area Listed Building Local Planning Authority National Park Registered Park and Garden Scheduled Monument LB Listed Building LPA Local Planning Autho NP National Park RPG Registered Park and 0 SM Scheduled Monumen UA Unitary Authority WHS World Heritage Site

HERITAGE AT RISK 2017 / WEST MIDLANDS / WORCESTER / WYCHAVON

SITE NAME:	Lowesmoor, Worcester		
DESIGNATION:	Conservation Area, 15 LBs	NEW ENTRY ?:	No
CONDITION:	Very bad	TREND:	Improving
VULNERABILITY:	Medium	CONTACT:	James Dinn (LPA) 01905 721132

The Almonry, Merstow Green,

Listed Building grade I, CA

Abbot Chyryton wall, Boat

Scheduled Monument and Listed

Evesham

Very bad

1302722

C (C)

SITE NAME:

CONDITION:

OCCUPANCY:

OWNER TYPE:

PRIORITY CATEGORY:

LIST ENTRY NUMBER:

Occupied/in use

Local authority

Lane, Evesham

Building grade II

1005501 and 1350435

Very bad

N/A

A (A)

Private

WYCHAVON

•			
	SITE NAME:	31 High Street, Droitwich Spa	The solar wing of a C14 timber framed town house. The
	DESIGNATION:	Listed Building grade II*, SM, CA	front range is rendered but incorporates exceptional timber work in the roof and ceiling structures. C17
	CONDITION:	Very bad	extensions to the rear are in very bad condition with structural failure to the timber frame and walls. Failed
	OCCUPANCY:	Part occupied/part in use	rainwater goods and a roof in poor condition are letting
	PRIORITY CATEGORY:	D (C)	water into the structure and rotting the frame. The building is only partly occupied. A scheme to convert and upgrade
	OWNER TYPE:	Private	for use as an office, retail units and a residential unit has been approved. An Historic England Repair Grant was
	LIST ENTRY NUMBER:	1296659	accepted in 2017 to undertake repairs.
			Contact: Chris Miners 0121 625 6835

The building is run as a museum, but is in bad condition due to the clear signs of structural instability of the timber

looking to apply for a Heritage Lottery Fund grant,

Contact: Chris Miners 0121 625 6835

exhibits it holds.

frame. Much of the stone slate roofing is nearing the end of

its life and the timber frame has developed weaknesses and rot, particularly at sole plate level. The museum is currently

supporting repairs to the building and rejuvenation of the

Part of the outer precinct wall of Evesham Abbey, built by

Previous grant aided consolidation has partially failed due

to vandalism. Some parts of wall still in very bad condition, and wall footings are diminishing. Discussions are ongoing

Abbot William de Chyryton between 1317 and 1344,

which originally extended from the river to the Abbey

with associated parties to agree a long term solution.

Contact: Neil Rimmington 0121 625 6856

© Historic England



© Historic England



0	Historic	England



© Historic England

		-
SITE NAME:	Abbot Reginalds Wall, Evesham Abbey, Evesham	Abbot Reginalds wall forms part of the main ecclesiastical complex of Evesham Abbey, fragments of which still
DESIGNATION:	Scheduled Monument and Listed Buildings - I grade I; I grade II*, CA	survive. The rebuilding of the collapsed section and repairs to adjoining wall have been completed with grant aid. Sections of wall are still in poor condition and in need of ar overall repair strategy. This is potentially going to be
CONDITION:	Very bad	addressed through a Heritage Lottery Fund bid, currently underway, administered by the Evesham Abbey Trust.
OCCUPANCY:	N/A	under way, administered by the Evesitam Abbey Trust.
PRIORITY CATEGORY:	C (C)	
OWNER TYPE:	Private, multiple owners	
LIST ENTRY NUMBER:	1005298 and 1081349; 1081350	Contact: Aimee Henderson 0121 625 6854

PRIORITY CATEGORIES

Immediate risk of further rapid deterioration or loss of fabric; no

- solution agreed. Immediate risk of further rapid В deterioration or loss of fabric; solution agreed but not yet implemented.
- C Slow decay; no solution agreed.
- Slow decay; solution agreed but $\ \ F$ not yet implemented.

D

Е

Under repair or in fair to good repair, but no user identified; or under threat of vacancy with no obvious new user (applicable only to buildings capable of beneficial use)

Repair scheme in progress and (where applicable) end use or user identified; or functionally redundant buildings with new use agreed but not yet implemented.

NOTE Last year's priority category is shown in brackets (otherwise, New Entry is noted).

- Conservation Area Listed Building CA
- LB I PA
- Local Planning Authority National Park NP
- RPG Registered Park and Garden Scheduled Monument
- SM
- ÍΙΑ
- Unitary Authority World Heritage Site WHS

HERITAGE AT RISK 2017 / WEST MIDLANDS / WYCHAVON

	SITE NAME:	Westwood House, Westwood	A grand hunting lodge from 1612 now converted to
	DESIGNATION:	Listed Building grade I, RPG grade II	apartments. Square core with added diagonal wings of three and four storeys. Brick with sandstone dressings and very ornate slate covered roofs. There are now growing
	CONDITION:	Poor	problems with the wall structure, windows and roof.
	OCCUPANCY:	Part occupied/part in use	
	PRIORITY CATEGORY:	C (C)	
all marks	OWNER TYPE:	Private, multiple owners	
© Historic England	LIST ENTRY NUMBER:	1173950	Contact: Chris Miners 0121 625 6835
Martin 1			



SITE NAME:	Church of St James, Bredicot, Bredicot	Tiny church in the old rectory garden with three-bay nave/chancel, south porch and bellcote. Walls are rubble
DESIGNATION:	Listed Place of Worship grade II	with ashlar stone dressings and tiled roof. Restored in 1843 by Perkins. The sandstone of the window masonry is
CONDITION:	Poor	heavily eroded and falling apart.
PRIORITY CATEGORY:	A (A)	
OWNER TYPE:	Religious organisation	
LIST ENTRY NUMBER:	1117084	Contact: Chris Miners 0121 625 6835
	DESIGNATION: CONDITION: PRIORITY CATEGORY: OWNER TYPE:	DESIGNATION: Listed Place of Worship grade II CONDITION: Poor PRIORITY CATEGORY: A (A) OWNER TYPE: Religious organisation

© Historic England

©

	SITE NAME:	Church of St John the Baptist, Church Walk, Crowle, Crowle	The original medieval church was demolished and rebuilt in the 1880s to designs by Frederick Preedy in the Decorated
	DESIGNATION:	Listed Place of Worship grade II*, CA	style with a tall west tower. The church is constructed from lias limestone rubble with ashlar stone dressings under a plain clay tile roof with decorative ridges. The roof
	CONDITION:	Poor	and rainwater goods are in poor condition and minor repairs are required to the stonework. A Heritage Lottery
	PRIORITY CATEGORY:	C (C)	Fund Repair Grant for Places of Worship was offered in
	OWNER TYPE:	Religious organisation	February 2013 but not accepted, and therefore no work has resulted.
	LIST ENTRY NUMBER:	1081275	Contact: Chris Miners 0121 625 6835

© Historic England

-au	SITE NAME:	Church of St Nicholas, Dormston	Small rural medieval parish church. Simple nave and chancel with a timber framed west tower that received a Heritage
1. A	DESIGNATION:	Listed Place of Worship grade I	Lottery Fund and Historic England Repair Grant for Places of Worship in 2011. Persistent high levels of damp at low
-	CONDITION:	Poor	level in the nave and north chancel walls is now an urgent problem.
	PRIORITY CATEGORY:	C (New entry)	
	OWNER TYPE:	Religious organisation	
10 - mar	LIST ENTRY NUMBER:	1116851	Contact: Chris Miners 0121 625 6835

© Historic England



SITE NAME:	Church of St Andrew, St Andrew's Street, Droitwich Spa, Droitwich Spa	Large parish church in the centre of Droitwich. Sandstone ashlar with roofs of mixed materials. Nave and chancel flanked by tall aisles, with a truncated integral north tower
DESIGNATION:	Listed Place of Worship grade I, CA	set in the north range. A parish centre is attached on the south side. Tiled roof and the rainwater system of the north east chapel are leaking, causing decay in the C15
CONDITION:	Poor	ceiling below. Other roofs and high level walls were repaired with a Heritage Lottery Fund and Historic England
PRIORITY CATEGORY:	C (C)	Repair Grant of Places of Worship 11 years ago.
OWNER TYPE:	Religious organisation	
LIST ENTRY NUMBER:	1167974	Contact: Chris Miners 0121 625 6835

© Historic England

PRIORITY CATEGORIES

- Immediate risk of further rapid deterioration or loss of fabric; no А
- Immediate risk of further rapid deterioration or loss of fabric; solution agreed but not yet В implemented.
- C Slow decay; no solution agreed.
- D Slow decay; solution agreed but F not yet implemented.
 E Under repair or in fair to good repair, but no user identified; or under threat of vacancy with no obvious new user (applicable only to buildings capable of beneficial use) use).

Repair scheme in progress and (where applicable) end use or user identified; or functionally redundant buildings with new use agreed but not yet implemented.

NOTE Last year's priority category is shown in brackets (otherwise, New Entry is noted).

- CA Conservation Area LB Listed Building LPA Local Planning Authon NP National Park RPG Registered Park and 0 SM Scheduled Monumen UA Unitary Authority WHS World Heritage Site

 - Conservation Area Listed Building Local Planning Authority National Park Registered Park and Garden Scheduled Monument

HERITAGE AT RISK 2017 / WEST MIDLANDS / WYCHAVON

	SITE NAME:	Church of St Michael, Main Street, South Littleton, South Littleton	Small parish church with a c1200 nave, C14 chancel and north transept, and C15 west tower and south porch. Roofs, porch and chancel severely restored by Preedy in
	DESIGNATION:	Listed Place of Worship grade II*, CA	1883. Lias coursed rubble with limestone ashlar dressings and clay tiled roof. Repairs to the stonework on the north side and the top of the tower have been completed. Work
	CONDITION:	Poor	at the lower levels of the tower still remains to be completed.
	PRIORITY CATEGORY:	D (A)	completed.
	OWNER TYPE:	Religious organisation	
© Historic England	LIST ENTRY NUMBER:	1081303	Contact: Chris Miners 0121 625 6835

SITE NAME:	Settlement site NNE of Fernhill Farm, Charlton			
DESIGNATION:	Scheduled Monument	LIST ENTRY NUMBER:	1005287	
CONDITION:	Generally unsatisfactory with major localised problems	TREND:	Unknown	
PRINCIPAL VULNERABILITY:	Arable ploughing	NEW ENTRY ?:	No	
OWNER TYPE:	Private	CONTACT:	Aimee Henderson 0121 625 6854	
SITE NAME:	Enclosures north east of Fernhill Farm, Charlton	n / Cropthorne		
DESIGNATION:	Scheduled Monument	LIST ENTRY NUMBER:	1005286	
CONDITION:	Unknown	TREND:	Unknown	
PRINCIPAL VULNERABILITY:	Arable ploughing	NEW ENTRY ?:	No	
OWNER TYPE:	Private	CONTACT:	Aimee Henderson 0121 625 6854	
SITE NAME:	Evesham Abbey (remains of), Evesham			
DESIGNATION:	Scheduled Monument, 4 LBs, CA	LIST ENTRY NUMBER:	1005297	
CONDITION:	Generally unsatisfactory with major localised problems	TREND:	Declining	
PRINCIPAL VULNERABILITY:	Deterioration - in need of management	NEW ENTRY?:	No	
OWNER TYPE:	Local authority	CONTACT:	Neil Rimmington 0121 625 6856	
SITE NAME:	Settlement site north of Spring Hill, Fladbury			
DESIGNATION:	Scheduled Monument	LIST ENTRY NUMBER:	1005352	
CONDITION:	Unknown	TREND:	Unknown	
PRINCIPAL VULNERABILITY:	Arable ploughing	NEW ENTRY?:	No	
OWNER TYPE:	Private, multiple owners	CONTACT:	Aimee Henderson 0121 625 6854	
SITE NAME:	Moated site 120 metres south east of Huntingdrop Farm, Hanbury			
DESIGNATION:	Scheduled Monument	LIST ENTRY NUMBER:	1017311	
CONDITION:	Extensive significant problems	TREND:	Declining	
PRINCIPAL VULNERABILITY:	Deterioration - in need of management	NEW ENTRY ?:	No	
OWNER TYPE:	Private	CONTACT:	Aimee Henderson 0121 625 6854	
site name:	Double ditched enclosure north east of Wick vi	illage, Wick		
DESIGNATION:	Scheduled Monument	LIST ENTRY NUMBER:	1005310	
CONDITION:	Unknown	TREND:	Unknown	
PRINCIPAL VULNERABILITY:	Arable ploughing	NEW ENTRY ?:	No	
OWNER TYPE:	Private	CONTACT:	Aimee Henderson 0121 625 6854	

PRIORITY CATEGORIES

Immediate risk of further rapid deterioration or loss of fabric; no А

- Immediate risk of further rapid deterioration or loss of fabric; solution agreed but not yet В
- implemented. C Slow decay; no solution agreed.

 D Slow decay; solution agreed but F not yet implemented.
 E Under repair or in fair to good repair, but no user identified; or under threat of vacancy with no obvious new user (applicable only to buildings capable of beneficial use) use).

Repair scheme in progress and (where applicable) end use or user identified; or functionally redundant buildings with new use agreed but not yet implemented.

NOTE Last year's priority category is shown in brackets (otherwise, New Entry is noted).

- CA Conservation Area LB Listed Building LPA Local Planning Authon NP National Park RPG Registered Park and 0 SM Scheduled Monumen UA Unitary Authority WHS World Heritage Site Conservation Area Listed Building Local Planning Authority National Park Registered Park and Garden Scheduled Monument

HERITAGE AT RISK 2017 / WEST MIDLANDS / WYCHAVON / WYRE FOREST

SITE NAME:

DESIGNATION:

CONDITION:

OCCUPANCY:

OWNER TYPE:

PRIORITY CATEGORY:

	SITE NAME:	Westwood Park, Westwood / Hampton Lovett	Gardens and pleasure grounds mostly late C19 and early C20. The vast majority of the park is in intensive cultivation
	DESIGNATION:	Registered Park and Garden grade II, 11 LBs	and stripped of parkland trees. There is some post-war development in the vicinity of the main house. Residential development and expansion of a business park affect
	CONDITION:	Generally unsatisfactory with major localised problems	setting, particularly to north and east.
and the second second	VULNERABILITY:	High	
	TREND:	Stable	
) Historic England	NEW ENTRY?:	No	
	OWNER TYPE:	Mixed, multiple owners	
	LIST ENTRY NUMBER:	1000899	Contact: Kim Auston 0117 975 0696

WYRE FOREST

© I

©Ні

	SITE NAME:	Severn Bridge including Flanking Arches and Balustrade, Bewdley	Bridge over the river Severn, 1798 by Thomas Telford. Mostly sandstone forming three arches over river, two
	DESIGNATION:	Listed Building grade I	towpath arches on south bank, 14 arches on north bank extending about 50 metres to south-east; balustrades on
	CONDITION:	Poor	river part of stone, cast iron on land. The stone balusterade is suffering extensive stone erosion as are the
	OCCUPANCY:	N/A	flanking piers. The cast iron is rusting badly.
	PRIORITY CATEGORY:	C (New entry)	
	OWNER TYPE:	Local authority	
Historic England	LIST ENTRY NUMBER:	1100000	Contact: Chris Miners 0121 625 6835

Churchill Forge, Churchill Lane,

Scheduled Monument and Listed

Churchill, Churchill and

Buildings - 3 grade II, CA

Part occupied/part in use

Private, multiple owners

Blakedown

Very bad

A (A)



© Historic England



	LIST ENTRY NUMBER:	1005274 and 1348320; 1100650; 1100651	Contact: Neil Rimmington 0121 625 6856
	SITE NAME:	Ribbesford House, Ribbesford	Mid C16 country house with late C17 and early C19
	DESIGNATION:	Listed Building grade II*	alterations. The building is largely unoccupied and has been neglected for many years with significant areas open to the
	CONDITION:	Very bad	elements. Urgent works are required in order to prevent
	OCCUPANCY:	Part occupied/part in use	
	PRIORITY CATEGORY:	A (A)	
	OWNER TYPE:	Private	
	LIST ENTRY NUMBER:	1329928	Contact: Cristina Gardiner 0121 625 6850

© Historic England Archive

SITE NAME: G	Gilgal, Stourport-on-Severn, East of Stourport Town Centre		
DESIGNATION: Co	Conservation Area	NEW ENTRY ?:	No
CONDITION: Ve	ery bad	TREND:	Deteriorating significantly
VULNERABILITY: M	1edium	CONTACT:	Peter Bassett (LPA) 01562 732928

PRIORITY CATEGORIES

Immediate risk of further rapid deterioration or loss of fabric; no А

- solution agreed. Immediate risk of further rapid deterioration or loss of fabric; В solution agreed but not yet implemented.
- C Slow decay; no solution agreed.
- Slow decay; solution agreed but F not yet implemented.

D

Е

Under repair or in fair to good repair, but no user identified; or under threat of vacancy with no obvious new user (applicable only to buildings capable of beneficial use).

Repair scheme in progress and (where applicable) end use or user identified; or functionally redundant buildings with new use agreed but not yet implemented.

NOTE Last year's priority category is shown in brackets (otherwise, New Entry is noted).

Early C19 hand forge building that made spades and

shovels, comprising three brick buildings, two water

plan addressing the condition of the monument and

principal risks is required and the spillway weir is the

component at greatest risk.

wheels, a dam and large mill pond. The forge is still in

working order and is managed by a small local trust. The

designation for the site has been reviewed in May 2016 and the buildings are now listed buildings only. The whole of

the site is a scheduled monument. An overall management

surviving plant, and identifying priority works to address the

- CA
- LB LPA
- Conservation Area Listed Building Local Planning Authority National Park NP
- RPG Registered Park and Garden Scheduled Monument
- SM
- UA Unitary Authority WHS World Heritage Site

HERITAGE AT RISK 2017 / WEST MIDLANDS / WYRE FOREST

SITE NAME:	Green Street, Kidderminster, Town centre		
DESIGNATION:	Conservation Area, LB grade II	NEW ENTRY ?:	Yes
CONDITION: Poor		TREND:	Deteriorating
VULNERABILITY:	Low	CONTACT:	Peter Bassett (LPA) 01562 732928
SITE NAME:	Ribbesford, 2 miles south of Bewdley		
DESIGNATION:	Conservation Area	NEW ENTRY ?:	Yes
CONDITION:	Very bad	TREND:	Deteriorating
VULNERABILITY:	Medium	CONTACT:	Peter Bassett (LPA) 01562 732928

PRIORITY CATEGORIES

Immediate risk of further rapid deterioration or loss of fabric; no А

- Immediate risk of further rapid deterioration or loss of fabric; solution agreed but not yet В
- implemented. C Slow decay; no solution agreed.

 D Slow decay; solution agreed but F not yet implemented.
 E Under repair or in fair to good repair, but no user identified; or under threat of vacancy with no obvious new user (applicable only to buildings capable of beneficial use) use).

Repair scheme in progress and (where applicable) end use or user identified; or functionally redundant buildings with new use agreed but not yet implemented.

NOTE Last year's priority category is shown in brackets (otherwise, New Entry is noted).

- CA Conservation Area LB Listed Building LPA Local Planning Authon NP National Park RPG Registered Park and 0 SM Scheduled Monumen UA Unitary Authority WHS World Heritage Site Conservation Area Listed Building Local Planning Authority National Park Registered Park and Garden Scheduled Monument

This document is one in a series of publications produced as part of Historic England's national **Heritage at Risk** programme. More information about **Heritage at Risk** and other titles in the series can be found at **HistoricEngland.org.uk/har**

Heritage at Risk Published October 2017 4th Floor, Cannon Bridge House 25 Dowgate Hill London EC4R 2YA © Copyright Historic England 2017 Product code: 52078



West Midlands Register 2017