# Heritage at **Risk**



South West Register 2022

# Contents

The Register	III
Criteria	
Key statistics	VI
Key to the entries	VII
Entries on the Register by local planning authority	IX
Bath and North East Somerset (UA)	I
Bournemouth Christchurch and Poole (UA)	3
Bristol, City of (UA)	5
Cornwall (UA)	7
Devon Dartmoor (NP) East Devon Exeter Exmoor (NP) Mid Devon North Devon South Hams Teignbridge Torridge West Devon Dorset (UA)	47 70 75 75 77 80 84 90 93 100
Gloucestershire	139
Cheltenham Cotswold Forest of Dean Gloucester Stroud Tewkesbury Isles of Scilly (UA) North Somerset (UA)	39  40  44  46  48  51  54
Plymouth, City of (UA)	161
Somerset Exmoor (NP) Mendip Sedgemoor Somerset West and Taunton South Somerset South Gloucestershire (UA) Swindon (UA) Torbay (UA)	165 168 173 177 181 185 188 190
Wiltshire (UA)	192

# THE REGISTER

The Heritage at Risk Register includes historic buildings and sites that are at risk of loss through neglect, decay or development, or are vulnerable to becoming so. It includes all types of designated heritage assets, including Conservation Areas, which are designated and assessed by Local Planning Authorities.

The aim of the Register is to focus attention on those places in greatest need. Historic England, in partnership with others, is able to help tackle heritage at risk. We work with owners, friends groups, developers and other stakeholders to find imaginative solutions for historic places and sites at risk across England.

More information about our role, the advice and funding available, and useful <u>publications</u> and <u>guidance</u> is available on our <u>website</u>.

# Criteria for inclusion on the Register

## **RISK ASSESSMENTS**

Heritage assets included on the Register are assessed according to the nature of the site. The risk assessment methodologies outlined below are based on factors which can threaten the different types of heritage assets and lead to them becoming at risk.

## **BUILDINGS AND STRUCTURES**

To be considered for inclusion on the Register, buildings or structures must be listed on the National Heritage List for England; and in secular (non-worship) use. And either:

- a grade I or II\* listed building, or
- a grade II listed building in London, or
- a structural scheduled monument with upstanding remains.

Buildings or structures are assessed on the basis of condition and, where applicable, occupancy (or use) reflecting the fact that a building which is occupied is generally less vulnerable than one that is not.

Occupancy (or use) is assessed as 'vacant', 'partoccupied', 'occupied', 'not applicable', or occasionally, 'unknown'. Many structures fall into the 'not applicable' category, for example: ruins, walls, gates, headstones or boundary stones.

Condition is assessed as 'very bad', 'poor', 'fair' or 'good'. The condition of buildings or structures on the Register is typically very bad or poor, but can be fair or, very occasionally, good. This reflects the fact that some buildings or structures are vulnerable because they are empty, underused or face redundancy without a new use to secure their future. A few buildings remain on the Register in good condition whilst solutions are being implemented as a reminder of the need for monitoring, and to ensure that repair and re-use are seen through to completion.

Buildings or structures are removed from the Register when they are fully repaired/consolidated, and their future secured either through occupation and use, or through the adoption of appropriate management.

## PLACES OF WORSHIP

To be considered for inclusion on the Register, places of worship must be listed grade I, grade II\* or grade II on the National Heritage List for England and be used as a public place of worship at least six times a year.

The method used to assess whether a place of worship is at risk is essentially the same as that used to assess other historic buildings or structures (as outlined above), with one important difference: the criterion as to whether a building is occupied is not used as by their nature, places of worship are in use. Places of worship will be assessed as at risk and added to the Register if their condition is assessed to be very bad or poor.

It is often the case that only part of a church building, e.g. the tower or one of the aisles, is in very bad or poor condition, and it then becomes a matter of professional judgement whether this puts the whole building at risk. Usually if a major or a very significant element of a church is considered to be at risk then the judgement is made that the whole building is at risk and it is included in the Register.

Once on the Register, places of worship can move through the condition categories (e.g. from very bad to poor, to fair, even to good) as repairs are implemented and the condition improves, until they are fully repaired and can be removed from the Register. This means that there are some places of worship in good condition on the Register but with outstanding issues still to be resolved at the time when they were assessed.

## ARCHAEOLOGY

To be considered for inclusion on the Register, archaeological sites must be designated as scheduled monuments on the National Heritage List for England.

Archaeology assessments cover scheduled earthworks and buried archaeology.

The risk assessment is based on their condition and vulnerability, the trend in their condition, and their likely future vulnerability. A site's condition is expressed in terms of the scale and severity of adverse effects on it, ranging from 'extensive significant problems' to 'minor localised problems'. The trend will also be recorded as 'improving', 'stable', 'declining' or 'unknown'.

Archaeological entries are removed from the Register once sufficient progress has been made to address the identified issues, and a significant reduction in the level of risk has been demonstrated.

## PARKS AND GARDENS

To be considered for inclusion on the Register, parks and gardens must be designated as grade I, grade II\* or grade II on the National Heritage List for England. Parks and gardens are assessed in terms of their condition and vulnerability, the trend in their condition, and their likely future vulnerability. Steps being taken by owners to address problems are also taken into consideration.

Parks and gardens assessed as being at risk are typically affected by development and neglect. They have frequently been altered by development or are faced with major change. The original function of these landscapes has often changed and divided ownership leads to the loss of their cohesive historic design.

Park and garden entries are removed from the Register once steps have been taken to address issues and positive progress is being made.

## BATTLEFIELDS

To be considered for inclusion on the Register, battlefields must be included on the National Heritage List for England. Battlefields deemed to be at risk of loss of cultural significance are included on the Register.

Each battlefield is assessed against four key criteria:

• Landscape readability – is it possible to understand the context of the battle?

- Landscape features are hedgerows, walls and trees which had a significant impact on the battle still in place?
- Archaeological integrity is the archaeology of the battle being disturbed?
- Ambiance are activities such as development having a negative impact on the setting of the site?

Current condition, future vulnerability and trend are all taken into account.

Battlefields are removed from the Register either when damaging activities cease/are managed, or when threats recede due to effective planning.

## WRECK SITES

To be considered for inclusion on the Register, wrecks must be designated as protected wreck sites on the National Heritage List for England.

Wreck sites are assessed based on their condition and vulnerability, the trend in their condition, and their likely future vulnerability.

Wrecks are considered to be at risk if there is a significant likelihood of loss or further loss of historical, archaeological or artistic significance from it within the foreseeable future.

Wrecks are vulnerable to both environmental and human impacts. Risks that contribute to inclusion on the Register range from unauthorised access to erosion and fishing damage. The monitoring process ensures that the significance of the site is identified and maintained.

Wrecks are removed from the Register once an appropriate management and monitoring regime is operational.

## CONSERVATION AREAS

Once a year Historic England asks every local authority in England to consider the state of its conservation areas and fill in (and update as appropriate) risk assessment questionnaires for those that cause concern or are believed to no longer be at risk.

Conservation areas that are deteriorating or are in very bad or poor condition and not expected to change significantly in the next three years are defined as being at risk.

Categories for condition, vulnerability and trend are included for each conservation area on the Heritage at Risk Register. The approach taken to assess conservation areas at risk has been refined since the first survey in 2008/2009. Conservation areas identified as at risk in 2009 but not reassessed since using the revised methodology are included on the Register but with limited information.

Conservation area entries are removed from the Register once issues have been identified, plans put in place to address them, and positive progress is being made.

## THE EFFECT OF COVID-19 ON THE COLLECTION AND COLLATION OF THE STATISTICS USED FOR THE 2022 REGISTERS

Since early 2020, the Covid-19 pandemic has impacted on data collection and collation for both our staff and our local authority colleagues. As there was less disruption during the 2022 reporting year, we have been able to carry out more on-site checks of entries on, additions to and removals from the Register. Where this hasn't been possible deskbased assessments and updates have been carried out.

## Key Heritage at Risk Statistics for South West 2022

## **BUILDINGS AND STRUCTURES**

- Of the 22,516 grade I and II\* listed buildings (excluding places of worship) in England, 756 (3.4%) are on the Register. Of the 5,325 listed secular buildings in the South West 161 (3.0%) are on the Register.
- In addition to this, of the 6,995 scheduled monuments in the South West, 49 (0.7%) are on the Register assessed as structural scheduled monuments (i.e. using the buildings or structures methodology).
- I 3 building or structure entries (including structural scheduled monuments) have been removed from the previous South West Register (2021) for positive reasons and 10 have been added.

## **PLACES OF WORSHIP**

- Of the 14,792 listed places of worship in England, 919 (6.2%) are on the Register. Of the 2,923 listed places of worship in the South West 144 (4.9%) are on the Register.
- 10 places of worship entries have been removed from the previous South West Register (2021) for positive reasons and 14 have been added.

## ARCHAEOLOGY

- Of the 19,933 scheduled monuments in England, 1,961 (9.8%) are on the Register assessed as archaeology. Of the 6,995 scheduled monuments in the South West, 998 (14.1%) are on the Register assessed as archaeology.
- 57 archaeology entries have been removed from the previous South West Register (2021) for positive reasons, and 30 have been added.

## PARKS AND GARDENS

• Of the 1,699 registered parks and gardens in England 104 (6.1%) are on the Register. Of the 305 registered parks and gardens in the South West, 17 (5.6%) are on the Register.

• No park and garden entries have been removed for positive reasons or added to the previous South West Register (2021).

## BATTLEFIELDS

• Of the 47 registered battlefields in England, 3 (6.4%) are on the Register. None of the 10 registered battlefields in the South West are on the Register.

### WRECK SITES

• Of the 54 protected wreck sites around England's coast, 4 (7.4%) are on the Register. None of the 27 protected wreck sites in the South West are on the Register.

## **CONSERVATION AREAS**

- There are 490 conservation areas on the Register across England. Of these, 20 are in the South West.
- No conservation areas have been removed for positive reasons or added to the previous South West Register (2021).

## HISTORIC ENGLAND FUNDING

- £0.95 million in grant was spent on 46 entries (including conservation areas) on the South West Register during 2021/22.
- In addition, £0.40 million of Covid-19 pandemic recovery funding was spent on one entry.

Risk assessments of heritage assets are based on the nature of the site. Buildings and structures include structural scheduled monuments and listed buildings (excluding listed places of worship); archaeology assessments include earthworks and buried archaeology. Please note that some sites may have more than one entry under different risk assessment methodologies, for example if a site has more than one listing for its different elements or if it consists of both buried and structural remains.

2022 HAR data as at 11am 11 July 2022 2021 HAR data as at 12am 19 July 2021

## Key to the entries

The Register includes the following risk assessment types:

- Building or structure (for grade I and II\* listed Buildings, grade II listed buildings in London and structural scheduled monuments)
- Place of worship (for grade I, II\* and II listed buildings)
- Archaeology (for scheduled monuments earthworks and buried archaeology)
- Park and garden (for Registered parks and gardens)
- Battlefield (for Registered battlefields)
- Wreck site (for Protected wreck sites)
- Conservation area (for conservation areas)

(Please note not all assessment types appear in each of the regional registers.)

## ORDER OF ENTRIES

Please refer to the 'Contents' page to see the order that the Planning Authorities are presented in.

Please note that Unitary Authorities are ordered under their own names and may not appear in the same section as the other planning authorities in their ceremonial (or former) county.

Sites that straddle more than one local planning authority are included under the lead authority.

Within each planning authority, entries are grouped by risk assessment type in the following order:

- Buildings or structures
- Places of worship
- Archaeology
- Parks and gardens
- Battlefields
- Wreck sites
- Conservation areas

Within each risk assessment type, entries are ordered alphabetically by parish, locality and street/site name (except for conservation areas and protected wreck sites which are ordered by site name only).

## DESIGNATION/LISTING

The principal designation/listing type is noted for each entry:

- Listed Building (LB) grade I, II\* or II
- Scheduled Monument (SM)
- Registered Park and Garden (RPG) grade I, II\*
   or II
- Registered Battlefield (RB)
- Protected Wreck Site (PWS)
- Conservation Area (CA)

Any other listing types that also apply to the site are also noted (e.g. location within a World Heritage Site (WHS); where a LB or SM is sited within a CA or RPG; or where a CA contains many LBs or SMs).

If an entry is dual designated on the National Heritage List for England (i.e. it is both a listed building and a scheduled monument) the two designations will be joined with an 'and' (e.g. 'Scheduled Monument and Listed Building grade I').

The National Heritage List Entry Number is included for all entries (except conservation areas). If a site has dual list entries, all relevant List Entry Numbers are noted.

## CONDITION

For buildings (including places of worship), condition is graded as: 'very bad', 'poor', 'fair' and 'good'.

For sites that cover areas (scheduled monuments – archaeology assessments, parks and gardens, battlefields and wreck sites) one overall condition category is recorded. The category may relate only to the part of the site or monument that is at risk and not the whole site:

- extensive significant problems
- generally unsatisfactory with major localised problems
- generally satisfactory but with significant localised problems
- generally satisfactory but with minor localised problems
- optimal
- unknown (noted for a number of scheduled monuments that are below-ground and where their condition cannot be established)

For conservation areas, condition is categorised as: 'very bad', 'poor', 'fair' and 'optimal'.

If a site has suffered from heritage crime it is noted in the summary. Heritage crime is defined as any offence which harms the heritage asset or its setting and includes arson, graffiti, lead theft and vandalism.

## OCCUPANCY/USE

For buildings (excluding places of worship) that can be occupied or have a use, the main vulnerability is vacancy or under-use.

Occupancy (or use) is noted as follows:

- vacant (or not in use)
- part occupied (part in use)
- occupied (in use)
- unknown
- not applicable (for structural scheduled monuments)

## VULNERABILITY

Principal vulnerability is noted for archaeology assessments and may relate only to the part of the site that is at risk:

- animal burrowing
- arable ploughing
- coastal erosion
- collapse
- deterioration in need of management
- scrub/tree growth
- visitor erosion

For parks and gardens, battlefields, wreck sites and conservation areas, vulnerability is noted as 'high', 'medium' or 'low'.

## PRIORITY CATEGORY

Priority for action is assessed on a scale of A to F, where 'A' is the highest priority for a site which is deteriorating rapidly with no solution to secure its future, and 'F' is the lowest priority.

For buildings and structures and places of worship the following priority categories are used as an indication of trend and as a means of prioritising action:

- A Immediate risk of further rapid deterioration or loss of fabric; no solution agreed
- B Immediate risk of further rapid deterioration or loss of fabric; solution agreed but not yet implemented
- C Slow decay; no solution agreed
- D Slow decay; solution agreed but not yet implemented
- E Under repair or in fair to good repair, but no user identified; or under threat of vacancy with no obvious new user (applicable only to buildings capable of beneficial use)
- F Repair scheme in progress and (where applicable) end use or user identified; or functionally redundant buildings with new use agreed but not yet implemented

For battlefields and wreck sites the following priority categories are used as a means of prioritising action:

- A No action/strategy identified or agreed (where trend is declining or unknown)
- B Action/strategy agreed but not yet implemented (where trend is declining or unknown)
- C No action/strategy identified or agreed (where trend is stable or improving)
- D Action/strategy agreed but not yet implemented (where trend is stable or improving)
- E Monitoring as appropriate (any trend)
- F Action implemented/strategy underway/scheme in progress (any trend)

The priority category for the previous year for the entry is given in brackets, otherwise 'New entry' is noted.

'New entry – re-assessed' indicates an existing site on the Register that has been re-assessed using a different risk assessment methodology and is included on this year's Register under the new assessment type.

## TREND

Trend for archaeology entries, parks and gardens, battlefields and wreck sites may relate only to the part of the site that is at risk and is categorised as:

- declining
- stable
- improving
- unknown

For conservation areas trend is categorised as:

- deteriorating
- deteriorating significantly
- no significant change
- improving
- improving significantly
- unknown

## OWNERSHIP

A principal ownership category is given for each entry, and if sites are in divided ownership, a 'multiple' ownership category is noted.

## CONTACT

This is the member of the Historic England local team who acts as a first point of contact for the case, and to whom enquiries should be addressed.

For conservation areas, the contact is the conservation/planning officer at the relevant local planning authority (indicated by 'LPA').

- CA Conservation Area
- HE Historic England
- NLHF National Lottery Heritage Fund
- LB Listed Building
- LPA Local Planning Authority
- NP National Park
- PWS Protected Wreck Site
- RB Registered Battlefield
- RPG Registered Park and Garden
- SM Scheduled Monument
- UA Unitary Authority
- WHS World Heritage Site

# Entries on the Register by local planning authority

BATH AND NOATH LAST SOMERSET (UA)         I	Local planning authority	Building and structure entries	Place of worship entries	Archaeology entries	Park and garden entries	Battlefield entries	Wreck site entries	Conservation area entries
Somerset (JA)40600BOURNEYOUTCHENSTCHUCH AND POOLE (JA)Bournaudi Christchurch and Poole (JA)Bristol, City of (JA)52300Bristol, City of (JA)43100CORNVALL (JA)43100Cornwall (JA)47315000Burnoon (NP)2315000Bernoon (NP)021000Burnoon (NP)021000Burnoon (NP)021000Burnoon (NP)0237200Burnoon (NP)1313000Burnoon (NP)2372000Burnoon (NP)2372000Burnoon (NP)2313000Burnoon (NP)2372000Burnoon (NP)237000Burnoon (NP)2310000 <td>BATH AND NORTH EAST</td> <td>Somerset (UA)</td> <td>1</td> <td></td> <td>1</td> <td>1</td> <td></td> <td></td>	BATH AND NORTH EAST	Somerset (UA)	1		1	1		
Bournoul Christchuch ad Poole (UA)045000BRISOL City of (UA)S23000Brisol, City of (UA)Bath and North East Somerset (UA)00000CORWALL (UA)4719178100Corwall (UA)4719178100DEVON021000Ext Devon43156000Exter027000Mid Devon3010000North Devon5910000North Devon5910000North Devon5910000North Devon760000North Devon760000North Setson720000Cotseven760000ORSET UA1310000South Hans9100000Cotsevel710000South Setson200000South Setson110000South Setson200000		4	0	8	I	0	0	3
and Book (UA)         O         O         O         O           Bristol, City of (UA)         S         2         3         0         0         0           Bristol, City of (UA)         S         2         3         0         0         0           Bristol, City of (UA)         Bhit         0         0         0         0         0           Bristol, City of (UA)         Bhit         0         0         0         0         0           CORNVALL (UA)         0         0         0         0         0         0           Decon         2         3         156         0         0         0           Exter         0         2         7         0         0         0           Exter         0         15         0         0         0         0           South Hans         9         10         21         0         0         0           South Hans         9         10         20         0         0         0           South Hans         9         10         0         0         0         0           South Hans         9         10         0	BOURNEMOUTH CHRISTO	HURCH AND PO	OLE (UA)					
Brisol, City of (UA) / Bats and North East Somerset (UA)000Brisol, City of (UA) / Bats and North East Somerset (UA)000CORNVALL (UA)4719178100DEVON00000East Devon4321100East Devon4321100Exeter021000Exeter027000Ensori (NP)3015000North Devon3910000North Devon5910000Suth Hams91021000Torndge31131000West Devon7610000Dorset (UA)2433000Costwold4319000Costwold4319000Stroud4310000Stroud4310000Dest (UA)203000Stroud4310000Stroud4310000Stroud430000		0	4	5	0	0	0	2
Brisol Cay of (VA) / Bath and North East Somerset         0         0         1         0         0           CORNWALL (UA)         47         19         178         1         0         0           CORNWALL (UA)         47         19         178         1         0         0           Device         0         3         156         0         0         0           Device         0         2         1         0         0         0           Execer         0         2         7         0         0         0           Mid Devon         3         0         15         0         0         0           North Devon         5         9         10         0         0         0           South Hams         9         10         21         0         0         0           South Hams         9         10         2         0         0         0           South Hams         9         10         0         0         0         0           South Somerset (UA)         24         3         212         1         0         0           Concestor         7         0 </td <td>BRISTOL, CITY OF (UA)</td> <td></td> <td></td> <td></td> <td></td> <td></td> <td></td> <td></td>	BRISTOL, CITY OF (UA)							
and North East Somerset (UA)         0         0         1         0         0           CORNWALL (UA)         47         19         178         1         0         0           CORNWALL (UA)         47         19         178         1         0         0           DEVON         2         3         156         0         0         0           East Devon         4         3         21         1         0         0           Exeter         0         2         7         0         0         0           Keter         0         2         7         0         0         0           South Hams         9         10         21         0         0         0           South Hams         9         10         21         0         0         0           South Hams         9         10         20         0         0         0           South Hams         9         10         0         0         0         0           Corneyal         3         11         31         0         0         0           Corneyal         2         0         0 <td< td=""><td>Bristol, City of (UA)</td><td>5</td><td>2</td><td>3</td><td>0</td><td>0</td><td>0</td><td>1</td></td<>	Bristol, City of (UA)	5	2	3	0	0	0	1
CORNWALL (UA)         47         19         178         1         0         0           Cornwall (UA)         47         19         178         1         0         0           Dartmoor (NP)         2         3         156         0         0         0           East Devon         4         3         21         1         0         0         0           East Devon         4         3         21         1         0         0         0           Exeter         0         2         7         0         0         0         0           Mid Devon         3         0         15         0         0         0         0           South Hams         9         10         2         0         0         0         0           Vest Devon         7         6         10         0         0         0         0           Dorset (UA)         24         3         212         1         0         0         0           Chelpham         0         2         0         0         0         0         0           Gotostor         7         1         0	and North East Somerset	0	0	0	I	0	0	0
Derivation         Unitary (NP)         2         3         156         0         0         0           East Devon         4         3         21         1         0         0         0           East Devon         4         3         21         1         0         0         0           Exeter         0         2         7         0         0         0         0           Mid Devon         3         0         15         0         0         0         0           South Hams         9         10         21         0         0         0         0           South Hams         9         10         21         0         0         0         0           South Hams         9         10         21         0         0         0         0           South Hams         9         10         2         0         0         0         0           South Hams         9         10         0         0         0         0         0         0         0         0         0         0         0         0         0         0         0         0         0			1		I			
Dartmoor (NP)         2         3         156         0         0         0           East Devon         4         3         21         1         0         0           Exeter         0         2         1         0         0         0           Exetor (NP)         0         2         7         0         0         0           Mid Devon         3         0         15         0         0         0           South Hams         9         10         21         0         0         0           South Hams         9         10         21         0         0         0           Teigholdge         2         3         7         2         0         0           Toridge         3         11         31         0         0         0           Dorset (UA)         24         3         212         1         0         0           CLOCESTERSHIRE         I         0         0         0         0         0           Gloucester         7         1         0         0         0         0         0           Stroud         4         8	Cornwall (UA)	47	19	178		0	0	I
East Devon         4         3         21         1         0         0           Exeter         0         2         1         0         0         0           Exmoor (NP)         0         2         7         0         0         0           Mid Devon         3         0         15         0         0         0           North Devon         5         9         10         0         0         0           South Hams         9         0         21         0         0         0           South Hams         9         0         21         0         0         0           Torridge         23         37         2         0         0         0           DORSET (UA)         24         3         212         1         0         0           DORSET (UA)         24         3         212         1         0         0           GEUCESTERSHIRE         3         10         0         0         0         0           Cotswold         4         3         19         0         0         0           Stroud         4         8         3	· · ·			•				
Exeter         0         2         1         0         0         0           Exmoor (NP)         0         2         7         0         0         0           Mid Devon         3         0         15         0         0         0           Morth Devon         5         9         10         0         0         0         0           South Hams         9         10         21         0         0         0         0           Teighpridge         2         3         7         2         0         0         0           Vest Devon         7         6         10         0         0         0         0           DORSET (UA)         24         3         21         1         0         0           DORSET (UA)         24         3         219         0         0         0           GLOUCESTERSHIRE         I         0         0         0         0         0         0           Cotswold         4         3         19         0         0         0         0         0         0         0         0         0         0         0         0	Dartmoor (NP)	2	3	156	0	0	0	0
Exmoor (NP)         0         2         7         0         0           Mid Devon         3         0         15         0         0           North Devon         5         9         10         0         0           South Hams         9         10         21         0         0           Teignbridge         2         3         7         2         0         0           Torridge         3         11         31         0         0         0           DORSET (UA)         24         3         212         1         0         0           DORSET (UA)         24         3         212         1         0         0           GLOUCESTERSHIRE         5         0         0         0         0         0           GLOUCESTERSHIRE         3         19         0         0         0         0           Gloucester         7         1         0         0         0         0           Gloucester         7         1         0         0         0         0           Stesto S clill (UA)         2         0         34         0         0         0	East Devon	4	3	21		0	0	0
Exmoor (NP)         0         2         7         0         0           Mid Devon         3         0         15         0         0           North Devon         5         9         10         0         0           South Hams         9         10         21         0         0           Teignbridge         2         3         7         2         0         0           Torridge         3         11         31         0         0         0           DORSET (UA)         24         3         212         1         0         0           DORSET (UA)         24         3         212         1         0         0           GLOUCESTERSHIRE         5         0         0         0         0         0           GLOUCESTERSHIRE         3         19         0         0         0         0           Gloucester         7         1         0         0         0         0           Gloucester         7         1         0         0         0         0           Stesto S clill (UA)         2         0         34         0         0         0	Exeter	0	2		0	0	0	0
Mid Devon         3         0         15         0         0         0           North Devon         5         9         10         0         0         0           South Hams         9         10         21         0         0         0           South Hams         9         10         21         0         0         0           Torndge         2         3         7         2         0         0           West Devon         7         6         10         0         0         0           DORSET (UA)         24         3         212         1         0         0           DORSET (UA)         24         3         212         1         0         0           Cheltenham         0         2         0         0         0         0           GLOUCESTERSHIRE         1         0         0         0         0         0           Gloucester         7         1         0         0         0         0           Stroud         4         8         3         0         0         0           Stroud         4         8         3         <	Exmoor (NP)			7	0	0	0	0
North Devon         5         9         10         0         0         0           South Hams         9         10         21         0         0         0           Teignbridge         2         3         7         2         0         0           Torridge         3         11         31         0         0         0           Torridge         3         11         31         0         0         0           Vest Devon         7         6         10         0         0         0           DORSET (UA)         24         3         212         1         0         0           GLOUCESTERSHIRE           0         0         0         0           GLOUCESTERSHIRE           0         0         0         0           GLOUCESTERSHIRE           3         19         0         0         0           GLOUCESTERSHIRE          3         7         0         0         0         0           Gloucester         7         1         0         0         0         0         0           Stroud <td></td> <td></td> <td></td> <td></td> <td>1</td> <td></td> <td></td> <td>3</td>					1			3
South Hams         9         10         21         0         0           Teignbridge         2         3         7         2         0         0           Torridge         3         11         31         0         0         0           West Devon         7         6         10         0         0         0           Dorset (UA)         24         3         212         1         0         0           CLOCESTERSHIRE          0         2         0         0         0         0           Cotswold         4         3         19         0         0         0         0           Gloucester         7         1         0         0         0         0         0           Stroud         4         8         3         0         0         0         0           IEES OF SCILLY (UA)         2         0         34         0         0         0           IEES OF SCILLY (UA)         3         2         2         0         0         0           North Somerset (UA)         3         2         0         0         0           PVIMOUTH, CITY OF (								1
Teignbridge         2         3         7         2         0         0           Torridge         3         11         31         0         0         0           West Devon         7         6         10         0         0         0           DORSET (UA)         24         3         212         1         0         0           DORSET (UA)         24         3         212         1         0         0           GLOUCESTERSHIRE				21	0		0	0
Torridge         3         11         31         0         0         0           West Devon         7         6         10         0         0         0           DORSET (UA)         24         3         212         1         0         0           GLOUCESTERSHRE								
West Devon         7         6         10         0         0           DORSET (UA)         24         3         212         1         0         0           GLOUCESTERSHIRE								0
DORSET (UA)         24         3         212         1         0         0           GLOUCESTERSHIRE           0         2         0         0         0         0           Cheltenham         0         2         0         0         0         0         0           Cossold         4         3         19         0         0         0         0           Forest of Dean         4         3         7         0         0         0         0           Gloucester         7         1         0         0         0         0         0           Stroud         4         8         3         0         0         0         0           Isles of Scilly (UA)         2         0         34         0         0         0         0           North Somerset (UA)         1<								0
Dorset (UA)         24         3         212         1         0         0           GLOUCESTERSHIRE								
GLOUCESTERSHIRE           Cheltenham         0         2         0         0         0         0           Cotswold         4         3         19         0         0         0         0           Forest of Dean         4         3         7         0         0         0         0           Gloucester         7         1         0         0         0         0         0           Stoud         4         8         3         0         0         0         0           Stoud         2         0         34         0         0         0         0           Stes of Scilly (UA)         3         2         2         0         0         0         0           Plymouth, City of (UA) <td></td> <td>24</td> <td>3</td> <td>212</td> <td></td> <td>0</td> <td>0</td> <td>2</td>		24	3	212		0	0	2
Cheltenham         0         2         0         0         0         0           Cotswold         4         3         19         0         0         0         0           Forest of Dean         4         3         7         0         0         0         0           Gloucester         7         1         0         0         0         0         0           Stroud         4         8         3         0         0         0         0           Tewkesbury         8         2         7         0         0         0         0           Stroud         4         8         3         0         0         0         0           Tewkesbury         8         2         7         0         0         0           Stroud         4         8         3         0         0         0           Stes of Scilly (UA)         2         0         34         0         0         0           North Somerset (UA)         3         2         2         0         0         0           Somerset T         Exmoor (NP)         1         1         1         0		21		212	•			<u>L</u>
Cotswold         4         3         19         0         0         0           Forest of Dean         4         3         7         0         0         0         0           Gloucester         7         1         0         0         0         0         0           Stroud         4         8         3         0         0         0         0           Tewkesbury         8         2         7         0         0         0         0           Stes OF SCILLY (UA)         2         0         34         0         0         0         0           NORTH SOMERSET (UA)         2         0         34         0         0         0         0           North Somerset (UA)         3         2         2         0         0         0           PLYMOUTH, CITY OF (UA)         14         1         11         0         0         0           Somerset Set         2         0         15         0         0         0           Sedgemoor         2         9         9         1         0         0         0           South Somerset         8         11         4 <td></td> <td>0</td> <td>2</td> <td>0</td> <td>0</td> <td>0</td> <td>0</td> <td>0</td>		0	2	0	0	0	0	0
Forest of Dean         4         3         7         0         0         0           Gloucester         7         1         0         0         0         0           Stroud         4         8         3         0         0         0         0           Tewkesbury         8         2         7         0         0         0         0           ISLES OF SCILLY (UA)         2         0         34         0         0         0         0           Isles of Scilly (UA)         2         0         34         0         0         0         0           NORTH SOMERSET (UA)         3         2         2         0         0         0         0           PLYMOUTH, CITY OF (UA)         14         1         11         0         0         0         0           SOMERSET         Exmoor (NP)         2         0         15         0         0         0         0           Sedgemoor         2         9         9         1         0         0         0         0         0         0         0         0         0         0         0         0         0         0 <td< td=""><td></td><td></td><td></td><td></td><td></td><td></td><td></td><td>0</td></td<>								0
Gloucester         7         1         0         0         0           Stroud         4         8         3         0         0         0           Tewkesbury         8         2         7         0         0         0           Isles OF SCILLY (UA)         2         0         34         0         0         0           Isles of Scilly (UA)         2         0         34         0         0         0           NORTH SOMERSET (UA)         3         2         2         0         0         0           PLYMOUTH, CITY OF (UA)         3         2         2         0         0         0           Plymouth, City of (UA)         14         1         11         0         0         0           SOMERSET         Exmoor (NP)         2         0         15         0         0         0           Sedgemoor         2         9         9         1         0         0         0           Somerset West and Taunton         5         1         16         1         0         0         0           South Somerset         8         11         4         2         0         0								0
Stroud         4         8         3         0         0         0           Tewkesbury         8         2         7         0         0         0           ISLES OF SCILLY (UA)         1         2         0         34         0         0         0           Isles of Scilly (UA)         2         0         34         0         0         0         0           NORTH SOMERSET (UA)         3         2         2         0         0         0         0           NORTH SOMERSET (UA)         3         2         2         0         0         0         0           PLYMOUTH, CITY OF (UA)         14         1         11         0         0         0         0           SOMERSET         U         1         1         0         0         0         0           Somerset (NP)         2         0         15         0         0         0         0           Mendip         5         11         17         0         0         0         0           Somerset West and Taunton         5         1         16         1         0         0         0           SOUTH GLOUCESTE								
Tewkesbury         8         2         7         0         0         0           ISLES OF SCILLY (UA)         Isles of Scilly (UA)         2         0         34         0         0         0           Isles of Scilly (UA)         2         0         34         0         0         0           NORTH SOMERSET (UA)         3         2         2         0         0         0           PLYMOUTH, CITY OF (UA)         14         1         11         0         0         0           PLYMOUTH, City of (UA)         14         1         11         0         0         0           SOMERSET           15         0         0         0           Somerset NPP         2         0         15         0         0         0           Mendip         5         11         17         0         0         0           Somerset West and Taunton         5         1         16         1         0         0           South Somerset         8         11         4         2         0         0         0								2
ISLES OF SCILLY (UA)         2         0         34         0         0         0           Isles of Scilly (UA)         2         0         34         0         0         0         0           NORTH SOMERSET (UA)         3         2         2         0         0         0         0           PLYMOUTH, CITY OF (UA)         3         2         2         0         0         0         0           PLYMOUTH, CITY OF (UA)         14         1         11         0         0         0         0           SOMERSET         Exmoor (NP)         2         0         15         0         0         0           Sedgemoor         2         9         9         1         0         0         0           Somerset West and Taunton         5         1         16         1         0         0         0           South Somerset         8         11         4         2         0         0         0								0
Isles of Scilly (UA)         2         0         34         0         0         0           NORTH SOMERSET (UA)         3         2         2         0         0         0         0           PLYMOUTH, CITY OF (UA)         14         1         11         0         0         0         0           Plymouth, City of (UA)         14         1         11         0         0         0         0           SOMERSET           15         0         0         0         0           Mendip         5         11         17         0         0         0         0           Sedgemoor         2         9         9         1         0         0         0           Somerset West and Taunton         5         1         16         1         0         0         0           South Somerset         8         11         4         2         0         0         0         0			L					0
NORTH SOMERSET (UA)         3         2         2         0         0         0           PLYMOUTH, CITY OF (UA)         I         I         II         0         0         0         0           Plymouth, City of (UA)         I4         I         III         0         0         0         0           SOMERSET         Exmoor (NP)         2         0         I5         0         0         0           Mendip         5         III         I7         0         0         0           Sedgemoor         2         9         9         I         0         0           Somerset West and Taunton         5         I         I6         I         0         0           South Somerset         8         II         4         2         0         0		2	0	34	0	0	0	0
North Somerset (UA)         3         2         2         0         0         0           PLYMOUTH, CITY OF (UA)         14         1         11         0         0         0           Plymouth, City of (UA)         14         1         11         0         0         0           SOMERSET         Exmoor (NP)         2         0         15         0         0         0           Mendip         5         11         17         0         0         0         0           Sedgemoor         2         9         9         1         0         0         0           South Somerset West and Taunton         5         1         16         1         0         0           SOUTH GLOUCESTERSHIRE (UA)         U         4         2         0         0								
PLYMOUTH, CITY OF (UA)         14         1         11         0         0         0           SOMERSET		3	2	2	0	0	0	0
Plymouth, City of (UA)         14         1         11         0         0         0           SOMERSET           Exmoor (NP)         2         0         15         0         0         0           Mendip         5         11         17         0         0         0           Sedgemoor         2         9         9         1         0         0         0           Somerset West and Taunton         5         1         16         1         0         0         0           South Somerset         8         11         4         2         0         0         0           SOUTH GLOUCESTERSHIRE (UA)         I         4         2         0         0         0		5	-	L	0			Ū
SOMERSET           Exmoor (NP)         2         0         15         0         0         0           Mendip         5         11         17         0         0         0           Sedgemoor         2         9         9         1         0         0           Somerset West and Taunton         5         1         16         1         0         0           South Somerset         8         11         4         2         0         0           SOUTH GLOUCESTERSHIRE (UA)		14			0	0	0	0
Exmoor (NP)         2         0         15         0         0         0           Mendip         5         11         17         0         0         0         0           Sedgemoor         2         9         9         1         0         0         0           Somerset West and Taunton         5         1         16         1         0         0         0           South Somerset         8         11         4         2         0         0         0			· ·					
Mendip         5         11         17         0         0         0           Sedgemoor         2         9         9         1         0         0         0           Somerset West and Taunton         5         1         16         1         0         0         0           South Somerset         8         11         4         2         0         0         0           SOUTH GLOUCESTERSHIRE (UA)		2	0	15	0	0	0	0
Sedgemoor29100Somerset West and Taunton5116100South Somerset8114200SOUTH GLOUCESTERSHIRE (UA)								0
Somerset West and Taunton5II6I00South Somerset8II4200SOUTH GLOUCESTERSHIRE (UA)								0
Taunton5116100South Somerset8114200SOUTH GLOUCESTERSHIRE (UA)								
SOUTH GLOUCESTERSHIRE (UA)		5	I	16	I	0	0	I
	South Somerset	8	11	4	2	0	0	0
South Gloucestershire (UA)         7         2         3         2         0         0	SOUTH GLOUCESTERSHIR	E (UA)						
	South Gloucestershire (UA)	7	2	3	2	0	0	2
SWINDON (UA)	SWINDON (UA)							
Swindon (UA)         I         0         I0         0         0         0	Swindon (UA)		0	10	0	0	0	0
TORBAY (UA)	TORBAY (UA)							
Torbay (UA) 4 2 2 2 0 0	Torbay (UA)	4	2	2	2	0	0	0
DEVON								
Torbay (UA) / South     0     0     0     I     0     0	Hams <sup>†</sup>	0	0	0	I	0	0	0
WILTSHIRE (UA)	WILTSHIRE (UA)	1	1		1			
Wiltshire (UA)         I5         9         I44         I         0         0	Wiltshire (UA)	15	9	144	I	0	0	0

Local planning authority	Building and structure entries	Place of worship entries	Archaeology entries	Park and garden entries	Battlefield entries	Wreck site entries	Conservation area entries
		1					
TOTAL	210	144	988	17	0	0	20

 $^\dagger$  Sites that cross local planning authority boundaries

#### BATH AND NORTH EAST SOMERSET (UA)

	``	/	
	SITE NAME:	Footbridge, north of Sydney Gardens Road, Bath	This footbridge designed 1840-41 by Isambard Kingdom Brunel forms part of works to the London to Bristol train
	DESIGNATION:	Listed Building grade II*, RPG grade II, CA, WHS	line built 1836-41 which passed through Sydney Gardens, a 'subscription garden', established in 1795. Little altered and the last survivor of about 22 cast-iron bridges designed by
	CONDITION:	Poor	Brunel for the original Great Western Railway. The paint finish is no longer providing protection to the ironwork
	OCCUPANCY:	N/A	beneath with many areas of rust apparent.
	PRIORITY CATEGORY:	C (New entry)	
	OWNER TYPE:	Government or agency	
© Historic England	LIST ENTRY NUMBER:	1395282	Contact: Sarah Ball 0117 975 0666

m	SITE NAME:	Beckford's Tower, Bath	Beckford's Tower was built by William Beckford in 1826-7
	DESIGNATION:	Listed Building grade I, RPG grade II, CA, WHS	as a personal retreat which functioned both as an observatory and home for his art, furniture and book collections. Between 1997-2000, the tower and lantern
	CONDITION:	Poor	structure underwent a programme of significant structural
internet in the second second	OCCUPANCY:	Vacant/not in use	A Development Grant from the National Lottery Heritage
© Historic England	PRIORITY CATEGORY:	B (B)	
	OWNER TYPE:	Charity (heritage)	Development work has been completed and funding is
	LIST ENTRY NUMBER:	1394133	Contact: Sarah Ball 0117 975 0666
1 mart	OCCUPANCY: PRIORITY CATEGORY: OWNER TYPE:	Poor Vacant/not in use B (B) Charity (heritage)	structure underwent a programme of significant struct repairs. There is currently water ingress within the lan A Development Grant from the National Lottery Her Fund was offered at the end of 2019 and a Historic En Project Development grant was awarded in 2020. Development work has been completed and funding i being sought for the Repair Phase.



Ô

© Historic England Archive



© Historic Engla

SITE NAME:	King Edward's School, Broad Street, Bath	School dating from 1752. A scheme for hotel use was submitted but withdrawn in 2006. Works to repair the
DESIGNATION:	Listed Building grade II*, CA, WHS	roof have been successfully completed. The threat of decay has diminished but the building remains vacant. Permission for hotel use (granted in 2010 and renewed in 2013) has
CONDITION:	Fair	been implemented and Historic England engaged in further pre-app discussion to explore amendments to consent
OCCUPANCY:	Vacant/not in use	before comprehensive works begin.
PRIORITY CATEGORY:	E (E)	
OWNER TYPE:	Commercial company	
LIST ENTRY NUMBER:	1395027	Contact: Jacqueline Smith 0117 975 0667

X	SITE NAME:	Hinton Priory, Hinton Charterhouse	Early C13 Carthusian monastery, chapter house and refectory still standing. Later stables, coach house and
	DESIGNATION:	Scheduled Monument and Listed Buildings - 3 grade I, LB grade II	garden buildings incorporate earlier material and follow original complex layout of cloister and cells. All structures in use except chapter house, which is the area at risk.
	CONDITION:	Poor	Some parts are in need of a condition assessment.
OCCUPANCY	OCCUPANCY:	N/A	
Electron The	PRIORITY CATEGORY:	C (C)	
	OWNER TYPE:	Private	
land	LIST ENTRY NUMBER:	1007014 and 1136191; 1320809; 1129461	Contact: Sarah Ball 0117 975 0666

SITE NAME:	Camerton Romano-British town and associated prehistoric and early medieval monuments, Camerton				
DESIGNATION:	Scheduled Monument	LIST ENTRY NUMBER:	1013881		
CONDITION:	Extensive significant problems	TREND:	Stable		
PRINCIPAL VULNERABILITY:	Arable ploughing	NEW ENTRY ?:	No		
OWNER TYPE:	Private, multiple owners	CONTACT:	Alessandra Perrone 0117 975 1345		

#### PRIORITY CATEGORIES

#### Immediate risk of further rapid deterioration or loss of fabric; no А

- Immediate risk of further rapid deterioration or loss of fabric; solution agreed but not yet В implemented.
- C Slow decay; no solution agreed.

 D Slow decay; solution agreed but F not yet implemented.
 E Under repair or in fair to good repair, but no user identified; or under threat of vacancy with no obvious new user (applicable only to buildings capable of beneficial use) use).

Repair scheme in progress and (where applicable) end use or user identified; or functionally redundant buildings with new use agreed but not yet implemented.

NOTE Last year's priority category is shown in brackets (otherwise, New Entry is noted).

- CA LB LPA NP RPG SM
- Conservation Area Listed Building Local Planning Authority National Park Registered Park and Garden Scheduled Monument
- UA Unitary Authority WHS World Heritage Site

#### HERITAGE AT RISK 2022 / SOUTH WEST / BATH AND NORTH EAST SOMERSET (UA)

SITE NAME:	Roman road 720 yards (660 metres) long, north of Abbey Farm, Hinton Charterhouse					
DESIGNATION:	Scheduled Monument	LIST ENTRY NUMBER:	1005421			
CONDITION:	Extensive significant problems	TREND:	Declining			
PRINCIPAL VULNERABILITY:	Arable ploughing	Arable ploughing NEW ENTRY?: N				
OWNER TYPE:	Commercial company	Alessandra Perrone 0117 975 1345				
SITE NAME:	Stantonbury camp and adjacent sections of Wansd	yke, Marksbury				
DESIGNATION:	Scheduled Monument	LIST ENTRY NUMBER:	1002487			
CONDITION:	Generally unsatisfactory with major localised problems	TREND:	Declining			
PRINCIPAL VULNERABILITY:	Animal burrowing - extensive	NEW ENTRY?:	No			
OWNER TYPE:	Crown	CONTACT:	Alessandra Perrone 0117 975 1345			
SITE NAME:	Lansdown Roman camp, North Stoke					
DESIGNATION:	Scheduled Monument	LIST ENTRY NUMBER:	1005422			
CONDITION:	Generally satisfactory but with significant localised problems	TREND:	Declining			
PRINCIPAL VULNERABILITY:	Arable ploughing	NEW ENTRY?:	No			
OWNER TYPE:	Private	CONTACT:	Alessandra Perrone 0117 975 1345			
SITE NAME:	Little Down camp, North Stoke					
DESIGNATION:	Scheduled Monument	LIST ENTRY NUMBER:	1004677			
CONDITION:	Extensive significant problems	TREND:	Declining			
PRINCIPAL VULNERABILITY:	Arable ploughing	NEW ENTRY?:	No			
OWNER TYPE:	Private	CONTACT:	Alessandra Perrone 0117 975 1345			
SITE NAME:	Wansdyke: south east of Newbarn Farm, Norton I	Malreward				
DESIGNATION:	Scheduled Monument	LIST ENTRY NUMBER:	1003066			
CONDITION:	Generally satisfactory but with significant localised problems	TREND:	Declining			
PRINCIPAL VULNERABILITY:	Arable clipping	NEW ENTRY?:	No			
OWNER TYPE:	Private	CONTACT:	Alessandra Perrone 0117 975 1345			
SITE NAME:	Wansdyke: section 1230 yards (1120 metres) easts	wards from Burnt H	House Inn, Southstoke, Southstoke			
DESIGNATION:	Scheduled Monument, WHS	LIST ENTRY NUMBER:	1007003			
CONDITION:	Generally unsatisfactory with major localised problems	TREND:	Declining			
PRINCIPAL VULNERABILITY:	Gardening	NEW ENTRY?:	No			
OWNER TYPE:	Mixed, multiple owners	CONTACT:	Alessandra Perrone 0117 975 1345			
SITE NAME:	Roman villa at Upper Hayes, Wellow					
DESIGNATION:	Scheduled Monument	LIST ENTRY NUMBER:	1007002			
CONDITION:	Generally satisfactory but with minor localised problems	TREND:	Declining			
PRINCIPAL VULNERABILITY:	Arable clipping	NEW ENTRY?:	No			
OWNER TYPE:	Private	CONTACT:	Alessandra Perrone 0117 975 1345			

#### PRIORITY CATEGORIES

#### Immediate risk of further rapid deterioration or loss of fabric; no А

- Immediate risk of further rapid deterioration or loss of fabric; solution agreed but not yet В
- implemented. C Slow decay; no solution agreed.

 D Slow decay; solution agreed but F not yet implemented.
 E Under repair or in fair to good repair, but no user identified; or under threat of vacancy with no obvious new user (applicable only to buildings capable of beneficial use) use).

Repair scheme in progress and (where applicable) end use or user identified; or functionally redundant buildings with new use agreed but not yet implemented.

NOTE Last year's priority category is shown in brackets (otherwise, New Entry is noted).

- CA Conservation Area LB Listed Building LPA Local Planning Authon NP National Park RPG Registered Park and 0 SM Scheduled Monumen UA Unitary Authority WHS World Heritage Site Conservation Area Listed Building Local Planning Authority National Park Registered Park and Garden Scheduled Monument

#### HERITAGE AT RISK 2022 / SOUTH WEST / BATH AND NORTH EAST SOMERSET (UA) / BOURNEMOUTH CHRISTCHURCH AND POOLE (UA)

		. ,	
© Historic England	SITE NAME:	Lansdown Cemetery and Beckford's Tower	A cemetery consecrated in 1848, incorporating features of a former pleasure ground and ride created by William
	DESIGNATION:	Registered Park and Garden grade II, 4 LBs, CA, WHS	Beckford and the architect Henry Edmund Goodridge in c1825-7. Key design features have been neglected and are in declining condition including the Grotto Tunnel. The
	CONDITION:	Generally unsatisfactory with major localised problems	landscape has become fragmented as a result of different ownership. Beckford's Tower (II*) has also been placed at risk. The Beckford Tower Trust have secured funding via
	VULNERABILITY:	Medium	the Natoinal Lottery Heritage Fund (2019) and private
	TREND:	Stable	donation (2021) for restoration works and acquisition of the paddocks and grotto.
	NEW ENTRY ?:	No	
	OWNER TYPE:	Charity (heritage)	
	LIST ENTRY NUMBER:	1000563	Contact: Jo McAllister 0117 975 0696

SITE NAME:	Keynsham		
DESIGNATION:	Conservation Area, 53 LBs, SM	NEW ENTRY?:	No
CONDITION:	Very bad	TREND:	Deteriorating
VULNERABILITY:	Medium	CONTACT:	Adrian Neilson (LPA) 01225 477020
SITE NAME:	Midsomer Norton and Welton, Norton-Radstock		
DESIGNATION:	Conservation Area, 37 LBs	NEW ENTRY?:	No
CONDITION:	Very bad	TREND:	Improving
VULNERABILITY:	Medium	CONTACT:	Adrian Neilson (LPA) 01225 477020
SITE NAME:	Paulton (including Paulton Basin)		
DESIGNATION:	Conservation Area, 17 LBs	NEW ENTRY?:	No
CONDITION:	Very bad	TREND:	Deteriorating

#### BOURNEMOUTH CHRISTCHURCH AND POOLE (UA)

	SITE NAME:	Church of St John the Evangelist, Christchurch Road, Bournemouth	Flint-clad Victorian church. A Listed Places of Worship Roof Repairs Grant was awarded and stage 1 repairs to the roof and cast-iron rainwater goods completed in 2017. The
	DESIGNATION:	Listed Place of Worship grade II*, CA	west end and tower are also in a poor state, with crumbling stone and falling masonry, and funding is currently sought for this second phase.
	CONDITION:	Poor	
	PRIORITY CATEGORY:	C (C)	
	OWNER TYPE:	Religious organisation	
© Historic England	LIST ENTRY NUMBER:	1152799	Contact: Daniel Bashford 07824 103102



	SITE NAME:	Church of St Michael, Poole Road, Bournemouth	Substantial Victorian church with very large tower. This tower has significant problems and is difficult to access for
	DESIGNATION:	Listed Place of Worship grade II*, CA	maintenance. The rainwater goods are not taking water away and interior wall paintings are vulnerable to water ingress.
	CONDITION:	Poor	
	PRIORITY CATEGORY:	C (C)	
	OWNER TYPE:	Religious organisation	
	LIST ENTRY NUMBER:	1324732	Contact: Daniel Bashford 07824 103102

© Historic England

#### PRIORITY CATEGORIES

- Immediate risk of further rapid deterioration or loss of fabric; no А
- Immediate risk of further rapid deterioration or loss of fabric; solution agreed but not yet В implemented.
- C Slow decay; no solution agreed.

 D Slow decay; solution agreed but F not yet implemented.
 E Under repair or in fair to good repair, but no user identified; or under threat of vacancy with no obvious new user (applicable only to buildings capable of beneficial use) use).

Repair scheme in progress and (where applicable) end use or user identified; or functionally redundant buildings with new use agreed but not yet implemented.

NOTE Last year's priority category is shown in brackets (otherwise, New Entry is noted).

- CA LB
- LPA NP RPG SM
- Conservation Area Listed Building Local Planning Authority National Park Registered Park and Garden Scheduled Monument

- UA Unitary Authority WHS World Heritage Site

#### HERITAGE AT RISK 2022 / SOUTH WEST / BOURNEMOUTH CHRISTCHURCH AND POOLE (UA)

E VII	SITE NAME:	Church of St Clement, St Clement's Road, Bournemouth	A large Victorian church set in a public park. The tower roof is leaking badly and needs to be replaced. The
TT'	DESIGNATION:	Listed Place of Worship grade I	rainwater goods are inadequate to carry water away from the building and the masonry is showing signs of damp.
TTT I	CONDITION:	Poor	
The second	PRIORITY CATEGORY:	C (C)	
RESERVED IN	OWNER TYPE:	Religious organisation	
	LIST ENTRY NUMBER:	1324751	Contact: Daniel Bashford 07824 103102

#### © Historic England

	Stephen's Road, Bournemouth within a small, restricte	Monumental Victorian church with a faceted east end, set within a small, restricted site. There is some water	
H	DESIGNATION:	Listed Place of Worship grade I, CA	penetration, and there have been falls of interior masonry due to rusting ferramenta (iron fittings). The church has been subject to heritage crime in recent years.
	CONDITION:	Poor	
1 1 THE ATTENT	PRIORITY CATEGORY:	C (C)	
	OWNER TYPE:	Religious organisation	
	LIST ENTRY NUMBER:	1324756	Contact: Daniel Bashford 07824 103102

© Historic England

ITE NAME:				
	Two round barrows 300 yards (270 metres) north west of Double Dykes, Hengistbury Head			
DESIGNATION:	Scheduled Monument	LIST ENTRY NUMBER:	1002397	
CONDITION:	Generally unsatisfactory with major localised problems	TREND:	Declining	
RINCIPAL VULNERABILITY:	Scrub/tree growth	NEW ENTRY?:	No	
OWNER TYPE:	Local authority	CONTACT:	Daniel Bashford 07824 103102	
ITE NAME:	Round barrow cemetery on Barrow Hill 150 met	res south west of Br	ookvale Farm, Poole	
DESIGNATION:	Scheduled Monument	LIST ENTRY NUMBER:	1018029	
CONDITION:	Generally unsatisfactory with major localised problems	TREND:	Declining	
RINCIPAL VULNERABILITY:	Deterioration - in need of management	NEW ENTRY?:	No	
OWNER TYPE:	Mixed, multiple owners	CONTACT:	Daniel Bashford 07824 103102	
ITE NAME:	Bowl barrow on East Parley Common 610 metre	s south west of Fir G	irove Farm, Hurn	
DESIGNATION:	Scheduled Monument	LIST ENTRY NUMBER:	1016092	
	Enternation (Constant)			
CONDITION:	Extensive significant problems	TREND:	Declining	
CONDITION: RINCIPAL VULNERABILITY:	Animal burrowing - extensive	TREND: NEW ENTRY?:	Declining No	
			5	
RINCIPAL VULNERABILITY:	Animal burrowing - extensive	NEW ENTRY?: CONTACT:	No Daniel Bashford 07824 103102	
RINCIPAL VULNERABILITY: DWNER TYPE:	Animal burrowing - extensive Local authority Two bowl barrows at Gibbet Firs, 950 metres so	NEW ENTRY?: CONTACT:	No Daniel Bashford 07824 103102	
RINCIPAL VULNERABILITY:	Animal burrowing - extensive Local authority Two bowl barrows at Gibbet Firs, 950 metres so Works, Hurn	NEW ENTRY?: CONTACT: outh west and 1080 m	No Daniel Bashford 07824 103102 netres south west of Palmers Ford	
RINCIPAL VULNERABILITY:	Animal burrowing - extensive Local authority Two bowl barrows at Gibbet Firs, 950 metres so Works, Hurn Scheduled Monument Generally unsatisfactory with major localised	NEW ENTRY?: CONTACT: Outh west and 1080 m LIST ENTRY NUMBER:	No Daniel Bashford 07824 103102 netres south west of Palmers Ford 1016091	

#### PRIORITY CATEGORIES

#### Immediate risk of further rapid deterioration or loss of fabric; no А

- Immediate risk of further rapid deterioration or loss of fabric; solution agreed but not yet В implemented.
- C Slow decay; no solution agreed.

 D Slow decay; solution agreed but F not yet implemented.
 E Under repair or in fair to good repair, but no user lidentified; or under threat of vacancy with no obvious new user (applicable only to buildings capable of beneficial use) use).

Repair scheme in progress and (where applicable) end use or user identified; or functionally redundant buildings with new use agreed but not yet implemented.

NOTE Last year's priority category is shown in brackets (otherwise, New Entry is noted).

- CA Conservation Area LB Listed Building LPA Local Planning Authon NP National Park RPG Registered Park and 0 SM Scheduled Monumen UA Unitary Authority WHS World Heritage Site Conservation Area Listed Building Local Planning Authority National Park Registered Park and Garden Scheduled Monument

#### HERITAGE AT RISK 2022 / SOUTH WEST / BOURNEMOUTH CHRISTCHURCH AND POOLE (UA) / BRISTOL, CITY OF (UA)

		,	,
SITE NAME:	Roman military site, Lake Farm (see also 1003803)	, Pamphill	
DESIGNATION:	Scheduled Monument, SM, part in CA	LIST ENTRY NUMBER:	1002418
CONDITION:	Generally satisfactory but with significant localised problems	TREND:	Stable
PRINCIPAL VULNERABILITY:	Road construction	NEW ENTRY ?:	Yes
OWNER TYPE:	Private	CONTACT:	Daniel Bashford 07824 103102
SITE NAME:	Churchill Gardens, Boscombe		
DESIGNATION:	Conservation Area	NEW ENTRY ?:	No
CONDITION:	Very bad	TREND:	Improving
VULNERABILITY:	Low	CONTACT:	Caroline Peach (LPA) 01202 451323
SITE NAME:	Town Centre, Poole		
DESIGNATION:	Conservation Area, 162 LBs, 3 SMs	NEW ENTRY?:	No
CONDITION:	Very bad	TREND:	Improving
VULNERABILITY:	Medium	CONTACT:	Margo Teasdale (LPA) 01202 633914

#### BRISTOL, CITY OF (UA)

	SITE NAME:	Kingsley Hall, 59, Old Market Street	Built 1706 and restored late C19. Early Georgian style and the only Bristol example of a style of urban architecture
TELA	DESIGNATION:	Listed Building grade II*, CA	more common in other south-west towns, such as Butterwalks of Totnes and Dartmouth. Brick-clad timber
INTER IL	CONDITION:	Poor	frame with limestone dressings. Ground floor set back beneath overhanging upper storeys, supported on
THE PIPEL	OCCUPANCY:	Occupied/in use	columns. Roofs and external fabric in vulnerable condition.
	PRIORITY CATEGORY:	C (New entry)	
	OWNER TYPE:	Charity (non-heritage)	
© Historic England	LIST ENTRY NUMBER:	1207565	Contact: Sarah Ball 0117 975 0666

	SITE NAME:	Two lodges and attached garden walls opposite former Kings Weston stables, Napier Miles Road	1763, by Robert Mylne. Square pedimented ashlar lodges, flanking a central square pond and attached to a garden wall. The buildings have been vacant for a number of years and are in poor condition. Damaged rainwater goods have
	DESIGNATION:	Listed Building grade II*, RPG grade II, CA	led to water ingress and deterioration of some areas of ashlar stonework. The pond is suffering from water loss, extensive vegetation growth and damage to its lining.
	CONDITION:	Poor	
	OCCUPANCY:	Vacant/not in use	
© Historic England	PRIORITY CATEGORY:	C (C)	
O motorie England	OWNER TYPE:	Educational (state sector)	
	LIST ENTRY NUMBER:	187   86	Contact: Alessandra Perrone 0117 975 1345



SITE NAME:	Swing Bridge over North Entrance Lock, Cumberland Basin, Bristol
DESIGNATION:	Listed Building grade II*, CA
CONDITION:	Very bad
OCCUPANCY:	N/A
PRIORITY CATEGORY:	C (C)
OWNER TYPE:	Local authority
LIST ENTRY NUMBER:	1202186

Wrought iron bridge with tubular supporting members built c1844 by IK Brunel Moved to current location in 1873. It has been redundant and decaying on the dock since the construction of Plimsoll Bridge in C20. Since 2014 a number of surveys on the condition of the fabric and some trial repairs have been carried out with the help of grant funding from Historic England. Investigations and repairs carried out so far have enabled to test the rotational mechanism which is still functioning. However the bridge is still in need of extensive repairs and a sustainable use.

Contact: Alessandra Perrone 0117 975 1345

#### PRIORITY CATEGORIES

- Immediate risk of further rapid deterioration or loss of fabric; no А
- solution agreed. Immediate risk of further rapid deterioration or loss of fabric; В solution agreed but not yet implemented.
- C Slow decay; no solution agreed.
- Slow decay; solution agreed but F not yet implemented.

D

Е

Under repair or in fair to good repair, but no user identified; or under threat of vacancy with no obvious new user (applicable only to buildings capable of beneficial use).

Repair scheme in progress and (where applicable) end use or user identified; or functionally redundant buildings with new use agreed but not yet implemented.

NOTE Last year's priority category is shown in brackets (otherwise, New Entry is noted).

- CA
- Conservation Area Listed Building Local Planning Authority National Park LB LPA
- NP
- RPG Registered Park and Garden Scheduled Monument
- SM
- UA WHS Unitary Authority World Heritage Site

#### HERITAGE AT RISK 2022 / SOUTH WEST / BRISTOL, CITY OF (UA)

SITE NAME:

DESIGNATION:

CONDITION:

OCCUPANCY:

OWNER TYPE:

PRIORITY CATEGORY:

LIST ENTRY NUMBER:

Private

1202314



CI5 stair turret attached to C20 building. Situated in the Stair turret (Holy Cross), Inns middle of a housing estate. The house the turret is attached Court Vicarage, Inns Court to changed hands in 2014 and the roof of the stair turret Green, Knowle, Bristol was repaired when improvement works were undertaken Listed Building grade II\* to the house. Fair Vacant/not in use C (C)

Contact: Sarah Ball 01 17 975 0666

© Historic England Archive



	SITE NAME:	31 and 32, Portland Square, St Pauls, Bristol	Terraced houses, built from 1789 to 1820. Emergency repairs to the roof were carried out with Historic England
	DESIGNATION:	Listed Building grade I, CA	grant aid in 1996. Further damage occurred in 2005 when part of the facade collapsed. The buildings have been
	CONDITION:	Very bad	vacant for over 20 years and conditions continue to deteriorate. A planning application for repairs and
	OCCUPANCY:	Vacant/not in use	residential conversion was approved in November 2020.
12	PRIORITY CATEGORY:	B (B)	
	OWNER TYPE:	Commercial company	
	LIST ENTRY NUMBER:	1208879	Contact: Alessandra Perrone 0117 975 1345

© Historic England Archive

	SITE NAME:	Church of All Hallows, All Hallows Road, Bristol	Large Decorated Gothic Revival church of c1900 by Bristol architect Sir George Oatley, Plan and form are a creative
FLAMA-	DESIGNATION:	Listed Place of Worship grade II	fusion of congregational and liturgical style. Site was a former clay quarry and the foundations rest on filled
	CONDITION:	Fair	ground at differing levels. The building suffered from differential settlement and was monitored for structural
	PRIORITY CATEGORY:	C (C)	movement. A National Lottery Heritage Fund and Historic
	OWNER TYPE:	Religious organisation	England Repair Grant for Places of Worship was accepted in 2012 for surface water drainage works and structural
	LIST ENTRY NUMBER:	1201954	repairs. Repairs completed 2014. Some roofing and drainage issues have yet to be addressed.
c England			Contact: Chris Miners 0117 975 1355

1	SITE NAME:	Church of St Mary the Virgin, Church Close, Bristol	C13 church with C19 restoration and an interesting array of tombs and monuments, some listed in their own right.
	DESIGNATION:	Listed Place of Worship grade II*, CA	Roof coverings and rainwater goods are all in poor condition and there is vegetation growing out of the eroding masonry. Areas of mortar erosion and cement
	CONDITION:	Poor	render are in need of replacement. This building has been subject to heritage crime.
	PRIORITY CATEGORY:	C (C)	subject to heritage crime.
600	OWNER TYPE:	Religious organisation	
	LIST ENTRY NUMBER:	1205113	Contact: Katy Hoskyn 0117 975 1311
C Historic England			

© Historic England

© Historic

SITE NAME:	Anti-aircraft gun site, Purdown		
DESIGNATION:	Scheduled Monument, RPG grade II, CA	LIST ENTRY NUMBER:	1004531
CONDITION:	Generally unsatisfactory with major localised problems	TREND:	Declining
PRINCIPAL VULNERABILITY:	Deterioration - in need of management	NEW ENTRY ?:	No
OWNER TYPE:	Local authority	CONTACT:	Alessandra Perrone 0117 975 1345

#### PRIORITY CATEGORIES

#### Immediate risk of further rapid deterioration or loss of fabric; no А

D

Е

- solution agreed. Immediate risk of further rapid deterioration or loss of fabric; В solution agreed but not yet implemented.
- C Slow decay; no solution agreed.

Slow decay; solution agreed but F not yet implemented.

Under repair or in fair to good repair, but no user identified; or under threat of vacancy with no obvious new user (applicable only to buildings capable of beneficial use).

Repair scheme in progress and (where applicable) end use or user identified; or functionally redundant buildings with new use agreed but not yet implemented.

NOTE Last year's priority category is shown in brackets (otherwise, New Entry is noted).

- CA
- LB LPA
- NP RPG
- Conservation Area Listed Building Local Planning Authority National Park
  - Registered Park and Garden Scheduled Monument
- SM
- UA Unitary Authority WHS World Heritage Site

#### HERITAGE AT RISK 2022 / SOUTH WEST / BRISTOL, CITY OF (UA) / CORNWALL (UA)

SITE NAME:	Civil War earthworks on Brandon Hill		
DESIGNATION:	Scheduled Monument, CA	LIST ENTRY NUMBER:	1006989
CONDITION:	Generally satisfactory but with significant localised problems	TREND:	Improving
PRINCIPAL VULNERABILITY:	Deterioration - in need of management	NEW ENTRY?:	No
OWNER TYPE:	Local authority	CONTACT:	Alessandra Perrone 0117 975 1345
SITE NAME:	St Mary-le-Port Church, High Street		
DESIGNATION:	Scheduled Monument, LB grade II, CA	LIST ENTRY NUMBER:	1021385
CONDITION:	Extensive significant problems	TREND:	Declining
PRINCIPAL VULNERABILITY:	Deterioration - in need of management	NEW ENTRY?:	No
OWNER TYPE:	Local authority	CONTACT:	Alessandra Perrone 0117 975 1345
SITE NAME:	Stokes Croft		
DESIGNATION:	Conservation Area, 19 LBs	NEW ENTRY?:	No
CONDITION:	Very bad	TREND:	Deteriorating
VULNERABILITY:	Low	CONTACT:	Kingsley Fulbrook (LPA) 0117 922 2966

#### BRISTOL, CITY OF (UA) / BATH AND NORTH EAST SOMERSET (UA)

© Historic England	SITE NAME:	Brislington House	One of the first and most influential asylum landscapes in
	DESIGNATION:	Registered Park and Garden grade II*, 4 LBs, CA	Britain. Now subdivided between a sixth form college, private residential development, commercial sports facilities, industrial units and a management training centre.
	CONDITION:	Extensive significant problems	Despite this, some elements of the designed landscape survive. Its designation was re-evaluated by Historic England in 2017. Some adjustment to the boundary was made but no change to the grade. Part of the park is within Bath and North East Somerset Unitary Authority.
	VULNERABILITY:	High	
	TREND:	Stable	
	NEW ENTRY?:	No	
	OWNER TYPE:	Mixed, multiple owners	
	LIST ENTRY NUMBER:	1001529	Contact: Jo McAllister 0117 975 0696

#### CORNWALL (UA)

-

© Hist

× /			
	SITE NAME:	Scraesdon Fort, Antony	Built 1868, used for military training purposes. Vegetation is
	DESIGNATION:	Scheduled Monument and Listed Building grade II	being kept under reasonable control. Works have been undertaken to stop water ingress and repairs to metalwork throughout site. Drawbridge and main gate repairs were completed in 2014. The ditch was cleared in 2015.
	CONDITION:	Poor	completed in 2014. The ditch was cleared in 2015.
	OCCUPANCY:	Vacant/not in use	
	PRIORITY CATEGORY:	C (C)	
	OWNER TYPE:	Government or agency	
istoric England	LIST ENTRY NUMBER:	1004347 and 1140707	Contact: Annie Evans 0117 975 0673

	SITE NAME:	Tregantle Fort, Antony	Fort, built 1858-1865. The fort is vacant, with no end use
	DESIGNATION:	Scheduled Monument and Listed Building grade II	identified. The interior of the keep is in poor condition, notably the wooden floors. New external doors and windows have been fitted. Interior partitions are still
	CONDITION:	Fair	awaiting re-installation. Elsewhere in the fort, the barracks accommodation is no longer used full time with interiors
	OCCUPANCY:	Vacant/not in use	deteriorating in places due to moisture penetration. A section of the counterscarp wall has collapsed. Significar localised problems remain to be tackled elsewhere on t
	PRIORITY CATEGORY:	C (C)	
	OWNER TYPE:	Government or agency	site.
© Ministry of Defence	LIST ENTRY NUMBER:	1004346 and 1159255	Contact: Annie Evans 0117 975 0673

PRIORITY CATEGORIES

- Immediate risk of further rapid deterioration or loss of fabric; no А
- solution agreed. Immediate risk of further rapid deterioration or loss of fabric; В solution agreed but not yet implemented.
- C Slow decay; no solution agreed.
- D Slow decay; solution agreed but F not yet implemented.
   E Under repair or in fair to good repair, but no user identified; or under threat of vacancy with no obvious new user (applicable only to buildings capable of beneficial use) use).
  - Repair scheme in progress and (where applicable) end use or user identified; or functionally redundant buildings with new use agreed but not yet implemented.
- NOTE Last year's priority category is shown in brackets (otherwise, New Entry is noted).

- CA LB
- LPA NP RPG SM
- Conservation Area Listed Building Local Planning Authority National Park Registered Park and Garden Scheduled Monument
- UA Unitary Authority WHS World Heritage Site

HERITAGE AT RISK 2022 / SOUTH	WEST / CORNWALL (	UA)	
	SITE NAME:	Medieval chapel of St Thomas Becket 45 metres east of the church, Priory Road, Bodmin	The monument is the roofless ruin of a C14 chapel, located within the churchyard of St Petroc's church. The building suffers ivy growth on the walls, vandalism and anti-social
	DESIGNATION:	Scheduled Monument, LB grade II*, CA	use of the crypt.
AL STAR	CONDITION:	Poor	
CONTRACTOR OF	OCCUPANCY:	Vacant/not in use	
A Designed	PRIORITY CATEGORY:	B (B)	
© Historic England	OWNER TYPE:	Religious organisation	
	LIST ENTRY NUMBER:	1002937	Contact: Ann Preston-Jones 07917 642388
	SITE NAME:	Former Carharrack Methodist Church, Church Street, Carharrack	Grade II* Methodist chapel built in 1815, was purchased in 2017 following its redundancy as a place of worship. Water ingress through the deterioration of the roof cover and
TTA.	DESIGNATION:	Listed Building grade II*, WHS	under-sized rainwater goods has resulted in structural issues with the window lintels and floor of gallery. Damage
	CONDITION:	Poor	has been caused to the gallery box pews which are some of the oldest remaining in Cornwall. Consent was granted in
© Historic England	OCCUPANCY:	Vacant/not in use	2021 for a scheme to convert the building into a single
	PRIORITY CATEGORY:	D (C)	dwelling. These works are onging.
	OWNER TYPE:	Private	
	LIST ENTRY NUMBER:	1160248	Contact: Catherine Marlow 0117 975 0732
5 00 L	SITE NAME:	Part of the mining complex associated with Marriott's Shaft once part of South Wheal Francis tin and copper mine, Carn Brea	South Wheal Francis underwent a major conservation programme some 25 years ago in association with the development of the Mineral Tramway multi-use trail. Since then, cuts in local authority budgets mean that there has been little maintenance and now there are concerns about
	DESIGNATION:	Scheduled Monument, 5 LBs, WHS	the stability of some of the ruined structures and potential collapse on this open access site. The site has been added to the Heritage at Risk register, pending a full condition
DON LE CALLANT	CONDITION:	Poor	survey, which will help to identify the exact locations and nature of the risk.
	OCCUPANCY:	N/A	
© Historic England	PRIORITY CATEGORY:	B (B)	
	OWNER TYPE:	Local authority	
	LIST ENTRY NUMBER:	1005441	Contact: Ann Preston-Jones 07917 642388
	SITE NAME:	Church of St Rumon, Ruan Major, Grade-Ruan	Medieval former parish church. Roof removed shortly after closure in 1963. The Diocese has undertaken consolidation
	DESIGNATION:	Listed Building grade I	to the low walls but not to the tower which has a tree growing out of it at high level. Discussions for the future of
	CONDITION:	Poor	the ruin are ongoing. As of 2022 the sale or other disposal of the church is being considered by the Church
Salk ?!	OCCUPANCY:	Vacant/not in use	Commissioners, but with no agreed alternative use agreed

Commissioners, but with no agreed alternative use agreed to date.

© Historic England

Contact: Chris Miners 0117 975 1355

#### PRIORITY CATEGORIES

- Immediate risk of further rapid deterioration or loss of fabric; no А
- Immediate risk of further rapid deterioration or loss of fabric; solution agreed but not yet В implemented.
- C Slow decay; no solution agreed.

PRIORITY CATEGORY:

LIST ENTRY NUMBER:

OWNER TYPE:

C (C)

1141915

Religious organisation

 D Slow decay; solution agreed but F not yet implemented.
 E Under repair or in fair to good repair, but no user identified; or under threat of vacancy with no obvious new user (applicable only to buildings capable of beneficial use) use).

Repair scheme in progress and (where applicable) end use or user identified; or functionally redundant buildings with new use agreed but not yet implemented.

NOTE Last year's priority category is shown in brackets (otherwise, New Entry is noted).

- CA LB LPA NP RPG SM

- Conservation Area Listed Building Local Planning Authority National Park Registered Park and Garden Scheduled Monument
- UA Unitary Authority WHS World Heritage Site



a wall	SITE NAME:	Former Offices and Remains of Foundry of Harvey and Company, 24, Foundry Square, Hayle	Late C18 foundry office, built by Harvey & Co and incorporating the drawing office. Now used as Hayle Heritage Centre. The first floor of the building was supported on Barlow rails that are embedded in the floor
and the second	DESIGNATION:	Listed Building grade II*, CA, WHS	structure. These are deteriorating due to corrosion which is causing structural movement of the building. Historic England is actively working with the Trust to find a solution
CON	CONDITION:	Poor	to the structural problems.
	OCCUPANCY:	Occupied/in use	
	PRIORITY CATEGORY:	A (A)	
	OWNER TYPE:	Charity (heritage)	
	LIST ENTRY NUMBER:	143685	Contact: Catherine Marlow 0117 975 0732

resources.

Tower of former church of St Kea, now a ruin. The tower

stands in a wooded valley beside the current church of St Kea and is a picturesque and imposing reminder of the first

church. The tower has had some stabilisation work carried out to its pinnacles, and some ivy has been removed,

however this well-meaning ivy removal may cause longer

repairs which, given the very small and occasional use of the nearby church, will be difficult to fund from existing

term damage due to joint loosening. The tower has no active use and may require additional stabilisation and/or

© Historic England

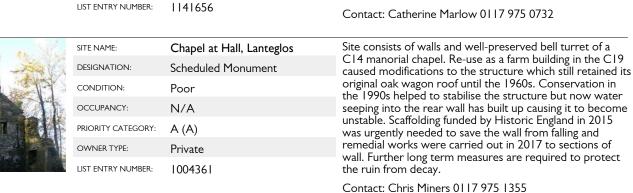






© Historic England

© Hist



Tower of former church of St

Listed Building grade II\*

Vacant/not in use

Religious organisation

Kea, Kea

Fair

C (C)

C-LAVE	SITE NAME:	Late medieval packhorse bridge 35 metres north of St Thomas's Church, Newport, Launceston	This attractive and well-preserved packhorse bridge has suffered from a lack of maintenance over the last few years, resulting in increased vegetation growth and loss of cobbles
C. Ca	DESIGNATION:	Scheduled Monument, LB grade I, CA	from the roadway. Recently it has also suffered vandalism with several of the distinctive slates which edge the roadway being either dislodged and thrown into the river
and the second s	CONDITION:	Fair	or lost. A repair scheme is proposed but has yet to take place.
	OCCUPANCY:	N/A	place.
	PRIORITY CATEGORY:	F (B)	
storic England	OWNER TYPE:	Local authority	
	LIST ENTRY NUMBER:	1020634	Contact: Ann Preston-Jones 07917 642388



SITE NAME: 13, High Street, Launceston Jettied and timber-framed corner house, protown's market square. Roof structure and u	minent on
town's market square. Koot structure and up	
DESIGNATION: Listed Building grade II*, CA wall in poor condition. Vacant upper levels h	pper level party 1ave
CONDITION: Poor deteriorated badly due to a lack of maintena	ince. Many
OCCUPANCY: Vacant/not in use hung walls. Structural and weatherproofing r	
PRIORITY CATEGORY: A (A)	
OWNER TYPE: Commercial company	
LIST ENTRY NUMBER: 1206510 Contact: Chris Miners 0117 975 1355	

© Cornwall Council

#### PRIORITY CATEGORIES

Immediate risk of further rapid deterioration or loss of fabric; no

- solution agreed. Immediate risk of further rapid В deterioration or loss of fabric; solution agreed but not yet implemented.
- C Slow decay; no solution agreed.
- Slow decay; solution agreed but  $\ \ F$  not yet implemented. Under repair or in fair to good

D

Е

repair, but no user identified; or under threat of vacancy with no obvious new user (applicable only to buildings capable of beneficial use)

Repair scheme in progress and (where applicable) end use or user identified; or functionally redundant buildings with new use agreed but not yet implemented.

NOTE Last year's priority category is shown in brackets (otherwise, New Entry is noted).

- Conservation Area Listed Building
- LB I PA
- Local Planning Authority National Park NP RPG
- Registered Park and Garden Scheduled Monument SM
- ŬA Unitary Authority World Heritage Site
- WHS

	SITE NAME:	Trekelland Bridge, Lewannick / South Petherwin	Trekelland Bridge is a grade II* medieval bridge with two main arches and a span flood arch. Carrying the road
ALA	DESIGNATION:	Listed Building grade II*	between Launceston and Liskeard, it is still heavily used. The bridge has been the subject of repeated vehicle
N.S. ME	CONDITION:	Poor	impacts that have damaged its approach walls and coping stones in particular. No solution to these traffic impacts has
AND IN THE	OCCUPANCY:	Occupied/in use	been found to date.
	PRIORITY CATEGORY:	A (A)	
11 Anna	OWNER TYPE:	Local authority	
d	LIST ENTRY NUMBER:	1155188	Contact: Catherine Marlow 0117 975 0732



	SITE NAME:	Freemasons Hall, Quay Street, Lostwithiel	C13 former hall of the Duchy Palace, a masonic hall since 1878. A building preservation trust acquired the building;
	DESIGNATION:	Listed Building grade I, CA	an options appraisal carried out and proposals for its re- use developed. English Heritage offered grant for
	CONDITION:	Poor	investigation and repairs which were completed in the spring 2013. Since then, dampness in the lower areas and
	OCCUPANCY:	Vacant/not in use	problems with the heating services have caused a large area
	PRIORITY CATEGORY:	E (E)	of decay in the timber of the main hall. The building is now vacant again. A Covid Recovery Fund Grant has led to a
	OWNER TYPE:	Charity (heritage)	solution to the floor structure being implemented in 2021.
	LIST ENTRY NUMBER:	1327326	Contact: John Ette 0117 975 0687

© Historic England

© Historic England



SITE NAME:

© Cornwall Council



		Malaan I laishka Caanad I laasa	Puilt in 1904 1909 as a barracks for a line of earlier
	LIST ENTRY NUMBER:	1375582	Contact: Annie Evans 0117 975 0673
	OWNER TYPE:	Charity (heritage)	slate roof is now showing signs of distress and needs renewal.
-	PRIORITY CATEGORY:	B (B)	with Historic England grant aid with another scheme of basement repairs scheduled for completion in 2020. The
	OCCUPANCY:	Part occupied/part in use	centre. A scheme of window repairs has been undertaken
2.	CONDITION:	Poor	complete small garrison barracks from this significant period. Partially repaired and in use as a community art
	DESIGNATION:	Listed Building grade II*	storey block was altered in the mid C19 when the formerly tile-hung first floor was rebuilt in brick. It is the most
	SITE NAME:	Maker Heights Barracks Block, Maker-with-Rame	Built 1804-1808 as a barracks for a line of earlier redoubt built to protect Devonport Dockyard in 1782. The two-
	LIST ENTRY NUMBER:	1007279	Contact: Nick Russell 0117 975 0671
mble	OWNER TYPE:	Charity (heritage)	the leats within the viaduct.
	PRIORITY CATEGORY:	B (B)	Historic England to develop an investigation project to finalise the solution to the high level leakage problems of
	OCCUPANCY:	N/A	structure. A solution to the leaking channel has now been agreed. The Cornwall Heritage Trust is working with
Contraction of the			at abutments and locations within the main spans of the
	CONDITION:	Poor	over the viaduct has been stopped. Leaks became evident
5.20	DESIGNATION:	Scheduled Monument, WHS	to 27 metres above the valley floor. Water had been gushing from the leat within the structure, so water flow

© Historic England

© Historic England



SITE NAME: Maker Heights Guard House, boundary wall and attached ancillary buildings, Maker-with-Rame DESIGNATION: Listed Building grade II\* CONDITION: Very bad OCCUPANCY: Vacant/not in use PRIORITY CATEGORY: A (A) OWNER TYPE: Private LIST ENTRY NUMBER: 1329099

Treffry Viaduct, Luxulyan /

Lanlivery

Built in 1804-1808 as a barracks for a line of earlier redoubts built to protect Devonport Dockyard in 1782. Altered in mid C19. Guard House in fair condition and used as offices but several of the other buildings are in poor to bad condition, in particular the Straw Store, Wash House and Caponier. Now in seperate private ownership from the Barrack Block that forms the raison d'etre for this group of buildings.

Combined viaduct and aqueduct. Granite built ten-arched

bridge with a span approximately 200 metres, standing up to 27 metres above the valley floor. Water had been

Contact: Annie Evans 0117 975 0673

#### PRIORITY CATEGORIES

- Immediate risk of further rapid deterioration or loss of fabric; no А
- solution agreed. Immediate risk of further rapid deterioration or loss of fabric; В solution agreed but not yet implemented.
- C Slow decay; no solution agreed.
- Slow decay; solution agreed but F not yet implemented. Under repair or in fair to good repair, but no user identified; or under threat of vacancy with no

obvious new user (applicable only to buildings capable of beneficial

D

Е

use)

Repair scheme in progress and (where applicable) end use or user identified; or functionally redundant buildings with new use agreed but not yet implemented.

NOTE Last year's priority category is shown in brackets (otherwise, New Entry is noted).

#### ABBREVIATIONS

- CA
- LB LPA
- Conservation Area Listed Building Local Planning Authority National Park NP
- RPG
- Registered Park and Garden Scheduled Monument SM
- UA WHS Unitary Authority World Heritage Site



© Historic England

© Hist

	SITE NAME: English Garden House, Maker- with-Rame	An early C18 Classical garden house, located within Mount Edgcumbe Estate, now a Country Park. Originally a	
21-	DESIGNATION:	Listed Building grade II*, RPG grade I	banquetting house, subsequently extended to include a sunken marble bath and additional rooms as a garden building for entertaining and leisure. Water ingress has
	CONDITION:	Poor	caused damage to historic fabric, including plasterwork and wall paper. The building is currently used for storage,
	OCCUPANCY:	Vacant/not in use	although Historic England are working with the owners for
	PRIORITY CATEGORY:	A (A)	a grant aided temporary weatherproofing repairs.
	OWNER TYPE:	Local authority, multiple owners	
	LIST ENTRY NUMBER:	1140619	Contact: Chris Miners 0117 975 1355

UNER C	SITE NAME:	Boundary wall to Lanherne Carmelite Convent, Mawgan-in- Pydar	C16 or C17 boundary park wall. Substantial loam bonded random rubble masonry wall almost one metre thick standing up to four metres in places. Neglected, heavily
	DESIGNATION:	Listed Building grade II*, CA	overgrown with ivy and partially collapsed in places. Condition survey needed to understand and monitor decay
© Vickery Holman Ltd	CONDITION:	Poor	and to prioritise repairs.
	OCCUPANCY:	N/A	
	PRIORITY CATEGORY:	A (A)	
	OWNER TYPE:	Religious organisation	
	LIST ENTRY NUMBER:	37593	Contact: Annie Evans 0117 975 0673

	SITE NAME:	Insworke Chapel, Millbrook	Ruins of Chapel. Slatestone rubble with limestone
	DESIGNATION:	Scheduled Monument, LB grade II*	dressings. No roof. Chapel has nave and chancel in one, appears to have been of two storeys. C19 cart shed attached to east end. Chapel has previously been fully
	CONDITION:	Very bad	recorded by Historic England. The structure is now in imminent danger of collapse with a number of risk factors
	OCCUPANCY:	Vacant/not in use	including subsiding walls and extensive damaging vegetation. A programme of investigation work is due to be implimented to seek to stabilise the site.
	PRIORITY CATEGORY:	A (A)	
and the second second second second second	OWNER TYPE:	Private	
istoric England	LIST ENTRY NUMBER:	1003095	Contact: Ann Preston-Jones 07917 642388

	SITE NAME:	Remains of Carclew House, Mylor	The remains of Carclew House are the formal centre of a Registered park and garden also at risk. Started in 1720 by
	DESIGNATION:	Listed Building grade II*, RPG grade II, WHS	Samuel Kemp, this palladian style house was one of Cornwall's finer C18 country houses but was partly burned down in 1934. It is now a ruin, overgrown and neglected, in
	CONDITION:	Very bad	private ownership next to the owners home in a private garden. Vegetation management is completed and an ongoing with a program of repairs has started. A steering
	OCCUPANCY:	Vacant/not in use	
	PRIORITY CATEGORY:	B (A)	group has been established with the owners of Carclew House and a Conservation Management Statement for the
	OWNER TYPE:	Private	site is in preparation.
	LIST ENTRY NUMBER:	6029	Contact: John Ette 0117 975 0687

© Historic England



	SITE NAME:	Dry sand and green sand shop, Perran Foundry, Perran Wharf, Mylor	Early to mid C19 mould and casting buildings. This is the main furnace building, an impressive and intact structure. Urgent repairs carried out early 2005. Listed Building
	DESIGNATION:	Listed Building grade II*, CA, WHS	Consent and Planning Permission for repair and conversion granted 2008, with subsequent variations on that consent also permitted 2019. The buildings have been reroofed but
	CONDITION:	Very bad	the consented scheme for reuse has not yet been implemented.
Wings:	OCCUPANCY:	N/A	implemented.
	PRIORITY CATEGORY:	F (F)	
	OWNER TYPE:	Commercial company	
	LIST ENTRY NUMBER:	1141603	Contact: Catherine Marlow 0117 975 0732

#### PRIORITY CATEGORIES

© Historic England

- Immediate risk of further rapid deterioration or loss of fabric; no А
- Immediate risk of further rapid deterioration or loss of fabric; solution agreed but not yet В implemented.
- C Slow decay; no solution agreed.

use).

- D Slow decay; solution agreed but F not yet implemented.
   E Under repair or in fair to good repair, but no user identified; or under threat of vacancy with no obvious new user (applicable only to buildings capable of beneficial use)
  - Repair scheme in progress and (where applicable) end use or user identified; or functionally redundant buildings with new use agreed but not yet implemented.
- NOTE Last year's priority category is shown in brackets (otherwise, New Entry is noted).

#### ABBREVIATIONS

- CA Conservation Area LB Listed Building LPA Local Planning Authon NP National Park RPG Registered Park and 0 SM Scheduled Monumen UA Unitary Authority WHS World Heritage Site
- Conservation Area Listed Building Local Planning Authority National Park Registered Park and Garden Scheduled Monument

П

HERITAGE AT RISK 2022 /	/ SOUTH WEST /	CORNWALL	(UA)
-------------------------	----------------	----------	------

LIST ENTRY NUMBER:

LIST ENTRY NUMBER:

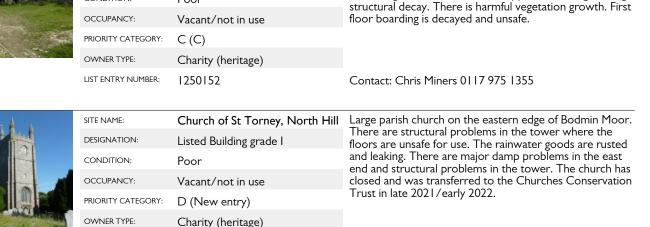
1249982

1289743

		)	
	SITE NAME:	Engineers' Shop, Perran Foundry, Perran Wharf, Mylor	Engineers' shop, boring mill and pattern shop, early-mid C18. Listed Building Consent and Planning Permission for
	DESIGNATION:	Listed Building grade II*, CA, WHS	repair and conversion of whole Perran Foundry site granted 2008 and now being implemented in a phased manner. Revised scheme for reuse of the engineers' shop
	CONDITION:	Very bad	as ancillary car parking and storage area granted permissio in 2019 but as yet unimplemented. Current application for
	OCCUPANCY:	Vacant/not in use	removal of entire roof has yet to be determined.
	PRIORITY CATEGORY:	A (D)	
3	OWNER TYPE:	Commercial company	
oric England	LIST ENTRY NUMBER:	4 643	Contact: Catherine Marlow 0117 975 0732
5	SITE NAME:	Threshing barn on north side of yard at Trebartha Barton, North Hill	Mid C19 threshing barn forming one side of the farmyard to Trebartha Barton Farm. Two-storey 'E' plan with projecting midstryes infilled with first floor lean-to, forming
	DESIGNATION:	Listed Building grade II*	impressive elevation to the yard. Rubble walls with granite dressings. Rag slate covered king post trussed roofs with
	CONDITION:	Poor	slate hung infill walls. Slates are slipped or missing causing

© Historic England

© Hi



© Historic England



Late C16 reused Catacleuse arched gateway with C18 SITE NAME: Entrance gate and flanking walls forming mock fortifications to flanking turrets, decorated with crenellations. Slate stone. east of Prideaux Place, Padstow Narrow blind arrow slits. Capping failure has led to water penetration through the piers (which are thought to be Listed Building grade I, RPG solid and not hollow). There is cracking of stone, DESIGNATION: grade II movement of archway, bulging stone plinth and washed out mortar joints. Advice has been given but no works have CONDITION: Poor been undertaken. OCCUPANCY: Occupied/in use PRIORITY CATEGORY: C (C) OWNER TYPE: Private

Contact: Chris Miners 0117 975 1355

Contact: Chris Miners 0117 975 1355

© Historic England



SITE NAME:	Trenearne, Padstow	House, now farmhouse, circa early CI7, possibly
DESIGNATION:	Listed Building grade II*	remodelled in 1660 (datestone) for 'PW'. The house only survives in part and was probably of overall 'H' shaped
CONDITION:	Poor	plan. It has been a tenanted farm for a number of years but a lack of maintenance had left all the buildings in a poor
OCCUPANCY:	Vacant/not in use	state of repair. The former owner of Trenearne was been
PRIORITY CATEGORY:	C (C)	granted listed building consent to refurbish the house including much needed repairs, as well as the conversion of
OWNER TYPE:	Private	farm buildings. Property sold to new owner in 2020. Applications for repairs and alterations submitted to
LIST ENTRY NUMBER:	1211508	Cornwall Council 2021.

Contact: Catherine Marlow 0117 975 0732

#### PRIORITY CATEGORIES

© Historic England

- Immediate risk of further rapid deterioration or loss of fabric; no
- solution agreed. Immediate risk of further rapid В deterioration or loss of fabric; solution agreed but not yet implemented.
- C Slow decay; no solution agreed.
- Slow decay; solution agreed but F not yet implemented.

D

Е

Under repair or in fair to good repair, but no user identified; or under threat of vacancy with no obvious new user (applicable only to buildings capable of beneficial use)

Repair scheme in progress and (where applicable) end use or user identified; or functionally redundant buildings with new use agreed but not yet implemented.

NOTE Last year's priority category is shown in brackets (otherwise. New Entry is noted).

- Conservation Area Listed Building
- LB I PA
- Local Planning Authority National Park NP
- RPG Registered Park and Garden Scheduled Monument
- SM
- UA Unitary Authority WHS World Heritage Site

		,	
	SITE NAME:	Market Building, Market Place, Penzance	Built 1836-38. Altered 1925. Partially occupied; the western half by Lloyds Bank, the eastern half is vacant. The
	DESIGNATION:	Listed Building grade I, CA	roof was repaired approximately five years ago although some leaks persist. Vulnerable historic interiors have had
	CONDITION:	Poor	plaster falls on the vacant eastern half. Outbreaks of timber decay persist in the unventilated interiors. Basement ceiling
	OCCUPANCY:	Part occupied/part in use	collapse has led to the need for floor propping. Repair
	PRIORITY CATEGORY:	D (C)	proposals to resolve the issues with the floor have been submitted to the local authority and are pending a decision.
	OWNER TYPE:	Commercial company	
c England Archive	LIST ENTRY NUMBER:	1221062	Contact: Chris Miners 0117 975 1355



© Penwith District Council

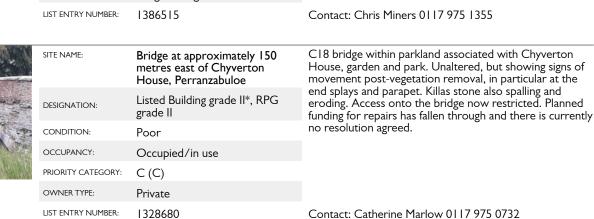
52

© Historic

	SITE NAME:	Trinity Methodist Chapel, Chywoone Hill, Newlyn, Penzance	Former Nonconformist Wesleyan chapel c1834, enlarged 1866. One of the most complete early C19 chapels in Cornwall. No longer used for religious worship. It has beer
	DESIGNATION:	Listed Building grade II*, CA	put on the market in the last year.
	CONDITION:	Poor	
	OCCUPANCY:	N/A	
-	PRIORITY CATEGORY:	C (C)	
1111001	OWNER TYPE:	Religious organisation	
	LIST ENTRY NUMBER:	1386515	Contact: Chris Miners 0117 975 1355



© Historic	England



	SITE NAME:	Tolgus Calciner, New Portreath Road, Redruth	Remains of a calciner used in the production of arsenic. It has been vacant for many years and is vulnerable with a
	DESIGNATION:	Scheduled Monument, LB grade II, WHS	damaged main roof and a collapsed adjoining tin-roofed extension. The main hipped slate roof of the building has been damaged through vandalism and there is an urgent
	CONDITION:	Poor	need for weather proofing.
	OCCUPANCY:	Vacant/not in use	
© Cornwall Council	PRIORITY CATEGORY:	A (A)	
	OWNER TYPE:	Mixed, multiple owners	
	LIST ENTRY NUMBER:	1021240	Contact: Ann Preston-Jones 07917 642388



10 M	SITE NAME:	Sara's Foundry, Tolgus Place, Redruth	C19 and C20 iron foundry and engineering works, containing associated machinery. Buildings continue to
	DESIGNATION:	Listed Building grade II*, WHS	deteriorate and are now in a very vulnerable condition. Discussions with Cornwall Council to identify an
	CONDITION:	Very bad	appropriate strategy to secure the building and prevent further deterioration have continued.
	OCCUPANCY:	N/A	
	PRIORITY CATEGORY:	A (A)	
	OWNER TYPE:	Private	
	LIST ENTRY NUMBER:	1142573	Contact: Chris Miners 0117 975 1355

© Cornwall Council

#### PRIORITY CATEGORIES

- Immediate risk of further rapid deterioration or loss of fabric; no А
- solution agreed. Immediate risk of further rapid deterioration or loss of fabric; В solution agreed but not yet implemented.
- C Slow decay; no solution agreed.
- Slow decay; solution agreed but  $\ \ F$  not yet implemented.

D

Е

Under repair or in fair to good repair, but no user identified; or under threat of vacancy with no obvious new user (applicable only to buildings capable of beneficial use).

Repair scheme in progress and (where applicable) end use or user identified; or functionally redundant buildings with new use agreed but not yet implemented.

NOTE Last year's priority category is shown in brackets (otherwise, New Entry is noted).

- CA
- LB LPA
- Conservation Area Listed Building Local Planning Authority National Park
- NP RPG Registered Park and Garden Scheduled Monument
- SM
- UA Unitary Authority WHS World Heritage Site

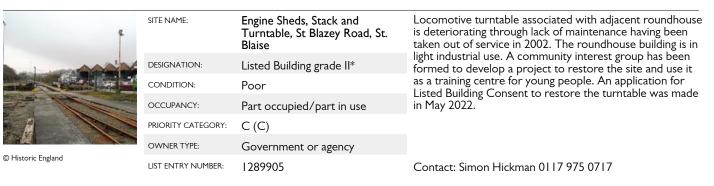
	· · · · · · · · · · · · · · · · · · ·	,	
	SITE NAME:	Market House, Market Street, St. Austell	Large town centre Market House built in 1844. It is formed of a town hall facing the church with an imposing street
and a state of the state of the	DESIGNATION:	Listed Building grade II*, CA	frontage and with a large glazed market area behind. Leaks and other rainwater system faults to the town hall and
	CONDITION:	Poor	especially to the glazed market area are getting steadily worse. Occupancy rates in both areas have fallen as a
	OCCUPANCY:	Part occupied/part in use	result. Major repairs to all parts of the building are now
	PRIORITY CATEGORY:	C (C)	needed before the building becomes beyond repair. A project is now being developed for which consents have
State of the second state	OWNER TYPE:	Charity (non-heritage)	been applied.
listoric England	LIST ENTRY NUMBER:	1289697	Contact: Chris Miners 0117 975 1355



© Cornwall Council

© His

		1207077	Contact. Christ finers of 17 775 1555
	SITE NAME:	Harbour Piers and Quays including Inner Basin, Charleston Port, St. Austell Bay	Charlestown Port is a late Georgian working port dating back to the C18 and located approximately one mile from St Austell on the south coast of Cornwall. It consists of an
	DESIGNATION:	Listed Building grade II*, CA, WHS	inner harbour with two flanking piers projecting out to sea, the larger on to the west. A modern steel lockgate then connects to the long thin dock running inland. The west
	CONDITION:	Poor	pier wall has blown masonry blocks and the east pier wall has tidally undermined wall lengths. Clay shute has been
	OCCUPANCY:	Occupied/in use	taken down due to condition and potential danger to
TISP -	PRIORITY CATEGORY:	C (C)	visitors.
	OWNER TYPE:	Commercial company	
	LIST ENTRY NUMBER:	1327290	Contact: Catherine Marlow 0117 975 0732



	SITE NAME:	Hockings House Bible Christian Chapel, St. Cleer	Chapel dated 1846. Good interior with gallery and original fittings including leaders' pew. Separated from the small
	DESIGNATION:	Listed Building grade II*	Sunday school and damaging partial conversion works preceded its sale in 2012. Pre-application advice has been
	CONDITION:	Poor	provided in 2021 and it is hoped that an acceptable conversion scheme will be submitted shortly with formal
and the state of the	OCCUPANCY:	Vacant/not in use	applications to the local authority.
	PRIORITY CATEGORY:	D (D)	
	OWNER TYPE:	Private	
© Historic England	LIST ENTRY NUMBER:	3   03	Contact: Catherine Marlow 0117 975 0732



ll Council	SITE NAME:	Flanking walls and gateway to the bridge over moat about 8 metres east of Old Rectory, Old Rectory Drive, St. Columb Major	Mid C19, part of William White's layout for the Bishop's Palace which became a Rectory and latterly a hotel. Obscured and threatened by dense vegetation. White's wrought iron gate, referred to in the List description, is not at present hung and its whereabouts is unknown.
	DESIGNATION:	Listed Building grade II*	Vegetation clearance has taken place to allow for conservation of the moat.
	CONDITION:	Very bad	
	OCCUPANCY:	N/A	
	PRIORITY CATEGORY:	C (C)	
	OWNER TYPE:	Private	
	LIST ENTRY NUMBER:	1144097	Contact: Chris Miners 0117 975 1355

#### PRIORITY CATEGORIES

© Cornwall

- Immediate risk of further rapid deterioration or loss of fabric; no А
- solution agreed. Immediate risk of further rapid deterioration or loss of fabric; В solution agreed but not yet implemented.
- C Slow decay; no solution agreed.
- Slow decay; solution agreed but F not yet implemented. D Under repair or in fair to good repair, but no user identified; or under threat of vacancy with no Е
  - obvious new user (applicable only to buildings capable of beneficial use).
- Repair scheme in progress and (where applicable) end use or user identified; or functionally redundant buildings with new use agreed but not yet implemented.
- NOTE Last year's priority category is shown in brackets (otherwise, New Entry is noted).

- CA LB
- LPA
- Conservation Area Listed Building Local Planning Authority National Park NP
- RPG Registered Park and Garden Scheduled Monument
- SM
- UA Unitary Authority WHS World Heritage Site

SITE NAME:	Old Bishop's Palace, Old Rectory Drive, St. Columb Major	1851 by William White. Picturesque Gothic Revival country gentleman's rectory, a classic of the type. In very poor state of repair caused by lack of maintenance,
DESIGNATION:	Listed Building grade II*	vandalism, vegetation, inappropriate finishes and unlived-in state. Water ingress has resulted in dry rot and damage to
CONDITION:	Very bad	historic fabric. Statutory action by Local Planning Authority on hold. Vegetation clearance has taken place and is being
OCCUPANCY:	Vacant/not in use	maintained.
PRIORITY CATEGORY:	A (A)	
OWNER TYPE:	Commercial company	
LIST ENTRY NUMBER:	1144096	Contact: Chris Miners 0117 975 1355
SITE NAME:	Calf House at Lithiack and stable adjacent to north, Port Eliot Estate, St. Germans	Late C18/early C19 estate agricultural building. Attributed to Soane for the Port Eliot Estate. In low key use but condition remains very poor. Currently tenanted by a
DESIGNATION:	Listed Building grade II*, RPG grade I	roofing company who are undertaking localised repairs. Condition improving.
CONDITION:	Poor	
OCCUPANCY:	Occupied/in use	
PRIORITY CATEGORY:	C (C)	
OWNER TYPE:	Private	
LIST ENTRY NUMBER:	405 8	Contact: Annie Evans 0117 975 0673
SITE NAME:	Botallack Manor House, St. Just	Small C17 manor house. L shaped plan with granite rubble walls and slate roofs. Vacant since 2013, derelict and
DESIGNATION:	Listed Building grade II*, CA, WHS	subject to vandalism. Windows and doors now removed and covered with temporary boarding as the owners start
CONDITION:	Poor	a repair project which has been interupted by the Co pandemic.
OCCUPANCY:	Vacant/not in use	
PRIORITY CATEGORY:	D (D)	
OWNER TYPE:	Private	
LIST ENTRY NUMBER:	43288	Contact: Chris Miners 0117 975 1355
SITE NAME:	Little Trethewey Methodist Chapel, Little Trethewey, St. Levan	Built as Wesleyan Chapel in 1868. Small chapel with stuccoed Italianate front. Modest and complete interior with closed box pews. The chapel is in a bad condition wit
DESIGNATION:	Listed Building grade II*	holes in the roof. The downpipes are blocked and external render is failing. Front gable is unstable and resulted in
CONDITION:	Very bad	damage to the interior. Chapel closed April 2013. The
OCCUPANCY:	Vacant/not in use	condition continues to deteriorate. Historic England grant aided repairs in 2015 that covered the roof with a
PRIORITY CATEGORY:	A (A)	temporary sheet covering. The chapel has been sold and Historic England looks forward to discussing its future with
OWNER TYPE:	Private	the new owner.
LIST ENTRY NUMBER:	1311918	Contact: Chris Miners 0117 975 1355
SITE NAME:	Helland Bridge, St. Mabyn / Helland	This well-preserved medieval bridge carries a C-class road over the River Camel, between the A30 and B3266 roads.
DESIGNATION:	Scheduled Monument, 2 LBs	Because it provides a handy short-cut the road (and the bridge) is used by a very high volume of traffic from locals
		to commercial and tourist traffic. The bridge is subject to
CONDITION:	Fair	
CONDITION: OCCUPANCY:	Fair N/A	repeated damage and repair events and is still therefore classed as vulnerable until further mitigation is undertaken
	DESIGNATION:         CONDITION:         OCCUPANCY:         PRIORITY CATEGORY:         OWNER TYPE:         ISTE ENTRY NUMBER:         SITE NAME:         CONDITION:         OCCUPANCY:         PRIORITY CATEGORY:         OCCUPANCY:         PRIORITY CATEGORY:         OWNER TYPE:         ISTE NAME:         OUNER TYPE:         ISTE NAME:         OCCUPANCY:         PRIORITY CATEGORY:         OKNER TYPE:         ISTE NAME:         OCCUPANCY:         ISTE NAME:         OCCUPANCY:         PRIORITY CATEGORY:         OWNER TYPE:         ISTE NAME:         SITE NAME:         OCCUPANCY:         ISTE NAME:         ISTE NAME:         SITE NAME:         SITE NAME:         SITE NAME:         SITE NAME:	NameDesignationRectory Drive, St. Columb MajorDESIGNATION:Listed Building grade II*CONDITION:Very badOCCUPANCY:Vacant/not in usePRIORITY CATEGORY:A (A)OWNER TYPE:Commercial companyLIST ENTRY NUMBER:1144096SITE NAME:Calf House at Lithiack and stable adjacent to north, Port Eliot Estate, St. GermansDESIGNATION:Listed Building grade II*, RPG grade ICONDITION:PoorOCCUPANCY:C (C)OWNER TYPE:PrivateILST ENTRY NUMBER:1140518SITE NAME:Botallack Manor House, St. JustDESIGNATION:Listed Building grade II*, CA, WHSOCCUPANCY:Vacant/not in usePRIORITY CATEGORY:D (D)OWNER TYPE:PrivateLIST ENTRY NUMBER:1143288SITE NAME:Listed Building grade II*, CA, WHSCONDITION:PoorOCCUPANCY:Vacant/not in usePRIORITY CATEGORY:D (D)OWNER TYPE:PrivateLIST ENTRY NUMBER:1143288SITE NAME:Listed Building grade II*CONDITION:Very badOCCUPANCY:Vacant/not in usePRIORITY CATEGORY:A (A)OWNER TYPE:PrivateLIST ENTRY NUMBER:1311918SITE NAME:Helland Bridge, St. Mabyn / Helland

© Historic England

#### PRIORITY CATEGORIES

- Immediate risk of further rapid deterioration or loss of fabric; no А
- Immediate risk of further rapid deterioration or loss of fabric; solution agreed but not yet В implemented.
- C Slow decay; no solution agreed.

LIST ENTRY NUMBER:

OWNER TYPE:

D

Е

Slow decay: solution agreed but F not yet implemented. Under repair or in fair to good repair, but no user identified; or under threat of vacancy with no obvious new user (applicable only to buildings capable of beneficial use) use).

1020812

Local authority

Repair scheme in progress and (where applicable) end use or user identified; or functionally redundant buildings with new use agreed but not yet implemented.

NOTE Last year's priority category is shown in brackets (otherwise, New Entry is noted).

Contact: Ann Preston-Jones 07917 642388

at the centre of the bridge.

#### ABBREVIATIONS

include vegetation growth and a lateral crack in the tarmac

- CA LB
- LPA NP RPG SM
- Conservation Area Listed Building Local Planning Authority National Park Registered Park and Garden Scheduled Monument
- UA Unitary Authority WHS World Heritage Site

	SITE NAME:	Chapel Mill, Gwindra Road, St. Stephen-in-Brannel	Chapel Mill is a C19 china stone grinding mill, a rare and intact example of its kind, which still contains machinery. It
	DESIGNATION:	Listed Building grade II*	has been redundant since the 1950s and since then has gradually deteriorated, becoming very overgrown. Large
	CONDITION:	Poor	parts of the mill's corrugated iron roof covering have blown off leaving the wall tops open to water penetration
	OCCUPANCY:	Vacant/not in use	and the timberwork rotting and collapsing. Inside, the
	PRIORITY CATEGORY:	D (D)	machinery is in deteriorating condition. Volunteers have cleared the scrub but roof repairs are beyond their
	OWNER TYPE:	Private	capacity.
	LIST ENTRY NUMBER:	1261837	Contact: Ann Preston-Jones 07917 642388

Holmbush Mine: Windsor Lane

adjacent boiler house, loadings

Scheduled Monument, LB grade

and platform, Stokeclimsland

rotative engine house with

II, WHS

Very bad

B (B)

Crown

Vacant/not in use

© Historic England



SITE NAME:	Gunpowder works at Kennall Vale, Stithians	This large scheduled area is centred on a steep sided, wooded valley, which contains remains of ruined buildings,
DESIGNATION:	Scheduled Monument, 9 LBs, WHS	mills, leats and bridges associated with a C19 gunpowder works. After years of abandonment, the many ruined structures on the site are at risk from tree and vegetation
CONDITION:	Poor	growth, water and footpath erosion and collapse. Recently, the most 'at risk' structures and leats were consolidated
OCCUPANCY:	Vacant/not in use	through a Natural England Stewardship scheme but there
PRIORITY CATEGORY:	B (B)	remain many outstanding management needs.
OWNER TYPE:	Charity (non-heritage)	
LIST ENTRY NUMBER:	1020143	Contact: Ann Preston-Jones 07917 642388

This is a substantial mine engine house in deteriorating

retains a few slates and roof timbers which are vulnerable

to further damage. Timber fittings are deteriorated and

rotten. Arched window openings have slipped bricks.

condition. The building is densely covered in ivy and surrounded by trees. The roof is mostly collapsed but still

SITE NAME:

DESIGNATION:

CONDITION:

OCCUPANCY:

OWNER TYPE:

PRIORITY CATEGORY:

© Historic England



LIST ENTRY NUMBER: 1020327 Contact: Ann Preston-Jones 07917 642388 SITE NAME: King Arthur's Great Halls, House built in the 1860s using the cellar of a C17 building. The house was bought by FrederickThomas Glasscock in Tintagel 1926. Glasscock made extensions and alterations between DESIGNATION: Listed Building grade II\* 1927-33 to adapt the house for use as King Arthur's Great Halls, the headquarters for the Fellowship of the Knights of CONDITION: Fair the Round Table. As part of these works, the stained glass artist Veronica Whall was commissioned to provide 72 OCCUPANCY: Part occupied/part in use stained glass panes. These panes are at risk due to lead PRIORITY CATEGORY: C (New entry) degradation, the failure of the seal between putties and supporting frames and damage to the glass itself through OWNER TYPE: Charity (non-heritage) water ingress and vandalism. LIST ENTRY NUMBER 1267387 Contact: Catherine Marlow 0117 975 0732

© Historic England



SITE NAME:	Part of the china clay works known as Wheal Martyn, Treverbyn	Site includes well preserved remains of china clay processing works displayed as part of a museum. There a a range of features, including drying sheds, water wheels,
DESIGNATION:	Scheduled Monument	settling tanks, machinery. Completion of major NLHF project to undertake conservation works to the main
CONDITION:	Fair	structures and provide new education and gallery space now complete and resources for final phase of works bein
OCCUPANCY:	Part occupied/part in use	considered.
PRIORITY CATEGORY:	B (B)	
OWNER TYPE:	Charity (heritage)	
LIST ENTRY NUMBER:	1003265	Contact: Nick Russell 0117 975 0671

#### PRIORITY CATEGORIES

© Historic England

- Immediate risk of further rapid deterioration or loss of fabric; no
- solution agreed. Immediate risk of further rapid В deterioration or loss of fabric; solution agreed but not yet implemented.
- С Slow decay; no solution agreed.
- Slow decay; solution agreed but F not yet implemented. Under repair or in fair to good

D

Е

- repair, but no user identified; or under threat of vacancy with no obvious new user (applicable only to buildings capable of beneficial use)
- Repair scheme in progress and (where applicable) end use or user identified; or functionally redundant buildings with new use agreed but not yet implemented.
- NOTE Last year's priority category is shown in brackets (otherwise, New Entry is noted).

- Conservation Area Listed Building CA LB
- I PA
- Local Planning Authority National Park NP
- RPG Registered Park and Garden Scheduled Monument
- SM ÍΙΑ
- Unitary Authority World Heritage Site WHS

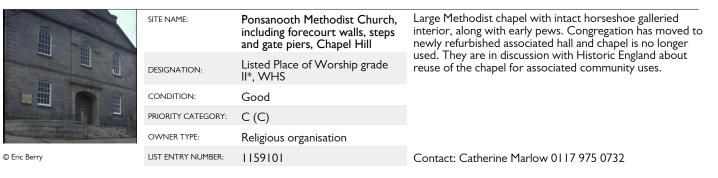
	SITE NAME:	Wesleyan Chapel, Porkellis, Wendron	Former Wesleyan Methodist chapel, built 1866. The congregation has moved into the Sunday school and the
	DESIGNATION:	Listed Building grade II*, WHS	chapel was sold to a private buyer. New owner has addressed the most serious roof leaks and obtained Listed
	CONDITION:	Poor	Building Consent for conversion to residential use from Cornwall Council. The repairs are ongoing.
	OCCUPANCY:	Part occupied/part in use	Corriwali Council. The repairs are ongoing.
	PRIORITY CATEGORY:	F (F)	
	OWNER TYPE:	Other not for profit group	
storic England	LIST ENTRY NUMBER:	1162569	Contact: Chris Miners 0117 975 1355

	SITE NAME:	Church of St Cuby	Small parish church. The tower is C14, of slate. The rest of
	DESIGNATION:	Listed Place of Worship grade I, CA	the church is of rubble with granite dressings and has medieval origins but mostly displays the 1828 rebuilding with the 1899 St Aubyn restoration. Cornish slate roofs. The church is in fair condition overall but the tower has major problems with its drainage resulting in a wet north wall with harmful excessive vegetation growth.
	CONDITION:	Poor	
	PRIORITY CATEGORY:	C (C)	
	OWNER TYPE:	Religious organisation	
	LIST ENTRY NUMBER:	1291868	Contact: Chris Miners 0117 975 1355

© Historic England

7

© Histo



	SITE NAME:	Church of St Protus and St Hyacinth, Blisland	Large parish church on the south of the village green, high on the edge of Bodmin Moor. Three aisles, C15 formed
	DESIGNATION:	Listed Place of Worship grade I, CA	from C12 cruciform plan and with projecting south transept and north tower. Rubble stone walling for the early work and granite ashlar for the later. Restored by FC Eden 1896. Graduated Cornish slate roofs. Internal damp problems persist although rainwater goods have been repaired.
	CONDITION:	Poor	
	PRIORITY CATEGORY:	C (C)	
	OWNER TYPE:	Religious organisation	
	LIST ENTRY NUMBER:	42367	Contact: Chris Miners 0117 975 1355
oric England			

© Histori



© Historic

	SITE NAME:	Wheal Busy Chapel, attached walls, gate piers and railings, Chacewater	Bible Christan Chapel, dated 1863. This is arguably the best surviving complete example of the simple type of wayside chapel in Cornwall and one of only six examples of its type
	DESIGNATION:	Listed Place of Worship grade II*, WHS	to retain all the original fittings. The unusual and beautiful fittings are quite remarkable. Unfortunately the chapel is no longer used. The roof is in need of recovering, windows
	CONDITION:	Poor	are in a poor state of repair and decoration, some interna rot in floor. New uses restricted due to very important
	PRIORITY CATEGORY:	C (New entry)	fittings.
	OWNER TYPE:	Private	
ic England	LIST ENTRY NUMBER:	1386521	Contact: Catherine Marlow 0117 975 0732

#### PRIORITY CATEGORIES

- Immediate risk of further rapid deterioration or loss of fabric; no А
- solution agreed. Immediate risk of further rapid deterioration or loss of fabric; В solution agreed but not yet implemented.
- C Slow decay; no solution agreed.
- Slow decay; solution agreed but F not yet implemented.

D

Е

Under repair or in fair to good repair, but no user identified; or under threat of vacancy with no obvious new user (applicable only to buildings capable of beneficial use).

Repair scheme in progress and (where applicable) end use or user identified; or functionally redundant buildings with new use agreed but not yet implemented.

NOTE Last year's priority category is shown in brackets (otherwise, New Entry is noted).

- CA LB
- LPA
- Conservation Area Listed Building Local Planning Authority National Park NP RPG
- Registered Park and Garden Scheduled Monument SM
- UA Unitary Authority WHS World Heritage Site

	SITE NAME:	Church of St Crewen, Crowan	Large rural parish church in the centre of a small village.
	DESIGNATION:	Listed Place of Worship grade II*	Cornish three-aisle church with a tall west tower. CI4 and CI5 restored 1872, with a C20 south organ chamber. All
	CONDITION:	Poor	granite ashlar and Cornish slate roofs. The rainwater system has had some repair. A leaking valley gutter has caused interior damage. The window masonary needs
	PRIORITY CATEGORY:	C (C)	
	OWNER TYPE:	Religious organisation	repairs.
	LIST ENTRY NUMBER:	1160230	Contact: Chris Miners 0117 975 1355

© Historic England

d.	SITE NAME:	Church of St Grade, Grade- Ruan	Small church in an isolated site. Plan of tower, nave and east chancel. C14 origins. The slate roofs need repair and
	DESIGNATION:	Listed Place of Worship grade I	the tower has excessive damp and vegetation growth. The parish are actively seeking funding for repair solutions.
	CONDITION:	Poor	
	PRIORITY CATEGORY:	A (A)	
	OWNER TYPE:	Religious organisation	
2125	LIST ENTRY NUMBER:	4 938	Contact: Chris Miners 0117 975 1355

© Historic England

	SITE NAME:	Church of St Nivet, Lanivet	Large Anglican parish church in the centre of a large village.
	DESIGNATION:	Listed Place of Worship grade I	Classic Cornish pattern plan of three aisles with tall west tower. Granite and slate roofed mostly CI5. The rainwater
	CONDITION:	Poor	system is under-sized, rusted and part displaced. High level stonework needs repair and some roofs need reslating.
	PRIORITY CATEGORY:	C (C)	stone non cheeds repair and some roots need restaulig.
	OWNER TYPE:	Religious organisation	
	LIST ENTRY NUMBER:	5824	Contact: Chris Miners 0117 975 1355
CONTRACTOR OF			

© Historic England

THE R. P.

	SITE NAME:	Church of St Wyllow, Lanteglos	Large rural church. Traces of Norman work in tower
	DESIGNATION:	Listed Place of Worship grade I	arches and in south doorway. Church reconstructed at end of C14 with tower, nave and north arcade. South arcade
	CONDITION:	Poor	circa C15. Porch possibly rebuilt in C17. Church restored by EH Sedding in 1904-5. Rubblestone with granite
	PRIORITY CATEGORY:	C (New entry)	dressings. Slate roof with nave and chancel in one under
	OWNER TYPE:	Religious organisation	continuous roof. North and south aisles continue to west end of chancel. There is on-going movement and distress in
	LIST ENTRY NUMBER:	1312492	the east wall of the north aisle.
			Contact: Chris Miners 0117 975 1355

© HE staff copyright



SITE NAME:	Church of St Stephen, St Stephen's Hill, Launceston	Large urban parish church and the mother church for Launceston. Norman core with many additions finishing
DESIGNATION:	Listed Place of Worship grade I, CA	with the C16 tower. Restored 1883. Granite ashlar tower and outer walls to the west and south, the rest slatestone rubble with granite or greenstone dressings. The roof leaks
CONDITION:	Poor	and needs extensive renewal and repair. A Covid Recovery Grant has been given which has developed a repair
PRIORITY CATEGORY:	В (В)	program.
OWNER TYPE:	Religious organisation	
LIST ENTRY NUMBER:	1297830	Contact: Chris Miners 0117 975 1355

© Historic England

PRIORITY CATEGORIES	5
---------------------	---

- Immediate risk of further rapid deterioration or loss of fabric; no А
- Immediate risk of further rapid deterioration or loss of fabric; solution agreed but not yet В implemented.
- C Slow decay; no solution agreed.

 D Slow decay; solution agreed but F not yet implemented.
 E Under repair or in fair to good repair, but no user lacentified; or under threat of vacancy with no obvious new user (applicable only to buildings capable of beneficial use) use).

Repair scheme in progress and (where applicable) end use or user identified; or functionally redundant buildings with new use agreed but not yet implemented.

NOTE Last year's priority category is shown in brackets (otherwise, New Entry is noted).

- CA Conservation Area LB Listed Building LPA Local Planning Authon NP National Park RPG Registered Park and 0 SM Scheduled Monumen UA Unitary Authority WHS World Heritage Site Conservation Area Listed Building Local Planning Authority National Park Registered Park and Garden Scheduled Monument

1 de	SITE NAME:	Church of St Martin, Lewannick	Small parish church with tall tower. Plan of three parallel
-	DESIGNATION:	Listed Place of Worship grade II*	aisles with opposing north and south gabled porches and a west tower. Mostly granite ashlar with slate roofs.
	CONDITION:	Poor	Extensively rebuilt late C19. The tower has serious faults at high level on the north side. The bell opening and the
	PRIORITY CATEGORY:	A (A)	parapet above have serious structural faults. A crack on the
-	OWNER TYPE:	Religious organisation	projecting stair turret appears to be active. The roof also needs repair.
File N.	LIST ENTRY NUMBER:	1277508	Contact: Chris Miners 0117 975 1355

© Historic England

He and	SITE NAME:	Church of St Martin by Looe, Looe	Large two aisled church with tall west tower, south transept and north aisle. Structural problems with roof structure reported with major movement across the east end of the nave by the south transept. Although largely historic it is now showing signs of fresh movement with plaster falls. A scheme of emergency repairs is proposed with Historic England grant support.
· ·	DESIGNATION:	Listed Place of Worship grade I	
Tin	CONDITION:	Poor	
	PRIORITY CATEGORY:	C (C)	
	OWNER TYPE:	Religious organisation	
Consider.	LIST ENTRY NUMBER:	1282854	Contact: Chris Miners 0117 975 1355

© Historic England

1	SITE NAME:	Church of St Denis, North Tamerton	A parish church set in a hillside churchyard. Plan of twin aisles with south porch, north vestry and west tower. Early
	DESIGNATION:	Listed Place of Worship grade I	C15 with C19 north vestry added in 1875 restoration. Rubble stone with granite dressings, complete ashlar tower
the first	CONDITION:	Poor	and porch. Cornish slate roofs, some pitches rag slate. The rainwater goods are in poor condition and the slate roofs
The second	PRIORITY CATEGORY:	C (C)	have slipped with fractured slates needing replacement.
	OWNER TYPE:	Religious organisation	
	LIST ENTRY NUMBER:	42437	Contact: Chris Miners 0117 975 1355

© Historic England

	SITE NAME:	Church of St Sampson, South Hill	The church requires significant repairs to its lathe and plaster ceiling, pieces of which periodically fall causing
	DESIGNATION:	Listed Place of Worship grade I	damage and potentially danger to users. Other repairs needed to window tracery.
	CONDITION:	Poor	
	PRIORITY CATEGORY:	D (D)	
STO BEL	OWNER TYPE:	Religious organisation	
and the second	LIST ENTRY NUMBER:	1140786	Contact: Chris Miners 0117 975 1355

© Historic England

	SITE NAME:	Methodist Chuch (former Wesleyan Chapel), Chapel Road, St. Just	Large and prominent chapel at the edge of the small town of St Just. Granite walled with slate roof. Generally plain with large multi-paned arch headed windows but with a
	DESIGNATION:	Listed Place of Worship grade II*, CA, WHS	grand portico on the street front. Complete galleried interior. Serious rain ingress is affecting the interior especially around the organ chamber at the back end, together with falls of gutters. Some repairs to this area have now taken place. Coastal Revival Fund grant has be
	CONDITION:	Poor	
TRE	PRIORITY CATEGORY:	C (C)	announced for the regeneration of the chapel.
	OWNER TYPE:	Religious organisation	
	LIST ENTRY NUMBER:	4329	Contact: Chris Miners 0117 975 1355

© Historic England

PRIORITY	CATEGORIES	

#### А

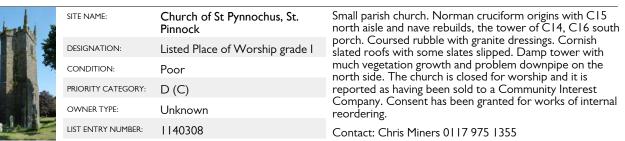
- Immediate risk of further rapid deterioration or loss of fabric; no
- Immediate risk of further rapid deterioration or loss of fabric; solution agreed but not yet В implemented.
- C Slow decay; no solution agreed.

 D Slow decay; solution agreed but F not yet implemented.
 E Under repair or in fair to good repair, but no user lacentified; or under threat of vacancy with no obvious new user (applicable only to buildings capable of beneficial use) use).

Repair scheme in progress and (where applicable) end use or user identified; or functionally redundant buildings with new use agreed but not yet implemented.

NOTE Last year's priority category is shown in brackets (otherwise, New Entry is noted).

- CA Conservation Area LB Listed Building LPA Local Planning Authon NP National Park RPG Registered Park and 0 SM Scheduled Monumen UA Unitary Authority WHS World Heritage Site Conservation Area Listed Building Local Planning Authority National Park Registered Park and Garden Scheduled Monument



© Historic England

SITE NAME:       Church of St Gregory, Treneglos       Small parish church high on the North Cornish plateau. Two aisles and a high west tower are from the C15, heavily restored 1858. Tower rebuilt 1871. A Listed Places of Worship Roof Repair Grant was awarded in 2016 for roof and rainwater repairs. However the outer roof slopes and the timber floor of the tower still need urgent repair.         PRIORITY CATEGORY:       F (F)         OWNER TYPE:       Religious organisation         LIST ENTRY NUMBER:       1310214				
DESIGNATION:       Listed Place of Worship grade II*         CONDITION:       Fair         PRIORITY CATEGORY:       F (F)         OWNER TYPE:       Religious organisation		SITE NAME:		Two aisles and a high west tower are from the CI5, heavily
PRIORITY CATEGORY:     F (F)       OWNER TYPE:     Religious organisation		DESIGNATION:	Listed Place of Worship grade II*	
PRIORITY CATEGORY:     F (F)       OWNER TYPE:     Religious organisation		CONDITION:	Fair	
		PRIORITY CATEGORY:	F (F)	and amber hoor of the tower still need digent repair.
LIST ENTRY NUMBER: 1310214 Contact: Chris Miners 0117 975 1355		OWNER TYPE:	Religious organisation	
		LIST ENTRY NUMBER:	1310214	Contact: Chris Miners 0117 975 1355

© Historic England

	SITE NAME:	Church of St Nicholas, Tresmeer	Village church with C15 two-stage tower and C19 rebuilt nave. Surrounding church yard. Interior contains Norman			
	DESIGNATION:	Listed Place of Worship grade II*	font. This church is closed and is being prepared for disposal to new owner by the Church of England.			
Real Control	CONDITION:	Fair				
	PRIORITY CATEGORY:	D (C)				
	OWNER TYPE:	Religious organisation				
	LIST ENTRY NUMBER:	1161299	Contact: Catherine Marlow 0117 975 0732			

© Historic England

	SITE NAME:	Church of St Werburgh, Warbstow	Small parish church. Nave and chancel of Norman origin and of rubblestone, coursed slate tower and granite ashlar
	DESIGNATION:	Listed Place of Worship grade II*	north aisle added in C15 and north porch in 1601. Restored 1861. Cornish slate roofs which have slipped
	CONDITION:	Poor	slates, especially the porch. The rainwater system needs overhauling.
	PRIORITY CATEGORY:	C (C)	
	OWNER TYPE:	Religious organisation	
	LIST ENTRY NUMBER:	6 53	Contact: Chris Miners 0117 975 1355

© Historic England



SITE NAME:	Parish Church of St Anne, Whitstone Head, Whitstone	Large parish church with a C13 core with C15 upper tower and three-aisle plan. The porch and the chancel originate
DESIGNATION:	Listed Place of Worship grade I	from the 1882 restoration. Mostly slatestone rubble with granite dressings. Cornish slate roofs. In fair condition
CONDITION:	Poor	overall but very bad damp in the tower due to a leaking downpipe on the north side. Unguttered pitches on the
PRIORITY CATEGORY:	C (C)	north and south eaves. Slates are starting to slip from the
OWNER TYPE:	Religious organisation	roof pitches.
LIST ENTRY NUMBER:	1142426	Contact: Chris Miners 0117 975 1355

© Historic England

#### PRIORITY CATEGORIES

- Immediate risk of further rapid deterioration or loss of fabric; no А
- solution agreed. Immediate risk of further rapid deterioration or loss of fabric; В solution agreed but not yet implemented.
- С Slow decay; no solution agreed.
- Slow decay; solution agreed but F not yet implemented.

D

Е

Under repair or in fair to good repair, but no user identified; or under threat of vacancy with no obvious new user (applicable only to buildings capable of beneficial use).

Repair scheme in progress and (where applicable) end use or user identified; or functionally redundant buildings with new use agreed but not yet implemented.

NOTE Last year's priority category is shown in brackets (otherwise, New Entry is noted).

- CA
- LB LPA
- Conservation Area Listed Building Local Planning Authority National Park NP
- RPG Registered Park and Garden Scheduled Monument
- SM
- UA Unitary Authority WHS World Heritage Site

SITE NAME:	Group of round barrows south of Penadlake		
DESIGNATION:	Scheduled Monument	LIST ENTRY NUMBER:	1004436
CONDITION:	Generally satisfactory but with significant localised problems	TREND:	Improving
PRINCIPAL VULNERABILITY:	Animal burrowing - Badger - moderate	NEW ENTRY?:	No
OWNER TYPE:	Commercial company	CONTACT:	Ann Preston-Jones 07917 642388
SITE NAME:	Mabel Barrow		
DESIGNATION:	Scheduled Monument	LIST ENTRY NUMBER:	1006683
CONDITION:	Extensive significant problems	TREND:	Declining
PRINCIPAL VULNERABILITY:	Arable ploughing	NEW ENTRY?:	No
OWNER TYPE:	Private	CONTACT:	Ann Preston-Jones 07917 642388
SITE NAME:	Deserted medieval settlement and field system wit post-medieval farmhouse north west of Tresibbet	h incorporated pre Farm, Altarnun	historic settlement and field system an
DESIGNATION:	Scheduled Monument	LIST ENTRY NUMBER:	1007775
CONDITION:	Generally unsatisfactory with major localised problems	TREND:	Declining
PRINCIPAL VULNERABILITY:	Scrub/tree growth	NEW ENTRY?:	No
OWNER TYPE:	Private	CONTACT:	Ann Preston-Jones 07917 642388
SITE NAME:	Prehistoric coaxial field system, incorporated and adjacent hut circles, stone setting, linear boundaries and medieval settlement on Fox Tor and Treburland Farm, Altarnun		
DESIGNATION:	Scheduled Monument	LIST ENTRY NUMBER:	1008245
CONDITION:	Generally unsatisfactory with major localised problems	TREND:	Declining
PRINCIPAL VULNERABILITY:	Stock erosion - extensive	NEW ENTRY?:	No
OWNER TYPE:	Private, multiple owners	CONTACT:	Ann Preston-Jones 07917 642388
SITE NAME:	Prehistoric irregular field system and hut circle set deserted settlement south east of Tresibbet Farm,		ent medieval regular field system and
DESIGNATION:	Scheduled Monument	LIST ENTRY NUMBER:	1007776
CONDITION:	Generally unsatisfactory with major localised problems	TREND:	Stable
PRINCIPAL VULNERABILITY:	Scrub/tree growth	NEW ENTRY?:	No
OWNER TYPE:	Private, multiple owners	CONTACT:	Ann Preston-Jones 07917 642388
SITE NAME:	Prehistoric stone alignment I kilometre SSE of East	tmoorgate, Altarnu	n
DESIGNATION:	Scheduled Monument	LIST ENTRY NUMBER:	1012228
CONDITION:	Generally unsatisfactory with major localised problems	TREND:	Declining
PRINCIPAL VULNERABILITY:	Stock erosion - moderate	NEW ENTRY?:	No
OWNER TYPE:	Mixed, multiple owners	CONTACT:	Ann Preston-Jones 07917 642388
SITE NAME:	Nine Stones stone circle 1.03 kilometres NNW of	Bowhayland Farm,	Altarnun / North Hill
DESIGNATION:	Scheduled Monument	LIST ENTRY NUMBER:	1008631
CONDITION:	Generally unsatisfactory with major localised problems	TREND:	Stable
PRINCIPAL VULNERABILITY:	Stock erosion - extensive	NEW ENTRY?:	No
OWNER TYPE:	Private, multiple owners	CONTACT:	Ann Preston-Jones 07917 642388

#### PRIORITY CATEGORIES

#### А

B Immediate risk of further rapid deterioration or loss of fabric; solution agreed.
 C Slow decay; no solution agreed.

 Immediate risk of further rapid deterioration or loss of fabric; no solution agreed.
 D
 Slow decay; solution agreed but not yet implemented.
 F

 Immediate risk of further rapid deterioration or loss of fabric; solution agreed but not yet implemented.
 D
 Slow decay; solution agreed but not yet implemented.
 F

 Slow decay; solution agreed but deterioration or loss of fabric; solution agreed but not yet implemented.
 D
 Slow decay; solution agreed but under repair or in fair to good repair, but no user identified; or obvious new user (applicable only to buildings capable of beneficial user)

 use).

Repair scheme in progress and (where applicable) end use or user identified; or functionally redundant buildings with new use agreed but not yet implemented.

NOTE Last year's priority category is shown in brackets (otherwise, New Entry is noted).

- CA Conservation Area LB Listed Building LPA Local Planning Authon NP National Park RPG Registered Park and 0 SM Scheduled Monumen UA Unitary Authority WHS World Heritage Site
  - Conservation Area Listed Building Local Planning Authority National Park Registered Park and Garden Scheduled Monument

SITE NAME:	Scraesdon Fort, Antony		
DESIGNATION:	Scheduled Monument and Listed Building grade II	LIST ENTRY NUMBER:	1004347 and 1140707
CONDITION:	Generally satisfactory but with significant localised problems	TREND:	Improving
PRINCIPAL VULNERABILITY:	Scrub/tree growth	NEW ENTRY?:	No
OWNER TYPE:	Government or agency	CONTACT:	Annie Evans 0117 975 0673
SITE NAME:	Hut circle group and enclosure north east of Carw	ven, Blisland	
DESIGNATION:	Scheduled Monument	LIST ENTRY NUMBER:	1004659
CONDITION:	Extensive significant problems	TREND:	Declining
PRINCIPAL VULNERABILITY:	Scrub/tree growth	NEW ENTRY?:	No
OWNER TYPE:	Private	CONTACT:	Ann Preston-Jones 07917 642388
ITE NAME:	Castle Pencaire hillfort, two rounds and a field syst	tem, Tregonning Hi	II, Breage / Germoe
DESIGNATION:	Scheduled Monument, LB grade II, CA, WHS	LIST ENTRY NUMBER:	1007293
CONDITION:	Generally unsatisfactory with major localised problems	TREND:	Declining
PRINCIPAL VULNERABILITY:	Scrub/tree growth	NEW ENTRY ?:	No
OWNER TYPE:	Private	CONTACT:	Ann Preston-Jones 07917 642388
SITE NAME:	Binhamy moat 500 yards (460 metres) west of Binl	hamy Farm, Bude-S	tratton
DESIGNATION:	Scheduled Monument	LIST ENTRY NUMBER:	1004655
CONDITION:	Generally unsatisfactory with major localised problems	TREND:	Declining
PRINCIPAL VULNERABILITY:	Permitted development	NEW ENTRY ?:	No
OWNER TYPE:	Private, multiple owners	CONTACT:	Ann Preston-Jones 07917 642388
SITE NAME:	Gunnislake Clitters copper, tin, arsenic and wolfra	m mine, Calstock	
DESIGNATION:	Scheduled Monument, LB grade II, WHS	LIST ENTRY NUMBER:	1017088
CONDITION:	Generally unsatisfactory with major localised problems	TREND:	Declining
PRINCIPAL VULNERABILITY:	Scrub/tree growth	NEW ENTRY?:	No
OWNER TYPE:	Mixed, multiple owners	CONTACT:	Ann Preston-Jones 07917 642388
SITE NAME:	Okeltor C19 arsenic, copper and tin mine, Calstoc	:k	
DESIGNATION:	Scheduled Monument, LB grade II, WHS	LIST ENTRY NUMBER:	1019440
CONDITION:	Generally unsatisfactory with major localised problems	TREND:	Declining
PRINCIPAL VULNERABILITY:	Permitted development	NEW ENTRY?:	No
OWNER TYPE:	Private	CONTACT:	Ann Preston-Jones 07917 642388
SITE NAME:	Prince of Wales Mine at Harrowbarrow, Calstock		
DESIGNATION:	Scheduled Monument, WHS	LIST ENTRY NUMBER:	1021411
CONDITION:	Extensive significant problems	TREND:	Declining
PRINCIPAL VULNERABILITY:	Vandalism	NEW ENTRY ?:	No
OWNER TYPE:	Crown	CONTACT:	Ann Preston-Jones 07917 642388

#### PRIORITY CATEGORIES

#### Immediate risk of further rapid deterioration or loss of fabric; no А

- B Immediate risk of further rapid deterioration or loss of fabric; solution agreed.
   C Slow decay; no solution agreed.

 D Slow decay; solution agreed but F not yet implemented.
 E Under repair or in fair to good repair, but no user lidentified; or under threat of vacancy with no obvious new user (applicable only to buildings capable of beneficial use) use).

Repair scheme in progress and (where applicable) end use or user identified; or functionally redundant buildings with new use agreed but not yet implemented.

NOTE Last year's priority category is shown in brackets (otherwise, New Entry is noted).

- CA Conservation Area LB Listed Building LPA Local Planning Authon NP National Park RPG Registered Park and 0 SM Scheduled Monumen UA Unitary Authority WHS World Heritage Site Conservation Area Listed Building Local Planning Authority National Park Registered Park and Garden Scheduled Monument

SITE NAME:	Tamar Canal, Gunnislake, Calstock		
DESIGNATION:	Scheduled Monument, WHS	LIST ENTRY NUMBER:	1007302
CONDITION:	Generally satisfactory but with significant localised problems	TREND:	Improving
PRINCIPAL VULNERABILITY:	Deterioration - in need of management	NEW ENTRY?:	No
OWNER TYPE:	Private, multiple owners	CONTACT:	Ann Preston-Jones 07917 642388
SITE NAME:	The remains of the Chapel of St la and adjacent cel	ll, Camborne	
DESIGNATION:	Scheduled Monument, WHS	LIST ENTRY NUMBER:	1441204
CONDITION:	Generally satisfactory but with significant localised problems	TREND:	Declining
PRINCIPAL VULNERABILITY:	Scrub/tree growth	NEW ENTRY?:	No
OWNER TYPE:	Private	CONTACT:	Ann Preston-Jones 07917 642388
SITE NAME:	Council Barrow, Cardinham		
DESIGNATION:	Scheduled Monument	LIST ENTRY NUMBER:	1004476
CONDITION:	Generally satisfactory but with significant localised problems	TREND:	Declining
PRINCIPAL VULNERABILITY:	Scrub/tree growth	NEW ENTRY?:	No
OWNER TYPE:	Private	CONTACT:	Ann Preston-Jones 07917 642388
SITE NAME:	Carn Brea Castle, Carn Brea		
Designation:	Scheduled Monument, 2 LBs, CA, WHS	LIST ENTRY NUMBER:	1006704
CONDITION:	Generally unsatisfactory with major localised problems	TREND:	Stable
PRINCIPAL VULNERABILITY:	Scrub/tree growth	NEW ENTRY ?:	No
OWNER TYPE:	Local authority	CONTACT:	Ann Preston-Jones 07917 642388
SITE NAME:	Wheal Busy, Chacewater		
DESIGNATION:	Scheduled Monument, LB grade II, WHS	LIST ENTRY NUMBER:	1021392
CONDITION:	Generally unsatisfactory with major localised problems	TREND:	Declining
PRINCIPAL VULNERABILITY:	Deterioration - in need of management	NEW ENTRY?:	No
OWNER TYPE:	Private	CONTACT:	Ann Preston-Jones 07917 642388
SITE NAME:	Melangoose camp, Colan		
DESIGNATION:	Scheduled Monument	LIST ENTRY NUMBER:	1004426
CONDITION:	Generally unsatisfactory with major localised problems	TREND:	Declining
PRINCIPAL VULNERABILITY:	Scrub/tree growth	NEW ENTRY?:	No
OWNER TYPE:	Mixed, multiple owners	CONTACT:	Ann Preston-Jones 07917 642388
SITE NAME:	Round at Lower Treloskan, Cury		
DESIGNATION:	Scheduled Monument	LIST ENTRY NUMBER:	1004267
	Generally unsatisfactory with major localised	TREND:	Declining
CONDITION:	problems		0
	problems Arable ploughing	NEW ENTRY?:	No
CONDITION: PRINCIPAL VULNERABILITY: OWNER TYPE:		NEW ENTRY?: CONTACT:	-

#### PRIORITY CATEGORIES

#### Immediate risk of further rapid deterioration or loss of fabric; no А

- B Immediate risk of further rapid deterioration or loss of fabric; solution agreed.
   C Slow decay; no solution agreed.

 D Slow decay; solution agreed but F not yet implemented.
 E Under repair or in fair to good repair, but no user lidentified; or under threat of vacancy with no obvious new user (applicable only to buildings capable of beneficial use) use).

Repair scheme in progress and (where applicable) end use or user identified; or functionally redundant buildings with new use agreed but not yet implemented.

NOTE Last year's priority category is shown in brackets (otherwise, New Entry is noted).

- CA Conservation Area LB Listed Building LPA Local Planning Authon NP National Park RPG Registered Park and 0 SM Scheduled Monumen UA Unitary Authority WHS World Heritage Site Conservation Area Listed Building Local Planning Authority National Park Registered Park and Garden Scheduled Monument

TERITAGE AT KISK 2022 / SOU	JTH WEST / CORNWALL (UA)		
SITE NAME:	Killibury Castle later prehistoric hillfort, Eglosha	yle	
DESIGNATION:	Scheduled Monument	LIST ENTRY NUMBER:	1010439
CONDITION:	Extensive significant problems	TREND:	Declining
PRINCIPAL VULNERABILITY:	Deterioration - in need of management	NEW ENTRY ?:	No
OWNER TYPE:	Commercial company	CONTACT:	Ann Preston-Jones 07917 642388
SITE NAME:	Jewish and Congregationalist cemeteries at Pon	sharden, Falmouth / Pe	enryn
DESIGNATION:	Scheduled Monument	LIST ENTRY NUMBER:	1020815
CONDITION:	Generally unsatisfactory with major localised problems	TREND:	Stable
PRINCIPAL VULNERABILITY:	Vandalism	NEW ENTRY ?:	No
OWNER TYPE:	Mixed, multiple owners	CONTACT:	Ann Preston-Jones 07917 642388
SITE NAME:	An early Christian memorial stone 380 metres	south east of Worthyv	ale Manor, Forrabury and Minster
DESIGNATION:	Scheduled Monument	LIST ENTRY NUMBER:	1018701
CONDITION:	Generally unsatisfactory with major localised problems	TREND:	Declining
PRINCIPAL VULNERABILITY:	Flooding	NEW ENTRY ?:	No
OWNER TYPE:	Private	CONTACT:	Ann Preston-Jones 07917 642388
SITE NAME:	Dingerein Castle small multivallate hillfort and a	nnexe, 240 metres no	rth west of Curgurrel Farm, Gerrans
DESIGNATION:	Scheduled Monument	LIST ENTRY NUMBER:	1019742
CONDITION:	Generally unsatisfactory with major localised problems	TREND:	Improving
PRINCIPAL VULNERABILITY:	Animal burrowing - extensive	NEW ENTRY?:	No
OWNER TYPE:	Private	CONTACT:	Ann Preston-Jones 07917 642388
SITE NAME:	Group of round barrows north of Hayle Kimbro	o Pool, Grade-Ruan / I	Mullion
DESIGNATION:	Scheduled Monument	LIST ENTRY NUMBER:	1003082
CONDITION:	Generally unsatisfactory with major localised problems	TREND:	Declining
PRINCIPAL VULNERABILITY:	Scrub/tree growth	NEW ENTRY ?:	No
OWNER TYPE:	Private	CONTACT:	Ann Preston-Jones 07917 642388
SITE NAME:	Cliff castle west of Gunwalloe Church, Gunwall	oe	
DESIGNATION:	Scheduled Monument	LIST ENTRY NUMBER:	1004265
CONDITION:	Generally unsatisfactory with major localised problems	TREND:	Declining
PRINCIPAL VULNERABILITY:	Coastal erosion	NEW ENTRY?:	No
OWNER TYPE:	Charity (heritage)	CONTACT:	Ann Preston-Jones 07917 642388
SITE NAME:	Grambla Roman camp, Gweek		
DESIGNATION:	Scheduled Monument	LIST ENTRY NUMBER:	1003078
CONDITION:	Extensive significant problems	TREND:	Declining
PRINCIPAL VULNERABILITY:	Stock erosion - moderate	NEW ENTRY ?:	No
OWNER TYPE:	Commercial company	CONTACT:	Ann Preston-Jones 07917 642388

#### PRIORITY CATEGORIES

#### Immediate risk of further rapid deterioration or loss of fabric; no А

- B Immediate risk of further rapid deterioration or loss of fabric; solution agreed.
   C Slow decay; no solution agreed.

 D Slow decay; solution agreed but F not yet implemented.
 E Under repair or in fair to good repair, but no user identified; or under threat of vacancy with no obvious new user (applicable only to buildings capable of beneficial use) use).

Repair scheme in progress and (where applicable) end use or user identified; or functionally redundant buildings with new use agreed but not yet implemented.

NOTE Last year's priority category is shown in brackets (otherwise, New Entry is noted).

- CA Conservation Area LB Listed Building LPA Local Planning Authon NP National Park RPG Registered Park and 0 SM Scheduled Monumen UA Unitary Authority WHS World Heritage Site Conservation Area Listed Building Local Planning Authority National Park Registered Park and Garden Scheduled Monument

SITE NAME:	Round barrow 20 yards (18 metres) north west o	of Tolvan Cross, Gw	eek	
DESIGNATION:	Scheduled Monument	LIST ENTRY NUMBER:	1004269	
CONDITION:	Generally unsatisfactory with major localised problems	TREND:	Declining	
PRINCIPAL VULNERABILITY:	Arable ploughing	NEW ENTRY?:	No	
OWNER TYPE:	Private	CONTACT:	Ann Preston-Jones 07917 642388	
SITE NAME:	Rectangular camp south west of Trevarnon Round, Gwinear-Gwithian			
DESIGNATION:	Scheduled Monument	LIST ENTRY NUMBER:	1004468	
CONDITION:	Generally unsatisfactory with major localised problems	TREND:	Declining	
PRINCIPAL VULNERABILITY:	Arable ploughing	NEW ENTRY?:	No	
OWNER TYPE:	Commercial company	CONTACT:	Ann Preston-Jones 07917 642388	
SITE NAME:	Roseworthy Arsenic Works, 700 metres west of	Cornhill Farm, Gwir	near-Gwithian	
DESIGNATION:	Scheduled Monument	LIST ENTRY NUMBER:	1021418	
CONDITION:	Generally unsatisfactory with major localised problems	TREND:	Declining	
PRINCIPAL VULNERABILITY:	Collapse	NEW ENTRY?:	No	
OWNER TYPE:	Private, multiple owners	CONTACT:	Ann Preston-Jones 07917 642388	
SITE NAME:	Trevarnon Round, Gwithian, Gwinear-Gwithian			
DESIGNATION:	Scheduled Monument	LIST ENTRY NUMBER:	1006696	
CONDITION:	Extensive significant problems	TREND:	Declining	
PRINCIPAL VULNERABILITY:	Arable ploughing	NEW ENTRY?:	No	
OWNER TYPE:	Private, multiple owners	CONTACT:	Ann Preston-Jones 07917 642388	
SITE NAME:	Castle Kayle (earthwork), Phillack, Hayle			
DESIGNATION:	Scheduled Monument	LIST ENTRY NUMBER:	1006688	
CONDITION:	Extensive significant problems	TREND:	Declining	
PRINCIPAL VULNERABILITY:	Permitted development	NEW ENTRY?:	No	
OWNER TYPE:	Private, multiple owners	CONTACT:	Ann Preston-Jones 07917 642388	
SITE NAME:	Carvannel cliff castle, Illogan			
DESIGNATION:	Scheduled Monument	LIST ENTRY NUMBER:	1004390	
CONDITION:	Generally unsatisfactory with major localised problems	TREND:	Stable	
PRINCIPAL VULNERABILITY:	Coastal erosion	NEW ENTRY?:	No	
OWNER TYPE:	Charity (heritage)	CONTACT:	Ann Preston-Jones 07917 642388	
SITE NAME:	'Headon Barrow' near Headon Cross, Jacobstow			
DESIGNATION:	Scheduled Monument	LIST ENTRY NUMBER:	1005434	
CONDITION:	Generally unsatisfactory with major localised problems	TREND:	Declining	
PRINCIPAL VULNERABILITY:	Scrub/tree growth	NEW ENTRY?:	No	
OWNER TYPE:	Private	CONTACT:	Ann Preston-Jones 07917 642388	

#### PRIORITY CATEGORIES

#### Immediate risk of further rapid deterioration or loss of fabric; no А

- B Immediate risk of further rapid deterioration or loss of fabric; solution agreed.
   C Slow decay; no solution agreed.

 D Slow decay; solution agreed but F not yet implemented.
 E Under repair or in fair to good repair, but no user identified; or under threat of vacancy with no obvious new user (applicable only to buildings capable of beneficial use) use).

Repair scheme in progress and (where applicable) end use or user identified; or functionally redundant buildings with new use agreed but not yet implemented.

NOTE Last year's priority category is shown in brackets (otherwise, New Entry is noted).

- CA Conservation Area LB Listed Building LPA Local Planning Authon NP National Park RPG Registered Park and 0 SM Scheduled Monumen UA Unitary Authority WHS World Heritage Site Conservation Area Listed Building Local Planning Authority National Park Registered Park and Garden Scheduled Monument

	JTH WEST / CORNWALL (UA)		
SITE NAME:	Round barrow 650 metres east of Carrine, Kea		
DESIGNATION:	Scheduled Monument	LIST ENTRY NUMBER:	1019086
CONDITION:	Generally unsatisfactory with major localised problems	TREND:	Stable
PRINCIPAL VULNERABILITY:	Scrub/tree growth	NEW ENTRY?:	No
OWNER TYPE:	Mixed, multiple owners	CONTACT:	Ann Preston-Jones 07917 642388
SITE NAME:	Round 200 metres north west of Penventinnie, Ke	nwyn	
DESIGNATION:	Scheduled Monument	LIST ENTRY NUMBER:	1016063
CONDITION:	Generally unsatisfactory with major localised problems	TREND:	Improving
PRINCIPAL VULNERABILITY:	Animal burrowing - extensive	NEW ENTRY?:	No
OWNER TYPE:	Private	CONTACT:	Ann Preston-Jones 07917 642388
SITE NAME:	The Castles, Kilkhampton		
DESIGNATION:	Scheduled Monument	LIST ENTRY NUMBER:	1003079
CONDITION:	Generally satisfactory but with significant localised problems	TREND:	Improving
PRINCIPAL VULNERABILITY:	Scrub/tree growth	NEW ENTRY ?:	No
OWNER TYPE:	Charity (heritage)	CONTACT:	Ann Preston-Jones 07917 642388
SITE NAME:	Five bowl barrows 480 metres and 510 metres north of Hendra Farm, Ladock		
DESIGNATION:	Scheduled Monument	LIST ENTRY NUMBER:	1019021
CONDITION:	Generally unsatisfactory with major localised problems	TREND:	Stable
PRINCIPAL VULNERABILITY:	Scrub/tree growth	NEW ENTRY ?:	No
OWNER TYPE:	Private	CONTACT:	Ann Preston-Jones 07917 642388
SITE NAME:	Round and annexe 720 metres WSW of Tregear,	Ladock	
DESIGNATION:	Scheduled Monument	LIST ENTRY NUMBER:	1020179
CONDITION:	Generally unsatisfactory with major localised problems	TREND:	Declining
PRINCIPAL VULNERABILITY:	Arable ploughing	NEW ENTRY ?:	No
OWNER TYPE:	Private	CONTACT:	Ann Preston-Jones 07917 642388
SITE NAME:	Churchyard cross in Lanivet churchyard, 5 metres	west of the church	, Lanivet
DESIGNATION:	Scheduled Monument, 2 LBs	LIST ENTRY NUMBER:	1014229
CONDITION:	Generally satisfactory but with significant localised problems	TREND:	Improving
PRINCIPAL VULNERABILITY:	Scrub/tree growth	NEW ENTRY?:	No
OWNER TYPE:	Religious organisation	CONTACT:	Ann Preston-Jones 07917 642388
SITE NAME:	Earlier prehistoric hillfort, two cairns, medieval po transhumance huts on Stowe's Hill, Linkinhorne	und and adjacent pi	rehistoric field systems, hut circles an
DESIGNATION:	Scheduled Monument, CA, WHS	LIST ENTRY NUMBER:	1012352
CONDITION:	Generally satisfactory but with significant localised problems	TREND:	Declining
PRINCIPAL VULNERABILITY:	Plant growth	NEW ENTRY ?:	No
OWNER TYPE:	Crown	CONTACT:	Ann Preston-Jones 07917 642388

#### PRIORITY CATEGORIES

#### Immediate risk of further rapid deterioration or loss of fabric; no А

- B Immediate risk of further rapid deterioration or loss of fabric; solution agreed.
   C Slow decay; no solution agreed.

 D Slow decay; solution agreed but F not yet implemented.
 E Under repair or in fair to good repair, but no user lidentified; or under threat of vacancy with no obvious new user (applicable only to buildings capable of beneficial use) use).

Repair scheme in progress and (where applicable) end use or user identified; or functionally redundant buildings with new use agreed but not yet implemented.

NOTE Last year's priority category is shown in brackets (otherwise, New Entry is noted).

- CA Conservation Area LB Listed Building LPA Local Planning Authon NP National Park RPG Registered Park and 0 SM Scheduled Monumen UA Unitary Authority WHS World Heritage Site
  - Conservation Area Listed Building Local Planning Authority National Park Registered Park and Garden Scheduled Monument

HERITAGE AT RISK 2022 / SOU	JTH WEST / CORNWALL (UA)		
SITE NAME:	Early medieval transhumance hut 740 metres west	of Blackcoombe Fa	ırm, Linkinhorne
DESIGNATION:	Scheduled Monument	LIST ENTRY NUMBER:	1011899
CONDITION:	Generally unsatisfactory with major localised problems	TREND:	Declining
PRINCIPAL VULNERABILITY:	Plant growth	NEW ENTRY?:	No
OWNER TYPE:	Crown	CONTACT:	Ann Preston-Jones 07917 642388
SITE NAME:	Prehistoric funerary cist 1.275 kilometres north w	est of Wardbrook I	Farm, Linkinhorne
DESIGNATION:	Scheduled Monument	LIST ENTRY NUMBER:	1012043
CONDITION:	Generally unsatisfactory with major localised problems	TREND:	Declining
PRINCIPAL VULNERABILITY:	Flooding	NEW ENTRY?:	No
OWNER TYPE:	Crown	CONTACT:	Ann Preston-Jones 07917 642388
SITE NAME:	Two adjacent transhumance huts on Caradon Hill,	450 metres north	of East Caradon Farm, Linkinhorne
DESIGNATION:	Scheduled Monument, CA, WHS	LIST ENTRY NUMBER:	1011900
CONDITION:	Generally unsatisfactory with major localised problems	TREND:	Declining
PRINCIPAL VULNERABILITY:	Plant growth	NEW ENTRY?:	No
OWNER TYPE:	Private	CONTACT:	Ann Preston-Jones 07917 642388
SITE NAME:	Two cairns, centred 82 metres and 110 metres so	uth west of Carado	n Hill summit, Linkinhorne
DESIGNATION:	Scheduled Monument, CA, WHS	LIST ENTRY NUMBER:	1011810
CONDITION:	Generally satisfactory but with significant localised problems	TREND:	Declining
PRINCIPAL VULNERABILITY:	Plant growth - General	NEW ENTRY?:	No
OWNER TYPE:	Private	CONTACT:	Ann Preston-Jones 07917 642388
SITE NAME:	Neolithic long cairn, prehistoric regular and irregu enclosure 625 metres west of Blackcoombe Farm,	lar aggregate field s Linkinhorne / Nort	ystems, linear boundaries and medieva h Hill
DESIGNATION:	Scheduled Monument	LIST ENTRY NUMBER:	1010221
CONDITION:	Generally unsatisfactory with major localised problems	TREND:	Declining
PRINCIPAL VULNERABILITY:	Plant growth	NEW ENTRY?:	No
OWNER TYPE:	Private	CONTACT:	Ann Preston-Jones 07917 642388
SITE NAME:	Medieval and post-medieval tin and copper mines v northern slopes of Caradon Hill, Linkinhorne / St.		system on the middle and lower
DESIGNATION:	Scheduled Monument, 2 LBs, part in CA, WHS	LIST ENTRY NUMBER:	1020942
CONDITION:	Generally satisfactory but with significant localised problems	TREND:	Declining
PRINCIPAL VULNERABILITY:	Plant growth	NEW ENTRY?:	No
OWNER TYPE:	Private	CONTACT:	Ann Preston-Jones 07917 642388
ITE NAME:	Castle an Dinas, Ludgvan		
DESIGNATION:	Scheduled Monument, LB grade II	LIST ENTRY NUMBER:	1006725
CONDITION:	Generally unsatisfactory with major localised problems	TREND:	Stable
PRINCIPAL VULNERABILITY:	Scrub/tree growth	NEW ENTRY?:	No
OWNER TYPE:	Mixed, multiple owners	CONTACT:	Ann Preston-Jones 07917 642388

### PRIORITY CATEGORIES

#### Immediate risk of further rapid deterioration or loss of fabric; no А

B Immediate risk of further rapid deterioration or loss of fabric; solution agreed.
 C Slow decay; no solution agreed.

 D Slow decay; solution agreed but F not yet implemented.
 E Under repair or in fair to good repair, but no user identified; or under threat of vacancy with no obvious new user (applicable only to buildings capable of beneficial use) use).

Repair scheme in progress and (where applicable) end use or user identified; or functionally redundant buildings with new use agreed but not yet implemented.

NOTE Last year's priority category is shown in brackets (otherwise, New Entry is noted).

- CA Conservation Area LB Listed Building LPA Local Planning Authon NP National Park RPG Registered Park and 0 SM Scheduled Monumen UA Unitary Authority WHS World Heritage Site Conservation Area Listed Building Local Planning Authority National Park Registered Park and Garden Scheduled Monument

SITE NAME:	Round 450 yards (405 metres) north west of Lowe	er Chellew Farm. Lu	udgvan
DESIGNATION:	Scheduled Monument	LIST ENTRY NUMBER:	1004262
CONDITION:	Extensive significant problems	TREND:	Declining
PRINCIPAL VULNERABILITY:	Vehicle damage/erosion - extensive	NEW ENTRY?:	No
OWNER TYPE:	Private	CONTACT:	Ann Preston-Jones 07917 642388
SITE NAME:	Ancient village and fields at Boswarva Carn, Madro	n	
DESIGNATION:	Scheduled Monument	LIST ENTRY NUMBER:	1004466
CONDITION:	Generally satisfactory but with significant localised problems	TREND:	Improving
PRINCIPAL VULNERABILITY:	Scrub/tree growth	NEW ENTRY?:	No
OWNER TYPE:	Private	CONTACT:	Ann Preston-Jones 07917 642388
SITE NAME:	Round barrow 530 yards (480 metres) north west	of Nancothan Cott	tages, Madron
DESIGNATION:	Scheduled Monument	LIST ENTRY NUMBER:	1004311
CONDITION:	Generally unsatisfactory with major localised problems	TREND:	Unknown
PRINCIPAL VULNERABILITY:	Arable ploughing	NEW ENTRY?:	Yes
OWNER TYPE:	Commercial company	CONTACT:	Ann Preston-Jones 07917 642388
SITE NAME:	Courtyard houses north east of Newmill, Madron		
DESIGNATION:	Scheduled Monument	LIST ENTRY NUMBER:	1004356
CONDITION:	Generally unsatisfactory with major localised problems	TREND:	Declining
PRINCIPAL VULNERABILITY:	Scrub/tree growth	NEW ENTRY?:	No
OWNER TYPE:	Private	CONTACT:	Ann Preston-Jones 07917 642388
SITE NAME:	Hut circles with associated field system 400 yards	(360 metres) south	west of Little Higher Bosullow, Madro
DESIGNATION:	Scheduled Monument, WHS	LIST ENTRY NUMBER:	1004316
CONDITION:	Generally unsatisfactory with major localised problems	TREND:	Declining
PRINCIPAL VULNERABILITY:	Scrub/tree growth	NEW ENTRY?:	No
OWNER TYPE:	Private	CONTACT:	Ann Preston-Jones 07917 642388
SITE NAME:	Two barrows south of Zachry's Island, Newquay		
DESIGNATION:	Scheduled Monument	LIST ENTRY NUMBER:	1004461
CONDITION:	Generally satisfactory but with significant localised problems	TREND:	Declining
PRINCIPAL VULNERABILITY:	Coastal erosion	NEW ENTRY?:	Yes
OWNER TYPE:	Private	CONTACT:	Ann Preston-Jones 07917 642388
SITE NAME:	Round 300 yards (270 metres) north east of Newr	nill, Madron	
DESIGNATION:	Scheduled Monument	LIST ENTRY NUMBER:	1004627
CONDITION:	Generally unsatisfactory with major localised problems	TREND:	Declining
PRINCIPAL VULNERABILITY:	Scrub/tree growth	NEW ENTRY?:	No
OWNER TYPE:	Private	CONTACT:	Ann Preston-Jones 07917 642388

### PRIORITY CATEGORIES

#### Immediate risk of further rapid deterioration or loss of fabric; no А

- B Immediate risk of further rapid deterioration or loss of fabric; solution agreed.
   C Slow decay; no solution agreed.

 D Slow decay; solution agreed but F not yet implemented.
 E Under repair or in fair to good repair, but no user lidentified; or under threat of vacancy with no obvious new user (applicable only to buildings capable of beneficial use) use).

Repair scheme in progress and (where applicable) end use or user identified; or functionally redundant buildings with new use agreed but not yet implemented.

NOTE Last year's priority category is shown in brackets (otherwise, New Entry is noted).

- CA Conservation Area LB Listed Building LPA Local Planning Authon NP National Park RPG Registered Park and 0 SM Scheduled Monumen UA Unitary Authority WHS World Heritage Site Conservation Area Listed Building Local Planning Authority National Park Registered Park and Garden Scheduled Monument

Str Name:       St Madron Well 500 yards (460 metres) south ess of Boswarthen, Matron         DERGMATION       Scheduled Monument       UST ENTRY NUMBER       [00310         CONDITION:       Generally unsatisfactory with major localised problems       No         PRENCIPAL VANERABILTY:       Flooding       New ENTRY:       No         OWNERT TYPE:       Private       CONTACT:       Ann Preston-Jones 07917 6423         STET NAME:       Village settlement north of Bodrify, Madron       Descining       Descining         DESCRAMICON       Scheduled Monument       UST ENTRY NUMBER:       IO04481         CONDETON:       Generally unsatisfactory with major localised problems       TERD:       No         ENDERTON:       Scheduled Monument       UST ENTRY NUMBER:       IO04481         CONDETON:       Private       CONTACT:       Ann Preston-Jones 07917 6423         SIEE NAME:       Barrow 800 yards (730 metres) WINW of Boswens Farm, Madron / Sc. Just       Descining         DESCRATIONI       Scheduled Monument       UST ENTRY NUMBER:       IO04286         CONDETON:       Generally satisfactory but with significant localised problems       TEND:       No         ENDERTON:       Scheduled Monument, LB grade II       UST ENTRY NUMBER:       IO16102         CONDETON:       Scheduled Monument, L	SITE NAME:	Settlement 450 yards (400 metres) north west of l	Middle Carnaquidde	en, Madron
Execution         Execution         Important           Secub/tree growth         NOV ENTRY:         No           OWNERTTYE:         Private         CONTACT:         Ann Preston-Jones 07917 6423           STETAME:         St Madron Well 500 yards (460 metres) south east of Boswarthen, Madron         EDEGRATION:         Stable           DEDISON:         Generally unsatisfactory with major localised problems         TRAND:         Stable           RENORM. VULKERABUTY:         Flooding         NOV ENTRY:         No           OWNERTTYE:         Private         CONTACT:         Ann Preston-Jones 07917 6423           STENAME:         Village settlement north of Bodrify, Madron         ESEGNATION:         Declining           ESEGNATION:         Scheduled Monument         LISTENTRY: NHARE:         1004481           CONTERT:         Scheduled Monument         LISTENTRY: NHARE:         ID04481           CONTERT:         Renow 800 yards (730 metres) WNW of Boswens Farm, Madron / SL Just         ESEGNATION:         No           CONTERT:         Private         CONTACT:         Ann Preston-Jones 07917 6423           STENAME:         Barrow 800 yards (730 metres) WNW of Boswens Farm, Madron / SL Just         ESEGNATION:           EDEGRATION:         Frivate         CONTACT:         Ann Preston-Jones 07917 6423	DESIGNATION:	Scheduled Monument	LIST ENTRY NUMBER:	1003100
OWNERTITEPrivateCONTACT:Ann Preston-Jones 07917 6423STRIAMEScheduled MonumertLBT SHTER NAMERE1004310DEBIGNATION:Scheduled MonumertLBT SHTER NAMERE1004310CONTROLGenerally unsätisfactory with major localisedTRENCStableRENCOM VULNSMARITY:FloodingNew FNTR:NoDEBIGNATION:Scheduled MonumentISE INTER NAMERENoDEBIGNATION:Scheduled MonumentISE INTER NAMERENoDEBIGNATION:Scheduled MonumentISE INTER NAMERENoCONTROLGenerally unsätisfactory with major localised problemsTRENCDecliningRENAMEScheduled MonumentISE INTER NAMERENoCONTROLGenerally unsätisfactory with major localised problemsTRENCNoOWNERT TFE:Scheduled MonumentISE INTER NAMERENoDEBIGNATION:Scheduled MonumentISE INTER NAMEREIO4286CONTROLPrivateCONTROLNoNoCONTROLGenerally statisfactory but with significant localised problemsTRENCNoRENCAU NULKSAMUTY:Vistor erssion - moderateNoNoRENCAU NULKSAMUTY:Vistor erssion - moderateNoNoRENCAU NULKSAMUTY:Vistor erssion - moderateISE INTER NAMEREIO16102RENCAU NULKSAMUTY:Vistor erssion - moderateNoNoRENCAU NULKSAMUTY:Scheduled Monument, LB grade IIISE INTER NAMERENoRENCAU NULKSAMUTY:Scheduled Monument, LB g	CONDITION:	Extensive significant problems	TREND:	Improving
STRAME       St Madron Well 500 yards (460 metres) south est of Boswarthen, Macron         DEBGRANTON:       Scheduled Monument       UST WITKY MARREN         CONDITION:       Generally unsatisfactory with major localised problems       INEW ENTRY         RENCAPAL VULRERABULY:       Flooding       New ENTRY         Probate       Private       CONTRACT:       Ann Preston-Jones 07917 6423         STRAME       Village settlement north of Bodrify, Madron       Declining       Declining         DEBGRANTON:       Scheduled Monument       UST ENTRY MURRER:       1004481         CONDITION       Generally unsatisfactory with major localised problems       TEND:       Declining         STRAME:       Scheduled Monument       UST ENTRY MURRER:       No         CONDITION       Generally satisfactory but with significant localised problems       TEND:       No         STRAME:       Barrow 800 yards (730 metres) WNW of Boswens Farm, Madron / Sc. Just       Just       Just         DEBIGRANTON:       Scheduled Monument       UST ENTRY MURRER:       1004286         CONDITION       Generally satisfactory but with significant localised problems       TEND:       No         STREMAR:       Visitor erosion - moderate       No       Declining         CONDITON:       Scheduled Monument, LB grade II <td< td=""><td>PRINCIPAL VULNERABILITY:</td><td>Scrub/tree growth</td><td>NEW ENTRY?:</td><td>No</td></td<>	PRINCIPAL VULNERABILITY:	Scrub/tree growth	NEW ENTRY?:	No
Designation         Scheduled Monument         USI ENTRY NUMBER:         1004310           CONDITION         Generally unsatisfactory with major localised problems         TRAND:         Stable           RINCORL VOLUMERAULT:         Floading         No         No           OWNER TYPE:         Private         CONTACT:         Ann Preston-Jones 07917 6423           STENMME:         Village settlement north of Bodrify, Madron         Declining           DESIGNATION         Scheduled Monument         UST ENTRY NUMBER:         Docting           CONDITION         Generally unsatisfactory with major localised problems         TREND:         Declining           RINCRAL VOLUMERAUUT:         Scheduled Monument         UST ENTRY NUMBER:         No           CONDITION         Generally satisfactory but with significant localised problems         TREND:         Declining           STETNAME:         Barrow 800 yards (730 metres) WNW of Boswers Farm, Madron / St. Just         Declining           DESIGNATION:         Scheduled Monument         UST ENTRY NUMBER:         1004286           CONDITION         Generally satisfactory but with significant localised problems         TREND:         Declining           RINAME:         Constant region: - moderate         No         Declining           CONDITION         Generally satisfactory but wit	OWNER TYPE:	Private	CONTACT:	Ann Preston-Jones 07917 642388
Concentions         Generally unsatisfactory with major localised problems         TREND:         Stable           RENCIPAL VULNERABLITY:         Flooding         No           RENCIPAL VULNERABLITY:         Flooding         No           OWNER TYPE:         Private         CMARC:         No           OWNER TYPE:         Village settlement north of Bodrify, Madron         100481         100481           DESIGNATION:         Scheduled Monument         UST ENTRY NUMBER:         100481           CONDITION:         Generally unsatisfactory with major localised problems         nervin:         No           CONDITION:         Generally unsatisfactory with major localised problems         nervin:         No           OWNER TYPE:         Entro #000 yards (730 metres) WNW of Boswers         No         No           CONDITION:         Generally satisfactory but with significant localised problems         nervin:         1004286           CONDITION:         Generally satisfactory but with significant localised problems         nervin:         No           CONDITION:         Generally satisfactory but with significant localised problems         nervin:         No           CONDITION:         Generally satisfactory but with significant localised problems         nervin:         No           CONDITION:         Generally satisfactory with	SITE NAME:	St Madron Well 500 yards (460 metres) south eas	t of Boswarthen, Ma	adron
ControlproblemsProblemsNoticeSaturePRINCERAL VULNERABILITY:FloodingNew ENTRY:NoOWNER TYPE:PrivateCONTACT:Ann Preston-jones 07917 6423STEE NAME:Village settlement north of Bodrifty, MadronUST ENTRY NUMBER1004481DESIGNATIONScheduled MonumentUST ENTRY NUMBER1004481CONTONGenerally Unsatifactory with major localisedTREND:NoCONTONGenerally Unsatifactory with major localisedTREND:NoCONTACT:PrivateCONTACT:Ann Preston-jones 07917 6423STE NAME:Barrow 800 yards (730 metres) WNW of BoswensFarm, Madron / St. JustDESIGNATION:Scheduled MonumentUST ENTRY NUMBER1004286CONTACT:Ann Preston-jones 07917 6423TREND:DecliningSTE NAME:Scheduled MonumentUST ENTRY NUMBER1004286CONTACT:Visitor erosion - moderateNEW ENTRY:NoOWNER TYPE:PrivateCONTACT:Ann Preston-Jones 07917 6423STE NAME:Cawaad Fort, Maker-with-RameUST ENTRY NUMBER1016102CONTACT:Camaating planning permissionNEW ENTRY:NoOWNER TYPE:Mixed, multiple ownersCONTACT:Ann Preston-Jones 07917 6423STE NAME:Earthwork redoubts Nos. 1, 2 and 3, Maker-with-RameDecliningENTRY:Mixed, multiple ownersCONTACT:NoOWNER TYPE:Mixed, multiple ownersCONTACT:NoCONTACT:Scheduled Monument, LB grade II <td>DESIGNATION:</td> <td>Scheduled Monument</td> <td>LIST ENTRY NUMBER:</td> <td>1004310</td>	DESIGNATION:	Scheduled Monument	LIST ENTRY NUMBER:	1004310
OWNER TYPE:         Private         CONTACT:         Ann Preston-Jones 07917 6423           STETAMPE:         Village settlement north of Bodrify, Madron         USTENTRY NUMBER:         1004481           DESIGNATION         Scheduled Monument         UST ENTRY NUMBER:         1004481           CONTACT:         Generally unsatisfactory with major localised problems         No           STENAME:         Scheduled Monument         No           OWNER TYPE:         Ortub/tree growth         New ENTRY:         No           OWNER TYPE:         Barrow 800 yards (730 metres) WNW of Boswers Farm, Madron / St Just         1004286           CONDITION         Scheduled Monument         UST ENTRY NUMBER:         1004286           CONDITION         Generally satisfactory but with significant localised problems         TREND:         Declining           STENAME:         Cawsad Fort, Maker-with-Rame         Scheduled Monument, LB grade II         UST ENTRY NUMBER:         IO16102           CONDITION         Scheduled Monument, LB grade II         UST ENTRY NUMBER:         No           CONDITION         Scheduled Monument         UST ENTRY NUMBER:         Declining           STENAME:         Cawsad Fort, Maker-with-Rame         Scheduled Monument         UST ENTRY NUMBER:         1016102           CONDITION         Scheduled Monu	CONDITION:		TREND:	Stable
STIE NAME:       Village settlement north of Bodrifty, Madron       UST ENTRY NUMBER:       1004481         DESIGNATION:       Scheduled Monument       UST ENTRY NUMBER:       1004481         CONDITION:       Generally unsatisfactory with major localised problems       TRENC       Declining         RRINCIPAL VULNERABULTY:       Schub/tree growth       NO       NO         OMNER TYPE:       Private       CONTACT:       Ann Preston-Jones 07917 6423         STEE NAME:       Barrow 800 yards (730 metres) WNW of Boswers Farm, Madron / St. Just       1004286         DESIGNATION:       Scheduled Monument       List ENTRY NUMBER:       1004286         CONDITION:       Generally satisfactory but with significant localised problems       TREND:       Declining         RRINCIPAL VULNERABUTY:       Visitor erosion - moderate       NO       NO         OWNER TYPE:       Private       CONTACT:       Ann Preston-Jones 07917 6423         STEE NAME:       Cawsand Fort, Maker-with-Rame       Declining       Declining         DESIGNATION:       Scheduled Monument, LB grade II       LIST ENTRY NUMBER:       1016102         CONTRET       Development requiring planning permission       NEW ENTRY:       No         OWNER TYPE:       Earthwork redoubts Nos. I, 2 and 3, Maker-with-Rame       Declining <tr< td=""><td>PRINCIPAL VULNERABILITY:</td><td>Flooding</td><td>NEW ENTRY?:</td><td>No</td></tr<>	PRINCIPAL VULNERABILITY:	Flooding	NEW ENTRY?:	No
DESIGNATION:         Scheduled Monument         UST ENTRY NUMBRE         1004481           CONDITION:         Generally unsatisfactory with major localised problems         TREND:         Declining           RENDERAL VULNERABILITY:         Scrub/tree growth         No         No           CONNER TYPE:         Private         CONTACT:         Ann Preston-Jones 07917 6423           STEE NAME:         Barrow 800 yards (730 metres) WNW of Boswens Farm, Madron / St. Just         Declining           DESIGNATION:         Scheduled Monument         UST ENTRY NUMBRE:         1004286           CONDITION:         Generally satisfactory but with significant localised problems         TREND:         Declining           PRINCIPAL VULNERABILITY:         Visitor erosion - moderate         NW INTRY:         No           OWNER TYPE:         Private         Cawsand Fort, Maker-with-Rame         Declining           DESIGNATION:         Scheduled Monument, LB grade II         UST ENTRY NUMBRE:         1016102           CONDITION:         Generally satisfactory but with significant localised problems         TREND:         Declining           STE NAME:         Cawsand Fort, Maker-with-Rame         Declining         Declining           DEGRONATION:         Scheduled Monument         UST ENTRY NUMBRE:         No           OWNER TYPE:	OWNER TYPE:	Private	CONTACT:	Ann Preston-Jones 07917 642388
CONDITION:Generally unsatisfactory with major localised problemsTRIND:DecliningRRINCIPAL VULNERABILITY:Scrub/tree growthNEW ENTRY:NoOWNER TYPE:Barrow 800 yards (730 metres) WNW of BoswersTerm, Madron / St.JustSTEENARE:Barrow 800 yards (730 metres) WNW of BoswersTerm, Madron / St.JustDEBIGNATION:Scheduled MonumentUST ENTRY NUMBER:1004286CONDITION:Generally satisfactory but with significant localised problemsTRIND:DecliningRRINCIPAL VULNERABILITY:Visitor erosion - moderateNoScheduled Monument, DecliningNoOWNER TYPE:PrivateCawsand Fort, Maker-with-RameISTE INTRY NUMBER:1016102OWNER TYPE:Cawsand Fort, Maker-with significant localised problemsTRIND:DecliningOWNER TYPE:Development requiring planning permissionNEW ENTRY:NoOWNER TYPE:Mixed, multiple ownersCONTACT:No Preston-Jones 07917 6423STE NAME:Earthwork redoubts Nos. 1, 2 and 3, Maker-with-RameDecliningOWNER TYPE:Scheduled Monument, LB grade IIUST ENTRY NUMBER:1004254Condition:Scheduled MonumentUST ENTRY NUMBER:NoOWNER TYPE:Scheduled MonumentUST ENTRY NUMBER:NoOWNER TYPE:Scheduled Monument, LB grade IIUST ENTRY NUMBER:NoOWNER TYPE:Scheduled Monument, LB grade IIUST ENTRY NUMBER:NoOWNER TYPE:Scheduled Monument, LB grade IIUST ENTRY NUMBER:No </td <td>SITE NAME:</td> <td>Village settlement north of Bodrifty, Madron</td> <td></td> <td></td>	SITE NAME:	Village settlement north of Bodrifty, Madron		
ConcernationproblemsFinal PrintInterfaceDecliningPRINCIPAL VOLUMERABILITY:Scrub/tree growthNEW KNTRY:NoOWNER TYPE:PrivateCONTACT:Ann Preston-Jones 07917 6423STE NAME:Barrow 800 yards (730 metres) WNW of BoswersFarm, Madron / St. JustDESIGNATION:Scheduled MonumentLIST ENTRY NUMBER:1004286CONTION:Generally satisfactory but with significant localised problemsTREND:DecliningRINCIPAL VOLUMERABILITY:Visitor erosion - moderateNEW ENTRY:NoOWNER TYPE:PrivateCawsand Fort, Maker-with-RameCONTACT:Ann Preston-Jones 07917 6423DESIGNATION:Scheduled Monument, LB grade IILIST ENTRY NUMBER:1016102CONDITION:Generally satisfactory but with significant localised problemsTREND:DecliningRINCIPAL VOLUMERABILITY:Development requiring planning permissionNEW ENTRY:NoOWNER TYPE:Mixed, multiple ownersCONTACT:Ann Preston-Jones 07917 6423STE NAME:Earthwork redoubts Nos. I, 2 and 3, Maker-with-RameDecliningDESIGNATION:Scheduled MonumentLIST ENTRY NUMBER:1004254CONDITION:Generally satisfactory but with significant localised problemsTREND:DecliningSTE NAME:Earthwork redoubts Nos. I, 2 and 3, Maker-with-RameDecliningDESIGNATION:Scheduled MonumentLIST ENTRY NUMBER:1004254CONDITION:Generally satisfactory but with significant localised problemsTREND: <td< td=""><td>DESIGNATION:</td><td>Scheduled Monument</td><td>LIST ENTRY NUMBER:</td><td>1004481</td></td<>	DESIGNATION:	Scheduled Monument	LIST ENTRY NUMBER:	1004481
OWNER TYPE:         Private         CONTACT:         Ann Preston-Jones 07917 6423           STRE NAME:         Barrow 800 yards (730 metres) WNW of Boswens Farm, Madron / St. Just         1004286           DESIGNATION:         Scheduled Monument         UST ENTRY NUMBER         1004286           CONTORN:         Generally satisfactory but with significant localised problems         TREND:         Declining           PRINCIPAL VULNERABILITY:         Visitor erosion - moderate         New ENTRY:         No           OWNER TYPE:         Private         CONTACT:         Ann Preston-Jones 07917 6423           STEE NAME:         Cawsand Fort, Maker-with-Rame         Info         Info           DESIGNATION:         Scheduled Monument, LB grade II         UST ENTRY NUMBER:         1016102           CONDITION:         Generally satisfactory but with significant localised problems         TREND:         Declining           CONDITION:         Generally satisfactory but with significant localised problems         TREND:         No           OWNER TYPE:         Mixed, multiple owners         CONTACT:         No           CONDITION:         Scheduled Monument         UST ENTRY NUMBER:         1004254           CONDITION:         Scheduled Monument         UST ENTRY NUMBER:         1004254           CONDITION:         Scheduled	CONDITION:		TREND:	Declining
STE NAME:       Barrow 800 yards (730 metres) WNW of Boswens Farm, Madron / St. Just         DEBIGNATION:       Scheduled Monument       List ENTRY NUMBER       1004286         CONDITION:       Generally satisfactory but with significant localised problems       TREND:       Declining         RRINCIPAL VULNERABILITY:       Visitor erosion - moderate       No       No         OWNER TYPE:       Private       Constant       CONTACT:       Ann Preston-Jones 07917 6423         STE NAME:       Cawsand Fort, Maker-with-Rame       UST ENTRY NUMBER       1016102         DESIGNATION:       Scheduled Monument, LB grade II       UST ENTRY NUMBER       1016102         CONDITION:       Generally satisfactory but with significant localised problems       TREND:       Declining         PRINCIPAL VULNERABILITY:       Development requiring planning permission       NEW ENTRY NUMBER       No         OWNER TYPE:       Mixed, multiple owners       CONTACT:       Ann Preston-Jones 07917 6423         STE NAME:       Earthwork redoubts Nos. I, 2 and 3, Maker-with-Rame       Declining         DESIGNATION:       Scheduled Monument       UST ENTRY NUMBER       1004254         ConDITION:       Generally satisfactory but with significant localised problems       TREND:       Declining         PRINCIPAL VULNERABILITY:       Scrub/tree growth </td <td>PRINCIPAL VULNERABILITY:</td> <td>Scrub/tree growth</td> <td>NEW ENTRY?:</td> <td>No</td>	PRINCIPAL VULNERABILITY:	Scrub/tree growth	NEW ENTRY?:	No
DESIGNATION:         Scheduled Monument         LIST ENTRY NUMBER:         1004286           CONDITION:         Generally satisfactory but with significant localised problems         TREND:         Declining           RRINCIPAL VULNERABILITY:         Visitor erosion - moderate         New ENTRY:         No           OWNER TYPE:         Private         CONTACT:         Ann Preston-Jones 07917 6423           STEE NAME:         Cawsand Fort, Maker-with-Rame         IO16102         IO16102           DESIGNATION:         Scheduled Monument, LB grade II         LIST ENTRY NUMBER:         1016102           CONDITION:         Generally satisfactory but with significant localised problems         TREND:         Declining           RRINCIPAL VULNERABILITY:         Development requiring planning permission         NEW ENTRY:         No           OWNER TYPE:         Mixed, multiple owners         CONTACT:         Ann Preston-Jones 07917 6423           STEE NAME:         Earthwork redoubts Nos. I, 2 and 3, Maker-with-Retre-         Declining           DESIGNATION:         Scheduled Monument         LIST ENTRY NUMBER:         1004254           CONDITION:         Generally satisfactory but with significant localised problems         TREND:         Declining           DESIGNATION:         Scheduled Monument, LB grade II         NSTE ENTRY NUMBER:         1004254<	OWNER TYPE:	Private	CONTACT:	Ann Preston-Jones 07917 642388
CONDITION:Generally satisfactory but with significant localised problemsTREND:DecliningRRINCIPAL VULNERABILITY:Visitor erosion - moderateNEW ENTRY:NoOWNER TYPE:PrivateCONTACT:Ann Preston-Jones 07917 6423STE NAME:Cawsand Fort, Maker-with-RameUST ENTRY NUMBER:1016102CONDITION:Scheduled Monument, LB grade IIUST ENTRY NUMBER:1016102CONDITION:Generally satisfactory but with significant localised problemsTREND:DecliningRRINCIPAL VULNERABILITY:Development requiring planning permissionNEW ENTRY:NoOWNER TYPE:Mixed, multiple ownersCONTACT:Ann Preston-Jones 07917 6423STE NAME:Earthwork redoubts Nos. I, 2 and 3, Maker-with-Rame1004254CONDITION:Generally satisfactory but with significant localised problemsTREND:1004254CONDITION:Scheduled MonumentUST ENTRY NUMBER:1004254CONDITION:Generally satisfactory but with significant localised problemsTREND:DecliningCONDITION:Generally satisfactory but with significant localised problemsTREND:NoCONDITION:Generally satisfactory but with significant localised problemsTREND:NoSTE NAME:Grenville Battery 550 yards (500 metres) SSV of Mater:NoSTE NAME:Scheduled Monument, LB grade IIUST ENTRY NUMBER:1003114CONDITION:Scheduled Monument, LB grade IIUST ENTRY NUMBER:1003114CONDITION:Scheduled Monument, LB grade II<	SITE NAME:	Barrow 800 yards (730 metres) WNW of Boswen	is Farm, Madron / S	t. Just
ProblemsProblemsProblemsDecliningPRINCIPAL VULNERABILITY:Visitor erosion - moderateNeW ENTRY:NoOWNER TYPE:PrivateCONTACT:Ann Preston-Jones 07917 6423SITE NAME:Cawsand Fort, Maker-with-RameISTE ENTRY NUMBER:1016102DESIGNATION:Scheduled Monument, LB grade IILIST ENTRY NUMBER:1016102CONDITION:Generally satisfactory but with significant localised problemsREND:DecliningRINCIPAL VULNERABILITY:Development requiring planning permissionNEW ENTRY?:NoOWNER TYPE:Mixed, multiple ownersCONTACT:Ann Preston-Jones 07917 6423SITE NAME:Earthwork redoubts Nos. 1, 2 and 3, Maker-with-Rame1004254DESIGNATION:Scheduled MonumentLIST ENTRY NUMBER:1004254CONDITION:Generally satisfactory but with significant localised problemsREND:DecliningPRINCIPAL VULNERABILITY:Scrub/tree growthNEW ENTRY:NoOWNER TYPE:Mixed, multiple ownersCONTACT:Ann Preston-Jones 07917 6423SITE NAME:Generally satisfactory but with significant localised problemsREND:DecliningOWNER TYPE:Mixed, multiple ownersCONTACT:NoSITE NAME:Generally satisfactory but with significant localised problemsNEW ENTRY:NoSITE NAME:Generally satisfactory but with significant localised problemsINE NETRYNoSITE NAME:Generally satisfactory but with significant localised problemsINE NETRYNo	DESIGNATION:	Scheduled Monument	LIST ENTRY NUMBER:	1004286
OWNER TYPE:PrivateCONTACT:Ann Preston-Jones 07917 6423SITE NAME:Cawsand Fort, Maker-with-RameUIST ENTRY NUMBER1016102DESIGNATION:Scheduled Monument, LB grade IIUIST ENTRY NUMBER1016102CONDITION:Generally satisfactory but with significant localised problemsTREND:DecliningRRINCIPAL VULNERABILITY:Development requiring planning permissionNEW ENTRY:NoOWNER TYPE:Mixed, multiple ownersCONTACT:Ann Preston-Jones 07917 6423SITE NAME:Earthwork redoubts Nos. 1, 2 and 3, Maker-with-RameJ004254DESIGNATION:Scheduled MonumentUIST ENTRY NUMBER1004254CONDITION:Generally satisfactory but with significant localised problemsTREND:DecliningCONDITION:Scrub/tree growthNEW ENTRY:NoOWNER TYPE:Mixed, multiple ownersCONTACT:Ann Preston-Jones 07917 6423SITE NAME:Generally satisfactory but with significant localised problemsTREND:DecliningSITE NAME:Scrub/tree growthNEW ENTRY:NoOWNER TYPE:Mixed, multiple ownersCONTACT:Ann Preston-Jones 07917 6423SITE NAME:Generally satisfactory but with significant localised problemsNEW ENTRY:NoSITE NAME:Grenville Battery 550 yards (500 metres) SSW of HETRY:NoDESIGNATION:Scheduled Monument, LB grade IIUIST ENTRY NUMBER1003114CONDITION:Scheduled Monument, LB grade IIUIST ENTRY NUMBER1003114CONDITION:<	CONDITION:		TREND:	Declining
SITE NAME:       Cawsand Fort, Maker-with-Rame         DESIGNATION:       Scheduled Monument, LB grade II       LIST ENTRY NUMBER:       1016102         CONDITION:       Generally satisfactory but with significant localised problems       TREND:       Declining         PRINCIPAL VULNERABILITY:       Development requiring planning permission       NEW ENTRY?:       No         OWNER TYPE:       Mixed, multiple owners       CONTACT:       Ann Preston-Jones 07917 6423         SITE NAME:       Earthwork redoubts Nos. 1, 2 and 3, Maker-with-Rame       104254         DESIGNATION:       Scheduled Monument       LIST ENTRY NUMBER:       1004254         CONDITION:       Generally satisfactory but with significant localised problems       TREND:       Declining         DESIGNATION:       Scheduled Monument       LIST ENTRY NUMBER:       1004254         CONDITION:       Generally satisfactory but with significant localised problems       TREND:       Declining         STITE NAME:       Generally satisfactory SOSU of MEXERTY?:       No       No         OWNER TYPE:       Mixed, multiple owners       CONTACT:       Ann Preston-Jones 07917 6423         STITE NAME:       Grenville Battery 550 yards (500 metres) SSW of MEXERTY.       No         STITE NAME:       Grenville Battery 550 yards (500 metres) SSW of MEXERTY.       No <td>PRINCIPAL VULNERABILITY:</td> <td>Visitor erosion - moderate</td> <td>NEW ENTRY?:</td> <td>No</td>	PRINCIPAL VULNERABILITY:	Visitor erosion - moderate	NEW ENTRY?:	No
DESIGNATION:Scheduled Monument, LB grade IILIST ENTRY NUMBER:1016102CONDITION:Generally satisfactory but with significant localised problemsTREND:DecliningPRINCIPAL VULNERABILITY:Development requiring planning permissionNEW ENTRY?:NoOWNER TYPE:Mixed, multiple ownersCONTACT:Ann Preston-Jones 07917 6423SITE NAME:Earthwork redoubts Nos. 1, 2 and 3, Maker-with-Rame1004254DESIGNATION:Scheduled MonumentLIST ENTRY NUMBER:1004254CONDITION:Generally satisfactory but with significant localised problemsTREND:DecliningCONDITION:Generally satisfactory but with significant localised problemsTREND:NoOWNER TYPE:Scheduled MonumentNEW ENTRY?:NoOWNER TYPE:Generally satisfactory but with significant localised problemsTREND:DecliningSTIE NAME:Generally satisfactory but with significant localised problemsTREND:NoOWNER TYPE:Mixed, multiple ownersCONTACT:Ann Preston-Jones 07917 6423STIE NAME:Generally Battery 550 yards (500 metres) SSW of Harry NUMBER:1003114STIE NAME:Scheduled Monument, LB grade IIUST ENTRY NUMBER:1003114CONDITION:Generally satisfactory but with significant localised problemsTREND:ImprovingDESIGNATION:Generally satisfactory but with significant localised problemsTREND:NoDESIGNATION:Generally satisfactory but with significant localised problemsTREND:No <td>OWNER TYPE:</td> <td>Private</td> <td>CONTACT:</td> <td>Ann Preston-Jones 07917 642388</td>	OWNER TYPE:	Private	CONTACT:	Ann Preston-Jones 07917 642388
CONDITION:Generally satisfactory but with significant localised problemsTREND:DecliningPRINCIPAL VULNERABILITY:Development requiring planning permissionNEW ENTRY?:NoOWNER TYPE:Mixed, multiple ownersCONTACT:Ann Preston-Jones 07917 6423SITE NAME:Earthwork redoubts Nos. 1, 2 and 3, Maker-with-RameIO04254DESIGNATION:Scheduled MonumentLIST ENTRY NUMBER:1004254CONDITION:Generally satisfactory but with significant localised problemsREND:DecliningPRINCIPAL VULNERABILITY:Scrub / tree growthNEW ENTRY:NoOWNER TYPE:Mixed, multiple ownersCONTACT:Ann Preston-Jones 07917 6423STE NAME:Grenville Battery 550 yards (500 metres) SSW of Mater:NoSTIE NAME:Scheduled Monument, LB grade IIUST ENTRY NUMBER:1003114CONDITION:Generally satisfactory but with significant localised problemsITREND:1003114CONDITION:Scheduled Monument, LB grade IIUST ENTRY NUMBER:1003114CONDITION:Generally satisfactory but with significant localised problemsITREND:ImprovingCONDITION:Generally satisfactory but with significant localised problemsNEW ENTRY:No	SITE NAME:	Cawsand Fort, Maker-with-Rame		
ProblemsProblemsProblemsDevelopment requiring planning permissionNew ENTRY?:NoOWNER TYPE:Mixed, multiple ownersCONTACT:Ann Preston-Jones 07917 6423SITE NAME:Earthwork redoubts Nos. I, 2 and 3, Maker-with-RameIO04254DESIGNATION:Scheduled MonumentLIST ENTRY NUMBER:IO04254CONDITION:Generally satisfactory but with significant localised problemsTREND:DecliningPRINCIPAL VULNERABILITY:Scrub/tree growthNEW ENTRY?:NoOWNER TYPE:Mixed, multiple ownersCONTACT:Ann Preston-Jones 07917 6423SITE NAME:Grenville Battery 550 yards (500 metres) SSW of Maker-with-RameIO03114DESIGNATION:Scheduled Monument, LB grade IILIST ENTRY NUMBER:IO03114CONDITION:Generally satisfactory but with significant localised problemsTREND:InogramSITE NAME:Grenville Battery 550 yards (500 metres) SSW of Maker-Farm, Maker-with-RameIO03114DESIGNATION:Scheduled Monument, LB grade IILIST ENTRY NUMBER:IO03114CONDITION:Generally satisfactory but with significant localised problemsTREND:ImprovingCONDITION:Plant growth - GeneralNEW ENTRY?:No	DESIGNATION:	Scheduled Monument, LB grade II	LIST ENTRY NUMBER:	1016102
OWNER TYPE:Mixed, multiple ownersCONTACT:Ann Preston-Jones 07917 6423SITE NAME:Earthwork redoubts Nos. 1, 2 and 3, Maker-with-RameDESIGNATION:Scheduled MonumentLIST ENTRY NUMBER:1004254CONDITION:Generally satisfactory but with significant localised problemsrREND:DecliningPRINCIPAL VULNERABILITY:Scrub/tree growthNEW ENTRY?:NoOWNER TYPE:Mixed, multiple ownersCONTACT:Ann Preston-Jones 07917 6423STE NAME:Generally satisfactory but with significant localised problemsNEW ENTRY?:NoSTE NAME:Grenville Battery 550 yards (500 metres) SSW of Maker-with-Rame1003114DESIGNATION:Scheduled Monument, LB grade IILIST ENTRY NUMBER:1003114CONDITION:Generally satisfactory but with significant localised problemsrREND:ImprovingRINCIPAL VULNERABILITY:Plant growth - GeneralNEW ENTRY?:No	CONDITION:		TREND:	Declining
SITE NAME:       Earthwork redoubts Nos. I, 2 and 3, Maker-with-Rame         DESIGNATION:       Scheduled Monument       LIST ENTRY NUMBER:       1004254         CONDITION:       Generally satisfactory but with significant localised problems       TREND:       Declining         PRINCIPAL VULNERABILITY:       Scrub/tree growth       NEW ENTRY?:       No         OWNER TYPE:       Mixed, multiple owners       CONTACT:       Ann Preston-Jones 07917 6423         SITE NAME:       Grenville Battery 550 yards (500 metres) SSW of HERRY, MUMBER:       1003114         DESIGNATION:       Scheduled Monument, LB grade II       LIST ENTRY NUMBER:       1003114         CONDITION:       Generally satisfactory but with significant localised problems       TREND:       1003114         PRINCIPAL VULNERABILITY:       Plant growth - General       NEW ENTRY:       No	PRINCIPAL VULNERABILITY:	Development requiring planning permission	NEW ENTRY?:	No
DESIGNATION:Scheduled MonumentLIST ENTRY NUMBER:1004254CONDITION:Generally satisfactory but with significant localised problemsTREND:DecliningPRINCIPAL VULNERABILITY:Scrub/tree growthNEW ENTRY?:NoOWNER TYPE:Mixed, multiple ownersCONTACT:Ann Preston-Jones 07917 6423SITE NAME:Grenville Battery 550 yards (500 metres) SSW of Metre Farm, Maker-with-Rame1003114DESIGNATION:Scheduled Monument, LB grade IILIST ENTRY NUMBER:1003114CONDITION:Generally satisfactory but with significant localised problemsTREND:ImprovingPINCIPAL VULNERABILITY:Plant growth - GeneralNEW ENTRY?:No	OWNER TYPE:	Mixed, multiple owners	CONTACT:	Ann Preston-Jones 07917 642388
CONDITION:Generally satisfactory but with significant localised problemsTREND:DecliningPRINCIPAL VULNERABILITY:Scrub / tree growthNEW ENTRY?:NoOWNER TYPE:Mixed, multiple ownersCONTACT:Ann Preston-Jones 07917 6423SITE NAME:Grenville Battery 550 yards (500 metres) SSW of Meter Farm, Maker-With-Rame1003114DESIGNATION:Scheduled Monument, LB grade IIIST ENTRY NUMBER:1003114CONDITION:Generally satisfactory but with significant localised problemsTREND:ImprovingPRINCIPAL VULNERABILITY:Plant growth - GeneralNEW ENTRY?:No	SITE NAME:	Earthwork redoubts Nos. 1, 2 and 3, Maker-with-I	Rame	
PRINCIPAL VULNERABILITY:     Scrub/tree growth     NEW ENTRY?:     No       OWNER TYPE:     Mixed, multiple owners     CONTACT:     Ann Preston-Jones 07917 6423       SITE NAME:     Grenville Battery 550 yards (500 metres) SSW of Maker Farm, Maker-with-Rame       DESIGNATION:     Scheduled Monument, LB grade II     LIST ENTRY NUMBER:     1003114       CONDITION:     Generally satisfactory but with significant localised problems     TREND:     Improving	DESIGNATION:	Scheduled Monument	LIST ENTRY NUMBER:	1004254
OWNER TYPE:       Mixed, multiple owners       CONTACT:       Ann Preston-Jones 07917 6423         SITE NAME:       Grenville Battery 550 yards (500 metres) SSW of Maker Farm, Maker-with-Rame         DESIGNATION:       Scheduled Monument, LB grade II       LIST ENTRY NUMBER:       1003114         CONDITION:       Generally satisfactory but with significant localised problems       TREND:       Improving         PRINCIPAL VULNERABILITY:       Plant growth - General       NEW ENTRY:       No	CONDITION:		TREND:	Declining
SITE NAME:       Grenville Battery 550 yards (500 metres) SSW of Mater Farm, Maker-with-Rame         DESIGNATION:       Scheduled Monument, LB grade II       LIST ENTRY NUMBER:       1003   14         CONDITION:       Generally satisfactory but with significant localised problems       TREND:       Improving         PRINCIPAL VULNERABILITY:       Plant growth - General       NEW ENTRY?:       No	PRINCIPAL VULNERABILITY:	Scrub/tree growth	NEW ENTRY ?:	No
DESIGNATION:       Scheduled Monument, LB grade II       LIST ENTRY NUMBER:       1003114         CONDITION:       Generally satisfactory but with significant localised problems       TREND:       Improving         PRINCIPAL VULNERABILITY:       Plant growth - General       NEW ENTRY:       No	OWNER TYPE:	Mixed, multiple owners	CONTACT:	Ann Preston-Jones 07917 642388
CONDITION:     Generally satisfactory but with significant localised problems     TREND:     Improving       PRINCIPAL VULNERABILITY:     Plant growth - General     NEW ENTRY?:     No	SITE NAME:	Grenville Battery 550 yards (500 metres) SSW of	Maker Farm, Maker	-with-Rame
problems     new entry:     No	DESIGNATION:	Scheduled Monument, LB grade II	LIST ENTRY NUMBER:	1003114
	CONDITION:		TREND:	Improving
OWNER TYPE: Mixed, multiple owners CONTACT: Ann Preston-Jones 07917 6423	PRINCIPAL VULNERABILITY:	Plant growth - General	NEW ENTRY?:	No
	OWNER TYPE:	Mixed, multiple owners	CONTACT:	Ann Preston-Jones 07917 642388

### PRIORITY CATEGORIES

#### Immediate risk of further rapid deterioration or loss of fabric; no А

- B Immediate risk of further rapid deterioration or loss of fabric; solution agreed.
   C Slow decay; no solution agreed.

 D Slow decay; solution agreed but F not yet implemented.
 E Under repair or in fair to good repair, but no user identified; or under threat of vacancy with no obvious new user (applicable only to buildings capable of beneficial use) use).

Repair scheme in progress and (where applicable) end use or user identified; or functionally redundant buildings with new use agreed but not yet implemented.

NOTE Last year's priority category is shown in brackets (otherwise, New Entry is noted).

- CA Conservation Area LB Listed Building LPA Local Planning Authon NP National Park RPG Registered Park and 0 SM Scheduled Monumen UA Unitary Authority WHS World Heritage Site Conservation Area Listed Building Local Planning Authority National Park Registered Park and Garden Scheduled Monument

SITE NAME:	Incomplete Palmerstonian fort 650 yards (600 met	res) west of Forder	r, Maker-with-Rame
DESIGNATION:	Scheduled Monument	LIST ENTRY NUMBER:	1007299
CONDITION:	Generally satisfactory but with significant localised problems	TREND:	Declining
PRINCIPAL VULNERABILITY:	Stock erosion - localised/limited	NEW ENTRY ?:	No
OWNER TYPE:	Private	CONTACT:	Ann Preston-Jones 07917 642388
SITE NAME:	Mount Edgcumbe round barrow, Maker-with-Rame	9	
DESIGNATION:	Scheduled Monument	LIST ENTRY NUMBER:	1004496
CONDITION:	Generally satisfactory but with significant localised problems	TREND:	Improving
PRINCIPAL VULNERABILITY:	Scrub/tree growth	NEW ENTRY?:	No
DWNER TYPE:	Local authority	CONTACT:	Ann Preston-Jones 07917 642388
ITE NAME:	No. 5 redoubt 450 yards (410 metres) north west	of Maker Farm, Ma	ker-with-Rame
DESIGNATION:	Scheduled Monument, LB grade II	LIST ENTRY NUMBER:	1004255
CONDITION:	Extensive significant problems	TREND:	Declining
PRINCIPAL VULNERABILITY:	Collapse	NEW ENTRY?:	No
OWNER TYPE:	Mixed, multiple owners	CONTACT:	Ann Preston-Jones 07917 642388
ITE NAME:	Hillfort at Blacketon Farm, Menheniot		
DESIGNATION:	Scheduled Monument	LIST ENTRY NUMBER:	1007296
CONDITION:	Generally satisfactory but with significant localised problems	TREND:	Declining
PRINCIPAL VULNERABILITY:	Other	NEW ENTRY?:	No
OWNER TYPE:	Private	CONTACT:	Ann Preston-Jones 07917 642388
SITE NAME:	Insworke Chapel, Millbrook		
DESIGNATION:	Scheduled Monument, LB grade II*	LIST ENTRY NUMBER:	1003095
CONDITION:	Extensive significant problems	TREND:	Declining
PRINCIPAL VULNERABILITY:	Collapse	NEW ENTRY?:	No
OWNER TYPE:	Private	CONTACT:	Ann Preston-Jones 07917 642388
SITE NAME:	Round barrow on Bin Down, Morval		
DESIGNATION:	Scheduled Monument	LIST ENTRY NUMBER:	1006651
CONDITION:	Generally satisfactory but with significant localised problems	TREND:	Declining
PRINCIPAL VULNERABILITY:	Other	NEW ENTRY?:	No
OWNER TYPE:	Private	CONTACT:	Ann Preston-Jones 07917 642388
SITE NAME:	Group of four round barrows east of Bottaboroug	h, Morwenstow / K	lilkhampton
DESIGNATION:	Scheduled Monument	LIST ENTRY NUMBER:	1004402
CONDITION:	Generally satisfactory but with significant localised problems	TREND:	Stable
PRINCIPAL VULNERABILITY:	Arable ploughing	NEW ENTRY ?:	No
OWNER TYPE:	Private	CONTACT:	Ann Preston-Jones 07917 642388

### PRIORITY CATEGORIES

#### Immediate risk of further rapid deterioration or loss of fabric; no А

- B Immediate risk of further rapid deterioration or loss of fabric; solution agreed.
   C Slow decay; no solution agreed.

 D Slow decay; solution agreed but F not yet implemented.
 E Under repair or in fair to good repair, but no user lidentified; or under threat of vacancy with no obvious new user (applicable only to buildings capable of beneficial use) use).

Repair scheme in progress and (where applicable) end use or user identified; or functionally redundant buildings with new use agreed but not yet implemented.

NOTE Last year's priority category is shown in brackets (otherwise, New Entry is noted).

- CA Conservation Area LB Listed Building LPA Local Planning Authon NP National Park RPG Registered Park and 0 SM Scheduled Monumen UA Unitary Authority WHS World Heritage Site Conservation Area Listed Building Local Planning Authority National Park Registered Park and Garden Scheduled Monument

SITE NAME:	Group of round barrows south west of Penhale, M	ullion			
DESIGNATION:	Scheduled Monument	LIST ENTRY NUMBER:	1004444		
CONDITION:	Generally unsatisfactory with major localised problems	TREND:	Declining		
PRINCIPAL VULNERABILITY:	Scrub/tree growth	NEW ENTRY?:	No		
OWNER TYPE:	Private	CONTACT:	Ann Preston-Jones 07917 642388		
SITE NAME:	Bowl barrow 100 metres south west of Callestick	Vean, Perranzabulo	e		
DESIGNATION:	Scheduled Monument	LIST ENTRY NUMBER:	1016103		
CONDITION:	Generally satisfactory but with significant localised problems	TREND:	Declining		
PRINCIPAL VULNERABILITY:	Arable ploughing	NEW ENTRY?:	Yes		
OWNER TYPE:	Private	CONTACT:	Ann Preston-Jones 07917 642388		
SITE NAME:	Trevelgue promontory camp and two barrows, Ne	ewquay			
DESIGNATION:	Scheduled Monument	LIST ENTRY NUMBER:	1006712		
CONDITION:	Extensive significant problems	TREND:	Stable		
PRINCIPAL VULNERABILITY:	Visitor erosion - extensive	NEW ENTRY?:	No		
OWNER TYPE:	Local authority	CONTACT:	Ann Preston-Jones 07917 642388		
SITE NAME:	Battens Cross, one of three medieval wayside crosses 70 metres south west of Trebartha Hall, North Hil				
DESIGNATION:	Scheduled Monument	LIST ENTRY NUMBER:	1012045		
CONDITION:	Generally unsatisfactory with major localised problems	TREND:	Declining		
PRINCIPAL VULNERABILITY:	Collapse	NEW ENTRY?:	No		
OWNER TYPE:	Private, multiple owners	CONTACT:	Ann Preston-Jones 07917 642388		
SITE NAME:	Hut circle settlement 975 metres north east of Tre	ewortha Farm, Nor	th Hill		
DESIGNATION:	Scheduled Monument	LIST ENTRY NUMBER:	1009806		
CONDITION:	Generally satisfactory but with significant localised problems	TREND:	Stable		
PRINCIPAL VULNERABILITY:	Plant growth	NEW ENTRY?:	No		
OWNER TYPE:	Crown	CONTACT:	Ann Preston-Jones 07917 642388		
SITE NAME:	Prehistoric co-axial and regular aggregate field syst on Bastreet Downs, south of Bowda Farm, North	ems with incorpora Hill	ated and adjacent hut circle settlemen		
DESIGNATION:	Scheduled Monument	LIST ENTRY NUMBER:	1011558		
CONDITION:	Generally unsatisfactory with major localised problems	TREND:	Declining		
PRINCIPAL VULNERABILITY:	Scrub/tree growth	NEW ENTRY?:	No		
OWNER TYPE:	Commercial company	CONTACT:	Ann Preston-Jones 07917 642388		
SITE NAME:	Round cairn 1,175 metres WSW of East Castick Fa	arm, North Hill			
DESIGNATION:	Scheduled Monument	LIST ENTRY NUMBER:	1010412		
CONDITION:	Generally unsatisfactory with major localised problems	TREND:	Declining		
PRINCIPAL VULNERABILITY:	Scrub/tree growth	NEW ENTRY?:	No		
OWNER TYPE:	Commercial company	CONTACT:	Ann Preston-Jones 07917 642388		

### PRIORITY CATEGORIES

#### Immediate risk of further rapid deterioration or loss of fabric; no А

- B Immediate risk of further rapid deterioration or loss of fabric; solution agreed.
   C Slow decay; no solution agreed.

 D Slow decay; solution agreed but F not yet implemented.
 E Under repair or in fair to good repair, but no user identified; or under threat of vacancy with no obvious new user (applicable only to buildings capable of beneficial use) use).

Repair scheme in progress and (where applicable) end use or user identified; or functionally redundant buildings with new use agreed but not yet implemented.

NOTE Last year's priority category is shown in brackets (otherwise, New Entry is noted).

- CA Conservation Area LB Listed Building LPA Local Planning Authon NP National Park RPG Registered Park and 0 SM Scheduled Monumen UA Unitary Authority WHS World Heritage Site Conservation Area Listed Building Local Planning Authority National Park Registered Park and Garden Scheduled Monument

HERITAGE AT RISK 2022 / SOU	JTH WEST / CORNWALL (UA)				
SITE NAME:	Stone hut circle 1,225 metres WSW of East Castion	ck Farm, North Hill			
DESIGNATION:	Scheduled Monument	LIST ENTRY NUMBER:	1010414		
CONDITION:	Generally satisfactory but with significant localised problems	TREND:	Declining		
PRINCIPAL VULNERABILITY:	Scrub/tree growth	NEW ENTRY ?:	No		
OWNER TYPE:	Commercial company	CONTACT:	Ann Preston-Jones 07917 642388		
SITE NAME:	Goldherring British village, Sancreed				
DESIGNATION:	Scheduled Monument	LIST ENTRY NUMBER:	1004651		
CONDITION:	Generally satisfactory but with significant localised problems	TREND:	Declining		
PRINCIPAL VULNERABILITY:	Bracken	NEW ENTRY?:	No		
OWNER TYPE:	Other not for profit group	CONTACT:	Ann Preston-Jones 07917 642388		
SITE NAME:	Three adjoining prehistoric linear boundaries on B Farm, North Hill	earah Tor, 687 met	tres south west of Nodmans Bowda		
DESIGNATION:	Scheduled Monument	LIST ENTRY NUMBER:	1010220		
CONDITION:	Generally unsatisfactory with major localised problems	TREND:	Stable		
PRINCIPAL VULNERABILITY:	Scrub/tree growth	NEW ENTRY ?:	No		
OWNER TYPE:	Crown	CONTACT:	Ann Preston-Jones 07917 642388		
GITE NAME:	Three stone hut circles 1.06 kilometres north east of Trewortha Farm, North Hill				
DESIGNATION:	Scheduled Monument	LIST ENTRY NUMBER:	1009807		
CONDITION:	Generally unsatisfactory with major localised problems	TREND:	Stable		
PRINCIPAL VULNERABILITY:	Scrub/tree growth	NEW ENTRY?:	No		
OWNER TYPE:	Crown	CONTACT:	Ann Preston-Jones 07917 642388		
SITE NAME:	Round 100 yards (90 metres) east of Caer Bran, Sa	ancreed			
DESIGNATION:	Scheduled Monument	LIST ENTRY NUMBER:	1004289		
CONDITION:	Generally unsatisfactory with major localised problems	TREND:	Declining		
PRINCIPAL VULNERABILITY:	Bracken	NEW ENTRY ?:	No		
OWNER TYPE:	Private	CONTACT:	Ann Preston-Jones 07917 642388		
SITE NAME:	Two stone hut circles and adjacent prehistoric bou Hill	undary wall 575 me	tres west of West Berriow Farm, Nor		
DESIGNATION:	Scheduled Monument	LIST ENTRY NUMBER:	1010218		
CONDITION:	Generally unsatisfactory with major localised problems	TREND:	Declining		
PRINCIPAL VULNERABILITY:	Scrub/tree growth	NEW ENTRY?:	No		
OWNER TYPE:	Commercial company	CONTACT:	Ann Preston-Jones 07917 642388		
SITE NAME:	Unenclosed hut circle settlement and adjacent pre Farm, North Hill	historic linear bour	idary 800 metres SSE of Trewortha		
DESIGNATION:	Scheduled Monument	LIST ENTRY NUMBER:	1008958		
CONDITION:	Generally unsatisfactory with major localised problems	TREND:	Stable		
PRINCIPAL VULNERABILITY:	Scrub/tree growth	NEW ENTRY?:	No		
OWNER TYPE:	Unknown	CONTACT:	Ann Preston-Jones 07917 642388		

### PRIORITY CATEGORIES

Immediate risk of further rapid deterioration or loss of fabric; no А

B Immediate risk of further rapid deterioration or loss of fabric; solution agreed.
 C Slow decay; no solution agreed.

 D Slow decay; solution agreed but F not yet implemented.
 E Under repair or in fair to good repair, but no user lidentified; or under threat of vacancy with no obvious new user (applicable only to buildings capable of beneficial use) use).

Repair scheme in progress and (where applicable) end use or user identified; or functionally redundant buildings with new use agreed but not yet implemented.

NOTE Last year's priority category is shown in brackets (otherwise, New Entry is noted).

- CA Conservation Area LB Listed Building LPA Local Planning Authon NP National Park RPG Registered Park and 0 SM Scheduled Monumen UA Unitary Authority WHS World Heritage Site
  - Conservation Area Listed Building Local Planning Authority National Park Registered Park and Garden Scheduled Monument

SITE NAME:	Maen (or Mayon) Castle, Sennen		
DESIGNATION:	Scheduled Monument	LIST ENTRY NUMBER:	1006757
CONDITION:	Generally satisfactory but with significant localised problems	TREND:	Improving
PRINCIPAL VULNERABILITY:	Visitor erosion - moderate	NEW ENTRY?:	No
OWNER TYPE:	Charity (heritage)	CONTACT:	Ann Preston-Jones 07917 642388
SITE NAME:	Unenclosed hut circle settlement with incorporate Farm, North Hill	d enclosure 1.5 kild	ometres north west of Wardbrook
DESIGNATION:	Scheduled Monument	LIST ENTRY NUMBER:	1008954
CONDITION:	Generally unsatisfactory with major localised problems	TREND:	Stable
PRINCIPAL VULNERABILITY:	Bracken	NEW ENTRY?:	No
OWNER TYPE:	Unknown	CONTACT:	Ann Preston-Jones 07917 642388
SITE NAME:	Two adjacent prehistoric coaxial field systems inco and medieval fields on East Moor and Ridge, North	rporating regular fi Hill / Altarnun	eld systems, stone hut circles, cairns
DESIGNATION:	Scheduled Monument	LIST ENTRY NUMBER:	1008439
CONDITION:	Generally unsatisfactory with major localised problems	TREND:	Declining
PRINCIPAL VULNERABILITY:	Plant growth	NEW ENTRY?:	No
OWNER TYPE:	Mixed, multiple owners	CONTACT:	Ann Preston-Jones 07917 642388
SITE NAME:	Three barrows 550 metres ENE of Cansford, Otte	rham	
DESIGNATION:	Scheduled Monument	LIST ENTRY NUMBER:	1005463
CONDITION:	Generally satisfactory but with significant localised problems	TREND:	Stable
PRINCIPAL VULNERABILITY:	Plant growth	NEW ENTRY?:	No
OWNER TYPE:	Mixed, multiple owners	CONTACT:	Ann Preston-Jones 07917 642388
SITE NAME:	Roundago, hut circle and field system on Castallack	< Carn	
DESIGNATION:	Scheduled Monument	LIST ENTRY NUMBER:	1004654
CONDITION:	Generally unsatisfactory with major localised problems	TREND:	Declining
PRINCIPAL VULNERABILITY:	Scrub/tree growth	NEW ENTRY?:	No
OWNER TYPE:	Private	CONTACT:	Ann Preston-Jones 07917 642388
SITE NAME:	Bake Rings later prehistoric-Roman round with att	ached enclosure an	d outwork, Pelynt
DESIGNATION:	Scheduled Monument	LIST ENTRY NUMBER:	1017682
CONDITION:	Extensive significant problems	TREND:	Declining
PRINCIPAL VULNERABILITY:	Arable ploughing	NEW ENTRY?:	No
OWNER TYPE:	Private, multiple owners	CONTACT:	Ann Preston-Jones 07917 642388
SITE NAME:	King Arthur's Hall, St. Breward		
DESIGNATION:	Scheduled Monument	LIST ENTRY NUMBER:	1006706
CONDITION:	Generally satisfactory but with significant localised problems	TREND:	Declining
PRINCIPAL VULNERABILITY:	Scrub/tree growth	NEW ENTRY?:	No
OWNER TYPE:	Private	CONTACT:	Ann Preston-Jones 07917 642388

### PRIORITY CATEGORIES

#### Immediate risk of further rapid deterioration or loss of fabric; no А

- B Immediate risk of further rapid deterioration or loss of fabric; solution agreed.
   C Slow decay; no solution agreed.

 D Slow decay; solution agreed but F not yet implemented.
 E Under repair or in fair to good repair, but no user lidentified; or under threat of vacancy with no obvious new user (applicable only to buildings capable of beneficial use) use).

Repair scheme in progress and (where applicable) end use or user identified; or functionally redundant buildings with new use agreed but not yet implemented.

NOTE Last year's priority category is shown in brackets (otherwise, New Entry is noted).

- CA Conservation Area LB Listed Building LPA Local Planning Authon NP National Park RPG Registered Park and 0 SM Scheduled Monumen UA Unitary Authority WHS World Heritage Site Conservation Area Listed Building Local Planning Authority National Park Registered Park and Garden Scheduled Monument

SITE NAME:	Group of three round barrows north of Hendra, P	elynt	
DESIGNATION:	Scheduled Monument	LIST ENTRY NUMBER:	1004621
CONDITION:	Generally satisfactory but with significant localised problems	TREND:	Declining
PRINCIPAL VULNERABILITY:	Stock erosion - localised/limited	NEW ENTRY?:	No
OWNER TYPE:	Private	CONTACT:	Ann Preston-Jones 07917 642388
SITE NAME:	Glasney College, Penryn		
DESIGNATION:	Scheduled Monument, LB grade II, part in CA	LIST ENTRY NUMBER:	1007260
CONDITION:	Generally satisfactory but with significant localised problems	TREND:	Stable
PRINCIPAL VULNERABILITY:	Scrub/tree growth	NEW ENTRY?:	No
OWNER TYPE:	Local authority	CONTACT:	Ann Preston-Jones 07917 642388
SITE NAME:	Lescudjack Castle, Penzance		
DESIGNATION:	Scheduled Monument	LIST ENTRY NUMBER:	1003270
CONDITION:	Generally satisfactory but with significant localised problems	TREND:	Declining
PRINCIPAL VULNERABILITY:	Scrub/tree growth	NEW ENTRY?:	No
OWNER TYPE:	Local authority	CONTACT:	Ann Preston-Jones 07917 642388
SITE NAME:	St Piran's Oratory and associated early medieval ce	emetery, Perranzab	uloe
DESIGNATION:	Scheduled Monument, LB grade II	LIST ENTRY NUMBER:	1018955
CONDITION:	Generally unsatisfactory with major localised problems	TREND:	Stable
PRINCIPAL VULNERABILITY:	Flooding	NEW ENTRY ?:	No
OWNER TYPE:	Local authority	CONTACT:	Nick Russell 0117 975 0671
SITE NAME:	The Tolgus arsenic works 80 metres south east of	East Tolgus House	, Redruth
DESIGNATION:	Scheduled Monument, LB grade II, WHS	LIST ENTRY NUMBER:	1021240
CONDITION:	Generally unsatisfactory with major localised problems	TREND:	Declining
PRINCIPAL VULNERABILITY:	Other	NEW ENTRY?:	No
OWNER TYPE:	Mixed, multiple owners	CONTACT:	Ann Preston-Jones 07917 642388
SITE NAME:	Botrea barrows, Sancreed		
DESIGNATION:	Scheduled Monument	LIST ENTRY NUMBER:	1004467
CONDITION:	Generally unsatisfactory with major localised problems	TREND:	Declining
PRINCIPAL VULNERABILITY:	Scrub/tree growth	NEW ENTRY?:	No
OWNER TYPE:	Private, multiple owners	CONTACT:	Ann Preston-Jones 07917 642388
SITE NAME:	Caer Bran, Sancreed		
DESIGNATION:	Scheduled Monument	LIST ENTRY NUMBER:	1006717
CONDITION:	Generally satisfactory but with significant localised problems	TREND:	Declining
PRINCIPAL VULNERABILITY:	Plant growth	NEW ENTRY?:	Yes
OWNER TYPE:	Private	CONTACT:	Ann Preston-Jones 07917 642388

### PRIORITY CATEGORIES

#### Immediate risk of further rapid deterioration or loss of fabric; no А

- B Immediate risk of further rapid deterioration or loss of fabric; solution agreed.
   C Slow decay; no solution agreed.

 D Slow decay; solution agreed but F not yet implemented.
 E Under repair or in fair to good repair, but no user identified; or under threat of vacancy with no obvious new user (applicable only to buildings capable of beneficial use) use).

Repair scheme in progress and (where applicable) end use or user identified; or functionally redundant buildings with new use agreed but not yet implemented.

NOTE Last year's priority category is shown in brackets (otherwise, New Entry is noted).

- CA Conservation Area LB Listed Building LPA Local Planning Authon NP National Park RPG Registered Park and 0 SM Scheduled Monumen UA Unitary Authority WHS World Heritage Site Conservation Area Listed Building Local Planning Authority National Park Registered Park and Garden Scheduled Monument

SITE NAME:	Enclosed hut circle settlement and field system, 5	00 metres north we	st of Jericho Farm, Sancreed
DESIGNATION:	Scheduled Monument, WHS	LIST ENTRY NUMBER:	1418283
CONDITION:	Generally satisfactory but with significant localised problems	TREND:	Declining
PRINCIPAL VULNERABILITY:	Plant growth	NEW ENTRY?:	No
OWNER TYPE:	Private	CONTACT:	Ann Preston-Jones 07917 642388
SITE NAME:	Field system on Boswens Common, Sancreed		
DESIGNATION:	Scheduled Monument	LIST ENTRY NUMBER:	1007268
CONDITION:	Generally unsatisfactory with major localised problems	TREND:	Declining
PRINCIPAL VULNERABILITY:	Scrub/tree growth	NEW ENTRY?:	No
OWNER TYPE:	Unknown	CONTACT:	Ann Preston-Jones 07917 642388
SITE NAME:	Hut cluster Chirgwidden Vean, Sancreed		
DESIGNATION:	Scheduled Monument	LIST ENTRY NUMBER:	1006715
CONDITION:	Generally unsatisfactory with major localised problems	TREND:	Declining
PRINCIPAL VULNERABILITY:	Scrub/tree growth	NEW ENTRY?:	No
OWNER TYPE:	Private	CONTACT:	Ann Preston-Jones 07917 642388
GITE NAME:	Bolster Bank, St. Agnes		
DESIGNATION:	Scheduled Monument, WHS	LIST ENTRY NUMBER:	1016444
CONDITION:	Generally satisfactory but with minor localised problems	TREND:	Stable
PRINCIPAL VULNERABILITY:	Arable clipping	NEW ENTRY?:	No
OWNER TYPE:	Mixed, multiple owners	CONTACT:	Ann Preston-Jones 07917 642388
SITE NAME:	Wheal Kitty C20 tin processing works, St. Agnes		
DESIGNATION:	Scheduled Monument, WHS	LIST ENTRY NUMBER:	1021164
CONDITION:	Generally unsatisfactory with major localised problems	TREND:	Declining
PRINCIPAL VULNERABILITY:	Deterioration - in need of management	NEW ENTRY?:	No
OWNER TYPE:	Commercial company	CONTACT:	Ann Preston-Jones 07917 642388
SITE NAME:	Promontory fort and Civil War battery, Little De	nnis Head, St. Antho	ny-in-Meneage
DESIGNATION:	Scheduled Monument	LIST ENTRY NUMBER:	1004431
CONDITION:	Generally unsatisfactory with major localised problems	TREND:	Declining
PRINCIPAL VULNERABILITY:	Scrub/tree growth	NEW ENTRY?:	No
OWNER TYPE:	Private	CONTACT:	Ann Preston-Jones 07917 642388
SITE NAME:	Black Head promontory fort, St. Austell Bay		
DESIGNATION:	Scheduled Monument	LIST ENTRY NUMBER:	1004391
CONDITION:	Generally unsatisfactory with major localised problems	TREND:	Stable
PRINCIPAL VULNERABILITY:	Scrub/tree growth	NEW ENTRY?:	No
OWNER TYPE:	Charity (heritage)	CONTACT:	Ann Preston-Jones 07917 642388

### PRIORITY CATEGORIES

#### Immediate risk of further rapid deterioration or loss of fabric; no А

- B Immediate risk of further rapid deterioration or loss of fabric; solution agreed.
   C Slow decay; no solution agreed.

 D Slow decay; solution agreed but F not yet implemented.
 E Under repair or in fair to good repair, but no user identified; or under threat of vacancy with no obvious new user (applicable only to buildings capable of beneficial use) use).

Repair scheme in progress and (where applicable) end use or user identified; or functionally redundant buildings with new use agreed but not yet implemented.

NOTE Last year's priority category is shown in brackets (otherwise, New Entry is noted).

- CA Conservation Area LB Listed Building LPA Local Planning Authon NP National Park RPG Registered Park and 0 SM Scheduled Monumen UA Unitary Authority WHS World Heritage Site Conservation Area Listed Building Local Planning Authority National Park Registered Park and Garden Scheduled Monument

SITE NAME:	St Cleer's Well and cross, St. Cleer		
DESIGNATION:	Scheduled Monument, LB grade I	LIST ENTRY NUMBER:	1018205
CONDITION:	Generally satisfactory but with significant localised problems	TREND:	Stable
PRINCIPAL VULNERABILITY:	Other	NEW ENTRY?:	No
OWNER TYPE:	Unknown	CONTACT:	Ann Preston-Jones 07917 642388
SITE NAME:	Stone circle on Emblance Common, St. Breward		
DESIGNATION:	Scheduled Monument	LIST ENTRY NUMBER:	1004459
CONDITION:	Generally unsatisfactory with major localised problems	TREND:	Stable
PRINCIPAL VULNERABILITY:	Stock erosion - extensive	NEW ENTRY?:	No
OWNER TYPE:	Unknown	CONTACT:	Ann Preston-Jones 07917 642388
SITE NAME:	Camp 900 yards (820 metres) south east of St Bur	yan village	
DESIGNATION:	Scheduled Monument	LIST ENTRY NUMBER:	1004483
CONDITION:	Extensive significant problems	TREND:	Declining
PRINCIPAL VULNERABILITY:	Arable ploughing	NEW ENTRY?:	No
OWNER TYPE:	Private, multiple owners	CONTACT:	Ann Preston-Jones 07917 642388
SITE NAME:	Round barrow 200 yards (180 metres) north of the	e Merry Maidens	
DESIGNATION:	Scheduled Monument	LIST ENTRY NUMBER:	1004358
CONDITION:	Generally unsatisfactory with major localised problems	TREND:	Declining
PRINCIPAL VULNERABILITY:	Scrub/tree growth	NEW ENTRY?:	No
OWNER TYPE:	Private	CONTACT:	Ann Preston-Jones 07917 642388
SITE NAME:	Embanked platform cairn with central mound 375	metres north west	of Trewalla Farm, St. Cleer
DESIGNATION:	Scheduled Monument, CA	LIST ENTRY NUMBER:	1015976
CONDITION:	Generally satisfactory but with minor localised problems	TREND:	Declining
PRINCIPAL VULNERABILITY:	Scrub/tree growth	NEW ENTRY?:	No
OWNER TYPE:	Private	CONTACT:	Ann Preston-Jones 07917 642388
SITE NAME:	Kerbed platform cairn with kerbed central mound Cleer	and outer bank 600	) metres east of Trewalla Farm, St.
DESIGNATION:	Scheduled Monument, CA, WHS	LIST ENTRY NUMBER:	1010323
CONDITION:	Generally satisfactory but with significant localised problems	TREND:	Declining
PRINCIPAL VULNERABILITY:	Vandalism	NEW ENTRY?:	No
OWNER TYPE:	Private	CONTACT:	Ann Preston-Jones 07917 642388
SITE NAME:	Prehistoric cist, cairns and cairnfield on north east Smallacoombe Tor, St. Cleer	Smallacoombe Dov	wns, 570 metres north west of
		LIST ENTRY NUMBER:	1018630
DESIGNATION:	Scheduled Monument		
	Scheduled Monument Generally satisfactory but with significant localised problems	TREND:	Stable
DESIGNATION: CONDITION: PRINCIPAL VULNERABILITY:	Generally satisfactory but with significant localised	TREND: NEW ENTRY?:	Stable
CONDITION:	Generally satisfactory but with significant localised problems		

### PRIORITY CATEGORIES

#### Immediate risk of further rapid deterioration or loss of fabric; no А

- B Immediate risk of further rapid deterioration or loss of fabric; solution agreed.
   C Slow decay; no solution agreed.

 D Slow decay; solution agreed but F not yet implemented.
 E Under repair or in fair to good repair, but no user lidentified; or under threat of vacancy with no obvious new user (applicable only to buildings capable of beneficial use) use).

Repair scheme in progress and (where applicable) end use or user identified; or functionally redundant buildings with new use agreed but not yet implemented.

NOTE Last year's priority category is shown in brackets (otherwise, New Entry is noted).

- CA Conservation Area LB Listed Building LPA Local Planning Authon NP National Park RPG Registered Park and 0 SM Scheduled Monumen UA Unitary Authority WHS World Heritage Site
  - Conservation Area Listed Building Local Planning Authority National Park Registered Park and Garden Scheduled Monument

HERITAGE AT RISK 2022 / SOU	TH WEST / CORNWALL (UA)					
SITE NAME:	Prehistoric enclosure 325 metres west of Trewalla	Farm, St. Cleer				
DESIGNATION:	Scheduled Monument, CA	LIST ENTRY NUMBER:	1010434			
CONDITION:	Generally unsatisfactory with major localised problems	TREND:	Declining			
PRINCIPAL VULNERABILITY:	Plant growth	NEW ENTRY?:	No			
OWNER TYPE:	Mixed, multiple owners	CONTACT:	Ann Preston-Jones 07917 642388			
SITE NAME:	Prehistoric enclosure and field system, two hut circ east of Sparretts Farm, St. Cleer	Prehistoric enclosure and field system, two hut circles and parts of a medieval field system 350 metres south east of Sparretts Farm, St. Cleer				
DESIGNATION:	Scheduled Monument, CA	LIST ENTRY NUMBER:	1013216			
CONDITION:	Generally unsatisfactory with major localised problems	TREND:	Declining			
PRINCIPAL VULNERABILITY:	Plant growth	NEW ENTRY?:	No			
OWNER TYPE:	Private	CONTACT:	Ann Preston-Jones 07917 642388			
SITE NAME:	Prehistoric irregular aggregate field system with inc Farm, St. Cleer	corporated stone h	ut circles 375 metres SSE of Sparretts			
DESIGNATION:	Scheduled Monument, CA	LIST ENTRY NUMBER:	1008765			
CONDITION:	Generally satisfactory but with significant localised problems	TREND:	Declining			
PRINCIPAL VULNERABILITY:	Plant growth	NEW ENTRY?:	No			
OWNER TYPE:	Private, multiple owners	CONTACT:	Ann Preston-Jones 07917 642388			
SITE NAME:	Prehistoric irregular and regular aggregate field systems with incorporated stone hut circles 750 metres ENE of Siblyback Farm, St. Cleer					
DESIGNATION:	Scheduled Monument, part in CA	LIST ENTRY NUMBER:	1011315			
CONDITION:	Generally unsatisfactory with major localised problems	TREND:	Declining			
PRINCIPAL VULNERABILITY:	Plant growth	NEW ENTRY?:	No			
OWNER TYPE:	Mixed, multiple owners	CONTACT:	Ann Preston-Jones 07917 642388			
SITE NAME:	Prehistoric irregular and regular aggregate field sys boulder 750 metres ESE of Siblyback Farm, St. Clee	tems, enclosure, st er	one hut circles, cairnfield and kerbed			
DESIGNATION:	Scheduled Monument, CA	LIST ENTRY NUMBER:	1010060			
CONDITION:	Generally unsatisfactory with major localised problems	TREND:	Unknown			
PRINCIPAL VULNERABILITY:	Plant growth	NEW ENTRY?:	No			
OWNER TYPE:	Private	CONTACT:	Ann Preston-Jones 07917 642388			
SITE NAME:	Prehistoric regular aggregate field system with inco enclosure 550 metres WSW of Trewalla Farm, St.	Prehistoric regular aggregate field system with incorporated and adjacent stone hut circles and an adjacent enclosure 550 metres WSW of Trewalla Farm, St. Cleer				
DESIGNATION:	Scheduled Monument, part in CA	LIST ENTRY NUMBER:	1009731			
CONDITION:	Generally satisfactory but with significant localised problems	TREND:	Declining			
PRINCIPAL VULNERABILITY:	Plant growth	NEW ENTRY?:	No			
OWNER TYPE:	Private, multiple owners	CONTACT:	Ann Preston-Jones 07917 642388			

### PRIORITY CATEGORIES

#### Immediate risk of further rapid deterioration or loss of fabric; no А

- B Immediate risk of further rapid deterioration or loss of fabric; solution agreed.
   C Slow decay; no solution agreed.

 D Slow decay; solution agreed but F not yet implemented.
 E Under repair or in fair to good repair, but no user identified; or under threat of vacancy with no obvious new user (applicable only to buildings capable of beneficial use) use).

Repair scheme in progress and (where applicable) end use or user identified; or functionally redundant buildings with new use agreed but not yet implemented.

NOTE Last year's priority category is shown in brackets (otherwise, New Entry is noted).

- CA Conservation Area LB Listed Building LPA Local Planning Authon NP National Park RPG Registered Park and 0 SM Scheduled Monumen UA Unitary Authority WHS World Heritage Site Conservation Area Listed Building Local Planning Authority National Park Registered Park and Garden Scheduled Monument

SITE NAME:	Prehistoric to post-medieval field systems, bounda north eastern Siblyback Moor, St. Cleer	ries, settlements an	nd railway at Smallacoombe Parks and
DESIGNATION:	Scheduled Monument	LIST ENTRY NUMBER:	1018631
CONDITION:	Generally satisfactory but with significant localised problems	TREND:	Stable
PRINCIPAL VULNERABILITY:	Forestry	NEW ENTRY?:	No
OWNER TYPE:	Mixed, multiple owners	CONTACT:	Ann Preston-Jones 07917 642388
SITE NAME:	Round cairn 450 metres east of Sparretts Farm, St	. Cleer	
DESIGNATION:	Scheduled Monument, CA	LIST ENTRY NUMBER:	1009838
CONDITION:	Generally unsatisfactory with major localised problems	TREND:	Unknown
PRINCIPAL VULNERABILITY:	Plant growth	NEW ENTRY?:	No
OWNER TYPE:	Private	CONTACT:	Ann Preston-Jones 07917 642388
SITE NAME:	Round cairn 525 metres east of Trewalla Farm, St.	Cleer	
DESIGNATION:	Scheduled Monument, CA, WHS	LIST ENTRY NUMBER:	1012041
CONDITION:	Generally satisfactory but with significant localised problems	TREND:	Declining
PRINCIPAL VULNERABILITY:	Plant growth	NEW ENTRY?:	No
OWNER TYPE:	Private	CONTACT:	Ann Preston-Jones 07917 642388
SITE NAME:	Round cairn 740 metres SSW of Caradon Hill sum	mit, St. Cleer	
DESIGNATION:	Scheduled Monument, CA, WHS	LIST ENTRY NUMBER:	1011774
CONDITION:	Generally satisfactory but with minor localised problems	TREND:	Declining
PRINCIPAL VULNERABILITY:	Plant growth	NEW ENTRY ?:	No
OWNER TYPE:	Private	CONTACT:	Ann Preston-Jones 07917 642388
SITE NAME:	Round cairn and shelters 812 metres SSW of Cara	don Hill summit, St	t. Cleer
DESIGNATION:	Scheduled Monument, CA, WHS	LIST ENTRY NUMBER:	1011784
CONDITION:	Generally satisfactory but with significant localised problems	TREND:	Declining
PRINCIPAL VULNERABILITY:	Public utilities	NEW ENTRY?:	No
OWNER TYPE:	Private	CONTACT:	Ann Preston-Jones 07917 642388
SITE NAME:	Round cairn with peripheral berm 402 metres SSV	V of Caradon Hill s	ummit, St. Cleer
designation:	Scheduled Monument, CA, WHS	LIST ENTRY NUMBER:	1011822
CONDITION:	Generally satisfactory but with significant localised problems	TREND:	Declining
PRINCIPAL VULNERABILITY:	Bracken	NEW ENTRY?:	No
OWNER TYPE:	Private	CONTACT:	Ann Preston-Jones 07917 642388
SITE NAME:	South Caradon C19 copper mine, St. Cleer		
DESIGNATION:	Scheduled Monument, 2 LBs, part in CA, WHS	LIST ENTRY NUMBER:	1020614
CONDITION:	Generally satisfactory but with significant localised problems	TREND:	Stable
PRINCIPAL VULNERABILITY:	Collapse	NEW ENTRY?:	No
OWNER TYPE:	Mixed, multiple owners	CONTACT:	Ann Preston-Jones 07917 642388

### PRIORITY CATEGORIES

#### Immediate risk of further rapid deterioration or loss of fabric; no А

- B Immediate risk of further rapid deterioration or loss of fabric; solution agreed.
   C Slow decay; no solution agreed.

 D Slow decay; solution agreed but F not yet implemented.
 E Under repair or in fair to good repair, but no user lidentified; or under threat of vacancy with no obvious new user (applicable only to buildings capable of beneficial use) use).

Repair scheme in progress and (where applicable) end use or user identified; or functionally redundant buildings with new use agreed but not yet implemented.

NOTE Last year's priority category is shown in brackets (otherwise, New Entry is noted).

- CA Conservation Area LB Listed Building LPA Local Planning Authon NP National Park RPG Registered Park and 0 SM Scheduled Monumen UA Unitary Authority WHS World Heritage Site Conservation Area Listed Building Local Planning Authority National Park Registered Park and Garden Scheduled Monument

	JTH WEST / CORNWALL (UA)			
SITE NAME:	Stone hut circle 750 metres ESE of Trewalla Farm,	St. Cleer		
DESIGNATION:			1011909	
CONDITION:	Generally satisfactory but with significant localised TREND: Declining problems			
PRINCIPAL VULNERABILITY:	Plant growth	NEW ENTRY?:	No	
OWNER TYPE:	R TYPE: Private CONTACT:			
SITE NAME:	The Tinners' Dyke 160 yards (150 metres) in lengt	h south of Henders	grove Wood, St. Cleer	
DESIGNATION:	Scheduled Monument	LIST ENTRY NUMBER:	1004364	
CONDITION:	Generally satisfactory but with significant localised problems	TREND:	Declining	
PRINCIPAL VULNERABILITY:	Arable ploughing	NEW ENTRY?:	No	
OWNER TYPE:	Private	CONTACT:	Ann Preston-Jones 07917 642388	
SITE NAME:	Tor cairn with adjacent sub-rectangular hut 650 m	etres SSW of Cara	don Hill summit, St. Cleer	
DESIGNATION:	Scheduled Monument, CA, WHS	LIST ENTRY NUMBER:	1011793	
CONDITION:	Generally satisfactory but with minor localised problems	TREND:	Stable	
PRINCIPAL VULNERABILITY:	Plant growth	NEW ENTRY?:	No	
OWNER TYPE:	Private	CONTACT:	Ann Preston-Jones 07917 642388	
SITE NAME:	Two adjacent stone hut circles 265 metres WNW of Trewalla Farm, St. Cleer			
DESIGNATION:	Scheduled Monument, CA	LIST ENTRY NUMBER:	1009738	
CONDITION:	Generally unsatisfactory with major localised problems	TREND:	Declining	
PRINCIPAL VULNERABILITY:	Y: Plant growth NEW ENTRY?:		No	
OWNER TYPE:	NER TYPE: Private, multiple owners		Ann Preston-Jones 07917 642388	
SITE NAME:	Two adjacent stone hut circles 290 metres west of	f Trewalla Farm, St.	Cleer	
DESIGNATION:	Scheduled Monument, CA	LIST ENTRY NUMBER:	1009703	
CONDITION:	Generally unsatisfactory with major localised problems	TREND:	Declining	
PRINCIPAL VULNERABILITY:	Plant growth	NEW ENTRY?:	No	
OWNER TYPE:	Private, multiple owners	CONTACT:	Ann Preston-Jones 07917 642388	
SITE NAME:	Prehistoric to medieval settlements, field systems, railway on north east Smallacoombe Down, St. Cle		ns, with post-medieval boundary and	
DESIGNATION:	Scheduled Monument	LIST ENTRY NUMBER:	1018629	
CONDITION:	Generally unsatisfactory with major localised problems	TREND:	Declining	
PRINCIPAL VULNERABILITY:	Forestry	NEW ENTRY?:	No	
OWNER TYPE:	Mixed, multiple owners	CONTACT:	Ann Preston-Jones 07917 642388	
SITE NAME:	Prehistoric round cairn on Caradon Hill, 310 metr	es west of Heather	House, St. Cleer / Linkinhorne	
DESIGNATION:	Scheduled Monument, CA, WHS	LIST ENTRY NUMBER:	1020939	
CONDITION:	Generally satisfactory but with significant localised problems	TREND:	Declining	
PRINCIPAL VULNERABILITY:	Plant growth	NEW ENTRY?:	No	
OWNER TYPE:	Private	CONTACT:	Ann Preston-Jones 07917 642388	

### PRIORITY CATEGORIES

#### Immediate risk of further rapid deterioration or loss of fabric; no А

- B Immediate risk of further rapid deterioration or loss of fabric; solution agreed.
   C Slow decay; no solution agreed.

 D Slow decay; solution agreed but F not yet implemented.
 E Under repair or in fair to good repair, but no user identified; or under threat of vacancy with no obvious new user (applicable only to buildings capable of beneficial use) use).

Repair scheme in progress and (where applicable) end use or user identified; or functionally redundant buildings with new use agreed but not yet implemented.

NOTE Last year's priority category is shown in brackets (otherwise, New Entry is noted).

- CA Conservation Area LB Listed Building LPA Local Planning Authon NP National Park RPG Registered Park and 0 SM Scheduled Monumen UA Unitary Authority WHS World Heritage Site Conservation Area Listed Building Local Planning Authority National Park Registered Park and Garden Scheduled Monument

SITE NAME:	Bury camp, St. Dominick				
DESIGNATION:	Scheduled Monument	LIST ENTRY NUMBER:	1004393		
CONDITION:	Generally satisfactory but with significant localised problems	TREND:	Declining		
PRINCIPAL VULNERABILITY:	Stock erosion - localised/limited	No			
OWNER TYPE:	Private, multiple owners	CONTACT:	Ann Preston-Jones 07917 642388		
SITE NAME:	Medieval transhumance hut on Draynes Common,	500 metres south	west of Westerlake Farm, St. Neot		
DESIGNATION:	Scheduled Monument	LIST ENTRY NUMBER:	1007779		
CONDITION:	Generally satisfactory but with significant localised problems	TREND:	Stable		
PRINCIPAL VULNERABILITY:	Vehicle damage/erosion - limited/localised	NEW ENTRY?:	No		
OWNER TYPE:	Unknown	CONTACT:	Ann Preston-Jones 07917 642388		
SITE NAME:	Warren's Barrow, St. Erme				
DESIGNATION:	Scheduled Monument	LIST ENTRY NUMBER:	1016888		
CONDITION:	Generally unsatisfactory with major localised problems	TREND:	Declining		
PRINCIPAL VULNERABILITY:	Scrub/tree growth	NEW ENTRY?:	No		
OWNER TYPE:	Commercial company	CONTACT:	Nick Russell 0117 975 0671		
SITE NAME:	Enclosures east of Gurlyn, St. Erth				
DESIGNATION:	Scheduled Monument, WHS	LIST ENTRY NUMBER:	1007282		
CONDITION:	Extensive significant problems	TREND:	Declining		
PRINCIPAL VULNERABILITY:	Arable ploughing	NEW ENTRY?:	No		
OWNER TYPE:	PE: Private CONTACT: Ar		Ann Preston-Jones 07917 642388		
SITE NAME:	Prehistoric regular aggregate field system with incorporated enclosure and stone hut circles 550 metre NNW of Lamelgate Farm, St. Neot				
DESIGNATION:	Scheduled Monument	LIST ENTRY NUMBER:	1007474		
CONDITION:	Generally unsatisfactory with major localised problems	TREND:	Declining		
PRINCIPAL VULNERABILITY:	Bracken	NEW ENTRY?:	No		
OWNER TYPE:	Private	CONTACT:	Ann Preston-Jones 07917 642388		
SITE NAME:	Redcliff Castle, later prehistoric cliff castle 550 me	tres south west of I	Bedruthan, St. Eval		
DESIGNATION:	Scheduled Monument	LIST ENTRY NUMBER:	1021006		
CONDITION:	Generally unsatisfactory with major localised problems	TREND:	Declining		
PRINCIPAL VULNERABILITY:	Coastal erosion	NEW ENTRY?:	No		
OWNER TYPE:	Private	CONTACT:	Ann Preston-Jones 07917 642388		
SITE NAME:	Promontory fort north of village, St. Gennys				
DESIGNATION:	Scheduled Monument	LIST ENTRY NUMBER:	1003097		
CONDITION:	Generally unsatisfactory with major localised problems				
PRINCIPAL VULNERABILITY:	Y: Scrub/tree growth NEW ENTRY?: No		No		
DWNER TYPE: Charity (heritage) CONTACT: Ann Preston-Jone		Ann Preston-Jones 07917 642388			

### PRIORITY CATEGORIES

#### Immediate risk of further rapid deterioration or loss of fabric; no А

- B Immediate risk of further rapid deterioration or loss of fabric; solution agreed.
   C Slow decay; no solution agreed.

 D Slow decay; solution agreed but F not yet implemented.
 E Under repair or in fair to good repair, but no user lidentified; or under threat of vacancy with no obvious new user (applicable only to buildings capable of beneficial use) use).

Repair scheme in progress and (where applicable) end use or user identified; or functionally redundant buildings with new use agreed but not yet implemented.

NOTE Last year's priority category is shown in brackets (otherwise, New Entry is noted).

- CA Conservation Area LB Listed Building LPA Local Planning Authon NP National Park RPG Registered Park and 0 SM Scheduled Monumen UA Unitary Authority WHS World Heritage Site Conservation Area Listed Building Local Planning Authority National Park Registered Park and Garden Scheduled Monument

SITE NAME:	Gunpowder storage complex at Kennall Vale			
DESIGNATION:	Scheduled Monument, 3 LBs, WHS LIST ENTRY NUMBER: 1020441			
CONDITION:	Generally unsatisfactory with major localised problems	actory with major localised TREND: Declining		
PRINCIPAL VULNERABILITY:	Deterioration - in need of management	No		
OWNER TYPE:	Private	CONTACT:	Ann Preston-Jones 07917 642388	
SITE NAME:	Camp 500 yards (460 metres) west of Trenance, S	t. Issey		
DESIGNATION:	Scheduled Monument	LIST ENTRY NUMBER:	1004235	
CONDITION:	Generally satisfactory but with significant localised problems	TREND:	Declining	
PRINCIPAL VULNERABILITY:	Permitted development	NEW ENTRY?:	No	
OWNER TYPE:	Private, multiple owners	CONTACT:	Ann Preston-Jones 07917 642388	
SITE NAME:	Unenclosed hut circle settlement, field boundaries,	enclosure and cair	n on Blacktor Downs, St. Neot	
DESIGNATION:	Scheduled Monument	LIST ENTRY NUMBER:	1011701	
CONDITION:	Extensive significant problems	TREND:	Declining	
PRINCIPAL VULNERABILITY:	Plant growth	NEW ENTRY?:	No	
OWNER TYPE:	Unknown	CONTACT:	Ann Preston-Jones 07917 642388	
SITE NAME:	Round barrow 310 yards (280 metres) south of Kilmansag, St. Pinnock			
DESIGNATION:	Scheduled Monument	LIST ENTRY NUMBER:	1004434	
CONDITION:	Generally satisfactory but with significant localised TREND: Dec problems		Declining	
PRINCIPAL VULNERABILITY:	Scrub/tree growth NEW ENTRY?: No		No	
OWNER TYPE:	Private, multiple owners CONTACT: Ann Pres		Ann Preston-Jones 07917 642388	
SITE NAME:	Hut circles, Higher Bussow, St. Ives			
DESIGNATION:	Scheduled Monument	LIST ENTRY NUMBER:	1006689	
CONDITION:	Generally unsatisfactory with major localised problems	TREND:	Declining	
PRINCIPAL VULNERABILITY:	Scrub/tree growth	NEW ENTRY ?:	No	
OWNER TYPE:	Private	CONTACT:	Ann Preston-Jones 07917 642388	
SITE NAME:	Two round barrows north west of Middle Taphous	se, St. Pinnock		
DESIGNATION:	Scheduled Monument	LIST ENTRY NUMBER:	1003077	
CONDITION:	Generally unsatisfactory with major localised problems	TREND:	Declining	
PRINCIPAL VULNERABILITY:	Arable ploughing	NEW ENTRY?:	No	
OWNER TYPE:	Private, multiple owners	CONTACT:	Ann Preston-Jones 07917 642388	
SITE NAME:	Whitesand Bay (or Tregonhawke) battery, St. John			
DESIGNATION:	Scheduled Monument	LIST ENTRY NUMBER:	1004664	
CONDITION:	Generally unsatisfactory with major localised TREND: Declining problems		Declining	
PRINCIPAL VULNERABILITY:			No	
OWNER TYPE:	NER TYPE: Commercial company CONTACT: Ann Preston-Jc		Ann Preston-Jones 07917 642388	

### PRIORITY CATEGORIES

#### Immediate risk of further rapid deterioration or loss of fabric; no А

- B Immediate risk of further rapid deterioration or loss of fabric; solution agreed.
   C Slow decay; no solution agreed.

 D Slow decay; solution agreed but F not yet implemented.
 E Under repair or in fair to good repair, but no user identified; or under threat of vacancy with no obvious new user (applicable only to buildings capable of beneficial use) use).

Repair scheme in progress and (where applicable) end use or user identified; or functionally redundant buildings with new use agreed but not yet implemented.

NOTE Last year's priority category is shown in brackets (otherwise, New Entry is noted).

- CA Conservation Area LB Listed Building LPA Local Planning Authon NP National Park RPG Registered Park and 0 SM Scheduled Monumen UA Unitary Authority WHS World Heritage Site Conservation Area Listed Building Local Planning Authority National Park Registered Park and Garden Scheduled Monument

HERITAGE AT RISK 2022 / SOU	JTH WEST / CORNWALL (UA)			
SITE NAME:	St Stephen's Beacon hillfort, St. Stephen-in-Brannel			
DESIGNATION:	Scheduled Monument LIST ENTRY NUMBER: 1003091		1003091	
CONDITION:	Generally satisfactory but with significant localised problems	TREND:	Declining	
PRINCIPAL VULNERABILITY:	Vehicle damage/erosion - moderate	NEW ENTRY?:	No	
OWNER TYPE:	Private	CONTACT:	Ann Preston-Jones 07917 642388	
SITE NAME:	Chambered barrow 100 yards (90 metres) east of	Kerrow Farm, St. J	ust	
DESIGNATION:	Scheduled Monument	LIST ENTRY NUMBER:	1004637	
CONDITION:	Generally unsatisfactory with major localised problems	TREND:	Stable	
PRINCIPAL VULNERABILITY:	Scrub/tree growth	NEW ENTRY?:	No	
OWNER TYPE:	Private	CONTACT:	Ann Preston-Jones 07917 642388	
SITE NAME:	Geevor Mine, St. Just			
DESIGNATION:	Scheduled Monument, WHS	LIST ENTRY NUMBER:	1021361	
CONDITION:	Generally satisfactory but with significant localised problems	TREND:	Declining	
PRINCIPAL VULNERABILITY:	Collapse	NEW ENTRY?:	No	
OWNER TYPE:	NER TYPE: Local authority CONTACT: Nick Ru		Nick Russell 0117 975 0671	
SITE NAME:	Numphra Common tin streamworking complex, St. Just			
DESIGNATION:	Scheduled Monument	LIST ENTRY NUMBER:	1007272	
CONDITION:	Generally unsatisfactory with major localised problems	TREND:	Declining	
PRINCIPAL VULNERABILITY:	Scrub/tree growth	NEW ENTRY?:	No	
OWNER TYPE:	Private	CONTACT:	Ann Preston-Jones 07917 642388	
SITE NAME:	Standing stone 200 yards (180 metres) west of Chy	ycarne, St. Just		
DESIGNATION:	Scheduled Monument	LIST ENTRY NUMBER:	1003116	
CONDITION:	Unknown	TREND:	Unknown	
PRINCIPAL VULNERABILITY:	Arable ploughing	NEW ENTRY?:	No	
OWNER TYPE:	Private	CONTACT:	Ann Preston-Jones 07917 642388	
SITE NAME:	Chapel enclosure 150 yards (140 metres) south of	Trelease Farm, St.	Keverne	
DESIGNATION:	Scheduled Monument	LIST ENTRY NUMBER:	1004334	
CONDITION:	Extensive significant problems	TREND:	Declining	
PRINCIPAL VULNERABILITY:	Other	NEW ENTRY?:	No	
OWNER TYPE:	Private	CONTACT:	Ann Preston-Jones 07917 642388	
SITE NAME:	Settlement sites 500 yards (460 metres) SSE of Tre	ebarveth, St. Kever	ne	
DESIGNATION:	Scheduled Monument	LIST ENTRY NUMBER:	1004319	
CONDITION:	Generally unsatisfactory with major localised problems	ith major localised TREND: Declining		
PRINCIPAL VULNERABILITY:	Scrub/tree growth	NEW ENTRY?:	No	
OWNER TYPE:	Private, multiple owners	CONTACT:	Ann Preston-Jones 07917 642388	

### PRIORITY CATEGORIES

# А

- B Immediate risk of further rapid deterioration or loss of fabric; solution agreed.
   C Slow decay; no solution agreed.

 Immediate risk of further rapid deterioration or loss of fabric; no solution agreed.
 D
 Slow decay; solution agreed but not yet implemented.
 F

 Immediate risk of further rapid deterioration or loss of fabric; solution agreed but not yet implemented.
 D
 Slow decay; solution agreed but not yet implemented.
 F

 Slow decay; solution agreed but deterioration or loss of fabric; solution agreed but not yet implemented.
 D
 Slow decay; solution agreed but under repair or in fair to good repair, but no user identified; or obvious new user (applicable only to buildings capable of beneficial user)

 use).

Repair scheme in progress and (where applicable) end use or user identified; or functionally redundant buildings with new use agreed but not yet implemented.

NOTE Last year's priority category is shown in brackets (otherwise, New Entry is noted).

- CA Conservation Area LB Listed Building LPA Local Planning Authon NP National Park RPG Registered Park and 0 SM Scheduled Monumen UA Unitary Authority WHS World Heritage Site Conservation Area Listed Building Local Planning Authority National Park Registered Park and Garden Scheduled Monument

SITE NAME:	Veryan Castle multiple enclosure fort and annexe	500 metres south v	vest of Churchtown Farm, Veryan	
DESIGNATION:	Scheduled Monument	LIST ENTRY NUMBER:	1019746	
CONDITION:	Generally unsatisfactory with major localised TREND: Stable problems		Stable	
PRINCIPAL VULNERABILITY:	Bracken	No		
OWNER TYPE:	Charity (heritage)	CONTACT:	Ann Preston-Jones 07917 642388	
SITE NAME:	St Levan Chapel site, St. Levan			
DESIGNATION:	Scheduled Monument	LIST ENTRY NUMBER:	1007285	
CONDITION:	Generally unsatisfactory with major localised problems	TREND:	Declining	
PRINCIPAL VULNERABILITY:	Coastal erosion	NEW ENTRY?:	No	
OWNER TYPE:	Private	CONTACT:	Ann Preston-Jones 07917 642388	
SITE NAME:	Treryn Dinas fort, St. Levan			
DESIGNATION:	Scheduled Monument	LIST ENTRY NUMBER:	1006733	
CONDITION:	Generally unsatisfactory with major localised problems	TREND:	Improving	
PRINCIPAL VULNERABILITY:	Scrub/tree growth	NEW ENTRY?:	No	
OWNER TYPE:	Charity (heritage)	CONTACT:	Ann Preston-Jones 07917 642388	
SITE NAME:	Westcott Cross, 480 metres south east of Westco	ott Lodge, St. Mellic	on / St. Dominick	
DESIGNATION:	Scheduled Monument	LIST ENTRY NUMBER:	1018019	
CONDITION:	Generally satisfactory but with significant localised problems	TREND:	Declining	
PRINCIPAL VULNERABILITY:	Other	NEW ENTRY?:	No	
OWNER TYPE:	Local authority	CONTACT: Ann Preston-Jones 07917		
SITE NAME:	Cliff castle at Winecove Point, St. Merryn			
DESIGNATION:	Scheduled Monument	LIST ENTRY NUMBER:	1004234	
CONDITION:	Generally satisfactory but with significant localised problems	TREND:	Stable	
PRINCIPAL VULNERABILITY:	Coastal erosion	NEW ENTRY?:	No	
OWNER TYPE:	Private, multiple owners	CONTACT:	Ann Preston-Jones 07917 642388	
SITE NAME:	St Constantine's chapel and holy well, St. Merryn			
DESIGNATION:	Scheduled Monument, LB grade II	LIST ENTRY NUMBER:	1018569	
CONDITION:	Generally unsatisfactory with major localised problems	TREND:	Improving	
PRINCIPAL VULNERABILITY:	Plant growth	NEW ENTRY?:	No	
OWNER TYPE:	Commercial company	CONTACT: Ann Preston-Jones 07917 64238		
SITE NAME:	Round 790 metres north east of Trebollack, St. Mi	chael Penkevil		
DESIGNATION:	Scheduled Monument	LIST ENTRY NUMBER:	1019612	
CONDITION:	Generally satisfactory but with significant localised problems	TREND:	Stable	
PRINCIPAL VULNERABILITY:	Forestry	NEW ENTRY?:	No	
OWNER TYPE: Private CONTACT: Ann Preston-		Ann Preston-Jones 07917 642388		

### PRIORITY CATEGORIES

#### Immediate risk of further rapid deterioration or loss of fabric; no А

- B Immediate risk of further rapid deterioration or loss of fabric; solution agreed.
   C Slow decay; no solution agreed.

 D Slow decay; solution agreed but F not yet implemented.
 E Under repair or in fair to good repair, but no user identified; or under threat of vacancy with no obvious new user (applicable only to buildings capable of beneficial use) use).

Repair scheme in progress and (where applicable) end use or user identified; or functionally redundant buildings with new use agreed but not yet implemented.

NOTE Last year's priority category is shown in brackets (otherwise, New Entry is noted).

- CA Conservation Area LB Listed Building LPA Local Planning Authon NP National Park RPG Registered Park and 0 SM Scheduled Monumen UA Unitary Authority WHS World Heritage Site Conservation Area Listed Building Local Planning Authority National Park Registered Park and Garden Scheduled Monument

HERITAGE AT RISK 2022 / SOU	JTH WEST / CORNWALL (UA)			
SITE NAME:	The Rumps promontory fort, St. Minver Highlands			
DESIGNATION:	Scheduled Monument	LIST ENTRY NUMBER:	1004625	
CONDITION:	Generally satisfactory but with significant localised TREND: Declining problems			
PRINCIPAL VULNERABILITY:	Coastal erosion	No		
OWNER TYPE:	Charity (heritage)	CONTACT:	Ann Preston-Jones 07917 642388	
SITE NAME:	Hobbs Hill tin mine, openwork and lodeback tinwo Chyseger Farm, St. Neot	ork 530 metres eas	t and 160 metres north east of	
DESIGNATION:	Scheduled Monument	LIST ENTRY NUMBER:	1021410	
CONDITION:	Extensive significant problems	TREND:	Unknown	
PRINCIPAL VULNERABILITY:	Scrub/tree growth	NEW ENTRY?:	No	
OWNER TYPE:	Private	CONTACT:	Ann Preston-Jones 07917 642388	
SITE NAME:	Hut circle village 330 yards (300 metres) west of V	Vest Northwood F	arm, St. Neot	
DESIGNATION:	Scheduled Monument	LIST ENTRY NUMBER:	1004662	
CONDITION:	Generally unsatisfactory with major localised problems	TREND:	Declining	
PRINCIPAL VULNERABILITY:	Scrub/tree growth	NEW ENTRY?:	No	
OWNER TYPE:	Mixed, multiple owners	CONTACT:	Ann Preston-Jones 07917 642388	
SITE NAME:	Prehistoric field systems, enclosure, hut circles and rounds, with adjacent medieval settlement, longh- field system on Higher Langdon Farm, St. Neot			
DESIGNATION:	Scheduled Monument	LIST ENTRY NUMBER:	1007475	
CONDITION:	Generally satisfactory but with significant localised problems	alised <sub>TREND:</sub> Improving		
PRINCIPAL VULNERABILITY:			No	
OWNER TYPE: Private, multiple owners		CONTACT:	Ann Preston-Jones 07917 642388	
SITE NAME:	Prehistoric settlements and field system with adjac streamworks on the Brown Gelly Downs, St. Neo	ent medieval settle t	ment, field systems, boundaries and tir	
DESIGNATION:	Scheduled Monument	LIST ENTRY NUMBER:	1007770	
CONDITION:	Generally unsatisfactory with major localised problems	TREND:	Declining	
PRINCIPAL VULNERABILITY:	Scrub/tree growth	NEW ENTRY ?:	No	
OWNER TYPE:	Private, multiple owners	CONTACT:	Ann Preston-Jones 07917 642388	
SITE NAME:	Round cairn 1.062 kilometres south west of Highe	r Langdon Farm, St	. Neot	
DESIGNATION:	Scheduled Monument	LIST ENTRY NUMBER:	1007476	
CONDITION:	Generally satisfactory but with minor localised problems	TREND:	Unknown	
PRINCIPAL VULNERABILITY:	Other	NEW ENTRY?:	No	
OWNER TYPE:	Private	CONTACT:	Ann Preston-Jones 07917 642388	
SITE NAME:	Round cairn 1.17 kilometres south west of Higher	Langdon Farm, St.	Neot	
DESIGNATION:	Scheduled Monument	LIST ENTRY NUMBER:	1007477	
CONDITION: Generally satisfactory but with minor localised TREND: Unknown problems		Unknown		
PRINCIPAL VULNERABILITY:	Other	NEW ENTRY?:	No	
OWNER TYPE:	Private	CONTACT:	Ann Preston-Jones 07917 642388	

### PRIORITY CATEGORIES

#### Immediate risk of further rapid deterioration or loss of fabric; no А

B Immediate risk of further rapid deterioration or loss of fabric; solution agreed.
 C Slow decay; no solution agreed.

 D Slow decay; solution agreed but F not yet implemented.
 E Under repair or in fair to good repair, but no user lidentified; or under threat of vacancy with no obvious new user (applicable only to buildings capable of beneficial use) use).

Repair scheme in progress and (where applicable) end use or user identified; or functionally redundant buildings with new use agreed but not yet implemented.

NOTE Last year's priority category is shown in brackets (otherwise, New Entry is noted).

- CA Conservation Area LB Listed Building LPA Local Planning Authon NP National Park RPG Registered Park and 0 SM Scheduled Monumen UA Unitary Authority WHS World Heritage Site Conservation Area Listed Building Local Planning Authority National Park Registered Park and Garden Scheduled Monument

SITE NAME:	1E: Castle Dore (camp), St. Sampson / Tywardreath and Par			
DESIGNATION:	Scheduled Monument, RB LIST ENTRY NUMBER: 1006691		1006691	
CONDITION:	Generally unsatisfactory with major localised problems	TREND:	Declining	
PRINCIPAL VULNERABILITY:	Stock erosion - extensive	No		
OWNER TYPE:	Private	CONTACT:	Ann Preston-Jones 07917 642388	
SITE NAME:	Tregargus stone grinding mill No. 2, St. Stephen-in-	-Brannel		
DESIGNATION:	Scheduled Monument, LB grade II	LIST ENTRY NUMBER:	1003101	
CONDITION:	Generally unsatisfactory with major localised problems	TREND:	Declining	
PRINCIPAL VULNERABILITY:	Deterioration - in need of management	NEW ENTRY?:	No	
OWNER TYPE:	Other not for profit group	CONTACT:	Ann Preston-Jones 07917 642388	
SITE NAME:	Round barrow north east of Kernick, St. Stephens	By Launceston Rur	al	
DESIGNATION:	Scheduled Monument	LIST ENTRY NUMBER:	1003272	
CONDITION:	Generally unsatisfactory with major localised problems	TREND:	Declining	
PRINCIPAL VULNERABILITY:	Scrub/tree growth	NEW ENTRY?:	No	
OWNER TYPE:	Private, multiple owners	CONTACT:	Ann Preston-Jones 07917 642388	
SITE NAME:	Two round barrows north east of Fairy Cross, St.	Winnow		
DESIGNATION:	Scheduled Monument	LIST ENTRY NUMBER:	1004439	
CONDITION:	Generally unsatisfactory with major localised problems	TREND:	Declining	
PRINCIPAL VULNERABILITY:	Arable ploughing	NEW ENTRY?:	No	
OWNER TYPE:	Commercial company	CONTACT:	Ann Preston-Jones 07917 642388	
SITE NAME:	New Consols Mine: surface, buried and undergrou	nd remains, Lucket	t , Stokeclimsland	
DESIGNATION:	Scheduled Monument, 5 LBs, part in CA, WHS	LIST ENTRY NUMBER:	1409595	
CONDITION:	Generally unsatisfactory with major localised problems	TREND:	Declining	
PRINCIPAL VULNERABILITY:	Collapse	NEW ENTRY?:	No	
OWNER TYPE:	Charity (heritage)	CONTACT:	Ann Preston-Jones 07917 642388	
SITE NAME:	Condolden Barrow, Tintagel			
DESIGNATION:	Scheduled Monument	LIST ENTRY NUMBER:	1004652	
CONDITION:	Generally satisfactory but with significant localised problems	TREND:	Declining	
PRINCIPAL VULNERABILITY:	Stock erosion - localised/limited	NEW ENTRY?:	No	
OWNER TYPE:	Private	CONTACT:	Ann Preston-Jones 07917 642388	
SITE NAME:	The Ballast Pond, Torpoint			
DESIGNATION:	Scheduled Monument, LB grade II	LIST ENTRY NUMBER:	1007261	
CONDITION:	Generally satisfactory but with significant localised problems	vith significant localised TREND: Unknown		
PRINCIPAL VULNERABILITY:	Coastal erosion	NEW ENTRY?:	No	
OWNER TYPE: Private CONTACT: Ann Preston-Jon		Ann Preston-Jones 07917 642388		

### PRIORITY CATEGORIES

#### Immediate risk of further rapid deterioration or loss of fabric; no А

- B Immediate risk of further rapid deterioration or loss of fabric; solution agreed.
   C Slow decay; no solution agreed.

 D Slow decay; solution agreed but F not yet implemented.
 E Under repair or in fair to good repair, but no user identified; or under threat of vacancy with no obvious new user (applicable only to buildings capable of beneficial use) use).

Repair scheme in progress and (where applicable) end use or user identified; or functionally redundant buildings with new use agreed but not yet implemented.

NOTE Last year's priority category is shown in brackets (otherwise, New Entry is noted).

- CA Conservation Area LB Listed Building LPA Local Planning Authon NP National Park RPG Registered Park and 0 SM Scheduled Monumen UA Unitary Authority WHS World Heritage Site
  - Conservation Area Listed Building Local Planning Authority National Park Registered Park and Garden Scheduled Monument

SITE NAME:	Carne Beacon round barrow 320 metres north of	Carne Farm, Verya	n
DESIGNATION:	Scheduled Monument	LIST ENTRY NUMBER:	1019745
CONDITION:	Generally satisfactory but with significant localised problems	TREND:	Improving
PRINCIPAL VULNERABILITY:	Bracken	NEW ENTRY ?:	No
OWNER TYPE: Charity (heritage)		CONTACT:	Ann Preston-Jones 07917 642388
SITE NAME:	Ancient village south of Carburrow Tor, Warlegga	n	
DESIGNATION:	Scheduled Monument	LIST ENTRY NUMBER:	1003073
CONDITION:	Generally satisfactory but with significant localised problems	TREND:	Stable
PRINCIPAL VULNERABILITY:	Plant growth	NEW ENTRY?:	No
OWNER TYPE:	Private	CONTACT:	Ann Preston-Jones 07917 642388
SITE NAME:	Chapel Jane medieval chapel 600 yards (550 metres) NNW of Treen, Zennor		
DESIGNATION:	Scheduled Monument	LIST ENTRY NUMBER:	1004631
CONDITION:	Generally satisfactory but with significant localised problems	TREND:	Stable
PRINCIPAL VULNERABILITY:	Coastal erosion	NEW ENTRY?:	No
OWNER TYPE:	Charity (heritage)	CONTACT:	Ann Preston-Jones 07917 642388
SITE NAME:	Treen Common barrows, Zennor		
DESIGNATION:	Scheduled Monument	LIST ENTRY NUMBER:	1004473
CONDITION:	Generally satisfactory but with significant localised problems	TREND:	Declining
PRINCIPAL VULNERABILITY:	Plant growth	NEW ENTRY?:	No
OWNER TYPE:	Mixed, multiple owners	CONTACT:	Ann Preston-Jones 07917 642388
<u></u>	SITE NAME: Carclew, Mylor	Mid-C18 formal	terraced and water gardens, together v



DESIGNATION:

CONDITION:

NEW ENTRY ?:

OWNER TYPE:

LIST ENTRY NUMBER:

TREND:

VULNERABILITY:

High

No

Declining

1000544

an C18 landscape park. The main house burned down in Registered Park and Garden 1934 and the site is now in divided ownership. Infill grade II, 5 LBs, WHS residential development has taken place in the park belts, substantial areas of woodland have been cleared and many Extensive significant problems individual parkland trees have been lost. The ruins of Carclew House, a II\* listed building, were added to the HAR Register in 2017. A steering group has been established with the owners of Carclew House, and a Conservation Statement has been prepared (January 2021) for the core site. Private, multiple owners

© Historic England

Contact: Jo McAllister 0117 975 0696

SITE NAME:	Bodmin		
DESIGNATION:	Conservation Area, 96 LBs, SM	NEW ENTRY?:	No
CONDITION:	Poor	TREND:	Deteriorating
VULNERABILITY:	Low	CONTACT:	Alyson Cooper (LPA) 01872 323603

#### PRIORITY CATEGORIES

Immediate risk of further rapid deterioration or loss of fabric; no А

D

Е

- solution agreed. Immediate risk of further rapid deterioration or loss of fabric; в solution agreed but not yet implemented.
- C Slow decay; no solution agreed.

Slow decay; solution agreed but F not yet implemented.

Under repair or in fair to good repair, but no user identified; or under threat of vacancy with no obvious new user (applicable only to buildings capable of beneficial use).

Repair scheme in progress and (where applicable) end use or user identified; or functionally redundant buildings with new use agreed but not yet implemented.

NOTE Last year's priority category is shown in brackets (otherwise, New Entry is noted).

- Conservation Area Listed Building Local Planning Authority National Park CA
- LB LPA
- NP RPG
- Registered Park and Garden Scheduled Monument SM
- UA Unitary Authority WHS World Heritage Site

DESIGNATION:

CONDITION:

OCCUPANCY:

OWNER TYPE:

PRIORITY CATEGORY:

#### DEVON

# DARTMOOR (NP)

Just 1	SITE NAME:	Gunpowder factory at Powder Mills, a partially enclosed stone hut circle settlement and round cairn, Dartmoor Forest, West Devon	Devon's only C19 gunpowder factory dates to 1844 and comprises at least 18 buildings involved in the production, storage and management of gunpowder. These buildings are now vacant and neglected, and there are unmanaged trees growing across the site. As a result of Historic
c England	LIST ENTRY NUMBER:	1389617	Contact: Annie Evans 0117 975 0673
	OWNER TYPE:	Private	
	PRIORITY CATEGORY:	D (D)	
	OCCUPANCY:	Vacant/not in use	
	CONDITION:	Poor	with the owner and repair works are now proceeding.
	DESIGNATION:	Listed Building grade II*	more recent years. Conditional consents for reoccupation of the house have been granted. Historic England has met
Allen	SITE NAME:	Higher Sigford, Sweet's Sigford, Ilsington, Teignbridge	A rare example of a longhouse derivative in a farmstead context which has been used for agricultural storage in
( )			

Scheduled Monument, 2 LBs

Vacant/not in use

Poor

D (D)

Crown

© Historic

England	Archivo	



LIST ENTRY NUMBER: 1016635 Contact: Andy Crabb 01626 832093 SITE NAME: Church of St Petrock, Church C12 parish church of which the west tower (formerly at the crossing) of the originally cruciform church survives. Street, South Brent, South The west end was demolished early CI4 when the present Hams nave was rebuilt with two transepts. North and south aisles Listed Place of Worship grade I, of early CI5, restored late CI9. The congregation was DESIGNATION: CA awarded a National Lottery Heritage Fund Grant for Places of Worship and in 2016-17 the tower was grouted and CONDITION: Poor repointed and the vestry roof was repaired however the PRIORITY CATEGORY: C (C) nave roof remains in poor condition. Investigative work on damp ingress is also continuing in 2020. OWNER TYPE: Religious organisation LIST ENTRY NUMBER: 1147794 Contact: Annie Evans 0117 975 0673

England grant and match funding from the Duchy of

2019 after the end of nesting season.

Cornwall, repair works to the collapsed southern gable end of Building 9 have been undertaken. The grant will also fund

arboreal works to remove trees and tree limbs that pose a

wind blow threat. Tree works were undertaken in August

© Historic England



	SITE NAME:	Church of St Thomas à Becket, Bridford, Teignbridge	A medieval granite church in an exposed location on the southern fringe of Dartmoor National Park. The pointing
No. of the second secon	DESIGNATION:	Listed Place of Worship grade I	on the tower is failing and falling, and this is allowing water ingress into the fabric. The church was awarded a Listed
	CONDITION:	Fair	Places of Worship Roof Repair Grant but further work is still needed.
	PRIORITY CATEGORY:	C (C)	
	OWNER TYPE:	Religious organisation	
	LIST ENTRY NUMBER:	1097825	Contact: Annie Evans 0117 975 0673

© Historic England

	SITE NAME:	Parish Church of Holy Trinity, Church Hill, Buckfastleigh, Teignbridge	Former parish church. Sited on a high hill. C13 tower; chancel and transepts possibly also C13 in origin; C15 aisles and chancel chapels. Thorough restoration in 1844-1845.
	DESIGNATION:	Listed Place of Worship grade II*	Left gutted and roofless after fire on 20 July 1992. The stonework, especially the window tracery, needs further
	CONDITION:	Poor	repair and vegetation removal from wall heads is required. Despite the fire damage, services are still held at the
	PRIORITY CATEGORY:	C (C)	church.
	OWNER TYPE:	Religious organisation	
	LIST ENTRY NUMBER:	1209920	Contact: Annie Evans 0117 975 0673
ric England			

© Historic

### PRIORITY CATEGORIES

- Immediate risk of further rapid deterioration or loss of fabric; no
- solution agreed. Immediate risk of further rapid В deterioration or loss of fabric; solution agreed but not yet implemented.
- C Slow decay; no solution agreed.
- Slow decay; solution agreed but F not yet implemented. Under repair or in fair to good

D

Е

- repair, but no user identified; or under threat of vacancy with no obvious new user (applicable only to buildings capable of beneficial use)
- Repair scheme in progress and (where applicable) end use or user identified; or functionally redundant buildings with new use agreed but not yet implemented.
- NOTE Last year's priority category is shown in brackets (otherwise, New Entry is noted).

- Conservation Area Listed Building CA
- LB LPA
- Local Planning Authority National Park NP
- RPG Registered Park and Garden Scheduled Monument
- SM
- UA Unitary Authority WHS World Heritage Site

SITE NAME:	Enclosure on the west side of the Erme valley belo	w Stalldown, Corn	wood, South Hams
DESIGNATION:	Scheduled Monument	LIST ENTRY NUMBER:	1012767
CONDITION:	Generally satisfactory but with significant localised problems	TREND:	Declining
PRINCIPAL VULNERABILITY:	Plant growth	NEW ENTRY?:	No
OWNER TYPE:	Private	CONTACT:	Andy Crabb 01626 832093
SITE NAME:	The southern of three enclosures north of Ford W	/aste, Cornwood, S	South Hams
DESIGNATION:	Scheduled Monument	LIST ENTRY NUMBER:	1012700
CONDITION:	Generally satisfactory but with minor localised problems	TREND:	Declining
PRINCIPAL VULNERABILITY:	Plant growth	NEW ENTRY?:	No
OWNER TYPE:	Unknown	CONTACT:	Andy Crabb 01626 832093
SITE NAME:	Three unenclosed stone hut circles on the west sic South Hams	le of the Erme Valle	ey, north of Lower Piles, Cornwood,
DESIGNATION:	Scheduled Monument	LIST ENTRY NUMBER:	1012768
CONDITION:	Generally unsatisfactory with major localised problems	TREND:	Declining
PRINCIPAL VULNERABILITY:	Plant growth	NEW ENTRY?:	No
OWNER TYPE:	Private	CONTACT:	Andy Crabb 01626 832093
SITE NAME:	Two hut circles on the south east slope of Stalldov	vn, Cornwood, Sou	ith Hams
DESIGNATION:	Scheduled Monument	LIST ENTRY NUMBER:	1012766
CONDITION:	Generally satisfactory but with significant localised problems	TREND:	Declining
PRINCIPAL VULNERABILITY:	Plant growth	NEW ENTRY?:	No
OWNER TYPE:	Private, multiple owners	CONTACT:	Andy Crabb 01626 832093
SITE NAME:	Unenclosed stone hut settlement north east of Yao	dsworthy, Cornwo	od, South Hams
DESIGNATION:	Scheduled Monument	LIST ENTRY NUMBER:	1012771
CONDITION:	Generally unsatisfactory with major localised problems	TREND:	Declining
PRINCIPAL VULNERABILITY:	Plant growth	NEW ENTRY?:	No
OWNER TYPE:	Private, multiple owners	CONTACT:	Andy Crabb 01626 832093
SITE NAME:	Enclosure and hut circles east of Huntingdon Ford,	Dean Prior, South	Hams
DESIGNATION:	Scheduled Monument	LIST ENTRY NUMBER:	1002536
CONDITION:	Generally satisfactory but with significant localised problems	TREND:	Declining
PRINCIPAL VULNERABILITY:	Plant growth	NEW ENTRY?:	No
OWNER TYPE:	Private	CONTACT:	Andy Crabb 01626 832093
SITE NAME:	Agglomerated enclosure with hut circles, south of	Lower Piles, Harfo	rd, South Hams
DESIGNATION:	Scheduled Monument	LIST ENTRY NUMBER:	1009578
CONDITION:	Generally unsatisfactory with major localised problems	TREND:	Declining
PRINCIPAL VULNERABILITY:	Plant growth	NEW ENTRY?:	No
OWNER TYPE:	Private	CONTACT:	Andy Crabb 01626 832093

### PRIORITY CATEGORIES

#### Immediate risk of further rapid deterioration or loss of fabric; no А

- B Immediate risk of further rapid deterioration or loss of fabric; solution agreed.
   C Slow decay; no solution agreed.

 D Slow decay; solution agreed but F not yet implemented.
 E Under repair or in fair to good repair, but no user identified; or under threat of vacancy with no obvious new user (applicable only to buildings capable of beneficial use) use).

Repair scheme in progress and (where applicable) end use or user identified; or functionally redundant buildings with new use agreed but not yet implemented.

NOTE Last year's priority category is shown in brackets (otherwise, New Entry is noted).

- CA Conservation Area LB Listed Building LPA Local Planning Authon NP National Park RPG Registered Park and 0 SM Scheduled Monumen UA Unitary Authority WHS World Heritage Site Conservation Area Listed Building Local Planning Authority National Park Registered Park and Garden Scheduled Monument

	TH WEST / DARTMOOR (NP)				
SITE NAME:	Enclosure with hut circles east of Addicombe, Harford, South Hams				
DESIGNATION:	Scheduled Monument	LIST ENTRY NUMBER:	1012484		
CONDITION:	Generally satisfactory but with significant localised problems	TREND:	Declining		
PRINCIPAL VULNERABILITY:	Plant growth	NEW ENTRY?:	No		
OWNER TYPE:	Private	CONTACT:	Andy Crabb 01626 832093		
SITE NAME:	Enclosure with hut circles east of Addicombe, Harf	ord, South Hams			
DESIGNATION:	Scheduled Monument	LIST ENTRY NUMBER:	1017609		
CONDITION:	Generally unsatisfactory with major localised problems	TREND:	Declining		
PRINCIPAL VULNERABILITY:	Plant growth	NEW ENTRY?:	No		
OWNER TYPE:	Private	CONTACT:	Andy Crabb 01626 832093		
SITE NAME:	Enclosure with hut circles in Higher Piles newtake,	Harford, South Ha	ms		
DESIGNATION:	Scheduled Monument	LIST ENTRY NUMBER:	1013110		
CONDITION:	Generally unsatisfactory with major localised problems	TREND:	Declining		
PRINCIPAL VULNERABILITY:	Plant growth	NEW ENTRY?:	No		
OWNER TYPE:	Private	CONTACT:	Andy Crabb 01626 832093		
SITE NAME:	Enclosure with hut circles to the north east of Piles Copse, Harford, South Hams				
DESIGNATION:	Scheduled Monument	LIST ENTRY NUMBER:	1013106		
CONDITION:	Generally satisfactory but with significant localised problems	TREND:	Declining		
PRINCIPAL VULNERABILITY:	Plant growth	NEW ENTRY?:	No		
OWNER TYPE:	Private	CONTACT:	Andy Crabb 01626 832093		
SITE NAME:	Hut circles and enclosure to south of Left Lake, Harford, South Hams				
DESIGNATION:	Scheduled Monument	LIST ENTRY NUMBER:	1004574		
CONDITION:	Generally satisfactory but with significant localised problems	TREND:	Declining		
PRINCIPAL VULNERABILITY:	Plant growth	NEW ENTRY?:	No		
OWNER TYPE:	Private	CONTACT:	Andy Crabb 01626 832093		
SITE NAME:	Stone row, cairn and enclosures near Hook Lane, I	Erme Valley, Harfo	rd, South Hams		
DESIGNATION:	Scheduled Monument	LIST ENTRY NUMBER:	1002493		
CONDITION:	Generally unsatisfactory with major localised problems	TREND:	Declining		
PRINCIPAL VULNERABILITY:	Plant growth	NEW ENTRY?:	No		
OWNER TYPE:	Private	CONTACT:	Andy Crabb 01626 832093		
SITE NAME:	Unenclosed stone hut settlement on the east side of Hams	of the Erme Valley,	North Harford Moor, Harford, South		
DESIGNATION:	Scheduled Monument	LIST ENTRY NUMBER:	1012747		
CONDITION:	Generally satisfactory but with significant localised problems	TREND:	Declining		
PRINCIPAL VULNERABILITY:	Plant growth	NEW ENTRY?:	No		
OWNER TYPE:	Private	CONTACT:	Andy Crabb 01626 832093		

#### PRIORITY CATEGORIES

#### Immediate risk of further rapid deterioration or loss of fabric; no А

B Immediate risk of further rapid deterioration or loss of fabric; solution agreed.
 C Slow decay; no solution agreed.

 D Slow decay; solution agreed but F not yet implemented.
 E Under repair or in fair to good repair, but no user identified; or under threat of vacancy with no obvious new user (applicable only to buildings capable of beneficial use) use).

Repair scheme in progress and (where applicable) end use or user identified; or functionally redundant buildings with new use agreed but not yet implemented.

NOTE Last year's priority category is shown in brackets (otherwise, New Entry is noted).

- CA Conservation Area LB Listed Building LPA Local Planning Authon NP National Park RPG Registered Park and 0 SM Scheduled Monumen UA Unitary Authority WHS World Heritage Site Conservation Area Listed Building Local Planning Authority National Park Registered Park and Garden Scheduled Monument

SITE NAME:	Unenclosed stone hut settlement with enclosures	north of Piles Cops	e, Harford, South Hams
DESIGNATION:	Scheduled Monument	LIST ENTRY NUMBER:	1012765
CONDITION:	Generally unsatisfactory with major localised problems	TREND:	Declining
PRINCIPAL VULNERABILITY:	Plant growth	NEW ENTRY?:	No
OWNER TYPE:	Private	CONTACT:	Andy Crabb 01626 832093
ITE NAME:	Enclosed prehistoric settlement and three round o Hams	cairns 870 metres sc	outh east of Horn's Cross, Holne, Sour
DESIGNATION:	Scheduled Monument	LIST ENTRY NUMBER:	1020096
CONDITION:	Generally unsatisfactory with major localised problems	TREND:	Declining
PRINCIPAL VULNERABILITY:	Plant growth	NEW ENTRY?:	No
DWNER TYPE:	Utility	CONTACT:	Andy Crabb 01626 832093
ITE NAME:	Four cairns 560 metres east of Hapstead Ford and cemetery in the Mardle Valley, Holne, South Ham	I 1660 metres east c s	of Ryder's Hill, forming part of a cairn
DESIGNATION:	Scheduled Monument	LIST ENTRY NUMBER:	1019270
CONDITION:	Generally unsatisfactory with major localised problems	TREND:	Stable
RINCIPAL VULNERABILITY:	Plant growth	NEW ENTRY?:	No
OWNER TYPE:	Local authority	CONTACT:	Andy Crabb 01626 832093
ITE NAME:	Part of the Dartmeet coaxial field system and othe west of Venford Reservoir, Holne, South Hams	er archaeological rer	nains on Holne Moor west and north
DESIGNATION:	Scheduled Monument	LIST ENTRY NUMBER:	1020487
CONDITION:	Generally unsatisfactory with major localised problems	TREND:	Declining
RINCIPAL VULNERABILITY:	Plant growth	NEW ENTRY?:	No
OWNER TYPE:	Mixed, multiple owners	CONTACT:	Andy Crabb 01626 832093
ITE NAME:	Partially enclosed stone hut circle settlement 350	metres south west o	of Horn's Cross, Holne, South Hams
DESIGNATION:	Scheduled Monument	LIST ENTRY NUMBER:	1019274
CONDITION:	Generally satisfactory but with significant localised problems	TREND:	Declining
PRINCIPAL VULNERABILITY:	Plant growth	NEW ENTRY?:	No
OWNER TYPE:	Local authority	CONTACT:	Andy Crabb 01626 832093
SITE NAME:	Partially enclosed stone hut circle settlement 420 Holne, South Hams	metres north west a	and 440 metres west of Horn's Cross,
DESIGNATION:	Scheduled Monument	LIST ENTRY NUMBER:	1020185
CONDITION:	Generally satisfactory but with significant localised problems	TREND:	Declining
RINCIPAL VULNERABILITY:	Plant growth	NEW ENTRY?:	No
OWNER TYPE:	Local authority	CONTACT:	Andy Crabb 01626 832093
ITE NAME:	Prehistoric fields and settlements north east of Ve system, Holne, South Hams	nford Reservoir for	ming part of the Dartmeet coaxial fiel
DESIGNATION:	Scheduled Monument	LIST ENTRY NUMBER:	1020091
CONDITION:	Generally satisfactory but with significant localised problems	TREND:	Declining
PRINCIPAL VULNERABILITY:	Plant growth	NEW ENTRY?:	No
OWNER TYPE:	Local authority	CONTACT:	Andy Crabb 01626 832093

### PRIORITY CATEGORIES

Immediate risk of further rapid deterioration or loss of fabric; no А

B Immediate risk of further rapid deterioration or loss of fabric; solution agreed.
 C Slow decay; no solution agreed.

D Slow decay; solution agreed but F not yet implemented.
 E Under repair or in fair to good repair, but no user identified; or under threat of vacancy with no obvious new user (applicable only to buildings capable of beneficial use)

use).

Repair scheme in progress and (where applicable) end use or user identified; or functionally redundant buildings with new use agreed but not yet implemented.

NOTE Last year's priority category is shown in brackets (otherwise, New Entry is noted).

- CA Conservation Area LB Listed Building LPA Local Planning Authon NP National Park RPG Registered Park and 0 SM Scheduled Monumen UA Unitary Authority WHS World Heritage Site
  - Conservation Area Listed Building Local Planning Authority National Park Registered Park and Garden Scheduled Monument

	JTH WEST / DARTMOOR (NP)		
SITE NAME:	Barrow near Shaugh Cross, Shaugh Prior, South Ha	ams	
DESIGNATION:	Scheduled Monument	LIST ENTRY NUMBER:	1003824
CONDITION:	Generally unsatisfactory with major localised problems	TREND:	Declining
PRINCIPAL VULNERABILITY:	Plant growth	NEW ENTRY?:	No
OWNER TYPE:	Private	CONTACT:	Andy Crabb 01626 832093
SITE NAME:	Prehistoric fields, settlements and cairn south east field system, Holne, South Hams	of Venford Reserve	oir forming part of the Dartmeet coaxi
DESIGNATION:	Scheduled Monument	LIST ENTRY NUMBER:	1020092
CONDITION:	Generally satisfactory but with significant localised problems	TREND:	Declining
PRINCIPAL VULNERABILITY:	Plant growth	NEW ENTRY?:	No
OWNER TYPE:	Mixed, multiple owners	CONTACT:	Andy Crabb 01626 832093
SITE NAME:	Cross Dyke reave, Shaugh Prior, South Hams		
DESIGNATION:	Scheduled Monument	LIST ENTRY NUMBER:	1010811
CONDITION:	Generally satisfactory but with significant localised problems	TREND:	Declining
PRINCIPAL VULNERABILITY:	Plant growth	NEW ENTRY?:	No
OWNER TYPE:	Charity (heritage)	CONTACT:	Andy Crabb 01626 832093
SITE NAME:	Medieval farmstead and field system, post-medieval west of Gibby Coombe, Holne, South Hams	l tinworks, prehisto	pric settlements and cairns north and
DESIGNATION:	Scheduled Monument	LIST ENTRY NUMBER:	1019591
CONDITION:	Generally satisfactory but with significant localised problems	TREND:	Declining
PRINCIPAL VULNERABILITY:	Plant growth	NEW ENTRY?:	No
OWNER TYPE:	Local authority	CONTACT:	Andy Crabb 01626 832093
SITE NAME:	Hut circles west of Saddlesborough, Shaugh Prior,	South Hams	
DESIGNATION:	Scheduled Monument	LIST ENTRY NUMBER:	1002520
CONDITION:	Generally unsatisfactory with major localised problems	TREND:	Improving
PRINCIPAL VULNERABILITY:	Plant growth	NEW ENTRY?:	No
OWNER TYPE:	Private	CONTACT:	Andy Crabb 01626 832093
SITE NAME:	Multi-period remains at Hentor Warren, Shaugh P	rior, South Hams	
DESIGNATION:	Scheduled Monument	LIST ENTRY NUMBER:	1019082
CONDITION:	Generally satisfactory but with minor localised problems	TREND:	Declining
PRINCIPAL VULNERABILITY:	Plant growth	NEW ENTRY?:	No
OWNER TYPE:	Mixed, multiple owners	CONTACT:	Andy Crabb 01626 832093
SITE NAME:	One of a number of cairns with cists south of Shav	ercombe Brook, Sł	naugh Prior, South Hams
DESIGNATION:	Scheduled Monument	LIST ENTRY NUMBER:	1012172
CONDITION:	Generally satisfactory but with minor localised problems	TREND:	Declining
PRINCIPAL VULNERABILITY:	Plant growth	NEW ENTRY?:	No
OWNER TYPE:	Charity (heritage)	CONTACT:	Andy Crabb 01626 832093
OWNER TYPE:	-		

### PRIORITY CATEGORIES

# А

B Immediate risk of further rapid deterioration or loss of fabric; solution agreed.
 C Slow decay; no solution agreed.

 Immediate risk of further rapid deterioration or loss of fabric; no solution agreed.
 D
 Slow decay; solution agreed but not yet implemented.
 F

 Immediate risk of further rapid deterioration or loss of fabric; solution agreed but not yet implemented.
 D
 Slow decay; solution agreed but not yet implemented.
 F

 Slow decay; solution agreed but deterioration or loss of fabric; solution agreed but not yet implemented.
 D
 Slow decay; solution agreed but under repair or in fair to good repair, but no user identified; or obvious new user (applicable only to buildings capable of beneficial user)

 use).

Repair scheme in progress and (where applicable) end use or user identified; or functionally redundant buildings with new use agreed but not yet implemented.

NOTE Last year's priority category is shown in brackets (otherwise, New Entry is noted).

- CA Conservation Area LB Listed Building LPA Local Planning Authon NP National Park RPG Registered Park and 0 SM Scheduled Monumen UA Unitary Authority WHS World Heritage Site Conservation Area Listed Building Local Planning Authority National Park Registered Park and Garden Scheduled Monument

SITE NAME:	One of a number of cairns with cists south of Shav	ercombe Brook, Sh	haugh Prior, South Hams
DESIGNATION:	Scheduled Monument	LIST ENTRY NUMBER:	1012214
CONDITION:	Generally satisfactory but with significant localised problems	TREND:	Declining
PRINCIPAL VULNERABILITY:	Plant growth	NEW ENTRY?:	No
OWNER TYPE:	Charity (heritage)	CONTACT:	Andy Crabb 01626 832093
SITE NAME:	One of three stone hut circles 500 metres SSE of L	egis Tor, Shaugh P.	rior, South Hams
DESIGNATION:	Scheduled Monument	LIST ENTRY NUMBER:	1012631
CONDITION:	Generally satisfactory but with significant localised problems	TREND:	Declining
PRINCIPAL VULNERABILITY:	Plant growth	NEW ENTRY?:	No
OWNER TYPE:	Charity (heritage)	CONTACT:	Andy Crabb 01626 832093
SITE NAME:	Pillow mound 100 metres south east of Great Troy Shaugh Prior, South Hams	wlesworthy Tor, fo	rming part of Trowlesworthy Warren,
DESIGNATION:	Scheduled Monument	LIST ENTRY NUMBER:	1014666
CONDITION:	Generally satisfactory but with significant localised problems	TREND:	Declining
PRINCIPAL VULNERABILITY:	Plant growth	NEW ENTRY?:	No
OWNER TYPE:	Mixed, multiple owners	CONTACT:	Andy Crabb 01626 832093
SITE NAME:	Pillow mound 160 metres south west of Great Trowlesworthy Tor, forming part of Trowlesworthy War Shaugh Prior, South Hams		
DESIGNATION:	Scheduled Monument	LIST ENTRY NUMBER:	1014665
CONDITION:	Generally unsatisfactory with major localised problems	TREND:	Declining
PRINCIPAL VULNERABILITY:	Plant growth	NEW ENTRY?:	No
OWNER TYPE:	Mixed, multiple owners	CONTACT:	Andy Crabb 01626 832093
SITE NAME:	Pillow mound 270 metres south east of Ditsworth Prior, South Hams	y Warren House fo	orming part of Hentor Warren, Shaugh
DESIGNATION:	Scheduled Monument	LIST ENTRY NUMBER:	1014477
CONDITION:	Generally unsatisfactory with major localised problems	TREND:	Declining
PRINCIPAL VULNERABILITY:	Plant growth	NEW ENTRY?:	No
OWNER TYPE:	Commercial company	CONTACT:	Andy Crabb 01626 832093
SITE NAME:	Pillow mound 610 metres SSW of Ditsworthy War Prior, South Hams	rren House forming	g part of Willings Walls Warren, Shaug
DESIGNATION:	Scheduled Monument	LIST ENTRY NUMBER:	1014469
CONDITION:	Generally unsatisfactory with major localised problems	TREND:	Declining
PRINCIPAL VULNERABILITY:	Plant growth	NEW ENTRY?:	No
OWNER TYPE:	Mixed, multiple owners	CONTACT:	Andy Crabb 01626 832093
SITE NAME:	Pillow mound 620 metres ESE of Legis Tor forming	g part of Willings W	/alls Warren, Shaugh Prior, South Harr
DESIGNATION:	Scheduled Monument	LIST ENTRY NUMBER:	1014457
CONDITION:	Generally satisfactory but with significant localised problems	TREND:	Declining
PRINCIPAL VULNERABILITY:	Plant growth	NEW ENTRY?:	No
OWNER TYPE:	Commercial company	CONTACT:	Andy Crabb 01626 832093

### PRIORITY CATEGORIES

#### Immediate risk of further rapid deterioration or loss of fabric; no А

B Immediate risk of further rapid deterioration or loss of fabric; solution agreed.
 C Slow decay; no solution agreed.

D Slow decay; solution agreed but F not yet implemented.
 E Under repair or in fair to good repair, but no user identified; or under threat of vacancy with no obvious new user (applicable only to buildings capable of beneficial use)

use).

Repair scheme in progress and (where applicable) end use or user identified; or functionally redundant buildings with new use agreed but not yet implemented.

NOTE Last year's priority category is shown in brackets (otherwise, New Entry is noted).

### ABBREVIATIONS

CA Conservation Area LB Listed Building LPA Local Planning Authon NP National Park RPG Registered Park and 0 SM Scheduled Monumen UA Unitary Authority WHS World Heritage Site

- Conservation Area Listed Building Local Planning Authority National Park Registered Park and Garden Scheduled Monument

SITE NAME:	Pillow mound 790 metres NNE of Blackaton Cros South Hams	ss, forming part of T	rowlesworthy Warren, Shaugh Prior
DESIGNATION:	Scheduled Monument	LIST ENTRY NUMBER:	1014662
CONDITION:	Generally unsatisfactory with major localised problems	TREND:	Declining
PRINCIPAL VULNERABILITY:	Plant growth	NEW ENTRY?:	No
OWNER TYPE:	Mixed, multiple owners	CONTACT:	Andy Crabb 01626 832093
SITE NAME:	Pillow mound 860 metres NNW of Blackaton Cro South Hams	oss, forming part of	Trowlesworthy Warren, Shaugh Pric
DESIGNATION:	Scheduled Monument	LIST ENTRY NUMBER:	1014664
CONDITION:	Generally unsatisfactory with major localised problems	TREND:	Declining
PRINCIPAL VULNERABILITY:	Plant growth	NEW ENTRY?:	No
OWNER TYPE:	Mixed, multiple owners	CONTACT:	Andy Crabb 01626 832093
SITE NAME:	Prehistoric and historic archaeological landscape a	at Trowlesworthy V	Varren, Shaugh Prior, South Hams
DESIGNATION:	Scheduled Monument	LIST ENTRY NUMBER:	1020323
CONDITION:	Generally satisfactory but with minor localised problems	TREND:	Declining
PRINCIPAL VULNERABILITY:	Plant growth	NEW ENTRY?:	No
OWNER TYPE:	Charity (heritage)	CONTACT:	Andy Crabb 01626 832093
SITE NAME:	Pillow mound 860 metres SSE of Trowlesworthy Shaugh Prior, South Hams	Warren House, forr	ning part of Trowlesworthy Warren,
DESIGNATION:	Scheduled Monument	LIST ENTRY NUMBER:	1014616
CONDITION:	Generally unsatisfactory with major localised problems	TREND:	Declining
PRINCIPAL VULNERABILITY:	Plant growth	NEW ENTRY?:	No
OWNER TYPE:	Mixed, multiple owners	CONTACT:	Andy Crabb 01626 832093
SITE NAME:	Pound and hut circles north of Hawk's Tor, Shaug	gh Prior, South Ham	s
DESIGNATION:	Scheduled Monument	LIST ENTRY NUMBER:	1002516
CONDITION:	Generally unsatisfactory with major localised problems	TREND:	Declining
PRINCIPAL VULNERABILITY:	Plant growth	NEW ENTRY?:	No
OWNER TYPE:	Private	CONTACT:	Andy Crabb 01626 832093
SITE NAME:	Rectangular building 420 metres north west of He Prior, South Hams	en Tor, forming an c	outlying part of Hentor Farm, Shaugh
DESIGNATION:	Scheduled Monument	LIST ENTRY NUMBER:	1020011
CONDITION:	Generally satisfactory but with significant localised problems	TREND:	Declining
PRINCIPAL VULNERABILITY:	Plant growth	NEW ENTRY?:	No
OWNER TYPE:	Mixed, multiple owners	CONTACT:	Andy Crabb 01626 832093
ITE NAME:	Stone hut circle north east of Hentor Brook, Sha	ugh Prior, South Har	ns
DESIGNATION:	Scheduled Monument	LIST ENTRY NUMBER:	1012175
CONDITION:	Generally satisfactory but with significant localised problems	TREND:	Declining
PRINCIPAL VULNERABILITY:	Plant growth	NEW ENTRY?:	No
OWNER TYPE:	Charity (heritage)	CONTACT:	Andy Crabb 01626 832093

#### PRIORITY CATEGORIES

#### Immediate risk of further rapid deterioration or loss of fabric; no А

B Immediate risk of further rapid deterioration or loss of fabric; solution agreed.
 C Slow decay; no solution agreed.

D Slow decay; solution agreed but F not yet implemented.
 E Under repair or in fair to good repair, but no user identified; or under threat of vacancy with no obvious new user (applicable only to buildings capable of beneficial use)

use).

Repair scheme in progress and (where applicable) end use or user identified; or functionally redundant buildings with new use agreed but not yet implemented.

NOTE Last year's priority category is shown in brackets (otherwise, New Entry is noted).

- CA Conservation Area LB Listed Building LPA Local Planning Authon NP National Park RPG Registered Park and 0 SM Scheduled Monumen UA Unitary Authority WHS World Heritage Site
  - Conservation Area Listed Building Local Planning Authority National Park Registered Park and Garden Scheduled Monument

HERITAGE AT RISK 2022 / SOU	JTH WEST / DARTMOOR (NP)				
SITE NAME:	Stone hut circle north of Hentor Brook, Shaugh Pr	rior, South Hams			
DESIGNATION:	Scheduled Monument	LIST ENTRY NUMBER:	1012083		
CONDITION:	Generally satisfactory but with significant localised problems	TREND:	Declining		
PRINCIPAL VULNERABILITY:	Plant growth	NEW ENTRY?:	No		
OWNER TYPE:	Charity (heritage)	CONTACT:	Andy Crabb 01626 832093		
SITE NAME:	Three pillow mounds and a linear gully 200 metres north of Great Trowlesworthy Tor forming part of Trowlesworthy Warren, Shaugh Prior, South Hams				
DESIGNATION:	Scheduled Monument	LIST ENTRY NUMBER:	1014481		
CONDITION:	Generally satisfactory but with significant localised problems	TREND:	Declining		
PRINCIPAL VULNERABILITY:	Plant growth	NEW ENTRY ?:	No		
OWNER TYPE:	Mixed, multiple owners	CONTACT:	Andy Crabb 01626 832093		
SITE NAME:	Two pillow mounds and a small area of tin streamy forming part of Willings Walls Warren, Shaugh Pri		outh west of Ditsworthy Warren Hous		
DESIGNATION:	Scheduled Monument	LIST ENTRY NUMBER:	1014467		
CONDITION:	Generally satisfactory but with significant localised problems	TREND:	Declining		
PRINCIPAL VULNERABILITY:	Plant growth	NEW ENTRY?:	No		
OWNER TYPE:	Commercial company	CONTACT:	Andy Crabb 01626 832093		
SITE NAME:	Vermin trap 510 metres WSW of Great Trowlesw Prior, South Hams	vorthy Tor forming	part of Trowlesworthy Warren, Shaug		
DESIGNATION:	Scheduled Monument	LIST ENTRY NUMBER:	1014465		
CONDITION:	Generally unsatisfactory with major localised problems	TREND:	Declining		
PRINCIPAL VULNERABILITY:	Bracken	NEW ENTRY?:	No		
OWNER TYPE:	Mixed, multiple owners	CONTACT:	Andy Crabb 01626 832093		
SITE NAME:	Two pillow mounds and a small area of tin stream forming part of Trowlesworthy Warren, Shaugh Pi		70 metres north of Blackaton Cross,		
DESIGNATION:	Scheduled Monument	LIST ENTRY NUMBER:	1014663		
CONDITION:	Generally satisfactory but with significant localised problems	TREND:	Declining		
PRINCIPAL VULNERABILITY:	Plant growth	NEW ENTRY?:	No		
OWNER TYPE:	Mixed, multiple owners	CONTACT:	Andy Crabb 01626 832093		
SITE NAME:	Vermin trap 520 metres SSW of Trowlesworthy V Shaugh Prior, South Hams	Varren House form	ing part of Trowlesworthy Warren,		
DESIGNATION:	Scheduled Monument	LIST ENTRY NUMBER:	1014466		
CONDITION:	Generally satisfactory but with significant localised problems	TREND:	Declining		
PRINCIPAL VULNERABILITY:	Plant growth	NEW ENTRY ?:	No		
OWNER TYPE:	Mixed, multiple owners	CONTACT:	Andy Crabb 01626 832093		

### PRIORITY CATEGORIES

#### Immediate risk of further rapid deterioration or loss of fabric; no А

- B Immediate risk of further rapid deterioration or loss of fabric; solution agreed.
   C Slow decay; no solution agreed.

use).

D Slow decay; solution agreed but F not yet implemented.
 E Under repair or in fair to good repair, but no user identified; or under threat of vacancy with no obvious new user (applicable only to buildings capable of beneficial use)

Repair scheme in progress and (where applicable) end use or user identified; or functionally redundant buildings with new use agreed but not yet implemented.

NOTE Last year's priority category is shown in brackets (otherwise, New Entry is noted).

- CA Conservation Area LB Listed Building LPA Local Planning Authon NP National Park RPG Registered Park and 0 SM Scheduled Monumen UA Unitary Authority WHS World Heritage Site Conservation Area Listed Building Local Planning Authority National Park Registered Park and Garden Scheduled Monument

SITE NAME:	Vermin trap 350 metres south west of Great Trov Shaugh Prior, South Hams		
DESIGNATION:	Scheduled Monument	LIST ENTRY NUMBER:	1014475
CONDITION:	Generally unsatisfactory with major localised problems	TREND:	Declining
PRINCIPAL VULNERABILITY:	Plant growth	NEW ENTRY?:	No
OWNER TYPE:	Mixed, multiple owners	CONTACT:	Andy Crabb 01626 832093
SITE NAME:	Vermin trap 800 metres south east of Trowleswor Warren, Shaugh Prior, South Hams	thy Warren House	e forming part of Trowlesworthy
DESIGNATION:	Scheduled Monument	LIST ENTRY NUMBER:	1014464
CONDITION:	Generally unsatisfactory with major localised problems	TREND:	Declining
PRINCIPAL VULNERABILITY:	Plant growth	NEW ENTRY?:	No
OWNER TYPE:	Mixed, multiple owners	CONTACT:	Andy Crabb 01626 832093
ITE NAME:	Cist with a retaining kerb north west of Corringdo	on Ball, South Brent	, South Hams
DESIGNATION:	Scheduled Monument	LIST ENTRY NUMBER:	1010180
CONDITION:	Generally satisfactory but with significant localised problems	TREND:	Declining
PRINCIPAL VULNERABILITY:	Plant growth	NEW ENTRY?:	No
OWNER TYPE:	Private	CONTACT:	Andy Crabb 01626 832093
SITE NAME:	Enclosure and hut circle north of Old Hill, South B	rent, South Hams	
DESIGNATION:	Scheduled Monument	LIST ENTRY NUMBER:	1003200
CONDITION:	Generally unsatisfactory with major localised problems	TREND:	Stable
PRINCIPAL VULNERABILITY:	Plant growth	NEW ENTRY ?:	No
OWNER TYPE:	Utility	CONTACT:	Andy Crabb 01626 832093
SITE NAME:	Enclosure south east of Dockwell Hole, South Bre	nt, South Hams	
DESIGNATION:	Scheduled Monument	LIST ENTRY NUMBER:	1002665
CONDITION:	Generally unsatisfactory with major localised problems	TREND:	Declining
PRINCIPAL VULNERABILITY:	Plant growth	NEW ENTRY?:	No
OWNER TYPE:	Private	CONTACT:	Andy Crabb 01626 832093
SITE NAME:	Enclosure with hut circles and rectangular pens, so	outh of Bala Brook,	South Brent, South Hams
DESIGNATION:	Scheduled Monument	LIST ENTRY NUMBER:	1012775
CONDITION:	Generally unsatisfactory with major localised problems	TREND:	Declining
PRINCIPAL VULNERABILITY:	Plant growth	NEW ENTRY?:	No
OWNER TYPE:	Mixed, multiple owners	CONTACT:	Andy Crabb 01626 832093
SITE NAME:	Enclosure with hut circles north of Bala Brook inta	ke, South Brent, So	outh Hams
DESIGNATION:	Scheduled Monument	LIST ENTRY NUMBER:	1012776
CONDITION:	Generally unsatisfactory with major localised problems	TREND:	Declining
PRINCIPAL VULNERABILITY:	Plant growth	NEW ENTRY?:	No
OWNER TYPE:	Mixed, multiple owners	CONTACT:	Andy Crabb 01626 832093
			,

### PRIORITY CATEGORIES

# А

B Immediate risk of further rapid deterioration or loss of fabric; solution agreed.
 C Slow decay; no solution agreed.

 Immediate risk of further rapid deterioration or loss of fabric; no solution agreed.
 D
 Slow decay; solution agreed but not yet implemented.
 F

 Immediate risk of further rapid deterioration or loss of fabric; solution agreed but not yet implemented.
 D
 Slow decay; solution agreed but to yet implemented.
 F

 Slow decay; solution agreed but deterioration or loss of fabric; solution agreed but not yet implemented.
 D
 Slow decay; solution agreed but repair, but no user identified; or obvious new user (applicable only to buildings capable of beneficial user)

 use).

Repair scheme in progress and (where applicable) end use or user identified; or functionally redundant buildings with new use agreed but not yet implemented.

NOTE Last year's priority category is shown in brackets (otherwise, New Entry is noted).

- CA Conservation Area LB Listed Building LPA Local Planning Authon NP National Park RPG Registered Park and 0 SM Scheduled Monumen UA Unitary Authority WHS World Heritage Site Conservation Area Listed Building Local Planning Authority National Park Registered Park and Garden Scheduled Monument

SITE NAME:	Enclosure with hut circles north of Bala Brook inta	ke, South Brent, So	outh Hams		
DESIGNATION:	Scheduled Monument	LIST ENTRY NUMBER:	1012783		
CONDITION:	Generally satisfactory but with significant localised problems	TREND:	Declining		
PRINCIPAL VULNERABILITY:	Plant growth	NEW ENTRY ?:	No		
OWNER TYPE:	Private, multiple owners	CONTACT:	Andy Crabb 01626 832093		
SITE NAME:	Enclosures and hut circles at Petre's Pits Bottom, South Brent, South Hams				
DESIGNATION:	Scheduled Monument	LIST ENTRY NUMBER:	1004557		
CONDITION:	Generally satisfactory but with significant localised problems	TREND:	Declining		
PRINCIPAL VULNERABILITY:	Plant growth	NEW ENTRY?:	No		
OWNER TYPE:	Mixed, multiple owners	CONTACT:	Andy Crabb 01626 832093		
SITE NAME:	Hut circle and fields, Bishop's Mead, South Brent, S	outh Hams			
DESIGNATION:	Scheduled Monument	LIST ENTRY NUMBER:	1002537		
CONDITION:	Generally satisfactory but with significant localised problems	TREND:	Declining		
PRINCIPAL VULNERABILITY:	Plant growth	NEW ENTRY ?:	No		
OWNER TYPE:	Utility	CONTACT:	Andy Crabb 01626 832093		
SITE NAME:	Hut enclosure north of Old Hill, South Brent, Sout	h Hams			
DESIGNATION:	Scheduled Monument	LIST ENTRY NUMBER:	1002664		
CONDITION:	Generally satisfactory but with significant localised problems	TREND:	Declining		
PRINCIPAL VULNERABILITY:	Plant growth	NEW ENTRY ?:	No		
OWNER TYPE:	Mixed, multiple owners	CONTACT:	Andy Crabb 01626 832093		
SITE NAME:	One of several stone hut circles north of Corringd	on Ball, South Brer	nt, South Hams		
DESIGNATION:	Scheduled Monument	LIST ENTRY NUMBER:	1010202		
CONDITION:	Generally satisfactory but with significant localised problems	TREND:	Declining		
PRINCIPAL VULNERABILITY:	Plant growth	NEW ENTRY ?:	No		
OWNER TYPE:	Private	CONTACT:	Andy Crabb 01626 832093		
SITE NAME:	Rider's Rings (The Rings), South Brent, South Ham	S			
DESIGNATION:	Scheduled Monument	LIST ENTRY NUMBER:	1002502		
CONDITION:	Generally satisfactory but with minor localised problems	TREND:	Declining		
PRINCIPAL VULNERABILITY:	Bracken	NEW ENTRY?:	No		
OWNER TYPE:	Utility	CONTACT:	Andy Crabb 01626 832093		
SITE NAME:	Three enclosed hut groups, Black Tor, Shipley Brid	ge, South Brent, Sc	outh Hams		
DESIGNATION:	Scheduled Monument	LIST ENTRY NUMBER:	1002505		
CONDITION:	Generally satisfactory but with significant localised problems	TREND:	Declining		
PRINCIPAL VULNERABILITY:	Plant growth	NEW ENTRY?:	No		
OWNER TYPE:	Utility	CONTACT:	Andy Crabb 01626 832093		

### PRIORITY CATEGORIES

#### Immediate risk of further rapid deterioration or loss of fabric; no А

- B Immediate risk of further rapid deterioration or loss of fabric; solution agreed.
   C Slow decay; no solution agreed.

 D Slow decay; solution agreed but F not yet implemented.
 E Under repair or in fair to good repair, but no user identified; or under threat of vacancy with no obvious new user (applicable only to buildings capable of beneficial use) use).

Repair scheme in progress and (where applicable) end use or user identified; or functionally redundant buildings with new use agreed but not yet implemented.

NOTE Last year's priority category is shown in brackets (otherwise, New Entry is noted).

- CA Conservation Area LB Listed Building LPA Local Planning Authon NP National Park RPG Registered Park and 0 SM Scheduled Monumen UA Unitary Authority WHS World Heritage Site
  - Conservation Area Listed Building Local Planning Authority National Park Registered Park and Garden Scheduled Monument

SITE NAME:	Two conjoined huts between two enclosures north of Bala Brook intake, South Brent, South Hams		
DESIGNATION:	Scheduled Monument	LIST ENTRY NUMBER:	1012778
CONDITION:	Generally unsatisfactory with major localised problems	TREND:	Declining
PRINCIPAL VULNERABILITY:	Plant growth	NEW ENTRY?:	No
OWNER TYPE:	Private, multiple owners	CONTACT:	Andy Crabb 01626 832093
SITE NAME:	Two hut circles on the right bank of Red Brook,	South Brent, South H	łams
DESIGNATION:	Scheduled Monument	LIST ENTRY NUMBER:	1013035
CONDITION:	Generally unsatisfactory with major localised problems	TREND:	Declining
PRINCIPAL VULNERABILITY:	Plant growth	NEW ENTRY?:	No
OWNER TYPE:	Private, multiple owners	CONTACT:	Andy Crabb 01626 832093
SITE NAME:	Enclosure with hut circles north of Scad Brook, I	Jgborough, South Ha	ims
DESIGNATION:	Scheduled Monument	LIST ENTRY NUMBER:	1012485
CONDITION:	Generally unsatisfactory with major localised problems	TREND:	Declining
PRINCIPAL VULNERABILITY:	Plant growth	NEW ENTRY?:	No
OWNER TYPE:	Private, multiple owners	CONTACT:	Andy Crabb 01626 832093
SITE NAME:	Hembury Castle, West Buckfastleigh, South Ham	s	
DESIGNATION:	Scheduled Monument	LIST ENTRY NUMBER:	1003859
CONDITION:	Generally satisfactory but with minor localised problems	TREND:	Stable
PRINCIPAL VULNERABILITY:	Plant growth	NEW ENTRY?:	No
OWNER TYPE:	Charity (heritage)	CONTACT:	Andy Crabb 01626 832093
SITE NAME:	Medieval strip field system, tinworks, part of a pr Down, Manaton, Teignbridge	ehistoric settlement,	a cairn and reave on Challacombe
DESIGNATION:	Scheduled Monument	LIST ENTRY NUMBER:	1021393
CONDITION:	Generally satisfactory but with minor localised problems	TREND:	Declining
PRINCIPAL VULNERABILITY:	Bracken	NEW ENTRY?:	No
OWNER TYPE:	Crown	CONTACT:	Andy Crabb 01626 832093
SITE NAME:	Cist on Whitehorse Hill, 910 metres south east	of Taw Head, Dartmo	oor Forest, West Devon
DESIGNATION:	Scheduled Monument	LIST ENTRY NUMBER:	1020871
CONDITION:	Extensive significant problems	TREND:	Improving
PRINCIPAL VULNERABILITY:	Natural erosion - extensive	NEW ENTRY?:	No
OWNER TYPE:	Crown	CONTACT:	Andy Crabb 01626 832093
SITE NAME:	One of a number of cairns at Black Pool, Ugborc	ugh, South Hams	
DESIGNATION:	Scheduled Monument	LIST ENTRY NUMBER:	1012232
CONDITION:	Generally unsatisfactory with major localised problems	TREND:	Declining
PRINCIPAL VULNERABILITY:	Plant growth	NEW ENTRY?:	No
OWNER TYPE:	Private, multiple owners	CONTACT:	Andy Crabb 01626 832093

### PRIORITY CATEGORIES

# А

- B Immediate risk of further rapid deterioration or loss of fabric; solution agreed.
   C Slow decay; no solution agreed.

 Immediate risk of further rapid deterioration or loss of fabric; no solution agreed.
 D
 Slow decay; solution agreed but not yet implemented.
 F

 Immediate risk of further rapid deterioration or loss of fabric; solution agreed but not yet implemented.
 D
 Slow decay; solution agreed but not yet implemented.
 F

 Slow decay; solution agreed but deterioration or loss of fabric; solution agreed but not yet implemented.
 D
 Slow decay; solution agreed but under repair or in fair to good repair, but no user identified; or obvious new user (applicable only to buildings capable of beneficial user)

 use).

Repair scheme in progress and (where applicable) end use or user identified; or functionally redundant buildings with new use agreed but not yet implemented.

NOTE Last year's priority category is shown in brackets (otherwise, New Entry is noted).

- CA Conservation Area LB Listed Building LPA Local Planning Authon NP National Park RPG Registered Park and 0 SM Scheduled Monumen UA Unitary Authority WHS World Heritage Site
  - Conservation Area Listed Building Local Planning Authority National Park Registered Park and Garden Scheduled Monument

SITE NAME:	One of a number of cairns at Black Pool, Ugborou	gh, South Hams	
DESIGNATION:	Scheduled Monument	LIST ENTRY NUMBER:	1012285
CONDITION:	Generally unsatisfactory with major localised problems	TREND:	Declining
PRINCIPAL VULNERABILITY:	Plant growth	NEW ENTRY?:	No
OWNER TYPE:	Private, multiple owners	CONTACT:	Andy Crabb 01626 832093
SITE NAME:	Stone alignment and cairn south east of Western B	Beacon, Ugborough,	, South Hams
DESIGNATION:	Scheduled Monument	LIST ENTRY NUMBER:	1017604
CONDITION:	Generally satisfactory but with significant localised problems	TREND:	Declining
PRINCIPAL VULNERABILITY:	Plant growth	NEW ENTRY?:	No
OWNER TYPE:	Private, multiple owners	CONTACT:	Andy Crabb 01626 832093
SITE NAME:	Cairn 240 metres north of Crownley Parks, Ilsingto	on, Teignbridge	
DESIGNATION:	Scheduled Monument	LIST ENTRY NUMBER:	1019588
CONDITION:	Generally satisfactory but with significant localised problems	TREND:	Declining
PRINCIPAL VULNERABILITY:	Scrub/tree growth	NEW ENTRY?:	No
OWNER TYPE:	Other not for profit group	CONTACT:	Andy Crabb 01626 832093
SITE NAME:	The North Teign coaxial field system (western part) and associated later remains at Shovel Down, Stonetc Hill and Long Ridge, Gidleigh / Chagford / Dartmoor Forest, West Devon		
DESIGNATION:	Scheduled Monument	LIST ENTRY NUMBER:	1017874
CONDITION:	Generally satisfactory but with significant localised problems	TREND:	Declining
PRINCIPAL VULNERABILITY:	Stock erosion - extensive	NEW ENTRY?:	Yes
OWNER TYPE:	Crown	CONTACT:	Andy Crabb 01626 832093
SITE NAME:	Settlement on Smallacombe Rocks, Ilsington, Teign	bridge	
DESIGNATION:	Scheduled Monument	LIST ENTRY NUMBER:	1002531
CONDITION:	Generally satisfactory but with significant localised problems	TREND:	Declining
PRINCIPAL VULNERABILITY:	Plant growth	NEW ENTRY?:	No
OWNER TYPE:	Mixed, multiple owners	CONTACT:	Andy Crabb 01626 832093
SITE NAME:	Settlement west of Holwell Tor, Ilsington, Teignbri	idge	
DESIGNATION:	Scheduled Monument	LIST ENTRY NUMBER:	1002529
CONDITION:	Generally unsatisfactory with major localised problems	TREND:	Declining
PRINCIPAL VULNERABILITY:	Plant growth	NEW ENTRY?:	No
OWNER TYPE:	Local authority	CONTACT:	Andy Crabb 01626 832093
SITE NAME:	Prehistoric and medieval settlements and their field	d systems at Hound	Tor, Manaton, Teignbridge
DESIGNATION:	Scheduled Monument	LIST ENTRY NUMBER:	1016255
CONDITION:	Generally satisfactory but with significant localised problems	TREND:	Declining
PRINCIPAL VULNERABILITY:	Visitor erosion - extensive	NEW ENTRY?:	No
OWNER TYPE:	Private	CONTACT:	Andy Crabb 01626 832093

#### PRIORITY CATEGORIES

#### Immediate risk of further rapid deterioration or loss of fabric; no А

- B Immediate risk of further rapid deterioration or loss of fabric; solution agreed.
   C Slow decay; no solution agreed.

 D Slow decay; solution agreed but F not yet implemented.
 E Under repair or in fair to good repair, but no user identified; or under threat of vacancy with no obvious new user (applicable only to buildings capable of beneficial use) use).

Repair scheme in progress and (where applicable) end use or user identified; or functionally redundant buildings with new use agreed but not yet implemented.

NOTE Last year's priority category is shown in brackets (otherwise, New Entry is noted).

- CA Conservation Area LB Listed Building LPA Local Planning Authon NP National Park RPG Registered Park and 0 SM Scheduled Monumen UA Unitary Authority WHS World Heritage Site Conservation Area Listed Building Local Planning Authority National Park Registered Park and Garden Scheduled Monument

SITE NAME:	Medieval strip fields, tinworks, prehistoric settleme Down, Manaton, Teignbridge	ents, and a cairn on	the lower western slopes of Hamel
DESIGNATION:	Scheduled Monument	LIST ENTRY NUMBER:	1021394
CONDITION:	Generally satisfactory but with minor localised problems	TREND:	Improving
PRINCIPAL VULNERABILITY:	Plant growth	NEW ENTRY ?:	No
OWNER TYPE:	Crown	CONTACT:	Andy Crabb 01626 832093
SITE NAME:	Enclosure south west of Hingston Rocks, Moreton	hampstead, Teignb	ridge
DESIGNATION:	Scheduled Monument	LIST ENTRY NUMBER:	1002496
CONDITION:	Generally unsatisfactory with major localised problems	TREND:	Declining
PRINCIPAL VULNERABILITY:	Scrub/tree growth	NEW ENTRY?:	No
OWNER TYPE:	Private, multiple owners	CONTACT:	Andy Crabb 01626 832093
SITE NAME:	Hut circles on Hedge Down, Widecombe in the Moor, Teignbridge		
DESIGNATION:	Scheduled Monument	LIST ENTRY NUMBER:	1002620
CONDITION:	Generally unsatisfactory with major localised problems	TREND:	Declining
PRINCIPAL VULNERABILITY:	Plant growth	NEW ENTRY?:	No
OWNER TYPE:	Private	CONTACT:	Andy Crabb 01626 832093
SITE NAME:	Two cairns on Cator Common, Widecombe in the	e Moor, Teignbridg	e
DESIGNATION:	Scheduled Monument	LIST ENTRY NUMBER:	1003297
CONDITION:	Generally satisfactory but with significant localised problems	TREND:	Declining
PRINCIPAL VULNERABILITY:	Plant growth	NEW ENTRY?:	No
OWNER TYPE:	Private, multiple owners	CONTACT:	Andy Crabb 01626 832093
SITE NAME:	Camp south east of Okehampton, Okehampton H	amlets, West Devo	'n
DESIGNATION:	Scheduled Monument	LIST ENTRY NUMBER:	1003873
CONDITION:	Generally satisfactory but with significant localised problems	TREND:	Declining
PRINCIPAL VULNERABILITY:	Bracken	NEW ENTRY?:	No
OWNER TYPE:	Private	CONTACT:	Andy Crabb 01626 832093
SITE NAME:	Deserted medieval site 400 metres west of Okeha	mpton camp, Okeł	ampton Hamlets, West Devon
DESIGNATION:	Scheduled Monument	LIST ENTRY NUMBER:	1002654
CONDITION:	Generally satisfactory but with significant localised problems	TREND:	Declining
PRINCIPAL VULNERABILITY:	Plant growth - General	NEW ENTRY?:	No
OWNER TYPE:	Private	CONTACT:	Andy Crabb 01626 832093
SITE NAME:	Deserted medieval site north of Okehampton cam	p, Okehampton Ha	mlets, West Devon
DESIGNATION:	Scheduled Monument	LIST ENTRY NUMBER:	1002630
CONDITION:	Generally satisfactory but with minor localised problems	TREND:	Stable
PRINCIPAL VULNERABILITY:	Vehicle damage/erosion - moderate	NEW ENTRY?:	No
OWNER TYPE:	Private	CONTACT:	Andy Crabb 01626 832093

#### PRIORITY CATEGORIES

#### Immediate risk of further rapid deterioration or loss of fabric; no А

- B Immediate risk of further rapid deterioration or loss of fabric; solution agreed.
   C Slow decay; no solution agreed.

 D Slow decay; solution agreed but F not yet implemented.
 E Under repair or in fair to good repair, but no user identified; or under threat of vacancy with no obvious new user (applicable only to buildings capable of beneficial use) use).

Repair scheme in progress and (where applicable) end use or user identified; or functionally redundant buildings with new use agreed but not yet implemented.

NOTE Last year's priority category is shown in brackets (otherwise, New Entry is noted).

- CA Conservation Area LB Listed Building LPA Local Planning Authon NP National Park RPG Registered Park and 0 SM Scheduled Monumen UA Unitary Authority WHS World Heritage Site Conservation Area Listed Building Local Planning Authority National Park Registered Park and Garden Scheduled Monument

SITE NAME:	Deserted medieval site north west of Okehamptor	n camp, Okehampto	on Hamlets, West Devon
DESIGNATION:	Scheduled Monument	LIST ENTRY NUMBER:	1004602
CONDITION:	Extensive significant problems	TREND:	Declining
PRINCIPAL VULNERABILITY:	Plant growth - General	NEW ENTRY?:	No
OWNER TYPE:	Private	CONTACT:	Andy Crabb 01626 832093
SITE NAME:	Round cairn on Standon Hill, Peter Tavy, West De	von	
DESIGNATION:	Scheduled Monument	LIST ENTRY NUMBER:	1016253
CONDITION:	Generally unsatisfactory with major localised problems	TREND:	Stable
PRINCIPAL VULNERABILITY:	Visitor erosion - extensive	NEW ENTRY?:	No
OWNER TYPE:	Government or agency	CONTACT:	Andy Crabb 01626 832093
SITE NAME:	A double stone hut circle and enclosure 280 metre	es south of Deadlak	e Foot, Dartmoor Forest, West Devo
DESIGNATION:	Scheduled Monument	LIST ENTRY NUMBER:	1011569
CONDITION:	Generally satisfactory but with significant localised problems	TREND:	Declining
PRINCIPAL VULNERABILITY:	Plant growth	NEW ENTRY?:	No
OWNER TYPE:	Crown	CONTACT:	Andy Crabb 01626 832093
SITE NAME:	Camp 325 yards (300 metres) south east of Arche	rton, Dartmoor Fo	rest, West Devon
DESIGNATION:	Scheduled Monument	LIST ENTRY NUMBER:	1002636
CONDITION:	Generally unsatisfactory with major localised problems	TREND:	Declining
PRINCIPAL VULNERABILITY:	Forestry	NEW ENTRY?:	No
OWNER TYPE:	Crown	CONTACT:	Andy Crabb 01626 832093
SITE NAME:	Coaxial fields, prehistoric settlement, two cairns an metres south east of Stannon Tor, Dartmoor Fore	nd a stone alignmen st, West Devon	t in Little Stannon Newtake, 900
DESIGNATION:	Scheduled Monument	LIST ENTRY NUMBER:	1021339
CONDITION:	Generally satisfactory but with significant localised problems	TREND:	Declining
PRINCIPAL VULNERABILITY:	Plant growth	NEW ENTRY?:	No
OWNER TYPE:	Crown	CONTACT:	Andy Crabb 01626 832093
SITE NAME:	Medieval settlement 470 metres east of Hartyland,	Dartmoor Forest,	West Devon
DESIGNATION:	Scheduled Monument	LIST ENTRY NUMBER:	1021338
CONDITION:	Generally satisfactory but with significant localised problems	TREND:	Stable
PRINCIPAL VULNERABILITY:	Plant growth	NEW ENTRY?:	No
OWNER TYPE:	Crown	CONTACT:	Andy Crabb 01626 832093
SITE NAME:	Prehistoric enclosed settlement 740 metres north	west of Hartland T	or, Dartmoor Forest, West Devon
DESIGNATION:	Scheduled Monument	LIST ENTRY NUMBER:	1021335
CONDITION:	Generally unsatisfactory with major localised problems	TREND:	Declining
PRINCIPAL VULNERABILITY:	Plant growth	NEW ENTRY?:	No
	<b>a</b>	CONTACT	
OWNER TYPE:	Crown	CONTACT:	Andy Crabb 01626 832093

PRIORITY CATEGORIES

#### Immediate risk of further rapid deterioration or loss of fabric; no А

- B Immediate risk of further rapid deterioration or loss of fabric; solution agreed.
   C Slow decay; no solution agreed.

 D Slow decay; solution agreed but F not yet implemented.
 E Under repair or in fair to good repair, but no user identified; or under threat of vacancy with no obvious new user (applicable only to buildings capable of beneficial use) use).

Repair scheme in progress and (where applicable) end use or user identified; or functionally redundant buildings with new use agreed but not yet implemented.

NOTE Last year's priority category is shown in brackets (otherwise, New Entry is noted).

- CA Conservation Area LB Listed Building LPA Local Planning Authon NP National Park RPG Registered Park and 0 SM Scheduled Monumen UA Unitary Authority WHS World Heritage Site

  - Conservation Area Listed Building Local Planning Authority National Park Registered Park and Garden Scheduled Monument

DECISIONScheduled MoximentUST DITRY MARGER1002601CONTROLSGenerally unsatisfactory with major localisedTrotoStableRINGERM VILLATION INFORMATIONRang growthMAVERIARINNoRINGERM VILLATION INFORMATIONCrownCrownScheduled MonumentInfoRINGERM VILLATION INFORMATIONScheduled MonumentInfoDecliningRINGERM VILLATION INFORMATIONContractionOther MarkingerNoRINGERM VILLATION INFORMATIONContractionOther MarkingerNoRINGERM VILLATION INFORMATION INFORMATIONContractionNoNoRINGERM VILLATION INFORMATION INFORMATIONContractionNoNoRINGERM VILLATION INFORMATIONContractionNoNoRINGERM VILLATION INFORMATIONContractionNoNoRINGERM VILLATIONContractionContractionNoRINGERM VILLATIONRINGERM VILLATIONNoNORINGERM VILLATIONContractionNoNoRINGERM VILLATIONScheduled MonumentContractionNoRINGERM VILLATIONScheduled MonumentScheduled MonumentScheduled MonumentScheduled MonumentScheduled MonumentNoRINGERM VILLATIONScheduled MonumentScheduled MonumentSc	SITE NAME:	Hut circle and field system north west of Saddle Bridge, Dartmoor Forest / Holne, West Devon				
problemia problemiaproblemia (Model)ModelModelRescard MatabekkelittPlant growthNoNoRescard MatabekkelittCrownModel Crabb 01626 832093Rescard MatabekkelittPresconbury Castel (hilfort), Drewsteignton, West Devon1003861DERIGNATION:Scheduled MonumentMST DITTY NUMBOR1003861DealmingGenerally satisfactory but with significant localised problemismemoryNoRescard MatabeartAnimal burrowing - moderateMMM HilforzNoRescard MatabeartPrivatecontract:Andy Crabb 01626 832093Rescard MatabeartPrivatecontract:NoRescard MatabeartGenerally satisfactory but with significant localised problemisgenerally castisfactory but with significant localised problemisgenerally castisfactory but with significant localised problemisgenerally castisfactory but with significant localised problemisNoRescard MataBeartGenerally satisfactory but with significant localised problemismoonGenerally castisfactory but with significant localised problemisNoRescard MataBeartStone hut circle 380 metres north west of North problemisNoDecliningRescard MataBeartStone hut circle 380 metres north west of North problemisNoDecliningRescard MataBeartStone hut circle 380 metres north west of North problemisNoDecliningRescard MataBeartStone hut circle 380 metres north west of North CresNoNoRescard MataBeartStone hut circle 380 met	DESIGNATION:	Scheduled Monument	LIST ENTRY NUMBER:	1002601		
SMNRATPPECrownCONTACT:Andy Crabb 01626 832093ITE MAY-C.Prestonbury Castle (hillfort), Drewsteignton, West Zeron100361SERIGNATIONScheduled MonumentIST DITY NUMBER100361SMNRATERAL VALVERABLITYAnimal burrowing - moderateNoNoMIRCRAL VALVERABLITYAnimal burrowing - moderateNoNoSMNRATIONPrivateCONTACT:NoNoSMNRATERAL VALVERABLITYAnimal burrowing - moderateNoNoSMNRATERAL VALVERABLITYAnimal burrowing - moderateNoNoSMNRATERAL VALVERABLITYAnimal burrowing - moderateIST HINKY NAMBERNoSMNRATERAL VALVERABLITYAnimal burrowing - moderateIST HINKY NAMBERNoSMNRATERAL VALVERABLITYAndre Crabb 01626 832093NoNoSMNRATERAL VALVERABLITYPart of a coaxial field system, prehistoric settlementsNoNoSOLIDONAL OLAVERABLITYPlant growthIST HINKY NAMBERNoNoSMNRATERAL VALVERABLITYPlant growthIST HINKY NAMBERNoNoSMNRATERALScheduled MonumentIST HINKY NAMBERNoNoSMNRATERAL VALVERABLITYPlant growthIST HINKY NAMBERNo<	CONDITION:		TREND:	Stable		
TRAME         Prestonbury Castle (hillfort), Drewsteignton, West Devortion           CEREMATION:         Scheduled Monument         LST EXTERNAMENCE         1003861           CEREMATION:         Scheduled Monument         LST EXTERNAMENCE         Declining           CEREMATION:         Animal burrowing - moderate         No         No           REMARK:         Animal burrowing - moderate         No         No           CEREMATION:         Animal burrowing - moderate         No         No           CEREMATION:         Scheduled Monument         LST EXTERNAMENCE         No           CEREMATION:         Scheduled Monument         LST EXTERNAMENCE         IOLIZIS           CEREMATION:         Scheduled Monument         LST EXTERNAMENCE         No           CEREMATION:         Scheduled Monument         LST EXTERNAMENCE         IOLIZIS           CEREMATION:         Stone hut circle 380 metres north west of NORTH Creaber, Gidleight, West Devon         IOLIZIS           CEREMATION:         Scone hut circle 380 metres north west of NORTH Creaber (Sidleight, West Devon         IOLIZIS           CEREMATION:         GEREMATION:         No         IOLIZIS           CEREMATION:         Scone hut circle 380 metres north west of NORTH Creaber (Sidleight VILLE 832093         IOLIZIS           CEREMATION: <td< td=""><td>PRINCIPAL VULNERABILITY:</td><td>Plant growth</td><td>NEW ENTRY?:</td><td>No</td></td<>	PRINCIPAL VULNERABILITY:	Plant growth	NEW ENTRY?:	No		
Scheduled Monument         USE PRIOR NUMBER         DOUBLE           CONDITION         Generally satisfactory but with significant localised problems         INERCE         Declining           SINCEAL VULNERABUTE:         Animal burrowing - moderate         NEW DATA:: New DATA::	OWNER TYPE:	Crown	CONTACT:	Andy Crabb 01626 832093		
Continuote         Generally statisfactory but with significant localised problems         THEND:         Deckning           MINICARL WURKKABUTY         Anina burrowing - moderate         NM         No           MINICARL WURKKABUTY         Private         CONTACT:         Andy Crabb 01626 832093           MINICARL WURKKABUTY         Private         CONTACT:         Andy Crabb 01626 832093           MINICARL WURKKABUTY         Private         UST ENTRY NUMBER         1021215           SCHOOLING         Generally satisfactory but with significant localised problems         MEMORY         No           SCHOOLING         Generally satisfactory but with significant localised problems         MEMORY         No           SCHOOLING         Private, multiple owners         CONTACT:         No           SCHOOLING         Scheduled Monument         UST ENTRY NUMBER         102120           SCHOOLING         Scheduled Monument         UST ENTRY NUMBER         102120           SCHOULING         Private         CONTACT:         Andy Crabb 01626 832093           MINICAL WURKKABUTY         Private         CONTACT:         Andy Crabb 01626 832093           MINICAL WURKKABUTY         Private         CONTACT:         Andy Crabb 01626 832093           MINICAL WURKKABUTY         Private         CONTACT:	ITE NAME:	Prestonbury Castle (hillfort), Drewsteignton, Wes	t Devon			
problems         problems         problems         problems         problems         problems         problems         problems         problems         No           MINICYAL WULKERABUTY:         Animal burrowing - moderate         New BNIKY:         Andy Crabb 01626 832093         Andy Crabb 01626 832093           MINICYAL WULKERABUTY:         Part of a coaxial field system, prehistoric settlements:         and cairns on Buttern Hill, Gidleigh, West Devon           Sestenation:         Scheduled Monument         ust DUTYPE NUMBER:         [021215           CONTACT:         Plant growth         NEW ENTRY:         No           Stone hut circle 380 metres north west of North Creaber, Gidleigh, West Devon         2001220           CONTACT:         Plant growth         UST ENTRY NUMBER:         1021220           CONTACT:         Plant growth         UST ENTRY NUMBER:         1021220           CONTACT:         Plant growth         UST ENTRY NUMBER:         1021220           CONTACT:         Plant growth         New ENTRY:         No           CONTACT:         Plant growth         NEW ENTRY:         No           Plant growth         NEW ENTRY:         No         201218           CONTACT:         Plant growth         UST ENTRY NUMBER:         1021218           CONTACT: <t< td=""><td>DESIGNATION:</td><td>Scheduled Monument</td><td>LIST ENTRY NUMBER:</td><td>1003861</td></t<>	DESIGNATION:	Scheduled Monument	LIST ENTRY NUMBER:	1003861		
DWMENTIFE         Private         CONTACT:         Andy Crabb 01626 832093           ATTE MAME         Part of a coaxial field system, prehistoric settlements and cairns on Burtern Hill, Gidleigh, West Devon           CENDEDAL         Declining         Declining           CENDEDAL         Generally satisfactory but with significant localised         TREMO         Declining           CENDEDAL         Private, multiple owners         CONTACT:         Andy Crabb 01626 832093           CENDEDAL         Stone hut circle 380 metres north west of North Creater, Gidleigh, West Devon         Declining           CENDEDAL         Stone hut circle 380 metres north west of North Creater, Gidleigh, West Devon         Declining           CENDEDAL         Stone hut circle 380 metres north west of North Creater, Gidleigh, West Devon         Declining           CENDEDAL         Generally satisfactory but with significant localised         TREMO         No           CENDEDAL         Private         CONTACT         Andy Crabb 01626 832093           SENCRAL VILLINERABULTY         Plant growth         No         Declining           CENDEDAL         CONTACT         Andy Crabb 01626 832093           CENDEDAL         Stone hut circles and an alignment of TENT NAME         IO21218           CENDEDAL         Stone hut circles and an alignment of ENTRY NAME         IO21218      <	CONDITION:		TREND:	Declining		
STREMME:         Part of a coaxial field system, prehistoric settlements and cairns on Buttern Hill, Gidleigh, West Devon           Scheduled Monument         LISTENTRY NUMBER         1021215           CONDITION         Generally satisfactory but with significant localised problems         TREND         Declining           RENOTED VULBERAUTY:         Plant growth         NO         NO           Stone hut circle 380 metres north west of North Creaber, Gidleigh, West Devon         Opering           Stone hut circle 380 metres north west of North Creaber, Gidleigh, West Devon         Opering           Stone hut circle 380 metres north west of North Creaber, Gidleigh, West Devon         Opering           Stone hut circle 380 metres north west of North Creaber, Gidleigh, West Devon         Opering           Stone hut circle 380 metres north west of NortACT:         No           Opering         Contract:         Nody Crabb 01626 832093           Stone hut circles and field system, 590 metres:         No           Store Hut circles and field system, 590 metres:         No           Declining         Declining           Store Hut circles and field system, 590 metres:         No           Declining         No           Store Hut circles and nalignment of users?         No           Declining         No           Store Hut circles and an alignment of users?	PRINCIPAL VULNERABILITY:	Animal burrowing - moderate	NEW ENTRY?:	No		
Designation         Scheduled Monument         UST ENTRY NUMBER         1021215           conduminon         Generally satisfactory but with significant localised problems         meno:         Declining           SWINGPAL VULNERVAUUTY:         Plant growth         NEW ENTRY:         No           OWNER TYPE:         Private, multiple owners         CONTACT:         Andy Crabb 01626 832093           SITE NAME:         Stone hut circle 380 metres north west of North Creater, Gidleigh, West Devon         Declining           Designation:         Scheduled Monument         ust ENTRY NUMBER:         1021220           CONDITION:         Generally satisfactory but with significant localised problems         TREND:         Declining           SWINGERLY VULNERVAUUL         Final growth         NEW ENTRY:         No           SWINGERLY VULNERVAUUL         Private         CONTACT:         Andy Crabb 01626 832093           ATTE NAME:         Two stone hut circles and field system, 590 metres         IO21218         IO21218           CONTACT:         Andy Crabb 01626 832093         TREND:         Declining           SUBSCIANTION:         Scheduled Monument         UST ENTRY NUMBER:         IO21218           CONTACT:         Plant growth         NEW ENTRY:         No           SUBMERITYP:         Plant growth         N	OWNER TYPE:	Private	CONTACT:	Andy Crabb 01626 832093		
CONDITIONGenerally statisfactory but with significant localised problemsTREND:DecliningRINGEREE VULNERABULTY:Plant growthNEW BITRY:NoRINGEREE VULNERABULTY:Private, multiple ownersCONTACT:Andy Crabb 01626 832093SERIGUATION:Scheduled MonumentLST ENTRY NUMBER:1021220Serie Ald y astificatory but with significant localised problemsIREND:DecliningSenie Ald y astificatory but with significant localised problemsIREND:NoSenie Ald y astificatory with major localised problemsIREND:ID2118Senie Ald y unsatisfactory with major localised problemsIREND:NoSenie Ald y unsatisfactory with major localised problemsIREND:NoSenie Ald y unsatisfactory but with significant localised problemsIREND:NoSenie Ald y unsatisfactory but with significant localised problemsIREND:NoSenie Ald Y astificancy but with significant localised problemsIREND:NoSenie Ald Y astificatory but with significant localised problemsIREND:NoSenie Ald MonumentLST ENTRY NUMBER:IO07648Senie Ald MonumentLST ENTRY NUMBER:IO06483		Part of a coaxial field system, prehistoric settlemer	nts and cairns on Bu	ittern Hill, Gidleigh, West Devon		
Construction         problems         Finance         Finance         Declining           RINACIPAL VULNERABULITY:         Plant growth         NEW ENTRY:         No           PRIMACIPAL VULNERABULITY:         Private, multiple owners         CONTACT:         Andy Crabb 01626 832093           PIER NAME:         Stone hut circle 380 metres north west of North Creaber, Gidleigh, West Devon         Declining           DEBIGNATION:         Scheduled Monument         LST ENTRY NUMBER:         1021220           CONTION:         Generally satisfactory but with significant localised problems         TREND:         Declining           SINCERNATION:         Private         CONTACT:         Andy Crabb 01626 832093           ATT: NAME:         Two stone hut circles and field system, 590 metres         No           ATT: NAME:         Two stone hut circles and field system, 590 metres         ID2118           CONTRON         Generally unsatisfactory with major localised problems         TREND:         Declining           SINCERNATION:         Scheduled Monument         LST ENTRY NUMBER:         No           SINCERNATION:         Scheduled Monument         LST ENTRY NUMBER:         No           SINCENALULIERERABULITY:         Plant growth         NEW ENTRY:         No           SINCENALULIERERABULITY:         Private         CO	DESIGNATION:	Scheduled Monument	LIST ENTRY NUMBER:	1021215		
WINNER TYPE:Private, multiple ownersCONTACT:Andy Crabb 01626 832093BERGMATION:Scheduled MonumentUST ENTRY NUMBER1021220CONDITION:Generally satisfactory but with significant localised problemsTREND:DecliningCONDITION:Generally satisfactory but with significant localised problemsTREND:NoCONDITION:Generally satisfactory but with significant localised problemsTREND:NoCONDITION:PrivateCONTACT:Andy Crabb 01626 832093STITE NAME:Two stone hut circles and field system, 590 metres south of Buttern, forming part of a coaxial field system Buttern Hill, Gidleigh, West DevonISTE INTRY NUMBER1021218BERIGNATION:Scheduled MonumentUST ENTRY NUMBER1021218CONDITION:Generally unsatisfactory with major localised problemsTREND:NoSTITE NAME:Enclosure, two stone hut circles and an alignment of upright stones T80West S01626 832093STITE NAME:Enclosure, two stone hut circles and an alignment of upright stones T80West S01626 832093STITE NAME:Enclosure, two stone hut circles and an alignment of upright stones T80DecliningSTITE NAME:Enclosure, two stone hut circles and an alignment of upright stones T80DecliningSTITE NAME:Enclosure, two stone hut circles and an alignment of upright stones T80DecliningSTITE NAME:Enclosure, two stone hut circles and an alignment of upright stones T80DecliningSTITE NAME:Enclosure, two stone hut circles and an alignment of upright stones T80Declining	CONDITION:		TREND:	Declining		
ATTE NAME:       Stone hut circle 380 metres north west of North Creaber, Gidleigh, West Devon         DeskGNATION:       Scheduled Monument       UST ENTRY NUMBER:       1021220         CONDITION:       Generally satisfactory but with significant localised problems;       TreeNo:       Declining         RINCARAL VULNERABILITY:       Plant growth       NEW ENTRY:       No         SYMEN ETYPE:       Private       CONTACT:       Andy Crabb 01626 832093         STRE NAME:       Buttern Hill, Gidleigh, West Devon       CONTACT:       Andy Crabb 01626 832093         STRE NAME:       Generally unsatisfactory with major localised problems       UST ENTRY NUMBER:       1021218         CONDITION:       Generally unsatisfactory with major localised problems       TreeNo:       Declining         CONDITION:       Generally unsatisfactory with major localised problems       No       No         SYMENCIPAL:       Private       CONTACT:       Andy Crabb 01626 832093         STRE NAME:       Beclosure, two stone hut circles and an alignment of urright stones 780       Wetters north west of Little Links         Stree NAME:       Enclosure, two stone hut circles and an alignment of urright stones 780       Wetters north west of Little Links         Stree NAME:       Generally satisfactory but with significant localised problems       TreeNo       Declining	PRINCIPAL VULNERABILITY:	Plant growth	NEW ENTRY?:	No		
DesiGNATION:         Scheduled Monument         LIST ENTRY NUMBER:         1021220           CONDITION:         Generally satisfactory but with significant localised problems         TREND:         Declining           RRINCIPAL VULNERABILITY:         Plant growth         NeW ENTRY:         No           OWNER TYPE:         Private         CONTACT:         Andy Crabb 01626 832093           SITE NAME:         Two stone hut circles and field system, 590 metres         Suttern Hill, Gidleigh, West Devon         INFEND:         Turn stone hut circles and field system, 590 metres         UST ENTRY NUMBER         1021218           CONDITION:         Scheduled Monument         UST ENTRY NUMBER         1021218         Declining           RRINCIPAL VULNERABILITY:         Plant growth         NEW ENTRY:         No         No           OWNER TYPE:         Private         CONTACT:         Andy Crabb 01626 832093         Stressen and s	OWNER TYPE:	Private, multiple owners	CONTACT:	Andy Crabb 01626 832093		
CONDITION:Generally satisfactory but with significant localised problemsTREND:DecliningRINCIPAL VULNERABILITY:Plant growthNeW ENTRY:NoDOWNER TYPE:PrivateCONTACT:Andy Crabb 01626 832093STEE NAME:Store on but circles and field system, 590 metres:Suttern Hill, Gidleigh, West DevonSuttern Hill, Gidleigh, West DevonSERGNATION:Scheduled MonumentUST ENTRY NUMBER:1021218CONDITION:Generally unsatisfactory with major localised problemsTREND:DecliningRINCIPAL VULNERABILITY:Plant growthNEW ENTRY:NoSTEE NAME:CONTACT:Andy Crabb 01626 832093Steeduled MonumentSTEE NAME:Contract:New ENTRY:NoSTEE NAME:Scheduled MonumentUST ENTRY NUMBER:1007648STEE NAME:Scheduled MonumentUST ENTRY NUMBER:1007648CONDITION:Generally satisfactory but with significant localised problemsNEW ENTRY:NoSTEE NAME:CrownCONTACT:Andy Crabb 01626 832093STEE NAME:Scheduled MonumentUST ENTRY NUMBER:1007648STEE NAME:CrownCONTACT:NoSTEE NAME:CrownContract:NoSTEE NAME:CrownContract:NoSTEE NAME:CrownList ENTRY NUMBER:1008638STEE NAME:Scheduled MonumentUST ENTRY NUMBER:1008638SCHEDING:Scheduled MonumentUST ENTRY NUMBER:1008638SCHEDING:Scheduled Mon	SITE NAME:	Stone hut circle 380 metres north west of North (	Creaber, Gidleigh, V	West Devon		
RINCIPAL VOLNERABILITY:Plant growthNew ENTRY:NoRINCIPAL VOLNERABILITY:PrivateCONTACT:Andy Crabb 01626 832093arte NAME:Two stone hut circles and field system, 590 metres south of Buttern, Forming part of a coaxial field systempesignation:Scheduled MonumentLIST ENTRY NUMBER:1021218continton:Generally unsatisfactory with major localised problemsTREND:Decliningcontinton:Finate growthNEW ENTRY:Nocontinton:Generally unsatisfactory with major localised problemsTREND:Decliningcontinton:Finate growthNEW ENTRY:Nocontact:Plant growthNEW ENTRY:Noarte NAME:Enclosure, two stone hut circles and an alignment of upright stones 780 metres north west of Little Links Tor, West DevonID07648continton:Generally satisfactory but with significant localised problemsTREND:Decliningcontinton:Generally satisfactory but with significant localised problemsTREND:Decliningcontinton:Contact:Andy Crabb 01626 832093TREND:Decliningcontinton:Contact:Scheduled MonumentLIST ENTRY NUMBER:1007648continton:Contact:NoScheduled MonumentLIST ENTRY NUMBER:Nocontinton:Contact:Contact:NoScheduled MonumentLIST ENTRY NUMBER:Nocontinton:CrownContact:Contact:NoScheduled MonumentLIST ENTRY NUMBER:Nocontinton	DESIGNATION:	Scheduled Monument	LIST ENTRY NUMBER:	1021220		
DWNER TYPE:       Private       CONTACT:       Andy Crabb 01626 832093         SITE NAME:       Swo stone hut circles and field system, 590 metres subt of Buttern-Tining part of a coaxial field system         DEBIGNATION:       Scheduled Monument       UST ENTRY NUMBER:       1021218         CONDITION:       Generally unsatisfactory with major localised problems       INEW ENTRY:       No         RRINCIPAL VULNERABILIT:       Plant growth       NEW ENTRY:       No         OWNER TYPE:       Private       CONTACT:       Andy Crabb 01626 832093         SITE NAME:       Oscilosure, two stone hut circles and an alignment of a coaxial field system problems       NEW ENTRY:       No         OWNER TYPE:       Private       CONTACT:       Nady Crabb 01626 832093       NEW ENTRY:         DESIGNATION:       Scheduled Monument       UST ENTRY NUMBER:       1007648         DESIGNATION:       Scheduled Monument       ISTE ENTRY NUMBER:       1007648         CONDITION:       Generally satisfactory but with significant localised problems       INEW ENTRY:       No         STE NAME:       Convon       CONTACT:       Nady Crabb 01626 832093         STE NAME:       Plant growth       INEW ENTRY:       No         OWNER TYPE:       Convon       CONTACT:       Nady Crabb 01626 832093	CONDITION:		TREND:	Declining		
SITE NAME:       Two stone hut circles and field system, 590 metres >====================================	PRINCIPAL VULNERABILITY:	Plant growth	NEW ENTRY?:	No		
Buttern Hill, Gidleigh, West Devon       List ENTRY NUMBER:       1021218         DESIGNATION:       Scheduled Monument       LIST ENTRY NUMBER:       1021218         CONDITION:       Generally unsatisfactory with major localised problems       TREND:       Declining         RRINCIPAL VULNERABILITY:       Plant growth       NEW ENTRY:       No         OWNER TYPE:       Private       CONTACT:       Andy Crabb 01626 832093         SITE NAME:       Enclosure; two stone hut circles and an alignment of tright stones Trops west of Little Links problems       Inote the stone hut circles and an alignment of the stones Trops west of Little Links         DESIGNATION:       Scheduled Monument       LIST ENTRY NUMBER:       1007648         CONDITION:       Generally satisfactory but with significant localised problems       New ENTRY:       No         RINCIPAL VULNERABILITY:       Plant growth       NEW ENTRY:       No         SITE NAME:       Convince and a length of enclosure wall, forming Part of a stone hut circles association decemption of the stone store trops with stone store store store stole stole store sto	OWNER TYPE:	Private	CONTACT:	Andy Crabb 01626 832093		
CONDITION:Generally unsatisfactory with major localised problemsTREND:DecliningRINCIPAL VULNERABILITY:Plant growthNEW ENTRY?:NoOWNER TYPE:PrivateCONTACT:Andy Crabb 01626 832093SITE NAME:Enclosure, two stone hut circles and an alignment of program stones of progr	SITE NAME:	Two stone hut circles and field system, 590 metres Buttern Hill, Gidleigh, West Devon	s south of Buttern,	forming part of a coaxial field system		
CondensionproblemsPrivateDecliningPRINCIPAL VULNERABILITY:Plant growthNEW ENTRY:NoPRINCIPAL VULNERABILITY:PrivateCONTACT:Andy Crabb 01626 832093SITE NAME:Enclosure, two stone hut circles and an alignment of upright stones 780 metres north west of Little Links Tor, West DevonUST ENTRY NUMBER:1007648DESIGNATION:Scheduled MonumentUST ENTRY NUMBER:1007648CONDITION:Generally satisfactory but with significant localised problemsTREND:DecliningPRINCIPAL VULNERABILITY:Plant growthCONTACT:Andy Crabb 01626 832093SITE NAME:CrownCONTACT:Andy Crabb 01626 832093SITE NAME:Hut circles and a length of enclosure wall, forming part of a stone hut circle settlement 600 metres east of Nodden Gate, Lydford, West DevonID108638CONDITION:Generally satisfactory but with significant localised problemsID108638ID108638SITE NAME:Generally satisfactory but with significant localised problemsID108638ID108638SITE NAME:Generally satisfactory but with significant localised problemsID108638ID108638CONDITION:Generally satisfactory but with significant localised problemsID108638ID108638CONDITION:Generally satisfactory but with significant localised problemsID2108638ID2108638CONDITION:Plant growthID2108638ID2108638ID2108638	DESIGNATION:	Scheduled Monument	LIST ENTRY NUMBER:	1021218		
Name growthPrivateCONTACT:Andy Crabb 01626 832093STTE NAME:Enclosure, two stone hut circles and an alignment of upright stones 780 metres north west of Little Links Tor, West DevonIST ENTRY NUMBER:1007648DESIGNATION:Scheduled MonumentIST ENTRY NUMBER:1007648CONDITION:Generally satisfactory but with significant localised problemsTREND:DecliningPRINCIPAL VULNERABILITY:Plant growthNEW ENTRY:NoOWNER TYPE:CrownCONTACT:Andy Crabb 01626 832093SITE NAME:Hut circles and a length of enclosure wall, forming part of a stone hut circle settlement 600 metres east of Nodden Gate, Lydford, West DevonIST ENTRY NUMBER:1008638SITE NAME:Scheduled MonumentIST ENTRY NUMBER:1008638CONDITION:Generally satisfactory but with significant localised problemsTREND:DecliningDESIGNATION:Scheduled MonumentIST ENTRY NUMBER:1008638CONDITION:Generally satisfactory but with significant localised problemsTREND:DecliningCONDITION:Generally satisfactory but with significant localised problemsTREND:DecliningCONDITION:Generally satisfactory but with significant localised problemsTREND:DecliningCONDITION:Generally satisfactory but with significant localised problemsTREND:NoCONDITION:Plant growthNEW ENTRY:No	CONDITION:		TREND:	Declining		
SITE NAME:Enclosure, two stone hut circles and an alignment of upright stones 780 metres north west of Little Links Tor, West DevonDESIGNATION:Scheduled MonumentLIST ENTRY NUMBER:1007648CONDITION:Generally satisfactory but with significant localised problemsTREND:DecliningPRINCIPAL VULNERABILITY:Plant growthNEW ENTRY:NoOWNER TYPE:CrownCONTACT:Andy Crabb 01626 832093SITE NAME:Hut circles and a length of enclosure wall, forming part of a stone hut circle settlement 600 metres east of Nodden Gate, Lydford, West DevonUIST ENTRY NUMBER:1008638DESIGNATION:Scheduled MonumentLIST ENTRY NUMBER:1008638CONDITION:Generally satisfactory but with significant localised problemsTREND:DecliningDESIGNATION:Scheduled MonumentNEW ENTRY:NoDESIGNATION:Plant growthNEW ENTRY:No	PRINCIPAL VULNERABILITY:	Plant growth	NEW ENTRY?:	No		
And WateTor, West DevonLIST ENTRY NUMBER:1007648DESIGNATION:Scheduled MonumentLIST ENTRY NUMBER:1007648CONDITION:Generally satisfactory but with significant localised problemsTreND:DecliningPRINCIPAL VULNERABILITY:Plant growthNEW ENTRY?:NoOWNER TYPE:CrownCONTACT:Andy Crabb 01626 832093SITE NAME:Hut circles and a length of enclosure wall, forming part of a stone hut circle settlement 600 metres east of Nodden Gate, Lydford, West DevonIIST ENTRY NUMBER:1008638DESIGNATION:Scheduled MonumentLIST ENTRY NUMBER:1008638CONDITION:Generally satisfactory but with significant localised problemsTreND:DecliningDESIGNATION:Scheduled MonumentIIST ENTRY NUMBER:1008638CONDITION:Plant growthNew ENTRY?:No	OWNER TYPE:	Private	CONTACT:	Andy Crabb 01626 832093		
CONDITION:Generally satisfactory but with significant localised problemsTREND:DecliningPRINCIPAL VULNERABILITY:Plant growthNEW ENTRY?:NoOWNER TYPE:CrownCONTACT:Andy Crabb 01626 832093SITE NAME:Hut circles and a length of enclosure wall, forming part of a stone hut circle settlement 600 metres east of Nodden Gate, Lydford, West DevonIST ENTRY NUMBER:1008638DESIGNATION:Scheduled MonumentIST ENTRY NUMBER:1008638CONDITION:Generally satisfactory but with significant localised problemsTREND:DecliningPRINCIPAL VULNERABILITY:Plant growthNEW ENTRY?:No	SITE NAME:	Enclosure, two stone hut circles and an alignment Tor, West Devon	of upright stones 78	30 metres north west of Little Links		
problems       problems       Declining         PRINCIPAL VULNERABILITY:       Plant growth       NEW ENTRY?:       No         OWNER TYPE:       Crown       CONTACT:       Andy Crabb 01626 832093         SITE NAME:       Hut circles and a length of enclosure wall, forming part of a stone hut circle settlement 600 metres east of Nodden Gate, Lydford, West Devon       ISTE ENTRY NUMBER:       1008638         DESIGNATION:       Scheduled Monument       IST ENTRY NUMBER:       1008638         CONDITION:       Generally satisfactory but with significant localised problems       TREND:       Declining         PRINCIPAL VULNERABILITY:       Plant growth       NEW ENTRY?:       No	DESIGNATION:	Scheduled Monument	LIST ENTRY NUMBER:	1007648		
OWNER TYPE:CrownCONTACT:Andy Crabb 01626 832093SITE NAME:Hut circles and a length of enclosure wall, forming part of a stone hut circle settlement 600 metres east of Nodden Gate, Lydford, West DevonLIST ENTRY NUMBER:1008638DESIGNATION:Scheduled MonumentLIST ENTRY NUMBER:1008638CONDITION:Generally satisfactory but with significant localised problemsTREND:DecliningPRINCIPAL VULNERABILITY:Plant growthNEW ENTRY?:No	CONDITION:		TREND:	Declining		
SITE NAME:       Hut circles and a length of enclosure wall, forming part of a stone hut circle settlement 600 metres east of Nodden Gate, Lydford, West Devon         DESIGNATION:       Scheduled Monument       LIST ENTRY NUMBER:       1008638         CONDITION:       Generally satisfactory but with significant localised problems       TREND:       Declining         PRINCIPAL VULNERABILITY:       Plant growth       NEW ENTRY:       No	PRINCIPAL VULNERABILITY:	Plant growth	NEW ENTRY?:	No		
Nodden Gate, Lydford, West Devon       LIST ENTRY NUMBER:       1008638         DESIGNATION:       Scheduled Monument       LIST ENTRY NUMBER:       1008638         CONDITION:       Generally satisfactory but with significant localised problems       TREND:       Declining         PRINCIPAL VULNERABILITY:       Plant growth       NEW ENTRY?:       No		Crown	CONTACT:	Andy Crabb 01626 832093		
CONDITION:     Generally satisfactory but with significant localised problems     TREND:     Declining       PRINCIPAL VULNERABILITY:     Plant growth     NEW ENTRY?:     No	OWNER TYPE:		Hut circles and a length of enclosure wall, forming part of a stone hut circle settlement 600 metres east of Nodden Gate, Lydford, West Devon			
problems     New ENTRY?     No		Hut circles and a length of enclosure wall, forming	part of a stone hut	circle settlement 600 metres east of		
5	SITE NAME:	Hut circles and a length of enclosure wall, forming Nodden Gate, Lydford, West Devon				
OWNER TYPE: Crown CONTACT: Andy Crabb 01626 832093	SITE NAME: DESIGNATION:	Hut circles and a length of enclosure wall, forming Nodden Gate, Lydford, West Devon Scheduled Monument Generally satisfactory but with significant localised	LIST ENTRY NUMBER:	1008638		
	SITE NAME: DESIGNATION: CONDITION:	Hut circles and a length of enclosure wall, forming Nodden Gate, Lydford, West Devon Scheduled Monument Generally satisfactory but with significant localised problems	LIST ENTRY NUMBER: TREND:	1008638 Declining		

### PRIORITY CATEGORIES

Immediate risk of further rapid deterioration or loss of fabric; no А

B Immediate risk of further rapid deterioration or loss of fabric; solution agreed.
 C Slow decay; no solution agreed.

 D Slow decay; solution agreed but F not yet implemented.
 E Under repair or in fair to good repair, but no user identified; or under threat of vacancy with no obvious new user (applicable only to buildings capable of beneficial use) use).

Repair scheme in progress and (where applicable) end use or user identified; or functionally redundant buildings with new use agreed but not yet implemented.

NOTE Last year's priority category is shown in brackets (otherwise, New Entry is noted).

- CA Conservation Area LB Listed Building LPA Local Planning Authon NP National Park RPG Registered Park and 0 SM Scheduled Monumen UA Unitary Authority WHS World Heritage Site Conservation Area Listed Building Local Planning Authority National Park Registered Park and Garden Scheduled Monument

SITE NAME:	Stone hut circle 530 metres ESE of Nodden Gate f Lydford, West Devon	orming an outlying	part of a stone hut circle settlement
DESIGNATION:	Scheduled Monument	LIST ENTRY NUMBER:	1008639
CONDITION:	Generally satisfactory but with significant localised problems	TREND:	Declining
PRINCIPAL VULNERABILITY:	Plant growth	NEW ENTRY?:	No
OWNER TYPE:	Crown	CONTACT:	Andy Crabb 01626 832093
SITE NAME:	Stone hut circle 610 metres ESE of Nodden Gate f Lydford, West Devon	orming an outlying	part of a stone hut circle settlement
DESIGNATION:	Scheduled Monument	LIST ENTRY NUMBER:	1008656
CONDITION:	Generally satisfactory but with significant localised problems	TREND:	Declining
PRINCIPAL VULNERABILITY:	Plant growth	NEW ENTRY?:	No
OWNER TYPE:	Crown	CONTACT:	Andy Crabb 01626 832093
SITE NAME:	Four round barrows on Wigford Down, Meavy, West Devon		
DESIGNATION:	Scheduled Monument	LIST ENTRY NUMBER:	1002522
CONDITION:	Generally satisfactory but with significant localised problems	TREND:	Declining
PRINCIPAL VULNERABILITY:	Plant growth	NEW ENTRY?:	No
OWNER TYPE:	Mixed, multiple owners	CONTACT:	Andy Crabb 01626 832093
SITE NAME:	Greenwell Girt socket stone 600 metres SSW of Lovaton hamlet, Meavy, West Devon		
DESIGNATION:	Scheduled Monument	LIST ENTRY NUMBER:	1008929
CONDITION:	Extensive significant problems	TREND:	Stable
PRINCIPAL VULNERABILITY:	Other	NEW ENTRY?:	No
OWNER TYPE:	Private	CONTACT:	Andy Crabb 01626 832093
SITE NAME:	Hut circles south east of Brisworthy, Meavy, West	Devon	
DESIGNATION:	Scheduled Monument	LIST ENTRY NUMBER:	1004585
CONDITION:	Generally unsatisfactory with major localised problems	TREND:	Declining
PRINCIPAL VULNERABILITY:	Plant growth	NEW ENTRY?:	No
OWNER TYPE:	Commercial company	CONTACT:	Andy Crabb 01626 832093
SITE NAME:	Prehistoric enclosures on Dewerstone Hill, 500 metres south east of Dewerstone Cottage, Meavy, West Devon		
DESIGNATION:	Scheduled Monument	LIST ENTRY NUMBER:	1020241
CONDITION:	Generally unsatisfactory with major localised problems	TREND:	Declining
PRINCIPAL VULNERABILITY:	Plant growth	NEW ENTRY?:	No
OWNER TYPE:	Charity (heritage)	CONTACT:	Andy Crabb 01626 832093
SITE NAME:	Settlement on Wigford Down, Meavy, West Devo	n	
DESIGNATION:	Scheduled Monument	LIST ENTRY NUMBER:	1002550
CONDITION:	Generally satisfactory but with significant localised problems	TREND:	Declining
PRINCIPAL VULNERABILITY:	Plant growth	NEW ENTRY?:	No
OWNER TYPE:	Private	CONTACT:	Andy Crabb 01626 832093

#### PRIORITY CATEGORIES

#### Immediate risk of further rapid deterioration or loss of fabric; no А

B Immediate risk of further rapid deterioration or loss of fabric; solution agreed.
 C Slow decay; no solution agreed.

 D Slow decay; solution agreed but F not yet implemented.
 E Under repair or in fair to good repair, but no user identified; or under threat of vacancy with no obvious new user (applicable only to buildings capable of beneficial use) use).

Repair scheme in progress and (where applicable) end use or user identified; or functionally redundant buildings with new use agreed but not yet implemented.

NOTE Last year's priority category is shown in brackets (otherwise, New Entry is noted).

- CA Conservation Area LB Listed Building LPA Local Planning Authon NP National Park RPG Registered Park and 0 SM Scheduled Monumen UA Unitary Authority WHS World Heritage Site Conservation Area Listed Building Local Planning Authority National Park Registered Park and Garden Scheduled Monument

SITE NAME:	Settlement on Wigford Down south of Durance, N	1eavy, West Devon			
DESIGNATION:	Scheduled Monument	LIST ENTRY NUMBER:	1002523		
CONDITION:	Generally satisfactory but with significant localised problems	Declining			
PRINCIPAL VULNERABILITY:	Plant growth	NEW ENTRY?:	No		
OWNER TYPE:	Private	CONTACT:	Andy Crabb 01626 832093		
SITE NAME:	Three hut circles north west of Cadworthy, Meavy, West Devon				
DESIGNATION:	Scheduled Monument LIST ENTRY NUMBER: 100		1003057		
CONDITION:	Generally unsatisfactory with major localised problems	Declining			
PRINCIPAL VULNERABILITY:	Plant growth	No			
OWNER TYPE:	Private	Andy Crabb 01626 832093			
SITE NAME:	Two hut circles south of Catstor Down, Meavy, W	/est Devon			
DESIGNATION:	Scheduled Monument	LIST ENTRY NUMBER:	1002548		
CONDITION:	Generally satisfactory but with significant localised problems	TREND:	Declining		
PRINCIPAL VULNERABILITY:	Plant growth	NEW ENTRY?:	No		
OWNER TYPE:	Private	CONTACT:	Andy Crabb 01626 832093		
SITE NAME:	An enclosed stone hut circle settlement, three round cairns and a length of reave 650 metres WSW of G Tor, Peter Tavy, West Devon				
DESIGNATION:	Scheduled Monument LIST ENTRY I		1008711		
CONDITION:	Generally unsatisfactory with major localised TREND:		Declining		
PRINCIPAL VULNERABILITY:	Plant growth NEW ENTRY?:		No		
OWNER TYPE:	Government or agency	CONTACT:	Andy Crabb 01626 832093		
SITE NAME:	Cairnfield and two stone hut circles 490 metres and 550 metres south west of Cox Tor, Peter Tavy, We Devon				
DESIGNATION:	Scheduled Monument	LIST ENTRY NUMBER:	1020004		
CONDITION:	Generally satisfactory but with significant localised problems	TREND:	Declining		
PRINCIPAL VULNERABILITY:	Plant growth	NEW ENTRY?:	No		
OWNER TYPE:	Crown	CONTACT:	Andy Crabb 01626 832093		
SITE NAME:	Coaxial field system and prehistoric settlement 410	) metres west of C	ox Tor, Peter Tavy, West Devon		
DESIGNATION:	Scheduled Monument	LIST ENTRY NUMBER:	1020090		
CONDITION:	Generally satisfactory but with significant localised problems	TREND:	Declining		
PRINCIPAL VULNERABILITY:	Plant growth	NEW ENTRY?:	No		
OWNER TYPE:	Crown	CONTACT:	Andy Crabb 01626 832093		
SITE NAME:	Stone alignment, five cairns, two stone hut circles a Walkhampton, West Devon	and a length of reav	e 600 metres north east of Horseyeat		
DESIGNATION:	Scheduled Monument	LIST ENTRY NUMBER:	1019566		
CONDITION:	Generally unsatisfactory with major localised problems	TREND:	Declining		
PRINCIPAL VULNERABILITY:	Scrub/tree growth	NEW ENTRY?:	No		
OWNER TYPE:	Private	CONTACT:	Andy Crabb 01626 832093		

# PRIORITY CATEGORIES

Immediate risk of further rapid deterioration or loss of fabric; no А

B Immediate risk of further rapid deterioration or loss of fabric; solution agreed.
 C Slow decay; no solution agreed.

 D Slow decay; solution agreed but F not yet implemented.
 E Under repair or in fair to good repair, but no user identified; or under threat of vacancy with no obvious new user (applicable only to buildings capable of beneficial use) use).

Repair scheme in progress and (where applicable) end use or user identified; or functionally redundant buildings with new use agreed but not yet implemented.

NOTE Last year's priority category is shown in brackets (otherwise, New Entry is noted).

- CA Conservation Area LB Listed Building LPA Local Planning Authon NP National Park RPG Registered Park and 0 SM Scheduled Monumen UA Unitary Authority WHS World Heritage Site Conservation Area Listed Building Local Planning Authority National Park Registered Park and Garden Scheduled Monument

HERITAGE AT RISK 2022 / SOU	JTH WEST / DARTMOOR (NP)					
SITE NAME:	Prehistoric settlement 610 metres south west of C	Cox Tor, Peter Tavy	v, West Devon			
DESIGNATION:	Scheduled Monument	LIST ENTRY NUMBER:	1020002			
CONDITION:	Generally satisfactory but with significant localised TREND: Declining problems					
PRINCIPAL VULNERABILITY:	Plant growth	NEW ENTRY?:	No			
OWNER TYPE:	Crown	CONTACT:	Andy Crabb 01626 832093			
SITE NAME:	Stone hut circle and a short length of boundary wall forming part of an unenclosed stone hut circle settlement on the north east slope of Cox Tor, Peter Tavy, West Devon					
DESIGNATION:	Scheduled Monument LIST ENTRY NUMBER: 1011432					
CONDITION:	Generally satisfactory but with significant localised problems	Declining				
PRINCIPAL VULNERABILITY:	Plant growth	Plant growth NEW ENTRY?: No				
OWNER TYPE:	Crown CONTACT: Andy Crabb 01626					
SITE NAME:	Cairnfield 460 metres south east of Cox Tor, Pete	r Tavy / Whitchurc	h, West Devon			
DESIGNATION:	Scheduled Monument	LIST ENTRY NUMBER:	1020005			
CONDITION:	Generally satisfactory but with significant localised problems	TREND:	Declining			
PRINCIPAL VULNERABILITY:	Plant growth	NEW ENTRY?:	No			
OWNER TYPE:	Crown	Andy Crabb 01626 832093				
SITE NAME:	Cairn south west of Lower Hartor Tor, Sheepstor	, West Devon				
DESIGNATION:	Scheduled Monument	LIST ENTRY NUMBER:	1012293			
CONDITION:	Generally satisfactory but with significant localised problems	tisfactory but with significant localised TREND: Stable				
PRINCIPAL VULNERABILITY:	Plant growth NEW ENTRY?: No		No			
OWNER TYPE:	Private CONTACT:		Andy Crabb 01626 832093			
SITE NAME:	Cairn with a cist north of Drizzlecombe stone alig	nments, Sheepstor,	West Devon			
DESIGNATION:	Scheduled Monument	LIST ENTRY NUMBER:	1010654			
CONDITION:	Generally satisfactory but with significant localised problems	TREND:	Declining			
PRINCIPAL VULNERABILITY:	Plant growth	NEW ENTRY?:	No			
OWNER TYPE:	Private	CONTACT:	Andy Crabb 01626 832093			
SITE NAME:	Cairn with cist north of Gutter Tor, Sheepstor, W	est Devon				
DESIGNATION:	Scheduled Monument	LIST ENTRY NUMBER:	1012473			
CONDITION:	Generally unsatisfactory with major localised problems	TREND:	Declining			
PRINCIPAL VULNERABILITY:	Plant growth	NEW ENTRY?:	No			
OWNER TYPE:	Private	CONTACT:	Andy Crabb 01626 832093			
SITE NAME:	Enclosed stone hut settlement south west of Gutte	er Tor, Sheepstor, '	West Devon			
DESIGNATION:	Scheduled Monument	LIST ENTRY NUMBER:	1012251			
CONDITION:	Generally satisfactory but with significant localised problems	TREND:	Declining			
PRINCIPAL VULNERABILITY:	Plant growth	NEW ENTRY?:	No			
OWNER TYPE:	Private CONTACT: Andy Crabb 0162					

#### PRIORITY CATEGORIES

#### Immediate risk of further rapid deterioration or loss of fabric; no А

- B Immediate risk of further rapid deterioration or loss of fabric; solution agreed.
   C Slow decay; no solution agreed.

 D Slow decay; solution agreed but F not yet implemented.
 E Under repair or in fair to good repair, but no user identified; or under threat of vacancy with no obvious new user (applicable only to buildings capable of beneficial use) use).

Repair scheme in progress and (where applicable) end use or user identified; or functionally redundant buildings with new use agreed but not yet implemented.

NOTE Last year's priority category is shown in brackets (otherwise, New Entry is noted).

- CA Conservation Area LB Listed Building LPA Local Planning Authon NP National Park RPG Registered Park and 0 SM Scheduled Monumen UA Unitary Authority WHS World Heritage Site
  - Conservation Area Listed Building Local Planning Authority National Park Registered Park and Garden Scheduled Monument

	Enclosure north west of Gutter Tor, Sheepstor, W	est Devon			
DESIGNATION:	Scheduled Monument	LIST ENTRY NUMBER:	1012032		
CONDITION:	Generally satisfactory but with significant localised problems	alised <sub>TREND:</sub> Declining			
PRINCIPAL VULNERABILITY:	Plant growth	NEW ENTRY?:	No		
OWNER TYPE:	Private	CONTACT:	Andy Crabb 01626 832093		
ITE NAME:	Part of Eylesbarrow reave, Sheepstor, West Devor	ı			
DESIGNATION:	Scheduled Monument LIST ENTRY NUMBER:		1011958		
CONDITION:	Generally satisfactory but with significant localised problems	Declining			
PRINCIPAL VULNERABILITY:	Plant growth	No			
OWNER TYPE:	Private	CONTACT:	Andy Crabb 01626 832093		
ITE NAME:	Two stone alignments and a round cairn 390 metre	es north west of Sh	arpitor, Walkhampton, West Devon		
DESIGNATION:	Scheduled Monument	LIST ENTRY NUMBER:	1007422		
CONDITION:	Generally satisfactory but with minor localised problems	TREND:	Declining		
RINCIPAL VULNERABILITY:	Stock erosion - moderate	NEW ENTRY?:	No		
OWNER TYPE:	Utility	CONTACT:	Andy Crabb 01626 832093		
ITE NAME:	Prehistoric enclosed settlement 950 metres north Devon	east of Ditsworthy	Warren House, Sheepstor, West		
DESIGNATION:	Scheduled Monument LIST ENTRY		1021058		
CONDITION:	Generally satisfactory but with significant localised problems	TREND:	Declining		
RINCIPAL VULNERABILITY:	Plant growth	NEW ENTRY?:	No		
DWNER TYPE:	Private	CONTACT:	Andy Crabb 01626 832093		
DITE NAME:	Prehistoric settlement, three round cairns and a post-medieval rabbit warren at Legis Tor, Sheepstor, W Devon				
DESIGNATION:	Scheduled Monument	LIST ENTRY NUMBER:	1019876		
CONDITION:	Generally unsatisfactory with major localised problems	TREND:	Declining		
RINCIPAL VULNERABILITY:	Plant growth	NEW ENTRY?:	No		
OWNER TYPE:	Private	CONTACT:	Andy Crabb 01626 832093		
ITE NAME:	Round cairn east of Whittenknowles Rocks, 960 m	etres ENE of Gutte	er Tor, Sheepstor, West Devon		
DESIGNATION:	Scheduled Monument	LIST ENTRY NUMBER:	1021052		
CONDITION:	Generally satisfactory but with significant localised problems	TREND:	Declining		
PRINCIPAL VULNERABILITY:	Plant growth	NEW ENTRY?:	No		
OWNER TYPE:	Private	CONTACT:	Andy Crabb 01626 832093		
	Two enclosures and a length of the Eylesbarrow watershed reave 800 metres WSW of Eylesbarrow,				
ITE NAME:	Two enclosures and a length of the Eylesbarrow was Sheepstor, West Devon				
		LIST ENTRY NUMBER:	1013474		
DESIGNATION:	Sheepstor, West Devon				
SITE NAME: DESIGNATION: CONDITION: PRINCIPAL VULNERABILITY:	Sheepstor, West Devon Scheduled Monument Generally satisfactory but with significant localised	LIST ENTRY NUMBER:	1013474		

#### PRIORITY CATEGORIES

Immediate risk of further rapid deterioration or loss of fabric; no А

B Immediate risk of further rapid deterioration or loss of fabric; solution agreed.
 C Slow decay; no solution agreed.

 D Slow decay; solution agreed but F not yet implemented.
 E Under repair or in fair to good repair, but no user identified; or under threat of vacancy with no obvious new user (applicable only to buildings capable of beneficial use) use).

Repair scheme in progress and (where applicable) end use or user identified; or functionally redundant buildings with new use agreed but not yet implemented.

NOTE Last year's priority category is shown in brackets (otherwise, New Entry is noted).

- CA Conservation Area LB Listed Building LPA Local Planning Authon NP National Park RPG Registered Park and 0 SM Scheduled Monumen UA Unitary Authority WHS World Heritage Site Conservation Area Listed Building Local Planning Authority National Park Registered Park and Garden Scheduled Monument

SITE NAME:	Unenclosed stone hut settlement south west of Gu	utter Tor, Sheepsto	or, West Devon
DESIGNATION:	Scheduled Monument	LIST ENTRY NUMBER:	1012239
CONDITION:	Generally satisfactory but with significant localised problems	TREND:	Declining
PRINCIPAL VULNERABILITY:	Plant growth	No	
OWNER TYPE:	Private	CONTACT:	Andy Crabb 01626 832093
SITE NAME:	Warren at Sheeps Tor, 520 metres north of Chubstone Cottage, Sheepstor, We		epstor, West Devon
DESIGNATION:	Scheduled Monument	duled Monument LIST ENTRY NUMBER: 102139	
CONDITION:	Generally satisfactory but with significant localised problems	Stable	
PRINCIPAL VULNERABILITY:	Plant growth	No	
OWNER TYPE:	TYPE: Mixed, multiple owners		Andy Crabb 01626 832093
SITE NAME:	Agglomerate enclosure and 15 stone hut circles 56 Devon	0 metres west of C	Cawsand Beacon, South Tawton, West
DESIGNATION:	Scheduled Monument	LIST ENTRY NUMBER:	1010791
CONDITION:	Generally satisfactory but with significant localised problems	TREND:	Declining
PRINCIPAL VULNERABILITY:	Plant growth	NEW ENTRY?:	No
OWNER TYPE:	Crown	CONTACT:	Andy Crabb 01626 832093
SITE NAME:	Agglomerate enclosure and ten stone hut circles 50 Devon	00 metres west of 0	Cawsand Beacon, South Tawton, West
DESIGNATION:	Scheduled Monument	LIST ENTRY NUMBER:	1010790
CONDITION:	Generally satisfactory but with significant localised problems		
PRINCIPAL VULNERABILITY:	Plant growth NEW ENTRY?:		No
OWNER TYPE:	Crown CONTACT:		Andy Crabb 01626 832093
SITE NAME:	An agglomerated enclosed settlement 480 metres west of Stoneyhurst, South Tawton,		t, South Tawton, West Devon
DESIGNATION:	Scheduled Monument	LIST ENTRY NUMBER:	1017285
CONDITION:	Generally satisfactory but with significant localised problems	TREND:	Declining
PRINCIPAL VULNERABILITY:	Plant growth	NEW ENTRY?:	No
OWNER TYPE:	Crown	CONTACT:	Andy Crabb 01626 832093
SITE NAME:	A prehistoric settlement complex, length of reave, Cosdon Hill, South Tawton / Dartmoor Forest, W	tin streamwork an est Devon	d stamping mill on the western slopes o
DESIGNATION:	Scheduled Monument	LIST ENTRY NUMBER:	1015760
CONDITION:	Generally satisfactory but with significant localised problems	TREND:	Declining
PRINCIPAL VULNERABILITY:	Plant growth	NEW ENTRY?:	No
OWNER TYPE:	Crown	CONTACT:	Andy Crabb 01626 832093
SITE NAME:	Coaxial field system, associated and later remains a Gidleigh, West Devon	t Throwleigh Com	mon and Kennon Hill, Throwleigh /
designation:	Scheduled Monument	LIST ENTRY NUMBER:	1018916
CONDITION:	Generally unsatisfactory with major localised problems	TREND:	Declining
PRINCIPAL VULNERABILITY:	Plant growth	NEW ENTRY?:	No
OWNER TYPE:	Mixed, multiple owners	Andy Crabb 01626 832093	

#### PRIORITY CATEGORIES

Immediate risk of further rapid deterioration or loss of fabric; no А

B Immediate risk of further rapid deterioration or loss of fabric; solution agreed.
 C Slow decay; no solution agreed.

D Slow decay; solution agreed but F not yet implemented.
 E Under repair or in fair to good repair, but no user identified; or under threat of vacancy with no obvious new user (applicable only to buildings capable of beneficial use)

use).

Repair scheme in progress and (where applicable) end use or user identified; or functionally redundant buildings with new use agreed but not yet implemented.

NOTE Last year's priority category is shown in brackets (otherwise, New Entry is noted).

- CA Conservation Area LB Listed Building LPA Local Planning Authon NP National Park RPG Registered Park and 0 SM Scheduled Monumen UA Unitary Authority WHS World Heritage Site
  - Conservation Area Listed Building Local Planning Authority National Park Registered Park and Garden Scheduled Monument

SITE NAME:	A length of the Great Western Reave, a prehistoric Walkhampton Common, Walkhampton, West Dev	/on	כמו זוס מווע נאיס ווכוע גיאנכוווג טוו			
DESIGNATION:	Scheduled Monument	LIST ENTRY NUMBER:	1019589			
CONDITION:	Generally satisfactory but with significant localised problems	TREND:	Declining			
PRINCIPAL VULNERABILITY:	Plant growth	nt growth NEW ENTRY?: No				
OWNER TYPE:	Private	CONTACT:	Andy Crabb 01626 832093			
SITE NAME:	An enclosed stone hut circle settlement and later tin working earthworks, 540 metres south ea Tor, Walkhampton, West Devon					
DESIGNATION:	Scheduled Monument	LIST ENTRY NUMBER:	1009088			
CONDITION:	Generally satisfactory but with significant localised problems	Declining				
PRINCIPAL VULNERABILITY:	Plant growth	No				
OWNER TYPE:	Utility	CONTACT:	Andy Crabb 01626 832093			
SITE NAME:	An enclosure, attached stone hut circle and length West Devon	An enclosure, attached stone hut circle and length of reave 180 metres NNE of Leather Tor, Walkhampto West Devon				
DESIGNATION:	Scheduled Monument	LIST ENTRY NUMBER:	1011248			
CONDITION:	Generally satisfactory but with significant localised TREND: Deproblems		Declining			
PRINCIPAL VULNERABILITY:	Plant growth NEW ENTRY?:		No			
OWNER TYPE:	Utility	CONTACT:	Andy Crabb 01626 832093			
SITE NAME:	An enclosure containing one stone hut circle 460 n	metres west of Cro	ss Gate, Walkhampton, West Devon			
DESIGNATION:	Scheduled Monument	LIST ENTRY NUMBER:	1009091			
CONDITION:	Generally unsatisfactory with major localised problems	TREND:	Declining			
	Plant growth	NEW ENTRY ?:	No			
"KINCIPAL VULNERABILITY:						
PRINCIPAL VULNERABILITY: OWNER TYPE:	Utility	CONTACT:	Andy Crabb 01626 832093			
OWNER TYPE:	-					
	Utility An enclosure, six stone hut circles, a length of reav					
	Utility An enclosure, six stone hut circles, a length of reav Leather Tor, Walkhampton, West Devon	ve and several pros	pecting pits 170 metres north east of			
DWNER TYPE:	Utility An enclosure, six stone hut circles, a length of reav Leather Tor, Walkhampton, West Devon Scheduled Monument Generally satisfactory but with significant localised	ve and several pros	pecting pits 170 metres north east of			
DWNER TYPE: ITE NAME: DESIGNATION: CONDITION: PRINCIPAL VULNERABILITY:	Utility An enclosure, six stone hut circles, a length of reav Leather Tor, Walkhampton, West Devon Scheduled Monument Generally satisfactory but with significant localised problems	ve and several pros	pecting pits 170 metres north east of 1011247 Declining			
DWNER TYPE: SITE NAME: DESIGNATION: CONDITION: PRINCIPAL VULNERABILITY: DWNER TYPE:	Utility An enclosure, six stone hut circles, a length of reav Leather Tor, Walkhampton, West Devon Scheduled Monument Generally satisfactory but with significant localised problems Plant growth	Ye and several pros	pecting pits 170 metres north east of 1011247 Declining No Andy Crabb 01626 832093			
DWNER TYPE:	Utility An enclosure, six stone hut circles, a length of reav Leather Tor, Walkhampton, West Devon Scheduled Monument Generally satisfactory but with significant localised problems Plant growth Utility Eleven stone hut circles, a length of boundary wall	Ye and several pros	pecting pits 170 metres north east of 1011247 Declining No Andy Crabb 01626 832093			
DWNER TYPE:	Utility         An enclosure, six stone hut circles, a length of reav         Leather Tor, Walkhampton, West Devon         Scheduled Monument         Generally satisfactory but with significant localised problems         Plant growth         Utility         Eleven stone hut circles, a length of boundary wall settlement on the north east slope of Sharpitor, West	ve and several pros	pecting pits 170 metres north east of 1011247 Declining No Andy Crabb 01626 832093 Forming part of an unenclosed Devon			
DWNER TYPE:	Utility         An enclosure, six stone hut circles, a length of reaver Leather Tor, Walkhampton, West Devon         Scheduled Monument         Generally satisfactory but with significant localised problems         Plant growth         Utility         Eleven stone hut circles, a length of boundary wall settlement on the north east slope of Sharpitor, W         Scheduled Monument         Generally unsatisfactory with major localised	ve and several pros	pecting pits 170 metres north east of 1011247 Declining No Andy Crabb 01626 832093 forming part of an unenclosed Devon 1007435			

# PRIORITY CATEGORIES

#### Immediate risk of further rapid deterioration or loss of fabric; no А

- B Immediate risk of further rapid deterioration or loss of fabric; solution agreed.
   C Slow decay; no solution agreed.

 D Slow decay; solution agreed but F not yet implemented.
 E Under repair or in fair to good repair, but no user identified; or under threat of vacancy with no obvious new user (applicable only to buildings capable of beneficial use) use).

Repair scheme in progress and (where applicable) end use or user identified; or functionally redundant buildings with new use agreed but not yet implemented.

NOTE Last year's priority category is shown in brackets (otherwise, New Entry is noted).

- CA Conservation Area LB Listed Building LPA Local Planning Authon NP National Park RPG Registered Park and 0 SM Scheduled Monumen UA Unitary Authority WHS World Heritage Site
  - Conservation Area Listed Building Local Planning Authority National Park Registered Park and Garden Scheduled Monument

SITE NAME:	Enclosure and stone hut circle 320 metres north e settlement, Walkhampton, West Devon	ast of Sharpitor for	ming part of a stone hut circle			
designation:	Scheduled Monument	LIST ENTRY NUMBER:	1007434			
CONDITION:	Generally unsatisfactory with major localised problems	TREND: Declining				
PRINCIPAL VULNERABILITY:	Plant growth	NEW ENTRY?:	No			
OWNER TYPE:	Utility	CONTACT:	Andy Crabb 01626 832093			
SITE NAME:	Enclosure and stone hut circle 700 metres west of Sharpitor, Walkhampton, West Devon					
DESIGNATION:	Scheduled Monument	LIST ENTRY NUMBER:	1019590			
CONDITION:	Generally satisfactory but with significant localised problems	TREND: Declining				
PRINCIPAL VULNERABILITY:	Plant growth	NEW ENTRY?: No				
OWNER TYPE:	Private	CONTACT: Andy Crabb 01626 8320				
ITE NAME:	Medieval settlement on Peek Hill, 240 metres and West Devon	280 metres north e	east of Lowery Tor, Walkhampton,			
DESIGNATION:	Scheduled Monument	LIST ENTRY NUMBER:	1020237			
CONDITION:	Generally satisfactory but with significant localised problems	TREND:	Declining			
PRINCIPAL VULNERABILITY:	Plant growth	NEW ENTRY?:	No			
OWNER TYPE:	Utility	CONTACT:	Andy Crabb 01626 832093			
ITE NAME:	Prehistoric coaxial field system and cairns, an historic enclosure and part of RAF Sharpitor, situated on and around Peek Hill, Walkhampton, West Devon					
DESIGNATION:	Scheduled Monument	LIST ENTRY NUMBER:	1020238			
CONDITION:	Generally satisfactory but with significant localised problems	TREND:	Declining			
PRINCIPAL VULNERABILITY:	Plant growth	NEW ENTRY?:	No			
OWNER TYPE:	Mixed, multiple owners	Tixed, multiple owners CONTACT: Andy Crab				
SITE NAME:	Round cairn 340 metres ESE of Norsworthy Bridge	e, Walkhampton, V	/est Devon			
DESIGNATION:	Scheduled Monument	LIST ENTRY NUMBER:	1008651			
CONDITION:	Generally unsatisfactory with major localised problems	TREND:	Declining			
PRINCIPAL VULNERABILITY:	Plant growth	NEW ENTRY?:	No			
OWNER TYPE:	Utility	CONTACT:	Andy Crabb 01626 832093			
SITE NAME:	Stone alignment, two round cairns and a length of Sharpitor and Leeden Tor, Walkhampton, West D	Walkhampton Com evon	nmon reave lying in a valley between			
DESIGNATION:	Scheduled Monument	LIST ENTRY NUMBER:	1007433			
CONDITION:	Generally satisfactory but with significant localised problems	TREND:	Declining			
PRINCIPAL VULNERABILITY:	Plant growth	NEW ENTRY?:	No			
OWNER TYPE:	Mixed, multiple owners	CONTACT:	Andy Crabb 01626 832093			
ITE NAME:	Stone hut circle 155 metres east of Sharpitor, Wal	khampton, West D	evon			
DESIGNATION:	Scheduled Monument	LIST ENTRY NUMBER:	1007421			
CONDITION:	Generally satisfactory but with significant localised problems	TREND:	Declining			
PRINCIPAL VULNERABILITY:	Plant growth	NEW ENTRY?:	No			
OWNER TYPE:	Charity (non-heritage)	CONTACT:	Andy Crabb 01626 832093			

#### PRIORITY CATEGORIES

#### Immediate risk of further rapid deterioration or loss of fabric; no А

B Immediate risk of further rapid deterioration or loss of fabric; solution agreed.
 C Slow decay; no solution agreed.

D Slow decay; solution agreed but F not yet implemented.
 E Under repair or in fair to good repair, but no user identified; or under threat of vacancy with no obvious new user (applicable only to buildings capable of beneficial use)

use).

Repair scheme in progress and (where applicable) end use or user identified; or functionally redundant buildings with new use agreed but not yet implemented.

NOTE Last year's priority category is shown in brackets (otherwise, New Entry is noted).

# ABBREVIATIONS

CA Conservation Area LB Listed Building LPA Local Planning Authon NP National Park RPG Registered Park and 0 SM Scheduled Monumen UA Unitary Authority WHS World Heritage Site Conservation Area Listed Building Local Planning Authority National Park Registered Park and Garden Scheduled Monument

SITE NAME:	Stone hut circle 240 metres south of Down Tor, V	Valkhampton, Wes	t Devon	
esignation:	Scheduled Monument	d Monument LIST ENTRY NUMBER: 1008641		
CONDITION:	Generally satisfactory but with significant localised problems	TREND:	Declining	
RINCIPAL VULNERABILITY:	Plant growth	No		
OWNER TYPE:	Utility	CONTACT:	Andy Crabb 01626 832093	
ITE NAME:	Stone hut circle 315 metres north east of Sharpito Walkhampton, West Devon	hut circle 315 metres north east of Sharpitor forming part of a stone hut circle settlement ampton, West Devon		
DESIGNATION:	Scheduled Monument	LIST ENTRY NUMBER:	1007436	
CONDITION:	Generally satisfactory but with significant localised problems	TREND: Declining		
PRINCIPAL VULNERABILITY:	Plant growth	No		
OWNER TYPE:	Utility	CONTACT:	Andy Crabb 01626 832093	
SITE NAME:	Stone hut circle 350 metres north east of Sharpito Walkhampton, West Devon	r forming part of a	stone hut circle settlement,	
DESIGNATION:	Scheduled Monument	LIST ENTRY NUMBER:	1007437	
CONDITION:	Generally unsatisfactory with major localised problems	TREND:	Declining	
PRINCIPAL VULNERABILITY:	Plant growth	NEW ENTRY?:	No	
OWNER TYPE:	Utility	CONTACT:	Andy Crabb 01626 832093	
SITE NAME:	Stone hut circle 370 metres north east of Sharpito Walkhampton, West Devon	r forming part of a	stone hut circle settlement,	
DESIGNATION:	Scheduled Monument	LIST ENTRY NUMBER:	1007438	
CONDITION:	Generally unsatisfactory with major localised problems	TREND:	Declining	
PRINCIPAL VULNERABILITY:	Plant growth	NEW ENTRY?:	No	
DWNER TYPE:	Utility	CONTACT:	Andy Crabb 01626 832093	
SITE NAME:	Stone hut circle settlement 250 metres east of Cur	ckoo Rock, Walkha	mpton, West Devon	
DESIGNATION:	Scheduled Monument	LIST ENTRY NUMBER:	1021057	
CONDITION:	Generally satisfactory but with significant localised problems	TREND:	Declining	
PRINCIPAL VULNERABILITY:	Plant growth	NEW ENTRY?:	No	
OWNER TYPE:	Utility	CONTACT:	Andy Crabb 01626 832093	
SITE NAME:	Stone hut circle settlement, irregular aggregate fiel medieval field system 700 metres SSW of Black To	d system, two long r, Walkhampton, V	houses and a medieval and post- Vest Devon	
DESIGNATION:	Scheduled Monument	LIST ENTRY NUMBER:	1011170	
CONDITION:	Generally satisfactory but with significant localised problems	TREND:	Declining	
PRINCIPAL VULNERABILITY:	Plant growth	NEW ENTRY?:	No	
OWNER TYPE:	Utility	CONTACT:	Andy Crabb 01626 832093	
ITE NAME:	Tinworks and other archaeological remains in the Tor, Walkhampton, West Devon	Meavy valley at Star	nlake, Black Tor, Hart Tor and Cram	
DESIGNATION:	Scheduled Monument	LIST ENTRY NUMBER:	1020129	
CONDITION:	Generally satisfactory but with significant localised problems	TREND:	Declining	
PRINCIPAL VULNERABILITY:	Plant growth	NEW ENTRY?:	No	
	Utility CONTACT: Andy Crabb 01626			

A Immediate risk of further rapid deterioration or loss of fabric; no solution agreed.
B Immediate risk of further rapid deterioration or loss of fabric; no solution agreed but not yet implemented.
C Slow decay; no solution agreed.
D Slow decay; solution agreed but F not yet implemented.
C Slow decay; no solution agreed.
D Slow decay; solution agreed but F not yet implemented.
D Slow decay; solution agreed but ot yet implemented.
D Slow decay; solution agreed but F not yet implemented.
D Slow decay; solution agreed but ot yet implemented.
D Slow decay; solution agreed but ot yet implemented.
D Slow decay; solution agreed but ot yet implemented.
D Slow decay; solution agreed but ot yet implemented.
D Slow decay; solution agreed but ot yet implemented.
D Slow decay; solution agreed but ot yet implemented.
D Slow decay; solution agreed but ot yet implemented.
D Slow decay; solution agreed but ot yet implemented.

Repair scheme in progress and (where applicable) end use or user identified; or functionally redundant buildings with new use agreed but not yet implemented.

NOTE Last year's priority category is shown in brackets (otherwise, New Entry is noted).

- CA Conservation Area LB Listed Building LPA Local Planning Authon NP National Park RPG Registered Park and 0 SM Scheduled Monumen UA Unitary Authority WHS World Heritage Site Conservation Area Listed Building Local Planning Authority National Park Registered Park and Garden Scheduled Monument

#### HERITAGE AT RISK 2022 / SOUTH WEST / DARTMOOR (NP) / EAST DEVON

SITE NAME:					
	Two stone hut circles 570 metres south west of Down Tor, Walkhampton, West Devon				
DESIGNATION:	Scheduled Monument	LIST ENTRY NUMBER:	1019572		
CONDITION:	Generally unsatisfactory with major localised problems	TREND:	Declining		
PRINCIPAL VULNERABILITY:	Plant growth NEW ENTRY?		No		
OWNER TYPE:	Utility	CONTACT:	Andy Crabb 01626 832093		
site name:	Two stone hut circles, a reave, round cairn and shelter south east of Sharpitor, Walkhampton, West Devo				
DESIGNATION:	Scheduled Monument	LIST ENTRY NUMBER:	1011167		
CONDITION:	Generally satisfactory but with significant localised problems	TREND:	Declining		
PRINCIPAL VULNERABILITY:	Plant growth NEW ENTRY?:		No		
OWNER TYPE:	Utility	CONTACT:	Andy Crabb 01626 832093		
SITE NAME:	Enclosure and stone hut circle 770 metres south of Cox Tor, Whitchurch, West Devon				
DESIGNATION:	Scheduled Monument	LIST ENTRY NUMBER:	1020006		
	Generally satisfactory but with significant localised TREND: problems				
CONDITION:		TREND:	Declining		
		TREND: NEW ENTRY?:	Declining		
PRINCIPAL VULNERABILITY:	problems		-		
PRINCIPAL VULNERABILITY: OWNER TYPE:	problems Plant growth	NEW ENTRY: CONTACT:	No Andy Crabb 01626 832093 vith other archaeological remains on		
PRINCIPAL VULNERABILITY: OWNER TYPE: SITE NAME:	problems Plant growth Crown Eluvial tin streamworks and prehistoric coaxial field	NEW ENTRY: CONTACT:	No Andy Crabb 01626 832093 vith other archaeological remains on		
PRINCIPAL VULNERABILITY: OWNER TYPE: SITE NAME: DESIGNATION:	problems Plant growth Crown Eluvial tin streamworks and prehistoric coaxial field Whitchurch Common, Whitchurch / Peter Tavy / S	NEW ENTRY: CONTACT: d system together v Sampford Spiney, V	No Andy Crabb 01626 832093 with other archaeological remains on Vest Devon		
CONDITION: PRINCIPAL VULNERABILITY: OWNER TYPE: SITE NAME: DESIGNATION: CONDITION: PRINCIPAL VULNERABILITY:	problems Plant growth Crown Eluvial tin streamworks and prehistoric coaxial field Whitchurch Common, Whitchurch / Peter Tavy / S Scheduled Monument Generally satisfactory but with significant localised	NEW ENTRY?: CONTACT: d system together v Sampford Spiney, W LIST ENTRY NUMBER:	No Andy Crabb 01626 832093 with other archaeological remains on Vest Devon 1020089		

# EAST DEVON

	SITE NAME:	Church of St Michael, Honiton	Former parish church, latterly a chapel of ease, and now
	DESIGNATION:	Listed Building grade II*	closed for worship. Dates mainly from late C15. Interior destroyed by fire and rebuilt 1912. Metal corroding
	CONDITION:	Poor	internally in arcaded capital heads. Leaking due to blocked valley gutters. The church was closed and, in early 2019,
	OCCUPANCY:	Vacant/not in use	was handed to the Diocesan Board of Finance which has
	PRIORITY CATEGORY:	C (C)	since arranged for urgent repairs to be undertaken. Historic England is in discussion with the diocese regarding
	OWNER TYPE:	Religious organisation	the future of the building.
	LIST ENTRY NUMBER:	1306112	Contact: Annie Evans 0117 975 0673

© Historic England

rest Erelad	SITE NAME:	Poltimore House, Poltimore	C16 country house with later additions. Acquired by a trust
	DESIGNATION:	Listed Building grade II*	with funding from Historic England and the Local Planning Authority in 1997. Urgent works carried out in 1998 to
	CONDITION:	Very bad	make the building wind/weathertight. Emergency roof cover erected 2006. A feasibility study was undertaken in
	OCCUPANCY:	Vacant/not in use	2007 with grant-aid from the Architectural Heritage Fun
	PRIORITY CATEGORY:	A (A)	and Historic England. Historic England is offering grant aid and further technical advice to the trust to undertake
	OWNER TYPE:	Charity (heritage)	incremental repairs and project development for the house.
	LIST ENTRY NUMBER:	1098310	Contact: John Ette 0117 975 0687

© Historic England

# PRIORITY CATEGORIES

# А

- В
- C Slow decay; no solution agreed.
- Immediate risk of further rapid deterioration or loss of fabric; no solution agreed. Immediate risk of further rapid deterioration or loss of fabric; solution agreed but not yet implemented. Slow decay; solution agreed but F Under repair or in fair to good repair, but no user identified; or under threat of vacancy with no obvious new user (applicable only to buildings capable of beneficial user. use).

Repair scheme in progress and (where applicable) end use or user identified; or functionally redundant buildings with new use agreed but not yet implemented.

NOTE Last year's priority category is shown in brackets (otherwise, New Entry is noted).

- CA Conservation Area LB Listed Building LPA Local Planning Authon NP National Park RPG Registered Park and 0 SM Scheduled Monumen UA Unitary Authority WHS World Heritage Site

  - Conservation Area Listed Building Local Planning Authority National Park Registered Park and Garden Scheduled Monument

	SITE NAME:	Stable block at Bishop's Court, Clyst St Mary, Sowton	Long early C16 range of stables attached to Bishop's Court tithe barn. Site is not in use. Historic England funded a
	DESIGNATION:	Listed Building grade I	feasibility study, which was completed in 2011.
	CONDITION:	Very bad	
	OCCUPANCY:	Vacant/not in use	
	PRIORITY CATEGORY:	C (C)	
	OWNER TYPE:	Private	
ic England	LIST ENTRY NUMBER:	1333998	Contact: Sarah Ball 0117 975 0666

	SITE NAME:	Tithe barn at Bishop's Court, Clyst St Mary, Sowton	Large mid-C14 barn with arch-braced base-cruck roof of seven bays, and long early C16 range of stables. The site is
	DESIGNATION:	Listed Building grade I	unused with a temporary corrugated roof. The owners undertook a Historic England grant-aided feasibility study
	CONDITION:	Very bad	into potential uses, completed 2011.
	OCCUPANCY:	Vacant/not in use	
	PRIORITY CATEGORY:	C (C)	
	OWNER TYPE:	Private	
ic England	LIST ENTRY NUMBER:	64637	Contact: Sarah Ball 0117 975 0666

SITE NAI DESIGN CONDI PRIORIT OWNER LIST EN

AME:	Church of St Michael and All Angels, Awliscombe	Parish church. Largely late C15/early C16, mostly rebuilt in 1846 by Robert Medley Fulford. Mostly local flint with
NATION:	Listed Place of Worship grade I	Beerstone dressings and a slate roof. Medieval and C19 features. Recent work by the congregation has rectified
DITION:	Fair	issues to the tower roof and valley gutter. Grant aid in 2020 from the Heritage Emergency Fund supported work
ITY CATEGORY:	D (C)	to replace north aisle coping stones. Further work is
ER TYPE:	Religious organisation	planned to the unstable southern boundary wall and to deal with minor localised water ingress.
NTRY NUMBER:	1098097	Contact: Annie Evans 0117 975 0673

© Historic England

© Historic

© Historic

	SITE NAME:	Church of St Lawrence, Clyst St. Lawrence	Small parish church probably Norman origins rebuilt in the C15. Coursed blocks of purple volcanic ashlar, Beerstone
	DESIGNATION:	Listed Place of Worship grade I	dressings, slate roof. Plan: small church. Nave with north porch, a narrower and lower chancel and tall three-stage
	CONDITION:	Poor	west tower which dominates the church. The chancel arch has been altered in the past and has spread causing
	PRIORITY CATEGORY:	A (New entry)	instability. Historic England has grant-aided emergency
	OWNER TYPE:	Religious organisation	propping works but permanent repair is still required.
r 19	LIST ENTRY NUMBER:	1333709	Contact: Annie Evans 0117 975 0673

© Historic England



SITE NAME:	Church of St Paul, High Street, Honiton	Parish church. Completed 1838 by architect Charles Fowler. Romanesque style with apse. Seven bays with
DESIGNATION:	Listed Place of Worship grade II, CA	round-arched aisle and clerestorey windows. Galleries. Restored 1849. Stone and plaster falling internally. Beerstone hoodmoulds are made of cement on nails which
CONDITION:	Poor	is causing decay problems. Windows are in need of repair and there are cracks in the tower.
PRIORITY CATEGORY:	C (C)	
OWNER TYPE:	Religious organisation	
LIST ENTRY NUMBER:	1116954	Contact: Annie Evans 0117 975 0673

© Historic England

# PRIORITY CATEGORIES

- Immediate risk of further rapid deterioration or loss of fabric; no А
- Immediate risk of further rapid deterioration or loss of fabric; solution agreed but not yet В implemented.
- C Slow decay; no solution agreed.

 D Slow decay; solution agreed but F not yet implemented.
 E Under repair or in fair to good repair, but no user identified; or under threat of vacancy with no obvious new user (applicable only to buildings capable of beneficial use) use).

Repair scheme in progress and (where applicable) end use or user identified; or functionally redundant buildings with new use agreed but not yet implemented.

# NOTE Last year's priority category is shown in brackets (otherwise, New Entry is noted).

- CA Conservation Area LB Listed Building LPA Local Planning Authon NP National Park RPG Registered Park and 0 SM Scheduled Monumen UA Unitary Authority WHS World Heritage Site
  - Conservation Area Listed Building Local Planning Authority National Park Registered Park and Garden Scheduled Monument

SITE NAME:	Newenham Abbey, Axminster		
DESIGNATION:	Scheduled Monument, 3 LBs	LIST ENTRY NUMBER:	1011671
CONDITION:	Extensive significant problems	TREND:	Declining
PRINCIPAL VULNERABILITY:	Arable ploughing	NEW ENTRY ?:	No
OWNER TYPE:	Private, multiple owners	CONTACT:	Charlotte Russell 01271 831505
SITE NAME:	Trinity Beacon, Axminster		
DESIGNATION:	Scheduled Monument	LIST ENTRY NUMBER:	1017950
CONDITION:	Generally unsatisfactory with major localised problems	TREND:	Declining
PRINCIPAL VULNERABILITY:	Scrub/tree growth	NEW ENTRY?:	Yes
OWNER TYPE:	Private	CONTACT:	Charlotte Russell 01271 831505
SITE NAME:	Hawkesdown Camp and associated outwork, Axm	outh	
DESIGNATION:	Scheduled Monument	LIST ENTRY NUMBER:	1017775
CONDITION:	Generally satisfactory but with significant localised problems	TREND:	Unknown
PRINCIPAL VULNERABILITY:	Forestry	NEW ENTRY?:	No
OWNER TYPE:	Private	CONTACT:	Charlotte Russell 01271 831505
ITE NAME:	The Axe Boat, 22 metres north of the Axmouth R	oad Bridge, Axmou	th
DESIGNATION:	Scheduled Monument	LIST ENTRY NUMBER:	1433819
CONDITION:	Unknown	TREND:	Unknown
PRINCIPAL VULNERABILITY:	Deterioration - in need of management	NEW ENTRY?:	No
OWNER TYPE:	Private	CONTACT:	Charlotte Russell 01271 831505
SITE NAME:	Bowl barrow in Long Plantation, 610 metres north	east of Starved Oa	k Cross, Brampford Speke
DESIGNATION:	Scheduled Monument	LIST ENTRY NUMBER:	1010636
CONDITION:	Extensive significant problems	TREND:	Unknown
PRINCIPAL VULNERABILITY:	Scrub/tree growth	NEW ENTRY?:	No
OWNER TYPE:	Private, multiple owners	CONTACT:	Charlotte Russell 01271 831505
SITE NAME:	Bowl barrow in Long Plantation, 680 metres north	east of Starved Oa	k Cross, Brampford Speke
DESIGNATION:	Scheduled Monument	LIST ENTRY NUMBER:	1010634
CONDITION:	Extensive significant problems	TREND:	Declining
PRINCIPAL VULNERABILITY:	Plant growth - General	NEW ENTRY?:	No
OWNER TYPE:	Private, multiple owners	CONTACT:	Charlotte Russell 01271 831505
SITE NAME:	Two bowl barrows at Big Wood, 580 metres south Exmouth	h west and 470 me	tres south of Moorland Cottage,
DESIGNATION:	Scheduled Monument	LIST ENTRY NUMBER:	1017949
CONDITION:	Generally satisfactory but with significant localised problems	TREND:	Declining
PRINCIPAL VULNERABILITY:	Forestry	NEW ENTRY?:	No
OWNER TYPE:	Mixed, multiple owners	CONTACT:	Charlotte Russell 01271 831505

# PRIORITY CATEGORIES

#### Immediate risk of further rapid deterioration or loss of fabric; no А

- B Immediate risk of further rapid deterioration or loss of fabric; solution agreed.
   C Slow decay; no solution agreed.

 D Slow decay; solution agreed but F not yet implemented.
 E Under repair or in fair to good repair, but no user identified; or under threat of vacancy with no obvious new user (applicable only to buildings capable of beneficial use) use).

Repair scheme in progress and (where applicable) end use or user identified; or functionally redundant buildings with new use agreed but not yet implemented.

NOTE Last year's priority category is shown in brackets (otherwise, New Entry is noted).

- CA Conservation Area LB Listed Building LPA Local Planning Authon NP National Park RPG Registered Park and 0 SM Scheduled Monumen UA Unitary Authority WHS World Heritage Site Conservation Area Listed Building Local Planning Authority National Park Registered Park and Garden Scheduled Monument

SITE NAME:	Round barrow cemetery on Broad Down, Farway	/ Southleigh	
DESIGNATION:	Scheduled Monument	LIST ENTRY NUMBER:	1017642
CONDITION:	Extensive significant problems	TREND:	Declining
PRINCIPAL VULNERABILITY:	Bracken	NEW ENTRY?:	No
OWNER TYPE:	Mixed, multiple owners	CONTACT:	Charlotte Russell 01271 831505
SITE NAME:	A cairn 450 metres WNW of Putts Corner, formin Gittisham	ng part of a round l	parrow cemetery on Gittisham Hill,
DESIGNATION:	Scheduled Monument	LIST ENTRY NUMBER:	1014255
CONDITION:	Generally unsatisfactory with major localised problems	TREND:	Declining
PRINCIPAL VULNERABILITY:	Scrub/tree growth	NEW ENTRY ?:	No
OWNER TYPE:	Commercial company	CONTACT:	Charlotte Russell 01271 831505
SITE NAME:	A bowl barrow 420 metres NNW of Ring-in-the-N Gittisham Hill, Gittisham / Honiton	1ire, forming part o	f a round barrow cemetery on
DESIGNATION:	Scheduled Monument	LIST ENTRY NUMBER:	1014247
CONDITION:	Generally unsatisfactory with major localised problems	TREND:	Declining
PRINCIPAL VULNERABILITY:	Scrub/tree growth	NEW ENTRY ?:	No
OWNER TYPE:	Private	CONTACT:	Charlotte Russell 01271 831505
SITE NAME:	Dumpdon Camp, Luppitt		
DESIGNATION:	Scheduled Monument	LIST ENTRY NUMBER:	1018851
CONDITION:	Generally satisfactory but with significant localised problems	TREND:	Declining
PRINCIPAL VULNERABILITY:	Scrub/tree growth	NEW ENTRY?:	No
OWNER TYPE:	Charity (heritage)	CONTACT:	Charlotte Russell 01271 831505
SITE NAME:	Membury Castle, Membury		
DESIGNATION:	Scheduled Monument	LIST ENTRY NUMBER:	1017951
CONDITION:	Extensive significant problems	TREND:	Declining
PRINCIPAL VULNERABILITY:	Plant growth	NEW ENTRY?:	No
OWNER TYPE:	Mixed, multiple owners	CONTACT:	Charlotte Russell 01271 831505
SITE NAME:	Cursus, long mortuary enclosure, ring ditch and ot Barton, Nether Exe	her associated crop	omarks 700 metres east of Nethere>
DESIGNATION:	Scheduled Monument	LIST ENTRY NUMBER:	1014144
CONDITION:	Extensive significant problems	TREND:	Declining
PRINCIPAL VULNERABILITY:	Arable ploughing	NEW ENTRY?:	No
OWNER TYPE:	Private	CONTACT:	Charlotte Russell 01271 831505
SITE NAME:	Belbury Castle, Ottery St. Mary		
DESIGNATION:	Scheduled Monument	LIST ENTRY NUMBER:	1017774
CONDITION:	Unknown	TREND:	Unknown
PRINCIPAL VULNERABILITY:	Arable ploughing	NEW ENTRY?:	No
OWNER TYPE:	Private	CONTACT:	Charlotte Russell 01271 831505

# PRIORITY CATEGORIES

#### Immediate risk of further rapid deterioration or loss of fabric; no А

- B Immediate risk of further rapid deterioration or loss of fabric; solution agreed.
   C Slow decay; no solution agreed.

 D Slow decay; solution agreed but F not yet implemented.
 E Under repair or in fair to good repair, but no user identified; or under threat of vacancy with no obvious new user (applicable only to buildings capable of beneficial use) use).

Repair scheme in progress and (where applicable) end use or user identified; or functionally redundant buildings with new use agreed but not yet implemented.

NOTE Last year's priority category is shown in brackets (otherwise, New Entry is noted).

- CA Conservation Area LB Listed Building LPA Local Planning Authon NP National Park RPG Registered Park and 0 SM Scheduled Monumen UA Unitary Authority WHS World Heritage Site
  - Conservation Area Listed Building Local Planning Authority National Park Registered Park and Garden Scheduled Monument

SITE NAME:	Stockland Great Castle, Stockland		
DESIGNATION:	Scheduled Monument	LIST ENTRY NUMBER:	1017952
CONDITION:		TREND:	
PRINCIPAL VULNERABILITY:	Extensive significant problems Arable ploughing	NEW ENTRY?:	Declining No
OWNER TYPE:	Mixed, multiple owners	CONTACT:	Charlotte Russell 01271 831505
Owner III L.	Mixed, multiple owners	contact.	Charlotte Russell 012/1 631505
SITE NAME:	Stockland Little Castle, Stockland		
DESIGNATION:	Scheduled Monument	LIST ENTRY NUMBER:	1017953
CONDITION:	Extensive significant problems	TREND:	Declining
PRINCIPAL VULNERABILITY:	Other	NEW ENTRY ?:	No
OWNER TYPE:	Private, multiple owners	CONTACT:	Charlotte Russell 01271 831505
SITE NAME:	Bowl barrow 470 metres east of Fortescue, Stoke	Canon	
DESIGNATION:	Scheduled Monument	LIST ENTRY NUMBER:	1016564
CONDITION:	Extensive significant problems	TREND:	Declining
PRINCIPAL VULNERABILITY:	Arable ploughing	NEW ENTRY ?:	No
OWNER TYPE:	Mixed, multiple owners	CONTACT:	Charlotte Russell 01271 831505
SITE NAME:	Roman villa 300 yards (270 metres) SSW of Holco	mbe Farm, Uplyme	
DESIGNATION:	Scheduled Monument	LIST ENTRY NUMBER:	1002558
CONDITION:	Extensive significant problems	TREND:	Declining
PRINCIPAL VULNERABILITY:	Other	NEW ENTRY ?:	No
OWNER TYPE:	Private	CONTACT:	Charlotte Russell 01271 831505
SITE NAME:	Earthwork enclosure 330 yards (300 metres) sout	h west of Three Ho	orse Shoes Inn, Upton Pyne
DESIGNATION:	Scheduled Monument	LIST ENTRY NUMBER:	1002645
CONDITION:	Unknown	TREND:	Declining
PRINCIPAL VULNERABILITY:	Other	NEW ENTRY ?:	No
OWNER TYPE:	Private	CONTACT:	Charlotte Russell 01271 831505
SITE NAME:	Castle Hill, Widworthy		
DESIGNATION:	Scheduled Monument	LIST ENTRY NUMBER:	1017477
CONDITION:	Generally satisfactory but with significant localised problems	TREND:	Improving
PRINCIPAL VULNERABILITY:	' Scrub/tree growth	NEW ENTRY ?:	No
OWNER TYPE:	Private, multiple owners	CONTACT:	Charlotte Russell 01271 831505
SITE NAME:	Woodbury Castle, Woodbury		
DESIGNATION:	Scheduled Monument	LIST ENTRY NUMBER:	1003862
CONDITION:	Extensive significant problems	TREND:	Improving
PRINCIPAL VULNERABILITY:	Scrub/tree growth	NEW ENTRY?:	No
OWNER TYPE:	Commercial company	CONTACT:	Charlotte Russell 01271 831505

# PRIORITY CATEGORIES

#### Immediate risk of further rapid deterioration or loss of fabric; no А

- B Immediate risk of further rapid deterioration or loss of fabric; solution agreed.
   C Slow decay; no solution agreed.

 D Slow decay; solution agreed but F not yet implemented.
 E Under repair or in fair to good repair, but no user identified; or under threat of vacancy with no obvious new user (applicable only to buildings capable of beneficial use) use).

Repair scheme in progress and (where applicable) end use or user identified; or functionally redundant buildings with new use agreed but not yet implemented.

NOTE Last year's priority category is shown in brackets (otherwise, New Entry is noted).

- CA Conservation Area LB Listed Building LPA Local Planning Authon NP National Park RPG Registered Park and 0 SM Scheduled Monumen UA Unitary Authority WHS World Heritage Site Conservation Area Listed Building Local Planning Authority National Park Registered Park and Garden Scheduled Monument

#### HERITAGE AT RISK 2022 / SOUTH WEST / EAST DEVON / EXETER / EXMOOR (NP)

		( ),	
L. Millie	SITE NAME:	Bicton, Bicton / Colaton Raleigh / East Budleigh	C18 and C19 country house estate developed from earlier manor. Large park, important gardens and arboretum.
- Ale b	DESIGNATION:	Registered Park and Garden grade I, 18 LBs, SM	Registered park in three main ownerships. The core of the site, including the principal house, has been developed in the post-war era as a land-based college. Continuous
	CONDITION:	Generally unsatisfactory with major localised problems	pressure for development as the college has expanded has tended to erode the integrity of the designed landscape. The absence of a masterplan to guide and inform
	VULNERABILITY:	High	development remains a major cause for concern.
	TREND:	Stable	
mes Carter	NEW ENTRY?:	No	
	OWNER TYPE:	Mixed, multiple owners	
	LIST ENTRY NUMBER:	1000338	Contact: Jo McAllister 0117 975 0696

#### EXETER

© Jame

	SITE NAME:	Church of St Thomas the Apostle, Cowick Street, Exeter	Church largely rebuilt in 1657. The west tower, south aisle and east end of north aisle are C17. Due to poor original
	DESIGNATION:	Listed Place of Worship grade I, CA	design and lack of maintenance, roofs were in poor condition, rainwater goods failed and water penetrated parapet walls and gutters damaging the structure and
and have	CONDITION:	Poor	decorative detail. A National Lottery Heritage Fund and Historic England Repair Grant for Places of Worship
	PRIORITY CATEGORY:	C (D)	funded a first phase of repairs (2013). Further NLHF Grants for Places of Worship funded additional phases
	OWNER TYPE:	Religious organisation	(2015 and 2017). Additional work to the aisle roof and
	LIST ENTRY NUMBER:	1169954	interior of the body of the church is still needed.
© Historic England			Contact: Annie Evans 0117 975 0673



	SITE NAME:	Church of St Mary Steps, West Street, Exeter	C15 fabric. Restored 1868-72 by Edward Ashworth. Chancel re-ordered 1966 by Lawrence King. Nave,
	DESIGNATION:	Listed Place of Worship grade I, CA	chancel, south west tower, south aisle and chapel, north west vestry. The church is very compact, which reflects its constricted site just within the walls of medieval Exeter.
	CONDITION:	Poor	Slate roofs. Red Heavitree stone in large blocks with limestone dressings. A National Lottery Heritage Fund
	PRIORITY CATEGORY:	C (C)	Grant for Places of Worship funded the repair of the
	OWNER TYPE:	Religious organisation	tower, completed in early 2018. There are cracks in the south east corner and the aisle roof structure and covering
	LIST ENTRY NUMBER:	1224263	are poor. A further phase of work will be needed.
			Contact: Sarah Ball 0117 975 0666

© Historic England

SITE NAME:	Exeter city walls		
DESIGNATION:	Scheduled Monument, 2 RPGs, 4 CAs	LIST ENTRY NUMBER:	1003858
CONDITION:	Generally satisfactory but with minor localised problems	TREND:	Stable
PRINCIPAL VULNERABILITY:	Plant growth	NEW ENTRY ?:	No
OWNER TYPE:	Local authority	CONTACT:	Charlotte Russell 01271 831505

# EXMOOR (NP)

n Isla

SITE NAME:	Church of St Brendan, Church Hill, North Devon	Parish chu tower reb
DESIGNATION:	Listed Place of Worship grade II	north trar roughly d
CONDITION:	Poor	the CÍ9 v problems
PRIORITY CATEGORY:	C (C)	tower. Th
OWNER TYPE:	Religious organisation	external v
LIST ENTRY NUMBER:	1289343	Contact:

nurch. Nave, chancel and south porch of 1738, built 1828; the whole restored and north aisle, insept and vestry added in 1873. Dressed and ressed stone with some brick dressings to vestry, work snecked with ashlar dressings. There are s with the foundation beams and dampness in the he gutters and drainage need repair and the walls need repointing.

Annie Evans 0117 975 0673

© Historic England

# PRIORITY CATEGORIES

- Immediate risk of further rapid deterioration or loss of fabric; no А
- solution agreed. Immediate risk of further rapid deterioration or loss of fabric; В solution agreed but not yet implemented.
- C Slow decay; no solution agreed.
- Slow decay; solution agreed but F not yet implemented.

D

Е

Under repair or in fair to good repair, but no user identified; or under threat of vacancy with no obvious new user (applicable only to buildings capable of beneficial use).

Repair scheme in progress and (where applicable) end use or user identified; or functionally redundant buildings with new use agreed but not yet implemented.

NOTE Last year's priority category is shown in brackets (otherwise, New Entry is noted).

- CA LB
- LPA
- Conservation Area Listed Building Local Planning Authority National Park NP RPG
- Registered Park and Garden Scheduled Monument
- SM
- UA Unitary Authority WHS World Heritage Site



© Historic England

SITE NAME:	Badgworthy deserted medieval village, Doone's Ho	ouses, North Devor	1
DESIGNATION:	Scheduled Monument	LIST ENTRY NUMBER:	1003886
CONDITION:	Extensive significant problems	TREND:	Declining
PRINCIPAL VULNERABILITY:	Bracken	NEW ENTRY?:	No
OWNER TYPE:	Commercial company	CONTACT:	Charlotte Russell 01271 831505
SITE NAME:	Two round barrows on Cheriton Ridge, North De	von	
DESIGNATION:	Scheduled Monument	LIST ENTRY NUMBER:	1002583
CONDITION:	Extensive significant problems	TREND:	Declining
PRINCIPAL VULNERABILITY:	Bracken	NEW ENTRY?:	No
OWNER TYPE:	Commercial company	CONTACT:	Charlotte Russell 01271 831505
SITE NAME:	Earthwork defences of Countisbury Castle promo Devon	ntory fort (Wind H	ill), Lynton and Lynmouth, North
DESIGNATION:	Scheduled Monument	LIST ENTRY NUMBER:	1020807
CONDITION:	Generally satisfactory but with minor localised problems	TREND:	Declining
PRINCIPAL VULNERABILITY:	Plant growth	NEW ENTRY?:	No
OWNER TYPE:	Charity (heritage)	CONTACT:	Charlotte Russell 01271 831505
SITE NAME:	Remains of leat serving former hydro-electric gene metres east of Oxen Tor, Lynton and Lynmouth, N		he south bank of the East Lyn River, 2
DESIGNATION:	Scheduled Monument	LIST ENTRY NUMBER:	1020808
CONDITION:	Generally unsatisfactory with major localised problems	TREND:	Declining
PRINCIPAL VULNERABILITY:	Deterioration - in need of management	NEW ENTRY?:	No
OWNER TYPE:	Charity (heritage)	CONTACT:	Charlotte Russell 01271 831505
SITE NAME:	Standing stones on eastern edge of Furzehill Comm	non, Lynton and Ly	nmouth, North Devon
DESIGNATION:	Scheduled Monument	LIST ENTRY NUMBER:	1003300
CONDITION:	Generally unsatisfactory with major localised problems	TREND:	Stable
PRINCIPAL VULNERABILITY:	Bracken	NEW ENTRY?:	No
OWNER TYPE:	Private, multiple owners	CONTACT:	Charlotte Russell 01271 831505
SITE NAME:	Two round barrows and cairn cemetery, llkerton I	Ridge, Lynton and L	ynmouth, North Devon
DESIGNATION:	Scheduled Monument	LIST ENTRY NUMBER:	1002566
CONDITION:	Generally satisfactory but with significant localised problems	TREND:	Declining
PRINCIPAL VULNERABILITY:	Vehicle damage/erosion - extensive	NEW ENTRY?:	No
OWNER TYPE:	Commercial company	CONTACT:	Charlotte Russell 01271 831505

#### PRIORITY CATEGORIES

#### Immediate risk of further rapid deterioration or loss of fabric; no А

solution agreed. Immediate risk of further rapid deterioration or loss of fabric; В solution agreed but not yet implemented.

C Slow decay; no solution agreed.

Slow decay; solution agreed but F not yet implemented. Under repair or in fair to good repair, but no user identified; or under threat of vacancy with no obvious new user (applicable only to buildings capable of beneficial

D

Е

use).

Repair scheme in progress and (where applicable) end use or user identified; or functionally redundant buildings with new use agreed but not yet implemented.

NOTE Last year's priority category is shown in brackets (otherwise, New Entry is noted).

# ABBREVIATIONS

CA LB

- LPA
- Conservation Area Listed Building Local Planning Authority National Park NP RPG
- Registered Park and Garden Scheduled Monument SM

UA WHS Unitary Authority World Heritage Site

# HERITAGE AT RISK 2022 / SOUTH WEST / EXMOOR (NP) / MID DEVON

SITE NAME:	Two round barrows near Warcombe Water, Lynton and Lynmouth, North Devon			
DESIGNATION:	Scheduled Monument LIST ENTRY NUMBER: 1003299			
CONDITION:	Extensive significant problems	TREND:	Declining	
PRINCIPAL VULNERABILITY:	Stock erosion - extensive	NEW ENTRY?:	No	
OWNER TYPE:	Private	CONTACT:	Charlotte Russell 01271 831505	

MID DEVON

	SITE NAME:	The Manor House Hotel, 2, Fore Street, Cullompton	Hotel in partial use, formerly early C17 merchant's house. Concerns regarding the structural condition and public
	DESIGNATION:	Listed Building grade II*, CA	safety led to a major phase of external and structural wo in 2015-16 but subsequent concerns arose regarding the stability of the ornate shell hood porch and the hanging s on the main facade. A listed building application was submitted to stabilise the hood and sign and undertake
	CONDITION:	Poor	
	OCCUPANCY:	Part occupied/part in use	
	PRIORITY CATEGORY:	F (F)	works to the rear facade, the site has been scaffolded and work was started but due to the impact of Covid-19 is still
	OWNER TYPE:	Commercial company	being completed.
ric England	LIST ENTRY NUMBER:	1105901	Contact: Jenny Chesher 0117 975 0686

© Historic England

	SITE NAME:	Prescott Baptist Chapel, Culmstock	Simple C18 church in an isolated rural location. There are two other Baptist churches within a five mile radius which
	DESIGNATION:	Listed Building grade II*	are closer to centres of population. Its physical problems are putting historic window fabric at risk, and could rapidly
	CONDITION:	Poor	escalate into more serious repair problems if not remedied. The chapel has been sold and is no longer in use
	OCCUPANCY:	Part occupied/part in use	as a place of worship. Historic England has had discussions
	PRIORITY CATEGORY:	C (C)	with the owner but work is required.
	OWNER TYPE:	Private	
© Historic England	LIST ENTRY NUMBER:	477 4	Contact: Annie Evans 0117 975 0673
	SITE NAME:	Old farmhouse with integral barn at East Barton, Exeter Road, Tiverton	The building dates from CI6 and the house has not been occupied in liviing memory. It is a very rare example of a house with integral barn, being an evolved form of the
	SITE NAME: DESIGNATION:	barn at East Barton, Exeter	occupied in liviing memory. It is a very rare example of a house with integral barn, being an evolved form of the longhouse. It retains considerable evidence of its form and
		barn at East Barton, Exeter Road, Tiverton	occupied in liviing memory. It is a very rare example of a house with integral barn, being an evolved form of the longhouse. It retains considerable evidence of its form and function including important early features such as jointed cruck roof trusses, two internal jetties and substantial floor
	DESIGNATION:	barn at East Barton, Exeter Road, Tiverton Listed Building grade II*	occupied in liviing memory. It is a very rare example of a house with integral barn, being an evolved form of the longhouse. It retains considerable evidence of its form and function including important early features such as jointed cruck roof trusses, two internal jetties and substantial floor beams. The building is largely water tight, but there is slow structural failure of internal elements and deterioration of
	DESIGNATION: CONDITION:	barn at East Barton, Exeter Road, Tiverton Listed Building grade II* Poor	occupied in liviing memory. It is a very rare example of a house with integral barn, being an evolved form of the longhouse. It retains considerable evidence of its form and function including important early features such as jointed cruck roof trusses, two internal jetties and substantial floor beams. The building is largely water tight, but there is slow

© Historic England

Contact: Jenny Chesher 0117 975 0686

SITE NAME:	Roman fort 300 metres north east of Cudmore Farm, Bampton / Clayhanger		
DESIGNATION:	Scheduled Monument LIST ENTRY NUMBER: 1011251		
CONDITION:	Generally satisfactory but with significant localised problems	TREND:	Declining
PRINCIPAL VULNERABILITY:	Arable ploughing	NEW ENTRY?:	No
OWNER TYPE:	Private, multiple owners	CONTACT:	Charlotte Russell 01271 831505
SITE NAME:	A henge, two barrows, two ring ditches, two enclo of Lower Hampson, Bow	sures and part of a	linear feature 420 metres north west
DESIGNATION:	Scheduled Monument	LIST ENTRY NUMBER:	1015472
CONDITION:	Generally satisfactory but with significant localised problems	TREND:	Declining
PRINCIPAL VULNERABILITY:	Arable ploughing	NEW ENTRY?:	No
OWNER TYPE:	Private	CONTACT:	Charlotte Russell 01271 831505

#### PRIORITY CATEGORIES

Immediate risk of further rapid deterioration or loss of fabric; no А

Immediate risk of further rapid deterioration or loss of fabric; solution agreed but not yet В implemented.

C Slow decay; no solution agreed.

LIST ENTRY NUMBER:

|3848|3

 D Slow decay; solution agreed but F not yet implemented.
 E Under repair or in fair to good repair, but no user identified; or under threat of vacancy with no obvious new user (applicable only to buildings capable of beneficial use) use).

Repair scheme in progress and (where applicable) end use or user identified; or functionally redundant buildings with new use agreed but not yet implemented.

NOTE Last year's priority category is shown in brackets (otherwise, New Entry is noted).

# ABBREVIATIONS

CA LB

- LB LPA NP RPG SM
- Conservation Area Listed Building Local Planning Authority National Park Registered Park and Garden Scheduled Monument

UA Unitary Authority WHS World Heritage Site

SITE NAME:	Bowl barrow 80 metres south west of Hampson C	ottage, Bow			
DESIGNATION:	Scheduled Monument	LIST ENTRY NUMBER:	1016189		
CONDITION:	Extensive significant problems	TREND:	Unknown		
RINCIPAL VULNERABILITY:	Arable ploughing	NEW ENTRY?:	No		
OWNER TYPE:	Private	CONTACT:	Charlotte Russell 01271 831505		
ITE NAME:	Bowl barrow 140 metres south east of Burston Cr	ross, Bow			
DESIGNATION:	Scheduled Monument	LIST ENTRY NUMBER:	1015471		
CONDITION:	Unknown	TREND:	Declining		
PRINCIPAL VULNERABILITY:	Gardening	NEW ENTRY?:	No		
OWNER TYPE:	Private	CONTACT:	Charlotte Russell 01271 831505		
ITE NAME:	Bowl barrow 220 metres south west of Hampson	Cottage, Bow			
DESIGNATION:	Scheduled Monument	LIST ENTRY NUMBER:	1015474		
CONDITION:	Extensive significant problems	TREND:	Declining		
PRINCIPAL VULNERABILITY:	Arable ploughing	NEW ENTRY?:	No		
OWNER TYPE:	Private, multiple owners	CONTACT:	Charlotte Russell 01271 831505		
ITE NAME:	Two bowl barrows 180 metres south west of Ham	ipson Cottage, Bow	V		
DESIGNATION:	Scheduled Monument	LIST ENTRY NUMBER:	1015475		
CONDITION:	Unknown	TREND:	Unknown		
PRINCIPAL VULNERABILITY:	Arable ploughing	NEW ENTRY?:	No		
OWNER TYPE:	Private	CONTACT:	Charlotte Russell 01271 831505		
ITE NAME:	Two bowl barrows 250 metres north of Natson Fa	arm, Bow			
DESIGNATION:	Scheduled Monument	LIST ENTRY NUMBER:	1015476		
CONDITION:	Extensive significant problems	TREND:	Declining		
RINCIPAL VULNERABILITY:	Arable ploughing	NEW ENTRY?:	No		
DWNER TYPE:	Private	CONTACT:	Charlotte Russell 01271 831505		
SITE NAME:	Canonsleigh Abbey, Burlescombe				
DESIGNATION:	Scheduled Monument, LB grade II, CA	LIST ENTRY NUMBER:	1003830		
CONDITION:	Generally unsatisfactory with major localised problems	TREND:	Unknown		
PRINCIPAL VULNERABILITY:	Deterioration - in need of management	NEW ENTRY ?:	No		
OWNER TYPE:	Private, multiple owners	CONTACT:	Charlotte Russell 01271 831505		
ITE NAME:	Millsome Castle, Coldridge				
DESIGNATION:	Scheduled Monument	LIST ENTRY NUMBER:	1016227		
CONDITION:	Generally unsatisfactory with major localised problems	TREND:	Declining		
PRINCIPAL VULNERABILITY:	Scrub/tree growth	NEW ENTRY ?:	No		
OWNER TYPE:	Private	CONTACT:	Charlotte Russell 01271 831505		
ITE NAME:	Posbury camp, Castle Down, Crediton Hamlets				
DESIGNATION:	Scheduled Monument	LIST ENTRY NUMBER:	1003826		
CONDITION:	Generally satisfactory but with significant localised problems	TREND:	Declining		
PRINCIPAL VULNERABILITY:	Plant growth	NEW ENTRY?:	No		
OWNER TYPE:	Private	CONTACT:	Charlotte Russell 01271 831505		
RIORITY CATEGORIES Immediate risk of further rapid deterioration or loss of fabric; no solution agreed. Immediate risk of further rapid deterioration or loss of fabric; solution agreed but not yet implemented.	<ul> <li>D Slow decay; solution agreed but not yet implemented.</li> <li>E Under repair or in fair to good repair, but no user identified; or under threat of vacancy with no obvious new user (applicable only</li> </ul>	or Last year's prio illy shown in brack w use New Entry is r	ABBREVIATIONS CA Conservation Area brity category is LB Listed Building kets (otherwise, LPA Local Planning Authori noted). NP National Park RPG Registered Park and G SM Scheduled Monument		

SITE NAME:	Romano-British villa, Downes, near Crediton, Crediton Hamlets			
DESIGNATION:	Scheduled Monument	LIST ENTRY NUMBER:	1002668	
CONDITION:	Extensive significant problems	TREND:	Declining	
PRINCIPAL VULNERABILITY:	Other	NEW ENTRY?:	No	
OWNER TYPE:	Private	CONTACT:	Charlotte Russell 01271 831505	
SITE NAME:	Two Roman forts and two Roman camps at St A	ndrew's Hill, Cullom	pton	
DESIGNATION:	Scheduled Monument	LIST ENTRY NUMBER:	1019543	
CONDITION:	Extensive significant problems	TREND:	Declining	
PRINCIPAL VULNERABILITY:	Arable ploughing	NEW ENTRY?:	No	
OWNER TYPE:	Mixed, multiple owners	CONTACT:	Charlotte Russell 01271 831505	
SITE NAME:	Bowl barrow 260 metres north west of Putson C	Cross, Tiverton		
DESIGNATION:	Scheduled Monument	LIST ENTRY NUMBER:	1017132	
CONDITION:	Generally satisfactory but with minor localised problems	TREND:	Improving	
PRINCIPAL VULNERABILITY:	Arable clipping	NEW ENTRY?:	No	
OWNER TYPE:	Mixed, multiple owners	CONTACT:	Charlotte Russell 01271 831505	
SITE NAME:	Eggesford Castle, 640 metres north east of Egges	ford House, Wembw	orthy	
DESIGNATION:	Scheduled Monument LIST ENTRY NUMBER: 1016208		1016208	
CONDITION:	Extensive significant problems	TREND:	Declining	
PRINCIPAL VULNERABILITY:	Scrub/tree growth	NEW ENTRY?:	No	
OWNER TYPE:	Private	CONTACT:	Charlotte Russell 01271 831505	
SITE NAME:	Bowl barrow 130 metres north east of Burston 0	Cross, Zeal Monacho	rum	
DESIGNATION:	Scheduled Monument	LIST ENTRY NUMBER:	1015152	
CONDITION:	Extensive significant problems	TREND:	Declining	
PRINCIPAL VULNERABILITY:	Other	NEW ENTRY?:	No	
OWNER TYPE:	Private	CONTACT:	Charlotte Russell 01271 831505	
SITE NAME:	Bow			
DESIGNATION:	Conservation Area, 21 LBs	NEW ENTRY?:	No	
CONDITION:	Very bad	TREND:	No significant change	
VULNERABILITY:	Medium	CONTACT:	Sue Warren (LPA) 01884 234264	
SITE NAME:	Cullompton			
DESIGNATION:	Conservation Area, 46 LBs	NEW ENTRY ?:	No	
CONDITION:	Very bad	TREND:	Deteriorating	
VULNERABILITY:	Low	CONTACT:	Sue Warren (LPA) 01884 234264	
SITE NAME:	Tiverton			
	Tiverton Conservation Area, 194 LBs, 2 SMs	NEW ENTRY?:	No	
SITE NAME: DESIGNATION: CONDITION:		NEW ENTRY?: TREND:	No Deteriorating	

#### PRIORITY CATEGORIES

#### Immediate risk of further rapid deterioration or loss of fabric; no А

- B Immediate risk of further rapid deterioration or loss of fabric; solution agreed.
   C Slow decay; no solution agreed.

 D Slow decay; solution agreed but F not yet implemented.
 E Under repair or in fair to good repair, but no user identified; or under threat of vacancy with no obvious new user (applicable only to buildings capable of beneficial use) use).

Repair scheme in progress and (where applicable) end use or user identified; or functionally redundant buildings with new use agreed but not yet implemented.

NOTE Last year's priority category is shown in brackets (otherwise, New Entry is noted).

- CA Conservation Area LB Listed Building LPA Local Planning Authon NP National Park RPG Registered Park and 0 SM Scheduled Monumen UA Unitary Authority WHS World Heritage Site Conservation Area Listed Building Local Planning Authority National Park Registered Park and Garden Scheduled Monument

#### NORTH DEVON

	SITE NAME:	Old School Coffee House Formerly Horwoods School, Church Lane, Barnstaple	This two storey grade II* listed school house has been in single use, first as a school and then as a coffee shop since the C17. Despite being restored at the beginning of the
and the second	DESIGNATION:	Listed Building grade II*, CA	C20, it retains many original features and an intact internal layout. The building has not been in active use for
© Historic England	CONDITION:	Fair	approximately three years. The new owner initially planned to subdivide the building into two units which would cause
	OCCUPANCY:	Vacant/not in use	harm, but current proposals are now to use the building
	PRIORITY CATEGORY:	D (C)	a single domestic unit.
	OWNER TYPE:	Charity (non-heritage)	
	LIST ENTRY NUMBER:	1385105	Contact: Catherine Marlow 0117 975 0732

Hall House, Bishop's Tawton

Listed Building grade II\*

Part occupied/part in use

Poor

C (C)

Private

1106670

A

SITE NAME:	The Guildhall, High Street, Barnstaple	1826 Guild Hall. Courtroom with gallery at first floor. Council chamber. Mayor's room at ground floor. Civic
DESIGNATION:	Listed Building grade II*, CA	building adjacent to pannier market at core of conservation area. Repairs required to architectural detailing on exterior;
CONDITION:	Fair	difficult junction with C20 first floor extension and pannier market makes maintenance in this area difficult. Structural
OCCUPANCY:	Occupied/in use	movement of galleries currently unresolved. Uses
PRIORITY CATEGORY:	C (New entry)	restricted due to fixed furniture and layout, although potential improvements under discussion.
OWNER TYPE:	Local authority	
LIST ENTRY NUMBER:	1385188	Contact: Catherine Marlow 0117 975 0732

Built circa 1846-50 by Philip Hardwick, with a rear range by

RD Gould. The house lies within an estate, and there are

several other listed structures within the vicinity. The main range is generally in a fair condition. The rear range is still in

poor condition, though the roof is weathertight. The

owners are very gradually addressing the repair issues.

© Historic England



SITE NAME:

DESIGNATION:

CONDITION:

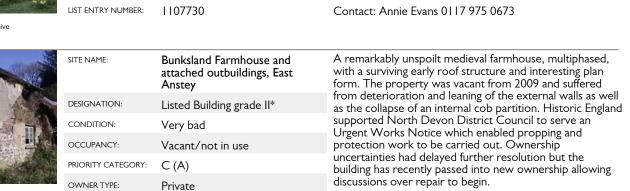
OCCUPANCY:

OWNER TYPE:

PRIORITY CATEGORY:

LIST ENTRY NUMBER:

© Historic England Archive



© Historic England



SITE NAME:	Broomham Farmhouse, King's Nympton	Early C16 longhouse with later additions. The roof was re- thatched with Historic England grant aid in 2013.
DESIGNATION:	Listed Building grade II*	Improvements have permitted the family to return to the house, and work is very gradually continuing, but further
CONDITION:	Poor	structural work is still required.
OCCUPANCY:	Part occupied/part in use	
PRIORITY CATEGORY:	F (F)	
OWNER TYPE:	Private	
LIST ENTRY NUMBER:	1152877	Contact: Annie Evans 0117 975 0673

PRIORITY CATEGORIES

© Historic England Archive

- Immediate risk of further rapid deterioration or loss of fabric; no
- solution agreed. Immediate risk of further rapid В
- deterioration or loss of fabric; solution agreed but not yet implemented.
- С Slow decay; no solution agreed.
- Slow decay; solution agreed but F not yet implemented. Under repair or in fair to good

D

Е

repair, but no user identified; or under threat of vacancy with no obvious new user (applicable only to buildings capable of beneficial use)

Repair scheme in progress and (where applicable) end use or user identified; or functionally redundant buildings with new use agreed but not yet implemented.

NOTE Last year's priority category is shown in brackets (otherwise, New Entry is noted).

Contact: Annie Evans 0117 975 0673

# ABBREVIATIONS

- Conservation Area Listed Building
- LB I PA
  - Local Planning Authority National Park
- NP RPG
  - Registered Park and Garden Scheduled Monument
- SM ΪA

WHS

Unitary Authority World Heritage Site

Laste	SITE NAME:	Church of St James, Arlington	Parish church. Late CI5 or early CI6 tower with some
	DESIGNATION:	Listed Place of Worship grade II*	C19 work. Set in the landscape of Arlington Court, which is owned by the National Trust. Options are being
	CONDITION:	Poor	explored by the very small congregation, possibly in conjunction with the neighbouring National Trust. Blocked
	PRIORITY CATEGORY:	A (A)	downpipes are causing significant damage to the interior
A mail	OWNER TYPE:	Religious organisation	and roofing repairs are also required. In 2022 it was noted that a significant programme of works had been carried
	LIST ENTRY NUMBER:	1106820	out. To be inspected.
			Contact: Annie Evans 0117 975 0673

© Historic England

SITE NAME:	Church of the Good Chapel, Umberleigh, Chittlehampton	Small timber framed and clad church built in 1874 as a temporary structure on land rented from the railway
DESIGNATION:	Listed Place of Worship grade II	company, at the expense of the then rector, Revd. Robert Trefusis, bought for the village in 1948. single open hall with
CONDITION:	Very bad	step up to Chancel, South Porch & Vestry to the north. Tiled roof and plain interior with simple arch-braced roof
PRIORITY CATEGORY:	A (New entry)	structure. In very poor condition due to water ingress and
OWNER TYPE: Rel	Religious organisation	rot and at risk of collapse.
LIST ENTRY NUMBER:	1079492	Contact: Annie Evans 0117 975 0673

© Historic England

	SITE NAME:	Church of St John the Baptist, East Down	Parish church sited adjacent to the manor house. Surviving C13 fabric to tower, C15 south aisle and some C19 work.
	DESIGNATION:	Listed Place of Worship grade II*	The congregation is steadily working through repairs. Roof repairs were completed under the National Lottery
	CONDITION:	Poor	Heritage Fund and Historic England Repair Grants for Places of Worship scheme in 2005. Tower is very damp
	PRIORITY CATEGORY:	A (A)	and has structural issues with significant cracking. Condition
	OWNER TYPE:	Religious organisation	of windows also remains poor.
	LIST ENTRY NUMBER:	63326	Contact: Annie Evans 0117 975 0673

© Historic England

	SITE NAME:	Parish Church of Holy Trinity, Church Road, Ilfracombe	Large parish church. Early tower with church enlarged in the 1320s and again in the C15. Problems with roof and
	DESIGNATION:	Listed Place of Worship grade I, CA	gutters led to water penetration and subsequent damage of internal fabric. The congregation has been in discussions with Historic England and has repaired the eastern roofs
	CONDITION:	Poor	with a Listed Places of Worship Roof Repairs Grant. However the tower (with Norman stonework) and west
	PRIORITY CATEGORY:	C (C)	end of the church, including windows with notable Kempe
	OWNER TYPE:	Religious organisation	glass, remain in poor condition.
	LIST ENTRY NUMBER:	1208207	Contact: Annie Evans 0117 975 0673

© Historic England



SITE NAME:	Church of St Michael, Marwood	Parish church. C13 fabric to chancel with two lancets to north side and pointed south doorway. South transept wi single lancet in east wall and unmoulded pointed arch into nave. Battered plinth in north aisle indicates former north
DESIGNATION:	Listed Place of Worship grade I, CA	
CONDITION:	Poor	transept and original cruciform plan. Cracked ridge tiles and missing slates. Rainwater goods need overhauling.
PRIORITY CATEGORY:	C (C)	Internal damp staining to walls. Bench ends with active
OWNER TYPE:	Religious organisation	insect infestation. Vegetation growth on stonework to tower, vestry chimney and north aisle wall.
LIST ENTRY NUMBER:	1107157	Contact: Annie Evans 0117 975 0673

© Historic England

# PRIORITY CATEGORIES

## Immediate risk of further rapid deterioration or loss of fabric; no А

- Immediate risk of further rapid deterioration or loss of fabric; solution agreed but not yet В implemented.
- C Slow decay; no solution agreed.
- D Slow decay; solution agreed but F not yet implemented.
   E Under repair or in fair to good repair, but no user lidentified; or under threat of vacancy with no obvious new user (applicable only to buildings capable of beneficial use) use).

Repair scheme in progress and (where applicable) end use or user identified; or functionally redundant buildings with new use agreed but not yet implemented.

NOTE Last year's priority category is shown in brackets (otherwise, New Entry is noted).

- CA Conservation Area LB Listed Building LPA Local Planning Authon NP National Park RPG Registered Park and 0 SM Scheduled Monumen UA Unitary Authority WHS World Heritage Site Conservation Area Listed Building Local Planning Authority National Park Registered Park and Garden Scheduled Monument

41-10	SITE NAME:	Church of St Rumon, Romansleigh	Anglican parish church of 1868 by Edward Ashworth, in Decorated and Perpendicular style. Coursed and squared
	DESIGNATION:	Listed Place of Worship grade II	local rubble, slate roofs with copings. Nave, chancel, north vestry, south porch; west tower rebuilt in 1887 but using
	CONDITION:	Fair	some re-used earlier material. Good stained glass of 1953 and 1959 by James Peterson (Associate of the Royal
	PRIORITY CATEGORY:	C (New entry)	College of Art) of Bideford. Tower is damp with
	OWNER TYPE:	Religious organisation	consequent damage and falling stone from Beer stone dressings and stringcourses. Rainwater goods also poor.
	LIST ENTRY NUMBER:	7 30	Contact: Annie Evans 0117 975 0673

© Historic England

	SITE NAME:	Church of St John, Satterleigh and Warkleigh	Parish church, sited in a farmyard. Damp has caused deterioration of the fabric and significant works are
	DESIGNATION:	Listed Place of Worship grade II*	needed. The east end of the south aisle has cracking and there is some structural movement in the fabric.
	CONDITION:	Poor	
	PRIORITY CATEGORY:	C (C)	
	OWNER TYPE:	Religious organisation	
	LIST ENTRY NUMBER:	1258818	Contact: Annie Evans 0117 975 0673

© Historic England

4	SITE NAME:	Church of St Mary Magdalene, The Churchyard, South Molton	Large parish church mainly C15, restored in C19. The stonework has started to decay and the roofs are in b		
	DESIGNATION:	Listed Place of Worship grade I, CA	condition. Water ingress to the interior is causing continuing damage. The church was awarded a maximum Listed Places of Worship Roof Repairs Grant and during		
	CONDITION:	Poor	2018 the south aisle, south transept and Lady Chapel roofs were re-slated. Timber flooring has also been repaired.		
	PRIORITY CATEGORY:	С (В)	Further funding is still required.		
	OWNER TYPE:	Religious organisation			
	LIST ENTRY NUMBER:	1317855	Contact: Annie Evans 0117 975 0673		

© Historic England

	SITE NAME:	Church of St Bartholomew, Stoke Rivers	Parish church. Mainly late C15 to early C16 but may be some earlier fabric. Some C18 work survives. Main
	DESIGNATION:	Listed Place of Worship grade I	restoration in 1880s and in 1905, but possibly some earlier restoration work of 1831. Stone rubble with stone
	CONDITION:	Poor	dressings. Slate roofs with coped gabled ends. West tower, nave, chancel, south aisle and south porch. There has been
	PRIORITY CATEGORY:	C (C)	work to the chancel south gutter but an overhaul of other
	OWNER TYPE:	Religious organisation	rainwater goods is still needed. Poor drainage. Roofs reported to be in a poor condition. Tower is damp with
	LIST ENTRY NUMBER:	1107658	vegetation growth and tower internal timbers are also reported to be poor.

#### © Historic England

Contact: Annie Evans 0117 975 0673

SITE NAME:	Barnstaple Castle, Barnstaple		
DESIGNATION:	Scheduled Monument, part in CA	LIST ENTRY NUMBER:	1020922
CONDITION:	Generally satisfactory but with significant localised problems	TREND:	Declining
PRINCIPAL VULNERABILITY:	Vandalism	NEW ENTRY?:	No
OWNER TYPE:	Local authority	CONTACT:	Charlotte Russell 01271 831505
SITE NAME:	Hillfort on Whitechapel Moors, 640 metres north	east of Garliford M	ill, Bishop's Nympton
SITE NAME: DESIGNATION:	Hillfort on Whitechapel Moors, 640 metres north Scheduled Monument	east of Garliford M	ill, Bishop's Nympton 1016214
DESIGNATION:	Scheduled Monument Generally satisfactory but with minor localised	LIST ENTRY NUMBER:	1016214

#### PRIORITY CATEGORIES

Immediate risk of further rapid deterioration or loss of fabric; no А

Immediate risk of further rapid deterioration or loss of fabric; solution agreed but not yet В implemented.

C Slow decay; no solution agreed.

D Slow decay; solution agreed but F not yet implemented.
 E Under repair or in fair to good repair, but no user lidentified; or under threat of vacancy with no obvious new user (applicable only to buildings capable of beneficial use)

use).

Repair scheme in progress and (where applicable) end use or user identified; or functionally redundant buildings with new use agreed but not yet implemented.

NOTE Last year's priority category is shown in brackets (otherwise, New Entry is noted).

- CA Conservation Area LB Listed Building LPA Local Planning Authon NP National Park RPG Registered Park and 0 SM Scheduled Monumen UA Unitary Authority WHS World Heritage Site

  - Conservation Area Listed Building Local Planning Authority National Park Registered Park and Garden Scheduled Monument

SITE NAME:	Round barrow cemetery 500 metres east of Little	Bray Cross, Bratto	n Fleming	
DESIGNATION:	Scheduled Monument	LIST ENTRY NUMBER:	1017137	
CONDITION:	Generally unsatisfactory with major localised problems	TREND:	Declining	
PRINCIPAL VULNERABILITY:	Stock erosion - extensive	NEW ENTRY?:	No	
OWNER TYPE:	Private, multiple owners	CONTACT:	Charlotte Russell 01271 831505	
SITE NAME:	Wayside cross known as Eastacott Cross or the St	Wayside cross known as Eastacott Cross or the Stonen Hammer, Chittlehampton		
DESIGNATION:	Scheduled Monument, LB grade II	LIST ENTRY NUMBER:	1013727	
CONDITION:	Generally satisfactory but with significant localised problems	TREND:	Declining	
PRINCIPAL VULNERABILITY:	Vehicle damage/erosion - moderate	NEW ENTRY ?:	No	
OWNER TYPE:	Local authority	CONTACT:	Charlotte Russell 01271 831505	
SITE NAME:	Hillfort 400 metres north west of Woodhouse, Qu	ueen's Nympton		
DESIGNATION:	Scheduled Monument	LIST ENTRY NUMBER:	1015463	
CONDITION:	Extensive significant problems	TREND:	Declining	
PRINCIPAL VULNERABILITY:	Arable ploughing	NEW ENTRY?:	No	
OWNER TYPE:	Private	CONTACT:	Charlotte Russell 01271 831505	
SITE NAME:	Two bowl barrows 100 metres east of Catkill Cro	ss, Rose Ash		
DESIGNATION:	Scheduled Monument	LIST ENTRY NUMBER:	1015145	
CONDITION:	Generally satisfactory but with significant localised problems	TREND:	Declining	
PRINCIPAL VULNERABILITY:	Animal burrowing - moderate	NEW ENTRY?:	No	
OWNER TYPE:	Private	CONTACT:	Charlotte Russell 01271 831505	
SITE NAME:	Bowl barrow 225 metres south east of Elworthy C	ross, Witheridge		
DESIGNATION:	Scheduled Monument	LIST ENTRY NUMBER:	1016650	
CONDITION:	Generally satisfactory but with minor localised problems	TREND:	Declining	
PRINCIPAL VULNERABILITY:	Scrub/tree growth	NEW ENTRY?:	No	
OWNER TYPE:	Private	CONTACT:	Charlotte Russell 01271 831505	
SITE NAME:	Bowl barrow 300 metres north west of Witheridg	e Moor Cross (wes	t), Witheridge	
DESIGNATION:	Scheduled Monument	LIST ENTRY NUMBER:	1016652	
CONDITION:	Extensive significant problems	TREND:	Declining	
PRINCIPAL VULNERABILITY:	Bracken	NEW ENTRY?:	No	
OWNER TYPE:	Private, multiple owners	CONTACT:	Charlotte Russell 01271 831505	
SITE NAME:	Bowl barrow 610 metres south east of Elworthy C	ross, Witheridge		
DESIGNATION:	Scheduled Monument	LIST ENTRY NUMBER:	1016651	
CONDITION:	Extensive significant problems	TREND:	Declining	
PRINCIPAL VULNERABILITY:	Bracken	NEW ENTRY?:	No	
OWNER TYPE:	Private, multiple owners	CONTACT:	Charlotte Russell 01271 831505	

# PRIORITY CATEGORIES

#### Immediate risk of further rapid deterioration or loss of fabric; no А

- B Immediate risk of further rapid deterioration or loss of fabric; solution agreed.
   C Slow decay; no solution agreed.

 D Slow decay; solution agreed but F not yet implemented.
 E Under repair or in fair to good repair, but no user identified; or under threat of vacancy with no obvious new user (applicable only to buildings capable of beneficial use) use).

Repair scheme in progress and (where applicable) end use or user identified; or functionally redundant buildings with new use agreed but not yet implemented.

NOTE Last year's priority category is shown in brackets (otherwise, New Entry is noted).

- CA Conservation Area LB Listed Building LPA Local Planning Authon NP National Park RPG Registered Park and 0 SM Scheduled Monumen UA Unitary Authority WHS World Heritage Site
  - Conservation Area Listed Building Local Planning Authority National Park Registered Park and Garden Scheduled Monument

#### HERITAGE AT RISK 2022 / SOUTH WEST / NORTH DEVON / SOUTH HAMS

SITE NAME:	Bowl barrow on Dart Raffe Moor lying 550 met	res south west of Bro	adridge Farm, Witheridge
DESIGNATION:	Scheduled Monument	LIST ENTRY NUMBER:	1015150
CONDITION:	Extensive significant problems	TREND:	Declining
PRINCIPAL VULNERABILITY:	Other	NEW ENTRY?:	No
OWNER TYPE:	Private	CONTACT:	Charlotte Russell 01271 831505
SITE NAME:	llfracombe		
DESIGNATION:	Conservation Area, 119 LBs	NEW ENTRY?:	No
CONDITION:	Poor	TREND:	No significant change
VULNERABILITY:	High	CONTACT:	Collette Hall (LPA) 01271 388352

# SOUTH HAMS

	SITE NAME:	Deer Park wall at Berry Pomeroy Castle, Berry Pomeroy	Medieval deer park wall, extended in the C16. Neglected, heavily overgrown with ivy and partially collapsed in places. The estate has prepared a condition survey in order to understand and monitor mechanisms of decay and to
	DESIGNATION:	Listed Building grade II*	prioritise repairs. A pilot repair scheme was undertaken in 2013/14 with funding from Natural England. This was
	CONDITION:	Poor	extended in 2014/15 and a team from the estate continues
	OCCUPANCY:	N/A	to make repairs for a period every summer. There have
	PRIORITY CATEGORY:	F (F)	been some further areas of collapse and as of 2020 work is still required to stabilise other sections, but steady progress
	OWNER TYPE:	Private	is being made.
© Historic England	LIST ENTRY NUMBER:	1108572	Contact: Annie Evans 0117 975 0673
	SITE NAME:	Week, Berry Pomeroy	Small house reduced in size and now derelict. C16, date
	DESIGNATION:	Listed Building grade II*	1584 on interior plasterwork now removed to Totnes museum. Also barn at right angles. Stone rubble walls with
A DECEMBER OF STREET, STRE	CONDITION:	Poor	gabled ends, new slate roof and concrete ring-beam replacing scantle roof. Originally L-shaped on plan but
	OCCUPANCY:	Part occupied/part in use	south wing replaced by a linhay. South east wall partly
	PRIORITY CATEGORY:	D (D)	rebuilt in blockwork. No first floor, stair or glazing, wall footings concreted, ground level raised at north sides.
	OWNER TYPE:	Private	Condition stable but vulnerable. Historic England is in discussion with owner and lessee regarding repair and
			alsolission with owner and lessee regarding repair and

Old Postern, Dartington

Listed Building grade II\*

Vacant/not in use

Charity (non-heritage)

Poor

E (E)

1219732

© Historic England



SITE NAME:

DESIGNATION:

CONDITION:

OCCUPANCY:

OWNER TYPE:

PRIORITY CATEGORY:

LIST ENTRY NUMBER:

© Historic England



		Contact: Jenny Chesher 0117 975 0686
SITE NAME:	Yarde Farmhouse, Malborough	Late C16 evolved manor house. The house, its detached
DESIGNATION:	Listed Building grade I	kitchen and also the early C18 chamber block are now wind and weathertight externally. The greatest area of
CONDITION:	Fair	uncertainty remains the interior of the lodging range and the important painted hangings whose conservation and
OCCUPANCY:	Part occupied/part in use	future display are not resolved.
PRIORITY CATEGORY:	C (C)	
OWNER TYPE:	Private	
LIST ENTRY NUMBER:	1108479	Contact: Annie Evans 0117 975 0673

© South Hams District Council

#### PRIORITY CATEGORIES

Immediate risk of further rapid deterioration or loss of fabric; no А

- solution agreed. Immediate risk of further rapid deterioration or loss of fabric; В solution agreed but not yet implemented.
- C Slow decay; no solution agreed.
- Slow decay; solution agreed but F not yet implemented.

D

Е

Under repair or in fair to good repair, but no user identified; or under threat of vacancy with no obvious new user (applicable only to buildings capable of beneficial use).

Repair scheme in progress and (where applicable) end use or user identified; or functionally redundant buildings with new use agreed but not yet implemented.

NOTE Last year's priority category is shown in brackets (otherwise, New Entry is noted).

Contact: Annie Evans 0117 975 0673

A late medieval house of considerable importance and complexity. Formerly the parsonage, extended and remodelled in the 1860s and in 1928-9 by Rex Gardner for

the Elmhirsts; most recently the building has provided

Concerns about the poor condition of its slate roof

repairs commenced in early 2021. Historic England

covering led to its closure in November 2018, Listed

accommodation for the Schumacher College at Dartington.

building consent has been granted for comprehensive roof repairs, a temporary roof covering has been erected and

maintains involvement with the project's technical aspects.

- CA LB
- I PA
- Conservation Area Listed Building Local Planning Authority National Park NP
- RPG Registered Park and Garden Scheduled Monument
- SM
- UA Unitary Authority WHS World Heritage Site

	SITE NAME:	39, The High Street, Totnes	Fine C17 plasterwork and interior threatened by poor
	DESIGNATION:	Listed Building grade II*	condition of roof and opening up of floor on the second floor. Ground floor is a shop. Upper floors are unoccupied
	CONDITION:	Poor	and in need of repair and new services. Recent work has addressed slipped slates and repaired windows to High Street frontage, although more work is required to address the roof and interiors. There is increased concern about the condition of the building and Historic England has been
	OCCUPANCY:	Part occupied/part in use	
	PRIORITY CATEGORY:	C (C)	
	OWNER TYPE:	Private	in discussion with the Local Authority.
	LIST ENTRY NUMBER:	1236133	Contact: Annie Evans 0117 975 0673

© Historic England

	SITE NAME:	Fort Bovisand, Wembury	Major CI9 fort complex forming part of the ring of
	DESIGNATION:	Scheduled Monument, 2 LBs	defences around Plymouth. Most recently used as a base for training divers, it is now disused. A scheme for
	CONDITION:	Poor	resdiential conversion with significant levels of public access and interpretation has been agreed and planning
	OCCUPANCY:	Vacant/not in use	permission was granted in 2017. Groundworks have now
	PRIORITY CATEGORY:	D (D)	commenced on site, and minor variations to the consented scheme are being made to accomodate recently uncovered
	OWNER TYPE:	Charity (heritage)	geological constraints.
	LIST ENTRY NUMBER:	1002584	Contact: Simon Hickman 0117 975 0717

© Historic England Archive

© Historic England

© Historic England



Late C17 to early C18 formal terraced to Langdon Court, SITE NAME: Garden wall, steps and gate the layout little altered since the early C18. Terraces piers south of Langdon Court Hotel, Langdon, Wembury extend south from the house on rising ground, with central axial path and connecting steps. Enclosed by walls to the Listed Building grade II\*, RPG east, south and west. The northern (larger) terrace has DESIGNATION: grade II C17 gate piers and gates in the east and west walls and a central pool. A programme of phased repairs to the walls CONDITION: Fair was only partially completed by the time the property was OCCUPANCY: N/A put on the market in November 2020. At the beginning of June 2021 it was marked as being under offer. PRIORITY CATEGORY: F (F) OWNER TYPE: Private LIST ENTRY NUMBER: 1169143 Contact: Jenny Chesher 0117 975 0686

	SITE NAME:	Pair of garden houses south of Langdon Court Hotel, Langdon, Wembury	Early C18 gazebos standing at the junction of the northern and southern terraces in the late C17 to early C18 formal terraced garden to the south of the house. Extensive
	DESIGNATION:	Listed Building grade II*, RPG grade II	repairs have been undertaken to the building exteriors and an application was made in 2014 for their alteration to be used as ancillary accommodation to the hotel in the main
	CONDITION:	Fair	house. This was finally approved in July 2018 but has not yet been implemented. The hotel closed in April 2020 and
	OCCUPANCY:	Vacant/not in use	was put on the market in November 2020. At the
	PRIORITY CATEGORY:	F (F)	beginning of June 2021 it was recorded as being under offer.
	OWNER TYPE:	Private	
	LIST ENTRY NUMBER:	1108587	Contact: Jenny Chesher 0117 975 0686

D

Е

SITE NAME:	Watch House battery and ditch, Wembury	Constructed First and Sec
DESIGNATION:	Scheduled Monument, LB grade II	to a private vacant and s hand but no
CONDITION:	Very bad	
OCCUPANCY:	Vacant/not in use	
PRIORITY CATEGORY:	A (A)	
OWNER TYPE:	Government or agency	
LIST ENTRY NUMBER:	1002585	Contact: An

d 1904 but utilising an 1860s ditch system, with cond World War additions. The site was leased company until 2009, and since then has been subject to vandalism. Recording has been put in o options for repair/reuse have been agreed.

© Historic England

Contact: Annie	Evans	0117	975 0673	

# PRIORITY CATEGORIES

- Immediate risk of further rapid deterioration or loss of fabric; no А
- solution agreed. Immediate risk of further rapid deterioration or loss of fabric; В solution agreed but not yet implemented.
- C Slow decay; no solution agreed.
- Slow decay; solution agreed but  $\ \ F$  not yet implemented.
- Under repair or in fair to good repair, but no user identified; or under threat of vacancy with no obvious new user (applicable only to buildings capable of beneficial use).

Repair scheme in progress and (where applicable) end use or user identified; or functionally redundant buildings with new use agreed but not yet implemented.

NOTE Last year's priority category is shown in brackets (otherwise, New Entry is noted).

- CA LB
- I PA
- Conservation Area Listed Building Local Planning Authority National Park NP
- RPG Registered Park and Garden Scheduled Monument
- SM
- UA WHS Unitary Authority World Heritage Site

	SITE NAME:	Church of St Mary, Berry Pomeroy	Parish church. Rebuilt in C15 restored in the late C17 and 1878 to 1879. Tower has C13 or C14 west doorway.
	DESIGNATION:	Listed Place of Worship grade I	Stone rubble with freestone dressings and slate roofs, tower rendered. Nave and chancel in one. The church is
	CONDITION:	Poor	generally very well maintained and a number of significal repairs have been undertaken. Despite this, the tower remains damp with problems with the render, and the main roofs also need work. The congregation applied in last round of grants for Places of Worship Scheme from
	PRIORITY CATEGORY:	C (C)	
	OWNER TYPE:	Religious organisation	
	LIST ENTRY NUMBER:	1108535	the National Lottery Heritage Fund but was unsuccessful.
			Contact: Annie Evans 0117 975 0673

© Historic England

DESIGNATION: CONDITION: PRIORITY CATEGORY:	Church of St Lawrence, Bigbury	A C14 and C15 church much rebuilt by Sedding in the C19.	
	DESIGNATION:	Listed Place of Worship grade II*	Nave, chancel, north aisle, south transept, south porch, west tower with spire. Re-pointing of the damp tower and
	CONDITION:	Poor	spire is complete, and work to the interior of the tower are underway with rehanging of the bells. The congregation has
	PRIORITY CATEGORY:	D (D)	done a lot of work to improve the fabric in recent years,
	OWNER TYPE:	Religious organisation	although penetrating damp remains an issue to walls and floor. Rainwater goods again require attention.
	LIST ENTRY NUMBER:	1325078	Contact: Annie Evans 0117 975 0673

© Historic England

Por	SITE NAME:	Church of St Michael, Main Street, Blackawton	Parish church. C14 chancel and possibly tower; nave and aisle rebuilt c later C15 or early C16. Restored in 1887,
	DESIGNATION:	Listed Place of Worship grade I	1893, 1895 and 1898. Local shale rubble with granite and some red sandstone dressings slate roof. Church roofs are
	CONDITION:	Poor	all in good condition following a 2010 programme of rep However the tower masonry is damp and friable. Wate penetration is causing damage to embedded timber bea ends and internal finishes. Steeplejacks have undertaken
	PRIORITY CATEGORY:	C (C)	
	OWNER TYPE:	Religious organisation	ends and internal finishes. Steeplejacks have undertaken emergency tower repairs but it still needs further work.
	LIST ENTRY NUMBER:	1108023	Contact: Annie Evans 0117 975 0673

© Historic England

DESIGN COND PRIORI OWNE	SITE NAME:	Church of St Mary, Charleton	Parish church. C15 heavily restored in 1849-50. Slatestone
	DESIGNATION:	Listed Place of Worship grade II	rubble walls; windows largely of Caen stone, slate roofs. The fittings are all Victorian and the octagonal font, pulpit
	CONDITION:	Poor	and desk are also of Caen stone. Tower masonry is ve damp, although the parapet has been recently repointe
	PRIORITY CATEGORY:	C (C)	Rainwater goods rusting and undersized and failing to get
	OWNER TYPE:	Religious organisation	the water away from the church resulting in cracking and staining to the interior. Internal decorations are poor. The
	LIST ENTRY NUMBER:	1108510	church is generally well maintained but significant repairs need to be undertaken. The future of the building is
and the second second			need to be undertaken. The luture of the building is

© Historic England



SITE NAME:	Church of St Edmund, Fore Street, Kingsbridge	Large parish church of cruciform plan with transepts, north and south aisles to nave, chancel aisles and two-storey
DESIGNATION:	Listed Place of Worship grade I	south porch. The C13 tower remains, church was rebuilt and dedicated 1414. Restored and extended 1849 and
CONDITION:	Poor	1896. Internal decorations are in poor condition and have staining in numerous places. The congregation has ensured
PRIORITY CATEGORY:	D (C)	regular maintenance of the valley gutter since dry rot
OWNER TYPE:	Religious organisation	outbreaks in 2015 and 2018. Windows and stonework problems are urgent, particularly to the west end and a
LIST ENTRY NUMBER:	1165559	programme of repairs are planned. The north boundary wall has a significant outward lean.
		wai has a significant outward lean.

uncertain.

© Historic England

Contact: Annie Evans 0117 975 0673

Contact: Annie Evans 0117 975 0673

# PRIORITY CATEGORIES

- Immediate risk of further rapid deterioration or loss of fabric; no А
- solution agreed. Immediate risk of further rapid deterioration or loss of fabric; В solution agreed but not yet implemented.
- C Slow decay; no solution agreed.
- Slow decay; solution agreed but F not yet implemented.

D

Е

Under repair or in fair to good repair, but no user identified; or under threat of vacancy with no obvious new user (applicable only to buildings capable of beneficial use).

Repair scheme in progress and (where applicable) end use or user identified; or functionally redundant buildings with new use agreed but not yet implemented.

NOTE Last year's priority category is shown in brackets (otherwise, New Entry is noted).

# ABBREVIATIONS

- CA
- LB LPA
- Conservation Area Listed Building Local Planning Authority National Park NP
- RPG

- Registered Park and Garden Scheduled Monument SM
- UA Unitary Authority WHS World Heritage Site

86

	SITE NAME:	Church of the Blessed Virgin Mary, Rattery	Parish church. C13, enlarged in C15 by addition of aisles and enlargement of transepts. Restored probably c1860s.
	DESIGNATION:	Listed Place of Worship grade I	Roughcast stone with slate roofs. Internally the walls are entirely plastered with unique incised and painted
	CONDITION:	Poor	decoration. This has been affected by previous high lev roof leaks and more so from rising damp retained by h
	PRIORITY CATEGORY:	C (C)	cementitious external pointing which is causing significant
	OWNER TYPE:	Religious organisation	salt damage internally. The congregation has begun to plan a campaign of repair and to consider sources of funding.
	LIST ENTRY NUMBER:	1147626	Contact: Annie Evans 0117 975 0673

© Historic England

	SITE NAME:	Church of St Paul, Staverton	Early C14 church, largely rebuilt in the C15, with north and
	DESIGNATION:	Listed Place of Worship grade I	south aisles, western tower and two-storey porch. Very damp throughout with damage and white salts to tile floors
	CONDITION:	Poor	and evidence of beetle in pew platforms. High level water ingress, particularly at west end of aisles requires attention.
	PRIORITY CATEGORY:	C (C)	Rainwater goods require further work, particularly blocked
	OWNER TYPE:	Religious organisation	valley gutters at west end. Cracks in cement render. In need of stonework repair and repointing. Vestry roof poor.
	LIST ENTRY NUMBER:	1108524	Contact: Annie Evans 0117 975 0673

© Historic England

	SITE NAME:	Church of St Michael, Strete	Parish church in Perpendicular Gothic style built in 1836
-	DESIGNATION:	Listed Place of Worship grade II	with older tower. Cementitious render over local slate rubble. Single span Welsh slate roof over nave and aisles
	CONDITION:	Poor	with gabled ends and eaves brackets to moulded cast-iron gutters. Very damp tower. High level water penetration
	PRIORITY CATEGORY:	C (C)	with salts and damage to interior plaster and decoratior
	OWNER TYPE:	Religious organisation Ionger conceals water i	Access to the tower is poor and the internal boarding no longer conceals water ingress. Other works to the church
	LIST ENTRY NUMBER:	1165589	have been done but these issues have not been addressed.
			Contact: Annie Evans 0117 975 0673

© Historic England

#### SITE NAME: Hilltop enclosure known as Maristow Camp, 240 metres east of Middle Park House, Bickleigh DESIGNATION: LIST ENTRY NUMBER: Scheduled Monument 1019784 Generally unsatisfactory with major localised CONDITION: TREND: Declining problems PRINCIPAL VULNERABILITY: NEW ENTRY ?: No Forestry OWNER TYPE: Private CONTACT: Andy Crabb 01626 832093 Former priory church rebuilt 1430-60. Random Devonian SITE NAME: Church of St Mary, High Street, Totnes rubble with red sandstone dressings, some pale limestone dressings and parapets, and sandstone tower. Tower DESIGNATION: Listed Place of Worship grade I stonework is poor, needing extensive repointing. North aisle parapet and stonework decaying. Ground gutters CONDITION Poor poor. Rainwater goods need painting and vegetation PRIORITY CATEGORY: C (C) removed. Internal damage to windows from rusty ferramenta (iron work) and deteriorating paint throughout OWNER TYPE: Religious organisation due to damp. A phase of high level repairs was completed in 2021 focusing on the south elevation and tower LIST ENTRY NUMBER: 1236065 pinnacles, but as of 2022 substantial repairs are still needed. © Historic England Contact: Annie Evans 0117 975 0673

SITE NAME:	Medieval holy well known as St Ann's Well, 120 metres south of Holwell Farm, Bigbury			
DESIGNATION:	Scheduled Monument, LB grade II	LIST ENTRY NUMBER:	1019315	
CONDITION:	Generally unsatisfactory with major localised problems	TREND:	Declining	
PRINCIPAL VULNERABILITY:	Scrub/tree growth	NEW ENTRY?:	No	
OWNER TYPE:	Private	CONTACT:	Andy Crabb 01626 832093	

#### PRIORITY CATEGORIES

- Immediate risk of further rapid deterioration or loss of fabric; no А
- solution agreed. Immediate risk of further rapid В deterioration or loss of fabric; solution agreed but not yet implemented.
- С Slow decay; no solution agreed.
- Slow decay; solution agreed but  $\ \ F$  not yet implemented.

D

Е

use)

Under repair or in fair to good repair, but no user identified; or under threat of vacancy with no obvious new user (applicable only to buildings capable of beneficial

Repair scheme in progress and (where applicable) end use or user identified; or functionally redundant buildings with new use agreed but not yet implemented.

NOTE Last year's priority category is shown in brackets (otherwise, New Entry is noted).

- Conservation Area Listed Building CA LB
- LPA
- Local Planning Authority National Park NP
- RPG Registered Park and Garden Scheduled Monument
- SM
- UA Unitary Authority WHS World Heritage Site

	SITE NAME:	Church of St Peter, The Square, Ugborough	Large parish church, dubbed 'The Cathedral of the South Hams'. The north aisle roof has become porous allowing
	DESIGNATION:	Listed Place of Worship grade I	significant water ingress, threatening the integrity of medieval carved roof bosses. The congregation has
	CONDITION:	Poor	completed a phase of repair with a National Lottery Heritage Fund Grant for Places of Worship but the church
	PRIORITY CATEGORY:	C (C)	remains very damp. Further works are required,
	OWNER TYPE:	Religious organisation	particularly to address penetrating damp in the tower and at the east end.
	LIST ENTRY NUMBER:	1168309	Contact: Annie Evans 0117 975 0673

© Le Page Architects

SITE NAME:	Iron Age hillfort known as Wasteberry Camp, mec north west of Lyneham House, Brixton / Yealmpto		l post-medieval warren, 800 metres
DESIGNATION:	Scheduled Monument	LIST ENTRY NUMBER:	1020160
CONDITION:	Generally unsatisfactory with major localised problems	TREND:	Declining
PRINCIPAL VULNERABILITY:	Collapse	NEW ENTRY?:	No
OWNER TYPE:	Private	CONTACT:	Andy Crabb 01626 832093
SITE NAME:	Three bowl barrows 310 metres west of Home Fa	rm, forming part of	a round barrow cemetery, Charleto
DESIGNATION:	Scheduled Monument	LIST ENTRY NUMBER:	1019788
CONDITION:	Extensive significant problems	TREND:	Declining
PRINCIPAL VULNERABILITY:	Arable ploughing	NEW ENTRY?:	No
OWNER TYPE:	Private	CONTACT:	Andy Crabb 01626 832093
SITE NAME:	Two round barrows on Ridding Down, Cornwood	l	
DESIGNATION:	Scheduled Monument	LIST ENTRY NUMBER:	1002586
CONDITION:	Extensive significant problems	TREND:	Unknown
PRINCIPAL VULNERABILITY:	Levelling	NEW ENTRY?:	No
DWNER TYPE:	Private	CONTACT:	Andy Crabb 01626 832093
SITE NAME:	Hilltop enclosure and woodbanks in Chacegrove V Dartington	Vood, 540 metres r	north west of Dartington Hall,
DESIGNATION:	Scheduled Monument	LIST ENTRY NUMBER:	1020553
CONDITION:	Generally satisfactory but with significant localised problems	TREND:	Declining
PRINCIPAL VULNERABILITY:	Collapse	NEW ENTRY?:	No
OWNER TYPE:	Charity (non-heritage)	CONTACT:	Andy Crabb 01626 832093
SITE NAME:	Hilltop enclosures in North Wood, 780 metres NI	NW of Old Parsona	age Farm, Dartington
	Scheduled Monument	LIST ENTRY NUMBER:	1020381
JESIGINATION:			-
	Extensive significant problems	TREND:	Declining
designation: Condition: Principal Vulnerability:	Extensive significant problems Forestry	TREND: NEW ENTRY?:	Declining No
CONDITION: PRINCIPAL VULNERABILITY:			5
CONDITION: PRINCIPAL VULNERABILITY: OWNER TYPE:	Forestry	NEW ENTRY?: CONTACT:	No Andy Crabb 01626 832093
CONDITION: PRINCIPAL VULNERABILITY: DWNER TYPE: SITE NAME:	Forestry Charity (non-heritage)	NEW ENTRY?: CONTACT:	No Andy Crabb 01626 832093
CONDITION:	Forestry Charity (non-heritage) Hillfort and two bowl barrows at Halwell Camp, H	NEW ENTRY?: CONTACT:	No Andy Crabb 01626 832093
CONDITION: PRINCIPAL VULNERABILITY: DWNER TYPE: SITE NAME: DESIGNATION:	Forestry Charity (non-heritage) Hillfort and two bowl barrows at Halwell Camp, H Scheduled Monument Generally unsatisfactory with major localised	NEW ENTRY?: CONTACT: lalwell and Moreleig LIST ENTRY NUMBER:	No Andy Crabb 01626 832093 h 1019237

#### PRIORITY CATEGORIES

#### Immediate risk of further rapid deterioration or loss of fabric; no А

Immediate risk of further rapid deterioration or loss of fabric; solution agreed but not yet В

implemented. C Slow decay; no solution agreed.

D Slow decay; solution agreed but F not yet implemented.
 E Under repair or in fair to good repair, but no user lidentified; or under threat of vacancy with no obvious new user (applicable only to buildings capable of beneficial use)

use).

Repair scheme in progress and (where applicable) end use or user identified; or functionally redundant buildings with new use agreed but not yet implemented.

NOTE Last year's priority category is shown in brackets (otherwise, New Entry is noted).

- CA Conservation Area LB Listed Building LPA Local Planning Authon NP National Park RPG Registered Park and 0 SM Scheduled Monumen UA Unitary Authority WHS World Heritage Site Conservation Area Listed Building Local Planning Authority National Park Registered Park and Garden Scheduled Monument

SITE NAME:	D-Day landing craft maintenance site on the River Kingswear	Dart immediately t	o the south of Lower Noss Point,
DESIGNATION:	Scheduled Monument	LIST ENTRY NUMBER:	1021076
CONDITION:	Generally unsatisfactory with major localised problems	TREND:	Declining
PRINCIPAL VULNERABILITY:	Development requiring planning permission	NEW ENTRY ?:	No
OWNER TYPE:	Private	CONTACT:	Andy Crabb 01626 832093
SITE NAME:	Gomerock Tower, Kingswear		
DESIGNATION:	Scheduled Monument	LIST ENTRY NUMBER:	1003852
CONDITION:	Generally satisfactory but with significant localised problems	TREND:	Stable
PRINCIPAL VULNERABILITY:	Other	NEW ENTRY ?:	No
OWNER TYPE:	Private	CONTACT:	Annie Evans 0117 975 0673
SITE NAME:	Two ring cairns 330 metres south east of Coldhard	oour Cross, Loddis	well
DESIGNATION:	Scheduled Monument	LIST ENTRY NUMBER:	1014244
CONDITION:	Generally unsatisfactory with major localised problems	TREND:	Declining
PRINCIPAL VULNERABILITY:	Dumping	NEW ENTRY ?:	No
OWNER TYPE:	Private, multiple owners	CONTACT:	Andy Crabb 01626 832093
SITE NAME:	Hilltop enclosure 380 metres east of Middle Soar,	Malborough	
DESIGNATION:	Scheduled Monument	LIST ENTRY NUMBER:	1019533
CONDITION:	Extensive significant problems	TREND:	Declining
PRINCIPAL VULNERABILITY:	Arable ploughing	NEW ENTRY?:	No
OWNER TYPE:	Private	CONTACT:	Andy Crabb 01626 832093
SITE NAME:	Two hut circles and associated field systems and er	nclosure at Mouseh	ill Brake, Malborough
DESIGNATION:	Scheduled Monument	LIST ENTRY NUMBER:	1020573
CONDITION:	Generally satisfactory but with significant localised problems	TREND:	Improving
PRINCIPAL VULNERABILITY:	Plant growth	NEW ENTRY?:	No
OWNER TYPE:	Charity (heritage)	CONTACT:	Andy Crabb 01626 832093
SITE NAME:	Fort Charles, Salcombe		
DESIGNATION:	Scheduled Monument, LB grade II	LIST ENTRY NUMBER:	1020165
CONDITION:	Extensive significant problems	TREND:	Declining
PRINCIPAL VULNERABILITY:	Coastal erosion	NEW ENTRY?:	No
OWNER TYPE:	Private	CONTACT:	Annie Evans 0117 975 0673
SITE NAME:	Hut circle 1000 yards (915 metres) east of Colelan	id Bridge, Sparkwel	I
DESIGNATION:	Scheduled Monument	LIST ENTRY NUMBER:	1002596
CONDITION:	Generally satisfactory but with significant localised problems	TREND:	Declining
PRINCIPAL VULNERABILITY:	Plant growth	NEW ENTRY?:	No
OWNER TYPE:	Mixed, multiple owners	CONTACT:	Andy Crabb 01626 832093

#### PRIORITY CATEGORIES

# А

- B Immediate risk of further rapid deterioration or loss of fabric; solution agreed.
   C Slow decay; no solution agreed.

 Immediate risk of further rapid deterioration or loss of fabric; no solution agreed.
 D
 Slow decay; solution agreed but not yet implemented.
 F

 Immediate risk of further rapid deterioration or loss of fabric; solution agreed but not yet implemented.
 D
 Slow decay; solution agreed but not yet implemented.
 F

 Slow decay; solution agreed but deterioration or loss of fabric; solution agreed but not yet implemented.
 D
 Slow decay; solution agreed but under repair or in fair to good repair, but no user identified; or obvious new user (applicable only to buildings capable of beneficial user)

 use).

Repair scheme in progress and (where applicable) end use or user identified; or functionally redundant buildings with new use agreed but not yet implemented.

NOTE Last year's priority category is shown in brackets (otherwise, New Entry is noted).

- CA Conservation Area LB Listed Building LPA Local Planning Authon NP National Park RPG Registered Park and 0 SM Scheduled Monumen UA Unitary Authority WHS World Heritage Site
  - Conservation Area Listed Building Local Planning Authority National Park Registered Park and Garden Scheduled Monument

#### HERITAGE AT RISK 2022 / SOUTH WEST / SOUTH HAMS / TEIGNBRIDGE

SITE NAME:	Immersion bath associated with Leechwell holy we	ell, 40 metres north	east of Leechwell Cottage, Totnes
DESIGNATION:	Scheduled Monument	LIST ENTRY NUMBER:	1021390
CONDITION:	Generally unsatisfactory with major localised problems	TREND:	Declining
PRINCIPAL VULNERABILITY:	Plant growth - Notifiable plants	NEW ENTRY?:	No
OWNER TYPE:	Local authority	CONTACT:	Andy Crabb 01626 832093
SITE NAME:	Post-medieval deer park, medieval fishpond, and a Park, Sparkwell	C19 lead mine, ore	works and smelt mill at Boringdon
DESIGNATION:	Scheduled Monument and Listed Building grade II*	LIST ENTRY NUMBER:	1020565 and 1386330
CONDITION:	Extensive significant problems	TREND:	Improving
PRINCIPAL VULNERABILITY:	Collapse	NEW ENTRY?:	No
OWNER TYPE:	Mixed, multiple owners	CONTACT:	Andy Crabb 01626 832093
SITE NAME:	Woodbury Camp, Stoke Fleming		
DESIGNATION:	Scheduled Monument	LIST ENTRY NUMBER:	1019783
CONDITION:	Extensive significant problems	TREND:	Stable
PRINCIPAL VULNERABILITY:	Arable ploughing	NEW ENTRY?:	No
OWNER TYPE:	Private	CONTACT:	Andy Crabb 01626 832093
SITE NAME:	Hillfort known as Slapton Castle, Stokenham		
DESIGNATION:	Scheduled Monument	LIST ENTRY NUMBER:	1019236
CONDITION:	Extensive significant problems	TREND:	Declining
PRINCIPAL VULNERABILITY:	Arable ploughing	NEW ENTRY?:	No
OWNER TYPE:	Mixed, multiple owners	CONTACT:	Andy Crabb 01626 832093
SITE NAME:	Roman settlement site at Bantham Ham, Thurlesto	one	
DESIGNATION:	Scheduled Monument	LIST ENTRY NUMBER:	1019322
CONDITION:	Generally satisfactory but with significant localised problems	TREND:	Declining
PRINCIPAL VULNERABILITY:	Visitor erosion - moderate	NEW ENTRY?:	No
OWNER TYPE:	Private, multiple owners	CONTACT:	Andy Crabb 01626 832093
SITE NAME:	Hilltop enclosure at Yellowberries Copse, 430 met	tres west of Higher	Turtley, Ugborough
DESIGNATION:	Scheduled Monument	LIST ENTRY NUMBER:	1019325
CONDITION:	Generally satisfactory but with significant localised problems	TREND:	Declining
PRINCIPAL VULNERABILITY:	Other	NEW ENTRY?:	No
OWNER TYPE:	Private, multiple owners	CONTACT:	Andy Crabb 01626 832093

# TEIGNBRIDGE

	Ú.	
Balan	Confi	
R		
C. C. C. C.		

	SITE NAME:	Former stables to Stover House, Stover, Teigngrace	Built as stables, 1779. The stables were stripped out when they were superseded by a larger stable block in 1843, and
	DESIGNATION:	Listed Building grade II*, RPG grade II	were converted to a magnificent backdrop to the newly laid out gardens for the 11th Duke of Somerset. They are a key feature of Stover's grade II designed landscape. Now in
	CONDITION:	Very bad	very bad condition due to the spread and distortion of single ashlar front, rusting cramps, and water and
	OCCUPANCY:	Vacant/not in use	vegetation damage. Currently fenced off. Repairs are being
	PRIORITY CATEGORY:	D (D)	discussed as part of a wider improvement scheme to the adjoining park.
	OWNER TYPE:	Commercial company	
	LIST ENTRY NUMBER:	1308968	Contact: Annie Evans 0117 975 0673

© Teignbridge District Council

- PRIORITY CATEGORIES
- A Immediate risk of further rapid deterioration or loss of fabric; no
- solution agreed. Immediate risk of further rapid deterioration or loss of fabric; solution agreed but not yet В implemented.
- C Slow decay; no solution agreed.
- D Slow decay; solution agreed but F not yet implemented.
   E Under repair or in fair to good repair, but no user identified; or under threat of vacancy with no obvious new user (applicable only to buildings capable of beneficial use)

use).

- Repair scheme in progress and (where applicable) end use or user identified; or functionally redundant buildings with new use agreed but not yet implemented.
- NOTE Last year's priority category is shown in brackets (otherwise, New Entry is noted).

- CA Conservation Area LB Listed Building LPA Local Planning Authon NP National Park RPG Registered Park and 0 SM Scheduled Monumen UA Unitary Authority WHS World Heritage Site
  - Conservation Area Listed Building Local Planning Authority National Park Registered Park and Garden Scheduled Monument

		-	
	SITE NAME:	The Granite Lodge adjacent A38 approx 1550 metres NNW of Stover House, Teigngrace	Disused pedimented lodges, with linking screen, gates, and flank walls to former drive to Stover House. Likely c1830, possibly by Philip Hardwick. Banded rusticated granite
The The state	DESIGNATION:	Listed Building grade II*, RPG grade II	ashlar with slate roofs. South west lodge has had urgent strucural repair carried out. North east lodge in better condition, but vacant with graffiti on the internal plaster
	CONDITION:	Poor	wall. Connecting portico appears to be in reasonable condition but has not been closely inspected. Repairs are
	OCCUPANCY:	Vacant/not in use	being discussed as part of a wider scheme of improvements
	PRIORITY CATEGORY:	D (D)	to the park.
© Historic England	OWNER TYPE:	Local authority	
	LIST ENTRY NUMBER:	1308943	Contact: Annie Evans 0117 975 0673
	SITE NAME:	Church of St Mary the Virgin, Bickington	Parish church. C15 Nave, chancel, with early C16 north aisle, west tower restored in 1883-4 when the south wall,
	DESIGNATION:	Listed Place of Worship grade I	south porch, and east and west gables of north aisle were rebuilt. Devonian limestone, with granite detail in the
	CONDITION:	Poor	medieval work and Ham stone used in the C19. Slated roofs with lots of tingles. Tall tower with cementitious
No. I I I I I I I I I I I I I I I I I I I	PRIORITY CATEGORY:	C (C)	pointing and vegetation growth. Black and green staining to
	OWNER TYPE:	Religious organisation	east end at high level. There is some structural movement at the south east corner.
	LIST ENTRY NUMBER:	1097150	Contact: Annie Evans 0117 975 0673
© Historic England			
Million à	SITE NAME:	Church of St Michael, Ilsington, Teignbridge	Sizeable Anglican parish church. Chancel and transepts late C13 or early C14, south transept may be earlier. Nave and
	DESIGNATION:	Listed Place of Worship grade I, CA	aisles enlarged and partly rebuilt in C15 or early C16. Rendered stone walls where exposed, of granite and slatestone rubble. Tower of coursed granite rubble. Slated

© Historic England

	DESIGNATION:	Listed Place of Worship grade I, CA	Rendered stone walls where exposed, of granite and slatestone rubble. Tower of coursed granite rubble. Slated
	CONDITION:	Poor	roofs. Nave, transepts and chancel wagon roofs intersect over crossing as a fine ribbed vault. Very damp;
	PRIORITY CATEGORY:	C (C)	cementicious pointing and render trapping moisture in
	OWNER TYPE:	Religious organisation	walls and roofs nearing the end of their lives. Condition of interior has declined since last inspection in 2014 so added
	LIST ENTRY NUMBER:	1240794	to the Register in 2019.
			Contact: Annie Evans 0117 975 0673
	SITE NAME:	Church of St Thomas, Mamhead	Parish church. Probably C13 or earlier in origin with
	DESIGNATION:	Listed Place of Worship grade II*	surviving early windows in the chancel, CI5 three-bay north aisle, south transept (now the baptistery) probably
	CONDITION:	Fair	CI3 or CI4 but much altered, CI5 tower. CI9

© Historic England

SITE NAME:	Castle Dyke, Ashcombe / Dawlish		
DESIGNATION:	Scheduled Monument	LIST ENTRY NUMBER:	1004582
CONDITION:	Generally unsatisfactory with major localised problems	TREND:	Declining
PRINCIPAL VULNERABILITY:	Visitor erosion - moderate	NEW ENTRY?:	Yes
OWNER TYPE:	Private	CONTACT:	Charlotte Russell 01271 831505

#### PRIORITY CATEGORIES

#### Immediate risk of further rapid deterioration or loss of fabric; no А

D

Е

- Immediate risk of further rapid deterioration or loss of fabric; solution agreed but not yet В implemented.
- C Slow decay; no solution agreed.

Slow decay; solution agreed but F not yet implemented.

CONDITION:

OWNER TYPE:

PRIORITY CATEGORY:

LIST ENTRY NUMBER:

Fair

C (C)

1170048

Religious organisation

Under repair or in fair to good repair, but no user identified; or under threat of vacancy with no obvious new user (applicable only to buildings capable of beneficial use).

Repair scheme in progress and (where applicable) end use or user identified; or functionally redundant buildings with new use agreed but not yet implemented.

NOTE Last year's priority category is shown in brackets (otherwise, New Entry is noted).

# ABBREVIATIONS

restorations including one attributable to Anthony Salvin.

stonework and remove ivy were undertaken in 2017-2018; further work to high level stonework required.

Red sandstone and grey limestone rubble and red sandstone dressings and slate roofs. Works to repair

Contact: Annie Evans 0117 975 0673

- CA
- LB LPA
- Conservation Area Listed Building Local Planning Authority National Park NP RPG
- Registered Park and Garden Scheduled Monument SM
- UA Unitary Authority WHS World Heritage Site

SITE NAME:	Earthwork (poss	sibly civil war) on Bovey Heath, Bo	vey Tracey	
DESIGNATION:	Scheduled Monu	ment	LIST ENTRY NUMBER:	1002657
CONDITION:	Generally satisfac problems	ctory but with significant localised	TREND:	Declining
PRINCIPAL VULNERABILITY:	Scrub/tree grow	<i>r</i> th	NEW ENTRY ?:	No
OWNER TYPE:	Private, multiple	owners	CONTACT:	Charlotte Russell 01271 831505
SITE NAME:	Bishop's Palace,	Chudleigh		
DESIGNATION:	Scheduled Monu	ment, LB grade II*	LIST ENTRY NUMBER:	1008679
CONDITION:	Generally unsatis problems	factory with major localised	TREND:	Declining
PRINCIPAL VULNERABILITY:	Deterioration - in	n need of management	NEW ENTRY?:	No
OWNER TYPE:	Private		CONTACT:	Charlotte Russell 01271 831505
SITE NAME:	Earthwork enclo	osure south of Blackall's Copse, Exi	minster	
DESIGNATION:	Scheduled Monu	ment	LIST ENTRY NUMBER:	1004579
CONDITION:	Generally unsatis problems	factory with major localised	TREND:	Declining
PRINCIPAL VULNERABILITY:	Arable ploughing	5	NEW ENTRY?:	No
OWNER TYPE:	Private		CONTACT:	Charlotte Russell 01271 831505
SITE NAME:	Linear round bai	rrow cemetery at Castle Park, Alp	hington, Exminster	
DESIGNATION:	Scheduled Monument		LIST ENTRY NUMBER:	1012347
CONDITION:	Extensive signific	ant problems	TREND:	Declining
PRINCIPAL VULNERABILITY:	Arable ploughing	5	NEW ENTRY?:	No
OWNER TYPE:	Private		CONTACT:	Nick Russell 0117 975 0671
SITE NAME:	Kingskerswell M	anor House, Kingskerswell		
DESIGNATION:	Scheduled Monu	ment, LB grade II, CA	LIST ENTRY NUMBER:	1020875
CONDITION:	Extensive signific	ant problems	TREND:	Declining
PRINCIPAL VULNERABILITY:	Collapse		NEW ENTRY?:	No
OWNER TYPE:	Private, multiple	owners	CONTACT:	Charlotte Russell 01271 831505
SITE NAME:	Prehistoric field	system and settlements on Kerswo	ell Down and Whill	oorough Common, Kingskerswell
DESIGNATION:	Scheduled Monu	ment	LIST ENTRY NUMBER:	1021377
CONDITION:	Extensive signific	ant problems	TREND:	Declining
PRINCIPAL VULNERABILITY:	Scrub/tree grow	/th	NEW ENTRY?:	No
OWNER TYPE:	Mixed, multiple of	owners	CONTACT:	Charlotte Russell 01271 831505
	SITE NAME:	Oxton House, Kenton	In the mid-C19 t	he picturesque grounds comprised lawns peries, parkland and a lake. In the C20 th
	DESIGNATION:	Registered Park and Garden grade II, 7 LBs	Garden property was occupied by a school bet into apartments. The pleasure grounds	
	CONDITION:	Generally unsatisfactory with major localised problems	much of the park parkland planting	k is ploughed, with considerable loss of g.
	VULNERABILITY:	Medium		
	TREND:	Declining		
	NEW ENTRY?:	No		
	OWNER TYPE:	Private, multiple owners		
	LIST ENTRY NUMBER:	1001269	Contact: Jo McA	llister 0117 975 0696

#### PRIORITY CATEGORIES

- Immediate risk of further rapid deterioration or loss of fabric; no А
- B Immediate risk of further rapid deterioration or loss of fabric; solution agreed.
   C Slow decay; no solution agreed.
- D Slow decay; solution agreed but F not yet implemented.
   E Under repair or in fair to good repair, but no user identified; or under threat of vacancy with no obvious new user (applicable only to buildings capable of beneficial use)

use).

Repair scheme in progress and (where applicable) end use or user identified; or functionally redundant buildings with new use agreed but not yet implemented.

NOTE Last year's priority category is shown in brackets (otherwise, New Entry is noted).

- CA Conservation Area LB Listed Building LPA Local Planning Authon NP National Park RPG Registered Park and 0 SM Scheduled Monumen UA Unitary Authority WHS World Heritage Site Conservation Area Listed Building Local Planning Authority National Park Registered Park and Garden Scheduled Monument
- 92

#### HERITAGE AT RISK 2022 / SOUTH WEST / TEIGNBRIDGE / TORRIDGE

the second	SITE NAME:	Stover Park, Teigngrace	Late C18 gardens, pleasure grounds and park in divided
	DESIGNATION:	Registered Park and Garden grade II, 7 LBs	ownership. A large area of the park is run by the County Council as a country park and other parts developed as mineral workings. The main house and environs are in use
	CONDITION:	Generally unsatisfactory with major localised problems	as a school. The setting is under threat from development, including road widening and housing allocation. A parkland plan was produced through a Natural England Stewardship
	VULNERABILITY:	High	Scheme in 2014. An application to the National Lottery
	TREND:	Improving	Heritage Fund successfully secured funding for restoration works in 2020.
	NEW ENTRY ?:	No	
© Historic England	OWNER TYPE:	Mixed, multiple owners	
	LIST ENTRY NUMBER:	1001268	Contact: Jo McAllister 0117 975 0696

SITE NAME:	Bovey Tracey, Pottery Road, Bovey Tracey		
DESIGNATION:	Conservation Area, SM	NEW ENTRY?:	No
CONDITION:	Very bad	TREND:	No significant change
VULNERABILITY:	Low	CONTACT:	Maureen Pearce (LPA) 01626 215705

# TORRIDGE

	SITE NAME:	Market House, South Street, Great Torrington	Market building dating to 1842 facing onto High Street. Two storeys. Lower storey rusticated openings, upper storey
	DESIGNATION:	Listed Building grade II*, CA	has lonic pilasters and three round-head sash windows with glazing bars. Bell-cote with four Tuscan columns
	CONDITION:	Poor	supporting small dome currently removed due to very poor condition, but reinstatement is not planned at
	OCCUPANCY:	Occupied/in use	present. Decoration poor.
	PRIORITY CATEGORY:	D (New entry)	
	OWNER TYPE:	Local authority	
© Historic England	LIST ENTRY NUMBER:	1104742	Contact: Catherine Marlow 0117 975 0732

	LIST EINTRT INOPIDER:	1104742	Contact: Catherine Mariow 0117 975 0732
1	SITE NAME:	Richmond Dock, Northam	Dry dock, 1856. It is said to have been the largest dry dock
1	DESIGNATION:	Listed Building grade II*	in the Bristol Channel at the time it was built. The dock is now vacant. The gates are in poor condition, but the site
E.	CONDITION:	Poor	has been cleared of some of the items stored there. The site has been sold and the new owner is exploring options
	OCCUPANCY:	Vacant/not in use	for the storage of a small number of historic boats in the
1	PRIORITY CATEGORY:	C (C)	dock.
-	OWNER TYPE:	Commercial company	
	LIST ENTRY NUMBER:	40 40	Contact: Catherine Marlow 0117 975 0732

© Historic England



© Historic England Archive

	SITE NAME:	World War II air traffic control building 400 metres north west of Seckington Cross, on the former airfield of RAF Winkleigh, Winkleigh	The monument is a World War II brick and concrete control tower. Although structurally sound, the tower has suffered from vandalism and lack of maintenance and has failing concrete as a result of oxidising steel reinforcement		
	DESIGNATION:	Scheduled Monument			
	CONDITION:	Poor			
all all	OCCUPANCY:	Vacant/not in use			
10.28	PRIORITY CATEGORY:	A (A)			
	OWNER TYPE:	Commercial company			
	LIST ENTRY NUMBER:	1020765	Contact: Charlotte Russell 01271 831505		

#### PRIORITY CATEGORIES

Immediate risk of further rapid deterioration or loss of fabric; no А

- Immediate risk of further rapid deterioration or loss of fabric; solution agreed but not yet В implemented.
- C Slow decay; no solution agreed.

 D Slow decay; solution agreed but F not yet implemented.
 E Under repair or in fair to good repair, but no user identified; or under threat of vacancy with no obvious new user (applicable only to buildings capable of beneficial use) use).

Repair scheme in progress and (where applicable) end use or user identified; or functionally redundant buildings with new use agreed but not yet implemented.

NOTE Last year's priority category is shown in brackets (otherwise, New Entry is noted).

- CA Conservation Area LB Listed Building LPA Local Planning Authon NP National Park RPG Registered Park and 0 SM Scheduled Monumen UA Unitary Authority WHS World Heritage Site

  - Conservation Area Listed Building Local Planning Authority National Park Registered Park and Garden Scheduled Monument

	SITE NAME:	Church of St Helen, Abbotsham	Anglican parish church. Cruciform plan with early C13 nave
	DESIGNATION:	Listed Place of Worship grade II*	and chancel; tower of c.1300 to north east and early C14 south chapel. Restored 1870. Coursed slatestone rubble
	CONDITION:	Poor	with ashlar dressings; gabled slate roofs with C19 copings and kneelers. C15 waggon roofs, plastered walls. Pointed
	PRIORITY CATEGORY:	C (C)	chamfered arches to transepts. Beautifully-carved reredos,
	OWNER TYPE:	Religious organisation	and other good interior fittings. Water penetration through parapets and historic fractures to south tower wall causing
	LIST ENTRY NUMBER:	1104408	rot to embedded timbers, fracturing and failure of masonry bonding to south transept gable end. Some work done
			since 2015.

© John Warlow. Source Historic England Archive

Contact: Annie Evans 0117 975 0673

Sec.	SITE NAME:	Church of All Saints, Bradford	Parish church with Norman origins, C14 chancel, C15
	DESIGNATION:	Listed Place of Worship grade II*	north aisle and porch, restored from a ruinous state in 1869 and between 1875 to 1889. The tower suffers from
32	CONDITION:	Poor	water ingress and damp. The rest of the church is damp. No gutters and downpipes. Roof slates in poor condition.
	PRIORITY CATEGORY:	C (C)	Grounds overgrown.
Inter	OWNER TYPE:	Religious organisation	
- Carrier	LIST ENTRY NUMBER:	1105088	Contact: Annie Evans 0117 975 0673

© Historic England

	SITE NAME:	Church of St Bridget, Bridgerule	C13 origins, tower c1450. Church restored 1723.
He in	DESIGNATION:	Listed Place of Worship grade I	Attractive patterned slate roofing to South Aisle and porch. Tower has damp, movement and cracks with water in core
1 Jackson	CONDITION:	Poor	of wall. Damp evident. There are no rainwater goods to south and areas of cement ribbon pointing.
NA A DY CUT	PRIORITY CATEGORY:	C (C)	south and a cas of cemene hobori pointing.
	OWNER TYPE:	Religious organisation	
	LIST ENTRY NUMBER:	1104976	Contact: Annie Evans 0117 975 0673
1000年1月1日日1日1日1日1日日1日日			

© Historic England

X	SITE NAME:	Church of St Mary and St Gregory, Frithelstock	Parish church. CI3 north wall; chancel rebuilt and south aisle built in early CI4; c1500 south-east chapel and roofs,
	DESIGNATION:	Listed Place of Worship grade I, SM	and west tower rebuilt in C15. Coursed slatestone rubble; squared and coursed stone to tower; ashlar dressings. Stone-gabled and gabled slate roofs. This church is in need
	CONDITION:	Poor	of external patch repointing and the overhaul and renewal of all of the rainwater goods is required.
	PRIORITY CATEGORY:	C (C)	of all of the failtwater goods is required.
	OWNER TYPE:	Religious organisation	
	LIST ENTRY NUMBER:	1105177	Contact: Annie Evans 0117 975 0673

© Historic England



SITE NAME:	Church of St Mary and St Benedict, Buckland Brewer	Parish church. C15; chancel with north chapel, nave, south aisle and porch to Norman south door of circa1200; west
DESIGNATION:	Listed Place of Worship grade II*, CA	tower. Heavily restored by S Hooper of Hatherleigh in 1878-80. Squared and coursed slatestone, with ashlar to tower. Slate roofs with copings. East end of south aisle is
CONDITION:	Poor	attached to a late C19 passage with crenellated wall leading to a parish schoolroom, of C15 date but restored in 1880.
PRIORITY CATEGORY:	C (New entry)	Considerable roof repair is needed together with renewal
OWNER TYPE:	Religious organisation	of the valley between the nave and south aisle and further high level works. The west walls of the aisle and chapel are
LIST ENTRY NUMBER:	1105169	very damp.

oric England ⊚⊔₀

U	HI	stor	IC E	ngi	and	

INORITI CATEGORI.	
OWNER TYPE:	Religious organisation
LIST ENTRY NUMBER:	1105169

Contact: Annie Evans 0117 975 0673

# PRIORITY CATEGORIES

- Immediate risk of further rapid deterioration or loss of fabric; no А
- Immediate risk of further rapid deterioration or loss of fabric; solution agreed but not yet В implemented.
- C Slow decay; no solution agreed.

 D Slow decay; solution agreed but F not yet implemented.
 E Under repair or in fair to good repair, but no user identified; or under threat of vacancy with no obvious new user (applicable only to buildings capable of beneficial use) use).

Repair scheme in progress and (where applicable) end use or user identified; or functionally redundant buildings with new use agreed but not yet implemented.

NOTE Last year's priority category is shown in brackets (otherwise, New Entry is noted).

- CA LB
- LPA NP RPG SM
- Conservation Area Listed Building Local Planning Authority National Park Registered Park and Garden Scheduled Monument
- UA Unitary Authority WHS World Heritage Site

	SITE NAME:	Church of St Swithun, Littleham	Parish church. Mid C13 nave and chancel; late C13 north transept; early C15 south aisle and west tower which wa restored in 1892. Rainwater goods do not appear to be installed. The tower shows signs of damp and general da throughout.	
	DESIGNATION:	Listed Place of Worship grade I		
	CONDITION:	Poor		
	PRIORITY CATEGORY:	C (C)		
	OWNER TYPE:	Religious organisation		
TE	LIST ENTRY NUMBER:	1105152	Contact: Annie Evans 0117 975 0673	

© Historic England

	SITE NAME:	Church of St Nectan, Hartland	Parish church C14 and C15 restored c1850 and 1910-11.
	DESIGNATION:	Listed Place of Worship grade I	Nave, chancel, north and south aisles, transept chapels and porches, west tower. Coursed rubble walls, gable ended
	CONDITION:	Poor	slate roofs. Tall four-stage tower. Fine interior retaining early fabric and with early painted plaster, medieval wagon roofs, rood screen with evidence of ancient colouring, benches c1540 and C17, late Norman font. Water penetration through south aisle walls, affecting fine wall monuments internally, water penetration to tower walls, leaching and mortar wash-out, causing damp and rot to
	PRIORITY CATEGORY:	C (C)	
	OWNER TYPE:	Religious organisation	
	LIST ENTRY NUMBER:	1333125	
			embedded timbers.
			Contact: Annie Evans 0117 975 0673

© Historic England

ALL SIN	SITE NAME:	Church of Holy Trinity, Milton Damerel
A Can	DESIGNATION:	Listed Place of Worship grade II*
	CONDITION:	Very bad
	PRIORITY CATEGORY:	A (A)
the table	OWNER TYPE:	Religious organisation
	LIST ENTRY NUMBER:	62778
The second second second		

© Historic England

© Historic England



SITE NAME:	Church of St Margaret, Northam
DESIGNATION:	Listed Place of Worship grade I, CA
CONDITION:	Poor
PRIORITY CATEGORY:	D (D)
OWNER TYPE:	Religious organisation
LIST ENTRY NUMBER:	1169270

Large parish church. Mainly C15 although lower part of tower is older. Thoroughly restored between 1849 and 1865. The roof slating is nearing the end of its life, and the ceilings are plastered to the underside of roofing battens. The church was awarded a National Lottery Heritage Fund Grant for Places of Worship in late 2016 for the repair of the nave and vestry roofs. Work was planned to start on site by the end of 2018 but has been delayed awaiting slate supply from the quarry. At least one further phase of work to the roofs will then be needed.

Parish church. Late CI3 origins with CI4 fabric, remodelled in C16 restored c1900 to 1910. Stone rubble walls. Gable-ended slate roof. Tower destroyed by

lightning in 1879 and in ruins for 20 years but re-opened in 1904. Tower partly re-erected in 1892 and rebuilt 1910-1911. The church is generally well maintained, but needs a significant project to secure loose stones on top of the tower, tackle damp problems, and repair roofs. The congregation has made three applications for National Lottery Heritage Fund Grant for Places of Worship but has

Contact: Annie Evans 0117 975 0673

Contact: Annie Evans 0117 975 0673

not been successful.



1	SITE NAME:	Church of St Petrock, Petrockstow	Parish church. C14 aisle and C15 tower, the rest rebuilt from 1878 to 1880. There are some problems with the
-	DESIGNATION:	Listed Place of Worship grade II*	roof covering, especially verges and eaves, parapets and flashings. The rainwater goods and drainage need repair
	CONDITION:	Poor	and overhauling. This has led to water ingress and salt damage to the interior. The congregation made an
1	PRIORITY CATEGORY:	C (C)	application for funding under the National Lottery Heritage
THE REAL	OWNER TYPE:	Religious organisation	Fund Grant for Places of Worship scheme in 2017 but was not successful. The congregation is continuing with fund-
LIST ENTRY N	LIST ENTRY NUMBER:	1333084	raising. The church is at risk of closure.
			Contact: Annie Evans 0117 975 0673

© Historic England

# PRIORITY CATEGORIES

- Immediate risk of further rapid deterioration or loss of fabric; no А
- solution agreed. Immediate risk of further rapid В deterioration or loss of fabric; solution agreed but not yet implemented.
- C Slow decay; no solution agreed.
- Slow decay; solution agreed but F not yet implemented.

D

Е

Under repair or in fair to good repair, but no user identified; or under threat of vacancy with no obvious new user (applicable only to buildings capable of beneficial use).

Repair scheme in progress and (where applicable) end use or user identified; or functionally redundant buildings with new use agreed but not yet implemented.

#### NOTE Last year's priority category is shown in brackets (otherwise, New Entry is noted).

- CA LB
- LPA
- Conservation Area Listed Building Local Planning Authority National Park NP
- RPG
- Registered Park and Garden Scheduled Monument SM
- UA WHS Unitary Authority World Heritage Site
- 95

	SITE NAME:		Rural Devon church. Most significant feature is mid-C12
AND	DESIGNATION:	Listed Place of Worship grade II*	south doorway. Plain nave and south aisle; simple rendered tower. Damp interior with carpet hiding salt damage to
TAR IN	CONDITION:	Poor	floor. Prone to vegetation growth in the external ground gutter and there is a poor vestry valley gutter arrangement,
	PRIORITY CATEGORY:	C (C)	worsening the internal problems. The roof is poor and is
A STATE	OWNER TYPE:	Religious organisation	likely to require recovering in the forseeable future.
	LIST ENTRY NUMBER:	1309558	Contact: Annie Evans 0117 975 0673

© Historic England

SITE NAME:	Bowl barrow 250 metres north east of Oak Cotta	ge, forming part of	a round barrow cemetery, Ashwater
DESIGNATION:	Scheduled Monument	LIST ENTRY NUMBER:	1020079
CONDITION:	Extensive significant problems	TREND:	Declining
PRINCIPAL VULNERABILITY:	Other	NEW ENTRY?:	No
OWNER TYPE:	Private	CONTACT:	Charlotte Russell 01271 831505
SITE NAME:	Bowl barrow 540 metres south east of Sandymoor Ashwater	Cross, forming pa	rt of a round barrow cemetery,
DESIGNATION:	Scheduled Monument	LIST ENTRY NUMBER:	1020080
CONDITION:	Extensive significant problems	TREND:	Declining
PRINCIPAL VULNERABILITY:	Other	NEW ENTRY ?:	No
OWNER TYPE:	Private	CONTACT:	Charlotte Russell 01271 831505
SITE NAME:	Bowl barrow 770 metres south east of Sandymoor Ashwater	Cross, forming pa	rt of a round barrow cemetery,
DESIGNATION:	Scheduled Monument	LIST ENTRY NUMBER:	1020081
CONDITION:	Extensive significant problems	TREND:	Declining
PRINCIPAL VULNERABILITY:	Other	NEW ENTRY ?:	No
OWNER TYPE:	Private	CONTACT:	Charlotte Russell 01271 831505
SITE NAME:	Holy well 480 metres north west of Beaford Mill, I	Beaford	
DESIGNATION:	Scheduled Monument	LIST ENTRY NUMBER:	1015142
CONDITION:	Generally unsatisfactory with major localised problems	TREND:	Declining
PRINCIPAL VULNERABILITY:	Collapse	NEW ENTRY ?:	No
OWNER TYPE:	Private	CONTACT:	Charlotte Russell 01271 831505
SITE NAME:	Hallsannery limekiln, Littleham		
DESIGNATION:	Scheduled Monument	LIST ENTRY NUMBER:	1004578
CONDITION:	Generally satisfactory but with significant localised problems	TREND:	Unknown
PRINCIPAL VULNERABILITY:	Other	NEW ENTRY?:	No
OWNER TYPE:	Private	CONTACT:	Charlotte Russell 01271 831505
SITE NAME:	Bowl barrow 420 metres north west of Dural Cro	ss, Bradworthy	
DESIGNATION:	Scheduled Monument	LIST ENTRY NUMBER:	1016643
CONDITION:	Extensive significant problems	TREND:	Declining
PRINCIPAL VULNERABILITY:	Arable ploughing	NEW ENTRY?:	No
OWNER TYPE:	Private	CONTACT:	Charlotte Russell 01271 831505

#### PRIORITY CATEGORIES

#### Immediate risk of further rapid deterioration or loss of fabric; no А

Immediate risk of further rapid deterioration or loss of fabric; solution agreed but not yet В

implemented. C Slow decay; no solution agreed.

 D Slow decay; solution agreed but F not yet implemented.
 E Under repair or in fair to good repair, but no user lidentified; or under threat of vacancy with no obvious new user (applicable only to buildings capable of beneficial use) use).

Repair scheme in progress and (where applicable) end use or user identified; or functionally redundant buildings with new use agreed but not yet implemented.

NOTE Last year's priority category is shown in brackets (otherwise, New Entry is noted).

- CA Conservation Area LB Listed Building LPA Local Planning Authon NP National Park RPG Registered Park and 0 SM Scheduled Monumen UA Unitary Authority WHS World Heritage Site
- Conservation Area Listed Building Local Planning Authority National Park Registered Park and Garden Scheduled Monument

SITE NAME:	Two bowl barrows 690 metres and 760 metres	south west of Lewort	hy, Clawton
DESIGNATION:	Scheduled Monument	LIST ENTRY NUMBER:	1017974
CONDITION:	Generally unsatisfactory with major localised problems	TREND:	Declining
PRINCIPAL VULNERABILITY:	Scrub/tree growth	NEW ENTRY?:	No
OWNER TYPE:	Private	CONTACT:	Charlotte Russell 01271 831505
SITE NAME:	Four bowl barrows 110 metres and 360 metres cemetery, East Putford	west of Wrangworth	y Cross forming part of a round barro
DESIGNATION:	Scheduled Monument	LIST ENTRY NUMBER:	1018526
CONDITION:	Extensive significant problems	TREND:	Declining
PRINCIPAL VULNERABILITY:	Arable ploughing	NEW ENTRY?:	No
OWNER TYPE:	Private, multiple owners	CONTACT:	Charlotte Russell 01271 831505
SITE NAME:	Three fishponds at Winslade, East Putford		
DESIGNATION:	Scheduled Monument	LIST ENTRY NUMBER:	1017979
CONDITION:	Extensive significant problems	TREND:	Declining
PRINCIPAL VULNERABILITY:	Scrub/tree growth	NEW ENTRY?:	No
OWNER TYPE:	Private	CONTACT:	Charlotte Russell 01271 831505
ITE NAME:	Two bowl barrows 600 metres and 750 metres cemetery, East Putford	west of Wrangworth	y Cross forming part of a round barr
DESIGNATION:	Scheduled Monument	LIST ENTRY NUMBER:	1018515
CONDITION:	Extensive significant problems	TREND:	Declining
PRINCIPAL VULNERABILITY:	Scrub/tree growth	NEW ENTRY ?:	No
OWNER TYPE:	Mixed, multiple owners	CONTACT:	Charlotte Russell 01271 831505
SITE NAME:	Two bowl barrows one immediately north and o part of a round barrow cemetery, East Putford	one 100 metres south	of Commonmoor Cottage forming
DESIGNATION:	Scheduled Monument	LIST ENTRY NUMBER:	1018516
CONDITION:	Extensive significant problems	TREND:	Declining
PRINCIPAL VULNERABILITY:	Scrub/tree growth	NEW ENTRY?:	No
OWNER TYPE:	Private, multiple owners	CONTACT:	Charlotte Russell 01271 831505
SITE NAME:	Hender Barrow, Halwill		
DESIGNATION:	Scheduled Monument	LIST ENTRY NUMBER:	1019727
CONDITION:	Extensive significant problems	TREND:	Declining
PRINCIPAL VULNERABILITY:	Scrub/tree growth	NEW ENTRY?:	No
OWNER TYPE:	Private	CONTACT:	Charlotte Russell 01271 831505
SITE NAME:	Bowl barrow 520 metres west of Higher Welsfo	ord, Hartland	
DESIGNATION:	Scheduled Monument	LIST ENTRY NUMBER:	1017138
CONDITION:	Unknown	TREND:	Unknown
PRINCIPAL VULNERABILITY:	Arable ploughing	NEW ENTRY?:	No
OWNER TYPE:	Private	CONTACT:	Charlotte Russell 01271 831505

#### PRIORITY CATEGORIES

#### Immediate risk of further rapid deterioration or loss of fabric; no А

- B Immediate risk of further rapid deterioration or loss of fabric; solution agreed.
   C Slow decay; no solution agreed.

 D Slow decay; solution agreed but F not yet implemented.
 E Under repair or in fair to good repair, but no user identified; or under threat of vacancy with no obvious new user (applicable only to buildings capable of beneficial use) use).

Repair scheme in progress and (where applicable) end use or user identified; or functionally redundant buildings with new use agreed but not yet implemented.

NOTE Last year's priority category is shown in brackets (otherwise, New Entry is noted).

- CA Conservation Area LB Listed Building LPA Local Planning Authon NP National Park RPG Registered Park and 0 SM Scheduled Monumen UA Unitary Authority WHS World Heritage Site Conservation Area Listed Building Local Planning Authority National Park Registered Park and Garden Scheduled Monument

SITE NAME:	Ring cairn and bowl barrow 540 metres south wes	t of Higher Welsfo	rd, Hartland
DESIGNATION:	Scheduled Monument	LIST ENTRY NUMBER:	1017139
CONDITION:	Generally unsatisfactory with major localised problems	TREND:	Declining
PRINCIPAL VULNERABILITY:	Stock erosion - extensive	NEW ENTRY?:	No
OWNER TYPE:	Private	CONTACT:	Charlotte Russell 01271 831505
SITE NAME:	Bowl barrow on Ugworthy Moor 510 metres sout	h of West Ugworth	y House, Holsworthy Hamlets
DESIGNATION:	Scheduled Monument	LIST ENTRY NUMBER:	1017977
CONDITION:	Extensive significant problems	TREND:	Declining
PRINCIPAL VULNERABILITY:	Arable ploughing	NEW ENTRY?:	No
OWNER TYPE:	Private	CONTACT:	Charlotte Russell 01271 831505
SITE NAME:	Bowl barrow 60 metres west of St James's Church	, Luffincott	
DESIGNATION:	Scheduled Monument	LIST ENTRY NUMBER:	1020476
CONDITION:	Extensive significant problems	TREND:	Declining
PRINCIPAL VULNERABILITY:	Arable ploughing	NEW ENTRY?:	No
OWNER TYPE:	Private	CONTACT:	Charlotte Russell 01271 831505
SITE NAME:	Cairn 325 metres north west of Tibbett's Lookout	, Lundy	
DESIGNATION:	Scheduled Monument	LIST ENTRY NUMBER:	1016019
CONDITION:	Generally satisfactory but with significant localised problems	TREND:	Improving
PRINCIPAL VULNERABILITY:	Bracken	NEW ENTRY?:	No
OWNER TYPE:	Charity (heritage)	CONTACT:	Charlotte Russell 01271 831505
SITE NAME:	Cairn 530 metres west of Quarterwall Cottages, L	undy	
DESIGNATION:	Scheduled Monument	LIST ENTRY NUMBER:	1016012
CONDITION:	Unknown	TREND:	Unknown
PRINCIPAL VULNERABILITY:	Bracken	NEW ENTRY?:	No
OWNER TYPE:	Charity (heritage)	CONTACT:	Charlotte Russell 01271 831505
SITE NAME:	Chambered tomb 165 metres north east of the Ro	ocket Pole Pond, Lu	ndy
DESIGNATION:	Scheduled Monument	LIST ENTRY NUMBER:	1015931
CONDITION:	Generally satisfactory but with significant localised problems	TREND:	Declining
PRINCIPAL VULNERABILITY:	Bracken	NEW ENTRY?:	No
OWNER TYPE:	Charity (heritage)	CONTACT:	Charlotte Russell 01271 831505
SITE NAME:	Chapel remains, cemetery and prehistoric settleme	ent on Beacon Hill,	Lundy
DESIGNATION:	Scheduled Monument	LIST ENTRY NUMBER:	1016040
CONDITION:	Generally satisfactory but with significant localised problems	TREND:	Declining
PRINCIPAL VULNERABILITY:	Natural erosion - moderate	NEW ENTRY?:	No
OWNER TYPE:	Charity (heritage)	CONTACT:	Charlotte Russell 01271 831505

# PRIORITY CATEGORIES

#### Immediate risk of further rapid deterioration or loss of fabric; no А

- B Immediate risk of further rapid deterioration or loss of fabric; solution agreed.
   C Slow decay; no solution agreed.

 D Slow decay; solution agreed but F not yet implemented.
 E Under repair or in fair to good repair, but no user identified; or under threat of vacancy with no obvious new user (applicable only to buildings capable of beneficial use) use).

Repair scheme in progress and (where applicable) end use or user identified; or functionally redundant buildings with new use agreed but not yet implemented.

NOTE Last year's priority category is shown in brackets (otherwise, New Entry is noted).

- CA Conservation Area LB Listed Building LPA Local Planning Authon NP National Park RPG Registered Park and 0 SM Scheduled Monumen UA Unitary Authority WHS World Heritage Site
  - Conservation Area Listed Building Local Planning Authority National Park Registered Park and Garden Scheduled Monument

## HERITAGE AT RISK 2022 / SOUTH WEST / TORRIDGE

SITE NAME:	Coastal defence platforms at the Mousehole and T	rap, Lundy			
DESIGNATION:	Scheduled Monument	LIST ENTRY NUMBER:	1016031		
CONDITION:	Unknown	TREND:	Unknown		
PRINCIPAL VULNERABILITY:	Bracken	NEW ENTRY?:	No		
OWNER TYPE:	Mixed, multiple owners CONTACT: Charlotte Russell 01271				
SITE NAME:	Granite quarry on East Sidelands, Lundy				
DESIGNATION:	Scheduled Monument	LIST ENTRY NUMBER:	1016041		
CONDITION:	Generally satisfactory but with significant localised problems	TREND:	Improving		
PRINCIPAL VULNERABILITY:	Deterioration - in need of management	NEW ENTRY ?:	No		
OWNER TYPE:	Mixed, multiple owners	CONTACT:	Charlotte Russell 01271 831505		
SITE NAME:	Hut circle and small enclosure 270 metres north w	vest of The Old Lig	hthouse, Lundy		
DESIGNATION:	Scheduled Monument	LIST ENTRY NUMBER:	1016014		
CONDITION:	Extensive significant problems	TREND:	Declining		
PRINCIPAL VULNERABILITY:	Bracken	NEW ENTRY ?:	No		
OWNER TYPE:	Charity (heritage)	CONTACT:	Charlotte Russell 01271 831505		
SITE NAME:	Long house and enclosure 160 metres north of W	idow's Tenement, L	undy		
DESIGNATION:	Scheduled Monument	LIST ENTRY NUMBER:	1018547		
CONDITION:	Extensive significant problems	TREND:	Declining		
PRINCIPAL VULNERABILITY:	Bracken	NEW ENTRY?:	No		
OWNER TYPE:	Charity (heritage)	CONTACT:	Charlotte Russell 01271 831505		
SITE NAME:	Medieval settlement immediately south of Halfway Wall, Lundy				
DESIGNATION:	Scheduled Monument	LIST ENTRY NUMBER:	1017647		
CONDITION:	Generally satisfactory but with significant localised problems	TREND:	Declining		
PRINCIPAL VULNERABILITY:	Bracken	NEW ENTRY?:	No		
OWNER TYPE:	Mixed, multiple owners	CONTACT:	Charlotte Russell 01271 831505		
SITE NAME:	Ruined cottages and well 190 metres north west o	of Quarterwall Cott	ages, Lundy		
DESIGNATION:	Scheduled Monument	LIST ENTRY NUMBER:	1016027		
CONDITION:	Generally unsatisfactory with major localised problems	TREND:	Unknown		
PRINCIPAL VULNERABILITY:	Bracken	NEW ENTRY?:	No		
OWNER TYPE:	Mixed, multiple owners	CONTACT:	Charlotte Russell 01271 831505		
SITE NAME:	The Widow's Tenement medieval settlement and p	prehistoric settleme	ent sites, Lundy		
DESIGNATION:	Scheduled Monument	LIST ENTRY NUMBER:	1017646		
CONDITION:	Generally satisfactory but with significant localised problems	TREND:	Improving		
PRINCIPAL VULNERABILITY:	Bracken NEW ENTRY?: No				
OWNER TYPE:	Charity (heritage)	CONTACT:	Charlotte Russell 01271 831505		

#### PRIORITY CATEGORIES

#### Immediate risk of further rapid deterioration or loss of fabric; no А

- B Immediate risk of further rapid deterioration or loss of fabric; solution agreed.
   C Slow decay; no solution agreed.

 D Slow decay; solution agreed but F not yet implemented.
 E Under repair or in fair to good repair, but no user identified; or under threat of vacancy with no obvious new user (applicable only to buildings capable of beneficial use) use).

Repair scheme in progress and (where applicable) end use or user identified; or functionally redundant buildings with new use agreed but not yet implemented.

NOTE Last year's priority category is shown in brackets (otherwise, New Entry is noted).

- CA Conservation Area LB Listed Building LPA Local Planning Authon NP National Park RPG Registered Park and 0 SM Scheduled Monumen UA Unitary Authority WHS World Heritage Site
  - Conservation Area Listed Building Local Planning Authority National Park Registered Park and Garden Scheduled Monument

#### HERITAGE AT RISK 2022 / SOUTH WEST / TORRIDGE / WEST DEVON

SITE NAME:	Moated site at Grange Farm, Merton		
DESIGNATION:	Scheduled Monument	LIST ENTRY NUMBER:	1017867
CONDITION:	Extensive significant problems	TREND:	Declining
PRINCIPAL VULNERABILITY:	Arable ploughing	NEW ENTRY?:	No
OWNER TYPE:	Commercial company	CONTACT:	Charlotte Russell 01271 831505
SITE NAME:	Cross ridge dyke on Godborough Castle eart	hwork north west of Tu	rner's Wood, Northam
DESIGNATION:	Scheduled Monument	LIST ENTRY NUMBER:	1002640
CONDITION:	Unknown	TREND:	Unknown
PRINCIPAL VULNERABILITY:	Scrub/tree growth	NEW ENTRY?:	No
OWNER TYPE:	Mixed, multiple owners	CONTACT:	Charlotte Russell 01271 831505
SITE NAME:	Bowl barrow 685 metres NNE of Moorfield, S	Shebbear / Peters Marlar	nd
DESIGNATION:	Scheduled Monument LIST ENTRY NUMBER: 101796		1017963
CONDITION:	Extensive significant problems TREND: Declinit		Declining
PRINCIPAL VULNERABILITY:	Arable ploughing NEW ENTRY:		No
OWNER TYPE:	Private	CONTACT:	Charlotte Russell 01271 831505
SITE NAME:	World War II air traffic control building 400 r of RAF Winkleigh, Winkleigh	metres north west of Sec	ckington Cross, on the former airfield
DESIGNATION:	Scheduled Monument	LIST ENTRY NUMBER:	1020765
CONDITION:	Extensive significant problems	TREND:	Declining
PRINCIPAL VULNERABILITY:	Deterioration - in need of management	NEW ENTRY?:	No
OWNER TYPE:	Commercial company	CONTACT:	Charlotte Russell 01271 831505

# WEST DEVON

	SITE NAME:	Gawton Mine complex, Gulworthy / Bere Ferrers	Former copper and arsenic mine and processing complex, comprising a full range of buildings from cooperage to
	DESIGNATION:	Scheduled Monument, WHS	engine houses. The site has suffered damage from vehicles. Despite previous extensive clearance and emergency
	CONDITION:	Very bad	support works, vegetation has reclaimed extensive areas of the monument and the temporary propping is showing
	OCCUPANCY:	N/A	signs of failure. The structures remain at risk.
	PRIORITY CATEGORY:	A (A)	
1.70	OWNER TYPE:	Private	
	LIST ENTRY NUMBER:	1002667	Contact: Nick Russell 0117 975 0671

addressed.

© Historic England



C18 house with serious maintenance issues. Roof is in need

of renewal, rear medieval wing is partly propped. Main

house is weathertight and maintenance is gradually being

© Historic England

Contact: Annie Evans 0117 975 0673

# PRIORITY CATEGORIES

Immediate risk of further rapid deterioration or loss of fabric; no А

D

Е

- solution agreed. Immediate risk of further rapid deterioration or loss of fabric; В solution agreed but not yet implemented.
- C Slow decay; no solution agreed.
- Slow decay; solution agreed but F not yet implemented.

Under repair or in fair to good repair, but no user identified; or under threat of vacancy with no obvious new user (applicable only to buildings capable of beneficial use).

Repair scheme in progress and (where applicable) end use or user identified; or functionally redundant buildings with new use agreed but not yet implemented.

# NOTE Last year's priority category is shown in brackets (otherwise, New Entry is noted).

- CA LB
- LPA
- Conservation Area Listed Building Local Planning Authority National Park NP RPG
  - Registered Park and Garden Scheduled Monument
- SM
- UA Unitary Authority WHS World Heritage Site

#### HERITAGE AT RISK 2022 / SOUTH WEST / WEST DEVON

OCCUPANCY:

OWNER TYPE:

SITE NAME:

DESIGNATION:

CONDITION:

OCCUPANCY:

OWNER TYPE:

SITE NAME:

DESIGNATION:

CONDITION:

OCCUPANCY:

OWNER TYPE:

D

Е

PRIORITY CATEGORY:

LIST ENTRY NUMBER:

PRIORITY CATEGORY:

LIST ENTRY NUMBER:

PRIORITY CATEGORY:

LIST ENTRY NUMBER:

	SITE NAME:	Stable block north of Kelly House, Kelly	Stables, 1740. Part in use, part collapsed.
	DESIGNATION:	Listed Building grade II*	
	CONDITION:	Very bad	
	OCCUPANCY:	Part occupied/part in use	
	PRIORITY CATEGORY:	A (A)	
	OWNER TYPE:	Private	
Historic England	LIST ENTRY NUMBER:	1104813	Contact: Annie Evans 0117 975 0673
Share and	SITE NAME:	Woolladon Farmhouse, Meeth	Farmhouse. Dated 1666 and part of an unaltered farm
	DESIGNATION:	Listed Building grade II*	complex. Plastered cob walls. Gable ended thatched roof. Three-room and through-passage plan, outshut and stairs,
	CONDITION:	Very bad	two-storey porch and adjoining outshut in front of lower end of hall. The property was a remarkably interesting
The second s			

Vacant/not in use

Tavistock Abbey, Tavistock

Mixed, multiple owners

Guildhall and police station,

Abbey Place, Guildhall Square,

Listed Building grade II\*, SM, CA,

CA, WHS

Poor

N/A

C (C)

1020401

Tavisťock

Vacant/not in use

Local authority

1309358

WHS

Fair

F (F)

B (A)

Private

1326490

© Historic England



© Historic England

© Historic England



SITE NAME:	Greenslade Farmhouse, North Tawton	Farmstead including farmhouse with medieval origins, attached jointed cruck barn, further barn probably C19 and
DESIGNATION:	Listed Building grade II*	southern range with large malthouse as well as further open fronted barns and stabling. Mainly cob-built. Roofing
CONDITION:	Poor	and roof structures in very poor condition. Historic England has been in discussion with the new owner
OCCUPANCY:	Occupied/in use	regarding repairs and maintenance. Emergency repairs
PRIORITY CATEGORY:	A (A)	carried out and longer term plan for the site and other repairs are ongoing.
OWNER TYPE:	Private	
LIST ENTRY NUMBER:	1105370	Contact: Annie Evans 0117 975 0673

England.

Tavistock Abbey is central to the history and character of the medieval town which developed around it. The Saxon Scheduled Monument, 16 LBs, foundation of the abbey places it amongst the earliest of the medieval religious houses founded in Britain. Its occupation from 974 to 1539 included continuous use by the same Benedictine order for over five and a half centuries. The ruins are suffering from water ingress and damaging vegetation growth. Historic England has offered a grant to carry out a full condition survey and conservation management plan for the West Gate House (Betsy Grimbals Tower) and the Still Tower.

single phase plan surviving unaltered since the CI7 with

much original internal joinery intact. A thatch fire in 2019

left extensive damage. New owner is progressing phased repairs in liaison with the local authority and Historic

Contact: Catherine Marlow 0117 975 0732

Contact: Andy Crabb 01626 832093

Completed 1848, incorporating medieval fabric in part. Use as court ended 1997 and police station has relocated. The first known example of a combined police station and magistrates' court. Roof in poor condition and fabric in general urgently needs attention. Tavistock Heritage Trust is working with the Town Council owners, who have been awarded a second National Lottery Heritage Fund grant to turn the building into a Mining Landscape WHS Interpretation Information Centre. The volunteers' work progressed well but paused due to Covid 19.

© West Devon Borough Council

Annie Evans 0117 975 0673

#### PRIORITY CATEGORIES

Immediate risk of further rapid deterioration or loss of fabric; no

- solution agreed. Immediate risk of further rapid deterioration or loss of fabric; solution agreed but not yet implemented.
- C Slow decay; no solution agreed.
- Slow decay; solution agreed but F not yet implemented. Under repair or in fair to good

repair, but no user identified; or under threat of vacancy with no obvious new user (applicable only to buildings capable of beneficial use)

Repair scheme in progress and (where applicable) end use or user identified; or functionally redundant buildings with new use agreed but not yet implemented.

NOTE Last year's priority category is shown in brackets (otherwise, New Entry is noted).

- Conservation Area Listed Building LB
- I PA
- Local Planning Authority National Park NP
- RPG Registered Park and Garden Scheduled Monument
- SM ΪA
- Unitary Authority World Heritage Site WHS

#### HERITAGE AT RISK 2022 / SOUTH WEST / WEST DEVON

a.

	SITE NAME:	Church of St Mary, Bratton Clovelly	Parish church. Mainly mid to late C14 although the chan- may be earlier, porch probably early C15; various repair made in C19 and restored from 1891 to 1892. Granite a slate rubble walls with granite dressings, tower is constructed of coursed dressed granite blocks of irregul sizes. Medieval structure enhanced by the remarkable survival of a large number of wall paintings. The church
	DESIGNATION:	Listed Place of Worship grade I, CA	
	CONDITION:	Poor	
	PRIORITY CATEGORY:	C (C)	suffers from water ingress and there is some structural
	OWNER TYPE:	Religious organisation	movement at the east end.
	LIST ENTRY NUMBER:	1326312	Contact: Annie Evans 0117 975 0673
ic England			

© Historic ngl

	SITE NAME:	Church of All Saints, Dunterton	Anglican parish church in remote location. Chantry to
1 2	DESIGNATION:	Listed Place of Worship grade I	Tavistock Priory until 1460. Early to mid C14 origins. Chancel, nave, north aisle, south porch and dominant west
and the second	CONDITION:	Fair	tower. Coursed stone with moulded plinth and strings and ashlar tower. Condition satisfactory at present but at risk
124	PRIORITY CATEGORY:	C (New entry)	of closure.
	OWNER TYPE:	Religious organisation	
1 tim	LIST ENTRY NUMBER:	1163426	Contact: Annie Evans 0117 975 0673

© Historic England Archive

	SITE NAME:	Church of St German, Germansweek	Parish Church. Low unbuttressed tower is probably C13 fabric with C14 nave, chancel, south transept, and north
	DESIGNATION:	Listed Place of Worship grade II*, CA	aisle added in the early C16 and later chapel, and south porch. Restored in 1870 and 1875. Granite and local volcanic stone rubble walls, roughly coursed on the tower.
	CONDITION:	Fair	Slate roofs with copings to gable ends. General condition satisfactory but damp, and future of the church is uncertain.
	PRIORITY CATEGORY:	C (New entry)	satisfactory but damp, and future of the church is uncertain.
	OWNER TYPE:	Religious organisation	
	LIST ENTRY NUMBER:	1105609	Contact: Annie Evans 0117 975 0673

© Historic England Archive

	SITE NAME:	Church of St John the Baptist, Market Street, Hatherleigh	Parish church. Late C15 and early C16, restored in 1884. Stone rubble walls, roughly coursed. Gable ended slate
	DESIGNATION:	Listed Place of Worship grade I, CA	roof. Wood shingle spire to tower. Plan: nave, north and south aisles, north transept, three-stage west tower with spire and south porch. Noted for retaining much of its
	CONDITION:	Poor	medieval fabric with an impressive interior. The tower masonry in particular is fractured and bulging and in poor
	PRIORITY CATEGORY:	C (New entry)	condition. Repair and repointing of the eastern gables and
	OWNER TYPE:	Religious organisation	gable parapets is also required together with repair of the rood stair roof, and rainwater goods.
	LIST ENTRY NUMBER:	1105250	Contact: Annie Evans 0117 975 0673

© Historic England



SITE NAME:	Church of Holy Cross, Highampton	Parish church. C12 origins with a late C15 tower and the rest of the church rebuilt in 1837. Restored in 1876. The
DESIGNATION:	Listed Place of Worship grade II*	church suffers from water ingress and damp possibly associated with its very exposed position. The tower walls
CONDITION:	Poor	are damp. Active insect infestation to ceiling timber ribs. Roof structure unstable in storms and some roof slates
PRIORITY CATEGORY:	A (C)	cracked and missing. North west window buckled and
OWNER TYPE:	Religious organisation	missing glass.
LIST ENTRY NUMBER:	1165844	Contact: Annie Evans 0117 975 0673

© Historic England

# PRIORITY CATEGORIES

## Immediate risk of further rapid deterioration or loss of fabric; no А

- Immediate risk of further rapid deterioration or loss of fabric; solution agreed but not yet В implemented.
- C Slow decay; no solution agreed.
- D Slow decay; solution agreed but F not yet implemented.
   E Under repair or in fair to good repair, but no user identified; or under threat of vacancy with no obvious new user (applicable only to buildings capable of beneficial use) use).

Repair scheme in progress and (where applicable) end use or user identified; or functionally redundant buildings with new use agreed but not yet implemented.

NOTE Last year's priority category is shown in brackets (otherwise, New Entry is noted).

# ABBREVIATIONS

- CA Conservation Area LB Listed Building LPA Local Planning Authon NP National Park RPG Registered Park and 0 SM Scheduled Monumen UA Unitary Authority WHS World Heritage Site
  - Conservation Area Listed Building Local Planning Authority National Park Registered Park and Garden Scheduled Monument

## HERITAGE AT RISK 2022 / SOUTH WEST / WEST DEVON

	SITE NAME:	Church of St Mary, Walkhampton, West Devon	Church in an elevated position on the edge of Dartmoor about a mile outside the village. Largely C14 but may be
	DESIGNATION:	Listed Place of Worship grade I, CA	pre-conquest in foundation. Aisle and tower added in the C15. Local rubble with granite dressings. Cornish slate roofs. Tower is wet with large amounts of vegetation
	CONDITION:	Poor	growth. Valley gutter and rainwater goods in need of w
	PRIORITY CATEGORY:	C (C)	
	OWNER TYPE:	Religious organisation	
	LIST ENTRY NUMBER:	1105371	Contact: Annie Evans 0117 975 0673
D Historic England			

© Historic England

and the second s

「大学学校」

SITE NAME:	Iron Age defended settlement in Dunterue Wood,	570 metres south	of Castle Head, Dunterton
DESIGNATION:	Scheduled Monument, RPG grade I	LIST ENTRY NUMBER:	1020273
CONDITION:	Generally satisfactory but with significant localised problems	Stable	
PRINCIPAL VULNERABILITY:	Scrub/tree growth	NEW ENTRY?:	No
OWNER TYPE:	Commercial company	CONTACT:	Andy Crabb 01626 832093
SITE NAME:	Bowl barrow 375 metres north east of Higher Ewo	orthy, Germanswee	k
DESIGNATION:	Scheduled Monument	LIST ENTRY NUMBER:	1020084
CONDITION:	Generally satisfactory but with significant localised problems	TREND:	Declining
PRINCIPAL VULNERABILITY:	Arable ploughing	NEW ENTRY?:	No
OWNER TYPE:	Private	CONTACT:	Andy Crabb 01626 832093
SITE NAME:	Bowl barrow 620 metres north of Higher Eworthy	, Germansweek	
DESIGNATION:	Scheduled Monument	LIST ENTRY NUMBER:	1017971
CONDITION:	Generally unsatisfactory with major localised problems	TREND:	Declining
PRINCIPAL VULNERABILITY:	Animal burrowing - extensive	NEW ENTRY?:	No
OWNER TYPE:	Private	CONTACT:	Andy Crabb 01626 832093
SITE NAME:	Morwellham Quay: transport infrastructure, part o Gulworthy	f the water control	system and a manganese mill,
DESIGNATION:	Scheduled Monument, 3 LBs, WHS	LIST ENTRY NUMBER:	1021461
CONDITION:	Generally satisfactory but with significant localised problems	TREND:	Stable
PRINCIPAL VULNERABILITY:	Development requiring planning permission	NEW ENTRY?:	No
OWNER TYPE:	Mixed, multiple owners	CONTACT:	Andy Crabb 01626 832093
site name:	Gawton arsenic mine and flue, Gulworthy / Bere Fo	errers	
DESIGNATION:	Scheduled Monument, WHS	LIST ENTRY NUMBER:	1002667
CONDITION:	Extensive significant problems	TREND:	Declining
PRINCIPAL VULNERABILITY:	Vehicle damage/erosion - extensive	NEW ENTRY?:	No
OWNER TYPE:	Private, multiple owners	CONTACT:	Nick Russell 0117 975 0671
SITE NAME:	Round barrow cemetery and beacon at Heathfield, / Brentor	650 metres west o	of Moorlands, Lamerton / Milton Abbo
DESIGNATION:	Scheduled Monument	LIST ENTRY NUMBER:	1020075
CONDITION:	Generally unsatisfactory with major localised problems	TREND:	Declining
PRINCIPAL VULNERABILITY:	Plant growth	NEW ENTRY?:	No

#### PRIORITY CATEGORIES

Immediate risk of further rapid deterioration or loss of fabric; no А

Immediate risk of further rapid deterioration or loss of fabric; solution agreed but not yet В

implemented. C Slow decay; no solution agreed.

D Slow decay; solution agreed but F not yet implemented.
 E Under repair or in fair to good repair, but no user lidentified; or under threat of vacancy with no obvious new user (applicable only to buildings capable of beneficial use)

use).

Repair scheme in progress and (where applicable) end use or user identified; or functionally redundant buildings with new use agreed but not yet implemented.

NOTE Last year's priority category is shown in brackets (otherwise, New Entry is noted).

- CA Conservation Area LB Listed Building LPA Local Planning Authon NP National Park RPG Registered Park and 0 SM Scheduled Monumen UA Unitary Authority WHS World Heritage Site
  - Conservation Area Listed Building Local Planning Authority National Park Registered Park and Garden Scheduled Monument

#### HERITAGE AT RISK 2022 / SOUTH WEST / WEST DEVON / DORSET (UA)

SITE NAME:	Roman forts, marching camps and associated monuments, North Tawton				
DESIGNATION:	Scheduled Monument	1021151			
CONDITION:	Generally satisfactory but with significant localised problems	TREND:	Declining		
PRINCIPAL VULNERABILITY:	Arable ploughing	NEW ENTRY?:	No		
OWNER TYPE:	Private, multiple owners	CONTACT:	Andy Crabb 01626 832093		
SITE NAME:	Two bowl barrows 200 metres north east of New	land Cross, North	Tawton		
DESIGNATION:	Scheduled Monument	LIST ENTRY NUMBER:	1017131		
CONDITION:	Extensive significant problems	TREND:	Declining		
PRINCIPAL VULNERABILITY:	Arable ploughing	NEW ENTRY?:	No		
OWNER TYPE:	Private	CONTACT:	Andy Crabb 01626 832093		
SITE NAME:	Guide post at Place Cross, Okehampton Hamlets				
DESIGNATION:	Scheduled Monument	LIST ENTRY NUMBER:	1020069		
CONDITION:	Extensive significant problems	TREND:	Declining		
PRINCIPAL VULNERABILITY:	Other	NEW ENTRY?:	No		
OWNER TYPE:	Local authority	CONTACT:	Andy Crabb 01626 832093		
SITE NAME:	Inscribed stones in vicarage garden, Tavistock				
DESIGNATION:	Scheduled Monument, CA, WHS	LIST ENTRY NUMBER:	1003871		
CONDITION:	Generally unsatisfactory with major localised problems	TREND:	Declining		
PRINCIPAL VULNERABILITY:	Plant growth - General	NEW ENTRY ?:	No		
TRINCIPAL VOLINEIVABILITY.	Thank growth - General				

DORSET (UA)

	SITE NAME:	Maiden Street Methodist Church, Maiden Street, Weymouth	Former Methodist church. Fire in January 2002 left the church a gutted, roofless ruin. Subsequent health and safety works completely cleared the interior. Consent was granted in 2007 but not implemented for conversion/ reconstruction to mixed residential and commercial use. The site changed hands in 2016. In November 2019, planning permission and listed building consent applications for residential conversion/reconstruction were granted, but works have not commenced as of May 2022.
	DESIGNATION:	Listed Building grade II*, CA	
11000	CONDITION:	Very bad	
	OCCUPANCY:	Vacant/not in use	
© Historic England	PRIORITY CATEGORY:	D (D)	
	OWNER TYPE:	Private	
	LIST ENTRY NUMBER:	1142294	Contact: Eve Van Der Steen 01179750685



			Due to coastal erosion, the site is in imminent danger of
	DESIGNATION:	Scheduled Monument and Listed Building grade II*, WHS	collapse
The second	CONDITION:	Fair	
	OCCUPANCY:	N/A	
	PRIORITY CATEGORY:	C (C)	
	OWNER TYPE:	Local authority	
	LIST ENTRY NUMBER:	1020062 and 1096763	Contact: John Ette 0117 975 0687

© Historic England

# PRIORITY CATEGORIES

- Immediate risk of further rapid deterioration or loss of fabric; no А
- Immediate risk of further rapid deterioration or loss of fabric; solution agreed but not yet В implemented.
- C Slow decay; no solution agreed.

 D Slow decay; solution agreed but F not yet implemented.
 E Under repair or in fair to good repair, but no user identified; or under threat of vacancy with no obvious new user (applicable only to buildings capable of beneficial use) use).

Repair scheme in progress and (where applicable) end use or user identified; or functionally redundant buildings with new use agreed but not yet implemented.

NOTE Last year's priority category is shown in brackets (otherwise, New Entry is noted).

- CA Conservation Area LB Listed Building LPA Local Planning Authon NP National Park RPG Registered Park and 0 SM Scheduled Monumen UA Unitary Authority WHS World Heritage Site
  - Conservation Area Listed Building Local Planning Authority National Park Registered Park and Garden Scheduled Monument

	SITE NAME:	Parnham House, Beaminster	Picturesque C16 country house, altered in 1810 by Nash
	LIST ENTRY NUMBER:	1015693 and 1305224; 1118743; 1305209; 1118706; 1118747; 1172244; 1118746; 1172220; 1324227; 1118741; 1118742; 1118744; 1118745; 1118748	Contact: Daniel Bashford 07824 103102
	OWNER TYPE:	Mixed, multiple owners	
© Historic England	PRIORITY CATEGORY:	D (D)	
	OCCUPANCY:	Vacant/not in use	
UNITED AND AND AND AND AND AND AND AND AND AN	CONDITION:	Poor	published photo shows the dovecote, which is disused a unstable. It has potential for low-key use in conjunction with a visitor attraction centred on the nearby Tithe Bar complex. In 2018/19, Historic England Repair Grants helped to fund project development work on the Tithe Barn and also works to the Granary.
	DESIGNATION:	Scheduled Monument and Listed Buildings - 5 grade I; 5 grade II*; 4 grade II, LB grade II, part in CA	
E and	SITE NAME:	The dovecote, malthouse, outer gatehouse and walling, gateway, granary and tithe barn, St Peter's Abbey, Abbotsbury	This large scheduled site contains 12 individually listed buildings, six of which are in poor or very bad condition Several of the buildings were included in a 2013/14 condition survey to inform a future repair strategy. The



SITE NAME:	Parnham House, Beaminster	Picturesque C16 country house, altered in 1810 by Nash
DESIGNATION:	Listed Building grade I, RPG grade II*	and remodelled in early C20. A catastrophic fire in April 2017 destroyed the majority of the roof and internal structure. The external shell largely survives although in a
CONDITION:	Very bad	fragile state. Since March 2020 Historic England has been in pre-application discussions regarding the new owner's
OCCUPANCY:	Part occupied/part in use	plans to use Parnham as a hospitality venue. Applications
PRIORITY CATEGORY:	A (A)	for related new development have been made and a phased repair approach commenced on the house with
OWNER TYPE:	Private	scaffolding of the north stables in November 2021. A comprehensive scheme is still awaited.
LIST ENTRY NUMBER:	1221178	Contact: Jenny Chesher 0117 975 0686

© Historic England

	SITE NAME:	Literary and Scientific Institute, East Street, Bridport	Founded 1835 as Mechanics Institute and reconstituted 1855 as Literary and Scientific Institute. Bridport
	DESIGNATION:	Listed Building grade II*, CA	Development Trust delivered project to repair and extend the building with National Lottery Heritage Fund support
100 m	CONDITION:	Fair	and grant-aid from Historic England. Works largely completed in 2018 although some outstanding issues
	OCCUPANCY:	Part occupied/part in use	remain.
	PRIORITY CATEGORY:	F (F)	
	OWNER TYPE:	Charity (non-heritage)	
ind	LIST ENTRY NUMBER:	8999	Contact: Sarah Ball 0117 975 0666

© Historic England



© Historic England

	SITE NAME:	Messrs Norman goods warehouse, Station Road, West Bay, Bridport	C18, possibly older. Former bonded stores. The yard is being used as an antiques/pop-up market. Discussions between Dorset Council, the head lessee and Historic		
	DESIGNATION:	Listed Building grade II*, CA	England regarding the repair of the listed building and use of the site stalled. In March 2021, a listed building consent		
	CONDITION:	Fair	application for retrospective works to provide access to the upper floors was refused by Dorset Council on the		
	OCCUPANCY:	Part occupied/part in use	basis that it has caused harm to the listed building.		
-	PRIORITY CATEGORY:	E (E)			
	OWNER TYPE:	Private			
	LIST ENTRY NUMBER:	1228722	Contact: Eve Van Der Steen 01179750685		

# PRIORITY CATEGORIES

- Immediate risk of further rapid deterioration or loss of fabric; no А
- Immediate risk of further rapid deterioration or loss of fabric; solution agreed but not yet В implemented.
- C Slow decay; no solution agreed.

 D Slow decay; solution agreed but F not yet implemented.
 E Under repair or in fair to good repair, but no user identified; or under threat of vacancy with no obvious new user (applicable only to buildings capable of beneficial use) use).

Repair scheme in progress and (where applicable) end use or user identified; or functionally redundant buildings with new use agreed but not yet implemented.

NOTE Last year's priority category is shown in brackets (otherwise, New Entry is noted).

- CA Conservation Area LB Listed Building LPA Local Planning Authon NP National Park RPG Registered Park and 0 SM Scheduled Monumen UA Unitary Authority WHS World Heritage Site
  - Conservation Area Listed Building Local Planning Authority National Park Registered Park and Garden Scheduled Monument

	SITE NAME:	North Lodges, Lulworth Castle, Coombe Keynes	Ornamental gate lodges and gateway to Lulworth Castle, 1785. The lodges and gates are stable but the flank walls
	DESIGNATION:	Scheduled Monument and Listed Building grade II*, part in RPG grade II, part in CA	and mock-fortifications are in poor condition. The estate i exploring possible funding for the repair of the lodges. It is hoped that with the Estate's newly appointed architect working on nearby Bindon, that the Estate's direct labour
	CONDITION:	Poor	will be able to carry out repairs to the walls. They are currently successfully repairing outer walls.
	OCCUPANCY:	Vacant/not in use	currently successfully repairing outer wans.
	PRIORITY CATEGORY:	C (C)	
Historic England	OWNER TYPE:	Private	
	LIST ENTRY NUMBER:	1016685 and 1323333	Contact: Sasha Chapman 0117 975 1338
1 1 1 1 1 1 1 1 1 1 1 1 1 1 1 1 1 1 1	SITE NAME:	Marshwood Castle, Marshwood	The site comprises a rectangular earthwork enclosure with
	DESIGNATION:	Scheduled Monument and Listed Building grade II*, LB grade II	a moat (partly filled). There are substantial remains of the internal ramparts and the motte. These masonry structur require consolidation and careful on-going management.
A A A A	CONDITION:	Poor	The masonry is precarious and currently being eroded by both stock and vegetation.
1 1 1 1 1 1 1 1 1 1 1 1 1 1 1 1 1 1 1	OCCUPANCY:	N/A	both stock and vegetation.
Part of the second	PRIORITY CATEGORY:	C (C)	
	OWNER TYPE:	Private	
Historic England	LIST ENTRY NUMBER:	1002836 and 1324105	Contact: Daniel Bashford 07824 103102
	SITE NAME:	Abbey Church of St Mary, St Sansom and St Branwalader, Milton Abbas	Formerly church of a Benedictine abbey now used as a school chapel. Mainly C14, upper part of tower and north transept C15. Restored c1790 by J Wyatt and 1865 by Si
	DESIGNATION:	Listed Building grade I, RPG grade II*, CA	Gilbert Scott. Walls of stone and flint with ashlar dressing Nave and aisles were not rebuilt after fire in C14. Repairs to roofs, windows, floors and drainage has been complet
	CONDITION:	Fair	with Viridor funding. Transept roofs and tower louvres
	OCCUPANCY:	Occupied/in use	remain vulnerable.
Historic England	PRIORITY CATEGORY:	E (E)	
	OWNER TYPE:	Religious organisation	
	LIST ENTRY NUMBER:	1304822	Contact: Sarah Ball 0117 975 0666
Maam	SITE NAME:	Icehouse at Ringstead, 660 metres south west of Pit House, Osmington	A small C19 icehouse, built to serve the needs of the loca fishing community. It is now in unmanaged woodland, wit trees and ivy growing over it. The roots will have
	DESIGNATION:	Scheduled Monument	weakened the roof and there is a high risk of damage from falling trees.
	CONDITION:	Very bad	0
	OCCUPANCY:	Vacant/not in use	
	PRIORITY CATEGORY:	C (C)	
	OWNER TYPE:	Private	
Historic England	LIST ENTRY NUMBER:	1020358	Contact: Daniel Bashford 07824 103102
	SITE NAME:	Rufus Castle, Church Ope Road, Easton, Portland	Present structure probably late C15, on site of earlier building captured in 1142 by Earl Robert of Gloucester.
7800	DESIGNATION:	Scheduled Monument and Listed Buildings - I grade I; I grade II*, LB grade II, CA, WHS	Ruinous and in need of conservative repair and consolidation. Scheme of repair and urgent works carried out in 2010 with Historic England grant although more work is still needed. Site has a new owner and discussion
	CONDITION:	Poor	are at an early stage. The monument also includes the ru
	OCCUPANCY:	N/A	of a C12 grade II* church, St Andrews, believed to stand the site of an earlier Saxon church.
and the second second	PRIORITY CATEGORY:	С (С)	
Historic England Archive	OWNER TYPE:	Private	
	LIST ENTRY NUMBER:		Contact: Sarah Ball 0117 975 0666
		,	
RIORITY CATEGORIES	D Slow decay; solution	agreed but <b>F</b> Repair scheme in progress ar	ABBREVIATIONS nd NOTE CA Conservation Area
deterioration or loss of fabric; no solution agreed. Immediate risk of further rapid deterioration or loss of fabric;		d. (where applicable) end use o nir to good user identified; or functionally dentified; or redundant buildings with new	or Last year's priority category is LB Listed Building y shown in brackets (otherwise, LPA Local Planning Authority v use New Entry is noted). NP National Park

deterioration or loss of fabric; solution agreed but not yet implemented. C Slow decay; no solution agreed.

epair, out no user identified, or under threat of vacancy with no obvious new user (applicable only to buildings capable of beneficial use).

- RPG
   Registered Park and Garden

   SM
   Scheduled Monument

   UA
   Unitary Authority

   WHS
   World Heritage Site

	. ,		
	SITE NAME:	Church of St Peter, Grove Road, Grove, Portland	Former Church of England church in robust Romanesque style, erected in 1872. Designed by Major General Edmund
	DESIGNATION:	Listed Building grade II*, CA	du Cane, built by convict labour from Portland's prison and later transferred to the parish. No longer used for worship
	CONDITION:	Poor	and in poor condition. Relatively complete interior of interest as an undivided space and with robust
	OCCUPANCY:	Vacant/not in use	contemporary fittings. Local Authority considering taking
	PRIORITY CATEGORY:	C (C)	action against owner.
	OWNER TYPE:	Private	
© Historic England Archive	LIST ENTRY NUMBER:	1205607	Contact: Eve Van Der Steen 01179750685

	SITE NAME:	Sherborne House, Newland, Sherborne	Grand town house of c1720 with earlier elements, formerly a school last used in the 1990s. Fine internal
	DESIGNATION:	Listed Building grade I, CA	features include a grand stairhall decorated with Thornhill wall paintings. External reparirs undertaken in 2012 were
I I I TIGH	CONDITION:	Fair	funded by developent of part of the rear garden but the house remained unused with internal refurbishment still to
	OCCUPANCY:	Vacant/not in use	be completed. It was sold in 2018 and a new charitable
	PRIORITY CATEGORY:	E (E)	trust was set up for it. Following extensive pre-application discussions, approval was granted in 2021 for its reuse and
	OWNER TYPE:	Charity (heritage)	development as an arts and community centre. Work has now commenced in its grounds.
© Historic England Archive	coric England Archive LIST ENTRY NUMBER:    0694	1110694	Contact: Jenny Chesher 0117 975 0686

© Historic England	SITE NAME:	Sturminster Newton Castle, Sturminster Newton	Ruins of C14 stone built manor house within Sturminster Newton Castle, a probable Iron Age promontory fort
	DESIGNATION:	Scheduled Monument and Listed Building grade II*, CA	overlooking the River Stour. Upstanding remains are in a very precarious position and a considerable amount of consolidation work is urgently required to avoid significant
	CONDITION:	Very bad	areas of collapse. Historic England architectural survey team has recorded the structure. The site is up for sale a we hope to engage in discussions with the new owner a soon as possible to discuss the most urgent works.
	OCCUPANCY:	N/A	
	PRIORITY CATEGORY:	A (A)	
	OWNER TYPE:	Private	
	LIST ENTRY NUMBER:	1002719 and 1324461	Contact: Daniel Bashford 07824 103102

c England	SITE NAME:	Tithe Barn, Church Lane, Sydling St. Nicholas	Impressive C16 barn. It has an interesting constructional history and is part of an important complex of historic
	DESIGNATION:	Scheduled Monument and Listed Building grade II*, part in CA	buildings. Its gradual deterioration has recently shown signs of accelerating with the loss of an area of roof covering. Progress on finding a suitable use has stalled and part of the
	CONDITION:	Very bad	protective roof covering has become dislodged.
	OCCUPANCY:	Vacant/not in use	
	PRIORITY CATEGORY:	A (A)	
	OWNER TYPE:	Private	
	LIST ENTRY NUMBER:	1003209 and 1119426	Contact: Sarah Ball 0117 975 0666



© Historic

SITE NAME:	Barn and outbuilding range, Tarrant Abbey Farm, Tarrant Crawford	C15 barn with C18 outbuildings and alterations. No longer in agricultural use. Works have been undertaken to support the structure but deterioration is on-going and	
DESIGNATION:	Scheduled Monument and Listed Building grade II*	part of the roof has collapsed.	
CONDITION:	Very bad		
OCCUPANCY:	PANCY: N/A		
PRIORITY CATEGORY:	C (C)		
OWNER TYPE:	Private, multiple owners		
LIST ENTRY NUMBER:	1002715 and 1110841	Contact: Daniel Bashford 07824 103102	

#### PRIORITY CATEGORIES

© Historic England

Immediate risk of further rapid deterioration or loss of fabric; no А

- Immediate risk of further rapid deterioration or loss of fabric; solution agreed but not yet В implemented.
- C Slow decay; no solution agreed.
- D Slow decay; solution agreed but F not yet implemented.
   E Under repair or in fair to good repair, but no user identified; or under threat of vacancy with no obvious new user (applicable only to buildings capable of beneficial use)

use).

Repair scheme in progress and (where applicable) end use or user identified; or functionally redundant buildings with new use agreed but not yet implemented.

NOTE Last year's priority category is shown in brackets (otherwise, New Entry is noted).

- CA Conservation Area LB Listed Building LPA Local Planning Authon NP National Park RPG Registered Park and 0 SM Scheduled Monumen UA Unitary Authority WHS World Heritage Site Conservation Area Listed Building Local Planning Authority National Park Registered Park and Garden Scheduled Monument



	SITE NAME:	Holditch Court Tower, Thorncombe	This monument includes part of a fortified house situated within a farmyard. The part of the fortified house survive	within a farmyard. The part of the fortified house surviv
	DESIGNATION:	Scheduled Monument, LB grade projecting circular stair-turret in the south we	as a three-storeyed roofless rectangular plan tower with a projecting circular stair-turret in the south west angle and stands to a height of approximately eight metres. Historic	
P	CONDITION:	Poor	England funded a project development grant in 2018 for the removal of the ivy, a condition survey and measured	
	OCCUPANCY:	N/A	survey which were completed in 2020. Repairs are planned	
	PRIORITY CATEGORY:	D (C)	to be undertaken Summer 2022 funded by Historic England and Farming in Protected Lanscapes grants.	
	OWNER TYPE:	Private		
	LIST ENTRY NUMBER:	1002835	Contact: Sarah Ball 0117 975 0666	

© Historic England

© Historic England

© Historic England

© Historic E



Hing	SITE NAME:	Stable Block immediately south east of Little Toller Farm, Toller Fratrum	Mid C16 stable building, forming part of a working farm but currently disused. The thatch is in a very degraded state leading to partial collapse of the roof and rear wall
	DESIGNATION:	Listed Building grade II*	structure at the end of 2011. The stable building has been scaffolded with a temporary roof structure but it is not
	CONDITION:	Very bad	longer protecting the collapsed historic fabric. The long term repair of the structure needs to be explored along
	OCCUPANCY:	Vacant/not in use	with possible funding sources.
	PRIORITY CATEGORY:	C (C)	
	OWNER TYPE:	Private	
	LIST ENTRY NUMBER:	1228876	Contact: Sarah Ball 0117 975 0666



Former Methodist church, c1818, and the meeting place of SITE NAME: Former Methodist Chapel, Dorchester Road, Tolpuddle the Tolpuddle Martyrs. Building bought by Tolpuddle Old Chapel Trust at the beginning of 2015. Historic England grant awarded in 2014 to carry out emergency works and DESIGNATION: Listed Building grade II\*, CA undertake project development work; completed in spring CONDITION: Poor 2015. Capital works project to repair and extend chapel OCCUPANCY: N/A commenced autumn 2021 due for completion end 2022. Funded by National Lottery Heritage Fund wiith Historic PRIORITY CATEGORY: F (D) England match-funding for repairs to fabric of former chapel. OWNER TYPE: Charity (heritage) LIST ENTRY NUMBER: 1119849 Contact: Sarah Ball 0117 975 0666

	SITE NAME:	Royal Naval Cordite Factory at Holton Heath, Wareham St. Martin	The cordite factory was built in 1916, and continued to produce explosives until 1945. It covers a large area of land, with lots of small workshops surrounded by earth
	DESIGNATION:	Scheduled Monument, LB grade II	banks, to contain any accidental blasts. A large number of individual buildings and structures still remain, now in varying degrees of collapse, and a programme of works to
	CONDITION:	Very bad	identify and repair the most significant of these is urgently needed. Much of the site is within a nature reserve and
	OCCUPANCY:	Vacant/not in use	only open to the public by prior arrangement. The area
	PRIORITY CATEGORY:	A (A)	included in the scheduling was extended in 2016.
England	OWNER TYPE:	Mixed, multiple owners	
	LIST ENTRY NUMBER:	1019151	Contact: Daniel Bashford 07824 103102



	SITE NAME:	Higher Abbott's Wootton Farmhouse, Abbott's Wootton Lane, Whitchurch Canonicorum	mer monastic site, now farmhouse. Following sale in 17, significant unauthorised works were undertaken ernally. There was a partial collapse of the historic ceiling
	DESIGNATION:	Listed Building grade II*	at first floor level and cracks were visible on the east gable. Following lengthy discussions with the owner's architect,
L.	CONDITION:		contractor and Dorset Council, works to reverse the inappropriate unauthorised work and repair the building
	OCCUPANCY:	Vacant/not in use	were underway in late 2020.
ad a start	PRIORITY CATEGORY:	C (C)	
	OWNER TYPE:	Private	
	LIST ENTRY NUMBER:	1216622	Contact: Eve Van Der Steen 01179750685

© Historic England

# PRIORITY CATEGORIES

- Immediate risk of further rapid deterioration or loss of fabric; no А
- solution agreed. Immediate risk of further rapid deterioration or loss of fabric; В solution agreed but not yet implemented.
- C Slow decay; no solution agreed.
- Slow decay; solution agreed but F not yet implemented.

D

Е

Under repair or in fair to good repair, but no user identified; or under threat of vacancy with no obvious new user (applicable only to buildings capable of beneficial use).

Repair scheme in progress and (where applicable) end use or user identified; or functionally redundant buildings with new use agreed but not yet implemented.

NOTE Last year's priority category is shown in brackets (otherwise, New Entry is noted).

- CA LB
- LPA
- Conservation Area Listed Building Local Planning Authority National Park NP
- RPG Registered Park and Garden Scheduled Monument SM
- UA Unitary Authority WHS World Heritage Site



SITE NAME:	Grotto 250 metres south east of St Giles House, Wimborne St. Giles	Grotto c1751-53, located 250 metres to the south east the house, at the east end of a winding channel of wate running towards the lake. One of several garden build
DESIGNATION:	Listed Building grade II*, RPG grade II*	situated in the C17 and C18 landscape. The Grotto was subject to a major programme of repair during 2014, under a Natural England Stewardship scheme. External
CONDITION:	Poor	consolidation and much of the internal shell decoration reinstated. A further and final phase of repair to the
OCCUPANCY:	N/A	structural vaults which are largely below water level, is
PRIORITY CATEGORY:	E (E)	needed.
OWNER TYPE:	Private	
LIST ENTRY NUMBER:	1120131	Contact: Sarah Ball 0117 975 0666

© Historic England



14	SITE NAME:	Manor Farm barn, Winterborne Clenston	Huge late C16 tithe barn part used for storage. The hammerbeam roof may have been reused from a monastic
A.I.	DESIGNATION:	Listed Building grade I	building at Milton Abbey. Partial roof collapse resulted in Historic England funding the erection of scaffolding as a
	CONDITION:	Very bad	temporary roof support. These repair works were completed in 2008, but there has been no further progress
	OCCUPANCY:	N/A	and the building is slowly deteriorating.
	PRIORITY CATEGORY:	C (C)	
	OWNER TYPE:	Mixed, multiple owners	
	LIST ENTRY NUMBER:	1110166	Contact: Sarah Ball 0117 975 0666

Bindon Abbey (site), Wool

Church of St John, The

Religious organisation

CA

Fair

D (D)

1279418

Harbour, West Bay, Bridport

Listed Place of Worship grade II,

Fair

N/A

E (E)

Private

1002703

Scheduled Monument, LB grade

© Historic England



SITE NAME:

DESIGNATION:

CONDITION:

OCCUPANCY:

OWNER TYPE:

SITE NAME:

DESIGNATION:

CONDITION:

OWNER TYPE:

D

Е

PRIORITY CATEGORY:

LIST ENTRY NUMBER:

PRIORITY CATEGORY:

LIST ENTRY NUMBER:

© Historic England



© Marcus Chantrey, Benjamin Beauchamp Architects



SITE NAME:	Church of St Peter and St Paul, Market Place, Blandford Forum	This church is a prime example of Georgian church architecture outside London. It was rebuilt after a fire
DESIGNATION:	Listed Place of Worship grade I, CA	between 1732 and 1739 to designs by John and William Bastard. The external stonework is in poor condition and there has been water ingress to the interior causing
CONDITION:	Poor	damage to the plaster work. A Development grant was awarded by the National Lottery Heritage Fund in January
PRIORITY CATEGORY:	F (B)	2019 for repairs works to nave roof, parapet gutters, high
OWNER TYPE:	Religious organisation	level masonry and internal plaster work. Repair work underway during 2022, due for completion Autumn 2022.
LIST ENTRY NUMBER:	1251913	Contact: Sarah Ball 0117 975 0666

progressing well.

This 1930s Arts and Crafts church is a simple, low building on the quayside, built to serve the local fishing community. Since it was added to the Heritage at Risk register in 2014, the congregation have made very good progress. Although there are still some areas of damp, and the leaded windows are leaking, the roofs have been repaired and the building is beginning to dry out. Some further work is needed but it is improving.

Bindon Abbey was founded as a Cistercian monastic house in 1172 and converted to a fine house in 1539 following the

Dissolution. Much of the building was burnt down during

the English Civil War but some of the structure survives as a standing ruin of up to seven metres high. The masonry

was very precarious, with several recent falls of stone, and

supported by scaffolding. In 2018, the estate received a repair grant from Historic England and most of the main

repairs are complete. Still some ivy removal and consolidation needed elsewhere on the site, but

Contact: Daniel Bashford 07824 103102

Contact: Daniel Bashford 07824 103102

© Historic England

# PRIORITY CATEGORIES

- Immediate risk of further rapid deterioration or loss of fabric; no
- solution agreed. Immediate risk of further rapid В deterioration or loss of fabric; solution agreed but not yet implemented.
- C Slow decay; no solution agreed.
- Slow decay; solution agreed but F not yet implemented. Under repair or in fair to good

repair, but no user identified; or under threat of vacancy with no obvious new user (applicable only to buildings capable of beneficial use)

Repair scheme in progress and (where applicable) end use or user identified; or functionally redundant buildings with new use agreed but not yet implemented.

NOTE Last year's priority category is shown in brackets (otherwise, New Entry is noted).

- Conservation Area Listed Building CA LB
- I PA
- Local Planning Authority National Park NP
- Registered Park and Garden Scheduled Monument RPG
- SM ŬA
- Unitary Authority World Heritage Site WHS

SITE NAME:

DESIGNATION:

CONDITION:

OWNER TYPE:

PRIORITY CATEGORY:

LIST ENTRY NUMBER:

CA

Poor

F (C)



Parish church. Entirely rebuilt 1836-8, by Charles Fowler in Church of St Andrew, The Gothic Revival style. Forest marble plinth, chert rubble Street, Charmouth walls with "long-and-short style" stone dressings. Window Listed Place of Worship grade II, dressings of Beer stone. Boscastle slate roofs; nave has tiled ridge. Tower and church walls are cement pointed which is failing causing water ingress. Unsuccessful in attempts to secure funding from National Lottery Heritage Fund. Reroofing of north porch underway in Spring 2019. Work to nave and aisles is due Summer 2022 to repair stonework Religious organisation and repoint walls. 1215162 Contact: Sarah Ball 0117 975 0666

© Marcus Chantrey, Benjamin Beauchamp Architects

·			
SITE NAME:	Bowl barrow 250 metres north west of Veiny C	heese Pond	
DESIGNATION:	Scheduled Monument	LIST ENTRY NUMBER:	1015191
CONDITION:	Extensive significant problems	TREND:	Declining
PRINCIPAL VULNERABILITY:	Arable ploughing	NEW ENTRY ?:	No
OWNER TYPE:	Private	CONTACT:	Daniel Bashford 07824 103102
SITE NAME:	Bowl barrow in Piddle Wood, 530 metres north east of Gate Barn		
DESIGNATION:	Scheduled Monument	LIST ENTRY NUMBER:	1015901
CONDITION:	Extensive significant problems	TREND:	Declining
PRINCIPAL VULNERABILITY:	Forestry	NEW ENTRY?:	No
OWNER TYPE:	Commercial company	CONTACT:	Daniel Bashford 07824 103102
SITE NAME:	Camp in Mistlebury Wood		
DESIGNATION:	Scheduled Monument	LIST ENTRY NUMBER:	1002455
CONDITION:	Generally unsatisfactory with major localised problems	TREND:	Declining
PRINCIPAL VULNERABILITY:	Animal burrowing - extensive	NEW ENTRY ?:	No
OWNER TYPE:	Charity (non-heritage)	CONTACT:	Daniel Bashford 07824 103102
SITE NAME:	Celtic fields on Pentridge Down		
DESIGNATION:	Scheduled Monument	LIST ENTRY NUMBER:	1002796
CONDITION:	Generally unsatisfactory with major localised problems	TREND:	Declining
PRINCIPAL VULNERABILITY:	Arable clipping	NEW ENTRY ?:	No
OWNER TYPE:	Private	CONTACT:	Daniel Bashford 07824 103102
SITE NAME:	Enclosure south of Humby's Stock Coppice		
DESIGNATION:	Scheduled Monument	LIST ENTRY NUMBER:	1005575
CONDITION:	Extensive significant problems	TREND:	Declining
PRINCIPAL VULNERABILITY:	Arable ploughing	NEW ENTRY?:	No
OWNER TYPE:	Commercial company	CONTACT:	Daniel Bashford 07824 103102
SITE NAME:	Long barrow 1200 metres south west of St Rum	bold's Church	
DESIGNATION:	Scheduled Monument	LIST ENTRY NUMBER:	1003206
CONDITION:	Unknown	TREND:	Declining
PRINCIPAL VULNERABILITY:	Scrub/tree growth	NEW ENTRY?:	No
OWNER TYPE:	Private	CONTACT:	Daniel Bashford 07824 103102

#### PRIORITY CATEGORIES

#### Immediate risk of further rapid deterioration or loss of fabric; no А

D

Е

- solution agreed. Immediate risk of further rapid deterioration or loss of fabric; В solution agreed but not yet implemented.
- C Slow decay; no solution agreed.

Slow decay; solution agreed but F not yet implemented.

Under repair or in fair to good repair, but no user identified; or under threat of vacancy with no obvious new user (applicable only to buildings capable of beneficial use).

Repair scheme in progress and (where applicable) end use or user identified; or functionally redundant buildings with new use agreed but not yet implemented.

NOTE Last year's priority category is shown in brackets (otherwise, New Entry is noted).

- CA
- LB LPA
- Conservation Area Listed Building Local Planning Authority National Park NP
- RPG Registered Park and Garden Scheduled Monument
- SM
- UA WHS Unitary Authority World Heritage Site

SITE NAME:	Long barrows and group of round barrows on Bok	erley Down	
DESIGNATION:	Scheduled Monument	LIST ENTRY NUMBER:	1002722
CONDITION:	Extensive significant problems	TREND:	Declining
PRINCIPAL VULNERABILITY:	Arable ploughing	NEW ENTRY?:	No
OWNER TYPE:	Private	CONTACT:	Daniel Bashford 07824 103102
SITE NAME:	The Double Barrow, a bowl barrow in Kite Hill Pla	ntation 250 metres	s south east of Roger's Hill Cottages
DESIGNATION:	Scheduled Monument	LIST ENTRY NUMBER:	1015900
CONDITION:	Generally satisfactory but with minor localised problems	TREND:	Improving
PRINCIPAL VULNERABILITY:	Scrub/tree growth	NEW ENTRY?:	No
OWNER TYPE:	Commercial company	CONTACT:	Daniel Bashford 07824 103102
SITE NAME:	Two bowl barrows 165 metres west of Veiny Chee	ese Pond	
DESIGNATION:	Scheduled Monument	LIST ENTRY NUMBER:	1015785
CONDITION:	Extensive significant problems	TREND:	Declining
PRINCIPAL VULNERABILITY:	Arable ploughing	NEW ENTRY?:	No
OWNER TYPE:	Private	CONTACT:	Daniel Bashford 07824 103102
SITE NAME:	Sandsfoot Castle		
DESIGNATION:	Scheduled Monument and Listed Building grade II*, WHS	LIST ENTRY NUMBER:	1020062 and 1096763
CONDITION:	Generally satisfactory but with significant localised problems	TREND:	Unknown
PRINCIPAL VULNERABILITY:	Coastal erosion	NEW ENTRY?:	No
OWNER TYPE:	Local authority	CONTACT:	John Ette 0117 975 0687
SITE NAME:	Abbotsbury Castle (camp), Abbotsbury		
DESIGNATION:	Scheduled Monument	LIST ENTRY NUMBER:	1002710
CONDITION:	Generally satisfactory but with significant localised problems	TREND:	Declining
PRINCIPAL VULNERABILITY:	Visitor erosion - extensive	NEW ENTRY?:	No
OWNER TYPE:	Private	CONTACT:	Sasha Chapman 0117 975 1338
SITE NAME:	Four bowl barrows 725 metres ESE of Wears Farm	n, Abbotsbury	
DESIGNATION:	Scheduled Monument	LIST ENTRY NUMBER:	1002825
CONDITION:	Generally satisfactory but with significant localised problems	TREND:	Declining
PRINCIPAL VULNERABILITY:	Scrub/tree growth	NEW ENTRY?:	No
OWNER TYPE:	Private	CONTACT:	Sasha Chapman 0117 975 1338
SITE NAME:	Round barrow 230 yards (210 metres) east of Whi	te Hill Plantation, A	Abbotsbury
DESIGNATION:	Scheduled Monument	LIST ENTRY NUMBER:	1002824
CONDITION:	Extensive significant problems	TREND:	Declining
PRINCIPAL VULNERABILITY:	Arable ploughing	NEW ENTRY?:	No
OWNER TYPE:	Private	CONTACT:	Sasha Chapman 0117 975 1338

# PRIORITY CATEGORIES

#### Immediate risk of further rapid deterioration or loss of fabric; no А

- B Immediate risk of further rapid deterioration or loss of fabric; solution agreed.
   C Slow decay; no solution agreed.

 D Slow decay; solution agreed but F not yet implemented.
 E Under repair or in fair to good repair, but no user identified; or under threat of vacancy with no obvious new user (applicable only to buildings capable of beneficial use) use).

Repair scheme in progress and (where applicable) end use or user identified; or functionally redundant buildings with new use agreed but not yet implemented.

NOTE Last year's priority category is shown in brackets (otherwise, New Entry is noted).

- CA Conservation Area LB Listed Building LPA Local Planning Authon NP National Park RPG Registered Park and 0 SM Scheduled Monumen UA Unitary Authority WHS World Heritage Site
  - Conservation Area Listed Building Local Planning Authority National Park Registered Park and Garden Scheduled Monument

SITE NAME:	Length of deer park bank and ditch at Alderholt,	Alderholt	
DESIGNATION:	Scheduled Monument	LIST ENTRY NUMBER:	1002394
CONDITION:	Generally unsatisfactory with major localised problems	TREND:	Declining
PRINCIPAL VULNERABILITY:	Animal burrowing - extensive	NEW ENTRY ?:	No
OWNER TYPE:	Mixed, multiple owners	CONTACT:	Daniel Bashford 07824 103102
SITE NAME:	Barrow east of Burnt House Bottom, Alton Pane	cras	
DESIGNATION:	Scheduled Monument	LIST ENTRY NUMBER:	1002862
CONDITION:	Generally unsatisfactory with major localised problems	TREND:	Declining
PRINCIPAL VULNERABILITY:	Arable clipping	NEW ENTRY ?:	No
OWNER TYPE:	Private	CONTACT:	Daniel Bashford 07824 103102
SITE NAME:	Bowl barrow on Worgret Heath, 320 metres no	rth west of High Tor	, Arne
DESIGNATION:	Scheduled Monument	LIST ENTRY NUMBER:	1018190
CONDITION:	Extensive significant problems	TREND:	Declining
PRINCIPAL VULNERABILITY:	Animal burrowing - extensive	NEW ENTRY ?:	No
OWNER TYPE:	Private	CONTACT:	Daniel Bashford 07824 103102
SITE NAME:	Linear boundary 870 metres south west of Sprin	g Farm, Ashmore	
DESIGNATION:	Scheduled Monument	LIST ENTRY NUMBER:	1020729
CONDITION:	Extensive significant problems	TREND:	Declining
PRINCIPAL VULNERABILITY:	Arable ploughing	NEW ENTRY?:	No
OWNER TYPE:	Private	CONTACT:	Daniel Bashford 07824 103102
SITE NAME:	Dyke on Haydon Down, Askerswell / Litton Che	eney	
DESIGNATION:	Scheduled Monument	LIST ENTRY NUMBER:	1002735
CONDITION:	Extensive significant problems	TREND:	Declining
PRINCIPAL VULNERABILITY:	Arable ploughing	NEW ENTRY ?:	Yes
OWNER TYPE:	Private	CONTACT:	Daniel Bashford 07824 103102
SITE NAME:	Bowl barrow on Beaminster Down 530 metres	outh east of East Axi	noller Farm, Beaminster
DESIGNATION:	Scheduled Monument	LIST ENTRY NUMBER:	1015049
CONDITION:	Generally unsatisfactory with major localised problems	TREND:	Declining
PRINCIPAL VULNERABILITY:	Arable clipping	NEW ENTRY?:	No
OWNER TYPE:	Mixed, multiple owners	CONTACT:	Daniel Bashford 07824 103102
SITE NAME:	Bowl barrow on Beaminster Down 770 metres	north east of Higher I	Meerhay Farm, Beaminster
DESIGNATION:	Scheduled Monument	LIST ENTRY NUMBER:	1015050
CONDITION:	Generally unsatisfactory with major localised problems	TREND:	Declining
PRINCIPAL VULNERABILITY:	Arable clipping	NEW ENTRY?:	No
OWNER TYPE:	Mixed, multiple owners	CONTACT:	Daniel Bashford 07824 103102

# PRIORITY CATEGORIES

#### Immediate risk of further rapid deterioration or loss of fabric; no А

- B Immediate risk of further rapid deterioration or loss of fabric; solution agreed.
   C Slow decay; no solution agreed.

 D Slow decay; solution agreed but F not yet implemented.
 E Under repair or in fair to good repair, but no user identified; or under threat of vacancy with no obvious new user (applicable only to buildings capable of beneficial use) use).

Repair scheme in progress and (where applicable) end use or user identified; or functionally redundant buildings with new use agreed but not yet implemented.

NOTE Last year's priority category is shown in brackets (otherwise, New Entry is noted).

- CA Conservation Area LB Listed Building LPA Local Planning Authon NP National Park RPG Registered Park and 0 SM Scheduled Monumen UA Unitary Authority WHS World Heritage Site Conservation Area Listed Building Local Planning Authority National Park Registered Park and Garden Scheduled Monument

Problems Problems Problems Problems Private, multiple owners CONTRACT: Private CONTRACT:	s Ferry, Bere Regis
Deconstruction         problems         Link of the section           PRINCEAL VULNERABILITY:         Forestry         New ENTRAT           DWNER TYPE:         Private, multiple owners         CONTACT:           STEE NAME:         Bowl barrow 515 metres south of the southern extent of Hors           DEBIGNATION:         Scheduled Monument         LISTENTRY           DEBIGNATION:         Extensive significant problems         TREND:           RINCERAL VULNERABILITY:         Arable ploughing         NEW ENTRY           OWNER TYPE:         Private         CONTACT:           DESIGNATION:         Scheduled Monument         LISTENTRY           CONDITION:         Extensive significant problems         TREND:           RINCERAL VULNERABILITY:         Arable ploughing         NEW ENTRY           OWNER TYPE:         Private         CONTACT:           STEE NAME:         Bowl barrow 790 metres north east of Haywards Farm, Bere Pown Farn, Bere Pown Private         Contract:           STEE NAME:         Bowl barrow 790 metres north east of Haywards Farm, Bere Pown Private         Contract:           STEE NAME:         Bowl barrow on Warren Heath, 350 metres south west of Wa	NUMBER: 1015899
DWNER TYPE:Private, multiple ownersCONTACT:BOWI barrow S15 metres south of the southern extent of HorsLIST ENTRYNCONTACT:Scheduled MonumentLIST ENTRYNCONTACT:PrivateREWERTRYNCONTACT:Arable ploughingNEWERTRYNDWNER TYPE:PrivateCONTACT:CONTACT:Bowl barrow S90 metres north east of Bere Down Farm, BereDesignations:CONTACT:Scheduled MonumentLIST ENTRYNCONTACT:PrivateCONTACT:CONTACT:PrivateCONTACT:CONTACT:PrivateCONTACT:CONTACT:PrivateCONTACT:CONTACT:PrivateCONTACT:CONTACT:PrivateCONTACT:CONTACT:PrivateCONTACT:CONTACT:PrivateCONTACT:CONTACT:PrivateCONTACT:CONTACT:PrivateCONTACT:CONTACT:PrivateCONTACT:CONTACT:PrivateCONTACT:CONTACT:PrivateCONTACT:CONTACT:PrivateCONTACT:CONTACT:PrivateCONTACT:CONTACT:PrivateCONTACT:CONTACT:PrivateCONTACT:CONTACT:PrivateCONTACT:CONTACT:PrivateCONTACT:CONTACT:Private, multiple ownersCONTACT:CONTACT:Private, multiple ownersCONTACT:CONTACT:Private, multiple ownersCONTACT:CONTACT:Private, multiple ownersCONT	Declining
STEENAME: Bowl barrow S15 metres south of the southern extent of Horse DESIGNATION: Scheduled Monument LIST ENTRY N Extensive significant problems TREND: RRINCIPAL VULNERABILITY: Arable ploughing NEW ENTRY OWNER TYPE: Private CONTACT: Scheduled Monument LIST ENTRY N Extensive significant problems TREND: RRINCIPAL VULNERABILITY: Arable ploughing NEW ENTRY OWNER TYPE: Private CONTACT: Scheduled Monument LIST ENTRY N Extensive significant problems TREND: RRINCIPAL VULNERABILITY: Arable ploughing NEW ENTRY OWNER TYPE: Private CONTACT: Scheduled Monument LIST ENTRY N Extensive significant problems TREND: RRINCIPAL VULNERABILITY: Arable ploughing NEW ENTRY CONTACT: Stee Scheduled Monument LIST ENTRY N Extensive significant problems TREND: RRINCIPAL VULNERABILITY: Arable ploughing NEW ENTRY CONTACT: STEE NAME: Bowl barrow 790 metres north east of Haywards Farm, Bere R DESIGNATION: Extensive significant problems TREND: RRINCIPAL VULNERABILITY: Arable ploughing NEW ENTRY CONTACT: STEE NAME: Bowl barrow on Warren Heath, 350 metres south west of Wa DESIGNATION: Extensive significant problems TREND: RRINCIPAL VULNERABILITY: Arable ploughing NEW ENTRY CONTACT: STEE NAME: CONTACT: CONTACT: STEE NAME: Group of six bowl barrows, forming a round barrow cemetery DESIGNATION: Scheduled Monument LIST ENTRY N CONTACT: STEE NAME: Contraction Scheduled Monument LIST ENTRY N CONTACT: STEE NAME: Contract Scheduled Monument LIST ENTRY N CONTACT: STEENAME: Contract LIST ENTRY N CONTACT: SCHEduled Monument LIST ENTRY N CONTACT: SCHEDULERABILITY: Plant growth New ENTRY OWNER TYPE: Contract LIST ENTRY N CONTACT: SCHEDULERABILITY: Plant growth NEW ENTRY OWNER TYPE: Private, multiple owners CONTACT: STEENAME: CONTACT: STEENAME: Long barrow on Bere Down, 1100 metres north east of Roke L DESIGNATION: Scheduled Monument LIST ENTRY N CONTACT: STEENAME: THE END Barrow, a bowl barrow 320 metres south west of WF DESIGNATION: Sch	Y?: No
DesiGNATION:     Scheduled Monument     LIST ENTRY N       CONDITION:     Extensive significant problems     TREND:       RINCIPAL VULNERABULTY:     Arable ploughing     NEWENTRY       OWNER TYPE:     Private     CONTACT:       STENAME:     Bowl barrow 590 metres north east of Bere Down Farm, Bere       DESIGNATION:     Scheduled Monument     LIST ENTRY N       CONTORN:     Extensive significant problems     TREND:       SCHODITION:     Extensive significant problems     TREND: </td <td>Daniel Bashford 07824 103102</td>	Daniel Bashford 07824 103102
CONDITION:         Extensive significant problems         TREND:           PRINCIPAL VULNERABILITY:         Arable ploughing         NEW ENTRYP           DWINER TYPE:         Private         CONTACT:           STE NAME:         Bowl barrow 590 metres north east of Bere Down Farm, Bere           DESIGNATION:         Scheduled Monument         LIST ENTRYN           CONTINCIP:         Extensive significant problems         TREND:           RINCIPAL VULNERABILITY:         Arable ploughing         NEW ENTRYN           OWNER TYPE:         Private         CONTACT:           STE NAME:         Bowl barrow 790 metres north east of Haywards Farm, Bere P           DESIGNATION:         Scheduled Monument         LIST ENTRYN           CONTION:         Extensive significant problems         TREND:           RINCIPAL VULNERABILITY:         Arable ploughing         NEW ENTRYN           OWNER TYPE:         Private         CONTACT:           Streaduled Monument         LIST ENTRYN         NEW ENTRYN           DESIGNATION:         Scheduled Monument         LIST ENTRYN           CONTION:         Extensive significant problems         TREND:           RINCIPAL VULNERABILITY:         Arable ploughing         NEW ENTRYN           DESIGNATION:         Scheduled Monument	rse Close Plantation, Bere Regis
PRINCIPAL VOLNERABILITY:     Arable ploughing     NEW BATKWY       OWNER TYPE:     Private     CONTACT:       BOWI barrow 590 metres north east of Bere Down Farm, Bere     Bowi barrow 590 metres north east of Bere Down Farm, Bere       DESIGNATION:     Scheduled Monument     LIST ENTRY N       CONTION:     Extensive significant problems     TREND:       PRINCIPAL VOLNERABILITY:     Arable ploughing     NEWENTRY       OWNER TYPE:     Private     CONTACT:       STE NAME:     Bowl barrow 790 metres north east of Haywards Farm, Bere F       DESIGNATION:     Scheduled Monument     LIST ENTRY N       CONTION:     Extensive significant problems     TREND:       PRINCIPAL VOLNERABILITY:     Arable ploughing     NEW ENTRY       OWNER TYPE:     Private     CONTACT:       STE NAME:     Bowl barrow on Warren Heath, 350 metres south west of Wa       DESIGNATION:     Scheduled Monument     LIST ENTRY N       CONDITION:     Extensive significant problems     TREND:       PRINCIPAL VOLNERABILITY:     Arable ploughing     NEW ENTRY       CONTACT:     Scheduled Monument     LIST ENTRY N       CONTION:     Extensive significant problems     TREND:       RENDERABILITY:     Arable ploughing     NEW ENTRY N       CONDITION:     Scheduled Monument     LIST ENTRY N    <	NUMBER: 1015386
CONTRETTYPE:         Private         CONTACT:           STEE NAME:         Bowl barrow 590 metres north east of Bere Down Farm, Bere         Bere Down Farm, Bere           DESIGNATION:         Scheduled Monument         LIST ENTRY N           CONTACT:         Extensive significant problems         TREND:           RRINCIPAL VULNERABILITY:         Arable ploughing         NEW ENTRY           OWINER TYPE:         Private         CONTACT:           STEE NAME:         Bowl barrow 790 metres north east of Haywards Farm, Bere F           DESIGNATION:         Scheduled Monument         LIST ENTRY N           CONDITION:         Extensive significant problems         TREND:           RRINCIPAL VULNERABILITY:         Arable ploughing         NEW ENTRY           OWINER TYPE:         Private         CONTACT:           STEE NAME:         Bowl barrow on Warren Heath, 350 metres south west of Wa           DESIGNATION:         Scheduled Monument         LIST ENTRY N           CONDITION:         Extensive significant problems         TREND:           RRINCIPAL VULNERABILITY:         Arable ploughing         NEW ENTRY           OWINER TYPE:         Commercial company         CONTACT:           STEE NAME:         Group of six bowl barrows, forming a round barrow cemetery           DESIGNATION:	Declining
STE NAME: Bowl barrow 590 metres north east of Bere Down Farm, Bere DESIGNATION: Scheduled Monument LIST ENTRY N CONDITION: Extensive significant problems TREND: RENDERATION: Arable ploughing NEW ENTRY OWNER TYPE: Private CONTACT: STE NAME: Bowl barrow 790 metres north east of Haywards Farm, Bere F DESIGNATION: Scheduled Monument LIST ENTRY N CONDITION: Extensive significant problems TREND: RENDERATION: Scheduled Monument LIST ENTRY N CONDITION: Extensive significant problems TREND: RENDERATION: Scheduled Monument LIST ENTRY N CONDITION: Extensive significant problems TREND: RENDERATION: Scheduled Monument LIST ENTRY N CONDITION: Extensive significant problems TREND: RENDERATION: Scheduled Monument LIST ENTRY N CONDITION: Extensive significant problems TREND: RENDE: RENDERATION: Scheduled Monument LIST ENTRY N Extensive significant problems TREND: RENDE: REN	Y?: No
DEDESIGNATION:Scheduled MonumentUST ENTRY NCONDITION:Extensive significant problemsTREND:PRINCIPAL VULNERABILITY:Arable ploughingNEW ENTRYDOWNER TYPE:PrivateCONTACT:SITE NAME:Bowl barrow 790 metres north east of Haywards Farm, Bere PDESIGNATION:Scheduled MonumentLIST ENTRY NCONDITION:Extensive significant problemsTREND:PRINCIPAL VULNERABILITY:Arable ploughingNEW ENTRY NDOWNER TYPE:PrivateCONTACT:SITE NAME:Bowl barrow on Warren Heath, 350 metres south west of WaDESIGNATION:Scheduled MonumentLIST ENTRY NCONDITION:Extensive significant problemsTREND:SITE NAME:Bowl barrow on Warren Heath, 350 metres south west of WaDESIGNATION:Scheduled MonumentLIST ENTRY NCONDITION:Extensive significant problemsTREND:PRINCIPAL VULNERABILITY:Arable ploughingNEW ENTRY NDOWNER TYPE:Commercial companyCONTACT:SITE NAME:Group of six bowl barrows, forming a round barrow cemetery problemsTREND:DESIGNATION:Scheduled MonumentLIST ENTRY NCONDITION:Generally unsatisfactory with major localised problemsTREND:RINCIPAL VULNERABILITY:Arable ploughingNEW ENTRY NDOWNER TYPE:Private, multiple ownersCONTACT:DESIGNATION:Scheduled MonumentLIST ENTRY NDESIGNATION:Scheduled MonumentLIST ENTRY NDESIGNATION: <td>Daniel Bashford 07824 103102</td>	Daniel Bashford 07824 103102
CONDITION:Extensive significant problemsTREND:RRINCIPAL VULNERABILITY:Arable ploughingNEW ENTRYPOWNER TYPE:PrivateCONTACT:SITE NAME:Bowl barrow 790 metres north east of Haywards Farm, Bere RDESIGNATION:Scheduled MonumentLIST ENTRY NCONDITION:Extensive significant problemsTREND:PRINCIPAL VULNERABILITY:Arable ploughingNEW ENTRYPDOWNER TYPE:PrivateCONTACT:SITE NAME:Bowl barrow on Warren Heath, 350 metres south west of WaDESIGNATION:Scheduled MonumentLIST ENTRY NCONDITION:Extensive significant problemsTREND:PRINCIPAL VULNERABILITY:Arable ploughingNEW ENTRYPDESIGNATION:Scheduled MonumentLIST ENTRY NCONDITION:Extensive significant problemsTREND:PRINCIPAL VULNERABILITY:Arable ploughingNEW ENTRYPDOWNER TYPE:Commercial companyCONTACT:SITE NAME:Generally unsatisfactory with major localised problemsTREND:PRINCIPAL VULNERABILITY:Plant growthNEW ENTRYPDESIGNATION:Scheduled MonumentLIST ENTRY NCONDITION:Extensive significant problemsCONTACT:SITE NAME:Long barrow on Bere Down, I 100 metres north east of Roke IDESIGNATION:Scheduled MonumentLIST ENTRY NCONDITION:Extensive significant problemsTREND:RRINCIPAL VULNERABILITY:Arable ploughingNEW ENTRYPDESIGNATION:Scheduled Monument </td <td>e Regis</td>	e Regis
RRINCIPAL VULNERABILITY:       Arable ploughing       NEW ENTRYP         DOWNER TYPE:       Private       CONTACT:         STEE NAME:       Bowl barrow 790 metres north east of Haywards Farm, Bere P         DESIGNATION:       Scheduled Monument       LIST ENTRY N         CONDITION:       Extensive significant problems       TREND:         RRINCIPAL VULNERABILITY:       Arable ploughing       NEW ENTRYP         DOWNER TYPE:       Private       CONTACT:         STEE NAME:       Bowl barrow on Warren Heath, 350 metres south west of Wa         DESIGNATION:       Scheduled Monument       LIST ENTRY N         CONDITION:       Extensive significant problems       TREND:         RRINCIPAL VULNERABILITY:       Arable ploughing       NEW ENTRYP         OWNER TYPE:       Commercial company       CONTACT:         SITE NAME:       Group of six bowl barrows, forming a round barrow cemetery         DESIGNATION:       Scheduled Monument       LIST ENTRY N         CONDITION:       Generally unsatisfactory with major localised       TREND:         SITE NAME:       Long barrow on Bere Down, 1100 metres north east of Roke I       DESIGNATION:         CONDITION:       Scheduled Monument       LIST ENTRY N         CONDITION:       Scheduled Monument       LIST ENTRY N	NUMBER: 1015378
OWNER TYPE:PrivateCONTACT:SITE NAME:Bowl barrow 790 metres north east of Haywards Farm, Bere RDESIGNATION:Scheduled MonumentLIST ENTRY NCONDITION:Extensive significant problemsTREND:PRINCIPAL VULNERABILITY:Arable ploughingNEW ENTRY?OWNER TYPE:PrivateCONTACT:SITE NAME:Bowl barrow on Warren Heath, 350 metres south west of WaDESIGNATION:Scheduled MonumentLIST ENTRY NCONDITION:Extensive significant problemsTREND:PRINCIPAL VULNERABILITY:Arable ploughingNEW ENTRY?CONDITION:Extensive significant problemsTREND:PRINCIPAL VULNERABILITY:Arable ploughingNEW ENTRY?OWNER TYPE:Commercial companyCONTACT:SITE NAME:Group of six bowl barrows, forming a round barrow cemeteryDESIGNATION:Scheduled MonumentLIST ENTRY NCONDITION:Generally unsatisfactory with major localised problemsTREND:RINCIPAL VULNERABILITY:Plant growthNEW ENTRY?OWNER TYPE:Long barrow on Bere Down, 1100 metres north east of Roke LDESIGNATION:Scheduled MonumentLIST ENTRY NCONDITION:Extensive significant problemsTREND:RINCIPAL VULNERABILITY:Arable ploughingNEW ENTRY?OWNER TYPE:Cong barrow on Bere Down, 1100 metres north east of Roke LDESIGNATION:Scheduled MonumentLIST ENTRY NCONDITION:Extensive significant problemsTREND:RINCIPAL VULNERABILITY:<	Declining
SITE NAME:       Bowl barrow 790 metres north east of Haywards Farm, Bere R         DESIGNATION:       Scheduled Monument       LIST ENTRY N         CONDITION:       Extensive significant problems       TREND:         PRINCIPAL VULNERABILITY:       Arable ploughing       NEW ENTRY N         OWNER TYPE:       Private       CONTACT:         STE NAME:       Bowl barrow on Warren Heath, 350 metres south west of Wa         DESIGNATION:       Scheduled Monument       LIST ENTRY N         CONDITION:       Extensive significant problems       TREND:         PRINCIPAL VULNERABILITY:       Arable ploughing       NEW ENTRY?         OWNER TYPE:       Commercial company       CONTACT:         STITE NAME:       Group of six bowl barrows, forming a round barrow cemetery         DESIGNATION:       Scheduled Monument       LIST ENTRY N         CONDITION:       Scheduled Monument       LIST ENTRY N         CONDITION:       Generally unsatisfactory with major localised       TREND:         PRINCIPAL VULNERABILITY:       Plant growth       NEW ENTRY?         OWNER TYPE:       Constart:       CONTACT:         SITE NAME:       Long barrow on Bere Down, 1100 metres north east of Roke I         DESIGNATION:       Scheduled Monument       LIST ENTRY N         COND	Y?: No
DESIGNATION:Scheduled MonumentLIST ENTRY NCONDITION:Extensive significant problemsTREND:PRINCIPAL VULNERABILITY:Arable ploughingNEW ENTRY?OWNER TYPE:PrivateCONTACT:SITE NAME:Bowl barrow on Warren Heath, 350 metres south west of WaDESIGNATION:Scheduled MonumentLIST ENTRY NCONDITION:Extensive significant problemsTREND:PRINCIPAL VULNERABILITY:Arable ploughingNEW ENTRY?OWNER TYPE:Commercial companyCONTACT:SITE NAME:Group of six bowl barrows, forming a round barrow cemeteryDESIGNATION:Scheduled MonumentLIST ENTRY NCONDITION:Scheduled MonumentLIST ENTRY NCONDITION:Scheduled MonumentLIST ENTRY NCONDITION:Generally unsatisfactory with major localised problemsTREND:PRINCIPAL VULNERABILITY:Plant growthNEW ENTRY?OWNER TYPE:Long barrow on Bere Down, 1100 metres north east of RokeDESIGNATION:CONDITION:Scheduled MonumentLIST ENTRY NCONDITION:Scheduled MonumentLIST ENTRY N <t< td=""><td>Daniel Bashford 07824 103102</td></t<>	Daniel Bashford 07824 103102
CONDITION:Extensive significant problemsTREND:PRINCIPAL VULNERABILITY:Arable ploughingNEW ENTRYPOWNER TYPE:PrivateCONTACT:SITE NAME:Bowl barrow on Warren Heath, 350 metres south west of WaDESIGNATION:Scheduled MonumentLIST ENTRY NCONDITION:Extensive significant problemsTREND:RRINCIPAL VULNERABILITY:Arable ploughingNEW ENTRYPOWNER TYPE:Commercial companyCONTACT:SITE NAME:Group of six bowl barrows, forming a round barrow cemeteryDESIGNATION:Scheduled MonumentLIST ENTRY NCONDITION:Generally unsatisfactory with major localised problemsTREND:OWNER TYPE:Private, multiple ownersCONTACT:SITE NAME:Long barrow on Bere Down, 1100 metres north east of Roke IDESIGNATION:Scheduled MonumentLIST ENTRY NCONDITION:Extensive significant problemsTREND:SITE NAME:Long barrow on Bere Down, 1100 metres north east of Roke IDESIGNATION:Scheduled MonumentLIST ENTRY NCONDITION:Extensive significant problemsTREND:PRINCIPAL VULNERABILITY:Arable ploughingNEW ENTRYPOWNER TYPE:PrivateCONTACT:SITE NAME:The End Barrow, a bowl barrow 320 metres south west of WrDESIGNATION:Scheduled MonumentLIST ENTRY NCONDITION:Scheduled MonumentLIST ENTRY NENTE NAME:The End Barrow, a bowl barrow 320 metres south west of WrDESIGNATION:Sched	Regis
PRINCIPAL VULNERABILITY:       Arable ploughing       NEW ENTRYP         OWNER TYPE:       Private       CONTACT:         SITE NAME:       Bowl barrow on Warren Heath, 350 metres south west of Wa         DESIGNATION:       Scheduled Monument       LIST ENTRY N         CONDITION:       Extensive significant problems       TREND:         PRINCIPAL VULNERABILITY:       Arable ploughing       NEW ENTRYP         OWNER TYPE:       Commercial company       CONTACT:         SITE NAME:       Group of six bowl barrows, forming a round barrow cemetery         DESIGNATION:       Scheduled Monument       LIST ENTRY N         CONDITION:       Scheduled Monument       LIST ENTRY N         CONDITION:       Generally unsatisfactory with major localised       TREND:         PRINCIPAL VULNERABILITY:       Plant growth       NEW ENTRYP         OWNER TYPE:       Private, multiple owners       CONTACT:         SITE NAME:       Long barrow on Bere Down, I 100 metres north east of Roke I       DESIGNATION:         OWNER TYPE:       Private, multiple owners       CONTACT:         SITE NAME:       Long barrow on Bere Down, I 100 metres north east of Roke I       DESIGNATION:         CONDITION:       Extensive significant problems       TREND:         PRINCIPAL VULNERABILITY:	NUMBER: 1015330
DWNER TYPE:PrivateCONTACT:SITE NAME:Bowl barrow on Warren Heath, 350 metres south west of WarDESIGNATION:Scheduled MonumentCONDITION:Extensive significant problemsRRINCIPAL VULNERABILITY:Arable ploughingOWNER TYPE:Commercial companyCONTACT:CONTACT:SITE NAME:Group of six bowl barrows, forming a round barrow cemeteryDESIGNATION:Scheduled MonumentCONDITION:Generally unsatisfactory with major localised problemsPRINCIPAL VULNERABILITY:Plant growthRRINCIPAL VULNERABILITY:Plant growthRRINCIPAL VULNERABILITY:Private, multiple ownersCONTACT:Scheduled MonumentCONTACT:Scheduled MonumentCONTACT:Scheduled MonumentCONTACT:Private, multiple ownersCONTACT:Scheduled MonumentDESIGNATION:Scheduled MonumentDESIGNATION:Scheduled MonumentDESIGNATION:Scheduled MonumentDESIGNATION:Scheduled MonumentDESIGNATION:Scheduled MonumentDESIGNATION:Scheduled MonumentDESIGNATION:The End Barrow, a bowl barrow 320 metres south west of WHDESIGNATION:Scheduled MonumentDESIGNATION:Scheduled MonumentDESIGNATION:Scheduled MonumentDESIGNATION:Scheduled MonumentDESIGNATION:Scheduled MonumentDESIGNATION:Scheduled MonumentDESIGNATION:Scheduled MonumentDESIGNATION:Schedul	Declining
SITE NAME:       Bowl barrow on Warren Heath, 350 metres south west of Wa         DESIGNATION:       Scheduled Monument       LIST ENTRY N         CONDITION:       Extensive significant problems       TREND:         PRINCIPAL VULNERABILITY:       Arable ploughing       NEW ENTRY?         OWNER TYPE:       Commercial company       CONTACT:         SITE NAME:       Group of six bowl barrows, forming a round barrow cemetery         DESIGNATION:       Scheduled Monument       LIST ENTRY N         CONDITION:       Scheduled Monument       LIST ENTRY N         CONDITION:       Generally unsatisfactory with major localised problems       TREND:         PRINCIPAL VULNERABILITY:       Plant growth       NEW ENTRY?         OWNER TYPE:       Private, multiple owners       CONTACT:         SITE NAME:       Long barrow on Bere Down, I 100 metres north east of Roke I       DESIGNATION:         CONDITION:       Extensive significant problems       TREND:         PRINCIPAL VULNERABILITY:       Arable ploughing       NEW ENTRY?         OWNER TYPE:       Private       CONTACT:         SITE NAME:       Long barrow on Bere Down, I 100 metres north east of Roke I         DESIGNATION:       Scheduled Monument       LIST ENTRY N         CONDITION:       Private       CONTACT: <td>Y?: No</td>	Y?: No
DESIGNATION:Scheduled MonumentLIST ENTRY NCONDITION:Extensive significant problemsTREND:PRINCIPAL VULNERABILITY:Arable ploughingNEW ENTRY?OWNER TYPE:Commercial companyCONTACT:SITE NAME:Group of six bowl barrows, forming a round barrow cemeteryDESIGNATION:Scheduled MonumentLIST ENTRY NCONDITION:Generally unsatisfactory with major localised problemsTREND:PRINCIPAL VULNERABILITY:Plant growthNEW ENTRY?OWNER TYPE:Private, multiple ownersCONTACT:SITE NAME:Long barrow on Bere Down, I 100 metres north east of Roke IDESIGNATION:Scheduled MonumentLIST ENTRY NCONDITION:Private, multiple ownersCONTACT:SITE NAME:Long barrow on Bere Down, I 100 metres north east of Roke IDESIGNATION:Scheduled MonumentLIST ENTRY NCONDITION:PrivateCONTACT:SITE NAME:Long barrow on Bere Down, I 100 metres north east of Roke IDESIGNATION:Scheduled MonumentLIST ENTRY NCONDITION:Extensive significant problemsTREND:REINCIPAL VULNERABILITY:Arable ploughingNEW ENTRY?OWNER TYPE:PrivateCONTACT:SITE NAME:The End Barrow, a bowl barrow 320 metres south west of WHDESIGNATION:Scheduled MonumentLIST ENTRY NDESIGNATION:Scheduled MonumentLIST ENTRY NDESIGNATION:Scheduled MonumentLIST ENTRY NDESIGNATION:Scheduled Monument	Daniel Bashford 07824 103102
DESIGNATION:Scheduled MonumentLIST ENTRY NCONDITION:Extensive significant problemsTREND:PRINCIPAL VULNERABILITY:Arable ploughingNEW ENTRY?OWNER TYPE:Commercial companyCONTACT:SITE NAME:Group of six bowl barrows, forming a round barrow cemeteryDESIGNATION:Scheduled MonumentLIST ENTRY NCONDITION:Generally unsatisfactory with major localised problemsTREND:PRINCIPAL VULNERABILITY:Plant growthNEW ENTRY?OWNER TYPE:Private, multiple ownersCONTACT:SITE NAME:Long barrow on Bere Down, I 100 metres north east of Roke IDESIGNATION:Scheduled MonumentLIST ENTRY NCONDITION:Private, multiple ownersCONTACT:SITE NAME:Long barrow on Bere Down, I 100 metres north east of Roke IDESIGNATION:Scheduled MonumentLIST ENTRY NCONDITION:PrivateCONTACT:SITE NAME:Long barrow on Bere Down, I 100 metres north east of Roke IDESIGNATION:Scheduled MonumentLIST ENTRY NCONDITION:Extensive significant problemsTREND:REINCIPAL VULNERABILITY:Arable ploughingNEW ENTRY?OWNER TYPE:PrivateCONTACT:SITE NAME:The End Barrow, a bowl barrow 320 metres south west of WHDESIGNATION:Scheduled MonumentLIST ENTRY NDESIGNATION:Scheduled MonumentLIST ENTRY NDESIGNATION:Scheduled MonumentLIST ENTRY NDESIGNATION:Scheduled Monument	/arren House, Bere Regis
PRINCIPAL VULNERABILITY:       Arable ploughing       NEW ENTRY?         OWNER TYPE:       Commercial company       CONTACT:         SITE NAME:       Group of six bowl barrows, forming a round barrow cemetery         DESIGNATION:       Scheduled Monument       LIST ENTRY N         CONDITION:       Generally unsatisfactory with major localised       TREND:         PRINCIPAL VULNERABILITY:       Plant growth       NEW ENTRY?         OWNER TYPE:       Private, multiple owners       CONTACT:         SITE NAME:       Long barrow on Bere Down, I 100 metres north east of Roke I       DESIGNATION:         Scheduled Monument       LIST ENTRY N         DESIGNATION:       Scheduled Monument       LIST ENTRY N         CONDITION:       Extensive significant problems       TREND:         PRINCIPAL VULNERABILITY:       Arable ploughing       NEW ENTRY?         OWNER TYPE:       Private       CONTACT:         STRE NAME:       The End Barrow, a bowl barrow 320 metres south west of WH         DESIGNATION:       Scheduled Monument       LIST ENTRY N         DESIGNATION:       Scheduled Monument       LIST ENTRY N         OWNER TYPE:       Private       CONTACT:         STRE NAME:       The End Barrow, a bowl barrow 320 metres south west of WH         DESIGNA	-
OWNER TYPE:Commercial companyCONTACT:SITE NAME:Group of six bowl barrows, forming a round barrow remeteryDESIGNATION:Scheduled MonumentLIST ENTRY NCONDITION:Generally unsatisfactory with major localised problemsTREND:PRINCIPAL VULNERABILITY:Plant growthNEW ENTRY?OWNER TYPE:Private, multiple ownersCONTACT:SITE NAME:Long barrow on Bere Down, I 100 metres north est of Roke IDESIGNATION:Scheduled MonumentLIST ENTRY NCONDITION:Extensive significant problemsTREND:PRINCIPAL VULNERABILITY:Arable ploughingNEW ENTRY?OWNER TYPE:PrivateCONTACT:SITE NAME:The End Barrow, a bowl barrow 320 metres south est of WHDESIGNATION:Scheduled MonumentLIST ENTRY NDESIGNATION:Scheduled MonumentLIST ENTRY NDES	Unknown
OWNER TYPE:Commercial companyCONTACT:SITE NAME:Group of six bowl barrows, forming a round barrow remeteryDESIGNATION:Scheduled MonumentLIST ENTRY NCONDITION:Generally unsatisfactory with major localised problemsTREND:PRINCIPAL VULNERABILITY:Plant growthNEW ENTRY?OWNER TYPE:Private, multiple ownersCONTACT:SITE NAME:Long barrow on Bere Down, I 100 metres north est of Roke IDESIGNATION:Scheduled MonumentLIST ENTRY NCONDITION:Extensive significant problemsTREND:PRINCIPAL VULNERABILITY:Arable ploughingNEW ENTRY?OWNER TYPE:PrivateCONTACT:SITE NAME:The End Barrow, a bowl barrow 320 metres south est of WHDESIGNATION:Scheduled MonumentLIST ENTRY NDESIGNATION:Scheduled MonumentLIST ENTRY NDES	Y?: No
DESIGNATION:Scheduled MonumentLIST ENTRY NCONDITION:Generally unsatisfactory with major localised problemsTREND:PRINCIPAL VULNERABILITY:Plant growthNEW ENTRY?OWNER TYPE:Private, multiple ownersCONTACT:SITE NAME:Long barrow on Bere Down, I 100 metres north east of Roke IDESIGNATION:Scheduled MonumentLIST ENTRY NCONDITION:Extensive significant problemsTREND:PRINCIPAL VULNERABILITY:Arable ploughingNEW ENTRY?OWNER TYPE:PrivateCONTACT:SITE NAME:The End Barrow, a bowl barrow 320 metres south west of WHDESIGNATION:Scheduled MonumentLIST ENTRY NOWNER TYPE:The End Barrow, a bowl barrow 320 metres south west of WHDESIGNATION:Scheduled MonumentLIST ENTRY NCONDITION:Generally unsatisfactory with major localised problemsTREND:	Daniel Bashford 07824 103102
DESIGNATION:Scheduled MonumentLIST ENTRY NoCONDITION:Generally unsatisfactory with major localised problemsTREND:PRINCIPAL VULNERABILITY:Plant growthNEW ENTRY?OWNER TYPE:Private, multiple ownersCONTACT:SITE NAME:Long barrow on Bere Down, I 100 metres north east of Roke IDESIGNATION:Scheduled MonumentLIST ENTRY NoCONDITION:Extensive significant problemsTREND:PRINCIPAL VULNERABILITY:Arable ploughingNEW ENTRY?OWNER TYPE:PrivateCONTACT:SITE NAME:The End Barrow, a bowl barrow 320 metres south west of WHDESIGNATION:Scheduled MonumentLIST ENTRY NoOWNER TYPE:The End Barrow, a bowl barrow 320 metres south west of WHDESIGNATION:Scheduled MonumentLIST ENTRY NoDESIGNATION:Scheduled MonumentLIST ENTRY NoCONDITION:Generally unsatisfactory with major localised problemsTREND:	y on Black Hill, Bere Regis
problems       Includ:         problems       Includ:         problems       NEW ENTRY?         OWNER TYPE:       Private, multiple owners       CONTACT:         SITE NAME:       Long barrow on Bere Down, I 100 metres north east of Roke I         DESIGNATION:       Scheduled Monument       LIST ENTRY N         CONDITION:       Extensive significant problems       TREND:         PRINCIPAL VULNERABILITY:       Arable ploughing       NEW ENTRY?         OWNER TYPE:       Private       CONTACT:         SITE NAME:       The End Barrow, a bowl barrow 320 metres south west of Wh         DESIGNATION:       Scheduled Monument       LIST ENTRY N         OWNER TYPE:       Private       CONTACT:         SITE NAME:       The End Barrow, a bowl barrow 320 metres south west of Wh         DESIGNATION:       Scheduled Monument       LIST ENTRY N         CONDITION:       Generally unsatisfactory with major localised problems       TREND:	
OWNER TYPE:Private, multiple ownersCONTACT:SITE NAME:Long barrow on Bere Down, I 100 metres north east of Roke IDESIGNATION:Scheduled MonumentLIST ENTRY NCONDITION:Extensive significant problemsTREND:PRINCIPAL VULNERABILITY:Arable ploughingNEW ENTRY?OWNER TYPE:PrivateCONTACT:SITE NAME:The End Barrow, a bowl barrow 320 metres south west of WHDESIGNATION:Scheduled MonumentLIST ENTRY NCONDITION:Generally unsatisfactory with major localised problemsTREND:	Declining
SITE NAME:       Long barrow on Bere Down, I 100 metres north east of Roke I         DESIGNATION:       Scheduled Monument       LIST ENTRY N         CONDITION:       Extensive significant problems       TREND:         PRINCIPAL VULNERABILITY:       Arable ploughing       NEW ENTRY?         OWNER TYPE:       Private       CONTACT:         SITE NAME:       The End Barrow, a bowl barrow 320 metres south west of WH         DESIGNATION:       Scheduled Monument       LIST ENTRY N         CONDITION:       Scheduled Monument       LIST ENTRY N         CONDITION:       Scheduled Monument       LIST ENTRY N         CONDITION:       Generally unsatisfactory with major localised problems       TREND:	Y?: No
DESIGNATION:       Scheduled Monument       LIST ENTRY N         CONDITION:       Extensive significant problems       TREND:         PRINCIPAL VULNERABILITY:       Arable ploughing       NEW ENTRY?         OWNER TYPE:       Private       CONTACT:         SITE NAME:       The End Barrow, a bowl barrow 320 metres south west of WH         DESIGNATION:       Scheduled Monument       LIST ENTRY N         CONDITION:       Generally unsatisfactory with major localised problems       TREND:	Daniel Bashford 07824 103102
CONDITION:     Extensive significant problems     TREND:       PRINCIPAL VULNERABILITY:     Arable ploughing     NEW ENTRY?       DWNER TYPE:     Private     CONTACT:       SITE NAME:     The End Barrow, a bowl barrow 320 metres south west of WH       DESIGNATION:     Scheduled Monument     LIST ENTRY N       CONDITION:     Generally unsatisfactory with major localised problems     TREND:	Barn, Bere Regis
PRINCIPAL VULNERABILITY:       Arable ploughing       NEW ENTRY?         OWNER TYPE:       Private       CONTACT:         SITE NAME:       The End Barrow, a bowl barrow 320 metres south west of WH         DESIGNATION:       Scheduled Monument       LIST ENTRY N         CONDITION:       Generally unsatisfactory with major localised problems       TREND:	NUMBER: 1015329
OWNER TYPE:     Private     CONTACT:       SITE NAME:     The End Barrow, a bowl barrow 320 metres south west of Wh       DESIGNATION:     Scheduled Monument       LIST ENTRY N       CONDITION:     Generally unsatisfactory with major localised problems	Declining
SITE NAME:     The End Barrow, a bowl barrow 320 metres south west of Wh       DESIGNATION:     Scheduled Monument     LIST ENTRY N       CONDITION:     Generally unsatisfactory with major localised problems     TREND:	Y?: No
DESIGNATION:     Scheduled Monument     LIST ENTRY N       CONDITION:     Generally unsatisfactory with major localised problems     TREND:	Daniel Bashford 07824 103102
CONDITION: Generally unsatisfactory with major localised TREND: problems	/hite House, Bere Regis
problems	NUMBER: 1017462
	Declining
PRINCIPAL VULNERABILITY: Arable clipping NEW ENTRY?	Y?: No
OWNER TYPE: Commercial company CONTACT:	Daniel Bashford 07824 103102

A Immediate risk of further rapid deterioration or loss of fabric; no solution agreed.
B Immediate risk of further rapid deterioration or loss of fabric; solution agreed but not yet implemented.
C Slow decay; no solution agreed.

D Slow decay; solution agreed but F not yet implemented.
 E Under repair or in fair to good repair, but no user lidentified; or under threat of vacancy with no obvious new user (applicable only to buildings capable of beneficial use)

use).

Repair scheme in progress and (where applicable) end use or user identified; or functionally redundant buildings with new use agreed but not yet implemented.

NOTE Last year's priority category is shown in brackets (otherwise, New Entry is noted).

#### EVIATIONS

- CA Conservation Area LB Listed Building LPA Local Planning Authon NP National Park RPG Registered Park and 0 SM Scheduled Monumen UA Unitary Authority WHS World Heritage Site
  - Conservation Area Listed Building Local Planning Authority National Park Registered Park and Garden Scheduled Monument

SITE NAME:	Three bowl barrows 230 metres south west of Ha	ywards Farm, Bere	Regis
DESIGNATION:	Scheduled Monument	LIST ENTRY NUMBER:	1015333
CONDITION:	Extensive significant problems	TREND:	Declining
PRINCIPAL VULNERABILITY:	Arable ploughing	NEW ENTRY?:	No
OWNER TYPE:	Private	CONTACT:	Daniel Bashford 07824 103102
SITE NAME:	Two bell barrows and a bowl barrow, 200 metres	north east of Hayw	vards Farm, Bere Regis
DESIGNATION:	Scheduled Monument	LIST ENTRY NUMBER:	1015332
CONDITION:	Extensive significant problems	TREND:	Declining
PRINCIPAL VULNERABILITY:	Arable ploughing	NEW ENTRY?:	No
OWNER TYPE:	Private	CONTACT:	Daniel Bashford 07824 103102
SITE NAME:	Two bowl barrows both 350 metres north east of	Spring Garden Barı	n, Bere Regis
DESIGNATION:	Scheduled Monument	LIST ENTRY NUMBER:	1015898
CONDITION:	Generally unsatisfactory with major localised problems	TREND:	Declining
PRINCIPAL VULNERABILITY:	Plant growth	NEW ENTRY?:	No
OWNER TYPE:	Private, multiple owners	CONTACT:	Daniel Bashford 07824 103102
SITE NAME:	Two bowl barrows on South Heath, 900 metres S	SE of The Bungalow	v, Bere Regis
DESIGNATION:	Scheduled Monument	LIST ENTRY NUMBER:	1017694
CONDITION:	Generally unsatisfactory with major localised problems	TREND:	Declining
PRINCIPAL VULNERABILITY:	Scrub/tree growth	NEW ENTRY ?:	No
OWNER TYPE:	Commercial company	CONTACT:	Daniel Bashford 07824 103102
SITE NAME:	St Leonard's Chapel, Blandford Forum		
DESIGNATION:	Scheduled Monument, LB grade II	LIST ENTRY NUMBER:	1002726
CONDITION:	Generally satisfactory but with significant localised problems	TREND:	Declining
PRINCIPAL VULNERABILITY:	Deterioration - in need of management	NEW ENTRY ?:	No
OWNER TYPE:	Local authority	CONTACT:	Daniel Bashford 07824 103102
SITE NAME:	Roman villa south east of East Farm, Bradford Abb	as	
DESIGNATION:	Scheduled Monument	LIST ENTRY NUMBER:	1002414
CONDITION:	Generally unsatisfactory with major localised problems	TREND:	Declining
PRINCIPAL VULNERABILITY:	Arable ploughing	NEW ENTRY?:	No
OWNER TYPE:	Educational (independent)	CONTACT:	Daniel Bashford 07824 103102
SITE NAME:	Bell barrow in Highfield Plantation and two bowl b Bradford Peverell	arrows immediately	v north west of Forty Acre Plantatio
DESIGNATION:	Scheduled Monument	LIST ENTRY NUMBER:	1019415
CONDITION:	Generally unsatisfactory with major localised problems	TREND:	Declining
	1	NEW ENTRY?:	No
PRINCIPAL VULNERABILITY:	Arable ploughing	INLYV LINIIXI:.	INO

#### PRIORITY CATEGORIES

#### Immediate risk of further rapid deterioration or loss of fabric; no А

- B Immediate risk of further rapid deterioration or loss of fabric; solution agreed.
   C Slow decay; no solution agreed.

 D Slow decay; solution agreed but F not yet implemented.
 E Under repair or in fair to good repair, but no user identified; or under threat of vacancy with no obvious new user (applicable only to buildings capable of beneficial use) use).

Repair scheme in progress and (where applicable) end use or user identified; or functionally redundant buildings with new use agreed but not yet implemented.

NOTE Last year's priority category is shown in brackets (otherwise, New Entry is noted).

- CA Conservation Area LB Listed Building LPA Local Planning Authon NP National Park RPG Registered Park and 0 SM Scheduled Monumen UA Unitary Authority WHS World Heritage Site
  - Conservation Area Listed Building Local Planning Authority National Park Registered Park and Garden Scheduled Monument

SITE NAME:	Group of barrows in Seven Barrow Plantation, Bra	dford Peverell		
DESIGNATION:	Scheduled Monument	LIST ENTRY NUMBER:	1002812	
CONDITION:	Generally unsatisfactory with major localised problems	TREND:	Declining	
PRINCIPAL VULNERABILITY:	Animal burrowing - extensive	NEW ENTRY?:	No	
OWNER TYPE:	Private	CONTACT:	Daniel Bashford 07824 103102	
SITE NAME:	Long barrow and four bowl barrows 500 metres north west of Whitfield Farm, Bradford Peverell			
DESIGNATION:	Scheduled Monument	LIST ENTRY NUMBER:	1019416	
CONDITION:	Extensive significant problems	TREND:	Declining	
PRINCIPAL VULNERABILITY:	Arable ploughing	NEW ENTRY?:	No	
OWNER TYPE:	Private	CONTACT:	Daniel Bashford 07824 103102	
SITE NAME:	Culliford Tree long barrow and group of round bar	rrows, Broadmayne	e / Whitcombe	
DESIGNATION:	Scheduled Monument	LIST ENTRY NUMBER:	1003304	
CONDITION:	Generally unsatisfactory with major localised problems	TREND:	Declining	
PRINCIPAL VULNERABILITY:	Arable ploughing	NEW ENTRY?:	No	
OWNER TYPE:	Mixed, multiple owners	CONTACT:	Daniel Bashford 07824 103102	
SITE NAME:	Two bowl barrows on Lord's Down 580 metres so	outh east of Crawth	orne Farm, Burleston	
DESIGNATION:	Scheduled Monument	LIST ENTRY NUMBER:	1017277	
CONDITION:	Extensive significant problems	TREND:	Declining	
PRINCIPAL VULNERABILITY:	Arable ploughing	NEW ENTRY?:	No	
OWNER TYPE:	Private, multiple owners	CONTACT:	Daniel Bashford 07824 103102	
SITE NAME:	The Castle hillfort, Cattistock			
DESIGNATION:	Scheduled Monument	LIST ENTRY NUMBER:	1004545	
CONDITION:	Generally satisfactory but with significant localised problems	TREND:	Declining	
PRINCIPAL VULNERABILITY:	Other	NEW ENTRY ?:	No	
OWNER TYPE:	Private	CONTACT:	Daniel Bashford 07824 103102	
SITE NAME:	Round barrow on Dickley Hill, Cerne Abbas			
DESIGNATION:	Scheduled Monument	LIST ENTRY NUMBER:	1002849	
CONDITION:	Generally satisfactory but with minor localised problems	TREND:	Stable	
PRINCIPAL VULNERABILITY:	Arable ploughing	NEW ENTRY?:	No	
OWNER TYPE:	Private	CONTACT:	Daniel Bashford 07824 103102	
SITE NAME:	Settlement on Dickley Hill, Cerne Abbas			
DESIGNATION:	Scheduled Monument	LIST ENTRY NUMBER:	1002852	
CONDITION:	Generally unsatisfactory with major localised problems	TREND:	Declining	
PRINCIPAL VULNERABILITY:	Arable ploughing	NEW ENTRY?:	No	
OWNER TYPE:	Private	CONTACT:	Daniel Bashford 07824 103102	

# PRIORITY CATEGORIES

#### Immediate risk of further rapid deterioration or loss of fabric; no А

- B Immediate risk of further rapid deterioration or loss of fabric; solution agreed.
   C Slow decay; no solution agreed.

 D Slow decay; solution agreed but F not yet implemented.
 E Under repair or in fair to good repair, but no user identified; or under threat of vacancy with no obvious new user (applicable only to buildings capable of beneficial use) use).

Repair scheme in progress and (where applicable) end use or user identified; or functionally redundant buildings with new use agreed but not yet implemented.

NOTE Last year's priority category is shown in brackets (otherwise, New Entry is noted).

- CA Conservation Area LB Listed Building LPA Local Planning Authon NP National Park RPG Registered Park and 0 SM Scheduled Monumen UA Unitary Authority WHS World Heritage Site

  - Conservation Area Listed Building Local Planning Authority National Park Registered Park and Garden Scheduled Monument

SITE NAME:	Bowl barrow 200 metres south east of Hill Barr	: one of a group of th	ree barrows, Chaldon Herring
DESIGNATION:	Scheduled Monument	LIST ENTRY NUMBER:	1008178
CONDITION:	Extensive significant problems	TREND:	Declining
PRINCIPAL VULNERABILITY:	Arable ploughing	NEW ENTRY?:	Yes
OWNER TYPE:	Private	CONTACT:	Daniel Bashford 07824 103102
SITE NAME:	Bowl barrow 470 metres south east of Down B Herring	arn: an outlier of the (	Chaldon Down barrow group, Chaldo
DESIGNATION:	Scheduled Monument	LIST ENTRY NUMBER:	1008146
CONDITION:	Extensive significant problems	TREND:	Declining
PRINCIPAL VULNERABILITY:	Arable ploughing	NEW ENTRY?:	No
OWNER TYPE:	Private	CONTACT:	Daniel Bashford 07824 103102
SITE NAME:	Bowl barrow 650 metres south of Chaldon Dov cemetery, Chaldon Herring	vn Buildings: part of th	ne Chaldon Down round barrow
DESIGNATION:	Scheduled Monument	LIST ENTRY NUMBER:	1008523
CONDITION:	Generally unsatisfactory with major localised problems	TREND:	Declining
PRINCIPAL VULNERABILITY:	Scrub/tree growth	NEW ENTRY?:	No
OWNER TYPE:	Private	CONTACT:	Daniel Bashford 07824 103102
SITE NAME:	The Round Pound, an enclosure on Chaldon Do	wn, Chaldon Herring	
DESIGNATION:	Scheduled Monument	LIST ENTRY NUMBER:	1018436
CONDITION:	Generally unsatisfactory with major localised problems	TREND:	Declining
PRINCIPAL VULNERABILITY:	Arable clipping	NEW ENTRY?:	No
OWNER TYPE:	Private	CONTACT:	Daniel Bashford 07824 103102
SITE NAME:	Two bowl barrows 200 metres south east of Hi	ll Barn: two of a group	o of three barrows, Chaldon Herring
DESIGNATION:	Scheduled Monument	LIST ENTRY NUMBER:	1008162
CONDITION:	Extensive significant problems	TREND:	Declining
PRINCIPAL VULNERABILITY:	Arable ploughing	NEW ENTRY?:	No
OWNER TYPE:	Private	CONTACT:	Daniel Bashford 07824 103102
SITE NAME:	Wardstone Barrow: a bowl barrow on the Dor Chaldon Herring	set coastal ridge 300 n	netres south of Chideock Farm,
DESIGNATION:	Scheduled Monument	LIST ENTRY NUMBER:	1008676
CONDITION:	Generally unsatisfactory with major localised problems	TREND:	Declining
PRINCIPAL VULNERABILITY:	Arable clipping	NEW ENTRY?:	No
OWNER TYPE:	Private	CONTACT:	Daniel Bashford 07824 103102
SITE NAME:	Bowl barrow 350 metres south of Gorcombe F	arm, Charlton Marsha	II
DESIGNATION:	Scheduled Monument	LIST ENTRY NUMBER:	1014848
CONDITION:	Extensive significant problems	TREND:	Declining
PRINCIPAL VULNERABILITY:	Arable ploughing	NEW ENTRY?:	No
OWNER TYPE:	Private	CONTACT:	Daniel Bashford 07824 103102

#### PRIORITY CATEGORIES

#### Immediate risk of further rapid deterioration or loss of fabric; no А

- B Immediate risk of further rapid deterioration or loss of fabric; solution agreed.
   C Slow decay; no solution agreed.

 D Slow decay; solution agreed but F not yet implemented.
 E Under repair or in fair to good repair, but no user identified; or under threat of vacancy with no obvious new user (applicable only to buildings capable of beneficial use) use).

Repair scheme in progress and (where applicable) end use or user identified; or functionally redundant buildings with new use agreed but not yet implemented.

NOTE Last year's priority category is shown in brackets (otherwise, New Entry is noted).

- CA Conservation Area LB Listed Building LPA Local Planning Authon NP National Park RPG Registered Park and 0 SM Scheduled Monumen UA Unitary Authority WHS World Heritage Site Conservation Area Listed Building Local Planning Authority National Park Registered Park and Garden Scheduled Monument

	Commercial company		U3102 U3102 U3102
PRINCIPAL VULNERABILITY:	Plant growth	NEW ENTRY?: CONTACT:	No Daniel Bashford 07824 103102
CONDITION:	problems	TREND:	Declining
	Generally unsatisfactory with major localised		
DESIGNATION:	Bowl barrow on Creech Barrow Hill, Church Kr Scheduled Monument, CA	LIST ENTRY NUMBER:	1014830
	Roud harrow on Creach Parrow Lill, Church K		
OWNER TYPE:	Private	CONTACT:	Daniel Bashford 07824 103102
PRINCIPAL VULNERABILITY:	Arable clipping	NEW ENTRY?:	No
CONDITION:	Generally unsatisfactory with major localised problems	TREND:	Declining
DESIGNATION:	Scheduled Monument	LIST ENTRY NUMBER:	1013792
SITE NAME:	Long barrow 360 metres SSW of Chettle House	Chettle	
OWNER TYPE:	Private	CONTACT:	Daniel Bashford 07824 103102
PRINCIPAL VULNERABILITY:	Arable ploughing	NEW ENTRY?:	No
CONDITION:	Extensive significant problems	TREND:	Declining
DESIGNATION:	Scheduled Monument	LIST ENTRY NUMBER:	1002878
SITE NAME:	Round barrow on Cheselbourne West Down, C	heselbourne	
OWNER TYPE:	Private	CONTACT:	Daniel Bashford 07824 103102
PRINCIPAL VULNERABILITY:	Arable ploughing	NEW ENTRY?:	No
CONDITION:	Extensive significant problems	TREND:	Declining
DESIGNATION:	Scheduled Monument	LIST ENTRY NUMBER:	1002851
ITE NAME:	Round barrow east of Forston Farm, Charminste	r	
-	- matte		
DWNER TYPE:	Arable ploughing Private	CONTACT:	Daniel Bashford 07824 103102
RINCIPAL VULNERABILITY:	Extensive significant problems	NEW ENTRY?:	Declining No
DESIGNATION:	Scheduled Monument	LIST ENTRY NUMBER:	1019395
	Bowl barrow on Wood Hill 310 metres north ea		
	Development of March 1199210		
OWNER TYPE:	Private	CONTACT:	Daniel Bashford 07824 103102
PRINCIPAL VULNERABILITY:	Arable clipping	NEW ENTRY?:	No
CONDITION:	Generally unsatisfactory with major localised problems	TREND:	Declining
DESIGNATION:	Scheduled Monument	LIST ENTRY NUMBER:	1014846
SITE NAME:	Bowl barrow 1020 metres south east of Charisw	orth Cottages, Charl	ton Marshall
277 NEN THE	Private	CONTACT:	Daniel Bashford 07824 103102
PRINCIPAL VULNERABILITY:	Arable ploughing	NEW ENTRY?: CONTACT:	No
	Extensive significant problems	TREND:	Declining
DESIGNATION:	Scheduled Monument	LIST ENTRY NUMBER:	1014849
	Bowl barrow 650 metres south west of Gorcom		
DWNER TYPE:	Private	CONTACT:	Daniel Bashford 07824 103102
PRINCIPAL VULNERABILITY:	Extensive significant problems Arable ploughing	NEW ENTRY?:	Declining No
		TREND:	
DESIGNATION:	Scheduled Monument	LIST ENTRY NUMBER:	1014847

A Immediate risk of further rapid deterioration or loss of fabric; no solution agreed.
B Immediate risk of further rapid deterioration or loss of fabric; no solution agreed but not yet implemented.
C Slow decay; no solution agreed.
D Slow decay; solution agreed but F not yet implemented.
C Slow decay; no solution agreed.
D Slow decay; solution agreed but F not yet implemented.
D Slow decay; solution agreed but ot yet implemented.
D Slow decay; solution agreed but F not yet implemented.
D Slow decay; solution agreed but ot yet implemented.
D Slow decay; solution agreed but ot yet implemented.
D Slow decay; solution agreed but ot yet implemented.
D Slow decay; solution agreed but ot yet implemented.
D Slow decay; solution agreed but ot yet implemented.
D Slow decay; solution agreed but ot yet implemented.
D Slow decay; solution agreed but ot yet implemented.
D Slow decay; solution agreed but ot yet implemented.

Repair scheme in progress and (where applicable) end use or user identified; or functionally redundant buildings with new use agreed but not yet implemented.

NOTE Last year's priority category is shown in brackets (otherwise, New Entry is noted).

- CA Conservation Area LB Listed Building LPA Local Planning Authon NP National Park RPG Registered Park and 0 SM Scheduled Monumen UA Unitary Authority WHS World Heritage Site
  - Conservation Area Listed Building Local Planning Authority National Park Registered Park and Garden Scheduled Monument

SITE NAME:	Bowl barrow 360 metres south of Compton B	arn, Compton Valence	
DESIGNATION:	Scheduled Monument	LIST ENTRY NUMBER:	1019741
CONDITION:	Extensive significant problems	TREND:	Declining
PRINCIPAL VULNERABILITY:	Arable ploughing	NEW ENTRY?:	No
OWNER TYPE:	Private	CONTACT:	Daniel Bashford 07824 103102
SITE NAME:	The Rings: a ringwork and bailey and a Civil W Castle	ar battery 400 metres :	south west of Corfe Castle, Corfe
DESIGNATION:	Scheduled Monument, part in CA	LIST ENTRY NUMBER:	1011479
CONDITION:	Extensive significant problems	TREND:	Declining
PRINCIPAL VULNERABILITY:	Animal burrowing - extensive	NEW ENTRY?:	No
OWNER TYPE:	Charity (heritage)	CONTACT:	Daniel Bashford 07824 103102
SITE NAME:	Bowl barrow 450 metres east of Dennet's Bot	tom Barn, Dewlish	
DESIGNATION:	Scheduled Monument	LIST ENTRY NUMBER:	1015427
CONDITION:	Extensive significant problems	TREND:	Declining
PRINCIPAL VULNERABILITY:	Arable ploughing	NEW ENTRY?:	No
OWNER TYPE:	Private	CONTACT:	Daniel Bashford 07824 103102
SITE NAME:	Bowl barrow 550 metres WNW of West End	Barn, Dewlish	
DESIGNATION:	Scheduled Monument	LIST ENTRY NUMBER:	1015032
CONDITION:	Extensive significant problems	TREND:	Declining
PRINCIPAL VULNERABILITY:	Arable ploughing	NEW ENTRY?:	No
OWNER TYPE:	Commercial company	CONTACT:	Daniel Bashford 07824 103102
SITE NAME:	Three bowl barrows 380 metres west of Wes	t End Barn, Dewlish / M	lilborne St. Andrew
DESIGNATION:	Scheduled Monument	LIST ENTRY NUMBER:	1015031
CONDITION:	Extensive significant problems	TREND:	Declining
PRINCIPAL VULNERABILITY:	Arable ploughing	NEW ENTRY?:	No
OWNER TYPE:	Private	CONTACT:	Daniel Bashford 07824 103102
SITE NAME:	Earthwork east of Stake Farm, East Chelborou	gh	
DESIGNATION:	Scheduled Monument	LIST ENTRY NUMBER:	1002845
CONDITION:	Generally unsatisfactory with major localised problems	TREND:	Declining
PRINCIPAL VULNERABILITY:	Animal burrowing - extensive	NEW ENTRY ?:	No
OWNER TYPE:	Private	CONTACT:	Daniel Bashford 07824 103102
SITE NAME:	Three bowl barrows in Holme Lane Plantation	, 200 metres south wes	st of Squirrel's Cottages, East Holme
DESIGNATION:	Scheduled Monument	LIST ENTRY NUMBER:	1016728
CONDITION:	Generally unsatisfactory with major localised problems	TREND:	Declining
PRINCIPAL VULNERABILITY:	Plant growth	NEW ENTRY?:	No
OWNER TYPE:	Private	CONTACT:	Daniel Bashford 07824 103102
SITE NAME:	Flower's Barrow: a small multivallate hillfort ar	nd associated outwork o	on Rings Hill, East Lulworth
DESIGNATION:	Scheduled Monument, WHS	LIST ENTRY NUMBER:	1008141
CONDITION:	Extensive significant problems	TREND:	Declining
PRINCIPAL VULNERABILITY:	Coastal erosion	NEW ENTRY?:	No
OWNER TYPE:	Government or agency	CONTACT:	Daniel Bashford 07824 103102

#### PRIORITY CATEGORIES

Immediate risk of further rapid deterioration or loss of fabric; no А

B Immediate risk of further rapid deterioration or loss of fabric; solution agreed.
 C Slow decay; no solution agreed.

 D Slow decay; solution agreed but F not yet implemented.
 E Under repair or in fair to good repair, but no user lidentified; or under threat of vacancy with no obvious new user (applicable only to buildings capable of beneficial use) use).

Repair scheme in progress and (where applicable) end use or user identified; or functionally redundant buildings with new use agreed but not yet implemented.

NOTE Last year's priority category is shown in brackets (otherwise, New Entry is noted).

- CA Conservation Area LB Listed Building LPA Local Planning Authon NP National Park RPG Registered Park and 0 SM Scheduled Monumen UA Unitary Authority WHS World Heritage Site

  - Conservation Area Listed Building Local Planning Authority National Park Registered Park and Garden Scheduled Monument

SITE NAME:	Two barrows known as 'Water Barrows' 650 m cemetery to the south east of East Lulworth, Ea	etres WNW of Whit st Lulworth	eway Farm: part of a round barrow
DESIGNATION:	Scheduled Monument	LIST ENTRY NUMBER:	1008144
CONDITION:	Extensive significant problems	TREND:	Declining
PRINCIPAL VULNERABILITY:	Animal burrowing - extensive	NEW ENTRY?:	No
OWNER TYPE:	Government or agency	CONTACT:	Daniel Bashford 07824 103102
SITE NAME:	Bowl barrow 60 metres north east of Hethfelto	n Farm, East Stoke	
DESIGNATION:	Scheduled Monument	LIST ENTRY NUMBER:	1018192
CONDITION:	Generally unsatisfactory with major localised problems	TREND:	Declining
PRINCIPAL VULNERABILITY:	Scrub/tree growth	NEW ENTRY?:	No
OWNER TYPE:	Private	CONTACT:	Daniel Bashford 07824 103102
SITE NAME:	Bowl barrow on Farm Heath, 470 metres south	east of Hill Cottages,	East Stoke
DESIGNATION:	Scheduled Monument	LIST ENTRY NUMBER:	1016272
CONDITION:	Generally unsatisfactory with major localised problems	TREND:	Declining
PRINCIPAL VULNERABILITY:	Scrub/tree growth	NEW ENTRY ?:	No
OWNER TYPE:	Private	CONTACT:	Daniel Bashford 07824 103102
SITE NAME:	Bowl barrow on Farm Heath, 480 metres south	east of Hill Cottages,	East Stoke
DESIGNATION:	Scheduled Monument	LIST ENTRY NUMBER:	1016271
CONDITION:	Generally unsatisfactory with major localised problems	TREND:	Declining
PRINCIPAL VULNERABILITY:	Animal burrowing - extensive	NEW ENTRY ?:	No
OWNER TYPE:	Private	CONTACT:	Daniel Bashford 07824 103102
SITE NAME:	Section of Battery Bank on Binnegar Plain, 830 n	netres north east of S	tokeford Farm, East Stoke
DESIGNATION:	Scheduled Monument	LIST ENTRY NUMBER:	1018189
CONDITION:	Extensive significant problems	TREND:	Declining
PRINCIPAL VULNERABILITY:	Vehicle damage/erosion - extensive	NEW ENTRY?:	No
OWNER TYPE:	Private	CONTACT:	Daniel Bashford 07824 103102
SITE NAME:	Section of Battery Bank on South Heath, East St	oke	
DESIGNATION:	Scheduled Monument	LIST ENTRY NUMBER:	1016273
CONDITION:	Generally unsatisfactory with major localised problems	TREND:	Declining
PRINCIPAL VULNERABILITY:	Forestry	NEW ENTRY?:	No
OWNER TYPE:	Private	CONTACT:	Daniel Bashford 07824 103102
SITE NAME:	Two bowl barrows on South Heath, 290 metres	and 370 metres east	of Binnegar Hall, East Stoke
DESIGNATION:	Scheduled Monument	LIST ENTRY NUMBER:	1016276
CONDITION:	Generally unsatisfactory with major localised problems	TREND:	Declining
PRINCIPAL VULNERABILITY:	Forestry	NEW ENTRY?:	No
OWNER TYPE:	Private	CONTACT:	Daniel Bashford 07824 103102

#### PRIORITY CATEGORIES

#### Immediate risk of further rapid deterioration or loss of fabric; no А

- B Immediate risk of further rapid deterioration or loss of fabric; solution agreed.
   C Slow decay; no solution agreed.

 D Slow decay; solution agreed but F not yet implemented.
 E Under repair or in fair to good repair, but no user identified; or under threat of vacancy with no obvious new user (applicable only to buildings capable of beneficial use) use).

Repair scheme in progress and (where applicable) end use or user identified; or functionally redundant buildings with new use agreed but not yet implemented.

NOTE Last year's priority category is shown in brackets (otherwise, New Entry is noted).

- CA Conservation Area LB Listed Building LPA Local Planning Authon NP National Park RPG Registered Park and 0 SM Scheduled Monumen UA Unitary Authority WHS World Heritage Site Conservation Area Listed Building Local Planning Authority National Park Registered Park and Garden Scheduled Monument

SITE NAME:	Bell barrow 500 metres north east of Beacon Farm	, Ferndown Town	
DESIGNATION:	Scheduled Monument	LIST ENTRY NUMBER:	1015995
CONDITION:	Generally unsatisfactory with major localised problems	TREND:	Declining
PRINCIPAL VULNERABILITY:	Animal burrowing - extensive	NEW ENTRY?:	No
OWNER TYPE:	Private	CONTACT:	Daniel Bashford 07824 103102
GITE NAME:	Bell barrow known as Belle Vue Barrow and a bow Town	l barrow 250 metr	es north east of Hillamsland, Ferndov
DESIGNATION:	Scheduled Monument	LIST ENTRY NUMBER:	1015994
CONDITION:	Generally unsatisfactory with major localised problems	TREND:	Unknown
PRINCIPAL VULNERABILITY:	Scrub/tree growth	NEW ENTRY?:	No
OWNER TYPE:	Mixed, multiple owners	CONTACT:	Daniel Bashford 07824 103102
SITE NAME:	Bowl barrow 250 metres west of Ferndown Upper	School, Ferndown	Town
DESIGNATION:	Scheduled Monument	LIST ENTRY NUMBER:	1015791
CONDITION:	Generally unsatisfactory with major localised problems	TREND:	Declining
PRINCIPAL VULNERABILITY:	Deterioration - in need of management	NEW ENTRY?:	No
OWNER TYPE:	Utility	CONTACT:	Daniel Bashford 07824 103102
SITE NAME:	Part of Ackling Dyke (Roman road), including Rom Michael / Wimborne St. Giles	an road on Oakley	Down, Gussage All Saints / Gussage
DESIGNATION:	Scheduled Monument, part in RPG grade II*	LIST ENTRY NUMBER:	1003309
CONDITION:	Extensive significant problems	TREND:	Declining
PRINCIPAL VULNERABILITY:	Arable ploughing	NEW ENTRY?:	No
OWNER TYPE:	Private, multiple owners	CONTACT:	Daniel Bashford 07824 103102
SITE NAME:	Barrow on Parsonage Hill, Gussage St. Michael		
DESIGNATION:	Scheduled Monument	LIST ENTRY NUMBER:	1002783
CONDITION:	Extensive significant problems	TREND:	Declining
PRINCIPAL VULNERABILITY:	Arable ploughing	NEW ENTRY?:	No
OWNER TYPE:	Commercial company	CONTACT:	Daniel Bashford 07824 103102
SITE NAME:	Long mound 1500 yards (1370 metres) east of Hig	her Farm, Gussage	St. Michael
DESIGNATION:	Scheduled Monument	LIST ENTRY NUMBER:	1002784
CONDITION:	Generally satisfactory but with significant localised problems	TREND:	Declining
PRINCIPAL VULNERABILITY:	Arable ploughing	NEW ENTRY?:	No
OWNER TYPE:	Commercial company	CONTACT:	Daniel Bashford 07824 103102
SITE NAME:	Two barrows near Ackling Dyke, Gussage St. Mich	ael	
DESIGNATION:	Scheduled Monument	LIST ENTRY NUMBER:	1002786
CONDITION:	Extensive significant problems	TREND:	Declining
PRINCIPAL VULNERABILITY:	Arable ploughing	NEW ENTRY?:	No
	1 0 0		

#### PRIORITY CATEGORIES

#### Immediate risk of further rapid deterioration or loss of fabric; no А

- B Immediate risk of further rapid deterioration or loss of fabric; solution agreed.
   C Slow decay; no solution agreed.

 D Slow decay; solution agreed but F not yet implemented.
 E Under repair or in fair to good repair, but no user identified; or under threat of vacancy with no obvious new user (applicable only to buildings capable of beneficial use) use).

Repair scheme in progress and (where applicable) end use or user identified; or functionally redundant buildings with new use agreed but not yet implemented.

NOTE Last year's priority category is shown in brackets (otherwise, New Entry is noted).

- CA Conservation Area LB Listed Building LPA Local Planning Authon NP National Park RPG Registered Park and 0 SM Scheduled Monumen UA Unitary Authority WHS World Heritage Site
  - Conservation Area Listed Building Local Planning Authority National Park Registered Park and Garden Scheduled Monument

DESIGNATION:	Two long barrows on Gussage Hill, Gussage St. Mic	chael		
	Scheduled Monument	LIST ENTRY NUMBER:	1002707	
CONDITION:	Generally satisfactory but with significant localised problems	TREND:	Declining	
PRINCIPAL VULNERABILITY:	Arable clipping	NEW ENTRY?:	No	
OWNER TYPE:	Commercial company	CONTACT:	Daniel Bashford 07824 103102	
SITE NAME:	Two round barrows on Gussage Down, Gussage St	. Michael		
DESIGNATION:	Scheduled Monument	LIST ENTRY NUMBER:	1002741	
CONDITION:	Extensive significant problems	TREND:	Declining	
PRINCIPAL VULNERABILITY:	Arable ploughing	NEW ENTRY?:	No	
OWNER TYPE:	Private	CONTACT:	Daniel Bashford 07824 103102	
SITE NAME:	Round barrows near Thickthorn Farm, Gussage St.	Michael / Tarrant I	Hinton	
DESIGNATION:	Scheduled Monument	LIST ENTRY NUMBER:	1002816	
CONDITION:	Extensive significant problems	TREND:	Declining	
PRINCIPAL VULNERABILITY:	Arable ploughing	NEW ENTRY?:	No	
DWNER TYPE:	Mixed, multiple owners	CONTACT:	Daniel Bashford 07824 103102	
ITE NAME:	Bowl barrow cemetery and a cross dyke on Horton Common 800 metres south of Bridge Farm, Horto			
DESIGNATION:	Scheduled Monument	LIST ENTRY NUMBER:	1018411	
CONDITION:	Generally unsatisfactory with major localised problems	TREND:	Unknown	
PRINCIPAL VULNERABILITY:	Scrub/tree growth	NEW ENTRY?:	No	
	Private	CONTACT:	Daniel Bashford 07824 103102	
JWNER TYPE:				
	Causewayed camp on Hambledon Hill, Iwerne Cou	rtney or Shroton /	Child Okeford / Hanford	
ITE NAME:	Causewayed camp on Hambledon Hill, Iwerne Cou Scheduled Monument	rtney or Shroton / list entry number:	Child Okeford / Hanford 1002767	
ITE NAME: DESIGNATION:	· · ·			
SITE NAME: DESIGNATION: CONDITION:	Scheduled Monument	LIST ENTRY NUMBER:	1002767	
DESIGNATION: CONDITION: PRINCIPAL VULNERABILITY:	Scheduled Monument Extensive significant problems	LIST ENTRY NUMBER: TREND:	1002767 Declining	
DITE NAME: DESIGNATION: CONDITION: PRINCIPAL VULNERABILITY: DWNER TYPE:	Scheduled Monument Extensive significant problems Arable ploughing	LIST ENTRY NUMBER: TREND: NEW ENTRY?: CONTACT:	1002767 Declining No	
DESIGNATION: CONDITION: PRINCIPAL VULNERABILITY: DWNER TYPE: SITE NAME:	Scheduled Monument Extensive significant problems Arable ploughing Mixed, multiple owners	LIST ENTRY NUMBER: TREND: NEW ENTRY?: CONTACT:	1002767 Declining No	
DITE NAME: DESIGNATION: CONDITION: PRINCIPAL VULNERABILITY: DWNER TYPE: DITE NAME: DESIGNATION:	Scheduled Monument Extensive significant problems Arable ploughing Mixed, multiple owners Bowl barrow known as Folly Barrow, Iwerne Minst	LIST ENTRY NUMBER: TREND: NEW ENTRY?: CONTACT: er	1002767 Declining No Daniel Bashford 07824 103102	
DITE NAME: DESIGNATION: CONDITION: PRINCIPAL VULNERABILITY: DWNER TYPE: DITE NAME: DESIGNATION: CONDITION:	Scheduled Monument Extensive significant problems Arable ploughing Mixed, multiple owners Bowl barrow known as Folly Barrow, Iwerne Minst Scheduled Monument Generally unsatisfactory with major localised	LIST ENTRY NUMBER: TREND: NEW ENTRY?: CONTACT: CONTACT:	1002767 Declining No Daniel Bashford 07824 103102 1020030	
ITE NAME: DESIGNATION: CONDITION: PRINCIPAL VULNERABILITY: DESIGNATION: CONDITION: CONDITION: PRINCIPAL VULNERABILITY:	Scheduled Monument Extensive significant problems Arable ploughing Mixed, multiple owners Bowl barrow known as Folly Barrow, Iwerne Minst Scheduled Monument Generally unsatisfactory with major localised problems	LIST ENTRY NUMBER: TREND: NEW ENTRY?: CONTACT: CONTACT: LIST ENTRY NUMBER: TREND:	1002767 Declining No Daniel Bashford 07824 103102 1020030 Declining	
SITE NAME: DESIGNATION: CONDITION: PRINCIPAL VULNERABILITY: DWNER TYPE: SITE NAME: DESIGNATION: CONDITION: PRINCIPAL VULNERABILITY: DWNER TYPE:	Scheduled Monument Extensive significant problems Arable ploughing Mixed, multiple owners Bowl barrow known as Folly Barrow, Iwerne Minst Scheduled Monument Generally unsatisfactory with major localised problems Scrub/tree growth	LIST ENTRY NUMBER: TREND: NEW ENTRY?: CONTACT: LIST ENTRY NUMBER: TREND: NEW ENTRY?: CONTACT:	1002767 Declining No Daniel Bashford 07824 103102 1020030 Declining No Daniel Bashford 07824 103102	
SITE NAME: DESIGNATION: CONDITION: PRINCIPAL VULNERABILITY: DWNER TYPE: CONDITION: CONDITION: PRINCIPAL VULNERABILITY: DWNER TYPE: DWNER TYPE:	Scheduled Monument Extensive significant problems Arable ploughing Mixed, multiple owners Bowl barrow known as Folly Barrow, Iwerne Minst Scheduled Monument Generally unsatisfactory with major localised problems Scrub/tree growth Commercial company	LIST ENTRY NUMBER: TREND: NEW ENTRY?: CONTACT: LIST ENTRY NUMBER: TREND: NEW ENTRY?: CONTACT:	1002767 Declining No Daniel Bashford 07824 103102 1020030 Declining No Daniel Bashford 07824 103102	
OWNER TYPE: SITE NAME: DESIGNATION: CONDITION: PRINCIPAL VULNERABILITY: OWNER TYPE: SITE NAME: DESIGNATION: CONDITION: SITE NAME: DESIGNATION: CONDITION: SITE NAME: DESIGNATION: CONDITION:	Scheduled Monument Extensive significant problems Arable ploughing Mixed, multiple owners Bowl barrow known as Folly Barrow, Iwerne Minst Scheduled Monument Generally unsatisfactory with major localised problems Scrub/tree growth Commercial company Two bowl barrows 350 metres south west of Keep	LIST ENTRY NUMBER: TREND: NEW ENTRY?: CONTACT: UIST ENTRY NUMBER: TREND: NEW ENTRY?: CONTACT: CONTACT:	1002767 Declining No Daniel Bashford 07824 103102 1020030 Declining No Daniel Bashford 07824 103102	
SITE NAME: DESIGNATION: CONDITION: PRINCIPAL VULNERABILITY: OWNER TYPE: SITE NAME: DESIGNATION: CONDITION: PRINCIPAL VULNERABILITY: OWNER TYPE: SITE NAME: DESIGNATION: SITE NAME: DESIGNATION:	Scheduled Monument Extensive significant problems Arable ploughing Mixed, multiple owners Bowl barrow known as Folly Barrow, Iwerne Minst Scheduled Monument Generally unsatisfactory with major localised problems Scrub/tree growth Commercial company Two bowl barrows 350 metres south west of Keep Scheduled Monument	LIST ENTRY NUMBER: TREND: NEW ENTRY?: CONTACT: LIST ENTRY NUMBER: TREND: NEW ENTRY?: CONTACT: CONTACT: LODGE, SOUTH CONTACT:	1002767 Declining No Daniel Bashford 07824 103102 1020030 Declining No Daniel Bashford 07824 103102 east of Bareden Down, Iwerne Minster 1013745	

#### PRIORITY CATEGORIES

#### Immediate risk of further rapid deterioration or loss of fabric; no А

- B Immediate risk of further rapid deterioration or loss of fabric; solution agreed.
   C Slow decay; no solution agreed.

 D Slow decay; solution agreed but F not yet implemented.
 E Under repair or in fair to good repair, but no user identified; or under threat of vacancy with no obvious new user (applicable only to buildings capable of beneficial use) use).

Repair scheme in progress and (where applicable) end use or user identified; or functionally redundant buildings with new use agreed but not yet implemented.

NOTE Last year's priority category is shown in brackets (otherwise, New Entry is noted).

- CA Conservation Area LB Listed Building LPA Local Planning Authon NP National Park RPG Registered Park and 0 SM Scheduled Monumen UA Unitary Authority WHS World Heritage Site Conservation Area Listed Building Local Planning Authority National Park Registered Park and Garden Scheduled Monument

SITE NAME:	Alum works, other multi-period industrial remai Kimmeridge Bay, Kimmeridge	ns and an associated	group of jetties and breakwaters,
DESIGNATION:	Scheduled Monument, WHS	LIST ENTRY NUMBER:	1017307
CONDITION:	Generally unsatisfactory with major localised problems	TREND:	Declining
PRINCIPAL VULNERABILITY:	Vandalism	NEW ENTRY ?:	No
OWNER TYPE:	Private	CONTACT:	Daniel Bashford 07824 103102
SITE NAME:	Bell barrow and five bowl barrows 1000 metres round barrow cemetery, Kingston Russell / Little		on Russell Farm, part of the Black Do
DESIGNATION:	Scheduled Monument	LIST ENTRY NUMBER:	1011693
CONDITION:	Extensive significant problems	TREND:	Declining
PRINCIPAL VULNERABILITY:	Arable ploughing	NEW ENTRY?:	No
OWNER TYPE:	Private, multiple owners	CONTACT:	Daniel Bashford 07824 103102
SITE NAME:	Bowl barrow 550 metres north east of Pitcombe Littlebredy / Kingston Russell	e Farm, part of the Bl	ack Down round barrow cemetery,
DESIGNATION:	Scheduled Monument	LIST ENTRY NUMBER:	1011694
CONDITION:	Generally unsatisfactory with major localised problems	TREND:	Declining
PRINCIPAL VULNERABILITY:	Arable clipping	NEW ENTRY ?:	No
OWNER TYPE:	Private	CONTACT:	Daniel Bashford 07824 103102
SITE NAME:	Earthwork and ancient fields south east of Lysco	mbe Bottom, Melcon	nbe Horsey / Cheselbourne
DESIGNATION:	Scheduled Monument	LIST ENTRY NUMBER:	1002456
CONDITION:	Generally unsatisfactory with major localised problems	TREND:	Declining
PRINCIPAL VULNERABILITY:	Animal burrowing - extensive	NEW ENTRY ?:	No
OWNER TYPE:	Private	CONTACT:	Daniel Bashford 07824 103102
SITE NAME:	Bowl barrow 70 metres south east of West End	Barn, Milborne St. A	ndrew
DESIGNATION:	Scheduled Monument	LIST ENTRY NUMBER:	1014854
CONDITION:	Extensive significant problems	TREND:	Declining
PRINCIPAL VULNERABILITY:	Arable ploughing	NEW ENTRY ?:	No
OWNER TYPE:	Private	CONTACT:	Daniel Bashford 07824 103102
SITE NAME:	Bowl barrow 480 metres south east of West En	d Barn, Milborne St. /	Andrew
DESIGNATION:	Scheduled Monument	LIST ENTRY NUMBER:	1014855
CONDITION:	Extensive significant problems	TREND:	Declining
PRINCIPAL VULNERABILITY:	Arable ploughing	NEW ENTRY?:	No
OWNER TYPE:	Private, multiple owners	CONTACT:	Daniel Bashford 07824 103102
SITE NAME:	Three bowl barrows on Milborne Down 520 me Castle hillfort, Milborne St. Andrew	etres and 585 metres	north east of obelisk on Weatherby
DESIGNATION:	Scheduled Monument	LIST ENTRY NUMBER:	1019364
CONDITION:	Extensive significant problems	TREND:	Declining
PRINCIPAL VULNERABILITY:	Arable ploughing	NEW ENTRY?:	No
OWNER TYPE:	Private	CONTACT:	Daniel Bashford 07824 103102

#### PRIORITY CATEGORIES

#### Immediate risk of further rapid deterioration or loss of fabric; no А

- B Immediate risk of further rapid deterioration or loss of fabric; solution agreed.
   C Slow decay; no solution agreed.

 D Slow decay; solution agreed but F not yet implemented.
 E Under repair or in fair to good repair, but no user identified; or under threat of vacancy with no obvious new user (applicable only to buildings capable of beneficial use) use).

Repair scheme in progress and (where applicable) end use or user identified; or functionally redundant buildings with new use agreed but not yet implemented.

NOTE Last year's priority category is shown in brackets (otherwise, New Entry is noted).

- CA Conservation Area LB Listed Building LPA Local Planning Authon NP National Park RPG Registered Park and 0 SM Scheduled Monumen UA Unitary Authority WHS World Heritage Site Conservation Area Listed Building Local Planning Authority National Park Registered Park and Garden Scheduled Monument

SITE NAME:	Two bowl barrows and two ring ditches 450 me	tres north west of Ha	aywards Farm, Milborne St. Andrew
DESIGNATION:	Scheduled Monument	LIST ENTRY NUMBER:	1019365
CONDITION:	Extensive significant problems	TREND:	Declining
PRINCIPAL VULNERABILITY:	Arable ploughing	NEW ENTRY?:	No
OWNER TYPE:	Private	CONTACT:	Daniel Bashford 07824 103102
SITE NAME:	Weatherby Castle, an Iron Age hillfort 1020 me	tres north west of As	hley Barn Farm, Milborne St. Andrev
DESIGNATION:	Scheduled Monument, LB grade II	LIST ENTRY NUMBER:	1019360
CONDITION:	Generally unsatisfactory with major localised problems	TREND:	Declining
PRINCIPAL VULNERABILITY:	Scrub/tree growth	NEW ENTRY?:	No
OWNER TYPE:	Commercial company	CONTACT:	Daniel Bashford 07824 103102
SITE NAME:	Stable Barrow 230 metres NNE of Frogmore Fa	rm, Milborne St. Andı	rew / Milton Abbas
DESIGNATION:	Scheduled Monument	LIST ENTRY NUMBER:	1014761
CONDITION:	Generally unsatisfactory with major localised problems	TREND:	Declining
PRINCIPAL VULNERABILITY:	Arable ploughing	NEW ENTRY?:	No
OWNER TYPE:	Private, multiple owners	CONTACT:	Daniel Bashford 07824 103102
SITE NAME:	Bowl barrow in Morden Park 350 metres south	west of Hunting Bridg	ge, Morden
DESIGNATION:	Scheduled Monument	LIST ENTRY NUMBER:	1016281
CONDITION:	Generally unsatisfactory with major localised problems	TREND:	Unknown
PRINCIPAL VULNERABILITY:	Scrub/tree growth	NEW ENTRY?:	No
OWNER TYPE:	Private	CONTACT:	Daniel Bashford 07824 103102
SITE NAME:	Two bowl barrows 760 metres north east of Mi	ller's Farm, Morden	
DESIGNATION:	Scheduled Monument, RPG grade II*	LIST ENTRY NUMBER:	1016283
CONDITION:	Extensive significant problems	TREND:	Declining
PRINCIPAL VULNERABILITY:	Arable ploughing	NEW ENTRY?:	No
OWNER TYPE:	Private	CONTACT:	Daniel Bashford 07824 103102
SITE NAME:	Obelisk on Fir Hill, Moreton		
DESIGNATION:	Scheduled Monument, LB grade II, CA	LIST ENTRY NUMBER:	1002425
CONDITION:	Generally unsatisfactory with major localised problems	TREND:	Declining
PRINCIPAL VULNERABILITY:	Deterioration - in need of management	NEW ENTRY?:	No
OWNER TYPE:	Private	CONTACT:	Daniel Bashford 07824 103102
SITE NAME:	King's Court Palace moated site, Motcombe		
DESIGNATION:	Scheduled Monument	LIST ENTRY NUMBER:	1017276
CONDITION:	Generally satisfactory but with minor localised problems	TREND:	Declining
PRINCIPAL VULNERABILITY:	Development requiring planning permission	NEW ENTRY?:	No
OWNER TYPE:	Private	CONTACT:	Daniel Bashford 07824 103102

#### PRIORITY CATEGORIES

#### Immediate risk of further rapid deterioration or loss of fabric; no А

- B Immediate risk of further rapid deterioration or loss of fabric; solution agreed.
   C Slow decay; no solution agreed.

 D Slow decay; solution agreed but F not yet implemented.
 E Under repair or in fair to good repair, but no user identified; or under threat of vacancy with no obvious new user (applicable only to buildings capable of beneficial use) use).

Repair scheme in progress and (where applicable) end use or user identified; or functionally redundant buildings with new use agreed but not yet implemented.

NOTE Last year's priority category is shown in brackets (otherwise, New Entry is noted).

- CA Conservation Area LB Listed Building LPA Local Planning Authon NP National Park RPG Registered Park and 0 SM Scheduled Monumen UA Unitary Authority WHS World Heritage Site Conservation Area Listed Building Local Planning Authority National Park Registered Park and Garden Scheduled Monument

SITE NAME:	Ancient settlement south west of Incombe Wood,	Nether Cerne	
DESIGNATION:	Scheduled Monument	LIST ENTRY NUMBER:	1002438
CONDITION:	Generally unsatisfactory with major localised problems	TREND:	Declining
PRINCIPAL VULNERABILITY:	Arable ploughing	NEW ENTRY?:	No
OWNER TYPE:	Commercial company	CONTACT:	Sasha Chapman 0117 975 1338
SITE NAME:	Bowl barrow 230 metres north east of Great Stro	de House, Netherb	ury
DESIGNATION:	Scheduled Monument	LIST ENTRY NUMBER:	1016372
CONDITION:	Generally unsatisfactory with major localised problems	TREND:	Declining
PRINCIPAL VULNERABILITY:	Arable clipping	NEW ENTRY?:	No
OWNER TYPE:	Private, multiple owners	CONTACT:	Daniel Bashford 07824 103102
SITE NAME:	Upton Fort, a coastal artillery battery and two sea	rchlight emplaceme	nts, Osmington
DESIGNATION:	Scheduled Monument, LB grade II	LIST ENTRY NUMBER:	1021435
CONDITION:	Generally unsatisfactory with major localised problems	TREND:	Declining
PRINCIPAL VULNERABILITY:	Collapse	NEW ENTRY?:	No
OWNER TYPE:	Private, multiple owners	CONTACT:	Daniel Bashford 07824 103102
SITE NAME:	Four barrows on Moigns Down, Owermoigne		
DESIGNATION:	Scheduled Monument	LIST ENTRY NUMBER:	1002774
CONDITION:	Generally unsatisfactory with major localised problems	TREND:	Declining
PRINCIPAL VULNERABILITY:	Arable clipping	NEW ENTRY?:	No
OWNER TYPE:	Private, multiple owners	CONTACT:	Daniel Bashford 07824 103102
SITE NAME:	Bradford Barrow, Pamphill		
DESIGNATION:	Scheduled Monument	LIST ENTRY NUMBER:	1002713
CONDITION:	Generally unsatisfactory with major localised problems	TREND:	Declining
PRINCIPAL VULNERABILITY:	Animal burrowing - extensive	NEW ENTRY?:	No
OWNER TYPE:	Private	CONTACT:	Daniel Bashford 07824 103102
SITE NAME:	Roman military site, Lake Farm (see also 1002418)	, Pamphill	
DESIGNATION:	Scheduled Monument, SM, part in CA	LIST ENTRY NUMBER:	1003803
CONDITION:	Generally satisfactory but with significant localised problems	TREND:	Declining
PRINCIPAL VULNERABILITY:	Vehicle damage/erosion - moderate	NEW ENTRY?:	Yes
OWNER TYPE:	Private	CONTACT:	Daniel Bashford 07824 103102
SITE NAME:	Round barrow south west of Bourne Farm, Piddle	ninton	
DESIGNATION:	Scheduled Monument	LIST ENTRY NUMBER:	1004550
CONDITION:	Extensive significant problems	TREND:	Declining
PRINCIPAL VULNERABILITY:	Arable ploughing	NEW ENTRY?:	No
OWNER TYPE:	Commercial company	CONTACT:	Daniel Bashford 07824 103102

#### PRIORITY CATEGORIES

# А

- B Immediate risk of further rapid deterioration or loss of fabric; solution agreed.
   C Slow decay; no solution agreed.

 Immediate risk of further rapid deterioration or loss of fabric; no solution agreed.
 D
 Slow decay; solution agreed but not yet implemented.
 F

 Immediate risk of further rapid deterioration or loss of fabric; solution agreed but not yet implemented.
 D
 Slow decay; solution agreed but not yet implemented.
 F

 Slow decay; solution agreed but deterioration or loss of fabric; solution agreed but not yet implemented.
 D
 Slow decay; solution agreed but under repair or in fair to good repair, but no user identified; or obvious new user (applicable only to buildings capable of beneficial user)

 use).

Repair scheme in progress and (where applicable) end use or user identified; or functionally redundant buildings with new use agreed but not yet implemented.

NOTE Last year's priority category is shown in brackets (otherwise, New Entry is noted).

- CA Conservation Area LB Listed Building LPA Local Planning Authon NP National Park RPG Registered Park and 0 SM Scheduled Monumen UA Unitary Authority WHS World Heritage Site Conservation Area Listed Building Local Planning Authority National Park Registered Park and Garden Scheduled Monument

HERITAGE AT RISK 2022 / SOU	JTH WEST / DORSET (UA)		
SITE NAME:	Two barrows on Little Puddle Hill, Piddlehinton		
DESIGNATION:	Scheduled Monument	LIST ENTRY NUMBER:	1003224
CONDITION:	Generally satisfactory but with significant localised problems	TREND:	Declining
PRINCIPAL VULNERABILITY:	Arable clipping	NEW ENTRY?:	No
OWNER TYPE:	Private	CONTACT:	Daniel Bashford 07824 103102
SITE NAME:	Two barrows west of Little Piddle Down, Piddlehin	nton	
DESIGNATION:	Scheduled Monument	LIST ENTRY NUMBER:	1002805
CONDITION:	Extensive significant problems	TREND:	Declining
PRINCIPAL VULNERABILITY:	Arable ploughing	NEW ENTRY?:	No
OWNER TYPE:	Private	CONTACT:	Daniel Bashford 07824 103102
SITE NAME:	Bowl barrow on Plush Hill 600 metres ESE of Low	er Farm, Plush, Pido	dletrenthide
DESIGNATION:	Scheduled Monument	LIST ENTRY NUMBER:	1015037
CONDITION:	Generally satisfactory but with significant localised problems	TREND:	Declining
PRINCIPAL VULNERABILITY:	Arable clipping	NEW ENTRY?:	No
OWNER TYPE:	Private	CONTACT:	Daniel Bashford 07824 103102
SITE NAME:	Bowl barrow on Pond Eweleaze 500 metres north	east of Dole's Ash	Farm, Piddletrenthide
DESIGNATION:	Scheduled Monument	LIST ENTRY NUMBER:	1015035
CONDITION:	Extensive significant problems	TREND:	Declining
PRINCIPAL VULNERABILITY:	Arable ploughing	NEW ENTRY ?:	No
OWNER TYPE:	Commercial company	CONTACT:	Daniel Bashford 07824 103102
SITE NAME:	Round barrow on Hog Leaze, Piddletrenthide		
DESIGNATION:	Scheduled Monument	LIST ENTRY NUMBER:	1003238
CONDITION:	Generally unsatisfactory with major localised problems	TREND:	Declining
PRINCIPAL VULNERABILITY:	Arable clipping	NEW ENTRY ?:	No
OWNER TYPE:	Private	CONTACT:	Daniel Bashford 07824 103102
SITE NAME:	Enclosure south of Pimperne Down, Pimperne		
DESIGNATION:	Scheduled Monument	LIST ENTRY NUMBER:	1002860
CONDITION:	Extensive significant problems	TREND:	Declining
PRINCIPAL VULNERABILITY:	Arable ploughing	NEW ENTRY?:	No
OWNER TYPE:	Commercial company	CONTACT:	Daniel Bashford 07824 103102
SITE NAME:	Hampton stone circle, Portesham		
DESIGNATION:	Scheduled Monument	LIST ENTRY NUMBER:	1002694
CONDITION:	Extensive significant problems	TREND:	Declining
PRINCIPAL VULNERABILITY:	Plant growth	NEW ENTRY?:	Yes
OWNER TYPE:	Private	CONTACT:	Sasha Chapman 0117 975 1338

#### PRIORITY CATEGORIES

#### Immediate risk of further rapid deterioration or loss of fabric; no А

- B Immediate risk of further rapid deterioration or loss of fabric; solution agreed.
   C Slow decay; no solution agreed.

 D Slow decay; solution agreed but F not yet implemented.
 E Under repair or in fair to good repair, but no user identified; or under threat of vacancy with no obvious new user (applicable only to buildings capable of beneficial use) use).

Repair scheme in progress and (where applicable) end use or user identified; or functionally redundant buildings with new use agreed but not yet implemented.

NOTE Last year's priority category is shown in brackets (otherwise, New Entry is noted).

- CA Conservation Area LB Listed Building LPA Local Planning Authon NP National Park RPG Registered Park and 0 SM Scheduled Monumen UA Unitary Authority WHS World Heritage Site Conservation Area Listed Building Local Planning Authority National Park Registered Park and Garden Scheduled Monument

	Two round barrows on Ridgeway, Portesham		
DESIGNATION:	Scheduled Monument	LIST ENTRY NUMBER:	1002758
CONDITION:	Generally unsatisfactory with major localised problems	TREND:	Declining
PRINCIPAL VULNERABILITY:	Arable clipping	NEW ENTRY?:	No
OWNER TYPE:	Mixed, multiple owners	CONTACT:	Daniel Bashford 07824 103102
SITE NAME:	Battery 200 yards (180 metres) east of the Naval c	emetery, Portland	
DESIGNATION:	Scheduled Monument, LB grade II	LIST ENTRY NUMBER:	1002412
CONDITION:	Generally unsatisfactory with major localised problems	TREND:	Declining
PRINCIPAL VULNERABILITY:	Scrub/tree growth	NEW ENTRY?:	No
OWNER TYPE:	Government or agency	CONTACT:	Daniel Bashford 07824 103102
SITE NAME:	East Weare rifle range, Portland		
DESIGNATION:	Scheduled Monument, WHS	LIST ENTRY NUMBER:	1428958
CONDITION:	Extensive significant problems	TREND:	Declining
PRINCIPAL VULNERABILITY:	Scrub/tree growth	NEW ENTRY?:	Yes
OWNER TYPE:	Commercial company	CONTACT:	Daniel Bashford 07824 103102
SITE NAME:	The Verne Citadel, Portland		
DESIGNATION:	Scheduled Monument, 4 LBs	LIST ENTRY NUMBER:	1002411
CONDITION:	Generally satisfactory but with significant localised problems	TREND:	Improving
PRINCIPAL VULNERABILITY:	Vandalism	NEW ENTRY?:	Yes
OWNER TYPE:	Mixed, multiple owners	CONTACT:	Daniel Bashford 07824 103102
SITE NAME:	Barrow 500 yards (450 metres) east of village, Pox	well	
DESIGNATION:	Scheduled Monument	LIST ENTRY NUMBER:	1004565
CONDITION:	Unknown	TREND:	Declining
PRINCIPAL VULNERABILITY:	Scrub/tree growth	NEW ENTRY?:	No
OWNER TYPE:	Private	CONTACT:	Daniel Bashford 07824 103102
	Group of barrows east of Northdown Barn, Poxwe	الد	
SITE NAME:	Group of barrows case of NorthBown Barn, roxwe		
	Scheduled Monument, part in CA	LIST ENTRY NUMBER:	1002770
DESIGNATION:	•		1002770 Declining
designation: condition:	Scheduled Monument, part in CA	LIST ENTRY NUMBER:	
DESIGNATION: CONDITION: PRINCIPAL VULNERABILITY:	Scheduled Monument, part in CA Extensive significant problems	LIST ENTRY NUMBER: TREND:	Declining
DESIGNATION: CONDITION: PRINCIPAL VULNERABILITY: OWNER TYPE:	Scheduled Monument, part in CA Extensive significant problems Arable ploughing	LIST ENTRY NUMBER: TREND: NEW ENTRY?: CONTACT:	Declining No Daniel Bashford 07824 103102
DESIGNATION: CONDITION: PRINCIPAL VULNERABILITY: OWNER TYPE: SITE NAME:	Scheduled Monument, part in CA Extensive significant problems Arable ploughing Commercial company	LIST ENTRY NUMBER: TREND: NEW ENTRY?: CONTACT:	Declining No Daniel Bashford 07824 103102
DESIGNATION: CONDITION: PRINCIPAL VULNERABILITY: OWNER TYPE: SITE NAME: DESIGNATION:	Scheduled Monument, part in CA Extensive significant problems Arable ploughing Commercial company Bowl barrow on Little Puddle Hill, 920 metres north	LIST ENTRY NUMBER: TREND: NEW ENTRY?: CONTACT:	Declining No Daniel Bashford 07824 103102 Green Farm, Puddletown
DESIGNATION: CONDITION: PRINCIPAL VULNERABILITY: OWNER TYPE: SITE NAME: DESIGNATION: CONDITION:	Scheduled Monument, part in CA Extensive significant problems Arable ploughing Commercial company Bowl barrow on Little Puddle Hill, 920 metres nort Scheduled Monument	LIST ENTRY NUMBER: TREND: NEW ENTRY?: CONTACT: th west of Fidler's C	Declining No Daniel Bashford 07824 103102 Green Farm, Puddletown 1017261
DESIGNATION: CONDITION: PRINCIPAL VULNERABILITY: OWNER TYPE: SITE NAME: DESIGNATION: CONDITION: PRINCIPAL VULNERABILITY:	<ul> <li>Scheduled Monument, part in CA</li> <li>Extensive significant problems</li> <li>Arable ploughing</li> <li>Commercial company</li> <li>Bowl barrow on Little Puddle Hill, 920 metres north</li> <li>Scheduled Monument</li> <li>Extensive significant problems</li> </ul>	LIST ENTRY NUMBER: TREND: NEW ENTRY?: CONTACT: th west of Fidler's ( LIST ENTRY NUMBER: TREND:	Declining No Daniel Bashford 07824 103102 Green Farm, Puddletown 1017261 Declining
DESIGNATION: CONDITION: PRINCIPAL VULNERABILITY: OWNER TYPE: SITE NAME: DESIGNATION: CONDITION: PRINCIPAL VULNERABILITY: OWNER TYPE:	<ul> <li>Scheduled Monument, part in CA</li> <li>Extensive significant problems</li> <li>Arable ploughing</li> <li>Commercial company</li> <li>Bowl barrow on Little Puddle Hill, 920 metres north</li> <li>Scheduled Monument</li> <li>Extensive significant problems</li> <li>Arable ploughing</li> </ul>	LIST ENTRY NUMBER: TREND: NEW ENTRY?: CONTACT: LIST ENTRY NUMBER: TREND: NEW ENTRY?: CONTACT:	Declining No Daniel Bashford 07824 103102 Green Farm, Puddletown 1017261 Declining No
DESIGNATION: CONDITION: PRINCIPAL VULNERABILITY: OWNER TYPE: SITE NAME: DESIGNATION: CONDITION: PRINCIPAL VULNERABILITY: OWNER TYPE: SITE NAME:	<ul> <li>Scheduled Monument, part in CA</li> <li>Extensive significant problems</li> <li>Arable ploughing</li> <li>Commercial company</li> <li>Bowl barrow on Little Puddle Hill, 920 metres north</li> <li>Scheduled Monument</li> <li>Extensive significant problems</li> <li>Arable ploughing</li> <li>Private</li> </ul>	LIST ENTRY NUMBER: TREND: NEW ENTRY?: CONTACT: LIST ENTRY NUMBER: TREND: NEW ENTRY?: CONTACT:	Declining No Daniel Bashford 07824 103102 Green Farm, Puddletown 1017261 Declining No
SITE NAME: DESIGNATION: CONDITION: PRINCIPAL VULNERABILITY: OWNER TYPE: SITE NAME: DESIGNATION: CONDITION: PRINCIPAL VULNERABILITY: OWNER TYPE: SITE NAME: DESIGNATION: CONDITION:	<ul> <li>Scheduled Monument, part in CA</li> <li>Extensive significant problems</li> <li>Arable ploughing</li> <li>Commercial company</li> <li>Bowl barrow on Little Puddle Hill, 920 metres north</li> <li>Scheduled Monument</li> <li>Extensive significant problems</li> <li>Arable ploughing</li> <li>Private</li> <li>Round barrow west of Druce Higher Barn, Puddled</li> </ul>	LIST ENTRY NUMBER: TREND: NEW ENTRY?: CONTACT: West of Fidler's C LIST ENTRY NUMBER: TREND: NEW ENTRY?: CONTACT: CONTACT:	Declining No Daniel Bashford 07824 103102 Green Farm, Puddletown 1017261 Declining No Daniel Bashford 07824 103102
DESIGNATION: CONDITION: PRINCIPAL VULNERABILITY: OWNER TYPE: SITE NAME: DESIGNATION: CONDITION: PRINCIPAL VULNERABILITY: OWNER TYPE: SITE NAME: DESIGNATION:	<ul> <li>Scheduled Monument, part in CA</li> <li>Extensive significant problems</li> <li>Arable ploughing</li> <li>Commercial company</li> <li>Bowl barrow on Little Puddle Hill, 920 metres north</li> <li>Scheduled Monument</li> <li>Extensive significant problems</li> <li>Arable ploughing</li> <li>Private</li> <li>Round barrow west of Druce Higher Barn, Puddled</li> <li>Scheduled Monument</li> </ul>	LIST ENTRY NUMBER: TREND: OONTACT: CONTACT: LIST ENTRY NUMBER: NEW ENTRY: CONTACT: CONTACT: CONTACT:	Declining No Daniel Bashford 07824 103102 Green Farm, Puddletown 1017261 Declining No Daniel Bashford 07824 103102 1002874

A Immediate risk of further rapid deterioration or loss of fabric; no solution agreed.
B Immediate risk of further rapid deterioration or loss of fabric; no solution agreed but not yet implemented.
C Slow decay; no solution agreed.
D Slow decay; solution agreed but F not yet implemented.
C Slow decay; no solution agreed.
D Slow decay; solution agreed but F not yet implemented.
D Slow decay; solution agreed but ot yet implemented.
D Slow decay; solution agreed but F not yet implemented.
D Slow decay; solution agreed but ot yet implemented.
D Slow decay; solution agreed but ot yet implemented.
D Slow decay; solution agreed but ot yet implemented.
D Slow decay; solution agreed but ot yet implemented.
D Slow decay; solution agreed but ot yet implemented.
D Slow decay; solution agreed but ot yet implemented.
D Slow decay; solution agreed but ot yet implemented.
D Slow decay; solution agreed but ot yet implemented.

Repair scheme in progress and (where applicable) end use or user identified; or functionally redundant buildings with new use agreed but not yet implemented.

NOTE Last year's priority category is shown in brackets (otherwise, New Entry is noted).

- CA Conservation Area LB Listed Building LPA Local Planning Authon NP National Park RPG Registered Park and 0 SM Scheduled Monumen UA Unitary Authority WHS World Heritage Site
  - Conservation Area Listed Building Local Planning Authority National Park Registered Park and Garden Scheduled Monument

Index Control         Index Control         Index Control         Index Control         Index Control           CONTROL         Extensive significant problems         TRND         Declining           REACTAN MULBERGUM         Arabie ploughing         New Extensive         Daniel Bashford 07824 103102           STE MARC         Two bowl barrows 320 metres south west of Locox-V TARM, TRNM 1017266         Daniel Bashford 07824 103102           CONTROL         Two bowl barrows 320 metres south west of Locox-V TARM, TRNM 1017266         Daniel Bashford 07824 103102           CONTROL         Extensive significant problems         TRND         Declining           CONTROL         Arabie ploughing         Nev Extensive         No           CONTROL         Extensive significant problems         TRND         Declining           STE MARC         Two round barrows south west of Well House Course.         Model 07824 103102           STE MARC         Two round barrows south west of Lock Tarmer Nameer         1002875           CONTROL         Extensive significant problems         TRND         Declining           CONTROL         Extensive significant problems         TRND         Declining           CONTROL         Extensive significant problems         TRND         Declining           CONTROL         Arabie ploughing         Nev Extens	HERITAGE AT RISK 2022 / SOU			
CONDITION-Extensive significant problemsTRN-D:DeckningRRN-DX: VULKEXABLITY:Arable ploughingNEX NET TAY:NoRRN-DX: VULKEXABLITY:Arable ploughingNEX NET TAY:NoSTR NAME:Two bowl barrows 320 metres south west of LV-C/C and the TAY NULKEXABLITY:NoSTR NAME:Two bowl barrows 320 metres south west of TAY:NoSCRNADCALLStrensive significant problemsTRN-D:Diff266CONTICT:Arable ploughingNEX NULKEXABLITY:NoSTR NAME:Two round barrows south west of Well House Cutty:NoSTR NAME:Two round barrows south west of Well House Cutty:NoSTR NAME:Two round barrows south west of Well House Cutty:NoSTR NAME:Two round barrows south west of Well House Cutty:NoSTR NAME:Two round barrow south west of Well House Cutty:NoSTR NAME:Two round barrow south west of Well House Cutty:NoSTR NAME:Two round barrow south west of Well House Cutty:NoSTR NAME:Strensive significant problemsTRN-O:DecliningSTR NAME:Strensive significant problemsTRN-O:NoSTR NAME:Gontract:TrN-D:Strensive significant problemsTRN-O:STR NAME:Strensive significant problemsTRN-O:NoSTR NAME:Strensive significant problemsTRN-O:NoSTR NAME:Strensive significant problemsTRN-O:NoSTR NAME:Strensive significant problemsTRN-O:No<	SITE NAME:	Three round barrows on Puddletown Down, Pudo	lletown	
PRINCENAL VALABARABITY:         Arable ploughing         New PRITXY:         No           OWNER TYPE:         Private         CONTACT:         Daniel Bashford 07824 103102           STEENARE         Two bowl barrows 320 metres south west of Lay-ock/ Dairy Farm, Pu-dletown         IDECOMPTON           Diseasation         Scheduled Monument         INFERENT NUMBER         107266           Diseasation         Scheduled Monument         INFERENT NUMBER         107266           RENDERTING         Scheduled Monument         INFERENT NUMBER         No           OWNERTING:         Scheduled Monument         INFERENT NUMBER         1002875           Declining         Scheduled Monument         INFERENT NUMBER         1016370           DESTINATION         Scheduled Monument         INFERENT NUMBER         1016370           DESTINATION         Scheduled Monument         INFERENT         No           DESTINATION         Scheduled Monument         INFERENT         No           DESTINATION         Scheduled Monument         INFERENT         No           DESTINATION         Scheduled Monument, CA         INFERENT         No           DESTINATION         Scheduled Monument, CA         INFERENT         No           DESTINATION         Scheduled Monument, CA         INF	DESIGNATION:	Scheduled Monument	LIST ENTRY NUMBER:	1002450
OWNERTINGPrivatePrivateCONTACT:Daniel Bashford 07824 103102NEIR MANG:Xuo boul barrows 220 metres south west of LSC:UST NT NURSE101266BBIGMATIONScheduled MonumentUST NT NURSE101266CONTACT:Arable ploughingNoNoPrivateTwo round barrows south west of Well MouseUST NT NURSENoCONTACT:Scheduled MonumentUST NT NT NURSE102375CONTACT:Scheduled MonumentUST NT NT NURSE102375CONTACT:Scheduled MonumentUST NT NURSENoCONTACT:Scheduled MonumentUST NT NURSENoCONTACT:Scheduled MonumentUST NT NURSE106370CONTACT:Scheduled MonumentUST NT NURSE106370CONTACT:Bow barrow 400 metres north est of LOK NT NC:NoCONTACT:Scheduled MonumentUST NT NURSE106370CONTACT:Bow barrow 400 metres north est of LOK NT NC:NoCONTACT:Scheduled MonumentUST NT NURSE106370CONTACT:Bow barrow 400 metres north est of LOK NT NC:NoCONTACT:Scheduled MonumentCONTACT:NoCONTACT:Scheduled MonumentCONTACT:NoCONTACT:Scheduled MonumentCONTACT:NoCONTACT:Scheduled MonumentCONTACT:NoCONTACT:Scheduled MonumentCONTACT:NoCONTACT:Scheduled MonumentCONTACT:NoCONTACT:Scheduled MonumentCONTACT:	CONDITION:	Extensive significant problems	TREND:	Declining
Number         Two bowl barrows 320 metres south west of Layock Dairy Fam, Puddetown           NILE NAME:         Two bowl barrows 320 metres south west of Layock Dairy Fam, Puddetown           CONDITION:         Extensive significant problems         INE NAME:         Declining           CONDITION:         Extensive significant problems         INE NAME:         No           OWNER TYPE:         Arable ploughing         NOW CERTING:         Daniel Bashford 07824 103102           STE NAME:         Two round barrows south west of Well House Cottage. Puddetown         Declining           DEGRINATION:         Scheduled Monument         ISE INTERNEM:         No           DEGRINATION:         Scheduled Monument         ISE INTERNEM:         Docelining           DEGRINATION:         Scheduled Monument         ISE INTERNEM:         No           OWNER TYPE:         Private         CONTACT:         Daniel Bashford 07824 103102           STE NAME:         Scheduled Monument         ISE INTERNEME:         No           CONTRETTYP:         Private         CONTACT:         Daniel Bashford 07824 103102           Start Mark:         Scheduled Monument, CA         ISE INTERNEME:         ID02724           CONTRETTYPE:         Private         ContrACT:         Daniel Bashford 07824 103102           Start MAME:         <	PRINCIPAL VULNERABILITY:	Arable ploughing	NEW ENTRY?:	No
DesiGNATION:Scheduled MonumentUST ENTRY NUMBER:1017266CONDITION:Extensive significant problemsTREND:DecliningREALERAL VULKERAULTY:Arable ploughingNEW DYTRY:NoOWNER TYPE:PrivateCONTACT:Daniel Bashford 07824 103102Streature:Two round barrows south west of Well House OFTER:MolecontrolDESCRATION:Scheduled MonumentINSTENTRY NUMBER:102875DESCRATION:Scheduled MonumentINSTENTRY NUMBER:DecliningRENDER:Arable ploughingNEW DYTRY:NoOWNER TYPE:PrivateCONTACT:Daniel Bashford 07824 103102OWNER TYPE:Bowl barrow 400 metres north east of Look Farm.Purchnowee1016370DESCRATION:Scheduled MonumentUST ENTRY NUMBER:1016370DESCRATION:Generally unsatisfactory with major localised problemsITEND:NoOWNER TYPE:ControlGenerally unsatisfactory with major localised problemsITEND:NoOWNER TYPE:ControlControlDaniel Bashford 07824 103102STETEMEN:Castle Hill, ShaftesburyIST ENTRY NUMBER:102724ControlGenerally unsatisfactory with major localised problemsITEND:NoStreaduled Monument, CAUST ENTRY NUMBER:1004563ControlGenerally statisfactory with major localised problemsIteND:NoControlGenerally statisfactory with major localised problemsIteND:NoControlGenerally statisfactory but	OWNER TYPE:	Private	CONTACT:	Daniel Bashford 07824 103102
CONDITION-4Extensive significant problemsTRIND:DeckiningRENDERLY LUKERABUTY:Arable ploughingNeW ENTRY:NoRENDERLY LUKERABUTY:PrivateCONTACT:Daniel Bashford 07824 103102STET NAME:Two round barrows south west of Well House Cut	SITE NAME:	Two bowl barrows 320 metres south west of Layo	ock Dairy Farm, Pu	ıddletown
REINCIPAL VLICERABULTY:     Arable ploughing     NEW ENTRY:     No       CONTRACT:     Private     CONTRACT:     Daniel Bashford 07824 103102       State NAME:     Two round barrows south west of Well House Cottage. Puddletown     1002875       DESIGNATION:     Scheduled Monument     ust ENTRY NUMBER:     1002875       DESIGNATION:     Extensive significant problems     TRND:     Declining       PRINCIPAL VLINERABULTY:     Arable ploughing     NEW ENTRY:     No       OWNERT TYPE:     Private     CONTRACT:     Daniel Bashford 07824 103102       State NAME:     Bowl barrow 400 metres north east of Look Farm; Purcknowle     Declining       DESIGNATION:     Scheduled Monument     UST ENTRY NUMBER:     1016370       CONTRACT:     Bowl barrow 400 metres north east of Look Farm; Purcknowle     Declining       DESIGNATION:     Scheduled Monument     UST ENTRY NUMBER:     1016370       CONTRACT:     Private     CONTRACT:     No       OWNERT TYPE:     Animal burrowing - extensive     NO     NO       Scheduled Monument, CA     UST ENTRY NUMBER:     1002724       CONTRACT:     Declining     No       DESIGNATION:     Scheduled Monument, CA     UST ENTRY:     No       CONTRACT:     Contract:     Declining       DESIGNATION:     Schedul	DESIGNATION:	Scheduled Monument	LIST ENTRY NUMBER:	1017266
OWNER TYPE:         Private         CONTACT:         Daniel Bashford 07824 103102           DEMERSATION:         Scheduled Monument         List DATRY:         MODELINGATION:           DESIGNATION:         Scheduled Monument         List DATRY:         No           CONTION.         Extensive significant problems         TREND:         Declining           CONTION.         Extensive significant problems         TREND:         Declining           CONTACT:         Private         CONTACT:         Daniel Bashford 07824 103102           CONTACT:         Private         CONTACT:         No           CONTACT:         Private         CONTACT:         Daniel Bashford 07824 103102           CONTACT:         Private         CONTACT:         No           CONTACT:         Private         CONTACT:         No           CONTACT:         Private         CONTACT:         No	CONDITION:	Extensive significant problems	TREND:	Declining
THECK     Two round barrows south west of Well House Cottage, Puddletown       STER NAME:     Two round barrows south west of Well House Cottage, Puddletown       DESIGNATION:     Scheduled Monument     UST ENTRY NUMBER:     Declining       RRINCERAL VULNERNABILITY:     Anable ploughing     INEW TRYP:     No       CONTRCT:     Private     CONTRCT:     Daniel Bashford 07824 103102       STEE NAME:     Bowl barrow 400 metres north east of Look Farm.     UST ENTRY NUMBER:     I016370       CONTRCT:     Bowl barrow 400 metres north east of Look Farm.     Declining       STEE NAME:     Bowl barrow 400 metres north east of Look Farm.     Declining       CONTRCT:     Private     I016370     Declining       CONTRCT:     Private     I016370     Declining       CONTRCT:     Private     CONTACT:     No       CONTRCT:     Private     CONTACT:     Daniel Bashford 07824 103102       STEE NAME:     Castle Hill, Shaftesbury     INTERNO:     No       CONTRCT:     Castle Hill, Shaftesbury     CONTACT:     No       CONTRCT:     Castle Hill, Shaftesbury     Interno:     No       CONTRCT:     Castle Hill, Shaftesbury     Interno:     No       CONTRCT:     Castle Hill, Shaftesbury     Interno:     No       CONTRCT:     Castle Hill, Shaftesbury	PRINCIPAL VULNERABILITY:	Arable ploughing	NEW ENTRY?:	No
DERIGNATION:Scheduled MonumentUST ENTRY NUMBER:1002875CONDITION:Extensive significant problemsTREND:DecliningRENCEPAL VULNERABILITY:Arable ploughingNEW ENTRY:NoOWNER TYPE:PrivateCONTACT:Daniel Bashford 07824 103102STEINAME:Bowl barrow 400 metres north east of Look Farm.FunctonoveDESIGNATION:Scheduled MonumentUST ENTRY NUMBER:1016370DESIGNATION:Scheduled MonumentUST ENTRY NUMBER:DecliningCONDITION:Generally Unsatisfactory with major localised problemsTREND:NoREINCARL VULNERABILITY:Animal burrowing - extensiveNoNoOWNER TYPE:PrivateContact:Daniel Bashford 07824 103102STEINAME:Castle Hill, ShaftesburyContact:Daniel Bashford 07824 103102STEINAME:Castle Hill, ShaftesburyISTENTRY NUMBER:1002724DESIGNATION:Scheduled Monument, CAUST ENTRY NUMBER:NoCONDITION:Generally Unsatisfactory with major localised problemsTREND:Daniel Bashford 07824 103102STEINAME:Crawford Castle (or Spetisbury Rings), SpetisburyISTENTRY NUMBER:NoSCHOLIDION:Generally satisfactory but with significant localised problemsINEN ENTRY:NoSTEINAME:Crawford Castle (or Spetisbury Rings), SpetisburyISTENTRY NUMBER:IO4563STEINAME:Animal burrowing - extensiveScheduled NonumentIST ENTRY: NUMBER:NoSTEINAME:Animal burrowing - extensi	OWNER TYPE:	Private	CONTACT:	Daniel Bashford 07824 103102
ConstraintTREND:DecliningRINCIPAL VULNERABULTY:Arable ploughingNEW ENTRY:NoRINCIPAL VULNERABULTY:Arable ploughingNEW ENTRY:Daniel Bashford 07824 103 102STET NAME:Bow barrow 400 metres north east of Look Farm, PurcknowleInternet NumberID16370Stetensive Scheduled MonumentUST ENTRY: NUMBERID16370CONDITION:Generally unsatisfactory with major localised problemsIREND:DecliningCONTACT:Daniel Bashford 07824 103 102INEND:DecliningCONTACT:Daniel Bashford 07824 103 102INEND:DecliningCONTACT:Daniel Bashford 07824 103 102INEND:DecliningCONTACT:Daniel Bashford 07824 103 102INEND:DecliningCONTACT:Daniel Bashford 07824 103 102INEND:DecliningCONTACT:Castle Hill, ShaftesburyINEND:DecliningCONTACT:Scheduled Monument, CAUST ENTRY NUMBER:1002724CONTACT:Generally unsatisfactory with major localised problemsINEND:DecliningRINCIAL ULINERABUTY:Scrub/tree growthINEND:DecliningCONTACT:Daniel Bashford 07824 103 102INEND:DecliningSTET NAME:Castle der Speisbury Rings), SpetisburyINEND:DecliningCONTACT:Daniel Bashford 07824 103 102INEND:DecliningSTET NAME:Castle der Spetisbury Rings), SpetisburyINEND:DecliningSTET NAME:Castle der Spetisbury Rings), SpetisburyINEND:Declin	SITE NAME:	Two round barrows south west of Well House Co	ottage, Puddletown	
NRINCIPAL VOLNERABILITY:         Arable ploughing         NEW ENTRY:         No           OWNER TYPE:         Private         CONTACT:         Daniel Bashford 07824 103 102.           STET NAME:         Bowl barrow 400 metres north east of Look Farm, Purcknowle         International Control (1998)           DESIGNATION:         Scheduled Monument         LIST ENTRY NUMBER:         1016370           CONDITION:         Generally unsatisfactory with major localised problems         NEW ENTRY:         No           OWNER TYPE:         Animal burrowing - extensive         NEW ENTRY:         No           OWNER TYPE:         Castle Hill, Shaftesbury         Contract:         Daniel Bashford 07824 103 102.           STE NAME:         Castle Hill, Shaftesbury         Contract:         Daniel Contract:           DESIGNATION:         Scheduled Monument, CA         LIST ENTRY NUMBER:         1002724           CONDITION:         Generally unsatisfactory with major localised         TRND:         Declining           CONDITION:         Scheduled Monument, CA         LIST ENTRY NUMBER:         1002724           CONTACT:         Daniel Bashford 07824 103 102         Stresser           Scheduled Monument         LIST ENTRY NUMBER:         1004563           CONTACT:         Daniel Bashford 07824 103 102         Stresser <t< td=""><td>DESIGNATION:</td><td>Scheduled Monument</td><td>LIST ENTRY NUMBER:</td><td>1002875</td></t<>	DESIGNATION:	Scheduled Monument	LIST ENTRY NUMBER:	1002875
OWNER TYPE:PrivateCONTACT:Daniel Bashford 07824 103102DESIGNATION:Bowl barrow 400 metres north east of Look Farm, PurcknowleDESIGNATION:Scheduled MonumentUST ENTRY NURBER1016370CONDITION:Generally unsatisfactory with major localisedTRIND:DecliningRRINCIPAL VULNERABILITY:Animal burrowing - extensiveNEW ENTRY:NoOWNER TYPE:PrivateCONTACT:Daniel Bashford 07824 103102STE NAME:Castle Hill, ShaftesburyNEW ENTRY:NoDESIGNATION:Scheduled Monument, CAUST ENTRY NURBER1002724CONDITION:Generally unsatisfactory with major localised problemsTREND:DociliningCONTACT:Daniel Bashford 07824 103102StrescherCONDITION:Scheduled Monument, CAUST ENTRY NURBER1002724CONDITION:Scheduled Monument, CAUST ENTRY NURBER1002724CONTACT:Daniel Bashford 07824 103102StrescherDaniel Bashford 07824 103102CONTACT:Contractive growthNEW ENTRY:NoOWNER TYPE:Coad authorityCONTACT:Daniel Bashford 07824 103102DESIGNATION:Scheduled MonumentUST ENTRY NURBER1004563CONTACT:Daniel Bashford 07824 103102StrescherScheduled MonumentCONTACT:Daniel Bashford 07824 103102StrescherNoCONTACT:Scheduled MonumentUST ENTRY NURBERNoCONTACT:PrivateControl StrescherNoCONTACT:PrivateNEW E	CONDITION:	Extensive significant problems	TREND:	Declining
STRE NAME:         Bowl barrow 400 metres north east of Look Farm, Purchnowle           DEBIGNATION:         Scheduled Monument         UST ENTRY NUMBER         1016370           CONDITION:         Generally unsatisfactory with major localised problems         INEW INTRY:         No           RRINCIPAL WUNERABILITY:         Animal burrowing - extensive         NEW INTRY:         No           OWNER TYPE:         Private         CONTACT:         Daniel Bashford 07824 103102           STE NAME:         Castel Hill, Shaftesbury         Extensive         INTERNO           DEBIGNATION:         Scheduled Monument, CA         UST ENTRY NUMBER         1002724           CONDITION:         Generally unsatisfactory with major localised problems         INEW ENTRY:         No           OWNER TYPE:         Local authority         CONTACT:         Daniel Bashford 07824 103102           OWNER TYPE:         Local authority         CONTACT:         Daniel Bashford 07824 103102           STE NAME:         Contartority         Scheduled Monument         CONTACT:         No           OWNER TYPE:         Local authority         CONTACT:         Daniel Bashford 07824 103102           STE NAME:         Scheduled Monument         UST ENTRY NUMBER         104563           CONDITION:         Scheduled Monument         UST ENTRY NU	PRINCIPAL VULNERABILITY:	Arable ploughing	NEW ENTRY ?:	No
DEBIGNATION:Scheduled MonumentUST ENTRY NUMBER:1016370CONDITION:Generally unsatisfactory with major localised problemsmEND:DecliningRRINCIPAL VOLDERABILITY:Animal burrowing - extensiveNew ENTRY:NoOWNER TYPE:PrivateCONTACT:Daniel Bashford 07824 103 102SITE NAME:Castle Hill, ShaftesburyIOST 20141002724DESIGNATION:Scheduled Monument, CAUST ENTRY NUMBER:1002724CONDITION:Scheduled MonumentUST ENTRY NUMBER:1004563CONDITION:Scheduled MonumentUST ENTRY NUMBER:1004563CONDITION:Scheduled MonumentUST ENTRY NUMBER:1004563CONDITION:Scheduled MonumentUST ENTRY NUMBER:NoCONDITION:PrivateCONTACT:Daniel Bashford 07824 103 102STE NAME:PrivateNoStensition:Stensition:CONDITION:Scheduled MonumentUST ENTRY NUMBER:NoSTE NAME:PrivateScheduled MonumentUST ENTRY NUMBER:STE NAME:PrivateScheduled MonumentUST ENTRY NUMBER:STE NAME:Scheduled Monu	OWNER TYPE:	Private	CONTACT:	Daniel Bashford 07824 103102
CONDITION:Generally unsatisfactory with major localisedTREND:DecliningRRINCIPAL VULINERABILITY:Animal burrowing - extensiveNEW ENTRY:NoOWNER TYPE:PrivateCONTACT:Daniel Bashford 07824 103102STE NAME:Castle Hill, ShaftesburyIDERIGNATION:Scheduled Monument, CALIST ENTRY NUMBER:1002724CONDITION:Generally unsatisfactory with major localised problemsIREND:DecliningDecliningRRINCIPAL VULINERABILITY:Scrub / tree growthNEW ENTRY:NoNEW ENTRY:NoOWNER TYPE:Local authorityCONTACT:Daniel Bashford 07824 103102Stele StructureStele Hill, ShaftesburyDESIGNATION:Scheduled MonumentLocal authorityCONTACT:Naniel Bashford 07824 103102STE NAME:Castle Gragoreth InstructureLIST ENTRY NUMBER:1004563CONDITION:Scheduled MonumentLIST ENTRY NUMBER:1004563CONDITION:Generally satisfactory but with significant localised problemsIREND:NoCONDITION:Generally satisfactory with major localised problemsNEW ENTRY:NoSTE NAME:Scheduled MonumentLIST ENTRY NUMBER:1004563CONDITION:Generally satisfactory with significant localised 	SITE NAME:	Bowl barrow 400 metres north east of Look Farm	, Puncknowle	
Conditional problemsproblemsMethodMethodDecliningPRINCIPAL VULNERABILITY:Animal burrowing - extensiveNoOWNER TYPE:PrivateCONTACT:Daniel Bashford 07824 103102STE NAME:Castle Hill, ShaftesburyCONTACT:Daniel Bashford 07824 103102DESIGNATION:Scheduled Monument, CALIST ENTRY NUMBER:1002724CONDITION:Generally unsatisfactory with major localised problemsTREND:DecliningRRINCIPAL VULNERABILITY:Scrub/tree growthNEW ENTRY:NoOWNER TYPE:Local authorityCONTACT:Daniel Bashford 07824 103102STE NAME:Crawford Castle (or Spetisbury Rings), SpetisburyDecliningDESIGNATION:Scheduled MonumentLIST ENTRY NUMBER:1004563CONDITION:Generally satisfactory but with significant localised problemsTREND:DecliningRRINCIPAL VULNERABILITY:Animal burrowing - extensiveNoNoOWNER TYPE:Animal burrowing - extensiveNEW ENTRY:NoOWNER TYPE:PrivateCONTACT:Daniel Bashford 07824 103102STE NAME:Three bowl barrows in Avon Heath Country ParkNoSTE NAME:Scheduled MonumentLIST ENTRY NUMBER:1016095DESIGNATION:Scheduled MonumentLIST ENTRY NUMBER:1016095STE NAME:Scheduled MonumentLIST ENTRY NUMBER:1016095STE NAME:Scheduled MonumentLIST ENTRY NUMBER:1016095STE NAME:Scheduled MonumentLIST ENTRY NUMBER: </td <td>DESIGNATION:</td> <td>Scheduled Monument</td> <td>LIST ENTRY NUMBER:</td> <td>1016370</td>	DESIGNATION:	Scheduled Monument	LIST ENTRY NUMBER:	1016370
WINER TYPE:PrivateCONTACT:Daniel Bashford 07824 103102STE NAME:Castle Hill, ShaftesburyUST ENTRY NUMBER:1002724DESIGNATION:Scheduled Monument, CAUST ENTRY NUMBER:1002724CONDITION:Generally unsatisfactory with major localised problemsTREND:DecliningRRINCIPAL VULNERABILITY:Scrub / tree growthNEW ENTRY:NoOWNER TYPE:Cla authorityCONTACT:Daniel Bashford 07824 103102STE NAME:Crawford Castle (or Spetisbury Rings), SpetisburyCONTACT:Daniel Bashford 07824 103102DESIGNATION:Scheduled MonumentUST ENTRY NUMBER:1004563CONDITION:Generally satisfactory but with significant localised problemsTREND:DecliningRRINCIPAL VULNERABILITY:Animal burrowing - extensiveNEW ENTRY:NoOWNER TYPE:PrivateCONTACT:Daniel Bashford 07824 103102STE NAME:Scheduled MonumentUST ENTRY NUMBER:1004563CONDITION:Generally satisfactory but with significant localised problemsTREND:NoSTE NAME:Animal burrowing - extensiveNEW ENTRY:NoSTE NAME:Three boyl barrows in Avon Heath Country ParkSchoduled 07824 103102STE NAME:Scheduled MonumentUST ENTRY NUMBER:1016095DESIGNATION:Scheduled MonumentUST ENTRY NUMBER:1016095STE NAME:Scheduled MonumentUST ENTRY NUMBER:1016095DESIGNATION:Scheduled MonumentUST ENTRY NUMBER:1016095 <td>CONDITION:</td> <td></td> <td>TREND:</td> <td>Declining</td>	CONDITION:		TREND:	Declining
STIE NAME:Castle Hill, ShaftesburyIdst ENTRY NUMBER:1002724DESIGNATION:Scheduled Monument, CAIJST ENTRY NUMBER:1002724CONDITION:Generally unsatisfactory with major localised problemsTREND:DecliningPRINCIPAL VULNERABILITY:Scrub/tree growthNEW ENTRY:NoOWNER TYPE:Local authorityCONTACT:Daniel Bashford 07824 103102STEE NAME:Crawford Castle (or Spetisbury Rings), SpetisburyIDST ENTRY NUMBER:1004563CONDITION:Scheduled MonumentIDST ENTRY NUMBER:1004563Condition:Generally satisfactory but with significant localised problemsTREND:DecliningPRINCIPAL VULNERABILITY:Animal burrowing - extensiveNEW ENTRY:NoOWNER TYPE:Three bowl barrows in Avon Heath Country Park; vo 620 metres arone 700 metres north west of Matcham's House, St. Leonards and St. IvesIDST ENTRY NUMBER:1016095STEE NAME:Scheduled MonumentIJST ENTRY NUMBER:1016095STEE NAME:Scheduled MonumentIJST ENTRY:NoSTEE NAME:Scheduled MonumentCONTACT:Daniel Bashford 07824 103102STEE NAME:Three bowl barrows in Avon Heath Country Park; vo 620 metres arone 700 metres north west of Matcham's House, St. Leonards and St. IvesID 106095DESIGNATION:Scheduled MonumentIJST ENTRY NUMBER:1016095CONDITION:Generally unsatisfactory with major localised problemsTREND:ImprovingRENDIROL VULNERABILITY:Scrub/tree growthNEW ENTRY:No	PRINCIPAL VULNERABILITY:	Animal burrowing - extensive	NEW ENTRY ?:	No
DESIGNATION:Scheduled Monument, CALIST ENTRY NUMBER:1002724conDition:Generally unsatisfactory with major localised problemsTREND:DecliningPRINCIPAL VULNERABILITY:Scrub/tree growthNEW ENTRY:Noowner type:Local authorityCONTACT:Daniel Bashford 07824 103102STIE NAME:Crawford Castle (or Spetisbury Rings), SpetisburyIJST ENTRY NUMBER:1004563conDITION:Scheduled MonumentLIST ENTRY NUMBER:1004563conDITION:Generally satisfactory but with significant localised problemsIREND:DecliningRNICIPAL VULNERABILITY:Animal burrowing - extensiveNEW ENTRY:Noowner type:PrivateContact:Daniel Bashford 07824 103102stre NAME:Three bowl barrows in Avon Heath Country Park, to 200 metres anoth west of Matcham's House, St. Leonards and St. IvesStol 001760:Diale Bashford 07824 103102stre NAME:Scheduled MonumentLIST ENTRY NUMBER:1016095conDITION:Scheduled MonumentLIST ENTRY NUMBER:1016095stre NAME:Scheduled MonumentLIST ENTRY NUMBER:1016095conDITION:Generally unsatisfactory with major localised problemsTREND:IIST ENTRY NUMBER:1016095conDITION:Generally unsatisfactory with major localised problemsTREND:IIst ENTRYNoconDITION:Generally unsatisfactory with major localised problemsTREND:NoNEW ENTRY:No	OWNER TYPE:	Private	CONTACT:	Daniel Bashford 07824 103102
CONDITION:Generally unsatisfactory with major localised problemsTREND:DecliningRINCIPAL VULNERABILITY:Scrub / tree growthNEW ENTRY?:NoOWNER TYPE:Local authorityCONTACT:Daniel Bashford 07824 103102SITE NAME:Crawford Castle (or Spetisbury Rings), SpetisburyIUST ENTRY NUMBER:1004563DESIGNATION:Scheduled MonumentLIST ENTRY NUMBER:1004563CONDITION:Generally satisfactory but with significant localised problemsTREND:DecliningRINCIPAL VULNERABILITY:Animal burrowing - extensiveNEW ENTRY?:NoOWNER TYPE:PrivateCONTACT:Daniel Bashford 07824 103102STE NAME:Three bowl barrows in Avon Heath Country Park, VerseVerse ENTRY NUMBER:Io16095DESIGNATION:Scheduled MonumentUST ENTRY NUMBER:1016095CONDITION:Generally unsatisfactory with major localised problemsTREND:InprovingDESIGNATION:Scheduled MonumentUST ENTRY NUMBER:1016095CONDITION:Generally unsatisfactory with major localised problemsTREND:ImprovingCONDITION:Scheduled MonumentNEW ENTRY:NoCONDITION:Scheduled MonumentNEW ENTRY:ImprovingCONDITION:Scheduled MonumentNEW ENTRY:NoCONDITION:Scheduled MonumentNEW ENTRY:NoCONDITION:Scheduled MonumentNEW ENTRY:NoCONDITION:Scheduled MonumentNEW ENTRY:No <tr <td="">CONDIT</tr>	SITE NAME:	Castle Hill, Shaftesbury		
PRINCIPAL VULNERABILITY:Scrub/tree growthNew ENTRY:NoOWNER TYPE:Local authorityCONTACT:Daniel Bashford 07824 103 102SITE NAME:Crawford Castle (or Spetisbury Rings), SpetisburyLost ENTRY NUMBER:1004563DESIGNATION:Scheduled MonumentLIST ENTRY NUMBER:1004563ConDITION:Generally satisfactory but with significant localised problemsTREND:DecliningPRINCIPAL VULNERABILITY:Animal burrowing - extensiveNEW ENTRY:NoOWNER TYPE:PrivateCONTACT:Daniel Bashford 07824 103 102SITE NAME:Three bowl barrows in Avon Heath Country ParkNoSITE NAME:Scheduled MonumentLIST ENTRY NUMBER:1016095DESIGNATION:Scheduled MonumentLIST ENTRY NUMBER:1016095CONDITION:Generally unsatisfactory with major localised problemsTREND:ImprovingDESIGNATION:Scheduled MonumentLIST ENTRY NUMBER:1016095CONDITION:Generally unsatisfactory with major localised problemsTREND:ImprovingCONDITION:Scrub/tree growthNEW ENTRY:No	DESIGNATION:	Scheduled Monument, CA	LIST ENTRY NUMBER:	1002724
OWNER TYPE:Local authorityCONTACT:Daniel Bashford 07824 103102SITE NAME:Crawford Castle (or Spetisbury Rings), SpetisburyINTE FNTRY NUMBER:1004563DESIGNATION:Scheduled MonumentINTE FNTRY NUMBER:1004563CONDITION:Generally satisfactory but with significant localised problemsTREND:DecliningPRINCIPAL VULNERABILITY:Animal burrowing - extensiveNew ENTRY?NoOWNER TYPE:PrivateCONTACT:Daniel Bashford 07824 103102SITE NAME:Three bowl barrows in Avon Heath Country Park. Matcham's House, St. Leonards and St. IvesScheduled MonumentINTE NUMBER:DESIGNATION:Scheduled MonumentINST ENTRY NUMBER:1016095CONDITION:Generally unsatisfactory with major localised problemsINE ENTRY NUMBER:InprovingCONDITION:Scheduled MonumentINTE NUMBER:NoCONDITION:Scheduled MonumentINTE NUMBER:InformosingCONDITION:Scheduled MonumentINST ENTRY NUMBER:InformosingCONDITION:Scheduled Monumen	CONDITION:		TREND:	Declining
SITE NAME:Crawford Castle (or Spetisbury Rings), SpetisburyDESIGNATION:Scheduled MonumentUST ENTRY NUMBER:1004563CONDITION:Generally satisfactory but with significant localised problemsTREND:DecliningPRINCIPAL VULNERABILITY:Animal burrowing - extensiveNEW ENTRY?:NoOWNER TYPE:PrivateCONTACT:Daniel Bashford 07824 103102SITE NAME:Three bowl barrows in Avon Heath Country Park, verses and one 700 metres north west of Matcham's House, St. Leonards and St. IvesUST ENTRY NUMBER:1016095SITE NAME:Scheduled MonumentUST ENTRY NUMBER:1016095ImprovingCONDITION:Generally unsatisfactory with major localised problemsTREND:ImprovingRINCIPAL VULNERABILITY:Scrub/tree growthNEW ENTRY?:No	PRINCIPAL VULNERABILITY:	Scrub/tree growth	NEW ENTRY ?:	No
DESIGNATION:Scheduled MonumentLIST ENTRY NUMBER:1004563CONDITION:Generally satisfactory but with significant localised problemsTREND:DecliningPRINCIPAL VULNERABILITY:Animal burrowing - extensiveNEW ENTRY?:NoOWNER TYPE:PrivateCONTACT:Daniel Bashford 07824 103102SITE NAME:Three bowl barrows in Avon Heath Country Park, two 620 metres and one 700 metres north west of Matcham's House, St. Leonards and St. IvesIST ENTRY NUMBER:1016095DESIGNATION:Scheduled MonumentLIST ENTRY NUMBER:1016095CONDITION:Generally unsatisfactory with major localised problemsTREND:ImprovingPRINCIPAL VULNERABILITY:Scrub/tree growthNEW ENTRY?:No	OWNER TYPE:	Local authority	CONTACT:	Daniel Bashford 07824 103102
CONDITION:Generally satisfactory but with significant localised problemsTREND:DecliningPRINCIPAL VULNERABILITY:Animal burrowing - extensive PrivateNEW ENTRY:NoOWNER TYPE:PrivateCONTACT:Daniel Bashford 07824 103102sitte NAME:Three bowl barrows in Avon Heath Country Park, Vee Matcham's House, St. Leonards and St. IveeSte NTRY NUMBER:OI 6095DESIGNATION:Scheduled MonumentIst ENTRY NUMBER:Iol 6095condition:Generally unsatisfactory with major localised problemsTREND:NoPRINCIPAL VULNERABILITY:Scub/tree growthNEW ENTRY:No	SITE NAME:	Crawford Castle (or Spetisbury Rings), Spetisbury		
PRINCIPAL VULNERABILITY:Animal burrowing - extensiveNEW ENTRY?:NoOWNER TYPE:PrivateCONTACT:Daniel Bashford 07824 103102SITE NAME:Three bowl barrows in Avon Heath Country Park, two 620 metres and one 700 metres north west of Matcham's House, St. Leonards and St. IvesIIST ENTRY NUMBER:1016095DESIGNATION:Scheduled MonumentLIST ENTRY NUMBER:1016095CONDITION:Generally unsatisfactory with major localised problemsTREND:ImprovingPRINCIPAL VULNERABILITY:Scrub/tree growthNEW ENTRY?:No	DESIGNATION:	Scheduled Monument	LIST ENTRY NUMBER:	1004563
OWNER TYPE:PrivateCONTACT:Daniel Bashford 07824 103102SITE NAME:Three bowl barrows in Avon Heath Country Park, two 620 metres and 700 metres north west of Matcham's House, St. Leonards and St. Ivesone 700 metres north west ofDESIGNATION:Scheduled MonumentLIST ENTRY NUMBER:1016095CONDITION:Generally unsatisfactory with major localised problemsTREND:ImprovingPRINCIPAL VULNERABILITY:Scrub/tree growthNEW ENTRY?No	CONDITION:		TREND:	Declining
SITE NAME:       Three bowl barrows in Avon Heath Country Park, two 620 metres and one 700 metres north west of Matcham's House, St. Leonards and St. Ives         DESIGNATION:       Scheduled Monument       LIST ENTRY NUMBER:       1016095         CONDITION:       Generally unsatisfactory with major localised problems       TREND:       Improving         PRINCIPAL VULNERABILITY:       Scrub/tree growth       NEW ENTRY?:       No	PRINCIPAL VULNERABILITY:	Animal burrowing - extensive	NEW ENTRY?:	No
Matcham's House, St. Leonards and St. Ives         DESIGNATION:       Scheduled Monument       LIST ENTRY NUMBER:       1016095         CONDITION:       Generally unsatisfactory with major localised problems       TREND:       Improving         PRINCIPAL VULNERABILITY:       Scrub/tree growth       NEW ENTRY?:       No	OWNER TYPE:	Private	CONTACT:	Daniel Bashford 07824 103102
DESIGNATION:     Scheduled Monument     LIST ENTRY NUMBER:     1016095       CONDITION:     Generally unsatisfactory with major localised problems     TREND:     Improving       PRINCIPAL VULNERABILITY:     Scrub/tree growth     NEW ENTRY?:     No	SITE NAME:		, two 620 metres ar	nd one 700 metres north west of
problems     new entry?:     No	DESIGNATION:		LIST ENTRY NUMBER:	1016095
PRINCIPAL VULNERABILITY: Scrub/tree growth NEW ENTRY?: No	CONDITION:		TREND:	Improving
	PRINCIPAL VULNERABILITY:		NEW ENTRY?:	No
	OWNER TYPE:		CONTACT:	

#### PRIORITY CATEGORIES

#### Immediate risk of further rapid deterioration or loss of fabric; no А

- B Immediate risk of further rapid deterioration or loss of fabric; solution agreed.
   C Slow decay; no solution agreed.

 D Slow decay; solution agreed but F not yet implemented.
 E Under repair or in fair to good repair, but no user identified; or under threat of vacancy with no obvious new user (applicable only to buildings capable of beneficial use) use).

Repair scheme in progress and (where applicable) end use or user identified; or functionally redundant buildings with new use agreed but not yet implemented.

NOTE Last year's priority category is shown in brackets (otherwise, New Entry is noted).

- CA Conservation Area LB Listed Building LPA Local Planning Authon NP National Park RPG Registered Park and 0 SM Scheduled Monumen UA Unitary Authority WHS World Heritage Site Conservation Area Listed Building Local Planning Authority National Park Registered Park and Garden Scheduled Monument

HERITAGE AT RISK 2022 / SOU	JIH WESI / DORSET (UA)		
SITE NAME:	Bell barrow 70 metres west of Fidler's Green, Stin	sford	
DESIGNATION:	Scheduled Monument	LIST ENTRY NUMBER:	1017262
CONDITION:	Generally unsatisfactory with major localised problems	TREND:	Declining
PRINCIPAL VULNERABILITY:	Animal burrowing - extensive	NEW ENTRY?:	No
OWNER TYPE:	Commercial company	CONTACT:	Daniel Bashford 07824 103102
SITE NAME:	Round barrow north east of Hog Hill Barn, Stratto	'n	
DESIGNATION:	Scheduled Monument	LIST ENTRY NUMBER:	1003237
CONDITION:	Generally unsatisfactory with major localised problems	TREND:	Declining
PRINCIPAL VULNERABILITY:	Dumping	NEW ENTRY?:	No
OWNER TYPE:	Private	CONTACT:	Daniel Bashford 07824 103102
SITE NAME:	Round barrow north west of Jackman's Cross, Stra	itton	
DESIGNATION:	Scheduled Monument	LIST ENTRY NUMBER:	1002470
CONDITION:	Extensive significant problems	TREND:	Declining
PRINCIPAL VULNERABILITY:	Arable ploughing	NEW ENTRY?:	No
OWNER TYPE:	Private	CONTACT:	Daniel Bashford 07824 103102
SITE NAME:	Round barrow on Stratton Down, Stratton		
DESIGNATION:	Scheduled Monument	LIST ENTRY NUMBER:	1002871
CONDITION:	Generally satisfactory but with significant localised problems	TREND:	Unknown
PRINCIPAL VULNERABILITY:	Scrub/tree growth	NEW ENTRY?:	No
OWNER TYPE:	Private	CONTACT:	Daniel Bashford 07824 103102
SITE NAME:	Bowl barrow on Eype Down 275 metres east of Fr	ogmore Farm, Sym	ondsbury
DESIGNATION:	Scheduled Monument	LIST ENTRY NUMBER:	1016100
CONDITION:	Generally unsatisfactory with major localised problems	TREND:	Declining
PRINCIPAL VULNERABILITY:	Plant growth	NEW ENTRY?:	No
OWNER TYPE:	Private	CONTACT:	Daniel Bashford 07824 103102
SITE NAME:	Slight univallate hillfort 850 metres north east of B	usseys Stool Farm,	Tarrant Gunville
DESIGNATION:	Scheduled Monument	LIST ENTRY NUMBER:	1020611
CONDITION:	Generally satisfactory but with significant localised problems	TREND:	Declining
PRINCIPAL VULNERABILITY:	Animal burrowing - moderate	NEW ENTRY?:	No
OWNER TYPE:	Private	CONTACT:	Daniel Bashford 07824 103102
SITE NAME:	Bowl barrow 200 metres south east of Pimperne L	ong Barrow, Tarra.	nt Hinton
DESIGNATION:	Scheduled Monument	LIST ENTRY NUMBER:	1013794
CONDITION:	Generally unsatisfactory with major localised problems	TREND:	Declining
PRINCIPAL VULNERABILITY:	Arable clipping	NEW ENTRY?:	No
OWNER TYPE:	Private	CONTACT:	Daniel Bashford 07824 103102

#### PRIORITY CATEGORIES

#### Immediate risk of further rapid deterioration or loss of fabric; no А

- Immediate risk of further rapid deterioration or loss of fabric; solution agreed but not yet В
- implemented. C Slow decay; no solution agreed.

 D Slow decay; solution agreed but F not yet implemented.
 E Under repair or in fair to good repair, but no user identified; or under threat of vacancy with no obvious new user (applicable only to buildings capable of beneficial use) use).

Repair scheme in progress and (where applicable) end use or user identified; or functionally redundant buildings with new use agreed but not yet implemented.

NOTE Last year's priority category is shown in brackets (otherwise, New Entry is noted).

- CA Conservation Area LB Listed Building LPA Local Planning Authon NP National Park RPG Registered Park and 0 SM Scheduled Monumen UA Unitary Authority WHS World Heritage Site Conservation Area Listed Building Local Planning Authority National Park Registered Park and Garden Scheduled Monument

Prehistoric habitation site between north and south Hinton Downs, Tarrant Hinton		
Scheduled Monument	LIST ENTRY NUMBER:	1003235
Extensive significant problems	TREND:	Declining
Arable ploughing	NEW ENTRY?:	No
Private	CONTACT:	Daniel Bashford 07824 103102
Roman villa on Little Barton Hill, Tarrant Hinton	/ Tarrant Gunville	
Scheduled Monument	LIST ENTRY NUMBER:	1002424
Extensive significant problems	TREND:	Declining
Arable ploughing	NEW ENTRY?:	No
Private	CONTACT:	Daniel Bashford 07824 103102
Bowl barrow 350 metres south west of Buzbury	Rings, Tarrant Keyne	eston
Scheduled Monument	LIST ENTRY NUMBER:	1013789
Extensive significant problems	TREND:	Declining
Arable ploughing	NEW ENTRY?:	No
Private	CONTACT:	Daniel Bashford 07824 103102
Bowl barrow 850 metres ESE of Hill Farm, Tarra	ant Keyneston	
Scheduled Monument	LIST ENTRY NUMBER:	1015182
Generally unsatisfactory with major localised problems	TREND:	Declining
Animal burrowing - extensive	NEW ENTRY?:	No
Private	CONTACT:	Daniel Bashford 07824 103102
Buzbury Rings, Tarrant Keyneston / Tarrant Raw	vston / Langton Long	Blandford
Scheduled Monument	LIST ENTRY NUMBER:	1002718
Extensive significant problems	TREND:	Declining
Arable clipping	NEW ENTRY?:	No
Mixed, multiple owners	CONTACT:	Daniel Bashford 07824 103102
Bowl barrow 600 metres south of Plantation Far	m, Tarrant Launcesto	on
Scheduled Monument	LIST ENTRY NUMBER:	1015190
Generally unsatisfactory with major localised problems	TREND:	Declining
Arable clipping	NEW ENTRY?:	No
Private	CONTACT:	Daniel Bashford 07824 103102
Bowl barrow on The Cliff 680 metres east of Lu	ton Farm, Tarrant Ra	wston
Scheduled Monument	LIST ENTRY NUMBER:	1015187
Extensive significant problems	TREND:	Declining
Arable ploughing	NEW ENTRY?:	No
Commercial company	CONTACT:	Daniel Bashford 07824 103102
Bowl barrow on The Cliff 680 metres NNW of	Smith's Cottages, Tar	rant Rawston
Scheduled Monument	LIST ENTRY NUMBER:	1015186
Extensive significant problems	TREND:	Declining
	<ul> <li>Scheduled Monument</li> <li>Extensive significant problems</li> <li>Arable ploughing</li> <li>Private</li> <li>Roman villa on Little Barton Hill, Tarrant Hintor</li> <li>Scheduled Monument</li> <li>Extensive significant problems</li> <li>Arable ploughing</li> <li>Private</li> <li>Bowl barrow 350 metres south west of Buzbury</li> <li>Scheduled Monument</li> <li>Extensive significant problems</li> <li>Arable ploughing</li> <li>Private</li> <li>Bowl barrow 850 metres ESE of Hill Farm, Tarrat</li> <li>Scheduled Monument</li> <li>Generally unsatisfactory with major localised problems</li> <li>Animal burrowing - extensive</li> <li>Private</li> <li>Buzbury Rings, Tarrant Keyneston / Tarrant Raw</li> <li>Scheduled Monument</li> <li>Extensive significant problems</li> <li>Arable clipping</li> <li>Mixed, multiple owners</li> <li>Bowl barrow 600 metres south of Plantation Far</li> <li>Scheduled Monument</li> <li>Generally unsatisfactory with major localised problems</li> <li>Arable clipping</li> <li>Mixed, multiple owners</li> <li>Bowl barrow 600 metres south of Plantation Far</li> <li>Scheduled Monument</li> <li>Generally unsatisfactory with major localised problems</li> <li>Arable clipping</li> <li>Mixed, multiple owners</li> <li>Bowl barrow on The Cliff 680 metres east of Lut</li> <li>Scheduled Monument</li> <li>Extensive significant problems</li> <li>Arable clipping</li> <li>Private</li> </ul>	Scheduled MonumentLIST ENTRY NUMBER:Extensive significant problemsTREND:Arable ploughingNEW ENTRY:PrivateCONTACT:Scheduled MonumentLIST ENTRY NUMBER:Extensive significant problemsTREND:Arable ploughingNEW ENTRY:PrivateCONTACT:Bowl barrow 350 metres south west of Buzbury Rings, Tarrant KeyneScheduled MonumentLIST ENTRY NUMBER:Extensive significant problemsTREND:Arable ploughingNEW ENTRY:PrivateCONTACT:Bowl barrow 350 metres South west of Buzbury Rings, Tarrant KeyneScheduled MonumentLIST ENTRY NUMBER:Extensive significant problemsTREND:Arable ploughingNEW ENTRY:PrivateCONTACT:Bowl barrow 850 metres ESE of Hill Farm, Tarrant KeynestonScheduled MonumentLIST ENTRY NUMBER:Generally unsatisfactory with major localised problemsTREND:Animal burrowing - extensiveNEW ENTRY:PrivateCONTACT:Buzbury Rings, Tarrant Keyneston / Tarrant Rawstor / Langton LongScheduled MonumentLIST ENTRY NUMBER:Extensive significant problemsTREND:Arable clippingNEW ENTRY:Mixed, multiple ownersCONTACT:Bowl barrow 600 metres south of Plantation Farm, Tarrant LauncestorScheduled MonumentLIST ENTRY NUMBER:Generally Unsatisfactory with major localised problemsTREND:Arable clippingNEW ENTRY:PrivateCONTACT:

#### PRIORITY CATEGORIES

Immediate risk of further rapid deterioration or loss of fabric; no А

B Immediate risk of further rapid deterioration or loss of fabric; solution agreed.
 C Slow decay; no solution agreed.

 D Slow decay; solution agreed but F not yet implemented.
 E Under repair or in fair to good repair, but no user identified; or under threat of vacancy with no obvious new user (applicable only to buildings capable of beneficial use) use).

Repair scheme in progress and (where applicable) end use or user identified; or functionally redundant buildings with new use agreed but not yet implemented.

NOTE Last year's priority category is shown in brackets (otherwise, New Entry is noted).

- CA Conservation Area LB Listed Building LPA Local Planning Authon NP National Park RPG Registered Park and 0 SM Scheduled Monumen UA Unitary Authority WHS World Heritage Site
  - Conservation Area Listed Building Local Planning Authority National Park Registered Park and Garden Scheduled Monument

SITE NAME:	Long barrow and two bowl barrows 140 metres n	orth west of Dorm	y House, Tarrant Rawston
DESIGNATION:	Scheduled Monument	LIST ENTRY NUMBER:	1014572
CONDITION:	Generally unsatisfactory with major localised problems	TREND:	Declining
PRINCIPAL VULNERABILITY:	Scrub/tree growth	NEW ENTRY?:	No
OWNER TYPE:	Commercial company	CONTACT:	Daniel Bashford 07824 103102
SITE NAME:	Roman enclosure on Keyneston Down, Tarrant Ra	awston	
DESIGNATION:	Scheduled Monument	LIST ENTRY NUMBER:	1002373
CONDITION:	Extensive significant problems	TREND:	Declining
PRINCIPAL VULNERABILITY:	Arable ploughing	NEW ENTRY?:	No
OWNER TYPE:	Commercial company	CONTACT:	Daniel Bashford 07824 103102
SITE NAME:	Holditch Court Tower, Thorncombe		
DESIGNATION:	Scheduled Monument, LB grade I	LIST ENTRY NUMBER:	1002835
CONDITION:	Generally unsatisfactory with major localised problems	TREND:	Declining
PRINCIPAL VULNERABILITY:	Plant growth	NEW ENTRY?:	No
OWNER TYPE:	Private	CONTACT:	Sarah Ball 0117 975 0666
SITE NAME:	Four bowl barrows 710 metres north, 750 metres north west and 950 metres north west of Clyffe Hous Tolpuddle		
DESIGNATION:	Scheduled Monument	LIST ENTRY NUMBER:	1016378
CONDITION:	Extensive significant problems	TREND:	Declining
PRINCIPAL VULNERABILITY:	Arable ploughing	NEW ENTRY?:	No
OWNER TYPE:	Private	CONTACT:	Daniel Bashford 07824 103102
SITE NAME:	High Cank, a hengi-form monument 520 metres no	orth of Up Cerne M	lanor House, Up Cerne
DESIGNATION:	Scheduled Monument	LIST ENTRY NUMBER:	1018413
CONDITION:	Generally unsatisfactory with major localised problems	TREND:	Declining
PRINCIPAL VULNERABILITY:	Arable ploughing	NEW ENTRY?:	No
OWNER TYPE:	Private	CONTACT:	Daniel Bashford 07824 103102
SITE NAME:	Stephen's Castle, a bowl barrow 720 metres east c	of Eastworth Farm, '	Verwood
DESIGNATION:	Scheduled Monument	LIST ENTRY NUMBER:	1021148
CONDITION:	Generally satisfactory but with significant localised problems	TREND:	Improving
PRINCIPAL VULNERABILITY:	Scrub/tree growth	NEW ENTRY?:	No
OWNER TYPE:	Local authority	CONTACT:	Daniel Bashford 07824 103102
SITE NAME:	Decoy pond and associated overnight shelter on D	ecoy Heath, Warel	ham St. Martin
DESIGNATION:	Scheduled Monument	LIST ENTRY NUMBER:	1016916
CONDITION:	Generally unsatisfactory with major localised problems	TREND:	Declining
PRINCIPAL VULNERABILITY:	Scrub/tree growth	NEW ENTRY?:	No
OWNER TYPE:	Mixed, multiple owners	CONTACT:	Daniel Bashford 07824 103102

#### PRIORITY CATEGORIES

#### Immediate risk of further rapid deterioration or loss of fabric; no А

- B Immediate risk of further rapid deterioration or loss of fabric; solution agreed.
   C Slow decay; no solution agreed.

 D Slow decay; solution agreed but F not yet implemented.
 E Under repair or in fair to good repair, but no user identified; or under threat of vacancy with no obvious new user (applicable only to buildings capable of beneficial use) use).

Repair scheme in progress and (where applicable) end use or user identified; or functionally redundant buildings with new use agreed but not yet implemented.

NOTE Last year's priority category is shown in brackets (otherwise, New Entry is noted).

- CA Conservation Area LB Listed Building LPA Local Planning Authon NP National Park RPG Registered Park and 0 SM Scheduled Monumen UA Unitary Authority WHS World Heritage Site
  - Conservation Area Listed Building Local Planning Authority National Park Registered Park and Garden Scheduled Monument

SITE NAME:	Light Anti-aircraft battery on Holton Heath, 210 metres west of Sandford House, Wareham St. Martin			
DESIGNATION:	Scheduled Monument	LIST ENTRY NUMBER:	1019153	
CONDITION:	Extensive significant problems	TREND:	Declining	
PRINCIPAL VULNERABILITY:	Collapse	NEW ENTRY?:	No	
OWNER TYPE:	Private	CONTACT:	Daniel Bashford 07824 103102	
SITE NAME:	Light Anti-aircraft battery on Holton Heath, 650 n	netres south east of	Sandford House, Wareham St. Mart	
DESIGNATION:	Scheduled Monument	LIST ENTRY NUMBER:	1019152	
CONDITION:	Generally unsatisfactory with major localised problems	TREND:	Declining	
PRINCIPAL VULNERABILITY:	Deterioration - in need of management	NEW ENTRY?:	No	
OWNER TYPE:	Commercial company	CONTACT:	Daniel Bashford 07824 103102	
ITE NAME:	Royal Naval Cordite Factory at Holton Heath, Wa	areham St. Martin		
DESIGNATION:	Scheduled Monument, LB grade II	LIST ENTRY NUMBER:	1019151	
CONDITION:	Generally unsatisfactory with major localised problems	TREND:	Declining	
PRINCIPAL VULNERABILITY:	Scrub/tree growth	NEW ENTRY?:	No	
OWNER TYPE:	Mixed, multiple owners	CONTACT:	Daniel Bashford 07824 103102	
ITE NAME:	Four bowl barrows 150 metres north east of Seve	en Barrows Farm, W	/areham Town	
DESIGNATION:	Scheduled Monument	LIST ENTRY NUMBER:	1015373	
CONDITION:	Generally satisfactory but with significant localised problems	TREND:	Declining	
PRINCIPAL VULNERABILITY:	Stock erosion - extensive	NEW ENTRY?:	No	
OWNER TYPE:	Private	CONTACT:	Daniel Bashford 07824 103102	
SITE NAME:	Two Gates (remains of chambered long barrow),	West Compton		
DESIGNATION:	Scheduled Monument	LIST ENTRY NUMBER:	1002685	
CONDITION:	Extensive significant problems	TREND:	Declining	
PRINCIPAL VULNERABILITY:	Arable ploughing	NEW ENTRY?:	Yes	
OWNER TYPE:	Private	CONTACT:	Daniel Bashford 07824 103102	
SITE NAME:	Bindon Hill camp, West Lulworth			
DESIGNATION:	Scheduled Monument, part in CA, WHS	LIST ENTRY NUMBER:	1002705	
CONDITION:	Generally unsatisfactory with major localised problems	TREND:	Declining	
PRINCIPAL VULNERABILITY:	Coastal erosion	NEW ENTRY?:	No	
OWNER TYPE:	Private	CONTACT:	Daniel Bashford 07824 103102	
ITE NAME:	Parley Barrow, a bowl barrow on the corner of El	lesfield Drive and D	ruid's Close, West Parley	
DESIGNATION:	Scheduled Monument	LIST ENTRY NUMBER:	1015792	
CONDITION:	Generally unsatisfactory with major localised problems	TREND:	Declining	
PRINCIPAL VULNERABILITY:	Animal burrowing - extensive	NEW ENTRY?:	No	
OWNER TYPE:	Private, multiple owners	CONTACT:	Daniel Bashford 07824 103102	

# PRIORITY CATEGORIES

#### Immediate risk of further rapid deterioration or loss of fabric; no А

- B Immediate risk of further rapid deterioration or loss of fabric; solution agreed.
   C Slow decay; no solution agreed.

 D Slow decay; solution agreed but F not yet implemented.
 E Under repair or in fair to good repair, but no user identified; or under threat of vacancy with no obvious new user (applicable only to buildings capable of beneficial use) use).

Repair scheme in progress and (where applicable) end use or user identified; or functionally redundant buildings with new use agreed but not yet implemented.

NOTE Last year's priority category is shown in brackets (otherwise, New Entry is noted).

- CA Conservation Area LB Listed Building LPA Local Planning Authon NP National Park RPG Registered Park and 0 SM Scheduled Monumen UA Unitary Authority WHS World Heritage Site
  - Conservation Area Listed Building Local Planning Authority National Park Registered Park and Garden Scheduled Monument

SITE NAME:	Enclosure on Mount Pleasant Hill, West Stafford /	Dorchester	
DESIGNATION:	Scheduled Monument	LIST ENTRY NUMBER:	1002463
CONDITION:	Extensive significant problems	TREND:	Declining
PRINCIPAL VULNERABILITY:	Arable ploughing	NEW ENTRY?:	No
OWNER TYPE:	Private	CONTACT:	Daniel Bashford 07824 103102
ITE NAME:	Three bowl barrows 530 metres and 350 metres	north east of White	combe Barn, Whitcombe
DESIGNATION:	Scheduled Monument	LIST ENTRY NUMBER:	1019413
CONDITION:	Extensive significant problems	TREND:	Declining
PRINCIPAL VULNERABILITY:	Arable ploughing	NEW ENTRY?:	No
OWNER TYPE:	Private	CONTACT:	Daniel Bashford 07824 103102
SITE NAME:	Oval barrow and three bowl barrows 250 metres Broadmayne	and 330 metres so	uth of Whitcombe Barn, Whitcombe
DESIGNATION:	Scheduled Monument	LIST ENTRY NUMBER:	1019414
CONDITION:	Extensive significant problems	TREND:	Declining
PRINCIPAL VULNERABILITY:	Arable ploughing	NEW ENTRY?:	No
OWNER TYPE:	Private	CONTACT:	Daniel Bashford 07824 103102
ITE NAME:	Section of Roman road 150 metres south of Park	Farm Cottages, Wii	mborne Minster
DESIGNATION:	Scheduled Monument	LIST ENTRY NUMBER:	1018028
CONDITION:	Extensive significant problems	TREND:	Unknown
PRINCIPAL VULNERABILITY:	Arable ploughing	NEW ENTRY?:	No
DWNER TYPE:	Private	CONTACT:	Daniel Bashford 07824 103102
ITE NAME:	Barrows in Salisbury Plantation, Wimborne St. Gil	es	
DESIGNATION:	Scheduled Monument	LIST ENTRY NUMBER:	1002817
CONDITION:	Generally unsatisfactory with major localised problems	TREND:	Declining
PRINCIPAL VULNERABILITY:	Arable clipping	NEW ENTRY ?:	No
OWNER TYPE:	Private	CONTACT:	Daniel Bashford 07824 103102
SITE NAME:	Barrows near Water Lake, Wimborne St. Giles		
DESIGNATION:	Scheduled Monument	LIST ENTRY NUMBER:	1002795
CONDITION:	Unknown	TREND:	Declining
PRINCIPAL VULNERABILITY:	Forestry	NEW ENTRY?:	No
OWNER TYPE:	Private	CONTACT:	Daniel Bashford 07824 103102
ITE NAME:	Part of Dorset Cursus, Wimborne St. Giles		
DESIGNATION:	Scheduled Monument	LIST ENTRY NUMBER:	1003222
CONDITION:	Extensive significant problems	TREND:	Declining
PRINCIPAL VULNERABILITY:	Arable ploughing	NEW ENTRY?:	No
OWNER TYPE:	Private	CONTACT:	Daniel Bashford 07824 103102
ITE NAME:	Barrows in and near St Giles Park, Wimborne St.	Giles / Edmondshan	n
DESIGNATION:	Scheduled Monument, RPG grade II*	LIST ENTRY NUMBER:	1002782
CONDITION:	Generally satisfactory but with significant localised problems	TREND:	Declining
PRINCIPAL VULNERABILITY:	Animal burrowing - extensive	NEW ENTRY ?:	No
OWNER TYPE:	Private	CONTACT:	Daniel Bashford 07824 103102
RIORITY CATEGORIES           Immediate risk of further rapideterioration or loss of fabric; solution agreed.           Immediate risk of further rapideterioration or loss of fabric; solution agreed but not yet.	; no not yet implemented. (where applicable) end use E Under repair or in fair to good d repair, but no user identified; or redundant buildings with n	e or Last year's pri ally shown in brac new use New Entry is	ABBREVIATIONS CA Conservation Area iority category is LB Listed Building kets (otherwise, LPA Local Planning Authorit noted). NP National Park RPG Registered Park and Ga

deterioration or loss of fabric; solution agreed but not yet implemented.
 C Slow decay; no solution agreed.

repair, but no user identified; or under threat of vacancy with no obvious new user (applicable only to buildings capable of beneficial use).

- RPG
   Registered Park and Garden

   SM
   Scheduled Monument

   UA
   Unitary Authority

   WHS
   World Heritage Site

SITE NAME:	Barrows in and near The Drive Plantation, Wimbo	rne St. Giles / Guss	age All Saints
DESIGNATION:	Scheduled Monument, RPG grade II*	LIST ENTRY NUMBER:	1002788
CONDITION:	Extensive significant problems	TREND:	Declining
PRINCIPAL VULNERABILITY:	Arable ploughing	NEW ENTRY?:	No
OWNER TYPE:	Private	CONTACT:	Daniel Bashford 07824 103102
SITE NAME:	Drove Hill round barrows, Winfrith Newburgh		
DESIGNATION:	Scheduled Monument	LIST ENTRY NUMBER:	1002765
CONDITION:	Generally unsatisfactory with major localised problems	TREND:	Declining
PRINCIPAL VULNERABILITY:	Animal burrowing - extensive	NEW ENTRY?:	No
DWNER TYPE:	Mixed, multiple owners	CONTACT:	Daniel Bashford 07824 103102
ITE NAME:	Two round barrows north of Came Farm, Winterl	oorne Came	
DESIGNATION:	Scheduled Monument	LIST ENTRY NUMBER:	1002828
CONDITION:	Extensive significant problems	TREND:	Declining
PRINCIPAL VULNERABILITY:	Arable ploughing	NEW ENTRY?:	No
OWNER TYPE:	Private	CONTACT:	Daniel Bashford 07824 103102
SITE NAME:	Bowl barrow 150 metres north east of Dunbury, V	Vinterborne Hough	nton
DESIGNATION:	Scheduled Monument	LIST ENTRY NUMBER:	1014758
CONDITION:	Generally unsatisfactory with major localised problems	TREND:	Declining
PRINCIPAL VULNERABILITY:	Scrub/tree growth	NEW ENTRY ?:	No
OWNER TYPE:	Private	CONTACT:	Daniel Bashford 07824 103102
SITE NAME:	Bowl barrow 500 metres south of West Down Ba	rn, Winterborne K	ingston
DESIGNATION:	Scheduled Monument	LIST ENTRY NUMBER:	1020986
CONDITION:	Generally satisfactory but with significant localised problems	TREND:	Declining
PRINCIPAL VULNERABILITY:	Arable ploughing	NEW ENTRY?:	No
DWNER TYPE:	Private	CONTACT:	Daniel Bashford 07824 103102
ITE NAME:	Bowl barrow 550 metres north of North Down Ba	arn, Winterborne K	Kingston
DESIGNATION:	Scheduled Monument	LIST ENTRY NUMBER:	1014852
CONDITION:	Extensive significant problems	TREND:	Declining
PRINCIPAL VULNERABILITY:	Arable ploughing	NEW ENTRY?:	No
OWNER TYPE:	Private	CONTACT:	Daniel Bashford 07824 103102
SITE NAME:	Bowl barrow 560 metres NNE of North Down Ba	rn, Winterborne K	ingston
DESIGNATION:	Scheduled Monument	LIST ENTRY NUMBER:	1014853
CONDITION:	Extensive significant problems	TREND:	Declining
PRINCIPAL VULNERABILITY:	Arable ploughing	NEW ENTRY?:	No
OWNER TYPE:	Private	CONTACT:	Daniel Bashford 07824 103102
SITE NAME:	Round barrow cemetery immediately south east o	f Maiden Castle, W	interborne Monkton
DESIGNATION:	Scheduled Monument	LIST ENTRY NUMBER:	1015778
CONDITION:	Extensive significant problems	TREND:	Declining
PRINCIPAL VULNERABILITY:	Arable ploughing	NEW ENTRY?:	No
OWNER TYPE:	Private, multiple owners	CONTACT:	Daniel Bashford 07824 103102

#### PRIORITY CATEGORIES

Immediate risk of further rapid deterioration or loss of fabric; no А

B Immediate risk of further rapid deterioration or loss of fabric; solution agreed.
 C Slow decay; no solution agreed.

D Slow decay; solution agreed but F not yet implemented.
 E Under repair or in fair to good repair, but no user lidentified; or under threat of vacancy with no obvious new user (applicable only to buildings capable of beneficial use)

use).

Repair scheme in progress and (where applicable) end use or user identified; or functionally redundant buildings with new use agreed but not yet implemented.

NOTE Last year's priority category is shown in brackets (otherwise, New Entry is noted).

- CA Conservation Area LB Listed Building LPA Local Planning Authon NP National Park RPG Registered Park and 0 SM Scheduled Monumen UA Unitary Authority WHS World Heritage Site

  - Conservation Area Listed Building Local Planning Authority National Park Registered Park and Garden Scheduled Monument

SITE NAME:	Settlement remains north of Maiden Castle, Wir	terborne Monkton /	Dorchester
DESIGNATION:	Scheduled Monument	LIST ENTRY NUMBER:	1002409
CONDITION:	Generally unsatisfactory with major localised problems	TREND:	Declining
PRINCIPAL VULNERABILITY:	Arable ploughing	NEW ENTRY ?:	No
OWNER TYPE:	Crown	CONTACT:	Daniel Bashford 07824 103102
SITE NAME:	Group of barrows south of Goldsmith's Plantation	on, Winterborne St. N	lartin
DESIGNATION:	Scheduled Monument	LIST ENTRY NUMBER:	1002810
CONDITION:	Extensive significant problems	TREND:	Declining
PRINCIPAL VULNERABILITY:	Arable ploughing	NEW ENTRY?:	No
OWNER TYPE:	Mixed, multiple owners	CONTACT:	Daniel Bashford 07824 103102
SITE NAME:	Group of round barrows near Eweleaze Barn, W	/interborne St. Martir	1
DESIGNATION:	Scheduled Monument	LIST ENTRY NUMBER:	1002756
CONDITION:	Extensive significant problems	TREND:	Declining
PRINCIPAL VULNERABILITY:	Animal burrowing - extensive	NEW ENTRY ?:	No
OWNER TYPE:	Mixed, multiple owners	CONTACT:	Daniel Bashford 07824 103102
SITE NAME:	Group of round barrows on and to east of Grea	t Hill, Winterborne S	t. Martin
DESIGNATION:	Scheduled Monument	LIST ENTRY NUMBER:	1004564
CONDITION:	Generally unsatisfactory with major localised problems	TREND:	Declining
PRINCIPAL VULNERABILITY:	Animal burrowing - extensive	NEW ENTRY?:	No
OWNER TYPE:	Commercial company, multiple owners	CONTACT:	Daniel Bashford 07824 103102
SITE NAME:	Round barrow north of Ridgeway, Winterborne	St. Martin	
DESIGNATION:	Scheduled Monument	LIST ENTRY NUMBER:	1002759
CONDITION:	Extensive significant problems	TREND:	Declining
PRINCIPAL VULNERABILITY:	Arable ploughing	NEW ENTRY ?:	No
OWNER TYPE:	Crown	CONTACT:	Daniel Bashford 07824 103102
SITE NAME:	Round barrows on Four Barrow Hill, Winterbor	ne St. Martin	
DESIGNATION:	Scheduled Monument	LIST ENTRY NUMBER:	1002755
CONDITION:	Extensive significant problems	TREND:	Declining
PRINCIPAL VULNERABILITY:	Animal burrowing - extensive	NEW ENTRY?:	No
OWNER TYPE:	Private, multiple owners	CONTACT:	Daniel Bashford 07824 103102
SITE NAME:	Round barrows on Grove Hill, Winterborne St.	Martin	
DESIGNATION:	Scheduled Monument	LIST ENTRY NUMBER:	1002757
CONDITION:	Extensive significant problems	TREND:	Declining
PRINCIPAL VULNERABILITY:	Arable ploughing	NEW ENTRY?:	No
OWNER TYPE:	Mixed, multiple owners	CONTACT:	Daniel Bashford 07824 103102
SITE NAME:	Three barrows south of Hart Hill Plantation, Wi	nterborne St. Martin	
DESIGNATION:	Scheduled Monument	LIST ENTRY NUMBER:	1002814
CONDITION:	Extensive significant problems	TREND:	Declining
PRINCIPAL VULNERABILITY:	Arable ploughing	NEW ENTRY?:	No
OWNER TYPE:	Private	CONTACT:	Daniel Bashford 07824 103102

#### PRIORITY CATEGORIES

Immediate risk of further rapid deterioration or loss of fabric; no А

B Immediate risk of further rapid deterioration or loss of fabric; solution agreed.
 C Slow decay; no solution agreed.

 D Slow decay; solution agreed but F not yet implemented.
 E Under repair or in fair to good repair, but no user identified; or under threat of vacancy with no obvious new user (applicable only to buildings capable of beneficial use) use).

Repair scheme in progress and (where applicable) end use or user identified; or functionally redundant buildings with new use agreed but not yet implemented.

NOTE Last year's priority category is shown in brackets (otherwise, New Entry is noted).

- CA Conservation Area LB Listed Building LPA Local Planning Authon NP National Park RPG Registered Park and 0 SM Scheduled Monumen UA Unitary Authority WHS World Heritage Site Conservation Area Listed Building Local Planning Authority National Park Registered Park and Garden Scheduled Monument

SITE NAME:	Two barrows at Rew, Winterborne St. Martin		
DESIGNATION:	Scheduled Monument	LIST ENTRY NUMBER:	1002811
CONDITION:	Generally unsatisfactory with major localised problems	TREND:	Declining
PRINCIPAL VULNERABILITY:	Arable clipping	NEW ENTRY?:	No
OWNER TYPE:	Private	CONTACT:	Daniel Bashford 07824 103102
SITE NAME:	Group of round barrows on Shorn Hill and Bronkh	am Hill, Winterbo	rne St. Martin / Portesham
DESIGNATION:	Scheduled Monument	LIST ENTRY NUMBER:	1002699
CONDITION:	Generally satisfactory but with minor localised problems	TREND:	Improving
PRINCIPAL VULNERABILITY:	Dumping	NEW ENTRY?:	No
OWNER TYPE:	Mixed, multiple owners	CONTACT:	Daniel Bashford 07824 103102
SITE NAME:	Bowl barrow 900 metres north west of Pond Dow	n Buildings, Winter	borne Stickland
DESIGNATION:	Scheduled Monument	LIST ENTRY NUMBER:	1013749
CONDITION:	Generally unsatisfactory with major localised problems	TREND:	Declining
PRINCIPAL VULNERABILITY:	Arable clipping	NEW ENTRY?:	No
OWNER TYPE:	Unknown	CONTACT:	Daniel Bashford 07824 103102
SITE NAME:	Bowl barrow 25 metres south of Whitechurch Hill	Barn, Winterborn	e Whitechurch
DESIGNATION:	Scheduled Monument	LIST ENTRY NUMBER:	1013788
CONDITION:	Extensive significant problems	TREND:	Declining
PRINCIPAL VULNERABILITY:	Arable ploughing	NEW ENTRY?:	No
OWNER TYPE:	Private	CONTACT:	Daniel Bashford 07824 103102
SITE NAME:	Milling House, West Farm, Winterborne Whitechu	ırch	
		LIST ENTRY NUMBER:	1002396
DESIGNATION:	Scheduled Monument, LB grade II		
	Scheduled Monument, LB grade II Generally satisfactory but with significant localised problems	TREND:	Declining
DESIGNATION:	Generally satisfactory but with significant localised	TREND: NEW ENTRY?:	Declining No
DESIGNATION: CONDITION:	Generally satisfactory but with significant localised problems		5
DESIGNATION: CONDITION: PRINCIPAL VULNERABILITY:	Generally satisfactory but with significant localised problems Deterioration - in need of management	NEW ENTRY?: CONTACT:	No Daniel Bashford 07824 103102
DESIGNATION: CONDITION: PRINCIPAL VULNERABILITY: OWNER TYPE:	Generally satisfactory but with significant localised problems Deterioration - in need of management Commercial company, multiple owners Bowl barrow 120 metres south of the southern ex	NEW ENTRY?: CONTACT:	No Daniel Bashford 07824 103102
DESIGNATION: CONDITION: PRINCIPAL VULNERABILITY: OWNER TYPE: SITE NAME:	Generally satisfactory but with significant localised problems Deterioration - in need of management Commercial company, multiple owners Bowl barrow 120 metres south of the southern ex / Bere Regis	NEW ENTRY?: CONTACT: tent of Horse Clos	No Daniel Bashford 07824 103102 e Plantation, Winterborne Whitechurch
DESIGNATION: CONDITION: PRINCIPAL VULNERABILITY: OWNER TYPE: SITE NAME: DESIGNATION:	Generally satisfactory but with significant localised problems Deterioration - in need of management Commercial company, multiple owners Bowl barrow 120 metres south of the southern ex / Bere Regis Scheduled Monument Generally unsatisfactory with major localised	NEW ENTRY?: CONTACT: tent of Horse Clos	No Daniel Bashford 07824 103102 e Plantation, Winterborne Whitechurch 1015387
DESIGNATION: CONDITION: PRINCIPAL VULNERABILITY: OWNER TYPE: SITE NAME: DESIGNATION: CONDITION:	Generally satisfactory but with significant localised problems         Deterioration - in need of management         Commercial company, multiple owners         Bowl barrow 120 metres south of the southern ex / Bere Regis         Scheduled Monument         Generally unsatisfactory with major localised problems	NEW ENTRY?: CONTACT: tent of Horse Clos LIST ENTRY NUMBER: TREND:	No Daniel Bashford 07824 103102 e Plantation, Winterborne Whitechurch 1015387 Declining
DESIGNATION: CONDITION: PRINCIPAL VULNERABILITY: OWNER TYPE: SITE NAME: DESIGNATION: CONDITION: PRINCIPAL VULNERABILITY:	<ul> <li>Generally satisfactory but with significant localised problems</li> <li>Deterioration - in need of management</li> <li>Commercial company, multiple owners</li> <li>Bowl barrow 120 metres south of the southern ex / Bere Regis</li> <li>Scheduled Monument</li> <li>Generally unsatisfactory with major localised problems</li> <li>Arable clipping</li> </ul>	NEW ENTRY?: CONTACT: tent of Horse Clos LIST ENTRY NUMBER: TREND: NEW ENTRY?: CONTACT:	No Daniel Bashford 07824 103102 e Plantation, Winterborne Whitechurch 1015387 Declining No Daniel Bashford 07824 103102
DESIGNATION: CONDITION: PRINCIPAL VULNERABILITY: OWNER TYPE: SITE NAME: DESIGNATION: CONDITION: PRINCIPAL VULNERABILITY: OWNER TYPE:	Generally satisfactory but with significant localised problems Deterioration - in need of management Commercial company, multiple owners Bowl barrow 120 metres south of the southern ex / Bere Regis Scheduled Monument Generally unsatisfactory with major localised problems Arable clipping Private Bell barrow 100 metres south of Winterbourne Po	NEW ENTRY?: CONTACT: tent of Horse Clos LIST ENTRY NUMBER: TREND: NEW ENTRY?: CONTACT:	No Daniel Bashford 07824 103102 e Plantation, Winterborne Whitechurch 1015387 Declining No Daniel Bashford 07824 103102
DESIGNATION: CONDITION: PRINCIPAL VULNERABILITY: OWNER TYPE: SITE NAME: CONDITION: PRINCIPAL VULNERABILITY: OWNER TYPE: SITE NAME:	Generally satisfactory but with significant localised problems         Deterioration - in need of management         Commercial company, multiple owners         Bowl barrow 120 metres south of the southern ext / Bere Regis         Scheduled Monument         Generally unsatisfactory with major localised problems         Arable clipping         Private         Bell barrow 100 metres south of Winterbourne Porcemetery, Winterbourne Abbas	NEW ENTRY?: CONTACT: tent of Horse Closs LIST ENTRY NUMBER: TREND: NEW ENTRY?: CONTACT: TOT Lot, part of the	No Daniel Bashford 07824 103102 e Plantation, Winterborne Whitechurch 1015387 Declining No Daniel Bashford 07824 103102 Winterbourne Poor Lot round barrow
DESIGNATION: CONDITION: PRINCIPAL VULNERABILITY: OWNER TYPE: DESIGNATION: CONDITION: PRINCIPAL VULNERABILITY: OWNER TYPE: SITE NAME: DESIGNATION:	Generally satisfactory but with significant localised problems         Deterioration - in need of management         Commercial company, multiple owners         Bowl barrow 120 metres south of the southern ext / Bere Regis         Scheduled Monument         Generally unsatisfactory with major localised problems         Arable clipping         Private         Bell barrow 100 metres south of Winterbourne Porcemetery, Winterbourne Abbas         Scheduled Monument	NEW ENTRY?: CONTACT: tent of Horse Clos LIST ENTRY NUMBER: TREND: NEW ENTRY?: CONTACT: CONTACT:	No Daniel Bashford 07824 103102 e Plantation, Winterborne Whitechurch 1015387 Declining No Daniel Bashford 07824 103102 Winterbourne Poor Lot round barrow 1012027

## PRIORITY CATEGORIES

#### Immediate risk of further rapid deterioration or loss of fabric; no А

B Immediate risk of further rapid deterioration or loss of fabric; solution agreed.
 C Slow decay; no solution agreed.

 D Slow decay; solution agreed but F not yet implemented.
 E Under repair or in fair to good repair, but no user identified; or under threat of vacancy with no obvious new user (applicable only to buildings capable of beneficial use) use).

Repair scheme in progress and (where applicable) end use or user identified; or functionally redundant buildings with new use agreed but not yet implemented.

NOTE Last year's priority category is shown in brackets (otherwise, New Entry is noted).

- CA Conservation Area LB Listed Building LPA Local Planning Authon NP National Park RPG Registered Park and 0 SM Scheduled Monumen UA Unitary Authority WHS World Heritage Site Conservation Area Listed Building Local Planning Authority National Park Registered Park and Garden Scheduled Monument

SITE NAME:	Bowl barrow 400 metres north east of Manor Farr Winterbourne Abbas	n, part of the Poun	a Hill round barrow cemetery,		
DESIGNATION:	Scheduled Monument	LIST ENTRY NUMBER:	1011692		
CONDITION:	Generally unsatisfactory with major localised problems	TREND:	Declining		
PRINCIPAL VULNERABILITY:	Arable clipping	NEW ENTRY?:	No		
OWNER TYPE:	Unknown	CONTACT:	Daniel Bashford 07824 103102		
SITE NAME:	Bowl barrow 450 metres north east of Manor Farr Winterbourne Abbas	n, part of the Poun	d Hill round barrow cemetery,		
DESIGNATION:	Scheduled Monument	LIST ENTRY NUMBER:	1011691		
CONDITION:	Generally unsatisfactory with major localised problems	TREND:	Declining		
PRINCIPAL VULNERABILITY:	Scrub/tree growth	NEW ENTRY?:	No		
OWNER TYPE:	Unknown				
SITE NAME:	Bowl barrow 700 metres NNW of Whitefriars Bro	oiler Houses, Winte	erbourne Abbas		
DESIGNATION:	Scheduled Monument	LIST ENTRY NUMBER:	1011690		
CONDITION:	Generally satisfactory but with significant localised problems	TREND:	Stable		
PRINCIPAL VULNERABILITY:	Arable ploughing	NEW ENTRY?:	No		
OWNER TYPE:	Private	CONTACT:	Daniel Bashford 07824 103102		
SITE NAME:	Bowl barrow 850 metres north west of Whitefriar	s Broiler Houses, V	Vinterbourne Abbas		
DESIGNATION:	Scheduled Monument	LIST ENTRY NUMBER:	1011689		
CONDITION:	Generally satisfactory but with significant localised problems	TREND:	Stable		
PRINCIPAL VULNERABILITY:	Arable ploughing	NEW ENTRY?:	No		
OWNER TYPE:	Private	CONTACT:	Daniel Bashford 07824 103102		
SITE NAME:	Bowl barrow and pond barrow within Well Bottor barrow cemetery, Winterbourne Abbas	n Wood, part of th	e Winterbourne Poor Lot round		
DESIGNATION:	Scheduled Monument	LIST ENTRY NUMBER:	1012028		
CONDITION:	Extensive significant problems	TREND:	Declining		
PRINCIPAL VULNERABILITY:	Scrub/tree growth	NEW ENTRY?:	Yes		
OWNER TYPE:	Private	CONTACT:	Daniel Bashford 07824 103102		
SITE NAME:	Triple barrow and bowl barrow forming part of a l metres north east of Winterbourne Poor Lot, Wir		nd part of an associated field system 250		
DESIGNATION:	Scheduled Monument	LIST ENTRY NUMBER:	1012030		
CONDITION:	Generally satisfactory but with significant localised problems	TREND:	Declining		
PRINCIPAL VULNERABILITY:	Animal burrowing - extensive	NEW ENTRY?:	No		
OWNER TYPE:	Unknown	CONTACT:	Daniel Bashford 07824 103102		
SITE NAME:	Two bell barrows 15 metres north of Well Botton Winterbourne Abbas	n Wood, part of the	e Poor Lot round barrow cemetery,		
DESIGNATION:	Scheduled Monument	LIST ENTRY NUMBER:	1012029		
CONDITION:	Generally unsatisfactory with major localised problems	TREND:	Declining		
PRINCIPAL VULNERABILITY:	Scrub/tree growth	NEW ENTRY?:	No		
OWNER TYPE:	Unknown	CONTACT:	Daniel Bashford 07824 103102		

## PRIORITY CATEGORIES

Immediate risk of further rapid deterioration or loss of fabric; no А

B Immediate risk of further rapid deterioration or loss of fabric; solution agreed.
 C Slow decay; no solution agreed.

D Slow decay; solution agreed but F not yet implemented.
 E Under repair or in fair to good repair, but no user identified; or under threat of vacancy with no obvious new user (applicable only to buildings capable of beneficial use)

use).

Repair scheme in progress and (where applicable) end use or user identified; or functionally redundant buildings with new use agreed but not yet implemented.

NOTE Last year's priority category is shown in brackets (otherwise, New Entry is noted).

## ABBREVIATIONS

CA Conservation Area LB Listed Building LPA Local Planning Authon NP National Park RPG Registered Park and 0 SM Scheduled Monumen UA Unitary Authority WHS World Heritage Site

- Conservation Area Listed Building Local Planning Authority National Park Registered Park and Garden Scheduled Monument

CONDITION:       Extensive significant problems       TREND:       Declining         PRINCIPAL VULNERABILITY:       Arable ploughing       NEW ENTRY:       No         OWNER TYPE:       Commercial company       CONTACT:       Daniel Bashford 07824 103102         SITE NAME:       Round barrow on Pound Hill, Winterbourne Steepletor       Internet of the steepletor         DESIGNATION:       Scheduled Monument       LIST ENTRY NUMBER:       1002870         CONDITION:       Extensive significant problems       TREND:       Declining         CONDITION:       Extensive significant problems       TREND:       Declining         CONDITION:       Extensive significant problems       NEW ENTRY?       No         CONDITION:       Extensive significant problems       TREND:       Declining         CONDITION:       Extensive significant problems       NEW ENTRY?       No         CONDITION:       Extensive significant problems       NEW ENTRY?       No         OWNER TYPE:       Private       CONTACT:       Daniel Bashford 07824 103102         SITE NAME:       Round barrow south west of village, Winterbourne Steepletor       Scheduled Monument         DESIGNATION:       Scheduled Monument       LIST ENTRY NUMBER:       1002751	SITE NAME:	Four round barrows north west of Blagdon Barn	, Winterbourne Steej	bleton
Memory Workshow         Anable ploughing         New Year Karnin         No           COMMERTIVE         Commercial company         COMMACT         Daniel Bashford 07824 103102           STE NAME         Round barrow on Pound Hill, Winterbourne Steepleton         Dockina Karnin           Deskina Karnin         Scheduled Monument         USE FRITE NAME         Docking           Deskina Karnin         Scheduled Monument         USE FRITE NAME         No           OWNER THE         Anable ploughing         No NO NOT NAME         No           OWNER THE         Anable ploughing         No NO NOT NAME         No           OWNER THE         Aniel Bashford 07824 103102         No           Scheduled Monument         LIST FRITE NAME         No           DESIGNATION COLLENSATION         Scheduled Monument         LIST FRITE NAME         Docking           CONTRACT         Generally unsatisfactory with major localised provide NTME         No         Docking           CONTRACT         Commercial company         CONTRACT         Docking         Docking           CONTRACT         Animal burrowing - moderate         NEW STITEN         No         No           CONTRACT         Commercial company         CONTRACT         Daniel Bashford 07824 103102           Scheduled Monument	DESIGNATION:	Scheduled Monument	LIST ENTRY NUMBER:	1002750
DWNERTITE:         Commercial company         CONTACT:         Daniel Bashford 07824 103102           STRENAME:         Round barrow on Pound Hill, Winterbourne Steepleton         Dockname         Dockname           DBARCHARTION         Scheduled Monument         INST PRIVE         Dockname           DBARCHARTION         Extensive significant problems         TENC:         Declining           DBARCHARTION         Extensive significant problems         No         Dockname           DRINKERTINE:         Private         CONTACT:         Daniel Bashford 07824 103102           STRENAME:         Round barrow south west of village, Winterbourne Steepleton         Dockname         Dockname           DEDERMATION         Scheduled Monument         UST PRIVER         No           DOWNERTITE:         Anale Darrow sont Sheep Down, Winterbourne Steepleton         Dockname           DERMAMEN         Scheduled Monument         DST PRIVER         No           DOWNERTITE:         Anale Darrows on Sheep Down, Winterbourne Steepleton         Downer           DESMAMENTAN         Scheduled Monument         DST PRIVE         No           DOWNERTITE:         Yeade         CONTACT:         Daniel Bashford 07824 103102           DERMARTINE         Arable ploughing         No         No           DOWNERTI	CONDITION:	Extensive significant problems	TREND:	Declining
Number         Round barrow on Pound Hill, Winterbourne Steepleton           Declining         List ENTRY NUMBER         1002870           CONDITION         Extensive significant problems         TRND         Declining           CONDITION         Extensive significant problems         TRND         Declining           CONDITION         Extensive significant problems         No           CONTRCT         Private         Controct         Daniel Bashford 07824 103102           Stread Marton         List ENTRY NUMBER         1002751           Descentron         Scheduled Monument         List ENTRY NUMBER         1002751           Descentron         Gronmercial company         CONTACT:         Declining           OWNERLITYE         Commercial company         CONTACT:         Daniel Bashford 07824 103102           Stread Marton         Scheduled Monument         List ENTRY NUMBER         1003306           CONTRY:         Commercial company         CONTACT:         Daniel Bashford 07824 103102           Stread Monument         List ENTRY NUMBER         1003306         Controct:         Daniel Bashford 07824 103102           Stread Marton         Scheduled Monument         List ENTRY NUMBER         No         Daniel Bashford 07824 103102           ENTRY NUMBER         Two conjoined bool	PRINCIPAL VULNERABILITY:	Arable ploughing	NEW ENTRY?:	No
Deside/ANTION         Scheduled Monument         UST ENTRY NUMBER         1002870           CONDITION         Extensive significant problems         TREND         Declining           RINCREAL ULREARAUTY:         Arable ploughing         New ENTRY:         No           RINCREAL ULREARAUTY:         Arable ploughing         New ENTRY:         No           RINCREAL ULREARAUTY:         Arable ploughing         New ENTRY:         No           CONTROM         Scheduled Monument         UST ENTRY NUMBER         1002751           CONTROM         Generally Unstatifactory with major localised problems         TREND:         Declining           RINCREAL ULLERARUTY:         Animal burrowing - moderate         NEW ENTRY:         No           CONTROM         Extensive significant problems         CONTROM         Declining           CONTROM         Extensive significant problems         TREND:         Docining           CONTROM	OWNER TYPE:	Commercial company	CONTACT:	Daniel Bashford 07824 103102
Conduction         Extensive significant problems         TRND:         Declining           PRINCIPAL VULNERABULY:         Arable ploughing         NEW ENTRY:         No           OWNER TYPE:         Private         CONTACT:         Daniel Bashford 07824 103102           STETENAME:         Round barrow south west of village, Winterbourne Steepleton         100275 1           DEBIGRATION:         Contract:         Declining           CONTRET TYPE:         Commercial company         CoNTACT:         Declining           OWNER TYPE:         Commercial company         CoNTACT:         Daniel Bashford 07824 103102           STETENAME:         Round barrows on Sheep Down, Winterbourne Steepleton         Declining           OWNER TYPE:         Commercial company         CoNTACT:         Daniel Bashford 07824 103102           STETENAME:         Round barrows on Sheep Down, Winterbourne Steepleton         Declining           DEGRATION:         Extensive significant problems         INSVENTIVE:         No           Declining         INSVENTIVE:         No         Dacelining           OWNER TYPE:         Private         CoNTACT:         Daniel Bashford 07824 103102           STEENAME:         Two conjoined bowl barrows S50 metres northeast of Manor Farme, NumBers         IO02687           CONTACT:         Da	SITE NAME:	Round barrow on Pound Hill, Winterbourne Ste	epleton	
PRINCIPAL VULNERABILITY:         Arable ploughing         New RETYPE:         No           OWNER TYPE:         Private         CONTACT:         Daniel Bashford 07824 103102           MILE NAME:         Round barrow south west of village, Winterbourne Steepleton         10275 1           DESIGNATION:         Scheduled Monument         LST ENTRY NUMBER:         100275 1           DESIGNATION:         Generally unsatisfactory with major localised problems         TRBND:         Declining           CONTION:         Generally unsatisfactory with major localised problems         NEW ENTRY:         No           CONTION:         Generally unsatisfactory with major localised problems         NEW ENTRY:         No           CONTION:         Generally unsatisfactory with major localised problems         NEW ENTRY:         No           CONTION:         Scheduled Monument         UST ENTRY NUMBER:         100306           CONTION:         Extensive significant problems         TBND:         Declining           REINCRAL VULNERABUTY:         Arable ploughing         No         No           OWNER TYPE:         Private         CONTIACT:         Daniel Bashford 07824 103102           Scheduled Monument         LST ENTRY NUMBER:         1002687           CONTIACT:         Private         CONTIACT:         Daclining	DESIGNATION:	Scheduled Monument	LIST ENTRY NUMBER:	1002870
DWMER TYPE:         Private         CONTACT:         Daniel Bashford 07824 103102           DESIGNATION:         Scheduled Monument         LST ENTRY NUMBER         1002751           DESIGNATION:         Scheduled Monument         LST ENTRY NUMBER         1002751           CONDITION:         Generally unsatisfactory with major localised problems         TREND:         Declining           CONNERT TYPE:         Commercial company         CONTACT:         Daniel Bashford 07824 103102           DESIGNATION:         Round barrows on Sheep Down, Winterbourne Stepleton         Daniel Bashford 07824 103102           DESIGNATION:         Scheduled Monument         LST ENTRY NUMBER         1003306           CONDITION:         Extensive significant problems         TREND:         Declining           CONTACT:         Daniel Bashford 07824 103102         Declining           DESIGNATION:         Scheduled Monument         LST ENTRY NUMBER	CONDITION:	Extensive significant problems TREND: Declining		Declining
STRE NAME:     Round barrow south west of village, Winterbourne Steepleton       DESIGNATION:     Scheduled Monument     UST ENTRY NUMBER:     1002751       DESIGNATION:     Scheduled Monument     UST ENTRY NUMBER:     1002751       CONTRACT:     Generally unsatisfactory with major localised problems     IREND:     Declining       RERICEAL VULNERABUTY:     Animal burrowing - moderate     NEW ENTRY:     No       CONTRACT:     Commercial company     CONTACT:     Daniel Bashford 07824 103102       STEE NAME:     Round barrows on Sheep Down, Winterbourne Steepleton     Declining       DESIGNATION:     Scheduled Monument     UST ENTRY NUMBER:     1003306       CONTRACT:     Round barrows on Sheep Down, Winterbourne Steepleton     Declining       DESIGNATION:     Extensive significant problems     TRIND:     Declining       PRINCIPAL VULNERABUTY:     Arable ploughing     NEW ENTRY:     No       OWNER TYPE:     Private     CONTACT:     Daniel Bashford 07824 103 02       DESIGNATION:     Extensive significant problems     TREND:     Declining       DESIGNATION:     Extensive significant problems     TREND:     Declining       DESIGNATION:     Scheduled Monument     UST ENTRY NUMBER:     1002687       DESIGNATION:     Scheduled Monument     UST ENTRY NUMBER:     No <t< td=""><td>PRINCIPAL VULNERABILITY:</td><td>Arable ploughing</td><td>NEW ENTRY?:</td><td>No</td></t<>	PRINCIPAL VULNERABILITY:	Arable ploughing	NEW ENTRY?:	No
DEBRGNATION:         Scheduled Monument         UST ENTRY NUMBER:         1002751           CONDITION:         Generally unsatisfactory with major localised problems         TREND:         Declining           RENCIPAL VULNERABILITY:         Animal burrowing - moderate         NEW ENTRY:         No           CONTACT:         Daniel Bashford 07824 103102         Strename:         Daniel Bashford 07824 103102           STE NAME:         Round barrows on Sheep Down, Winterbourne Steptero         U03306         Declining           DESIGNATION:         Scheduled Monument         UST ENTRY NUMBER:         1003306           CONDITION:         Extensive significant problems         No         Declining           CONDITION:         Extensive significant problems         No         Daniel Bashford 07824 103102           CONDITION:         Extensive significant problems         Scheduled Monument         UST ENTRY NUMBER:         No           CONDITION:         Scheduled Monument         UST ENTRY NUMBER:         1002687           CONDITION:	OWNER TYPE:	Private	CONTACT:	Daniel Bashford 07824 103102
Conduction         Conduction           CONDITION:         Generally unsatisfactory with major localised problems         TREND:         Declining           RRINCIPAL VULNERABILITY:         Animal burrowing - moderate         N/W ENTRY:         No           OWNER TYPE:         Commercial company         CONTACT:         Daniel Bashford 07824 103102           STEENAME:         Round barrows on Sheep Down, Winterbourne Steepteron         Declining           DESIGNATION:         Scheduled Monument         LST ENTRY NUMBER:         1003306           CONDITION:         Extensive significant problems         TREND:         Declining           RRINCIPAL VULNERABILITY:         Arable ploughing         NeW ENTRY:         No           OWNER TYPE:         Private         ContactTiery NUMBER:         1002687           CONDITION:         Scheduled Monument         LST ENTRY NUMBER:         1002687           CONDITION:         Scheduled Monument         UST ENTRY NUMBER:         1002865           CONDITION:         Scheduled Mo	SITE NAME:	Round barrow south west of village, Winterbour	ne Steepleton	
Percention of the problemsProblemsPercentingPRINCIPAL VULNERABILITY:Animal burrowing - moderateNEW ENTRY:NoOWNER TYPE:Commercial companyCONTACT:Daniel Bashford 07824 103102STE NAME:Round barrows on Sheep Down, Winterbourne Steepteron1003306DEBIGNATION:Scheduled MonumentLIST ENTRY NUMBER:1003306CONTOTION:Extensive significant problemsTEND:DecliningCONTACT:PrivateContact:NoOWNER TYPE:Arable ploughingNEW ENTRY:NoOWNER TYPE:Two conjoined bowl barrows 550 metres north east of Manor Farmy:1002687CONTACT:Daniel Bashford 07824 103102Stensive significant problemsTEND:DEBIGNATION:Scheduled MonumentLIST ENTRY NUMBER:1002687CONTOTON:Extensive significant problemsTEND:DecliningCONTACT:PrivateContact::Daniel Bashford 07824 103102CONTACT:PrivateContact::Daniel Bashford 07824 103102CONTACT:PrivateContact::Daniel Bashford 07824 103102STE NAME:Two round barrows on North Hill, Winterbourne SteepteronDecliningDEBIGNATION:Scheduled MonumentUST ENTRY NUMBER:1002865CONDITION:Scheduled Monument, part in RPG grade IIUST ENTRY NUMBER:1002865CONDITION:Contact::Contact::NoDESIGNATION:Scheduled Monument, part in RPG grade IIUST ENTRY NUMBER:1002696CONDITION:Scheduled	Jesignation:	Scheduled Monument	LIST ENTRY NUMBER:	1002751
OWNER TYPE:         Commercial company         CONTACT:         Daniel Bashford 07824 103102           STE NAME:         Round barrows on Sheep Down, Winterbourne Steepleton         1003306           STE NAME:         Scheduled Monument         LIST ENTRY NUMBER:         1003306           CONTACT:         Declining         1003306           PRINCIPAL VOLNERABILITY:         Arable ploughing         New ENTRY:         No           OWNER TYPE:         Private         CONTACT:         Daniel Bashford 07824 103102           STE NAME:         Two conjoined bowl barrows 550 metres north east of Manor Farm, Pound Hill, Winterbourne Steepleton           DEGIONATION:         Scheduled Monument         LIST ENTRY NUMBER:         1002687           CONDITION:         Scheduled Monument         LIST ENTRY NUMBER:         1002687           CONDITION:         Extensive significant problems         TREND:         Declining           CONDITION:         Extensive significant problems         TREND:         Daniel Bashford 07824 103102           STE NAME:         Two round barrows on North Hill, Winterbourne         Scheduled 07824 103102         Scheduled Monument           STE NAME:         Two round barrows on North Hill, Winterbourne         LIST ENTRY NUMBER:         1002865           CONDITION:         Scheduled Monument, part ingrolicalised	CONDITION:		TREND:	Declining
SITE NAME: Round barrows on Sheep Down, Winterbourne Steepleton SITE NAME: Scheduled Monument LIST ENTRY NUMBER: 1003306 CONDITION: Extensive significant problems TREND: Declining RINCIPAL VULNERABULTY: Arable ploughing NEW ENTRY: No OWNER TYPE: Private CONTACT: Daniel Bashford 07824 103102 SITE NAME: Two conjoined bowl barrows 550 metres north east of Manor Farm, Pound Hill, Winterbourne Steepleto DESIGNATION: Scheduled Monument LIST ENTRY NUMBER: 1002687 CONDITION: Scheduled Monument LIST ENTRY NUMBER: 1002687 CONDITION: Scheduled Monument LIST ENTRY NUMBER: 1002687 CONDITION: Arable ploughing NEW ENTRY: No OWNER TYPE: Private CONTACT: Daniel Bashford 07824 103102 SITE NAME: Two round barrows on North Hill, Winterbourne Steepleton DESIGNATION: Scheduled Monument LIST ENTRY NUMBER: 1002865 CONDITION: Scheduled Monument LIST ENTRY NUMBER: 1002865 CONDITION: Scheduled Monument LIST ENTRY NUMBER: 1002865 CONDITION: Arable clipping NEW ENTRY: No CONTACT: Daniel Bashford 07824 103102 SITE NAME: Commercial company CONTACT: Daniel Bashford 07824 103102 SITE NAME: Commercial company CONTACT: Daniel Bashford 07824 103102 SITE NAME: Commercial company CONTACT: Daniel Bashford 07824 103102 SITE NAME: Commercial company CONTACT: Daniel Bashford 07824 103102 SITE NAME: Commercial company CONTACT: Daniel Bashford 07824 103102 SITE NAME: Commercial company CONTACT: Daniel Bashford 07824 103102 SITE NAME: Commercial company CONTACT: Daniel Bashford 07824 103102 SITE NAME: Commercial company CONTACT: Daniel Bashford 07824 103102 SITE NAME: Commercial company CONTACT: Daniel Bashford 07824 103102 SITE NAME: Commercial company CONTACT: Daniel Bashford 07824 103102 SITE NAME: Commercial company CONTACT: Daniel Bashford 07824 103102 SITE NAME: Commercial company CONTACT: Daniel Bashford 07824 103102 SITE NAME: Commercial company CONTACT: Daniel Bashford 07824 103102 SITE NAME: CONDITION: Scheduled Monument, part in RPG grade II LIST ENTRY NUMBER 1002696 SITE NAME: CONDITION: Scheduled Monument, part in RPG grade II LIST ENTRY NUMB	PRINCIPAL VULNERABILITY:	Animal burrowing - moderate	NEW ENTRY?:	No
Designation:         Scheduled Monument         UST ENTRY NUMBER;         1003306           CONDITION:         Extensive significant problems         TREND:         Declining           RINCIPAL VULNERABULTY:         Arable ploughing         New ENTRY:         No           DOWNER TYPE:         Private         CONTACT:         Daniel Bashford 07824 103102           STEE NAME:         Two conjoined bowl barrows 550 metres north east of Manor Farm, Pound Hill, Winterbourne Steepleton           DESIGNATION:         Scheduled Monument         LIST ENTRY NUMBER;         1002687           CONDITION:         Extensive significant problems         TREND:         Declining           OWNER TYPE:         Private         ONTACT:         No           OWNER TYPE:         Private         CONTACT:         Daniel Bashford 07824 103102           STEE NAME:         Two round barrows on North Hill, Winterbourne Steepleton         No           DESIGNATION:         Scheduled Monument         LIST ENTRY NUMBER:         1002865           CONDITION:         Generally unsatisfactory with major localised         TREND:         Declining           DESIGNATION:         Scheduled Monument, part in RPG grade II         No         No           DOWNER TYPE:         Commercial company         No         No           DEVENT	OWNER TYPE:	Commercial company	CONTACT:	Daniel Bashford 07824 103102
CODDITION:Extensive significant problemsTREND:DecliningRINOIPAL VULNERABILITY:Arable ploughingNEW ENTRY:NoOWNER TYPE:PrivateCONTACT:Daniel Bashford 07824 103102WILER TYPE:Two conjoined bowl barrows 550 metres north eastJ Manor Farm, Pound Hill, Winterbourne SteepletonDESIGNATION:Scheduled MonumentUST ENTRY NUMBER1002687CONTACT:Scheduled MonumentUST ENTRY NUMBER1002687CONTACT:Arable ploughingNEW ENTRY:NoDENDITION:Arable ploughingNEW ENTRY:NoDENDITION:Two round barrows on North Hill, WinterbourneEveltonCONTACT:Daniel Bashford 07824 103102NEW ENTRY:NoDESIGNATION:Scheduled MonumentUST ENTRY NUMBER1002865CONTION:Scheduled MonumentUST ENTRY NUMBER1002865CONTION:Scheduled MonumentNEW ENTRY:NoCONTACT:DecliningDecliningCONTACT:Contract:NoCONTACT:Contract:NoCONTACT:Contract:NoCONTACT:Contract:NoCONTACT:Contract:NoCONTACT:Contract:NoCONTACT:Contract:NoCONTACT:Contract:NoCONTACT:Contract:NoCONTACT:Contract:NoCONTACT:Contract:NoCONTACT:Contract:NoCONTACT:Contract:No	SITE NAME:	Round barrows on Sheep Down, Winterbourne	Steepleton	
REINCIPAL VULNERABILITY:       Arable ploughing       NEW ENTRY:       No         DWN RE TYPE:       Private       CONTACT:       Daniel Bashford 07824 103102         DESIGNATION:       Scheduled Monument       LIST ENTRY NUMBER:       1002687         CONDITION:       Extensive significant problems       TREND:       Declining         DRINCIPAL VULNERABILITY:       Arable ploughing       NEW ENTRY:       No         OWNER TYPE:       Private       CONTACT:       Daniel Bashford 07824 103102         DESIGNATION:       Scheduled Monument       LIST ENTRY NUMBER:       1002687         CONDITION:       Extensive significant problems       TREND:       Declining         DWNER TYPE:       Private       CONTACT:       Daniel Bashford 07824 103102         OWNER TYPE:       Two round barrows on North Hill, Winterboure Scepleton       Declining         CONDITION:       Scheduled Monument       UST ENTRY NUMBER:       1002865         CONDITION:       Scheduled Monument       UST ENTRY NUMBER:       Declining         CONDITION:       Scheduled Monument, part in RPG gradell       NEW ENTRY:       No         DEVENDER TYPE:       Commercial company       CONTACT:       Daniel Bashford 07824 103102         WITE NAME:       Group of barrows near Big Wood, Winterboure Sce	DESIGNATION:	Scheduled Monument	LIST ENTRY NUMBER:	1003306
DWN RET TYPE:       Private       CONTACT:       Daniel Bashford 07824 103102         INTE NAME:       Two conjoined bowl barrows 550 metres north east of Manor Farm, Pound Hill, Winterbourne Steepleton         DESIGNATION:       Scheduled Monument       LIST ENTRY NUMBER:       1002687         CONDITION:       Extensive significant problems       TREND:       Declining         CONDITION:       Arable ploughing       NEW ENTRY:       No         DWN RET TYPE:       Private       CONTACT:       Daniel Bashford 07824 103102         OWN NER TYPE:       Two round barrows on North Hill, Winterbourne Steepleton       Daniel Bashford 07824 103102         DESIGNATION:       Scheduled Monument       LIST ENTRY NUMBER:       1002865         CONDITION:       Generally unsatisfactory with major localised       TREND:       002865         CONDITION:       Arable clipping       NEW ENTRY:       No         DEVENTRY:       Arable clipping       NEW ENTRY:       No         DWN RET TYPE:       Commercial company       CONTACT:       Daniel Bashford 07824 103102         DEVENTRY:       Arable clipping       NEW ENTRY:       No         DWN RET TYPE:       Commercial company       CONTACT:       Daniel Bashford 07824 103102         DESIGNATION:       Scheduled Monument, part in RPG grade II </td <td>CONDITION:</td> <td>Extensive significant problems</td> <td>TREND:</td> <td>Declining</td>	CONDITION:	Extensive significant problems	TREND:	Declining
STE NAME:       Two conjoined bowl barrows 550 metres north est of Manor Farm, Pund Hill, Winterbourne Steepleton         DESIGNATION:       Scheduled Monument       LIST ENTRY NUMBER:       1002687         CONDITION:       Extensive significant problems       TREND:       Declining         CONDITION:       Arable ploughing       NEW ENTRY?       No         DWNER TYPE:       Private       CONTACT:       Daniel Bashford 07824 103102         STE NAME:       Two round barrows on North Hill, Winterbourne Scepleton       Io02865         CONDITION:       Scheduled Monument       LIST ENTRY NUMBER:       1002865         CONDITION:       Generally unsatisfactory with major localised       TREND:       Ioclining         CONDITION:       Arable clipping       NEW ENTRY?:       No         DOWNER TYPE:       Commercial company       CONTACT:       Daniel Bashford 07824 103102         CONDITION:       Generally unsatisfactory with major localised       TREND:       No         DOWNER TYPE:       Commercial company       CONTACT:       Daniel Bashford 07824 103102         CONDITION:       Group of barrows near Big Wood, Winterbourne Scepleton /	PRINCIPAL VULNERABILITY:	Arable ploughing	NEW ENTRY?:	No
DeSIGNATION:Scheduled MonumentLIST ENTRY NUMBER:1002687CONDITION:Extensive significant problemsTREND:DecliningPRINCIPAL VULNERABILITY:Arable ploughingNEW ENTRY:NoOWNER TYPE:PrivateCONTACT:Daniel Bashford 07824 103102STE NAME:Two round barrows on North Hill, Winterbourne Suppleton1002865DESIGNATION:Scheduled MonumentLIST ENTRY NUMBER:1002865CONDITION:Generally unsatisfactory with major localised problemsTREND:DecliningRINCIPAL VULNERABILITY:Arable clippingNEW ENTRY:NoOWNER TYPE:Commercial companyCONTACT:Daniel Bashford 07824 103102STE NAME:Group of barrows near Big Wood, WinterbourneCONTACT:Daniel Bashford 07824 103102STE NAME:Scheduled Monument, part in RPG grade IIUST ENTRY NUMBER:1002696CONDITION:Generally unsatisfactory with major localised problemsUST ENTRY NUMBER:1002696STE NAME:Scheduled Monument, part in RPG grade IIUST ENTRY NUMBER:1002696CONDITION:Generally unsatisfactory with major localised problemsTREND:1002696CONDITION:Scheduled Monument, part in RPG grade IIUST ENTRY NUMBER:1002696CONDITION:Generally unsatisfactory with major localised problemsTREND:New ENTRY:NoCONDITION:Scheduled Monument, part in RPG grade IINEW ENTRY:NoCONDITION:Scheduled Monument, part in RPG grade IINEW ENTRY:No<	OWNER TYPE:	Private	CONTACT:	Daniel Bashford 07824 103102
CONDITION:Extensive significant problemsTREND:DecliningPRINCIPAL VULNERABILITY:Arable ploughingNEW ENTRY?:NoDOWNER TYPE:PrivateCONTACT:Daniel Bashford 07824 103 102SITE NAME: <b>Two round barrows on North Hill, Winterbourse-Sepleton</b> 1002865DESIGNATION:Scheduled MonumentLIST ENTRY NUMBER:1002865CONDITION:Generally unsatisfactory with major localised problemsNEW ENTRY?:NoPRINCIPAL VULNERABILITY:Arable clippingNEW ENTRY?:NoDOWNER TYPE:Group of barrows near Big Wood, Winterbourse-Sepleton / Winterscorse AbbasDaniel Bashford 07824 103 102DESIGNATION:Scheduled Monument, part in RPG grade IIUST ENTRY NUMBER:1002696CONDITION:Scheduled Monument, part in RPG grade IIUST ENTRY NUMBER:1002696CONDITION:Scheduled Monument, part in RPG grade IINEW ENTRY:NoCONDITION:Scheduled Monument, part in RPG grade IINEW ENTRY:DecliningCONDITION:Scheduled Monument, part in RPG grade IINEW ENTRY:NoCONDITION:Scheduled Monument, part in RPG grade IINEW ENTRY:DecliningCONDITION:Scheduled Monument, part in RPG grade IINEW ENTRY:NoCONDITION:Scheduled Monument, part in RPG grade IINEW ENTRY:NoCONDITION:Scheduled Monument, part in RPG grade IINEW ENTRY:NoCONDITION:Scheduled Monument, part in RPG grade IINEW ENTRY:NoCONDITION:Schedule Monument,	SITE NAME:	Two conjoined bowl barrows 550 metres north	east of Manor Farm,	Pound Hill, Winterbourne Steepleto
PRINCIPAL VULNERABILITY:       Arable ploughing       NEW ENTRY?:       No         DOWNER TYPE:       Private       CONTACT:       Daniel Bashford 07824 103102         SITE NAME:       Two round barrows on North Hill, Winterbourne Steepleton       Internet Steepleton         DESIGNATION:       Scheduled Monument       LIST ENTRY NUMBER:       1002865         CONDITION:       Generally unsatisfactory with major localised problems       TREND:       Declining         DOWNER TYPE:       Arable clipping       NEW ENTRY?:       No         DOWNER TYPE:       Group of barrows near Big Wood, Winterbourne Steepleton / WinterSteepleton	DESIGNATION:	Scheduled Monument	LIST ENTRY NUMBER:	1002687
NUMBER TYPE:PrivatePrivateCONTACT:Daniel Bashford 07824 103102STE NAME:Two round barrows on North Hill, WinterboursUST ENTRY NUMBER1002865DESIGNATION:Scheduled MonumentIST ENTRY NUMBER1002865CONDITION:Generally unsatisfactory with major localised problemsIREND:DecliningRINCIPAL VULNERABILITY:Arable clippingNEW ENTRY?NoOWNER TYPE:Commercial companyCONTACT:Daniel Bashford 07824 103102STE NAME:Group of barrows near Big Wood, WinterboursVINTACT:Daniel Bashford 07824 103102DESIGNATION:Scheduled Monument, part in RPG grade IIIST ENTRY NUMBER1002696CONDITION:Generally unsatisfactory with major localised problemsIST ENTRY NUMBER1002696CONDITION:Scheduled Monument, part in RPG grade IIIST ENTRY NUMBER1002696CONDITION:Scheduled Monument, part in RPG grade IIIST ENTRY NUMBER1002696CONDITION:Scheduled Monument, part in RPG grade IIIST ENTRY NUMBERIo02696CONDITION:Scheduled	CONDITION:	Extensive significant problems	TREND:	Declining
STEE NAME:       Two round barrows on North Hill, Winterbourne Sepleton         DESIGNATION:       Scheduled Monument       IST ENTRY NUMBER:       1002865         CONDITION:       Generally unsatisfactory with major localised problems       TREND:       Declining         RINCIPAL VULNERABILITY:       Arable clipping       NEW ENTRY?:       No         OWNER TYPE:       Commercial company       CONTACT:       Daniel Bashford 07824 103102         SITE NAME:       Scheduled Monument, part in RPG grade II       IST ENTRY NUMBER:       1002696         Condition:       Scheduled Monument, part in RPG grade II       IST ENTRY NUMBER:       1002696         Condition:       Generally unsatisfactory with major localised problems       ITERND:       ID02696         DESIGNATION:       Scheduled Monument, part in RPG grade II       IST ENTRY NUMBER:       IO02696         Condition:       Senderly unsatisfactory with major localised problems       ITERD:       ID02696	PRINCIPAL VULNERABILITY:	Arable ploughing	NEW ENTRY?:	No
DESIGNATION:Scheduled MonumentLIST ENTRY NUMBER:1002865CONDITION:Generally unsatisfactory with major localised problemsTREND:DecliningPRINCIPAL VULNERABILITY:Arable clippingNEW ENTRY?:NoOWNER TYPE:Commercial companyCONTACT:Daniel Bashford 07824 103102SITE NAME:Group of barrows near Big Wood, Winterbourne SupportVinter MintersDESIGNATION:Scheduled Monument, part in RPG grade IIUST ENTRY NUMBER:1002696CONDITION:Generally unsatisfactory with major localised problemsTREND:DecliningCONDITION:Scrub/tree growthNEW ENTRY?:No	OWNER TYPE:	Private	CONTACT:	Daniel Bashford 07824 103102
CONDITION:Generally unsatisfactory with major localised problemsTREND:DecliningPRINCIPAL VULNERABILITY:Arabe clippingNEW ENTRY:NoDOWNER TYPE:Commercial companyCONTACT:Daniel Bashford 07824 103102STEE NAME:Group of barrows near Big Wood, Winterbourne Seleton / Winterbourne1002696Designation:Scheduled Monument, part in RPG grade IIIIST ENTRY NUMBER:1002696Condition:Generally unsatisfactory with major localised problemsTREND:DecliningRINCIPAL VULNERABILITY:Scrub/tree growthNEW ENTRY:No	SITE NAME:	Two round barrows on North Hill, Winterbour	ne Steepleton	
PRINCIPAL VULNERABILITY:Arable clippingNEW ENTRY?:NoPRINCIPAL VULNERABILITY:Arable clippingCOMmercial companyCONTACT:Daniel Bashford 07824 103102SITE NAME:Group of barrows near Big Wood, Winterbourne Steepleton / Winterbourne AbbasI002696DESIGNATION:Scheduled Monument, part in RPG grade IILIST ENTRY NUMBER:1002696CONDITION:Generally unsatisfactory with major localised problemsTREND:DecliningPRINCIPAL VULNERABILITY:Scrub/tree growthNEW ENTRY?:No	DESIGNATION:	Scheduled Monument	LIST ENTRY NUMBER:	1002865
OWNER TYPE:Commercial companyCONTACT:Daniel Bashford 07824 103102SITE NAME:Group of barrows near Big Wood, Winterbourne Steepleton / Winterbourne AbbasDESIGNATION:Scheduled Monument, part in RPG grade IILIST ENTRY NUMBER:1002696CONDITION:Generally unsatisfactory with major localised problemsTREND:DecliningPRINCIPAL VULNERABILITY:Scrub/tree growthNEW ENTRY?:No	CONDITION:		TREND:	Declining
SITE NAME:       Group of barrows near Big Wood, Winterbourne Steepleton / Winterbourne Abbas         DESIGNATION:       Scheduled Monument, part in RPG grade II       LIST ENTRY NUMBER:       1002696         CONDITION:       Generally unsatisfactory with major localised problems       TREND:       Declining         PRINCIPAL VULNERABILITY:       Scrub/tree growth       NEW ENTRY?:       No	PRINCIPAL VULNERABILITY:	Arable clipping	NEW ENTRY?:	No
Designation:       Scheduled Monument, part in RPG grade II       LIST ENTRY NUMBER:       1002696         CONDITION:       Generally unsatisfactory with major localised problems       TREND:       Declining         PRINCIPAL VULNERABILITY:       Scrub/tree growth       NEW ENTRY?:       No	OWNER TYPE:	Commercial company	CONTACT:	Daniel Bashford 07824 103102
CONDITION:     Generally unsatisfactory with major localised problems     TREND:     Declining       PRINCIPAL VULNERABILITY:     Scrub/tree growth     NEW ENTRY?:     No	ITE NAME:	Group of barrows near Big Wood, Winterbourr	e Steepleton / Winte	rbourne Abbas
problems     new Entry:       Scrub/tree growth     NEW ENTRY:	DESIGNATION:	Scheduled Monument, part in RPG grade II	LIST ENTRY NUMBER:	1002696
	CONDITION:		TREND:	Declining
OWNER TYPE: Private CONTACT: Daniel Bashford 07824 103102	PRINCIPAL VULNERABILITY:	Scrub/tree growth	NEW ENTRY?:	No
		Dist	CONTACT	Danial Packford 07024 102102

## PRIORITY CATEGORIES

#### Immediate risk of further rapid deterioration or loss of fabric; no А

- B Immediate risk of further rapid deterioration or loss of fabric; solution agreed.
   C Slow decay; no solution agreed.

 D Slow decay; solution agreed but F not yet implemented.
 E Under repair or in fair to good repair, but no user identified; or under threat of vacancy with no obvious new user (applicable only to buildings capable of beneficial use) use).

Repair scheme in progress and (where applicable) end use or user identified; or functionally redundant buildings with new use agreed but not yet implemented.

NOTE Last year's priority category is shown in brackets (otherwise, New Entry is noted).

- CA Conservation Area LB Listed Building LPA Local Planning Authon NP National Park RPG Registered Park and 0 SM Scheduled Monumen UA Unitary Authority WHS World Heritage Site Conservation Area Listed Building Local Planning Authority National Park Registered Park and Garden Scheduled Monument

SITE NAME:	Group of henge monuments, an associated group at Knowlton, Woodlands	o of round barrows, a	a Saxon cemetery and a Norman ch
DESIGNATION:	Scheduled Monument, LB grade II*	LIST ENTRY NUMBER:	1020580
CONDITION:	Extensive significant problems	TREND:	Declining
PRINCIPAL VULNERABILITY:	Arable ploughing	NEW ENTRY ?:	No
OWNER TYPE:	Mixed, multiple owners	CONTACT:	Daniel Bashford 07824 103102
SITE NAME:	Round barrow cemetery south of New Barn Farr	n, associated with th	e Knowlton Circles, Woodlands
DESIGNATION:	Scheduled Monument	LIST ENTRY NUMBER:	1020582
CONDITION:	Extensive significant problems	TREND:	Declining
PRINCIPAL VULNERABILITY:	Arable ploughing	NEW ENTRY?:	No
OWNER TYPE:	Private, multiple owners	CONTACT:	Daniel Bashford 07824 103102
SITE NAME:	Bowl barrow 300 metres south east of Hyford C	ottage, Wool	
DESIGNATION:	Scheduled Monument	LIST ENTRY NUMBER:	1015894
CONDITION:	Generally unsatisfactory with major localised problems	TREND:	Declining
PRINCIPAL VULNERABILITY:	Scrub/tree growth	NEW ENTRY ?:	No
OWNER TYPE:	Private	CONTACT:	Daniel Bashford 07824 103102
ITE NAME:	Bowl barrow 380 metres north west of Hyford 0	Cottage, Wool	
DESIGNATION:	Scheduled Monument	LIST ENTRY NUMBER:	1015895
CONDITION:	Generally unsatisfactory with major localised problems	TREND:	Declining
PRINCIPAL VULNERABILITY:	Scrub/tree growth	NEW ENTRY?:	No
OWNER TYPE:	Private	CONTACT:	Daniel Bashford 07824 103102
SITE NAME:	Bul Barrow, 750 metres east of Rawlsbury Camp	, Woolland	
DESIGNATION:	Scheduled Monument	LIST ENTRY NUMBER:	1013787
CONDITION:	Generally unsatisfactory with major localised problems	TREND:	Declining
PRINCIPAL VULNERABILITY:	Scrub/tree growth	NEW ENTRY ?:	No
OWNER TYPE:	Commercial company	CONTACT:	Daniel Bashford 07824 103102
SITE NAME:	Bowl barrow on Emmett's Hill, Worth Matravers	i	
DESIGNATION:	Scheduled Monument, WHS	LIST ENTRY NUMBER:	1017268
CONDITION:	Extensive significant problems	TREND:	Declining
PRINCIPAL VULNERABILITY:	Coastal erosion	NEW ENTRY?:	No
OWNER TYPE:	Private	CONTACT:	Daniel Bashford 07824 103102
SITE NAME:	Bowl barrow on North Hill, 400 metres north ea	ist of Renscombe Far	rm, Worth Matravers
DESIGNATION:	Scheduled Monument	LIST ENTRY NUMBER:	1017269
CONDITION:	Extensive significant problems	TREND:	Declining
PRINCIPAL VULNERABILITY:	Arable ploughing	NEW ENTRY ?:	No
OWNER TYPE:	Private	CONTACT:	Daniel Bashford 07824 103102

## PRIORITY CATEGORIES

#### Immediate risk of further rapid deterioration or loss of fabric; no А

- B Immediate risk of further rapid deterioration or loss of fabric; solution agreed.
   C Slow decay; no solution agreed.

 D Slow decay; solution agreed but F not yet implemented.
 E Under repair or in fair to good repair, but no user identified; or under threat of vacancy with no obvious new user (applicable only to buildings capable of beneficial use) use).

Repair scheme in progress and (where applicable) end use or user identified; or functionally redundant buildings with new use agreed but not yet implemented.

NOTE Last year's priority category is shown in brackets (otherwise, New Entry is noted).

- CA Conservation Area LB Listed Building LPA Local Planning Authon NP National Park RPG Registered Park and 0 SM Scheduled Monumen UA Unitary Authority WHS World Heritage Site Conservation Area Listed Building Local Planning Authority National Park Registered Park and Garden Scheduled Monument

#### HERITAGE AT RISK 2022 / SOUTH WEST / DORSET (UA) / CHELTENHAM

SITE NAME:	Bowl barrow on	e kilometre south west of Manor F	arm, Wraxall	
DESIGNATION:	Scheduled Monument		LIST ENTRY NUMBER:	1015051
CONDITION:	Generally satisfactory but with significant localised problems		TREND:	Declining
PRINCIPAL VULNERABILITY:	Arable ploughing		NEW ENTRY ?:	No
OWNER TYPE:	Private		CONTACT:	Daniel Bashford 07824 103102
SITE NAME:	Linear boundary and section of Roman road, 550 r Royal		etres south east o	f Ashmore Farm, Ashmore / Tollard
DESIGNATION:	Scheduled Monu	ment	LIST ENTRY NUMBER:	1020728
CONDITION:	Extensive significa	ant problems	TREND:	Declining
PRINCIPAL VULNERABILITY:	Arable ploughing		NEW ENTRY ?:	No
OWNER TYPE:	Private, multiple o	owners	CONTACT:	Nick Croxson 07795 665645
	SITE NAME:	Kingston Maurward, Stinsford		ape around early C18 house with notable
	DESIGNATION:	Registered Park and Garden		ns open to the public. House forms ding land-based college. Many post-war mpact on view lines and appreciation of pe. In 2011 Natural England grant-aided a
A REAL PROPERTY AND A REAL PROPERTY.	Generally unsatisfactory with		restoration plan for part of the park. Historic England	

© Historic England

		in CA	designed landscape. In 2011 Natural England grant		
	CONDITION:	Generally unsatisfactory with major localised problems	restoration plan for part of the park. Historic England been consulted on a new masterplan to guide future development of the college.		
	VULNERABILITY:	Medium	development of the conege.		
	TREND:	Stable			
	NEW ENTRY?:	No			
	OWNER TYPE:	Educational (state sector)			
	LIST ENTRY NUMBER:	1000719	Contact: Jo McAllister 0117 975 0696		

SITE NAME:	Swanage		
DESIGNATION:	Conservation Area, 88 LBs, SM, WHS	NEW ENTRY?:	No
CONDITION:	Very bad	TREND:	Deteriorating
VULNERABILITY:	Low	CONTACT:	Paul Wyeth (LPA) 01305 251010
SITE NAME:	Weymouth Town Centre		
SITE NAME: DESIGNATION:	Weymouth Town Centre Conservation Area, 361 LBs, SM	NEW ENTRY?:	No
	•	NEW ENTRY?: TREND:	No Deteriorating significantly
DESIGNATION:	Conservation Area, 361 LBs, SM		

# GLOUCESTERSHIRE

## CHELTENHAM



SITE NAME:	Church of St Mark, Church Road, Cheltenham	Parish church built in 1860-6 by John Middleton, with transepts of 1888. Drilled Cotswold stone with Bath stone
 DESIGNATION:	Listed Place of Worship grade II	quoins and dressings, Forest of Dean stone forming alternating polychromy in voussoirs (wedge shaped
CONDITION:	Poor	stones), red tile roof. Gothic Revival, Decorated style. Nave roof is in poor condition. Plain clay tile loss on the
PRIORITY CATEGORY:	C (C)	north vestry and chancel roofs were repaired in 2015.
OWNER TYPE:	Religious organisation	Water ingress in some areas is exacerbating the poor condition of the interior.
LIST ENTRY NUMBER:	1386790	Contact: Chris Miners 0117 975 1355

© Historic England

# PRIORITY CATEGORIES

## Immediate risk of further rapid deterioration or loss of fabric; no А

- Immediate risk of further rapid deterioration or loss of fabric; solution agreed but not yet В implemented.
- C Slow decay; no solution agreed.

 D Slow decay; solution agreed but F not yet implemented.
 E Under repair or in fair to good repair, but no user identified; or under threat of vacancy with no obvious new user (applicable only to buildings capable of beneficial use) use).

Repair scheme in progress and (where applicable) end use or user identified; or functionally redundant buildings with new use agreed but not yet implemented.

NOTE Last year's priority category is shown in brackets (otherwise, New Entry is noted).

- CA LB LPA NP RPG SM
- Conservation Area Listed Building Local Planning Authority National Park Registered Park and Garden Scheduled Monument
- UA Unitary Authority WHS World Heritage Site

#### HERITAGE AT RISK 2022 / SOUTH WEST / CHELTENHAM / COTSWOLD

SITE NAME:

DESIGNATION:

CONDITION:

OCCUPANCY:

OWNER TYPE:

SITE NAME:

DESIGNATION:

CONDITION

OWNER TYPE:

D

Е

LIST ENTRY NUMBER:

PRIORITY CATEGORY:

LIST ENTRY NUMBER:

· · · · · · · · · · · · · · · · · · ·	SITE NAME:	Church of St Luke, College Road, Cheltenham	Church built in 1853-4 by Frederick W Ordish, partly intended for pupils from nearby Cheltenham College.
	DESIGNATION:	Listed Place of Worship grade II, CA	Drilled Cotswold stone with ashlar quoins and dressings and with plain tile roof. Middle Pointed style. The roof covering remains in poor condition although the lady
	CONDITION:	Poor	chapel, vestry and chancel roofs have been repaired with a cultural recovery fund grant. The most serious damage to
	PRIORITY CATEGORY:	D (D)	the interiors caused by water ingress has been addressed.
	OWNER TYPE:	Religious organisation	The rainwater goods were repaired in 2016 but clerestory rainwater goods are still to be repaired.
	LIST ENTRY NUMBER:	1387880	Contact: Chris Miners 0117 975 1355

© Historic England

# COTSWOLD



	SITE NAME:	Elizabeth Pengree Memorial, The Square, Blockley	Commemorative monument (1770s) decaying on one side and the railings are displaced and in poor condition. Basic
	DESIGNATION:	Listed Building grade II*, CA	maintenance has been undertaken, but no significant repairs.
	CONDITION:	Poor	
	OCCUPANCY:	N/A	
THE REAL	PRIORITY CATEGORY:	C (C)	
	OWNER TYPE:	Unknown	
ive	LIST ENTRY NUMBER:	1341728	Contact: Chris Miners 0117 975 1355

Dollar Street House and

Street, Cirencester

Poor

C (C)

Private

1280530

Cirencester

grade l

Very bad

attached Steps, Railing Bases and Ironwork, 30 and 32, Dollar

Listed Building grade II\*, CA

Part occupied/part in use

Alfreds Hall, Cirencester Park,

Listed Building grade II\*, RPG

Commercial company

1341062

© Historic England Archiv



© Historic England



© Historic England



OCCUPANCY:	N/A	2021. Plans for full repairs are under discussion with the
PRIORITY CATEGORY:	B (B)	estate.
OWNER TYPE:	Private	
LIST ENTRY NUMBER:	1298719	Contact: Katy Hoskyn 0117 975 1311
SITE NAME:	Dovecote at the Manor House,	A late CI6 structure of coursed rubble and Cotswold
	Lower Slaughter	stone roof. This large dovecote hosts two separate
DESIGNATION:	Lower Slaughter Listed Building grade II*, CA	columbaria inside, built of nesting boxes from ground to
DESIGNATION: CONDITION:	-	columbaria inside, built of nesting boxes from ground to the roof. It is currently without a use and in poor condition. Some emergency repairs to the roof coverings were
	Listed Building grade II*, CA	columbaria inside, built of nesting boxes from ground to the roof. It is currently without a use and in poor condition.

owner.

© Historic England

## PRIORITY CATEGORIES

- Immediate risk of further rapid deterioration or loss of fabric; no
- solution agreed. Immediate risk of further rapid В deterioration or loss of fabric; solution agreed but not yet implemented.
- C Slow decay; no solution agreed.
- Slow decay; solution agreed but F not yet implemented.
- Under repair or in fair to good repair, but no user identified; or under threat of vacancy with no obvious new user (applicable only to buildings capable of beneficial use)

Repair scheme in progress and (where applicable) end use or user identified; or functionally redundant buildings with new use agreed but not yet implemented.

NOTE Last year's priority category is shown in brackets (otherwise, New Entry is noted).

Contact: Katy Hoskyn 0117 975 1311

## ABBREVIATIONS

ÍΙΑ

Dollar House has been unoccupied since 2008 when it was

used as offices for J Rothschild Assurance Group. In 2015

fully implemented. At the time of the previous applications

consent was granted to convert the property into three residential dwellings, although the works have yet to be

the submitted information detailed the disrepair of the building's interior as a result of water ingress and this has

continued to worsen since. We are working with Cotswold District Council to engage with the property

Folly, begun 1721, designed by Lord Bathurst with

building is in very bad condition and continues to

Alexander Pope's advice, completed 1732. Probably the earliest C18 mock-Gothic castle; part former house, part

banqueting house and part mock ruin. Located in Oakley

deteriorate although some consolidation took place in

Wood, with rides radiating from it through the wood. The

Contact: Stephen Guy 0117 975 0725

- Conservation Area Listed Building
- LB I PA
- Local Planning Authority National Park NP
- RPG Registered Park and Garden Scheduled Monument
- SM
- Unitary Authority World Heritage Site WHS

## HERITAGE AT RISK 2022 / SOUTH WEST / COTSWOLD

A CONTRACTOR	SITE NAME:	Church of St Peter, Daylesford, Adlestrop	Parish church in the high Gothic style by JL Pearson 1863. Cruciform plan with a pyramidal spire. Limestone with red
	DESIGNATION:	Listed Place of Worship grade I, CA	sandstone features, stone slate roofs. The stone slates are slipping or fractured and need renewal. The sandstone colonettes are heavily eroded on the outside and are
	CONDITION:	Very bad	structurally unsafe. The church is now owned by the St Peter's Daylesford Charitable Trust and shares services
	PRIORITY CATEGORY:	A (A)	between the Church of England and the Roman Catholic
	OWNER TYPE:	Religious organisation	church.
	LIST ENTRY NUMBER:	1341122	Contact: Chris Miners 0117 975 1355
storic England			

© Histo



SITE NAME:	Church of St Edward, Evenlode	Parish church. C12, C14, C19 vestry and porch,
DESIGNATION:	Listed Place of Worship grade II*, CA	restoration by JEK Cutts 1879. Coursed squared and dressed limestone and sandstone. Stone slate roof. Plan: nave with north vestry, south aisle, projecting porch from
CONDITION:	Poor	west end of south aisle, west tower, chancel. The stone slate roofs, especially on the south side, have reached the
PRIORITY CATEGORY:	C (C)	end of their life and need renewal.
OWNER TYPE:	Religious organisation	
LIST ENTRY NUMBER:	1089794	Contact: Chris Miners 0117 975 1355

© Historic England

head	SITE NAME:	Church of St Michael, Withington	Large Anglican parish church. CI2, CI3, early CI4, CI5, restoration and minor additions by David Brandon 1872.
	DESIGNATION:	Listed Place of Worship grade I, CA	Coursed squared and dressed limestone. Vestry; ashlar, stone slate roof. Plan; nave with projecting porch on south, central tower with chapel on south chancel with vestry on
1 4 1 1 1 1 1 1 1 1 1 1 1 1 1 1 1 1 1 1	CONDITION:	Poor	north.The roof structure over the nave has decayed to the level where it the church is now at risk
	PRIORITY CATEGORY:	C (New entry)	level where it the church is now at tisk
- Harrison - Law	OWNER TYPE:	Religious organisation	
	LIST ENTRY NUMBER:	1302954	Contact: Chris Miners 0117 975 1355

© Historic England

SITE NAME:	Two bowl barrows 690 metres and 790 metres nor	th of The Manor F	arm, Avening
DESIGNATION:	Scheduled Monument	LIST ENTRY NUMBER:	1017337
CONDITION:	Extensive significant problems	TREND:	Unknown
PRINCIPAL VULNERABILITY:	Arable ploughing	NEW ENTRY?:	No
OWNER TYPE:	Private	CONTACT:	Katy Hoskyn 0117 975 1311
SITE NAME:	Perrott's Brook dykes, Bagendon / North Cerney		
DESIGNATION:	Scheduled Monument	LIST ENTRY NUMBER:	1003436
CONDITION:	Generally unsatisfactory with major localised problems	TREND:	Declining
PRINCIPAL VULNERABILITY:	Animal burrowing - extensive	NEW ENTRY?:	No
OWNER TYPE:	Private, multiple owners	CONTACT:	Katy Hoskyn 0117 975 1311
SITE NAME:	West Barrow: a long barrow 200 metres west of Le	eighterton School,	Boxwell with Leighterton
DESIGNATION:	Scheduled Monument	LIST ENTRY NUMBER:	1013590
CONDITION:	Generally satisfactory but with significant localised problems	TREND:	Unknown
PRINCIPAL VULNERABILITY:	Animal burrowing - localised/limited	NEW ENTRY?:	No
OWNER TYPE:	Private	CONTACT:	Katy Hoskyn 0117 975 1311

## PRIORITY CATEGORIES

#### Immediate risk of further rapid deterioration or loss of fabric; no А

- Immediate risk of further rapid deterioration or loss of fabric; solution agreed but not yet В
- implemented. C Slow decay; no solution agreed.

 D Slow decay; solution agreed but F not yet implemented.
 E Under repair or in fair to good repair, but no user lidentified; or under threat of vacancy with no obvious new user (applicable only to buildings capable of beneficial use) use).

Repair scheme in progress and (where applicable) end use or user identified; or functionally redundant buildings with new use agreed but not yet implemented.

NOTE Last year's priority category is shown in brackets (otherwise, New Entry is noted).

- CA Conservation Area LB Listed Building LPA Local Planning Authon NP National Park RPG Registered Park and 0 SM Scheduled Monumen UA Unitary Authority WHS World Heritage Site
  - Conservation Area Listed Building Local Planning Authority National Park Registered Park and Garden Scheduled Monument

## HERITAGE AT RISK 2022 / SOUTH WEST / COTSWOLD

HERITAGE AT RISK 2022 / SOU			
SITE NAME:	Chedworth Roman villa, Chedworth		
DESIGNATION:	Scheduled Monument	LIST ENTRY NUMBER:	1003324
CONDITION:	Generally satisfactory but with significant localised problems	TREND:	Declining
PRINCIPAL VULNERABILITY:	Rain entry	NEW ENTRY ?:	No
OWNER TYPE:	Charity (heritage)	CONTACT:	Melanie Barge 0117 975 1300
SITE NAME:	Settlement south east of Chesterton Farm, Cirence	ester / Siddington	
DESIGNATION:	Scheduled Monument	LIST ENTRY NUMBER:	1003444
CONDITION:	Extensive significant problems	TREND:	Improving
PRINCIPAL VULNERABILITY:	Arable ploughing	NEW ENTRY?:	No
OWNER TYPE:	Mixed, multiple owners	CONTACT:	Katy Hoskyn 0117 975 1311
SITE NAME:	Three bowl barrows, known as Emma's Grove rou	ind barrows, Cobei	rley
DESIGNATION:	Scheduled Monument	LIST ENTRY NUMBER:	1017079
CONDITION:	Generally satisfactory but with significant localised problems	TREND:	Declining
PRINCIPAL VULNERABILITY:	Forestry	NEW ENTRY?:	No
OWNER TYPE:	Private	CONTACT:	Katy Hoskyn 0117 975 1311
SITE NAME:	Two bowl barrows, known as Crippet's Wood rou Dryhill Farm, Coberley	und barrows, 560 n	netres and 590 metres north east of
DESIGNATION:	Scheduled Monument	LIST ENTRY NUMBER:	1017041
CONDITION:	Extensive significant problems	TREND:	Declining
PRINCIPAL VULNERABILITY:	Arable ploughing	NEW ENTRY?:	No
OWNER TYPE:	Private, multiple owners	CONTACT:	Katy Hoskyn 0117 975 1311
SITE NAME:	Tump Barn bowl barrow, Didmarton		
DESIGNATION:	Scheduled Monument	LIST ENTRY NUMBER:	1016077
CONDITION:	Generally unsatisfactory with major localised problems	TREND:	Declining
PRINCIPAL VULNERABILITY:	Animal burrowing - extensive	NEW ENTRY?:	No
OWNER TYPE:	Private	CONTACT:	Katy Hoskyn 0117 975 1311
SITE NAME:	Camp at Upper Dowdeswell, Dowdeswell		
DESIGNATION:	Scheduled Monument, part in CA	LIST ENTRY NUMBER:	1003321
CONDITION:	Extensive significant problems	TREND:	Declining
PRINCIPAL VULNERABILITY:	Arable ploughing	NEW ENTRY?:	No
OWNER TYPE:	Mixed, multiple owners	CONTACT:	Katy Hoskyn 0117 975 1311
SITE NAME:	Hoar Stone long barrow, Duntisbourne Abbots		
DESIGNATION:	Scheduled Monument	LIST ENTRY NUMBER:	1018161
CONDITION:	Generally unsatisfactory with major localised problems	TREND:	Declining
PRINCIPAL VULNERABILITY:	Arable ploughing	NEW ENTRY?:	No
OWNER TYPE:	Private	CONTACT:	Katy Hoskyn 0117 975 1311

#### PRIORITY CATEGORIES

#### Immediate risk of further rapid deterioration or loss of fabric; no А

- B Immediate risk of further rapid deterioration or loss of fabric; solution agreed.
   C Slow decay; no solution agreed.

 D Slow decay; solution agreed but F not yet implemented.
 E Under repair or in fair to good repair, but no user identified; or under threat of vacancy with no obvious new user (applicable only to buildings capable of beneficial use) use).

Repair scheme in progress and (where applicable) end use or user identified; or functionally redundant buildings with new use agreed but not yet implemented.

NOTE Last year's priority category is shown in brackets (otherwise, New Entry is noted).

- CA Conservation Area LB Listed Building LPA Local Planning Authon NP National Park RPG Registered Park and 0 SM Scheduled Monumen UA Unitary Authority WHS World Heritage Site
  - Conservation Area Listed Building Local Planning Authority National Park Registered Park and Garden Scheduled Monument

## HERITAGE AT RISK 2022 / SOUTH WEST / COTSWOLD

SITE NAME:	Bowl barrow in Three Ash Belt, 460 metres north	east of Westwood	Farm, Edgeworth
DESIGNATION:	Scheduled Monument	LIST ENTRY NUMBER:	1016840
CONDITION:	Generally unsatisfactory with major localised problems	TREND:	Declining
PRINCIPAL VULNERABILITY:	Arable ploughing	NEW ENTRY?:	No
OWNER TYPE:	Private	CONTACT:	Katy Hoskyn 0117 975 1311
SITE NAME:	Icomb camp, Icomb		
DESIGNATION:	Scheduled Monument	LIST ENTRY NUMBER:	1003342
CONDITION:	Extensive significant problems	TREND:	Declining
PRINCIPAL VULNERABILITY:	Arable ploughing	NEW ENTRY?:	No
OWNER TYPE:	Mixed, multiple owners	CONTACT:	Katy Hoskyn 0117 975 1311
SITE NAME:	The Chessalls Roman town, Kingscote / Wotton-ur	nder-Edge	
DESIGNATION:	Scheduled Monument	LIST ENTRY NUMBER:	1018607
CONDITION:	Extensive significant problems	TREND:	Declining
PRINCIPAL VULNERABILITY:	Metal detecting - unlicensed	NEW ENTRY ?:	No
OWNER TYPE:	Private, multiple owners	CONTACT:	Katy Hoskyn 0117 975 1311
SITE NAME:	Summerhill prehistoric site, Naunton		
DESIGNATION:	Scheduled Monument	LIST ENTRY NUMBER:	1003339
CONDITION:	Extensive significant problems	TREND:	Declining
PRINCIPAL VULNERABILITY:	Arable ploughing	NEW ENTRY?:	No
OWNER TYPE:	Mixed, multiple owners	CONTACT:	Katy Hoskyn 0117 975 1311
SITE NAME:	Bowl barrow in Inlands Plantation, 650 metres sout	h of Hazleton Man	or Farm, Rodmarton
DESIGNATION:	Scheduled Monument	LIST ENTRY NUMBER:	1008788
CONDITION:	Extensive significant problems	TREND:	Declining
PRINCIPAL VULNERABILITY:	Animal burrowing - extensive	NEW ENTRY?:	No
OWNER TYPE:	Private	CONTACT:	Katy Hoskyn 0117 975 1311
SITE NAME:	Hullasey Grove medieval village site, Rodmarton		
DESIGNATION:	Scheduled Monument	LIST ENTRY NUMBER:	1003359
CONDITION:	Generally unsatisfactory with major localised problems	TREND:	Declining
PRINCIPAL VULNERABILITY:	Scrub/tree growth	NEW ENTRY?:	No
OWNER TYPE:	Private	CONTACT:	Katy Hoskyn 0117 975 1311
SITE NAME:	Bowl barrow 120 metres north of Home Farm, She	erborne	
DESIGNATION:	Scheduled Monument, RPG grade II, CA	LIST ENTRY NUMBER:	1017082
CONDITION:	Extensive significant problems	TREND:	Unknown
PRINCIPAL VULNERABILITY:	Arable ploughing	NEW ENTRY?:	No
OWNER TYPE:	Charity (heritage)	CONTACT:	Katy Hoskyn 0117 975 1311
SITE NAME:	South Cerney castle, South Cerney		
DESIGNATION:	Scheduled Monument	LIST ENTRY NUMBER:	1003422
CONDITION:	Generally unsatisfactory with major localised	TREND:	
	problems		Improving
PRINCIPAL VULNERABILITY:	Animal burrowing - extensive	NEW ENTRY?: CONTACT:	No Katy Hodaya 0117 975 1211
	Private		Katy Hoskyn 0117 975 1311
deterioration or loss of fabric; no	<ul> <li>D Slow decay; solution agreed but not yet implemented.</li> <li>E Under repair or in fair to good repair, but no user identified; or under threat of vacancy with no obvious new user (applicable only to buildings capable of beneficial use).</li> <li>F Repair scheme in progress a (where applicable) end use (user identified; or functional redundant buildings with ne agreed but not yet implemented).</li> </ul>	or Last year's prie lly shown in brack w use New Entry is r	ABBREVIATIONS CA Conservation Area LB Listed Building kets (otherwise, noted). NP National Park RPG Registered Park and Ga SM Scheduled Monument UA Unitary Authority WHS World Heritage Site

#### HERITAGE AT RISK 2022 / SOUTH WEST / COTSWOLD / FOREST OF DEAN

SITE NAME:	Four bowl barrows forming part of a round barrov Hill Farm, Upper Slaughter	v cemetery, and a l	ong barrow 550 metres NNE of Eyford
DESIGNATION:	Scheduled Monument	LIST ENTRY NUMBER:	1020987
CONDITION:	Extensive significant problems	TREND:	Declining
PRINCIPAL VULNERABILITY:	Arable ploughing	NEW ENTRY?:	No
OWNER TYPE:	Private, multiple owners	CONTACT:	Katy Hoskyn 0117 975 1311

# FOREST OF DEAN



	SITE NAME:	Blakeney United Reformed Church, Cinderford Road, Blakeney, Awre	Former non-conformist chapel, dated 1849. Remarkably complete and architecturally distinctive example of its type. Stonework repairs required.
	DESIGNATION:	Listed Building grade II*	
-	CONDITION:	Poor	
	OCCUPANCY:	N/A	
	PRIORITY CATEGORY:	C (C)	
- AD-SA	OWNER TYPE:	Private	
	LIST ENTRY NUMBER:	86386	Contact: Katy Hoskyn 0117 975 1311

© Historic England Archive

	SITE NAME:	Gunns Mill Furnace, Littledean	Formerly a C17 charcoal blast furnace and later an C18
All horse	DESIGNATION:	Scheduled Monument and Listed Building grade II*	paper mill. Now unused and in perilous condition, despite some emergency holding repairs. The Forest of Dean Building Preservation Trust is working with Historic
	CONDITION:	Very bad	England to secure the future of the building. Funding to date has completed various surveys and improved the
	OCCUPANCY:	Vacant/not in use	landscape and setting. The mill wheel pit structure was
	PRIORITY CATEGORY:	B (B)	repaired wth Historic England Repair grant aid in 2020 and the collapsing north wall in 2021. Surveys of the roof
	OWNER TYPE:	Charity (heritage)	strructures are scheduled to develop the repair of the timber-framed elements.
istoric England Archive	LIST ENTRY NUMBER:	1002080 and 1186479	Contact: Melanie Barge 0117 975 1300

© His

-

		Contact. Theidnie Daige of 17 773 1300
SITE NAME:	Lydney Docks and Harbour, Naas Lane, Lydney	The docks and harbour date from c1810 to 1821 and were once the main commercial port serving industry in the
DESIGNATION:	Scheduled Monument and Listed Building grade II	district. The Inner Basin is still in poor condition and needs extensive repairs. The Environment Agency has advertised the site and selected a preferred bidder to take over the
CONDITION:	Poor	ownership of the site. The final details of this sale are still being resolved. A local partnership group through the Local
OCCUPANCY:	N/A	Authority are looking for funding to repair some structures
PRIORITY CATEGORY:	C (C)	and enhance the visitor experience of the site. Work has also been on-going to clear and control vegetation on the
OWNER TYPE:	Government or agency	site.
LIST ENTRY NUMBER:	1002079 and 1338556	Contact: Melanie Barge 0117 975 1300

© Historic England



	SITE NAME:	Tithe Barn, Highleadon Court, Rudford and Highleadon	C15 or early C16 tithe barn built for the Abbey of St Peter, Gloucester. The roof is sound, but the framing and infill
	DESIGNATION:	Listed Building grade II*	panels are deteriorating. Used for agricultural storage. Some maintenance has been undertaken.
1P	CONDITION:	Poor	
	OCCUPANCY:	Part occupied/part in use	
and the second second	PRIORITY CATEGORY:	C (C)	
	OWNER TYPE:	Private	
	LIST ENTRY NUMBER:	1152574	Contact: Chris Miners 0117 975 1355

© Historic England Archive

PRIORITY	CATEGORIES

- Immediate risk of further rapid deterioration or loss of fabric; no А
- solution agreed. Immediate risk of further rapid deterioration or loss of fabric; В solution agreed but not yet implemented.
- C Slow decay; no solution agreed.
- Slow decay; solution agreed but F not yet implemented.

D

Е

use).

Under repair or in fair to good repair, but no user identified; or under threat of vacancy with no obvious new user (applicable only to buildings capable of beneficial

Repair scheme in progress and (where applicable) end use or user identified; or functionally redundant buildings with new use agreed but not yet implemented.

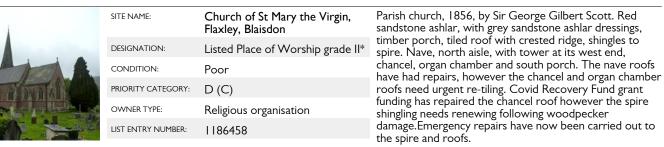
NOTE Last year's priority category is shown in brackets (otherwise, New Entry is noted).

# ABBREVIATIONS

- CA
- LB LPA
- Conservation Area Listed Building Local Planning Authority National Park NP RPG
  - Registered Park and Garden Scheduled Monument
- SM

UA Unitary Authority WHS World Heritage Site

#### HERITAGE AT RISK 2022 / SOUTH WEST / FOREST OF DEAN



© Historic England



SITE NAME:	Church of St Michael and All Angels, Blaisdon	Parish church, C15 tower, the rest rebuilt 1867-9 by FR Kempson of Hereford in the Early English style. Tower thin
DESIGNATION:	Listed Place of Worship grade II	coursed rubble, church squared red Forest stone with Bath stone ashlar dressings; slate roof. West tower, four-bay
CONDITION:	Poor na	nave, with north aisle, chancel with vestry, south entrance porch. The damp penetration into the church stonework a
PRIORITY CATEGORY:	C (C)	both high and low level put the building at risk. A Listed
OWNER TYPE:	Religious organisation	Places of Worship Roof Repairs Grant was accepted in 2015 for repairs which have addressed some of the issues.
LIST ENTRY NUMBER:	1299195	Contact: Chris Miners 0117 975 1355

Contact: Chris Miners 0117 975 1355

© Historic England

	SITE NAME:	Church of St Saviour, Redbrook, Newland	Small parish church, now sharing community hall uses, by JP Seddon in 1873. Nave with south porch and chancel with
	DESIGNATION:	Listed Place of Worship grade II	south chapel and bellcote; in red sandstone with buff limestone dressings. The limestone and sandstone mix has
VEL N	CONDITION:	Poor	been auto-destructive with severe erosion of the sandstone on the north wall and to the limestone on the
	PRIORITY CATEGORY:	D (A)	dressings on the south side. The tiled roof on the south
	OWNER TYPE:	Religious organisation	nave pitch has slipped or missing tiles. Stonework repairs are now ongoing.
	LIST ENTRY NUMBER:	1212814	Contact: Chris Miners 0117 975 1355

© Historic England

SITE NAME:White/iff Iron Works, ColefordDESIGNATION:Scheduled MonumentISTE NTRY NUMBER:1021420CONDITION:Extensive significant problemsTREND:DecliningPINICIPAL VULNERABILITY:Deterioration - in need of managementNEW ENTRY:NeOWNER TYPE:Charity (heritage)ConTACT:Melane Barge 0117 975 1300SISTE NAME:Offa' Dyte: section in Caswell Wood, 280 metre:Tetenton1020601DESIGNATION:Scheduled MonumentISTE NTRY NUMBER:1020601CONDITION:Scheduled MonumentISTE NAME:NoOWNER TYPE:Visitor erosion - extensiveNEW ENTRY:NoOWNER TYPE:Mixed, multiple ownersCONTACT:Kay Hoskyn 0117 975 1311DESIGNATION:Scheduled MonumentISTE NTRY NUMBER:1020639OWNER TYPE:Offa' Dyte: section in Chapelhouse Wood, 240:Kay Hoskyn 0117 975 1311OWNER TYPE:Scheduled MonumentISTE NTRY NUMBER:1020639OWNER TYPE:Scheduled MonumentISTE NTRY NUMBER:1020639ONDITION:Scheduled MonumentISTE NTRY NUMBER:NoONDITION:Scheduled MonumentISTE					
CONDITION:Extensive significant problemsTREND:DecliningPRINCIPAL VULNERABILITY:Deterioration - in need of managementNEW ENTRY?:NoOWNER TYPE:Charity (heritage)CONTACT:Melanie Barge 0117 975 1300SITE NAME:Offa's Dyke: section in Caswell Wood, 280 metres west of Beeches Farm, TidenhamDESIGNATION:Scheduled MonumentLIST ENTRY NUMBER:1020601CONDITION:Generally satisfactory but with significant localised problemsTREND:DecliningPRINCIPAL VULNERABILITY:Visitor erosion - extensiveNEW ENTRY?:NoOWNER TYPE:Mixed, multiple ownersCONTACT:Katy Hoskyn 0117 975 1311SITE NAME:Offa's Dyke: section in Chapelhouse Wood, 240WEVTERY?:NoOWNER TYPE:Offa's Dyke: section in Chapelhouse Wood, 240UST ENTRY NUMBER:1020639SITE NAME:Offa's Dyke: section in Chapelhouse Wood, 240UST ENTRY NUMBER:1020639SITE NAME:Offa's Dyke: section in Chapelhouse Wood, 240UST ENTRY NUMBER:1020639SITE NAME:Offa's Dyke: section in Chapelhouse Wood, 240UST ENTRY NUMBER:1020639SITE NAME:Offa's Dyke: section in Chapelhouse Wood, 240UST ENTRY NUMBER:1020639CONDITION:Generally unsatisfactory with major localised problemsTREND:DecliningCONDITION:Scrub/tree growthNEW ENTRY?No	SITE NAME:	Whitecliff Iron Works, Coleford			
PRINCCIPAL VULNERABILITY:Deterioration - in need of managementNEW ENTRY:NoOWNER TYPE:Charity (heritage)CONTACT:Melanie Barge 0117 975 1300SITE NAME:Offa's Dyke: section in Caswell Wood, 280 metres + st of Beeches + st of BeechesIdentityDESIGNATION:Scheduled MonumentLIST ENTRY NUMBER:1020601condition:Generally satisfactory but with significant localised problemsTREND:DecliningPRINCIPAL VULNERABILITY:Visitor erosion - extensiveNEW ENTRY:NoOWNER TYPE:Offa's Dyke: section in Chapelhouse Wood, 240 metresKaty Hoskyn 0117 975 1311SITE NAME:Offa's Dyke: section in Chapelhouse Wood, 240 metresIDE ENTRY NUMBER:1020639CONDITION:Scheduled MonumentLIST ENTRY NUMBER:1020639condition:Generally unsatisfactory with major localised problemsTREND:Decliningcondition:Scheduled MonumentLIST ENTRY NUMBER:1020639condition:Scheduled MonumentLIST ENTRY NUMBER:IDE Condition:condition:Scheduled MonumentNEW ENTRY:Nocondition:Scheduled MonumentNEW ENTRY:Nocondition:Scheduled MonumentNEW	DESIGNATION:	Scheduled Monument	LIST ENTRY NUMBER:	1021420	
OWNER TYPE:       Charity (heritage)       CONTACT:       Melanie Barge 0117 975 1300         SITE NAME:       Offa's Dyke: section in Caswell Wood, 280 metres west of Beeches Farm, Tidenham         DESIGNATION:       Scheduled Monument       LIST ENTRY NUMBER:       1020601         CONDITION:       Generally satisfactory but with significant localised problems       TREND:       Declining         PRINCIPAL VULNERABILITY:       Visitor erosion - extensive       No       No         OWNER TYPE:       Offa's Dyke: section in Chapelhouse Wood, 240       Katy Hoskyn 0117 975 1311         SITE NAME:       Offa's Dyke: section in Chapelhouse Wood, 240       Katy Hoskyn 0117 975 1311         SITE NAME:       Offa's Dyke: section in Chapelhouse Wood, 240       LIST ENTRY NUMBER:       1020639         CONDITION:       Scheduled Monument       LIST ENTRY NUMBER:       1020639         DESIGNATION:       Scheduled Monument       LIST ENTRY NUMBER:       1020639         CONDITION:       Generally unsatisfactory with major localised problems       TREND:       Declining         Problems       Scrub/tree growth       NEW ENTRY:       No	CONDITION:	Extensive significant problems	TREND:	Declining	
SITE NAME:Offa's Dyke: section in Caswell Wood, 280 metres west of Beeches Farm, TidenhamDESIGNATION:Scheduled MonumentUST ENTRY NUMBER:1020601cONDITION:Generally satisfactory but with significant localised problemsTREND:DecliningPRINCIPAL VULNERABILITY:Visitor erosion - extensiveNEW ENTRY?:NoOWNER TYPE:Mixed, multiple ownersCONTACT:Katy Hoskyn 0117 975 1311SITE NAME:Offa's Dyke: section in Chapelhouse Wood, 240Everestion Ground, TidenhamDESIGNATION:Scheduled MonumentLIST ENTRY NUMBER:1020639condition:Generally unsatisfactory with major localised problemsTREND:DecliningPRINCIPAL VULNERABILITY:Scrub/tree growthNEW ENTRY?:No	PRINCIPAL VULNERABILITY:	Deterioration - in need of management	NEW ENTRY?:	No	
DESIGNATION:Scheduled MonumentLIST ENTRY NUMBER:1020601CONDITION:Generally satisfactory but with significant localised problemsTREND:DecliningPRINCIPAL VULNERABILITY:Visitor erosion - extensiveNEW ENTRY:NoOWNER TYPE:Mixed, multiple ownersCONTACT:Katy Hoskyn 0117 975 1311SITE NAME:Offa's Dyke: section in Chapelhouse Wood, 240LIST ENTRY NUMBER:1020639ODESIGNATION:Scheduled MonumentLIST ENTRY NUMBER:1020639CONDITION:Generally unsatisfactory with major localised problemsTREND:DecliningPRINCIPAL VULNERABILITY:Scrub/tree growthNEW ENTRY:No	OWNER TYPE:	Charity (heritage)	CONTACT:	Melanie Barge 0117 975 1300	
CONDITION:Generally satisfactory but with significant localised problemsTREND:DecliningPRINCIPAL VULNERABILITY:Visitor erosion - extensiveNEW ENTRY?:NoOWNER TYPE:Mixed, multiple ownersCONTACT:Katy Hoskyn 0117 975 1311SITE NAME:Offa's Dyke: section in Chapelhouse Wood, 240Everation Ground, TidenhamDESIGNATION:Scheduled MonumentUST ENTRY NUMBER:1020639CONDITION:Generally unsatisfactory with major localised problemsTREND:DecliningPRINCIPAL VULNERABILITY:Scrub/tree growthNEW ENTRY?:No	SITE NAME:	Offa's Dyke: section in Caswell Wood, 280 metres	west of Beeches F	arm, Tidenham	
CONDITION:problemsproblemsPRINCIPAL VULNERABILITY:Visitor erosion - extensiveNEW ENTRY?:NoOWNER TYPE:Mixed, multiple ownersCONTACT:Katy Hoskyn 0117 975 1311SITE NAME:Offa's Dyke: section in Chapelhouse Wood, 240 metres west of the Receasion Ground, TidenhamDESIGNATION:Scheduled MonumentLIST ENTRY NUMBER:1020639CONDITION:Generally unsatisfactory with major localised problemsTREND:DecliningPRINCIPAL VULNERABILITY:Scrub/tree growthNEW ENTRY?:No	DESIGNATION:	Scheduled Monument	LIST ENTRY NUMBER:	1020601	
OWNER TYPE:Mixed, multiple ownersCONTACT:Katy Hoskyn 0117 975 1311SITE NAME:Offa's Dyke: section in Chapelhouse Wood, 240 metres west of the Recreation Ground, TidenhamDESIGNATION:Scheduled MonumentLIST ENTRY NUMBER:1020639CONDITION:Generally unsatisfactory with major localised problemsTREND:DecliningPRINCIPAL VULNERABILITY:Scrub/tree growthNEW ENTRY?:No			TREND:	Declining	
SITE NAME:       Offa's Dyke: section in Chapelhouse Wood, 240 mers west of the Recreation Ground, Tidenham         DESIGNATION:       Scheduled Monument       IST ENTRY NUMBER:       1020639         CONDITION:       Generally unsatisfactory with major localised problems       TREND:       Declining         PRINCIPAL VULNERABILITY:       Scrub/tree growth       NEW ENTRY?:       No	PRINCIPAL VULNERABILITY:	BUITY: Visitor erosion - extensive		No	
DESIGNATION:     Scheduled Monument     LIST ENTRY NUMBER:     1020639       CONDITION:     Generally unsatisfactory with major localised problems     TREND:     Declining       PRINCIPAL VULNERABILITY:     Scrub/tree growth     NEW ENTRY?:     No	OWNER TYPE: Mixed, multiple owners		CONTACT:	Katy Hoskyn 0117 975 1311	
CONDITION:     Generally unsatisfactory with major localised problems     TREND:     Declining       PRINCIPAL VULNERABILITY:     Scrub/tree growth     NEW ENTRY?:     No	SITE NAME:	Offa's Dyke: section in Chapelhouse Wood, 240 m	etres west of the F	Recreation Ground, Tidenham	
problems     Intend:     Declining       PRINCIPAL VULNERABILITY:     Scrub/tree growth     NEW ENTRY:     No			LIST ENTRY NUMBER:	1020639	
	CONDITION:		TREND:	Declining	
OWNER TYPE: Private, multiple owners CONTACT: Katy Hoskyn 0117 975 1311	PRINCIPAL VULNERABILITY:	PRINCIPAL VULNERABILITY: Scrub/tree growth		No	
	OWNER TYPE:	Private, multiple owners	CONTACT:	Katy Hoskyn 0117 975 1311	

## PRIORITY CATEGORIES

#### Immediate risk of further rapid deterioration or loss of fabric; no А

D

Е

- solution agreed. Immediate risk of further rapid deterioration or loss of fabric; В solution agreed but not yet implemented.
- C Slow decay; no solution agreed.

Slow decay; solution agreed but F not yet implemented.

Under repair or in fair to good repair, but no user identified; or under threat of vacancy with no obvious new user (applicable only to buildings capable of beneficial use).

Repair scheme in progress and (where applicable) end use or user identified; or functionally redundant buildings with new use agreed but not yet implemented.

NOTE Last year's priority category is shown in brackets (otherwise, New Entry is noted).

- CA
- LB LPA
- Conservation Area Listed Building Local Planning Authority National Park NP
- RPG Registered Park and Garden Scheduled Monument
- SM
- UA WHS Unitary Authority World Heritage Site

#### HERITAGE AT RISK 2022 / SOUTH WEST / FOREST OF DEAN / GLOUCESTER

SITE NAME:	Offa's Dyke: section in Lippets Grove, 680 metres	WSW of Beeches	Farm, Tidenham
DESIGNATION:	Scheduled Monument	LIST ENTRY NUMBER:	1020602
CONDITION:	Generally unsatisfactory with major localised problems	TREND:	Declining
PRINCIPAL VULNERABILITY:	Animal burrowing - Badger - moderate	NEW ENTRY?:	No
OWNER TYPE:	Government or agency	CONTACT:	Katy Hoskyn 0117 975 1311
SITE NAME:	Offa's Dyke: section in Passage Grove, 660 metres	west of Sheepcot,	Tidenham
DESIGNATION:	Scheduled Monument	LIST ENTRY NUMBER:	1020603
CONDITION:	Generally satisfactory but with significant localised problems	TREND:	Declining
PRINCIPAL VULNERABILITY:	Animal burrowing - extensive	NEW ENTRY?:	No
OWNER TYPE:	Mixed, multiple owners	CONTACT:	Katy Hoskyn 0117 975 1311
SITE NAME:	Offa's Dyke: section in Worgan's Wood, 800 metres west of Chase Farm, Tidenham		
DESIGNATION:	Scheduled Monument	LIST ENTRY NUMBER:	1020605
CONDITION:	Generally satisfactory but with significant localised problems	TREND:	Improving
PRINCIPAL VULNERABILITY:	Animal burrowing - moderate	NEW ENTRY?:	No
OWNER TYPE:	Government or agency	CONTACT:	Katy Hoskyn 0117 975 1311
SITE NAME:	Roman villa 600 yards (550 metres) south west of	Woolaston Station	, Woolaston
DESIGNATION:	Scheduled Monument	LIST ENTRY NUMBER:	1004860
CONDITION:	Extensive significant problems	TREND:	Declining
PRINCIPAL VULNERABILITY:	Arable ploughing	NEW ENTRY?:	No
OWNER TYPE:	Mixed, multiple owners	CONTACT:	Katy Hoskyn 0117 975 1311

# GLOUCESTER

i.	SITE NAME:	Church of St Nicholas, Westgate Street	Large urban church made redundant in 1971 and vested with the Churches Conservation Trust in 1975. Nave and
5	DESIGNATION:	Listed Building grade I, CA	flanking aisles with west tower sumounted by a truncated leaning stone spire. C12 origins with mostly C13 fabric and
	CONDITION:	Poor	a C15 tower. The roof structure needs urgent structural repair and slate roof coverings have come to the end of
the second	OCCUPANCY:	Vacant/not in use	their life.
12	PRIORITY CATEGORY:	C (C)	
- B CEN	OWNER TYPE:	Charity (heritage)	
	LIST ENTRY NUMBER:	1245083	Contact: Chris Miners 0117 975 1355



1	SITE NAME:	Folk Museum (Bishop Hoopers Lodging), 99 and 101, Westgate Street	C17 town house and shop converted together with the neighbouring no. 103 Westgate Street to a Local Authority Folk Museum, now in the care of Gloucester Civic Trust.
	DESIGNATION:	Listed Building grade II*, CA	Three storey jettied timber framed building, Two bays width with hipped tiled roofs with close studded wall
	CONDITION:	Poor	framing to the street elevation. The timber framing needs repair and important internal wall paintings are at risk.
	OCCUPANCY:	Part occupied/part in use	
	PRIORITY CATEGORY:	C (New entry)	
	OWNER TYPE:	Charity (heritage)	
	LIST ENTRY NUMBER:	1245071	Contact: Chris Miners 0117 975 1355

© Historic England

© Historic England

# PRIORITY CATEGORIES

- Immediate risk of further rapid deterioration or loss of fabric; no А
- Immediate risk of further rapid deterioration or loss of fabric; solution agreed but not yet В implemented.
- C Slow decay; no solution agreed.

 D Slow decay; solution agreed but F not yet implemented.
 E Under repair or in fair to good repair, but no user identified; or under threat of vacancy with no obvious new user (applicable only to buildings capable of beneficial use) use).

Repair scheme in progress and (where applicable) end use or user identified; or functionally redundant buildings with new use agreed but not yet implemented.

NOTE Last year's priority category is shown in brackets (otherwise, New Entry is noted).

- CA Conservation Area LB Listed Building LPA Local Planning Authon NP National Park RPG Registered Park and 0 SM Scheduled Monumen UA Unitary Authority WHS World Heritage Site
  - Conservation Area Listed Building Local Planning Authority National Park Registered Park and Garden Scheduled Monument

#### HERITAGE AT RISK 2022 / SOUTH WEST / GLOUCESTER

A	SITE NAME:	Folk Museum, 103, Westgate Street	C17 town house and shop converted together with the neighbouring nos 99 & 101 Westgate Street, to a Local	
	DESIGNATION:	Listed Building grade II*, CA	Authority Folk Museum, now in the care of Gloucester Civic Trust. Three storey jettied timber-framed building,	
	CONDITION:	Poor	Two bays width with gabled tiled roofs with close studded wall framing to the street elevation. The timber framing	
	OCCUPANCY:	Part occupied/part in use	needs repair and important internal wall paintings are at	
	PRIORITY CATEGORY:	C (New entry)	risk.	
	OWNER TYPE:	Charity (heritage)		
) Historic England	LIST ENTRY NUMBER:	1245075	Contact: Chris Miners 0117 975 1355	
	SITE NAME:	New Inn, 16, 18 and 20, Northgate Street	Mid C15 inn. Four timber-framed ranges around a central courtyard forming the most complete example of a	
	DESIGNATION:	Listed Building grade I, CA	medieval courtyard inn with galleries. In partial use but areas of the building are in poor repair due to long periods	
	CONDITION:	Poor	of neglect. Some repairs and maintenance ongoing with current owners. Repairs following a fire in 2018 have	
	OCCUPANCY:	Occupied/in use	highlighted the poor condition of the building. Repair	
	PRIORITY CATEGORY:	C (C)	especially needed to the timber frame along the north elevation.	
	OWNER TYPE:	Commercial company		
) Gloucester City Council	LIST ENTRY NUMBER:	1245714	Contact: Chris Miners 0117 975 1355	
	SITE NAME:	Llanthony Priory, remains of precinct wall north of Inner Gatehouse, Llanthony Road, Gloucester	Stone and brick wall on the west and north sides of the Outer Court of the former Augustinian Priory. Built in the C15, it was rebuilt or extended in the C17 and C18. The Llanthony Priory Trust successfully bid for National Lottery	
A Part	DESIGNATION:	Scheduled Monument and Listed Buildings - 6 grade I, LB grade II, part in CA	Heritage Fund grant and repair works to most of the Prior site are now complete. This length of wall will remain unrepaired for the short term due to budget constraints.	
	CONDITION:	Poor		
	OCCUPANCY:	N/A		
Gloucester City Council	PRIORITY CATEGORY:	C (C)		
	OWNER TYPE:	Charity (heritage)		
	LIST ENTRY NUMBER:	1002091 and 1271693; 1271697; 1271694; 1271696; 1271695; 1271698	Contact: Chris Miners 0117 975 1355	



SITE NAME:	The Fleece Hotel, 19, Westgate Street, Gloucester	C15 timber-framed range most recently occupied as the Fleece Hotel. The building was vacant for some time. It is in
DESIGNATION:	Listed Building grade I, CA	poor repair, with some internal decay. A series of opening up works were carried out early summer 2010 to provide
CONDITION:	Poor	more information on the condition. Ownership passed to Gloucester City Council in 2011 and through the High
OCCUPANCY:	Vacant/not in use	Street Heritage Action Zone have secured funding
PRIORITY CATEGORY:	D (D)	including Levelling-Up for major conservation works and eventual conversion to a boutique hotel.
OWNER TYPE:	Local authority	
LIST ENTRY NUMBER:	1245447	Contact: Stephen Guy 0117 975 0725

© Historic England



	SITE NAME:	Old Judges House, 26, Westgate Street, Gloucester	Late C15 timber-framed merchant house, greatly enlarger and remodelled in late C16/early C17. Refronted and
	DESIGNATION:	Listed Building grade I, CA	altered internally c1815. Operated as seed merchant for c100 years until 1989, then partly occupied as bookshop,
	CONDITION:	Poor	before becoming vacant. Whilst some repairs have been undertaken, there remain many areas which require
	OCCUPANCY:	Part occupied/part in use	attention, particularly the roof and significant joinery. The
	PRIORITY CATEGORY:	D (D)	upper floors are now accessible via a new lift, The owners are seeking match funding for roof repairs through
	OWNER TYPE:	Commercial company	Gloucester's High Street Heritage Action Zone scheme.
	LIST ENTRY NUMBER:	1245450	Contact: Stephen Guy 0117 975 0725

© Historic England

## PRIORITY CATEGORIES

- Immediate risk of further rapid deterioration or loss of fabric; no А
- Immediate risk of further rapid deterioration or loss of fabric; solution agreed but not yet В implemented.
- C Slow decay; no solution agreed.
- Slow decay: solution agreed but F not yet implemented. Under repair or in fair to good repair, but no user identified; or under threat of vacancy with no obvious new user (applicable only to buildings capable of beneficial use) use).

D

Е

- Repair scheme in progress and (where applicable) end use or user identified; or functionally redundant buildings with new use agreed but not yet implemented.
- NOTE Last year's priority category is shown in brackets (otherwise, New Entry is noted).

## ABBREVIATIONS

- CA LB
- LPA NP RPG SM
- Conservation Area Listed Building Local Planning Authority National Park Registered Park and Garden Scheduled Monument

UA Unitary Authority WHS World Heritage Site

#### HERITAGE AT RISK 2022 / SOUTH WEST / GLOUCESTER / STROUD

â	SITE NAME:	Christ Church, Brunswick Road, Gloucester	Urban church built 1823 by Rickman and Hutchinson; West front remodelled iin the French Romanesque style with
COOC -	DESIGNATION:	Listed Place of Worship grade II, CA	terra cotta detailing 1899-1900 by H A Prothero. Orientated north-west to south-east and includes a nave of seven bays, a sanctuary with projecting polygonal apse,
	CONDITION:	Poor	north vestry and west gallery. The west front comprises an added wide bay. Stuccoed brick with vermilion terracotta
And distances of districtions will	PRIORITY CATEGORY:	D (D)	and grey roughcast dressings. The roof is clad in slate. Long
	OWNER TYPE:	Religious organisation	term water ingress has manifested itself with significant falls of plaster.at high level. A Covid Recovery Fund Grant has
	LIST ENTRY NUMBER:	1245963	developed a repair project.
© Historic England			Contact: Chris Miners 0117 975 1355

SITE NAME:	Barton Street, Gloucester		
DESIGNATION:	Conservation Area, 5 LBs	NEW ENTRY ?:	No
CONDITION:	Very bad	TREND:	Deteriorating
VULNERABILITY:	Medium	CONTACT:	Charlotte Bowles-Lewis (LPA) 01452 396855

# STROUD

	SITE NAME:	Main building at Stanley Mills, Ryeford, King's Stanley	Woollen mill, 1813. Ancillary building (grade II) is in poor condition and part occupied. Roof repaired with Historic
	DESIGNATION:	Listed Building grade I, CA	England grant. A proposal for repair and conservation was granted consent in 2011. The planning permission has been
	CONDITION:	Fair	implemented by a commencement on the factory building and the enabling development has now also started on site.
	OCCUPANCY:	Part occupied/part in use	Main works to the mill are yet to begin and condition is
	PRIORITY CATEGORY:	D (D)	deteriorating. Temporary repairs were carried out to areas of the roof following heritage crime in 2017.
- Ca	OWNER TYPE:	Commercial company	
oric England	LIST ENTRY NUMBER:	1171285	Contact: Stephen Guy 0117 975 0725

© Historic England



SITE NAME:	St Mary's House, London Road, Minchinhampton	and late C17. Roof in exceptionally poor condition and h been covered with tarpaulin for over 30 years. There are
DESIGNATION:	Listed Building grade II*, CA	signs of detachment of the shell hood over the front door
CONDITION:	Poor	and external joinery continues to deteriorate. The property has recently changed ownership and the local planning
OCCUPANCY:	Part occupied/part in use	authority aims to engage with the owner to seek remedial
PRIORITY CATEGORY:	A (A)	and longer term repairs.
OWNER TYPE:	Private	
LIST ENTRY NUMBER:	1091156	Contact: Stephen Guy 0117 975 0725

© Historic England Archive



© Historic England

	SITE NAME:	Old Mill Building at Longfords Mills, Avening Valley, Minchinhampton	Centrepiece of an extensive industrial complex, from 1766. This is one of two buildings on site to remain vacant after a residential redevelopment that has refurbished and re-used
hall	DESIGNATION:	Listed Building grade II*, CA	the rest of the complex. Repairs and conservation proposals are being explored by a local Trust.
	CONDITION:	Fair	
N.	OCCUPANCY:	Vacant/not in use	
1.00	PRIORITY CATEGORY:	D (D)	
1 mar	OWNER TYPE:	Commercial company	
	LIST ENTRY NUMBER:	1305339	Contact: Katy Hoskyn 0117 975 1311

## PRIORITY CATEGORIES

- Immediate risk of further rapid deterioration or loss of fabric; no А
- Immediate risk of further rapid deterioration or loss of fabric; solution agreed but not yet В implemented.
- C Slow decay; no solution agreed.

 D Slow decay: solution agreed but F not yet implemented.
 E Under repair or in fair to good repair, but no user identified; or under threat of vacancy with no obvious new user (applicable only to buildings capable of beneficial use) use).

# Repair scheme in progress and (where applicable) end use or user identified; or functionally redundant buildings with new use agreed but not yet implemented.

NOTE Last year's priority category is shown in brackets (otherwise, New Entry is noted).

# ABBREVIATIONS

- CA LB
- LPA NP RPG SM
- Conservation Area Listed Building Local Planning Authority National Park Registered Park and Garden Scheduled Monument

- UA Unitary Authority WHS World Heritage Site

#### HERITAGE AT RISK 2022 / SOUTH WEST / STROUD

	SITE NAME:	Woodchester Mansion, Woodchester	Mansion c1854-68 incorporating a magnificent private chapel. The Woodchester Mansion Trust was formed in	
	DESIGNATION:	Listed Building grade I, RPG grade II	1989 to do a continuous programme of conservation and display of the uncompleted Gothic-style masterpiece. In 1991 a protective scaffold was built to cover the leaking	
	CONDITION:	Very bad	roof of the chapel. The scaffold is now decaying and unsafe. Other adjacent roofs then developed serious faults. The	
	OCCUPANCY:	Vacant/not in use	east range roofs and north range chimneys have just been	
	PRIORITY CATEGORY:	A (A)	repaired with Historic England and Historic Houses Foundation grant aid but the chapel and other roofs are	
	OWNER TYPE:	Charity (heritage)	steadily deteriorating.	
© Historic England	LIST ENTRY NUMBER:	1340703	Contact: Chris Miners 0117 975 1355	
	SITE NAME:	Church of St Mary, Church Road, Arlingham	Large rural church in a small village. West tower, nave and east chancel with a south entrance porch. CI4, restored	
	SITE NAME: DESIGNATION:		east chancel with a south entrance porch. C14, restored c1868 and with north vestry of 1864. Roughcast faced, with ashlar tower and dressings. Stone slate roofs with	
		Road, Arlingham Listed Place of Worship grade I,	east chancel with a south entrance porch. C14, restored c1868 and with north vestry of 1864. Roughcast faced, with ashlar tower and dressings. Stone slate roofs with coped verges. Three-stage tower with stepped diagonal buttresses, with parapet of pierced trefoils, and pitched	
	DESIGNATION:	Road, Arlingham Listed Place of Worship grade I, CA	east chancel with a south entrance porch. C14, restored c1868 and with north vestry of 1864. Roughcast faced, with ashlar tower and dressings. Stone slate roofs with coped verges. Three-stage tower with stepped diagonal	
	DESIGNATION: CONDITION:	Road, Arlingham Listed Place of Worship grade I, CA Poor	east chancel with a south entrance porch. C14, restored c1868 and with north vestry of 1864. Roughcast faced, with ashlar tower and dressings. Stone slate roofs with coped verges. Three-stage tower with stepped diagonal buttresses, with parapet of pierced trefoils, and pitched roof. The south roof slopes are badly in need of repair. A	
© Historic England	DESIGNATION: CONDITION: PRIORITY CATEGORY:	Road, Arlingham Listed Place of Worship grade I, CA Poor D (C)	east chancel with a south entrance porch. C14, restored c1868 and with north vestry of 1864. Roughcast faced, with ashlar tower and dressings. Stone slate roofs with coped verges. Three-stage tower with stepped diagonal buttresses, with parapet of pierced trefoils, and pitched roof. The south roof slopes are badly in need of repair. A	



	SITE NAME:	Church of St Mary the Virgin, Church Lane, Berkeley	Parish church. C12 foundation on probable site of important early medieval minster church, altered in C13 and C15, and in C19. Random coursed rubblestone, roc with coped verges and cross finials. Nave and aisles of	
-	DESIGNATION:	Listed Place of Worship grade I, CA	and C15, and in C19. Random coursed rubblestone, roofs with coped verges and cross finials. Nave and aisles of seven bays with clerestory windows to south only, north	
	CONDITION:	Very bad	porch, lower chancel with flanking chapels. The roof has been extensively repaired. The extensive interior wall	
	PRIORITY CATEGORY:	C (C)	paintings continue to decay.	
	OWNER TYPE:	Religious organisation		
10	LIST ENTRY NUMBER:	30458	Contact: Chris Miners 0117 975 1355	

© Historic England

SIT	SITE NAME:	Church of St Michael and Angels, Eastington	Anglican parish church. C14, Nave rebuilt circa 1500 and south aisle added in early C16 by Duke of Buckingham,
	DESIGNATION:	Listed Place of Worship grade II*, CA	north porch 1652, C19 vestry; restored 1851, including lengthening of chancel, and 1885. Valley gutters have been repaired but the roof finishes still require repair.
	CONDITION:	Poor	
	PRIORITY CATEGORY:	C (New entry)	
	OWNER TYPE:	Religious organisation	
	LIST ENTRY NUMBER:	528	Contact: Chris Miners 0117 975 1355
oht			

© HE staff copyright

n isolated site. stone with limestone
onework with many

© Historic England

# PRIORITY CATEGORIES

- Immediate risk of further rapid deterioration or loss of fabric; no А
- Immediate risk of further rapid deterioration or loss of fabric; solution agreed but not yet В
- implemented. C Slow decay; no solution agreed.

 D Slow decay; solution agreed but F not yet implemented.
 E Under repair or in fair to good repair, but no user identified; or under threat of vacancy with no obvious new user (applicable only to buildings capable of beneficial use) use).

Repair scheme in progress and (where applicable) end use or user identified; or functionally redundant buildings with new use agreed but not yet implemented.

NOTE Last year's priority category is shown in brackets (otherwise, New Entry is noted).

- CA Conservation Area LB Listed Building LPA Local Planning Authon NP National Park RPG Registered Park and 0 SM Scheduled Monumen UA Unitary Authority WHS World Heritage Site
  - Conservation Area Listed Building Local Planning Authority National Park Registered Park and Garden Scheduled Monument

## HERITAGE AT RISK 2022 / SOUTH WEST / STROUD

	SITE NAME:	Church of St James, Fretherne with Saul	Church said to date originally from 1140, with elements from C15 and C16. Enlarged and restored at different
	DESIGNATION:	Listed Place of Worship grade II*, CA	times in C19. Roof coverings, which vary from stone sla on some areas to concrete tiles on others, are in very b condition. The rainwater goods need repairing and replacing where previous patch repairs have failed. The stonework of the tower is delaminated in places.
	CONDITION:	Very bad	
	PRIORITY CATEGORY:	C (C)	
	OWNER TYPE:	Religious organisation	
200	LIST ENTRY NUMBER:	1090510	Contact: Chris Miners 0117 975 1355
storic England			

21 3	SITE NAME:       Church of St Giles, High Street, Hillesley, Hillesley and Tresham       Church, 1851 by Reverend B Perkins, Vicar of Wotton Under Edge, in Early English style. Coursed rubble with freestone dressing; Cotswold stone slate roofs. Nave with clerestory, north and south aisles, chancel and south porch.         DESIGNATION:       PRIORITY CATEGORY:       A (A)		
	DESIGNATION:	Listed Place of Worship grade II	clerestory, north and south aisles, chancel and south porch.
	CONDITION:	Poor	The roofs at east end of the church have stone slates in bad
ALTI ILLA	PRIORITY CATEGORY:	A (A)	
	OWNER TYPE:	Religious organisation	
	LIST ENTRY NUMBER:	1129364	Contact: Chris Miners 0117 975 1355

© Historic England

© Hist

	SITE NAME:	Church of St Swithin, Church Road, Leonard Stanley	Large priory church in the centre of a village. Cruciform plan with a castellated tower over the crossing. The walls
	DESIGNATION:	Listed Place of Worship grade I	are limestone ashlar and the roof is Cotswold stone slates. The roof slates are in a bad condition with falls
	CONDITION:	Poor	necessitating fencing off an area of the churchyard for safety.
	PRIORITY CATEGORY:	C (New entry)	salety.
	OWNER TYPE:	Religious organisation	
- 1-	LIST ENTRY NUMBER:	1171487	Contact: Chris Miners 0117 975 1355

© HE staff copyright

	SITE NAME:	Church of St Andrew, Whitminster	Small church. Cll foundation, earliest work probably of CI4, altered and tower added late CI5/early CI6, north
	DESIGNATION:	Listed Place of Worship grade II*, CA	aisle added 1842, restored c1884-5 by Sir Arthur Blomfield. Random coursed and dressed stone, ashlar tower and part ashlar walls, stone slate roof with coped
	CONDITION:	Poor	east verges with saddle stones and cross finials. West tower, nave with south porch and north aisle, chancel, v
	PRIORITY CATEGORY:	A (A)	north vestry of 1880s. The stone slates have slipped or
	OWNER TYPE:	Religious organisation	fallen on the nave and north aisle pitches and the porch.
	LIST ENTRY NUMBER:	1303052	Contact: Chris Miners 0117 975 1355

© Historic England

SITE NAME:	Bowl barrow 450 metres south east of Upper Hyde Farm, Minchinhampton				
DESIGNATION:	Scheduled Monument	LIST ENTRY NUMBER:	1008626		
CONDITION:	Extensive significant problems	TREND:	Declining		
PRINCIPAL VULNERABILITY:	Arable ploughing	NEW ENTRY?:	No		
OWNER TYPE:	Commercial company	CONTACT:	Katy Hoskyn 0117 975 1311		
SITE NAME:	Miserden Castle mound, Miserden				
DESIGNATION:	Scheduled Monument, RPG grade II*	LIST ENTRY NUMBER:	1004870		
CONDITION:	Generally satisfactory but with significant localised problems	TREND:	Declining		
PRINCIPAL VULNERABILITY:	Forestry	NEW ENTRY ?:	No		

## PRIORITY CATEGORIES

Immediate risk of further rapid deterioration or loss of fabric; no А

Immediate risk of further rapid deterioration or loss of fabric; solution agreed but not yet В

implemented. C Slow decay; no solution agreed.

D Slow decay; solution agreed but F not yet implemented.
 E Under repair or in fair to good repair, but no user lidentified; or under threat of vacancy with no obvious new user (applicable only to buildings capable of beneficial use)

use).

Repair scheme in progress and (where applicable) end use or user identified; or functionally redundant buildings with new use agreed but not yet implemented.

NOTE Last year's priority category is shown in brackets (otherwise, New Entry is noted).

- CA Conservation Area LB Listed Building LPA Local Planning Authon NP National Park RPG Registered Park and 0 SM Scheduled Monumen UA Unitary Authority WHS World Heritage Site

  - Conservation Area Listed Building Local Planning Authority National Park Registered Park and Garden Scheduled Monument

#### HERITAGE AT RISK 2022 / SOUTH WEST / STROUD / TEWKESBURY

SITE NAME:	Bowl barrow 330 metres north of Symonds' Hall Farm, Wotton-under-Edge			
DESIGNATION:	Scheduled Monument	LIST ENTRY NUMBER:	1017083	
CONDITION:	Extensive significant problems	TREND:	Declining	
PRINCIPAL VULNERABILITY:	Arable ploughing	NEW ENTRY?:	No	
OWNER TYPE:	Private	CONTACT:	Katy Hoskyn 0117 975 1311	
SITE NAME:	Stanley Mills, Kings Stanley, King's Stanley / Stoneho	use		
DESIGNATION:	Conservation Area, 7 LBs	NEW ENTRY?:	No	
CONDITION:	Very bad	TREND:	Deteriorating	
VULNERABILITY:	High	CONTACT:	Kate Russell (LPA) 01453 766321	
SITE NAME:	Stroud Industrial Heritage (IHCA), Multiple parishes Bisley-with-Lypiatt / Brimscombe and Thrupp / Cain Fretherne with Saul / King's Stanley / Leonard			
DESIGNATION:	Conservation Area, 188 LBs, part in SM	NEW ENTRY?:	No	
CONDITION:	Poor	TREND:	Deteriorating	
VULNERABILITY:	Medium	CONTACT:	Kate Russell (LPA) 01453 766321	
VULINERABILITT:				

Dovecote approximately 75

metres south east of Manor

Farm, Ashchurch, Ashchurch

Listed Building grade II\*

Rural

Poor

N/A

C (C)

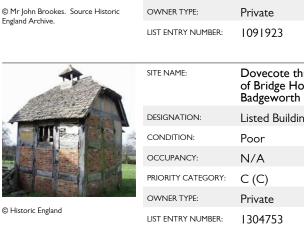
#### TEWKESBURY



England Archive.



© Historic England



SITE NAME:

DESIGNATION:

CONDITION:

OCCUPANCY:

PRIORITY CATEGORY:

Dovecote, C17. Movement of structural timbers on south Dovecote three metres north east and north east walls has caused joints to pull apart, of Bridge House, Bentham, leading to brick panels falling out. Wattle and daub panels are fragmenting. Some timber decay on the west side and Listed Building grade II\* cement repairs to the roof are also of concern. Contact: Katy Hoskyn 0117 975 1311

	SITE NAME:	Southam tithe barn and shelter shed, Southam Lane, Southam	Large late medieval tithe barn converted to assembly uses but now vacant. Weather boarded timber-framed walls on
	DESIGNATION:	Listed Building grade II*	a high stone plinth. Artificial stone (concrete) moulded tile roof has holes. The roof truss frames have structural faults.
	CONDITION:	Poor	One bay of the roof (east end) exhibits severe bowing due to failed purlins. Short term holding repairs have prevented
	OCCUPANCY:	Vacant/not in use	an immediate collapse of the roof.
	PRIORITY CATEGORY:	A (A)	
	OWNER TYPE:	Private	
Historic England	LIST ENTRY NUMBER:	1091668	Contact: Chris Miners 0117 975 1355

©Ні ٦g

PRIORITY CATEGORIES

- Immediate risk of further rapid deterioration or loss of fabric; no А
- solution agreed. Immediate risk of further rapid В deterioration or loss of fabric; solution agreed but not yet implemented.
- C Slow decay; no solution agreed.
- Slow decay; solution agreed but F not yet implemented.

D

Е

Under repair or in fair to good repair, but no user identified; or under threat of vacancy with no obvious new user (applicable only to buildings capable of beneficial use).

Repair scheme in progress and (where applicable) end use or user identified; or functionally redundant buildings with new use agreed but not yet implemented.

NOTE Last year's priority category is shown in brackets (otherwise, New Entry is noted).

# ABBREVIATIONS

Dovecote, 1637. Pointing eroded particularly on the north face. Occasional missing roof tiles, although some roofing

works have taken place.

Contact: Katy Hoskyn 0117 975 1311

- CA
- LB I PA
- Conservation Area Listed Building Local Planning Authority National Park NP
- RPG Registered Park and Garden Scheduled Monument
- SM

ŬA WHS

Unitary Authority World Heritage Site

HERITAGE	AT RISK	2022 / 50	UTH WEST	/ TEWKESBURY
TILINITAGE		2022/ 50	OTTIVEST	

C

	SITE NAME:	Tewkesbury Museum and attached Railings, 64, Barton Street, Tewkesbury	Pair of mostly C17 timber framed houses, now combined and used as the town museum. The museum received a COVID recovery grant in 2021 for roof repairs but when
	DESIGNATION:	Listed Building grade II*, CA	the protective scaffolding was taken down it emerged th a new leak had formed, in a chimney previously screene
	CONDITION:	Very bad	from the elements by the scaffolding. There is active water ingress into the upper two floors and the roof space. In
	OCCUPANCY:	Occupied/in use	addition, the earlier leak has caused damage to an
	PRIORITY CATEGORY:	A (New entry)	elaborate Jacobean plaster ceiling on the second floor. Historic England is working with the museum trustees and
and the second	OWNER TYPE:	Local authority	the town council to find a solution.
© Historic England	LIST ENTRY NUMBER:	1204935	Contact: Katy Hoskyn 0117 975 1311

SITE NAME:	Mythe Bridge, A438, Tewkesbury	Road bridge over the River Severn. Built 1823-26 by Thomas Telford, cast iron bridge of six segmental arched
DESIGNATION:	Listed Building grade II*, part in CA	latticed beams, latticed roadway beam with latticed ironwork filling the spandrels. Each abutment has outer ar inner sandstone piers separated by six brick arched tunne vaults with cast iron colonettes. Cast iron roadway balustrade between piers. Ironwork of the balustrades is rusting at connections. Sandstone piers, especially above
CONDITION:	Poor	
OCCUPANCY:	N/A	
PRIORITY CATEGORY:	C (C)	roadway level, are severely fractured and eroded with some excessive vegetation growth.
OWNER TYPE:	Local authority, multiple owners	
LIST ENTRY NUMBER:	1282810	Contact: John Ette 0117 975 0687
	DESIGNATION: CONDITION: OCCUPANCY: PRIORITY CATEGORY: OWNER TYPE:	TewkesburyDESIGNATION:Listed Building grade II*, part in CACONDITION:PoorOCCUPANCY:N/APRIORITY CATEGORY:C (C)OWNER TYPE:Local authority, multiple owners



	SITE NAME:	Malthouse to the rear of 23, Barton Street, Tewkesbury	Workshop, former malthouse. 17th century. Building has been unoccupied for some time. Listed Building Consent
	DESIGNATION:	Listed Building grade II*, CA	was approved in 2016 for conversion from a workshop to a dwelling. However, the permission has not been
	CONDITION:	Poor	implemented and work is yet to start.
	OCCUPANCY:	Vacant/not in use	
	PRIORITY CATEGORY:	D (D)	
	OWNER TYPE:	Private	
© Tewkesbury Borough Council	LIST ENTRY NUMBER:	1281018	Contact: Stephen Guy 0117 975 0725

SITE NAME:	88, Church Street, Tewkesbury	Late CI5 town house, altered CI6 and CI9, with shop
DESIGNATION:	Listed Building grade II*, CA	under. Building only partly occupied and in poor condition with broken windows on second floor.
CONDITION:	Poor	
OCCUPANCY:	Part occupied/part in use	
PRIORITY CATEGORY:	C (C)	
OWNER TYPE:	Private, multiple owners	
LIST ENTRY NUMBER:	1205905	Contact: Katy Hoskyn 0117 975 1311

© Tewkesbury Borough Council



SITE NAME:	Toddington Manor, Toddington	Manor house, 1820-35, set in C19 formal gardens, on the
Designation:	Listed Building grade I, RPG grade II	east side of a late C18 landscape park. The house was mothballed for more than 15 years, but has been purchased by a new owner who engaged in an extensive
CONDITION:	Fair	programme of urgent works and repairs in consultation with the Local Planning Authority and Historic England.
OCCUPANCY:	Vacant/not in use	Following extensive stabilisation work, a temporary
PRIORITY CATEGORY:	F (F)	protective roof was installed and is in good order. There is no apparent further deterioration to fabric. Discussions
OWNER TYPE:	Private	with the owner's agent regarding building repairs have yet to progress to a formal Listed Building Consent
LIST ENTRY NUMBER:	1340101	Contact: Stephen Guy 0117 975 0725

© Historic England Archive

Contact: Stephen Guy 0117 975 0725

## PRIORITY CATEGORIES

- Immediate risk of further rapid deterioration or loss of fabric; no А
- Immediate risk of further rapid deterioration or loss of fabric; solution agreed but not yet В implemented.
- C Slow decay; no solution agreed.

 D Slow decay; solution agreed but F not yet implemented.
 E Under repair or in fair to good repair, but no user identified; or under threat of vacancy with no obvious new user (applicable only to buildings capable of beneficial use) use).

Repair scheme in progress and (where applicable) end use or user identified; or functionally redundant buildings with new use agreed but not yet implemented.

# NOTE Last year's priority category is shown in brackets (otherwise, New Entry is noted).

- CA Conservation Area LB Listed Building LPA Local Planning Authon NP National Park RPG Registered Park and 0 SM Scheduled Monumen UA Unitary Authority WHS World Heritage Site
  - Conservation Area Listed Building Local Planning Authority National Park Registered Park and Garden Scheduled Monument

## HERITAGE AT RISK 2022 / SOUTH WEST / TEWKESBURY

	SITE NAME:	Church of St John the Baptist, Oxenton	Parish church. C13, C14 and C15, restored 1905. Nave and chancel coursed limestone rubble except the south
	DESIGNATION:	Listed Place of Worship grade I	wall of chancel which is coursed squared and dressed limestone. Porch and north aisle also coursed squared and
	CONDITION:	Poor	dressed limestone. Tower and mortuary chapel: ashlar; stone slate roof. Nave with north aisle with mortuary
	PRIORITY CATEGORY:	C (C)	chapel at right angles, chancel and west tower. The key
	OWNER TYPE:	Religious organisation	issue is the decay of the interior plaster and the threat that this poses to the wall paintings.
La Martin	LIST ENTRY NUMBER:	1303393	Contact: Chris Miners 0117 975 1355

© Historic England



	SITE NAME:	Church of St Martin, Charlton Abbotts, Sudeley	Tiny parish church in a small hillside churchyard. Nave with south porch and north vestry and lower chancel all in
1	DESIGNATION:	Listed Place of Worship grade II	limestone ashlar. All from an 1887 rebuild of a ruin, incorporating medieval features, except for the vestry
	CONDITION:	Poor	added in 1933. Graduated limestone slate roofs which are in need of repair especially on the north side.
	PRIORITY CATEGORY:	C (C)	infleed of repair especially of the north side.
1	OWNER TYPE:	Religious organisation	
	LIST ENTRY NUMBER:	1340100	Contact: Chris Miners 0117 975 1355

© Historic England

SITE NAME:	Great Witcombe Romano-British villa, Great W	itcombe / Brockwortł	ı
DESIGNATION:	Scheduled Monument	LIST ENTRY NUMBER:	1014826
CONDITION:	Generally unsatisfactory with major localised problems	TREND:	Stable
PRINCIPAL VULNERABILITY:	Deterioration - in need of management	NEW ENTRY?:	No
OWNER TYPE:	Mixed, multiple owners	CONTACT:	Katy Hoskyn 0117 975 1311
SITE NAME:	Over earthwork, Highnam		
DESIGNATION:	Scheduled Monument	LIST ENTRY NUMBER:	1002092
CONDITION:	Generally unsatisfactory with major localised problems	TREND:	Declining
PRINCIPAL VULNERABILITY:	Scrub/tree growth	NEW ENTRY?:	No
OWNER TYPE:	Mixed, multiple owners	CONTACT:	Katy Hoskyn 0117 975 1311
SITE NAME:	Hailes Wood camp, Hailes, Stanway		
DESIGNATION:	Scheduled Monument	LIST ENTRY NUMBER:	1004843
DESIGNATION: CONDITION:	Scheduled Monument Generally unsatisfactory with major localised problems	LIST ENTRY NUMBER:	1004843 Declining
	Generally unsatisfactory with major localised		
CONDITION:	Generally unsatisfactory with major localised problems	TREND:	Declining
CONDITION: PRINCIPAL VULNERABILITY:	Generally unsatisfactory with major localised problems Scrub/tree growth	TREND: NEW ENTRY?:	Declining
CONDITION: PRINCIPAL VULNERABILITY: OWNER TYPE:	Generally unsatisfactory with major localised problems Scrub/tree growth Private	TREND: NEW ENTRY?:	Declining
CONDITION: PRINCIPAL VULNERABILITY: OWNER TYPE: SITE NAME:	Generally unsatisfactory with major localised problems Scrub/tree growth Private Milhampost Roman site, Stanway	TREND: NEW ENTRY?: CONTACT:	Declining No Katy Hoskyn 0117 975 1311
CONDITION: PRINCIPAL VULNERABILITY: OWNER TYPE: SITE NAME: DESIGNATION:	Generally unsatisfactory with major localised problems         Scrub/tree growth         Private         Milhampost Roman site, Stanway         Scheduled Monument	TREND: NEW ENTRY?: CONTACT: LIST ENTRY NUMBER:	Declining No Katy Hoskyn 0117 975 1311 1004844

## PRIORITY CATEGORIES

#### Immediate risk of further rapid deterioration or loss of fabric; no А

- Immediate risk of further rapid deterioration or loss of fabric; solution agreed but not yet В
- implemented. C Slow decay; no solution agreed.

 D Slow decay; solution agreed but F not yet implemented.
 E Under repair or in fair to good repair, but no user lidentified; or under threat of vacancy with no obvious new user (applicable only to buildings capable of beneficial use) use).

Repair scheme in progress and (where applicable) end use or user identified; or functionally redundant buildings with new use agreed but not yet implemented.

NOTE Last year's priority category is shown in brackets (otherwise, New Entry is noted).

- CA Conservation Area LB Listed Building LPA Local Planning Authon NP National Park RPG Registered Park and 0 SM Scheduled Monumen UA Unitary Authority WHS World Heritage Site
  - Conservation Area Listed Building Local Planning Authority National Park Registered Park and Garden Scheduled Monument

#### HERITAGE AT RISK 2022 / SOUTH WEST / TEWKESBURY / ISLES OF SCILLY (UA)

SITE NAME:	Spoonley Wood Roman villa, Sudeley		
DESIGNATION:	Scheduled Monument	LIST ENTRY NUMBER:	1004847
CONDITION:	Generally satisfactory but with minor localised problems	TREND:	Unknown
PRINCIPAL VULNERABILITY:	Scrub/tree growth	NEW ENTRY?:	No
OWNER TYPE:	Private	CONTACT:	Melanie Barge 0117 975 1300
SITE NAME:	Wadfield Roman villa, Sudeley		
DESIGNATION:	Scheduled Monument	LIST ENTRY NUMBER:	1004846
CONDITION:	Extensive significant problems	TREND:	Declining
PRINCIPAL VULNERABILITY:	Scrub/tree growth	NEW ENTRY ?:	No
OWNER TYPE:	Private, multiple owners	CONTACT:	Katy Hoskyn 0117 975 1311
SITE NAME:	Romano-British villa 170 metres south west of Win	chcombe School, (	Greet Road, Winchcombe
DESIGNATION:	Scheduled Monument	LIST ENTRY NUMBER:	1021449
CONDITION:	Extensive significant problems	TREND:	Stable
PRINCIPAL VULNERABILITY:	Other	NEW ENTRY?:	No
OWNER TYPE:	Commercial company	CONTACT:	Katy Hoskyn 0117 975 1311

# ISLES OF SCILLY (UA)

loss a	ç
VI.	[
	(
The second	(
	F

© Historic England Archive

© His

	SITE NAME:	Late C19-early C20 Woolpack Battery on The Garrison, St. Mary's	Late C19/early C20 battery. Generally good condition and secure but unoccupied since 2015. Converted to volunteer hostel accommodation in late C20/early C21 but now
	DESIGNATION:	Scheduled Monument, LB grade II, CA	suffering from problems with water ingress into the former magazines, now dormitories. Discussions regarding repair and potential new uses are underway with the site owner,
	CONDITION:	Poor	and the Local Authority.
	OCCUPANCY:	Vacant/not in use	
	PRIORITY CATEGORY:	C (C)	
	OWNER TYPE:	Crown	
	LIST ENTRY NUMBER:	1014783	Contact: Phil McMahon 0117 975 0699

-	SITE NAME:	Post-medieval cottages, Samson, Tresco	Fossilised C18/C19 landscape. The remains of the buildings are at risk from natural weathering, vegetation
	DESIGNATION:	Scheduled Monument, part in CA	and erosion caused by visitors. A management plan has been devised and initial phase of consolidation grant-aided by Historic England is now complete. The results of the
	CONDITION:	Poor	consolidation trials are being studied to ultimately inform a wider programme of repair.
	OCCUPANCY:	N/A	
	PRIORITY CATEGORY:	C (C)	
	OWNER TYPE:	Crown	
listoric England Archive	Archive LIST ENTRY NUMBER: 1016509	1016509	Contact: Ann Preston-Jones 07917 642388

SITE NAME: Civil War battery on The Green, Bryher			
DESIGNATION:	Scheduled Monument, CA	LIST ENTRY NUMBER:	1010176
CONDITION:	Generally unsatisfactory with major localised problems	TREND:	Declining
PRINCIPAL VULNERABILITY:	Vehicle damage/erosion - moderate	NEW ENTRY?:	No
OWNER TYPE:	Crown	CONTACT:	Ann Preston-Jones 07917 642388

# PRIORITY CATEGORIES

Immediate risk of further rapid deterioration or loss of fabric; no А

- Immediate risk of further rapid deterioration or loss of fabric; solution agreed but not yet В implemented.
- C Slow decay; no solution agreed.

 D Slow decay; solution agreed but F not yet implemented.
 E Under repair or in fair to good repair, but no user identified; or under threat of vacancy with no obvious new user (applicable only to buildings capable of beneficial use) use).

Repair scheme in progress and (where applicable) end use or user identified; or functionally redundant buildings with new use agreed but not yet implemented.

NOTE Last year's priority category is shown in brackets (otherwise, New Entry is noted).

# ABBREVIATIONS

- CA LB LPA NP RPG SM
- Conservation Area Listed Building Local Planning Authority National Park Registered Park and Garden Scheduled Monument

UA Unitary Authority WHS World Heritage Site

SITE NAME:	NAME: Gig shed on the north coast of Great Porth, Bryher			
DESIGNATION:	N: Scheduled Monument, CA LIST ENTRY NUMBER: 1016173			
CONDITION:	ION: Extensive significant problems TREND: Declining			
PRINCIPAL VULNERABILITY:	Dumping	NEW ENTRY?:	No	
OWNER TYPE:	Crown	CONTACT:	Ann Preston-Jones 07917 642388	
SITE NAME:	Prehistoric enclosure south east of The Brow, Bry	her		
DESIGNATION:	Scheduled Monument, CA	LIST ENTRY NUMBER:	1015649	
CONDITION:	TION: Generally satisfactory but with significant localised TREND: Declining problems			
PRINCIPAL VULNERABILITY:	Other	NEW ENTRY?:	No	
OWNER TYPE:	Crown	CONTACT:	Ann Preston-Jones 07917 642388	
SITE NAME:	Prehistoric field system and post-medieval quay in	Great Porth, Bryhe	r	
DESIGNATION:	Scheduled Monument, part in CA	LIST ENTRY NUMBER:	1014987	
CONDITION:	Generally satisfactory but with significant localised problems	TREND:	Declining	
PRINCIPAL VULNERABILITY:	Coastal erosion	NEW ENTRY?:	No	
OWNER TYPE:	Crown	CONTACT:	Ann Preston-Jones 07917 642388	
SITE NAME:	Prehistoric field system and Romano-British cist in	Green Bay, Bryher		
DESIGNATION:	Scheduled Monument, CA LIST ENTRY NUMBER:		1014989	
CONDITION: Generally satisfactory but with significant localised problems		TREND:	Declining	
PRINCIPAL VULNERABILITY:			No	
OWNER TYPE:			Ann Preston-Jones 07917 642388	
SITE NAME:	Prehistoric hut circle south of The Brow, Bryher			
DESIGNATION:	Scheduled Monument, CA LIST ENTRY NUMBER: 1014990		1014990	
CONDITION:	Generally satisfactory but with significant localised problems	TREND:	Declining	
PRINCIPAL VULNERABILITY:	Other	NEW ENTRY?:	No	
OWNER TYPE:	Crown	CONTACT:	Ann Preston-Jones 07917 642388	
SITE NAME:	Prehistoric linear boundary and cairns south west	of The Bar, Bryher		
DESIGNATION:	Scheduled Monument, CA	LIST ENTRY NUMBER:	1016170	
CONDITION:	Generally satisfactory but with significant localised problems	TREND:	Declining	
PRINCIPAL VULNERABILITY:	Other	NEW ENTRY?:	No	
OWNER TYPE:	Crown	CONTACT:	Ann Preston-Jones 07917 642388	
SITE NAME:	Prehistoric linear boundary SSE of The Island, Bryh	ier		
DESIGNATION:	Scheduled Monument, CA	LIST ENTRY NUMBER:	1014991	
CONDITION:	Generally satisfactory but with significant localised problems	TREND:	Stable	
PRINCIPAL VULNERABILITY:	Coastal erosion	NEW ENTRY?:	No	
OWNER TYPE: Crown CONTACT: Ann Preston-Jones 0791		Ann Preston-Jones 07917 642388		

## PRIORITY CATEGORIES

#### Immediate risk of further rapid deterioration or loss of fabric; no А

- B Immediate risk of further rapid deterioration or loss of fabric; solution agreed.
   C Slow decay; no solution agreed.

 D Slow decay; solution agreed but F not yet implemented.
 E Under repair or in fair to good repair, but no user identified; or under threat of vacancy with no obvious new user (applicable only to buildings capable of beneficial use) use).

Repair scheme in progress and (where applicable) end use or user identified; or functionally redundant buildings with new use agreed but not yet implemented.

NOTE Last year's priority category is shown in brackets (otherwise, New Entry is noted).

- CA Conservation Area LB Listed Building LPA Local Planning Authon NP National Park RPG Registered Park and 0 SM Scheduled Monumen UA Unitary Authority WHS World Heritage Site Conservation Area Listed Building Local Planning Authority National Park Registered Park and Garden Scheduled Monument

SITE NAME: Prehistoric cairns, entrance graves, field system and settlements and post-medieval kelp pits of Gugh, St. Agnes			oost-medieval keip pits on Kittern Hi	
DESIGNATION:     Scheduled Monument, CA     LIST ENTRY NUMBER:     1014792       CONDITION:     Generally unsatisfactory with major localised problems     TREND:     Stable				
				PRINCIPAL VULNERABILITY:
OWNER TYPE:	Crown	CONTACT:	Nick Russell 0117 975 0671	
SITE NAME:	Prehistoric entrance grave and two round cairns o	Prehistoric entrance grave and two round cairns on the Clapper of Works, Gugh, St. Agnes		
DESIGNATION:	Scheduled Monument, CA	LIST ENTRY NUMBER:	1008337	
CONDITION:	Generally satisfactory but with significant localised problems	TREND:	Declining	
PRINCIPAL VULNERABILITY:	Plant growth	NEW ENTRY?:	No	
			Ann Preston-Jones 07917 642388	
SITE NAME:	Prehistoric field system and post-medieval breastw	ork and maze on C	Castella Down, St. Agnes	
DESIGNATION:	Scheduled Monument, CA	LIST ENTRY NUMBER:	1015697	
CONDITION: Generally satisfactory but with significant localised TREND: problems			Stable	
PRINCIPAL VULNERABILITY:	Visitor erosion - extensive	NEW ENTRY?:	No	
OWNER TYPE: Crown CON			Ann Preston-Jones 07917 642388	
SITE NAME:	Kerbed round cairn with central cist on Gun Hill, S	St. Martin's		
DESIGNATION:	Scheduled Monument, CA LIST ENTRY NU		1013809	
CONDITION: Generally unsatisfactory with major localised TREND: Declining problems		Declining		
RINCIPAL VULNERABILITY: Plant growth - General NEW ENTRY?: No		No		
OWNER TYPE: Crown CONTACT: Ann Pres		Ann Preston-Jones 07917 642388		
SITE NAME:	Platform cairn on Turfy Hill, St. Martin's			
DESIGNATION:	Scheduled Monument, CA LIST ENTRY NUMBER: 1018114		1018114	
CONDITION:	Generally unsatisfactory with major localised problems	TREND:	Declining	
PRINCIPAL VULNERABILITY:	Plant growth	NEW ENTRY?:	No	
OWNER TYPE:	Crown	CONTACT:	Ann Preston-Jones 07917 642388	
SITE NAME:	Prehistoric cairn cemetery and field system on Tinl	der's Hill, St. Marti	n's	
DESIGNATION:	Scheduled Monument, CA	LIST ENTRY NUMBER:	1018109	
CONDITION:	Generally satisfactory but with significant localised problems	TREND:	Declining	
PRINCIPAL VULNERABILITY:	Scrub/tree growth	NEW ENTRY?:	No	
OWNER TYPE:	Crown	CONTACT:	Ann Preston-Jones 07917 642388	
SITE NAME:	Prehistoric entrance grave, the middle one of three	e on Cruther's Hill,	St. Martin's	
DESIGNATION:	Scheduled Monument, CA	LIST ENTRY NUMBER:	1013804	
CONDITION:	Generally unsatisfactory with major localised problems	TREND:	Declining	
PRINCIPAL VULNERABILITY:	Scrub/tree growth	NEW ENTRY?:	No	
OWNER TYPE: Crown CONTACT: Ann Preston-Jor			Ann Preston-Jones 07917 642388	

## PRIORITY CATEGORIES

#### Immediate risk of further rapid deterioration or loss of fabric; no А

- B Immediate risk of further rapid deterioration or loss of fabric; solution agreed.
   C Slow decay; no solution agreed.

 D Slow decay; solution agreed but F not yet implemented.
 E Under repair or in fair to good repair, but no user identified; or under threat of vacancy with no obvious new user (applicable only to buildings capable of beneficial use) use).

Repair scheme in progress and (where applicable) end use or user identified; or functionally redundant buildings with new use agreed but not yet implemented.

NOTE Last year's priority category is shown in brackets (otherwise, New Entry is noted).

- CA Conservation Area LB Listed Building LPA Local Planning Authon NP National Park RPG Registered Park and 0 SM Scheduled Monumen UA Unitary Authority WHS World Heritage Site Conservation Area Listed Building Local Planning Authority National Park Registered Park and Garden Scheduled Monument

HERITAGE AT RISK 2022 / SOU	JTH WEST / ISLES OF SCILLY (UA)			
SITE NAME:	Prehistoric entrance grave, the northern one of th	ree on Cruther's H	ill, St. Martin's	
DESIGNATION:	Scheduled Monument, CA	LIST ENTRY NUMBER:	1013803	
CONDITION: Generally satisfactory but with significant localised TREND: Declining problems				
PRINCIPAL VULNERABILITY:	Scrub/tree growth	NEW ENTRY?:	No	
OWNER TYPE: Crown CONTACT: Ann F			Ann Preston-Jones 07917 642388	
SITE NAME:	Prehistoric entrance grave, the southern one of the Martin's	c entrance grave, the southern one of three, and kerbed round cairn with cist on Cruther		
DESIGNATION:	Scheduled Monument, CA	duled Monument, CA LIST ENTRY NUMBER: 1013805		
CONDITION:	Generally unsatisfactory with major localised TREND: Declining problems			
PRINCIPAL VULNERABILITY:	Scrub/tree growth	NEW ENTRY?:	No	
OWNER TYPE:	Crown	CONTACT:	Ann Preston-Jones 07917 642388	
SITE NAME:	Prehistoric field system and kerbed cairn, with pos Island, St. Martin's	t-medieval kelp pit	and linear boundary on southern Wh	
DESIGNATION:	Scheduled Monument, CA	LIST ENTRY NUMBER:	1014789	
CONDITION:	Generally unsatisfactory with major localised problems	TREND:	Declining	
PRINCIPAL VULNERABILITY:	Plant growth	NEW ENTRY?:	No	
OWNER TYPE:	Crown	CONTACT:	Nick Russell 0117 975 0671	
SITE NAME: Civil War breastwork and battery on Newford Island, St Mary's, St. Mary's		lary's		
DESIGNATION:	Scheduled Monument, CA LIST ENTRY NUMBER: 101566		1015667	
CONDITION:	Generally satisfactory but with significant localised problems	TREND:	Declining	
PRINCIPAL VULNERABILITY: Coastal erosion NEW ENTRY?: Yes		Yes		
OWNER TYPE:	Crown	CONTACT:	Ann Preston-Jones 07917 642388	
SITE NAME:	Ennor Castle, Old Town, St. Mary's			
DESIGNATION:	Scheduled Monument, CA	LIST ENTRY NUMBER:	1014994	
CONDITION:	Generally unsatisfactory with major localised problems	TREND:	Declining	
PRINCIPAL VULNERABILITY:	Scrub/tree growth	NEW ENTRY?:	No	
OWNER TYPE:	Private	CONTACT:	Ann Preston-Jones 07917 642388	
SITE NAME:	Hut circle settlement in Pendrathen, St. Mary's			
DESIGNATION:	Scheduled Monument, CA	LIST ENTRY NUMBER:	1015663	
CONDITION:	Extensive significant problems	TREND:	Declining	
PRINCIPAL VULNERABILITY:	Coastal erosion	NEW ENTRY?:	No	
OWNER TYPE:	Crown	CONTACT:	Ann Preston-Jones 07917 642388	
SITE NAME:	Post-medieval breastwork, curtain wall and associa St. Mary's	ted defensive struc	tures on the periphery of The Garris	
DESIGNATION:	Scheduled Monument, LB grade I, CA	LIST ENTRY NUMBER:	1018370	
CONDITION:	Generally unsatisfactory with major localised problems	TREND:	Declining	
PRINCIPAL VULNERABILITY:	Coastal erosion	NEW ENTRY?:	No	
OWNER TYPE:	Mixed, multiple owners	CONTACT:	Ann Preston-Jones 07917 642388	

## PRIORITY CATEGORIES

### Immediate risk of further rapid deterioration or loss of fabric; no А

B Immediate risk of further rapid deterioration or loss of fabric; solution agreed.
 C Slow decay; no solution agreed.

 D Slow decay; solution agreed but F not yet implemented.
 E Under repair or in fair to good repair, but no user identified; or under threat of vacancy with no obvious new user (applicable only to buildings capable of beneficial use) use).

Repair scheme in progress and (where applicable) end use or user identified; or functionally redundant buildings with new use agreed but not yet implemented.

NOTE Last year's priority category is shown in brackets (otherwise, New Entry is noted).

# ABBREVIATIONS

CA Conservation Area LB Listed Building LPA Local Planning Authon NP National Park RPG Registered Park and 0 SM Scheduled Monumen UA Unitary Authority WHS World Heritage Site Conservation Area Listed Building Local Planning Authority National Park Registered Park and Garden Scheduled Monument

SITE NAME:	Prehistoric hut circle and Civil War fieldworks on eastern Toll's Hill, St Mary's, St. Mary's			
DESIGNATION:	Scheduled Monument, CA LIST ENTRY NUMBER: 1015661			
CONDITION: Generally unsatisfactory with major localised TREND: Declining problems				
PRINCIPAL VULNERABILITY:	Coastal erosion	NEW ENTRY?:	Yes	
OWNER TYPE: Crown CON			Ann Preston-Jones 07917 642388	
SITE NAME:	Prehistoric linear boundary and Civil War fieldworl	ks on north wester	m Toll's Hill, St Mary's, St. Mary's	
DESIGNATION:	Scheduled Monument, CA LIST ENTRY NUMBER: 1015662			
CONDITION:	TION: Generally unsatisfactory with major localised TREND: Declining problems			
PRINCIPAL VULNERABILITY:	Coastal erosion	NEW ENTRY?:	Yes	
OWNER TYPE: Crown CONTACT: Ann Prestor			Ann Preston-Jones 07917 642388	
SITE NAME:	The Giant's Castle cliff castle, St. Mary's			
DESIGNATION:	Scheduled Monument, CA	LIST ENTRY NUMBER:	1011935	
CONDITION:	Generally satisfactory but with significant localised problems	TREND:	Declining	
PRINCIPAL VULNERABILITY:	Visitor erosion - moderate	NEW ENTRY?:	Yes	
OWNER TYPE:	Crown	CONTACT:	Ann Preston-Jones 07917 642388	
SITE NAME:	The Old Quay, Old Town Bay, St. Mary's			
DESIGNATION:	Scheduled Monument, part in CA LIST ENTRY NUMBER: 1015		1015656	
CONDITION: Generally satisfactory but with significant localised TREND: De problems		Declining		
		No		
		CONTACT:	Ann Preston-Jones 07917 642388	
SITE NAME:	World War II pillbox between Thomas' Porth and	Porthaloo, St. Mary	/'s	
DESIGNATION:	Scheduled Monument, CA	LIST ENTRY NUMBER:	1016517	
CONDITION:	Generally satisfactory but with significant localised problems	TREND:	Declining	
PRINCIPAL VULNERABILITY:	Collapse	NEW ENTRY?:	No	
OWNER TYPE:	Crown	CONTACT:	Ann Preston-Jones 07917 642388	
SITE NAME:	World War II pillbox west of Porth Hellick, 90 met	res north of Drum	n Rock, St. Mary's	
DESIGNATION:	Scheduled Monument, CA	LIST ENTRY NUMBER:	1016516	
CONDITION:	Extensive significant problems	TREND:	Stable	
PRINCIPAL VULNERABILITY:	Plant growth	NEW ENTRY?:	No	
OWNER TYPE:	Crown	CONTACT:	Ann Preston-Jones 07917 642388	
SITE NAME:	Prehistoric cairn group on Abbey Hill, Tresco			
DESIGNATION:	Scheduled Monument, LB grade I, RPG grade I, CA	LIST ENTRY NUMBER:	1016183	
CONDITION:	Generally satisfactory but with significant localised problems	TREND:	Stable	
PRINCIPAL VULNERABILITY:	Visitor erosion - limited/localised	NEW ENTRY?:	No	
OWNER TYPE: Crown CC			Ann Preston-Jones 07917 642388	

## PRIORITY CATEGORIES

#### Immediate risk of further rapid deterioration or loss of fabric; no А

- B Immediate risk of further rapid deterioration or loss of fabric; solution agreed.
   C Slow decay; no solution agreed.

 D Slow decay; solution agreed but F not yet implemented.
 E Under repair or in fair to good repair, but no user identified; or under threat of vacancy with no obvious new user (applicable only to buildings capable of beneficial use) use).

Repair scheme in progress and (where applicable) end use or user identified; or functionally redundant buildings with new use agreed but not yet implemented.

NOTE Last year's priority category is shown in brackets (otherwise, New Entry is noted).

- CA Conservation Area LB Listed Building LPA Local Planning Authon NP National Park RPG Registered Park and 0 SM Scheduled Monumen UA Unitary Authority WHS World Heritage Site Conservation Area Listed Building Local Planning Authority National Park Registered Park and Garden Scheduled Monument

#### HERITAGE AT RISK 2022 / SOUTH WEST / ISLES OF SCILLY (UA) / NORTH SOMERSET (UA)

ERITAGE AT RISK 2022 / SOUT	TH WEST / ISLES OF SCILLT (UA) / NORTH SOMERSET (UA)		
SITE NAME: Prehistoric field system and settlement in Bathinghouse Porth, Tresco			
DESIGNATION:	Scheduled Monument, CA	LIST ENTRY NUMBER:	1016423
CONDITION:	Generally satisfactory but with significant localised problems	TREND:	Declining
PRINCIPAL VULNERABILITY:	Coastal erosion	NEW ENTRY?:	No
OWNER TYPE:	Crown	Ann Preston-Jones 07917 642388	
SITE NAME:	Prehistoric field system and hut circle north of Cra	b's Ledge, Tresco	
DESIGNATION:	Scheduled Monument, CA	LIST ENTRY NUMBER:	1016422
CONDITION: Generally unsatisfactory with major localised TR		TREND:	Declining
PRINCIPAL VULNERABILITY:	Coastal erosion	NEW ENTRY?:	No
OWNER TYPE:	Crown	CONTACT:	Ann Preston-Jones 07917 642388
SITE NAME:	Prehistoric field system and settlement north of Ap	pletree Point, Tres	SCO
DESIGNATION:	Scheduled Monument, CA	LIST ENTRY NUMBER:	1016182
CONDITION:	ONDITION: Unknown		Declining
PRINCIPAL VULNERABILITY:	Coastal erosion	NEW ENTRY?:	No
OWNER TYPE:	Crown	CONTACT:	Ann Preston-Jones 07917 642388
SITE NAME:	Prehistoric to post-medieval funerary, field system deer park on and adjacent to Samson, Tresco	and settlement ren	nains, with post-medieval kelp pit and
DESIGNATION:	Scheduled Monument, part in CA	LIST ENTRY NUMBER:	1016509
CONDITION:	Extensive significant problems	TREND:	Declining
PRINCIPAL VULNERABILITY:	Plant growth	NEW ENTRY ?:	No
OWNER TYPE:	Crown	CONTACT:	Ann Preston-Jones 07917 642388
SITE NAME:	St Nicholas' Priory, Tresco		
SITE NAME: DESIGNATION:	<b>St Nicholas' Priory, Tresco</b> Scheduled Monument, LB grade I, RPG grade I, CA	LIST ENTRY NUMBER:	1016184
		LIST ENTRY NUMBER:	1016184 Stable
Designation:	Scheduled Monument, LB grade I, RPG grade I, CA Generally satisfactory but with significant localised		

# NORTH SOMERSET (UA)

1 m 1 ©

· · ·			
	SITE NAME:	Ashton Court, Long Ashton	Large country house with various elements dating from
ш.	DESIGNATION:	Listed Building grade I, RPG grade II*	C15, C17, C18 and C19. House partly used but large part remains derelict and subject to slow but ongoing decay. The house has been the subject of negotiations between
	CONDITION:	Very bad	owners, Local Planning Authority, Historic England and other interested parties for many years. Historic England
	OCCUPANCY:	Part occupied/part in use	grant offered in 2011 for project development work, the
SHALL TO BEACT	PRIORITY CATEGORY:	C (C)	majority of which was completed by 2013. Options Appraisal completed for Bristol City Council in May 2019.
and the second second	OWNER TYPE:	Local authority	Historic England in ongoing discussions with Bristol City Council.
© Historic England	LIST ENTRY NUMBER:	2984	Contact: Sarah Ball 0117 975 0666

PRIORITY CATEGORIES

- Immediate risk of further rapid deterioration or loss of fabric; no А
- Immediate risk of further rapid deterioration or loss of fabric; solution agreed but not yet В implemented.
- C Slow decay; no solution agreed.

 D Slow decay; solution agreed but F not yet implemented.
 E Under repair or in fair to good repair, but no user identified; or under threat of vacancy with no obvious new user (applicable only to buildings capable of beneficial use) use).

Repair scheme in progress and (where applicable) end use or user identified; or functionally redundant buildings with new use agreed but not yet implemented.

NOTE Last year's priority category is shown in brackets (otherwise, New Entry is noted).

- CA Conservation Area LB Listed Building LPA Local Planning Authon NP National Park RPG Registered Park and 0 SM Scheduled Monumen UA Unitary Authority WHS World Heritage Site Conservation Area Listed Building Local Planning Authority National Park Registered Park and Garden Scheduled Monument

© Hist

	SITE NAME:	Birnbeck Pier, Weston-Super-	Birnbeck Pier is a unique and nationally important structure
© Historic England	LIST ENTRY NUMBER:	1004533 and 1320976	Contact: Alessandra Perrone 0117 975 1345
	OWNER TYPE:	Local authority	
	PRIORITY CATEGORY:	C (C)	
T States	OCCUPANCY:	Vacant/not in use	
C/ BANK DE	CONDITION:	Poor	a programme of investigations, recording and stabilisation to some of the most vulnerable structures on site.
	DESIGNATION:	Scheduled Monument and Listed Building grade II	However the surviving structures are in a poor and vulnerable condition. In 2019 Historic England grant-aided
1 30- 510	SITE NAME:	Elms Colliery, Nailsea	Known locally as Middle Engine Pit, this is one of the most complete examples of an early C19 colliery in England.

	SHE NAME:	Birnbeck Pier, Weston-Super- Mare	connecting the mainland below the Prince Consort
A MARK	DESIGNATION:	Listed Building grade II*, CA	Gardens to Birnbeck Island. Enforcement action in the form of a Repairs Notice was served on the owners in
	CONDITION:	Very bad	September 2019 but has not been complied with. The Council is now working towards the potential Compulsary
	OCCUPANCY:	Vacant/not in use	Purchase Order of the pier with guidance and funding from
	PRIORITY CATEGORY:	A (A)	Historic England.
C. C	OWNER TYPE:	Commercial company	
storic England	LIST ENTRY NUMBER:	1129718	Contact: John Ette 0117 975 0687

SITE NAME:	St George's Church, Church Road, Easton in Gordano	Anglican parish church. C14 and C15, restored in 1871-72 by Ewan Christian. West tower, nave with clerestorey,
DESIGNATION:	Listed Place of Worship grade II*	north and south aisle, south porch, chancel and vestry. Coursed rubble with freestone dressings; slate roofs
CONDITION:	Poor	behind embattled parapets. South roofs poor; walling and pointing in poor condition and spalling; drainage poor with
PRIORITY CATEGORY:	C (C)	damp and water ingress affecting floors.
OWNER TYPE:	Religious organisation	
LIST ENTRY NUMBER:	1129826	Contact: Annie Evans 0117 975 0673

	SITE NAME:	St Mary's Church, Church Lane, Portbury	C12 parish church, altered and extended early C13 and C14/C15, restored 1870-5. The stone slate roofs of the
	DESIGNATION:	Listed Place of Worship grade I	chancel, vestry and associated lean-to roofs have come to the end of their life. Water has been getting in causing
	CONDITION:	Poor	ceiling plaster falls. A National Lottery Heritage Fund Grant for Places of Worship enabled roof repairs completed in
Hard and the second	PRIORITY CATEGORY:	C (C)	2014. However, further problems with the poor state
	OWNER TYPE:	Religious organisation	the sandstone wall, especially on the south transept, keeps the church at risk. A further National Lottery Heritage
	LIST ENTRY NUMBER:	1311826	Fund grant has been awarded and the project development is nearing completion.
			is hearing completion.

© Historic England

Contact: Chris Miners 0117 975 1355

SITE NAME:Worlebury Camp: a large multivallate hillfort on W-ibury Hill, WorleburySuper-MareDESIGNATION:Scheduled Monument, part in CALIST ENTRY NUMBER1011260CONDITION:Generally unsatisfactory with major localised problemsTREND:DecliningPRINCIPAL VULNERABILITY:ForestryNew ENTRY NUMBERNoOWNER TYPE:Local authorityCONTACT:Alessandra Perrone 0117 975 1345SITE NAME:Long barrow 350 metres south west of Corner polyTIST ENTRY NUMBER1008291DESIGNATION:Scheduled MonumentLIST ENTRY NUMBER1008291CONDITION:Generally unsatisfactory with major localised problemsTREND:DecliningPRINCIPAL VULNERABILITY:Arable ploughingNEW ENTRY:NoOWNER TYPE:PrivatePrivateCONTACT:Alessandra Perrone 0117 975 1345				
CONDITION:Generally unsatisfactory with major localised problemsTREND:DecliningPRINCIPAL VULNERABILITY:ForestryNoOWNER TYPE:Local authorityCONTACT:Alessandra Perrone 0117 975 1345SITE NAME:Long barrow 350 metres south west of CornerpoolFarm, WringtonDESIGNATION:Scheduled MonumentLIST ENTRY NUMBER:1008291CONDITION:Generally unsatisfactory with major localised problemsTREND:DecliningPRINCIPAL VULNERABILITY:Arable ploughingNEW ENTRY?:No	SITE NAME:	Worlebury Camp: a large multivallate hillfort on V	Worlebury Hill, Wes	ton-Super-Mare
PRINCIPAL VULNERABILITY:ForestryNew ENTRY?:NoOWNER TYPE:Local authorityCONTACT:Alessandra Perrone 0117 975 1345SITE NAME:Long barrow 350 metres south west of Cornerpool Farm, WringtonIUST ENTRY NUMBER:1008291DESIGNATION:Scheduled MonumentIJST ENTRY NUMBER:1008291CONDITION:Generally unsatisfactory with major localised problemsTREND:DecliningPRINCIPAL VULNERABILITY:Arable ploughingNEW ENTRY?:No	DESIGNATION:	Scheduled Monument, part in CA	LIST ENTRY NUMBER:	1011260
NotestryNotestryNotestryOWNER TYPE:Local authorityCONTACT:Alessandra Perrone 0117 975 1345SITE NAME:Long barrow 350 metres south west of Cornerpool Farm, WringtonDESIGNATION:Scheduled MonumentLIST ENTRY NUMBER:1008291CONDITION:Generally unsatisfactory with major localised problemsTREND:DecliningPRINCIPAL VULNERABILITY:Arable ploughingNEW ENTRY?:No	CONDITION:		TREND:	Declining
SITE NAME:     Long barrow 350 metres south west of Cornerpool Farm, Wrington       DESIGNATION:     Scheduled Monument       CONDITION:     Generally unsatisfactory with major localised problems       PRINCIPAL VULNERABILITY:     Arable ploughing	PRINCIPAL VULNERABILITY:	Forestry	NEW ENTRY?:	No
DESIGNATION:       Scheduled Monument       LIST ENTRY NUMBER:       1008291         CONDITION:       Generally unsatisfactory with major localised problems       TREND:       Declining         PRINCIPAL VULNERABILITY:       Arable ploughing       NEW ENTRY?:       No	OWNER TYPE:	Local authority	CONTACT:	Alessandra Perrone 0117 975 1345
CONDITION:     Generally unsatisfactory with major localised problems     TREND:     Declining       PRINCIPAL VULNERABILITY:     Arable ploughing     NEW ENTRY?:     No				
PRINCIPAL VULNERABILITY:     Arable ploughing     NEW ENTRY?:     No	SITE NAME:	Long barrow 350 metres south west of Cornerpo	ool Farm, Wrington	
				1008291
OWNER TYPE: Private CONTACT: Alessandra Perrone 0117 975 1345	DESIGNATION:	Scheduled Monument Generally unsatisfactory with major localised	LIST ENTRY NUMBER:	
	DESIGNATION: CONDITION:	Scheduled Monument Generally unsatisfactory with major localised problems	LIST ENTRY NUMBER:	Declining

#### PRIORITY CATEGORIES

Immediate risk of further rapid deterioration or loss of fabric; no А

Immediate risk of further rapid deterioration or loss of fabric; solution agreed but not yet В implemented.

C Slow decay; no solution agreed.

use).

D Slow decay; solution agreed but F not yet implemented.
 E Under repair or in fair to good repair, but no user identified; or under threat of vacancy with no obvious new user (applicable only to buildings capable of beneficial use)

Repair scheme in progress and (where applicable) end use or user identified; or functionally redundant buildings with new use agreed but not yet implemented.

NOTE Last year's priority category is shown in brackets (otherwise, New Entry is noted).

## ABBREVIATIONS

- CA LB LPA NP RPG SM
- Conservation Area Listed Building Local Planning Authority National Park Registered Park and Garden Scheduled Monument

UA Unitary Authority WHS World Heritage Site

#### PLYMOUTH, CITY OF (UA)



	,		
	SITE NAME:	Eggbuckland Keep	Problems with water ingress, thought to be due to deterioration of ashfelt membrane between earthen
	DESIGNATION:	Listed Building grade II*, SM	ramparts above and masonry vaults beneath. Owner i
a state of	CONDITION:	Very bad	discussion with Historic England.
	OCCUPANCY:	Vacant/not in use	
Contraction of the	PRIORITY CATEGORY:	CATEGORY: A (A)	
	OWNER TYPE:	Private	
	LIST ENTRY NUMBER:	1390897	Contact: Phil McMahon 0117 975 0699

© Historic England

© Historic England Arc

© Historic England Arc



ey .	SITE NAME:	Academy Theatre and Great Western Hotel (Palace Theatre), Union Street, Stonehouse, Plymouth	Former variety theatre and hotel, built 1898. A significan building in an area where major regeneration has been underway. Historic England has offered grant aid in the past, which was not taken up. Temporary repairs were	
	DESIGNATION:	Listed Building grade II*, CA	undertaken in 2013 and 2015 to make the theatre weathertight. Further temporary weatherproofing has been	
1 1 1 1 1 1 1	CONDITION:	Very bad put in place in the last few years	put in place in the last few years but a full condition report	
	OCCUPANCY:	Vacant/not in use	and detailed scheme of repairs, and a business plan for reuse of the building, are still required.	
1344	PRIORITY CATEGORY:	A (A)		
rchive	OWNER TYPE:	Private		
	LIST ENTRY NUMBER:	1386483	Contact: Annie Evans 0117 975 0673	
A DESCRIPTION OF A DESC	SITE NAME:	Knowle Battery	Palmerston Fort; part of the site is now the grounds of a	
	DESIGNATION:	Scheduled Monument	primary school. Historic England funded a Condition Survey of the structure with proposals for refurbishmen	
	CONDITION:	Fair	preparation for re-use of the guardhouse, and a five year Management Agreement to control vegetation. Funding	
	OCCUPANCY:	Vacant/not in use	from Historic England and Plymouth City Council	
	OCCUPANCY: PRIORITY CATEGORY:	Vacant/not in use C (C)	addressed the most urgent repair issues and the shell is	
			addressed the most urgent repair issues and the shell is now in good repair, but there are still issues with water ingress from the land behind the guardhouse. Long-term	
	PRIORITY CATEGORY:	C (C)	addressed the most urgent repair issues and the shell is now in good repair, but there are still issues with water	
rchive	PRIORITY CATEGORY: OWNER TYPE:	C (C) Local authority	addressed the most urgent repair issues and the shell is now in good repair, but there are still issues with water ingress from the land behind the guardhouse. Long-term use is still required. Until a new use is in place the site	

A Steers &	SITE NAME:	Agaton Fort, Plymouth	One of the ring of C19 land forts built to defend Plymouth.
Sec. 26	DESIGNATION:	Scheduled Monument	Overlooks River Tamar. Irregular pentagonal plan, with deep ditch on four sides protected by caponiers and a
A TAL	CONDITION:	Fair	counterscarp gallery. Internally the officer's quarters, cookhouse and barracks, seven of twenty open gun
	OCCUPANCY:	Vacant/not in use	positions, one Haxo casement, five expense magazines and
	PRIORITY CATEGORY:	C (C)	two of previous six mortar batteries survive. Ceased military use in 1958 but was used as Heavy Goods Vehicle
	OWNER TYPE:	Government or agency	testing centre (partly in a modern building) until 2015.
	LIST ENTRY NUMBER:	1002613	Vacancy is concerning and there are significant problems with dry rot and vegetation management.
ive			Contact: Annie Evans 0117 975 0673

© Historic England Archive



SITE NAME:	Amphitheatre in grounds of Saltram House, Merafield Road, Plympton	Lat the un:
DESIGNATION:	Listed Building grade II*, RPG grade II*	the ow ma
CONDITION:	Poor	phy un
OCCUPANCY:	N/A	an
PRIORITY CATEGORY:	C (C)	
OWNER TYPE:	Charity (heritage)	
LIST ENTRY NUMBER:	1386231	Сс

te C18 screen wall fronting rock-cut grottos overlooking e River Plym. Surrounding rock faces have become stable and are subject to collapse. A condition survey of e structure has recently been undertaken, and the wners are in the process of updating their conservation anagement plan for the Saltram Estate. However, no ysical repair works are believed to have been dertaken yet.

ontact: Annie Evans 0117 975 0673

#### PRIORITY CATEGORIES

- Immediate risk of further rapid deterioration or loss of fabric; no А
- solution agreed. Immediate risk of further rapid deterioration or loss of fabric; В solution agreed but not yet implemented.
- C Slow decay; no solution agreed.
- Slow decay; solution agreed but F not yet implemented. Under repair or in fair to good repair, but no user identified; or under threat of vacancy with no

D

Е

obvious new user (applicable only to buildings capable of beneficial use).

Repair scheme in progress and (where applicable) end use or user identified; or functionally redundant buildings with new use agreed but not yet implemented.

NOTE Last year's priority category is shown in brackets (otherwise, New Entry is noted).

## ABBREVIATIONS

- CA
- LB LPA
- Conservation Area Listed Building Local Planning Authority National Park NP
- RPG Registered Park and Garden Scheduled Monument
- SM
- UA Unitary Authority WHS World Heritage Site

is in

SITE NAME:

DESIGNATION:

	SI
TATA	D
	С
	С
	PI
	~

© Historic England

	SITE NAME:	Boringdon Arch, Plymbridge Road, Plymouth	Designed by Robert Adam and built in 1783, built as a triumphal arch and eye-catcher to be viewed from Saltram
	DESIGNATION:	Listed Building grade II* and Scheduled Monument	House. Now within a golf course. It was advertised for sale in 2014 but was not sold, and remains in a state of slow decay. There is scope for limited reuse of the former
	CONDITION:	Poor	lodges (now roofless ruins) behind the arch flank walls to be reused for beneficial purposes, but access remains a
	OCCUPANCY:	N/A	constraint.
14	PRIORITY CATEGORY:	C (C)	
	OWNER TYPE:	Private, multiple owners	
	LIST ENTRY NUMBER:	1386330 and 1020565	Contact: Simon Hickman 0117 975 0717

	SITE NAME:	Efford Fort and Emplacement, Military Road, Efford	Palmerston Fort built between 1863 and 1869. Partially occupied, as the parade ground is used for seasonal
	DESIGNATION:	Scheduled Monument	accommodation whilst buildings are vacant or used for storage. Buildings are suffering from benign neglect with
- North	CONDITION:	Very bad	heavy vegetation growth on the ramparts which may lead to water penetration and structural problems. No solutio
読みが	OCCUPANCY:	Part occupied/part in use	agreed.
X	PRIORITY CATEGORY:	A (A)	
	OWNER TYPE:	Mixed, multiple owners	
	LIST ENTRY NUMBER:	1021135	Contact: Annie Evans 0117 975 0673



© Plymouth City Council

© Historic England



William Yard. First phase of repair and conversion works to mixed use for pproximately a third of the building CONDITION Poor including the north range, was completed in early 2020, OCCUPANCY: with Historic England grant-aiding the repair of the roofs Part occupied/part in use and external walls. A second phase, partly funded by the PRIORITY CATEGORY: F (F) Cultural Recovery Fund, encompasses the west range and was completed in 2021. Half of the building has been OWNER TYPE: Local authority repaired and is coming into use. LIST ENTRY NUMBER: |37853| Contact: Sarah Ball 0117 975 0666 Hall built 1823 by John Foulston, in the Egyptian style. Part SITE NAME: Oddfellows Hall, Ker Street, of a group with the Guildhall and Devonport Column. Devonport Egyptian columns flank a central, recessed porch. Currently DESIGNATION: Listed Building grade I, CA used as a social club and in poor repair. Historic England grant-aided a feasibility study and emergency repairs to the CONDITION: Very bad roof, completed in 2007. The ownership has transferred OCCUPANCY: Occupied/in use but the building remains in a very poor state with major

Melville Building, Royal William

Listed Building grade I, CA

Yard, Plymouth

© Historic England



	LIST ENTRY NUMBER:	1322006	Contact: Annie Evans 0117 975 0673
	SITE NAME:	Old Cooperage, Royal William Yard, Plymouth	The Cooperage was built c1826-1832 for the Victualling Board, and forms part of the Royal William Yard. Part of
2	DESIGNATION:	Listed Building grade I, CA	the Cooperage has been successfully converted into artists' studios; Historic England grant-aided the stone
	CONDITION: Poor	Poor	conservation works. A sustainable future for the rest of the Cooperage is being explored by the leaseholder and
	OCCUPANCY:	CCUPANCY: Vacant/not in use Historic England have gravely of undeveloped sections	Historic England have grant-aided urgent repairs to the rest
1	PRIORITY CATEGORY:		of undeveloped sections of the building. Historic England is in a continuing dialogue with the leaseholder.
	OWNER TYPE:	Local authority	
	LIST ENTRY NUMBER:	1378536	Contact: Sarah Ball 0117 975 0666

© Historic England

D

Е

PRIORITY CATEGORY:

A (C)

Private

PRIORITY CATEGORIES

- Immediate risk of further rapid deterioration or loss of fabric; no
- solution agreed. Immediate risk of further rapid В deterioration or loss of fabric; solution agreed but not yet implemented.
- С Slow decay; no solution agreed.
- Slow decay; solution agreed but  $\ \ F$  not yet implemented.

Under repair or in fair to good repair, but no user identified; or under threat of vacancy with no obvious new user (applicable only to buildings capable of beneficial use)

Repair scheme in progress and (where applicable) end use or user identified; or functionally redundant buildings with new use agreed but not yet implemented.

NOTE Last year's priority category is shown in brackets (otherwise, New Entry is noted).

# ABBREVIATIONS

The Melville building was constructed c1826-1832 as stores

and offices for the Victualling Board to the design of Sir John Rennie Inr, and forms part of the impressive Royal

leaking from the roof, and some windows boarded up.

Historic England is in active discussion with the owner

about the future of the building.

- Conservation Area Listed Building CA
- LB I PA
- Local Planning Authority National Park NP
- RPG
- Registered Park and Garden Scheduled Monument SM
- ΪA Unitary Authority World Heritage Site WHS

	SITE NAME:	South Smithery, South Yard,	Dockyard smithery built 1771, modified C19 and
∋ Historic England	LIST ENTRY NUMBER:	1388413	Contact: Simon Hickman 0117 975 0717
	LIST ENTRY NUMBER:	1200412	Contact: Simon Highman 0117 975 0717
	OWNER TYPE:	Government or agency	
	PRIORITY CATEGORY:	E (E)	
	OCCUPANCY:	Vacant/not in use	becoming flying projectiles.
F 6 1111	CONDITION:	Poor	vacant with no identifiable use. The roof was provided wit a large net in 2017 to prevent dislodged roofing materials
A	DESIGNATION:	Listed Building grade II*	remained in light industrial and storage use until 1997. An options report was issued in 2010, but the building remair
	SITE NAME:	South Saw Mills, South Yard, HM Naval Base, Plymouth	Sawmill built between 1856 and 1859. The saw mills ceased to be used as such in 1987, but the ground floor

1	SITE NAME:	South Smithery, South Yard, HM Naval Base, Plymouth	reconstructed c1897. It remained in use until 1987 when
	DESIGNATION:	Listed Building grade II*	structural faults were discovered. There is continued deterioration of the roof, masonry and interiors. An
AND NO.	CONDITION:	Very bad	options report was issued in 2010, but a repair strategy has not yet been put in place. In 2017 a large net was installed
	OCCUPANCY:	Vacant/not in use	on the roof to prevent dislodged roofing materials falling in
	PRIORITY CATEGORY:	A (A)	high winds.
	OWNER TYPE:	Government or agency	
	LIST ENTRY NUMBER:	1392692	Contact: Simon Hickman 0117 975 0717

© Historic England

Ô



The island incorporates numerous defences/military The coastal fortifications of SITE NAME: monuments from 1549 to C20. It was held for Parliament Drake's Island, Plymouth during the Civil War and used for defence purposes until Scheduled Monument, LB grade 1958. All buildings and structures are in a derelict DESIGNATION: Ш condition. A planning application for conversion to hotel use was granted in 2017, works are yet to commence. CONDITION: Poor OCCUPANCY: Vacant/not in use PRIORITY CATEGORY: D (D) OWNER TYPE: Mixed, multiple owners LIST ENTRY NUMBER: Contact: Phil McMahon 0117 975 0699 1010910

	SITE NAME:	Woodland Fort, Crownhill Road, Crownhill	Palmerston Fort, built between 1863 and 1869. Part of barrack block is in use as a social club, but the rest is
	DESIGNATION:	Scheduled Monument	empty. Remedial repairs have been undertaken and some of the heavy vegetation has recently been cleared. Site is
	CONDITION:	Very bad	prone to vandalism and rubbish dumping. Historic England grant-aided repair works in 2016-17 which has cleared part
	OCCUPANCY:	Part occupied/part in use	of the ditch and helped to drain the caponier, but
	PRIORITY CATEGORY:	C (C)	considerable further work is still required.
	OWNER TYPE:	Local authority	
nd	LIST ENTRY NUMBER:	1002615	Contact: Annie Evans 0117 975 0673

	1002015	Contact. / while Evans of 17 // 5 00/ 5
SITE NAME:	Church of St Mary and All Saints, Church Road, Plymouth	Anglican parish church mainly C15 Local rubble with granite dressings and slate roofs. Chancel and Nave, North
DESIGNATION:	Listed Place of Worship grade II*	and South Aisles, South Porch west tower. Roof coverings are desperately in need of renewal, particularly the nave
CONDITION:	Poor	and inner slopes of north and south aisle. Slates to these areas have previously been covered with bitumen-coated
PRIORITY CATEGORY:	D (D)	hessian and will not be reusable for repairs. Valley gutter
OWNER TYPE:	Religious organisation	also needs renewing. Interior suffers from condensation and poor ventilation. A bid to the last round of Listed
LIST ENTRY NUMBER:	1330541	Places of Worship Roof Repair Grants in 2016 was unsuccessful.

© Historic England

© Historic Englar

Contact: Annie Evans 0117 975 0673

## PRIORITY CATEGORIES

#### Immediate risk of further rapid deterioration or loss of fabric; no А

- solution agreed. Immediate risk of further rapid deterioration or loss of fabric; В solution agreed but not yet implemented.
- C Slow decay; no solution agreed.
- Slow decay; solution agreed but F not yet implemented. Under repair or in fair to good repair, but no user identified; or under threat of vacancy with no

D

Е

use).

Repair scheme in progress and (where applicable) end use or user identified; or functionally redundant buildings with new use agreed but not yet implemented. obvious new user (applicable only to buildings capable of beneficial

NOTE Last year's priority category is shown in brackets (otherwise, New Entry is noted).

- CA
- LB LPA
- Conservation Area Listed Building Local Planning Authority National Park NP RPG
  - Registered Park and Garden Scheduled Monument
- SM
- UA Unitary Authority WHS World Heritage Site

SITE NAME:	Austin Fort and section of military road		
DESIGNATION:	Scheduled Monument	LIST ENTRY NUMBER:	1021380
CONDITION:	Generally satisfactory but with significant localised problems	TREND:	Stable
PRINCIPAL VULNERABILITY:	Scrub/tree growth	NEW ENTRY?:	No
OWNER TYPE:	Local authority	CONTACT:	Annie Evans 0117 975 0673
SITE NAME:	Efford Fort and Efford Emplacement, Military Road	, Efford	
DESIGNATION:	Scheduled Monument	LIST ENTRY NUMBER:	1021135
CONDITION:	Generally satisfactory but with significant localised problems	TREND:	Declining
PRINCIPAL VULNERABILITY:	Deterioration - in need of management	NEW ENTRY?:	No
OWNER TYPE:	Charity (non-heritage)	CONTACT:	Annie Evans 0117 975 0673
SITE NAME:	Fort Stamford		
DESIGNATION:	Scheduled Monument	LIST ENTRY NUMBER:	1002544
CONDITION:	Generally unsatisfactory with major localised problems	TREND:	Declining
PRINCIPAL VULNERABILITY:	Permitted development	NEW ENTRY?:	No
OWNER TYPE:	Private	CONTACT:	Andy Crabb 01626 832093
ITE NAME:	Plympton Castle		
DESIGNATION:	Scheduled Monument, LB grade II*, CA	LIST ENTRY NUMBER:	1003865
CONDITION:	Generally unsatisfactory with major localised problems	TREND:	Declining
PRINCIPAL VULNERABILITY:	Scrub/tree growth	NEW ENTRY?:	No
OWNER TYPE:	Local authority	CONTACT:	Andy Crabb 01626 832093
SITE NAME:	Laira Battery		
DESIGNATION:	Scheduled Monument	LIST ENTRY NUMBER:	1021134
CONDITION:	Generally satisfactory but with significant localised problems	TREND:	Stable
PRINCIPAL VULNERABILITY:	Deterioration - in need of management	NEW ENTRY?:	No
OWNER TYPE:	Private, multiple owners	CONTACT:	Andy Crabb 01626 832093
ITE NAME:	Laira Emplacement, immediately south west of Lair	a Battery	
DESIGNATION:	Scheduled Monument	LIST ENTRY NUMBER:	1020686
CONDITION:	Generally unsatisfactory with major localised problems	TREND:	Declining
PRINCIPAL VULNERABILITY:	Development requiring planning permission	NEW ENTRY?:	No
OWNER TYPE:	Private	CONTACT:	Andy Crabb 01626 832093
SITE NAME:	Plympton Priory		
DESIGNATION:	Scheduled Monument	LIST ENTRY NUMBER:	1017594
CONDITION:	Extensive significant problems	TREND:	Declining
PRINCIPAL VULNERABILITY:	Development requiring planning permission	NEW ENTRY?:	No
OWNER TYPE:	Mixed, multiple owners	CONTACT:	Andy Crabb 01626 832093

## PRIORITY CATEGORIES

#### Immediate risk of further rapid deterioration or loss of fabric; no А

- B Immediate risk of further rapid deterioration or loss of fabric; solution agreed.
   C Slow decay; no solution agreed.

 D Slow decay; solution agreed but F not yet implemented.
 E Under repair or in fair to good repair, but no user identified; or under threat of vacancy with no obvious new user (applicable only to buildings capable of beneficial use) use).

Repair scheme in progress and (where applicable) end use or user identified; or functionally redundant buildings with new use agreed but not yet implemented.

NOTE Last year's priority category is shown in brackets (otherwise, New Entry is noted).

- CA Conservation Area LB Listed Building LPA Local Planning Authon NP National Park RPG Registered Park and 0 SM Scheduled Monumen UA Unitary Authority WHS World Heritage Site
  - Conservation Area Listed Building Local Planning Authority National Park Registered Park and Garden Scheduled Monument

#### HERITAGE AT RISK 2022 / SOUTH WEST / PLYMOUTH, CITY OF (UA) / EXMOOR (NP)

SITE NAME:	Lee Moor Tramway Bridge		
DESIGNATION:	Scheduled Monument	LIST ENTRY NUMBER:	1002637
CONDITION:	Generally satisfactory but with significant localised problems	TREND:	Stable
PRINCIPAL VULNERABILITY:	Collapse	NEW ENTRY?:	No
OWNER TYPE:	Mixed, multiple owners	CONTACT:	Andy Crabb 01626 832093
SITE NAME:	Stonehouse Manor wall		
DESIGNATION:	Scheduled Monument, part in CA	LIST ENTRY NUMBER:	1003850
CONDITION:	Generally unsatisfactory with major localised problems	TREND:	Declining
PRINCIPAL VULNERABILITY:	Collapse	NEW ENTRY?:	No
OWNER TYPE:	Local authority	CONTACT:	Andy Crabb 01626 832093
SITE NAME:	The coastal fortifications of Drake's Island		
DESIGNATION:	Scheduled Monument, LB grade II	LIST ENTRY NUMBER:	1010910
CONDITION:	Generally satisfactory but with significant localised problems	TREND:	Declining
PRINCIPAL VULNERABILITY:	Development requiring planning permission	NEW ENTRY?:	No
OWNER TYPE:	Mixed, multiple owners	CONTACT:	Phil McMahon 0117 975 0699
SITE NAME:	Woodland Fort		
DESIGNATION:	Scheduled Monument	LIST ENTRY NUMBER:	1002615
CONDITION:	Generally unsatisfactory with major localised problems	TREND:	Stable
PRINCIPAL VULNERABILITY:	Deterioration - in need of management	NEW ENTRY?:	No
OWNER TYPE:	Local authority	CONTACT:	Annie Evans 0117 975 0673

# SOMERSET

# EXMOOR (NP)

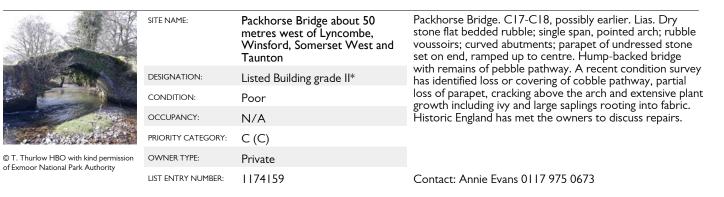
© T. Thurlow HBO with kind permission

of Exmoor National Park Authority

SITE NAME: Dovecote at Little Blackford, Selworthy, Somerset West and Taunton Scheduled Monument, LB grade DESIGNATION: ||\* CONDITION: Poor OCCUPANCY: Vacant/not in use PRIORITY CATEGORY: A (A) OWNER TYPE: Charity (heritage) LIST ENTRY NUMBER: 1020774

This dovecote which survives well requires some repointing, limewashing and repairs to the roof covering in order to secure it in good condition.

Contact: John Ette 0117 975 0687



## PRIORITY CATEGORIES

- Immediate risk of further rapid deterioration or loss of fabric; no
- solution agreed. Immediate risk of further rapid В deterioration or loss of fabric; solution agreed but not yet implemented.
- C Slow decay; no solution agreed.
- Slow decay; solution agreed but F not yet implemented. D Under repair or in fair to good

Е

repair, but no user identified; or under threat of vacancy with no obvious new user (applicable only to buildings capable of beneficial use).

Repair scheme in progress and (where applicable) end use or user identified; or functionally redundant buildings with new use agreed but not yet implemented.

NOTE Last year's priority category is shown in brackets (otherwise. New Entry is noted).

- Conservation Area Listed Building CA LB
- LPA
- Local Planning Authority National Park NP
- RPG Registered Park and Garden Scheduled Monument
- SM ÍΙΑ
- Unitary Authority World Heritage Site WHS
- 165

#### HERITAGE AT RISK 2022 / SOUTH WEST / EXMOOR (NP)

SITE NAME:	Bury Castle, Brompton Regis, Somerset West and	Taunton		
DESIGNATION:	Scheduled Monument	LIST ENTRY NUMBER:	1006170	
CONDITION:	Generally satisfactory but with significant localised problems	TREND:	Declining	
PRINCIPAL VULNERABILITY:	Bracken	No		
OWNER TYPE:	Private	CONTACT:	Charlotte Russell 01271 831505	
SITE NAME:	Bat's Castle: a small multivallate hillfort and associa	ted outwork, Carh	ampton, Somerset West and Taunto	
DESIGNATION:	Scheduled Monument, RPG grade II*	LIST ENTRY NUMBER:	1007667	
CONDITION:	Generally unsatisfactory with major localised problems	TREND:	Declining	
PRINCIPAL VULNERABILITY:	Bracken	NEW ENTRY?:	No	
OWNER TYPE:	Crown	CONTACT:	Charlotte Russell 01271 831505	
SITE NAME:	Mounsey Castle, Dulverton, Somerset West and T	aunton		
DESIGNATION:	Scheduled Monument	LIST ENTRY NUMBER:	1021357	
CONDITION:	Extensive significant problems	TREND:	Improving	
PRINCIPAL VULNERABILITY:	Bracken	NEW ENTRY?:	No	
OWNER TYPE:	Private	CONTACT:	Charlotte Russell 01271 831505	
ITE NAME:	Black Ball Camp: a later prehistoric defended settlement on Gallox Hill, Dunster, Somerset West and Taunton			
DESIGNATION:	Scheduled Monument, RPG grade II*	LIST ENTRY NUMBER:	1007668	
CONDITION:	Extensive significant problems TREND:		Declining	
PRINCIPAL VULNERABILITY:	Bracken NEW ENTRY?: No		No	
OWNER TYPE:	Crown	CONTACT:	Charlotte Russell 01271 831505	
SITE NAME:	St Leonard's Well, Dunster, Somerset West and T	aunton		
DESIGNATION:	Scheduled Monument	LIST ENTRY NUMBER:	1021154	
CONDITION:	Generally satisfactory but with significant localised problems	TREND:	Improving	
PRINCIPAL VULNERABILITY:	Deterioration - in need of management	NEW ENTRY?:	No	
OWNER TYPE:	Crown	CONTACT:	Charlotte Russell 01271 831505	
SITE NAME:	Almsworthy Common: a stone alignment 560 metres south west of Chetsford Bridge, Exford, Somerset West and Taunton			
DESIGNATION:	Scheduled Monument	LIST ENTRY NUMBER:	1015017	
CONDITION:	Generally satisfactory but with minor localised problems	TREND:	Declining	
PRINCIPAL VULNERABILITY:	Stock erosion - localised/limited NEW ENTRY: No		No	
OWNER TYPE:	Charity (heritage)	CONTACT:	Charlotte Russell 01271 831505	
SITE NAME:	Chains Valley stone alignment 400 metres north w	est of Exe Head, Ex	moor, Somerset West and Taunton	
DESIGNATION:	Scheduled Monument	LIST ENTRY NUMBER:	1014278	
CONDITION:	Extensive significant problems	TREND:	Declining	
PRINCIPAL VULNERABILITY:	Plant growth - General NEW ENTRY?: No			
OWNER TYPE:	Local authority	CONTACT:	Charlotte Russell 01271 831505	

## PRIORITY CATEGORIES

#### Immediate risk of further rapid deterioration or loss of fabric; no А

- B Immediate risk of further rapid deterioration or loss of fabric; solution agreed.
   C Slow decay; no solution agreed.

 D Slow decay; solution agreed but F not yet implemented.
 E Under repair or in fair to good repair, but no user lidentified; or under threat of vacancy with no obvious new user (applicable only to buildings capable of beneficial use) use).

Repair scheme in progress and (where applicable) end use or user identified; or functionally redundant buildings with new use agreed but not yet implemented.

NOTE Last year's priority category is shown in brackets (otherwise, New Entry is noted).

- CA Conservation Area LB Listed Building LPA Local Planning Authon NP National Park RPG Registered Park and 0 SM Scheduled Monumen UA Unitary Authority WHS World Heritage Site Conservation Area Listed Building Local Planning Authority National Park Registered Park and Garden Scheduled Monument

#### HERITAGE AT RISK 2022 / SOUTH WEST / EXMOOR (NP)

#### PRIORITY CATEGORIES

#### Immediate risk of further rapid deterioration or loss of fabric; no А

B Immediate risk of further rapid deterioration or loss of fabric; solution agreed.
 C Slow decay; no solution agreed.

 D Slow decay; solution agreed but F not yet implemented.
 E Under repair or in fair to good repair, but no user identified; or under threat of vacancy with no obvious new user (applicable only to buildings capable of beneficial use) use).

Repair scheme in progress and (where applicable) end use or user identified; or functionally redundant buildings with new use agreed but not yet implemented.

NOTE Last year's priority category is shown in brackets (otherwise, New Entry is noted).

- CA Conservation Area LB Listed Building LPA Local Planning Authon NP National Park RPG Registered Park and 0 SM Scheduled Monumen UA Unitary Authority WHS World Heritage Site
  - Conservation Area Listed Building Local Planning Authority National Park Registered Park and Garden Scheduled Monument

#### HERITAGE AT RISK 2022 / SOUTH WEST / EXMOOR (NP) / MENDIP

SITE NAME:

DESIGNATION:

PRIORITY CATEGORY:

LIST ENTRY NUMBER:

OWNER TYPE:

D (C)

Private

1175928

SITE NAME:	Stone circle on Withypool Hill 670 metres ESE of Portford Bridge, Withypool and Hawkridge, Somerset West and Taunton		
DESIGNATION:	Scheduled Monument	LIST ENTRY NUMBER:	1021261
CONDITION:	Generally satisfactory but with significant localised problems	TREND:	Improving
PRINCIPAL VULNERABILITY:	Visitor erosion - extensive	NEW ENTRY ?:	No
OWNER TYPE:	Private	CONTACT:	Charlotte Russell 01271 831505

Former Anglo-Bavarian Brewery, Commercial Road,

Listed Building grade II\*, CA

Shepton Mallet

MENDIP

	SITE NAME:	Kilmersdon Lodges, Kilmersdon	Pair of lodges, gate piers and gates, associated with Ammerdown House, built from 1788 to 1794, situated on
	DESIGNATION:	Listed Building grade II*, RPG grade II*	Ammerdown House, built from 1788 to 1794, situated on the edge of late C18 to early C19 park. The lodges were ruinous when listed in the 1960s and their potential for
	CONDITION:	Poor	reuse is limited by their size. A feasibility study has been undertaken but the scale of the project indicated was
	OCCUPANCY:	Vacant/not in use	prohibitive. A schedule of work has been undertaken to
	PRIORITY CATEGORY:	E (E)	stabilise the surviving fabric; however, the building has no roof and remains vulnerable (2022).
	OWNER TYPE:	Private	
ıd	LIST ENTRY NUMBER:	3074	Contact: Rhiannon Rhys 0117 975 0685

© Historic England



© Historic England



further work has been undertaken as of 2022. CONDITION: Poor OCCUPANCY: Part occupied/part in use PRIORITY CATEGORY: A (A) OWNER TYPE: Commercial company LIST ENTRY NUMBER: 1296561 Contact: Rhiannon Rhys 0117 975 0685 Early C17 timber-framed brewhouse later utilised as a SITE NAME: Outbuilding about 30 metres west of Higher Southtown cottage, now part calf shed/hay store. In poor condition Farm, Southtown Lane, West due to lack of maintenance and beneficial use for many years. Emergency clearance and stabilisation works to the Pennard building have been undertaken by Mendip District Council. DESIGNATION: Listed Building grade II\* The site passed into new ownership in Spring 2020. Basic but urgent structural repairs were completed in Autumn CONDITION: Poor 2021 grant aided by the Covic 19 Emergency Heritage at OCCUPANCY: Part occupied/part in use Risk Response Fund. Futher works are required.

© Mendip District Council

Contact: Sarah Ball 0117 975 0666

Brewery, now warehouses, built in 1864. Whilst partly

occupied at ground floor level, most of the building has been vacant for many years. A feasibility study has been

deficit. A partial collapse has now been repaired. No

undertaken which has identified a substantial conservation

-	SITE NAME:	Gatehouse to west of Manor Farmhouse, Whatley	Gatehouse, C15 built from random local limestone rubble with a plain tile roof. Two storeys, all window openings
-	DESIGNATION:	Listed Building grade I	blocked apart from left side of ground floor. The arched entry is slightly left of centre and there is a Tudor arch
A LOUGH	CONDITION:	Poor	doorway within the passage. Rear has stone steps to first floor doorway on the left side. The building is showing signs
ALC: NO	OCCUPANCY:	Vacant/not in use	of structural movement to the south gable and significant
のないのた	PRIORITY CATEGORY:	C (C)	deflection to the roof. Some areas of stone work are very weak, particularly around the small door under the arch.
- Cable	OWNER TYPE:	Private	The vegetation to the east side needs to be removed.
	LIST ENTRY NUMBER:	1175158	Contact: Sarah Ball 0117 975 0666

© Historic England

## PRIORITY CATEGORIES

- Immediate risk of further rapid deterioration or loss of fabric; no
- solution agreed. Immediate risk of further rapid В deterioration or loss of fabric; solution agreed but not yet implemented.
- С Slow decay; no solution agreed.
- Slow decay; solution agreed but F not yet implemented. Under repair or in fair to good

D

Е

use)

repair, but no user identified; or under threat of vacancy with no obvious new user (applicable only to buildings capable of beneficial

Repair scheme in progress and (where applicable) end use or user identified; or functionally redundant buildings with new use agreed but not yet implemented.

NOTE Last year's priority category is shown in brackets (otherwise, New Entry is noted).

# ABBREVIATIONS

ΪA

- Conservation Area Listed Building CA
- LB I PA
  - Local Planning Authority National Park
- NP RPG
- Registered Park and Garden Scheduled Monument SM
- Unitary Authority World Heritage Site WHS

#### HERITAGE AT RISK 2022 / SOUTH WEST / MENDIP

	SITE NAME:	Fenny Castle Cross: a medieval wayside cross 20 metres north west of Castle Farm, Castle, Wookey	A medieval stone cross thought to date back to the early CI4. Despite the loss of its shaft, the rest of the structure survives in situ though in very bad condition. Several stones show signs of fracture, the joints are open and missing
	DESIGNATION:	Scheduled Monument	mortar and vegetation is slowly encroaching.
	CONDITION:	Very bad	
	OCCUPANCY:	N/A	
and the second second second	PRIORITY CATEGORY:	A (A)	
© Historic England	OWNER TYPE:	Private, multiple owners	
	LIST ENTRY NUMBER:	1015797	Contact: Alessandra Perrone 0117 975 1345



	SITE NAME:	Baptist Chapel, Frome Road, Beckington	Chapel dated 1786 now converted to community use as a pre-school as well as a place of worship. Random rubble,		
	DESIGNATION:	Listed Place of Worship grade II, CA	with plain corner pilasters, pilasters between each bay and a central pediment with balustraded parapet to each side. Roof aging and some slate slippage. Stone balustraded		
	CONDITION:	Poor	parapet needs repair work. Some broken panes of glass.		
	PRIORITY CATEGORY:	C (C)			
	OWNER TYPE:	Religious organisation			
	LIST ENTRY NUMBER:	1296104	Contact: Annie Evans 0117 975 0673		

© Historic England

And Co	SITE NAME:	Church of the Holy Trinity, Binegar	Parish church rebuilt in the C15 with the tower dating from 1858. The building is generally well maintained but the slated roofs require complete recovering and new ceilings. The roofs are covered in asbestos cement slates with fibreboard ceilings below. The slates require annual attention to deal with leaks, which have significantly disfigured the ceilings. The floors also need work due to
	DESIGNATION:	Listed Place of Worship grade II*	
1 here	CONDITION:	Poor	
44 1000	PRIORITY CATEGORY:	C (C)	
	OWNER TYPE:	Religious organisation	rotten joists.
	LIST ENTRY NUMBER:	1058641	Contact: Annie Evans 0117 975 0673

© Historic England

14	SITE NAME:	Church of St John the Baptist, Church Lane, Chilcompton	Parish church dating from the C15 much rebuilt in the C19. The nave north parapet has been secured, and there was a significant problem in the eastward parts of the building which had severe frost damage to limestone copings and
	DESIGNATION:	Listed Place of Worship grade II*	
	CONDITION:	Poor	string courses and further problems with poor walling stone and pointing. A Listed Places of Worship Roof
	PRIORITY CATEGORY:	D (D)	Repairs Grant awarded in 2015 enabled most work to be completed. Some very significant boundary wall repairs are still required and as of 2022 works are being proposed to
	OWNER TYPE:	Religious organisation	
	LIST ENTRY NUMBER:	1345096	address the issue.
			Contact: Annie Evans 0117 975 0673

© Historic England



SITE NAME:	Church of All Saints, Pound Lane, Downhead	Parish church with a perpendicular tower from the CI4 Nave, chancel and south porch from the mid CI8, the	
DESIGNATION:	Listed Place of Worship grade II*	building also has some C19 restorations. The building is generally well maintained. However it is exposed and water	
CONDITION:	Poor	penetration to the tower is now spreading and affecting the nave roof structure as well as the tower arch.	
PRIORITY CATEGORY:	C (C)		
OWNER TYPE:	Religious organisation		
LIST ENTRY NUMBER:	1174065	Contact: Annie Evans 0117 975 0673	

© Historic England

# PRIORITY CATEGORIES

## Immediate risk of further rapid deterioration or loss of fabric; no А

- Immediate risk of further rapid deterioration or loss of fabric; solution agreed but not yet В implemented.
- C Slow decay; no solution agreed.

 D Slow decay; solution agreed but F not yet implemented.
 E Under repair or in fair to good repair, but no user identified; or under threat of vacancy with no obvious new user (applicable only to buildings capable of beneficial use) use).

Repair scheme in progress and (where applicable) end use or user identified; or functionally redundant buildings with new use agreed but not yet implemented.

NOTE Last year's priority category is shown in brackets (otherwise, New Entry is noted).

- CA LB LPA NP RPG SM
- Conservation Area Listed Building Local Planning Authority National Park Registered Park and Garden Scheduled Monument
- UA Unitary Authority WHS World Heritage Site

#### HERITAGE AT RISK 2022 / SOUTH WEST / MENDIP

	SITE NAME:	Christ Church, Christchurch Street West, Frome	Built 1817-1818 as an aisled nave, with crenellated east tower. Eastern extension built 1904-1905, the south transept in 1899, and the north transept 1929. Perpendicular style, with traceried openwork parapets, pinnacles and gargoyles over buttresses. The rainwater goods are in poor condition. There is detrimental external secondary glazing and large number of tingles (temporary repairs) on chancel roof.
	DESIGNATION:	Listed Place of Worship grade II*, CA	
Fooder	CONDITION:	Poor	
	PRIORITY CATEGORY:	C (C)	
	OWNER TYPE:	Religious organisation	
	LIST ENTRY NUMBER:	1057853	Contact: Annie Evans 0117 975 0673
© Historic England			

C



	SITE NAME:	Church of St Giles, Church Walk, Leigh-on-Mendip	Medieval parish church dating from c1350, rebuilt c150 Well maintained. The chancel roof was repaired with	
	DESIGNATION:	Listed Place of Worship grade I	Listed Places of Worship Roof Repairs Grant and in 2017 the congregation received National Lottery Heritage Fund	
10.00	CONDITION:	Fair	Grant for Places of Worship to address the Nave roof. Some internal reordering has been undertaken. Iron	
100	PRIORITY CATEGORY:	C (C)	cramps are pushing apart the joints in the parapets and the	
	OWNER TYPE:	Religious organisation	south aisle parapet is leaning so this work is still required.	
	LIST ENTRY NUMBER:	1058345	Contact: Annie Evans 0117 975 0673	


© Historic England

	SITE NAME:	Church of St Mary, St Mary's Road, Meare	Anglican parish church C14 of chancel, nave, north and south aisles, north vestry and west tower. Built of coursed lias stone with parapets partly missing. Chancel has queen post roof; wagon roofs elsewhere including good panelled roof to nave. Church suffered heritage crime in early 2020. Roof repairs have been carried out but the damage to the interior remains.
	DESIGNATION:	Listed Place of Worship grade I	
Innn) All	CONDITION:	Poor	
He III , Des	PRIORITY CATEGORY:	A (A)	
and the second	OWNER TYPE:	Religious organisation	
	LIST ENTRY NUMBER:	1058750	Contact: Annie Evans 0117 975 0673

© Historic England Archive

	SITE NAME:	Church of St Andrew, Mells	Parish church. Predominantly late C15, tower of mid C16, mid C19 restoration. Doulting ashlar; low pitched roofs. Clerestoried nave with north and south aisles, continuing as chapels clasping the chancel and polygonal vestry of 1485. Important fixtures, fittings and furnishings. The church is generally very well maintained but the roofing materials are coming to the end of their lives. The poor condition
	DESIGNATION:	Listed Place of Worship grade I, CA	
	CONDITION:	Poor	
	PRIORITY CATEGORY:	D (D)	
	OWNER TYPE:	Religious organisation	classification therefore relates to the roof only.
	LIST ENTRY NUMBER:	1295876	Contact: Annie Evans 0117 975 0673

© Historic England



SITE NAME:	Church of St Leonard, Stoke Street, Rodney Stoke	Small Anglican parish church with C12 origins and later additions. Restored in 1879. Perpendicular style. The
DESIGNATION:	Listed Place of Worship grade I	pierced parapet along the top of the nave is rapidly deteriorating.
CONDITION:	Poor	-
PRIORITY CATEGORY:	A (A)	
OWNER TYPE:	Religious organisation	
LIST ENTRY NUMBER:	1058592	Contact: Alessandra Perrone 0117 975 1345

© Historic England

# PRIORITY CATEGORIES

## Immediate risk of further rapid deterioration or loss of fabric; no А

- Immediate risk of further rapid deterioration or loss of fabric; solution agreed but not yet В implemented.
- C Slow decay; no solution agreed.
- D Slow decay; solution agreed but F not yet implemented.
   E Under repair or in fair to good repair, but no user lacentified; or under threat of vacancy with no obvious new user (applicable only to buildings capable of beneficial use) use).

Repair scheme in progress and (where applicable) end use or user identified; or functionally redundant buildings with new use agreed but not yet implemented.

NOTE Last year's priority category is shown in brackets (otherwise, New Entry is noted).

- CA Conservation Area LB Listed Building LPA Local Planning Authon NP National Park RPG Registered Park and 0 SM Scheduled Monumen UA Unitary Authority WHS World Heritage Site
  - Conservation Area Listed Building Local Planning Authority National Park Registered Park and Garden Scheduled Monument

#### HERITAGE AT RISK 2022 / SOUTH WEST / MENDIP

	SITE NAME:	Church of St Peter, Hornblotton, West Bradley (DET)	Anglican Parish Church 1872-4 designed by Sir TG Jackson. Ham stone Doulting dressings, tile roofs with tilestone eaves, coped verges with floral finials, tile hung tower and
	DESIGNATION:	Listed Place of Worship grade I	tiled broach spire. Nave, south porch, combined vestry and organ loft, chancel, west tower. Notable for its very unified
	CONDITION:	Poor	high quality and unaltered interior; the first sgraffito rev interior, executed in two colours, also fine mosaic floo and good stained glass by Powell and Sons and first ele
	PRIORITY CATEGORY:	C (New entry)	
	OWNER TYPE:	Religious organisation	striking clock. Nave roof in poor condition and sgraffito badly cracked and detatching from the wall in places.
	LIST ENTRY NUMBER:	1058789	Contact: Annie Evans 0117 975 0673
listoric England			

© Historic England



	SITE NAME:	Church of St Matthew, High Street, Wookey	Parish church, dated predominantly from C15 but with C13 chancel. The building is well maintained, however the
æ	DESIGNATION:	Listed Place of Worship grade I	nave and aisle roofs are improperly fixed and thus split and leak annually letting water into the C15 roof structure.
-	CONDITION:	Poor	
	PRIORITY CATEGORY:	C (C)	
1	OWNER TYPE:	Religious organisation	
	LIST ENTRY NUMBER:	1295105	Contact: Annie Evans 0117 975 0673

© Historic England

SITE NAME:	Small multivallate promontory fort on Blacker's Hil	l, Chilcompton	
DESIGNATION:	Scheduled Monument	LIST ENTRY NUMBER:	1015493
CONDITION:	Generally satisfactory but with significant localised problems	TREND:	Declining
PRINCIPAL VULNERABILITY:	Animal burrowing - moderate	NEW ENTRY?:	No
OWNER TYPE:	Private	CONTACT:	Alessandra Perrone 0117 975 1345
SITE NAME:	Bowl barrow 300 metres north east of Whitnell C	orner, Emborough	
DESIGNATION:	Scheduled Monument	LIST ENTRY NUMBER:	1011670
CONDITION:	Extensive significant problems	TREND:	Declining
PRINCIPAL VULNERABILITY:	Arable ploughing	NEW ENTRY?:	No
OWNER TYPE:	Private	CONTACT:	Alessandra Perrone 0117 975 1345
SITE NAME:	Drying house at The Coach House, Willow Vale, F	rome	
DESIGNATION:	Scheduled Monument, LB grade II, CA	LIST ENTRY NUMBER:	1016955
CONDITION:	Extensive significant problems TREND:		Declining
PRINCIPAL VULNERABILITY:	Deterioration - in need of management NEW EN		No
OWNER TYPE:	Commercial company	CONTACT:	Alessandra Perrone 0117 975 1345
SITE NAME:	Glastonbury lake village, Godney		
DESIGNATION:	Scheduled Monument	LIST ENTRY NUMBER:	1006156
CONDITION:	Generally satisfactory but with significant localised problems	TREND:	Unknown
PRINCIPAL VULNERABILITY:	Drainage/dewatering	NEW ENTRY?:	No
OWNER TYPE:	Charity (heritage)	CONTACT:	Alessandra Perrone 0117 975 1345
SITE NAME:	Lake villages north west of Oxenpill, Meare		
DESIGNATION:	Scheduled Monument	LIST ENTRY NUMBER:	1006160
CONDITION:	Extensive significant problems	TREND:	Declining
PRINCIPAL VULNERABILITY:	Drainage/dewatering	NEW ENTRY?:	No
OWNER TYPE:	Private, multiple owners	CONTACT:	Alessandra Perrone 0117 975 1345

#### PRIORITY CATEGORIES

Immediate risk of further rapid deterioration or loss of fabric; no А

Immediate risk of further rapid deterioration or loss of fabric; solution agreed but not yet В

implemented. C Slow decay; no solution agreed.

use).

D Slow decay; solution agreed but F not yet implemented.
 E Under repair or in fair to good repair, but no user lidentified; or under threat of vacancy with no obvious new user (applicable only to buildings capable of beneficial use)

Repair scheme in progress and (where applicable) end use or user identified; or functionally redundant buildings with new use agreed but not yet implemented.

NOTE Last year's priority category is shown in brackets (otherwise, New Entry is noted).

- CA Conservation Area LB Listed Building LPA Local Planning Authon NP National Park RPG Registered Park and 0 SM Scheduled Monumen UA Unitary Authority WHS World Heritage Site Conservation Area Listed Building Local Planning Authority National Park Registered Park and Garden Scheduled Monument

#### HERITAGE AT RISK 2022 / SOUTH WEST / MENDIP

SITE NAME: Section of the Abbot's Way trackway, 500 metres WSW of Honeygar Farm, Meare			
DESIGNATION:	Scheduled Monument	LIST ENTRY NUMBER:	1014432
CONDITION:	Extensive significant problems	TREND:	Declining
PRINCIPAL VULNERABILITY:	Drainage/dewatering	No	
OWNER TYPE:	Local authority	CONTACT:	Alessandra Perrone 0117 975 1345
SITE NAME:	Sections of the Sweet Track and Post Track, 240 n	netres south west o	of Sunnyside Farm, Meare
DESIGNATION:	Scheduled Monument	LIST ENTRY NUMBER:	1014440
CONDITION:	Unknown	TREND:	Unknown
PRINCIPAL VULNERABILITY:	Drainage/dewatering	NEW ENTRY?:	No
OWNER TYPE:	Private	CONTACT:	Alessandra Perrone 0117 975 1345
SITE NAME:	Sections of the Sweet Track and Post Track, 250 n	netres ESE of Statio	n House, Meare
DESIGNATION:	Scheduled Monument	LIST ENTRY NUMBER:	1014831
CONDITION:	Unknown	TREND:	Unknown
PRINCIPAL VULNERABILITY:	Drainage/dewatering	NEW ENTRY?:	No
OWNER TYPE:	Private, multiple owners	CONTACT:	Alessandra Perrone 0117 975 1345
SITE NAME:	Timber trackway site, 700 metres west of Honeyg	ar Farm, Meare	
DESIGNATION:	Scheduled Monument	LIST ENTRY NUMBER:	1014434
CONDITION:	Unknown	TREND:	Unknown
PRINCIPAL VULNERABILITY:	Drainage/dewatering	No	
OWNER TYPE:	Private	CONTACT:	Alessandra Perrone 0117 975 1345
SITE NAME:	Fussell's Lower Works: an iron edge tool works, 2	10 metres south ea	ast of Wadbury, Mells
DESIGNATION:	Scheduled Monument, LB grade II LIST ENTRY NUMBER: 1019796		1019796
CONDITION:	Generally satisfactory but with significant localised TREND: Stable		Stable
PRINCIPAL VULNERABILITY:	Scrub/tree growth NEW ENTRY?: No		No
OWNER TYPE:	Private	CONTACT:	Melanie Barge 0117 975 1300
ITE NAME:	Whatley Combe Roman villa, Nunney		
DESIGNATION:	Scheduled Monument	LIST ENTRY NUMBER:	1006188
CONDITION:	Extensive significant problems	TREND:	Declining
PRINCIPAL VULNERABILITY:	Arable ploughing	NEW ENTRY?:	No
OWNER TYPE:	Mixed, multiple owners	CONTACT:	Alessandra Perrone 0117 975 1345
SITE NAME:	Bowl barrow 250 metres north east of King Down	Farm, Priddy	
DESIGNATION:	Scheduled Monument	LIST ENTRY NUMBER:	1011530
CONDITION:	Generally satisfactory but with significant localised problems	TREND:	Declining
PRINCIPAL VULNERABILITY:	Arable clipping	NEW ENTRY?:	No
OWNER TYPE:	Commercial company, multiple owners	CONTACT:	Alessandra Perrone 0117 975 1345
SITE NAME:	Bowl barrow 300 metres south west of Moor Viev	v, Priddy	
DESIGNATION:	Scheduled Monument	LIST ENTRY NUMBER:	1009773
CONDITION:	Extensive significant problems	TREND:	Declining
PRINCIPAL VULNERABILITY:	Animal burrowing - extensive	NEW ENTRY?:	No
OWNER TYPE:	Private	CONTACT:	Alessandra Perrone 0117 975 1345

#### PRIORITY CATEGORIES

Immediate risk of further rapid deterioration or loss of fabric; no А

B Immediate risk of further rapid deterioration or loss of fabric; solution agreed.
 C Slow decay; no solution agreed.

D Slow decay; solution agreed but F not yet implemented.
 E Under repair or in fair to good repair, but no user lidentified; or under threat of vacancy with no obvious new user (applicable only to buildings capable of beneficial use)

use).

Repair scheme in progress and (where applicable) end use or user identified; or functionally redundant buildings with new use agreed but not yet implemented.

NOTE Last year's priority category is shown in brackets (otherwise, New Entry is noted).

- CA Conservation Area LB Listed Building LPA Local Planning Authon NP National Park RPG Registered Park and 0 SM Scheduled Monumen UA Unitary Authority WHS World Heritage Site
  - Conservation Area Listed Building Local Planning Authority National Park Registered Park and Garden Scheduled Monument

#### HERITAGE AT RISK 2022 / SOUTH WEST / MENDIP / SEDGEMOOR

SITE NAME:	Bowl barrow 800 metres south of Townsend Farm, Priddy				
DESIGNATION:	Scheduled Monument	LIST ENTRY NUMBER:	1009740		
CONDITION:	Generally satisfactory but with significant localised problems	TREND:	Declining		
PRINCIPAL VULNERABILITY:	Animal burrowing - extensive	NEW ENTRY?:	No		
OWNER TYPE:	Private	CONTACT:	Alessandra Perrone 0117 975 1345		
SITE NAME:	Romano-British settlement on Stoke Moor, Rodne	y Stoke / Cheddar			
DESIGNATION:	Scheduled Monument	LIST ENTRY NUMBER:	1011125		
CONDITION:	Generally unsatisfactory with major localised problems	TREND:	Declining		
PRINCIPAL VULNERABILITY:	Arable ploughing	NEW ENTRY?:	No		
OWNER TYPE:	Mixed, multiple owners	CONTACT:	Alessandra Perrone 0117 975 1345		
SITE NAME:	Group of round barrows 750 metres north west o	f lvy Cottage, St. C	uthbert Out		
DESIGNATION:	Scheduled Monument	LIST ENTRY NUMBER:	1020494		
CONDITION:	Extensive significant problems	TREND:	Declining		
PRINCIPAL VULNERABILITY:	Arable ploughing	NEW ENTRY?:	No		
OWNER TYPE:	Private	CONTACT:	Alessandra Perrone 0117 975 1345		
SITE NAME:	Marston Moat, Trudoxhill				
DESIGNATION:	Scheduled Monument	LIST ENTRY NUMBER:	1016302		
CONDITION:	Generally unsatisfactory with major localised problems	TREND:	Declining		
PRINCIPAL VULNERABILITY:	Animal burrowing - moderate	NEW ENTRY?:	No		
OWNER TYPE:	Commercial company	CONTACT:	Alessandra Perrone 0117 975 1345		

# SEDGEMOOR

	SITE NAME:	Church of StMary, Charlynch, Spaxton	Anglican parish church; now deconsecrated. C11, C13, C15; tower probably of 1867; restored 1887. Rubble,
	DESIGNATION:	Listed Building grade I	coped verges, slate roofs. Chancel, nave, south porch and transeptal south chapel, vestry and organ chamber, west
	CONDITION:	Poor	tower. Nave has late Norman south doorway, interior plastered; CI5 moulded plaster ceiling; Norman responds
	OCCUPANCY:	Vacant/not in use	to CI3 chancel arch. Vegetation growth, roofs and
	PRIORITY CATEGORY:	C (C)	rainwater goods in poor condition.
	OWNER TYPE:	Private	
	LIST ENTRY NUMBER:	782 2	Contact: Annie Evans 0117 975 0673

© Historic England



SITE NAME:	Westonzoyland Pumping Station, Westonzoyland	A former pumping station, built in the early C19, now preserved by the Westonzoyland Engine Trust. The first
DESIGNATION:	Listed Building grade II*	pumping station to be built to lift floodwater from the Somerset Levels and Moors, and the only one to survive
CONDITION:	Poor	with the steam engine still working and with the buildings intact. Much work has been done but further repair is
OCCUPANCY:	N/A	needed, and the Trust has been working up a scheme for
PRIORITY CATEGORY:	C (C)	reuse of underused areas. Parts are under possible threat from rapid alteration of surrounding drainage. Historic
OWNER TYPE:	Charity (heritage)	England is grant aiding the investigation of cracking to the building close to the riverbank.
LIST ENTRY NUMBER:	1174295	Contact: Annie Evans 0117 975 0673

© Historic England

- Immediate risk of further rapid deterioration or loss of fabric; no А
- Immediate risk of further rapid deterioration or loss of fabric; solution agreed but not yet В implemented.
- C Slow decay; no solution agreed.

 D Slow decay; solution agreed but F not yet implemented.
 E Under repair or in fair to good repair, but no user lidentified; or under threat of vacancy with no obvious new user (applicable only to buildings capable of beneficial use) use).

Repair scheme in progress and (where applicable) end use or user identified; or functionally redundant buildings with new use agreed but not yet implemented.

NOTE Last year's priority category is shown in brackets (otherwise, New Entry is noted).

- CA Conservation Area LB Listed Building LPA Local Planning Authon NP National Park RPG Registered Park and 0 SM Scheduled Monumen UA Unitary Authority WHS World Heritage Site
  - Conservation Area Listed Building Local Planning Authority National Park Registered Park and Garden Scheduled Monument

#### HERITAGE AT RISK 2022 / SOUTH WEST / SEDGEMOOR

	SITE NAME:	Church of All Saints, High Street, Ashcott	Parish church. Mainly C15 with alterations in the C19. The woodblock floor has lifted and is decayed in many places.
0	DESIGNATION:	Listed Place of Worship grade II*	This could be due to a leak from the buried CI9 cast iron heating pipework. The vestry roof needs re-covering and
	CONDITION:	Fair	significant masonry repairs to the tower and nave parapets will be needed in the near future.
And a second second	PRIORITY CATEGORY:	C (C)	
THE PARTY	OWNER TYPE:	Religious organisation	
	LIST ENTRY NUMBER:	1058957	Contact: Annie Evans 0117 975 0673

© Historic England

	SITE NAME:	Baptist Church, St Mary Street, Bridgwater	Baptist church, built in 1837 by Edwin Down. Rectangular plan with schoolrooms to the rear. Classical frontage with
	DESIGNATION:	Listed Place of Worship grade II*, CA	Bath stone pediment and cornice, flight of steps up to central Egyptian style doors. High level stonework is in poor condition. Rainwater goods are also poor. Rear of the building has vegetation growth and the brickwork needs repointing.
	CONDITION:	Poor	
	PRIORITY CATEGORY:	C (C)	needs repointing.
	OWNER TYPE:	Religious organisation	
	LIST ENTRY NUMBER:	1298798	Contact: Annie Evans 0117 975 0673
storic England			

© Histo

	SITE NAME:	Church of St Edward, Church Lane, Chilton Polden	Parish church of C15 origin, largely rebuilt in 1889. Rubble, slate roofs with coped verges and bellcote at west end.
	DESIGNATION:	Listed Place of Worship grade II	Chancel and nave, north aisle, north transept, north and south porches and vestry. Neo-Perpendicular with some
	CONDITION:	Poor	Perpendicular features remaining. There is cracking to the vestry wall and the roof covering is failing. The church w awarded a Listed Places of Worship Roof Repairs Grant
	PRIORITY CATEGORY:	C (C)	
	OWNER TYPE:	Religious organisation	2016 but more repairs are required.
	LIST ENTRY NUMBER:	1060126	Contact: Annie Evans 0117 975 0673

© Historic England

-	SITE NAME:	Church of the Holy Cross, Church Road, Middlezoy	Anglican parish church. C13, C14, C15, C16, restored C19. Coursed and squared lias, slate and lead roofs, coped
	DESIGNATION:	Listed Place of Worship grade I	verges, finials. Chancel, nave, south aisle and a south porch, north transept. Tall three-stage C15 tower with canopied
	CONDITION:	Poor	north transept. Tall three-stage C15 tower with canopie niches and pinnacles to buttresses. Suffered from heritag crime in early 2020. The aisle roof now has a temporary
	PRIORITY CATEGORY:	A (A)	felt covering.
	OWNER TYPE:	Religious organisation	
	LIST ENTRY NUMBER:	1344695	Contact: Annie Evans 0117 975 0673

© Historic England



D

Е

SITE NAME:	Church of St Mary, Fore Street, North Petherton	The chuin includin	
DESIGNATION:	Listed Place of Worship grade I	tower a for a vill	
CONDITION:	Poor	roof hav Fund an	
PRIORITY CATEGORY:	F (F)	Worshi	
OWNER TYPE:	Religious organisation	goods is Worshi	
LIST ENTRY NUMBER:	1058924	remove	

© Historic England

urch was mostly built in the late CI4 and early CI5 ng the tower, in a Perpendicular style. Inside the at the height of the nave is a fine fan vault, unusual llage church. The north aisle parapet and south aisle ve been repaired with National Lottery Heritage nd Historic England Repair Grant for Places of ip, completed in 2013. Further work to rainwater is now complete, funded by a Listed Places of ip Roof Repairs Grant. Some unsafe stonework was ed by rope access masons in 2017, but the ornate tower is still in need of repair.

Contact: Annie Evans 0117 975 0673

#### PRIORITY CATEGORIES

- Immediate risk of further rapid deterioration or loss of fabric; no А
- solution agreed. Immediate risk of further rapid deterioration or loss of fabric; В solution agreed but not yet implemented.
- C Slow decay; no solution agreed.
- Slow decay; solution agreed but F not yet implemented.
- Under repair or in fair to good repair, but no user identified; or under threat of vacancy with no obvious new user (applicable only to buildings capable of beneficial use).

Repair scheme in progress and (where applicable) end use or user identified; or functionally redundant buildings with new use agreed but not yet implemented.

NOTE Last year's priority category is shown in brackets (otherwise, New Entry is noted).

#### ABBREVIATIONS

- CA
- LB LPA
- Conservation Area Listed Building Local Planning Authority National Park NP RPG
  - Registered Park and Garden Scheduled Monument
- SM

UA Unitary Authority WHS World Heritage Site

#### HERITAGE AT RISK 2022 / SOUTH WEST / SEDGEMOOR

	SITE NAME:	Church of St Michael and All Angels, Rye, Puriton	Parish church. CI4 to CI5 chancel nave and north aisle and early CI3 unbuttressed west tower with lancet
	DESIGNATION:	Listed Place of Worship grade I	window. South porch, north vestry. Coursed rubble, freestone dressings, mixed material roofs, interior has
	CONDITION:	Poor	Perpendicular rood screen. Tower render failing and for from the tower. Historic England gave advice following
	PRIORITY CATEGORY:	C (C)	removal of the render in late 2016. Additional issues with
	OWNER TYPE:	Religious organisation	the vestry wall and aisle roof remain.
	LIST ENTRY NUMBER:	1344664	Contact: Annie Evans 0117 975 0673

© Historic England

	SITE NAME:	Church of St Mary Magdalene, Stockland Bristol	Parish church built in 1865 of blue lias rubble stone. Designed by Arthur of Plymouth for the Daniel family of
	DESIGNATION:	Listed Place of Worship grade II	Stockland Manor. Roofs need re-covering and there are a number of slipped tiles. Structural stability is poor with
	CONDITION:	Poor	cracking to window surrounds and major fracture through the tower, loose and bulging stonework. Some repairs to
	PRIORITY CATEGORY:	C (C)	valley gutter and one window which was blown in, were
	OWNER TYPE:	Religious organisation	carried out in 2017 and in 2019 the kneeler and copings to the vestry gable were reset. The parish is putting together
	LIST ENTRY NUMBER:	1059049	proposals for repair but the church remains in a very poor state.
storic England			Contact: Annie Evans 0117 975 0673

© Histo

	SITE NAME:	Church of St Peter, Church Lane, West Huntspill	Large parish church, with chancel, nave, quire aisles and nave aisles, two-storeyed south porch and western tower.
	DESIGNATION:	Listed Place of Worship grade I	Largely C14, lias with Ham stone dressings. The church was gutted by fire in 1878 and restored in neo-Gothic style.
	CONDITION:	Poor	The aisle roofs leakand lias stone is problematic on the tower and north aisle. The church has been awarded a
	PRIORITY CATEGORY:	C (C)	National Lottery Heritage Fund grant for the tower and
	OWNER TYPE:	Religious organisation	interior improvements with work now underway.
	LIST ENTRY NUMBER:	1060138	Contact: Annie Evans 0117 975 0673

© Historic England

	SITE NAME:	Church of St Mary, Main Road, Westonzoyland	Parish church of C13, C14, C15, C16 and C19 with significant additions by WD Caroe 1933-1939. Notable for
	DESIGNATION:	Listed Place of Worship grade I	housing 500 defeated rebels following the Battle of Sedgemoor in 1685. The C15 timber roof structure is of
	CONDITION:	Fair	considerable significance with carved angel corbels. The congregation undertook a large scheme of roof repair in
	PRIORITY CATEGORY:	F (F)	2016 with a Listed Places of Worship Roof Repairs Grant
	OWNER TYPE:	Religious organisation	but there are concerns about the condition of the tower.
	LIST ENTRY NUMBER:	7435	Contact: Annie Evans 0117 975 0673

#### © Historic England

SITE NAME:	Medieval estate boundary earthwork on Shute Shelve Hill, Axbridge / Winscombe and Sandford		
DESIGNATION:	Scheduled Monument	LIST ENTRY NUMBER:	1015495
CONDITION:	Generally satisfactory but with minor localised problems	TREND:	Declining
PRINCIPAL VULNERABILITY:	Scrub/tree growth	NEW ENTRY ?:	No
OWNER TYPE:	Charity (heritage)	CONTACT:	Charlotte Russell 01271 831505
SITE NAME:	Horsey medieval settlement immediately north of	Board's Farm, Bridg	gwater Without
DESIGNATION:	Scheduled Monument	LIST ENTRY NUMBER:	1020438
CONDITION:	Extensive significant problems	TREND:	Declining
PRINCIPAL VULNERABILITY:	Arable ploughing	NEW ENTRY?:	No
OWNER TYPE:	Private, multiple owners	CONTACT:	Charlotte Russell 01271 831505

#### PRIORITY CATEGORIES

#### Immediate risk of further rapid deterioration or loss of fabric; no А

Immediate risk of further rapid deterioration or loss of fabric; solution agreed but not yet В

implemented. C Slow decay; no solution agreed.

D Slow decay; solution agreed but F not yet implemented.
 E Under repair or in fair to good repair, but no user identified; or under threat of vacancy with no obvious new user (applicable only to buildings capable of beneficial use)

use).

Repair scheme in progress and (where applicable) end use or user identified; or functionally redundant buildings with new use agreed but not yet implemented.

NOTE Last year's priority category is shown in brackets (otherwise, New Entry is noted).

- CA Conservation Area LB Listed Building LPA Local Planning Authon NP National Park RPG Registered Park and 0 SM Scheduled Monumen UA Unitary Authority WHS World Heritage Site
  - Conservation Area Listed Building Local Planning Authority National Park Registered Park and Garden Scheduled Monument

#### HERITAGE AT RISK 2022 / SOUTH WEST / SEDGEMOOR

HERITAGE AT RISK 2022 / SOUTH		х 		
SITE NAME:	Timber trackways 850 metres east of Catcott Burtle Farm, Burtle			
DESIGNATION:	Scheduled Monu	ment	LIST ENTRY NUMBER:	1014433
CONDITION:	Unknown		TREND:	Unknown
PRINCIPAL VULNERABILITY:	Drainage/dewat	ering	NEW ENTRY?:	No
OWNER TYPE:	Private		CONTACT:	Charlotte Russell 01271 831505
SITE NAME:	Cynwit Castle, (	Cannington		
DESIGNATION:	Scheduled Monu	ment	LIST ENTRY NUMBER:	1006225
CONDITION:	Generally satisfactory but with significant localised problems		TREND:	Declining
PRINCIPAL VULNERABILITY:	Scrub/tree grow	/th	NEW ENTRY?:	No
OWNER TYPE:	Private		CONTACT:	Charlotte Russell 01271 831505
SITE NAME:	World War II an Ashridge Farm,	nti-aircraft rocket battery and bom Cheddar	bing decoy control	building 265 metres north east of
DESIGNATION:	Scheduled Monu	iment	LIST ENTRY NUMBER:	1020994
CONDITION:	Generally unsatis problems	sfactory with major localised	TREND:	Declining
PRINCIPAL VULNERABILITY:	Permitted develo	opment	NEW ENTRY?:	No
OWNER TYPE:	Private		CONTACT:	Charlotte Russell 01271 831505
SITE NAME:	Bronze Age and	Iron Age timber trackways, 700 m	etres north west o	f Coppice Gate Farm, Shapwick
DESIGNATION:	Scheduled Monument		LIST ENTRY NUMBER:	1014431
CONDITION:	Unknown		TREND:	Unknown
PRINCIPAL VULNERABILITY:	Arable ploughing		NEW ENTRY?:	No
OWNER TYPE:	Private		CONTACT:	Charlotte Russell 01271 831505
SITE NAME:	Bronze Age and Iron Age trackways 600 metres no		orth east of Northb	rook Farm, Shapwick / Ashcott
DESIGNATION:	Scheduled Monument		LIST ENTRY NUMBER:	1014444
CONDITION:	Extensive significant problems		TREND:	Declining
PRINCIPAL VULNERABILITY:	Drainage/dewat	ering	NEW ENTRY?:	No
OWNER TYPE:	Private		CONTACT:	Charlotte Russell 01271 831505
SITE NAME:	Round barrows	600 yards (550 metres) north west	t of Longbottom Fa	rm, Shipham
DESIGNATION:	Scheduled Monu	ment	LIST ENTRY NUMBER:	1006223
CONDITION:	Generally satisfa problems	ctory but with minor localised	TREND:	Declining
PRINCIPAL VULNERABILITY:	Permitted develo	opment	NEW ENTRY?:	No
OWNER TYPE:	Private		CONTACT:	Charlotte Russell 01271 831505
AVE MA	SITE NAME:	Halswell Park, Goathurst / Broomfield	restored two im	e park. Local preservation trusts have portant garden buildings but some other
In the second second	DESIGNATION:	Registered Park and Garden grade II, 17 LBs	the design, Mill V however it chang	n in poor condition. The centrepiece of Vood, was largely denuded of trees, ged hands in spring 2015 and was reunite
	CONDITION:	Extensive significant problems	with the house.	This has led to a major programme of pairs to structures including the listed Ba
	VULNERABILITY:	High	stone bridge. De	spite this, the majority of the park remai
	TREND:	Declining	under intensive o	ultivation.
	NEW ENTRY?:	No		
© Historic England		Mixed multiple owners		

Contact: Jo McAllister 0117 975 0696

#### PRIORITY CATEGORIES

- Immediate risk of further rapid deterioration or loss of fabric; no А
- Immediate risk of further rapid deterioration or loss of fabric; solution agreed but not yet В implemented.
- C Slow decay; no solution agreed.
- D Slow decay: solution agreed but F not yet implemented.
   E Under repair or in fair to good repair, but no user identified; or under threat of vacancy with no obvious new user (applicable only to buildings capable of beneficial use)

OWNER TYPE:

use).

LIST ENTRY NUMBER:

Repair scheme in progress and (where applicable) end use or user identified; or functionally redundant buildings with new use agreed but not yet implemented.

Mixed, multiple owners

1001145

NOTE Last year's priority category is shown in brackets (otherwise, New Entry is noted).

- CA Conservation Area LB Listed Building LPA Local Planning Authon NP National Park RPG Registered Park and 0 SM Scheduled Monumen UA Unitary Authority WHS World Heritage Site Conservation Area Listed Building Local Planning Authority National Park Registered Park and Garden Scheduled Monument

#### HERITAGE AT RISK 2022 / SOUTH WEST / SEDGEMOOR / SOMERSET WEST AND TAUNTON

SITE NAME:	Prehistoric timber trackways, 670 metres SSE of Parchey Bridge, Stawell		
DESIGNATION:	Scheduled Monument	LIST ENTRY NUMBER:	1014430
CONDITION:	Unknown	TREND:	Unknown
PRINCIPAL VULNERABILITY:	Drainage/dewatering	NEW ENTRY?:	No
OWNER TYPE:	Government or agency	CONTACT:	Charlotte Russell 01271 831505

# SOMERSET WEST AND TAUNTON

	SITE NAME:	Sandhill Park, Bishop's Lydeard	Country house c1720. A fire in 2011 caused serious
	DESIGNATION:	Listed Building grade II*	damage to the roof structure and top floor. In 2013 planning permission was granted for an enabling
	CONDITION:	Very bad	development scheme which has now been completed, although works to the house did not commence. A second
	OCCUPANCY:	Vacant/not in use	phase of works for the conversion of the ancillary buildings
	PRIORITY CATEGORY:	A (B)	and a new roof to the main house, commenced but were not completed. Pre-application discussions are ongoing
	OWNER TYPE:	Private	not completed. Pre-application discussions are ongoing with a series of emergency works scheduled for 2022.
	LIST ENTRY NUMBER:	1295317	Contact: Rhiannon Rhys 0117 975 0685

© Historic England

© Historic England	SITE NAME:	Gatehouse at Cothelstone Manor, Cothelstone	A mid C16 gatehouse which is part of a much larger estate. Consent has been granted for the repair of the gatehouse
	DESIGNATION:	Listed Building grade I, RPG grade II, CA	in 2020. However, as of 2022, works have not yet commenced on site.
	CONDITION:	Poor	
	OCCUPANCY:	N/A	
	PRIORITY CATEGORY:	D (D)	
	OWNER TYPE:	Private	
	LIST ENTRY NUMBER:	1059192	Contact: Rhiannon Rhys 0117 975 0685

	SI
	D
	С
	С
A A A A A A A A A A A A A A A A A A A	PI

DESI CON OCC PRIC	SITE NAME:	Cloth finishing works at Tone Mills, North Range, Wellington	A near complete example of a C19 cloth dyeing and finishing works which developed between c1830 and
	DESIGNATION:	Listed Building grade II*	c1920. Somerset West and Taunton Council and Historic England are actively engaged in trying to find a solution to
	CONDITION:	Very bad	conserve the buildings. The site has asbestos contamination and has suffered from vandalism on multiple occasions
	OCCUPANCY:	N/A	during the last five years.
	PRIORITY CATEGORY:	B (B)	
	OWNER TYPE:	Private	
	LIST ENTRY NUMBER:	1271246	Contact: Annie Evans 0117 975 0673

© Historic England



© Historic England

SITE NAME:	Tonedale Mills (east complex), Milverton Road, Wellington	Eastern complex of an integrated multi-component wool textile factory, Split ownership with the eastern part in
DESIGNATION:	Listed Building grade II*	beneficial use, but western parts disused and in very poor condition. Enforcement Action was undertaken in 2018 to
CONDITION:	Very bad	secure Tonedale House following unauthorised works. Some further work has been undertaken in 2019-20 but
OCCUPANCY:	Part occupied/part in use	this has left buildings in worse condition. Discussions
PRIORITY CATEGORY:	B (B)	between owners, local authority and Historic England, concerning the future and conservation of the site, are
OWNER TYPE:	Commercial company, multiple owners	ongoing.
LIST ENTRY NUMBER:	1176514	Contact: Annie Evans 0117 975 0673

#### PRIORITY CATEGORIES

- А
- В
- C Slow decay; no solution agreed.
- Immediate risk of further rapid deterioration or loss of fabric; no solution agreed. Immediate risk of further rapid deterioration or loss of fabric; solution agreed but not yet implemented. Slow decay; solution agreed but F Under repair or in fair to good repair, but no user identified; or obvious new user (applicable only to buildings capable of beneficial user use).

Repair scheme in progress and (where applicable) end use or user identified; or functionally redundant buildings with new use agreed but not yet implemented.

NOTE Last year's priority category is shown in brackets (otherwise, New Entry is noted).

- CA LB LB LPA NP RPG SM
- Conservation Area Listed Building Local Planning Authority National Park Registered Park and Garden Scheduled Monument
- UA Unitary Authority WHS World Heritage Site

#### HERITAGE AT RISK 2022 / SOUTH WEST / SOMERSET WEST AND TAUNTON

	SITE NAME:	Tonedale Mills (west complex), Wellington	Western complex of an integrated multi-component wool textile factory, now largely disused. Consent was granted
	DESIGNATION:	Listed Building grade II*	for mixed use redevelopment of the complex. Works halted on site in 2008 and previous owners went into
	CONDITION:	Very bad	receivership leaving some buildings in a very vulnerable condition. The site has had some work carried out but
	OCCUPANCY:	Vacant/not in use	buildings are deteriorating rapidly. A section 215 notice has
	PRIORITY CATEGORY:	A (A)	been served and as of early 2020 only partially complied with. Discussions between the local authority, Historic
	OWNER TYPE:	Private	England and the owner concerning the future of the site and its conservation are ongoing.
	LIST ENTRY NUMBER:	1051987	Contact: Annie Evans 0117 975 0673

© Historic England

© Historic England



and the second	SITE NAME:	Church of St Mary, Nettlecombe, Somerset West and Taunton	Church dates from C13-14 with later phases in C15, C16 and C19, and consists of nave, chancel, north and south aisles, chantry chapel and west tower. Its history and
	DESIGNATION: Listed Place of Worship grade I, possession of		development are closed related to that of the families in possession of Nettlecombe Court, situated nearby. In February 2021 a primary beam to the tower's third floor
	CONDITION:	Poor	dramatically failed at its west bearing. Emergency propping was erected in March 2021, but the tower interior remains
	PRIORITY CATEGORY:	A (A)	roped off until a more permanent solution is put in place.
	OWNER TYPE:	Religious organisation	
	LIST ENTRY NUMBER:	1173837	Contact: Sarah Ball 0117 975 0666

SITE NAME:	The Castles, Bathealton		
DESIGNATION:	Scheduled Monument	LIST ENTRY NUMBER:	1019150
CONDITION:	Generally satisfactory but with significant localised problems	TREND:	Declining
PRINCIPAL VULNERABILITY:	Scrub/tree growth	NEW ENTRY?:	No
OWNER TYPE:	Private, multiple owners	CONTACT:	Charlotte Russell 01271 831505
SITE NAME:	Bowl barrow and folly ruins on Cothelstone Hill, I	kilometre north ea	ast of St Agnes' Well, Cothelstone
DESIGNATION:	Scheduled Monument	LIST ENTRY NUMBER:	1015086
CONDITION:	Generally satisfactory but with significant localised problems	TREND:	Declining
PRINCIPAL VULNERABILITY:	Visitor erosion - limited/localised	NEW ENTRY?:	No
OWNER TYPE:	Local authority	CONTACT:	Charlotte Russell 01271 831505
SITE NAME:	Bowl barrow on Cothelstone Hill, 1,070 metres no	orth east of St Agne	es' Well, Cothelstone
DESIGNATION:	Scheduled Monument	LIST ENTRY NUMBER:	1015087
CONDITION:	Generally satisfactory but with significant localised problems	TREND:	Improving
PRINCIPAL VULNERABILITY:	Scrub/tree growth	NEW ENTRY?:	No
OWNER TYPE:	Local authority	CONTACT:	Charlotte Russell 01271 831505
SITE NAME:	Barrow and cairn cemetery on Black Hill, 490 metr	res north west of C	Crowcombe Park Gate, Holford
DESIGNATION:	Scheduled Monument	LIST ENTRY NUMBER:	1019381
CONDITION:	Generally satisfactory but with significant localised problems	TREND:	Declining
PRINCIPAL VULNERABILITY:		NEW ENTRY?:	No
	Vehicle damage/erosion - moderate		INU

#### PRIORITY CATEGORIES

#### Immediate risk of further rapid deterioration or loss of fabric; no А

- Immediate risk of further rapid deterioration or loss of fabric; solution agreed but not yet В implemented.
- C Slow decay; no solution agreed.

 D Slow decay; solution agreed but F not yet implemented.
 E Under repair or in fair to good repair, but no user lidentified; or under threat of vacancy with no obvious new user (applicable only to buildings capable of beneficial use) use).

Repair scheme in progress and (where applicable) end use or user identified; or functionally redundant buildings with new use agreed but not yet implemented.

NOTE Last year's priority category is shown in brackets (otherwise, New Entry is noted).

- CA Conservation Area LB Listed Building LPA Local Planning Authon NP National Park RPG Registered Park and 0 SM Scheduled Monumen UA Unitary Authority WHS World Heritage Site

  - Conservation Area Listed Building Local Planning Authority National Park Registered Park and Garden Scheduled Monument

#### HERITAGE AT RISK 2022 / SOUTH WEST / SOMERSET WEST AND TAUNTON

Scheduled MonumentUST DNTRY NUMERON1010494COMUNITIONALGenerally statisfactory but with significant localised problemsTRUD:DecliningRINGRAM, WARKARUTYVehicle damage/erosion - moderateNANaDAMARITYS:FrivateCONTACT:Charlotte Russell 01271 831505RITLINGCEntrenchment on Heydon Hill, Huish ChampflowINSURVINIERONDecliningScheduled MonumentINSURVINIERONDecliningDecliningScheduled MonumentINSURVINIERONNoNoScheduled MonumentINSURVINIERONNoNoSCHERONWarkingNoNoNoSCHERONPrivateCONTACT:Charlotte Russell 01271 831505STRAMORScheduled MonumentINSURVINIERONNoSCHERONScheduled MonumentINSURVINIERONNoSCHERONGenerally satisfactory but with significant localised generally satisfactory but with significant localised problemsINSURVINIERONNoSCHERONGenerally satisfactory with major localised problemsINSURVINIERONNoSCHERONScheduled MonumentINSURVINIERONINSURVINIERONINSURVINIERONSCHERONScheduled MonumentINSURVINIERONINSURVINIERONINSURVINIERONSCHERONScheduled MonumentINSURVINIERONINSURVINIERONINSURVINIERONSCHERONScheduled MonumentINSURVINIERONINSURVINIERONINSURVINIERONSCHERONScheduled MonumentINSURVINIERONINSURVINIERONINSURVINIERON <tr<< th=""><th>SITE NAME:</th><th>Dowsborough hillfort and associated round barrow</th><th>w Holford</th><th></th></tr<<>	SITE NAME:	Dowsborough hillfort and associated round barrow	w Holford		
Construction         Construction         Construction           Reservation         Generally satisfactory but with significant localised problems         No           RENEORM VUDERABULTY         Vehicle damage/erosion - moderate         No           Scheduled Monument         USI INVERSENTY         No           Scheduled Monument         INVERSENTY         No           Scheduled Monument         USI INVERSENTY         No           Scheduled Monument         US		-		1010494	
problems         problems         Notational           Byreland Warkerkan IVY         Vehicle damage/erosion - moderate         Nov MIRIN         No           Damber IVY         Private         Constact:         Charlotte Russell 01271 831505           DITE NAME         Entrenchment on Heydon Hill, Huish Champflow         USE MIRY NUMERA         1006173           DISSENTION         Scheduled Monument         USE MIRY NUMERA         1006173           DISSENTION         Generally satisfactory but with significant localised problems         mseure         No           MIRCAM VUMPERABLITY         Vehicle damage/erosion - moderate         USE MIRY NUMERA         No           MIRCAM VUMPERABLITY         Vehicle damage/erosion - moderate         USE MIRY NUMERA         No           MIRCAM VUMPERABLITY         Vehicle damage/erosion - moderate         USE MIRY NUMERA         No           MIRCAM VUMPERABLITY         Vehicle damage/erosion - moderate         USE MIRY NUMERA         No           MIRCAM VUMPERABLITY         Vandalism         No         No           DISENDARIA         Private         Markatistificatory with significant localised problems         mseutor         Contract:         Charlotte Russell 01271 831505           MIRCAM VUMPERABLITY         Scheduled Monument         USE MIRY NUMERA         No         No		Generally satisfactory but with significant localised			
NMMETTINGPrivateCONTACT:Charlotte Russell 01271 831505ATE NAME:Entrenchment on Heydon Hill, Huish Champflour1006173SERIGNATIONAScheduled MonumentUIT ENTRY NAMERIA:1006173SCHORTION:Generally satisfactory but with significant localises generally satisfactory but with significant localises 		problems			
ATTE NAME:         Encretentment on Heydon Hill, Huish Champfore         USE HNEY NUMBER         1006173           BERGRAFILOR         Generally satisfactory but with significant localised problems         TREND:         Declining           SERGRAFILOR         Vehicle damage/enssion - moderate         No         Oharlotte Russell 01271 831500           SERGRAFILOR         Four medieval fish weirs 500 metres east of the HuirrY-MIMERA         Oharlotte Russell 01271 831500           SERGRAFILOR         Four medieval fish weirs 500 metres east of the HuirrY-MIMERA         102017           SERGRAFILOR         Four medieval fish weirs 500 metres east of the HuirrY-MIMERA         102017           SERGRAFILOR         Scheduled Monument         USE MIRTYME         Declining           COMENTION         Generally satisfactory but with significant localised problems         TREND:         Declining           SERGRAFILOR         Usck decor 250 metres north west of Moredon         USE MIRTYME         No           SERGRAFILOR         Scheduled Monument         USE MIRTYME         No           SCHEDUTION         Generally unstatisfactory with major localised problems         TREND:         Declining           SCHEDUTION         Generally unstatisfactory with major localised problems         TREND:         Declining           SCHEDUTION         Scheduled Monument         USE MIRTYME		5			
Selectual IONALDefendingDefending006173ConditionalGenerally statisfactory but with significant localised preventional with significant localised 	OWNER TYPE:	Private CONTACT: Charlotte Russell 0			
CONDITIONGenerally satisfactory but with significant localised problemsTREND:DecliningSTREMENTAL VULNERABULTY:Vehicle damage/erosion - moderateNEW ENTRY:NoMARKETYPEPrivateCONTACT:Charlotte Russell 01271 831505STREMARK:Four medieval fish weirs 500 metres east of the H=/	SITE NAME:	Entrenchment on Heydon Hill, Huish Champflowe	r		
methodproblemsmethodDeclamingStandardDeclamingNoStandardVehicle damage/erosion - moderateNoStandardPrivateCONTACT:Charlotte Russell 01271 831505State MARE:Four medieval fish weirs 500 metres east of the Harboury, Minehead1020017State MARE:Scheduled MonumentLIST ENTRY NUMBER1020017Scheduled MonumentLIST ENTRY NUMBERDecliningState MARE:VandalismNoState MARE:Duck decoy 250 metres north west of MoredonNoState MARE:Duck decoy 250 metres north west of MoredonNoScheduled MonumentLIST ENTRY NUMBER1014441Scheduled MonumentLIST ENTRY NUMBER1014441Scheduled MonumentCONTACT:Charlotte Russell 01271 831505Scheduled MonumentLIST ENTRY NUMBER101441Scheduled MonumentLIST ENTRY NUMBER101441Scheduled MonumentCONTACT:Charlotte Russell 01271 831505Scheduled MonumentLIST ENTRY NUMBER1016414CONDITION:Scheduled MonumentINST ENTRY NUMBERScheduled MonumentINST ENTRY NUMBER1016414CONDITION:Scheduled Monument, part in RPG grade IIINTENTRY NUMBERScheduled Monument, part in RPG grade IIINTENTRY NUMBER1002957Scheduled Monument, part in RPG grade IIINTENTRY NUMBER1002957Scheduled Monument, part in RPG grade IIINTENTRY NUMBER1002957Scheduled Monument, part in RPG grade IIINTENTRY	DESIGNATION:	Scheduled Monument	LIST ENTRY NUMBER:	1006173	
WMRR TYPE:PrivateCONTACT:Charlotte Russell 012/1 831505BTE NAME:Four medieval fish weirs 500 metres east of the Harbert Minehead1020017SEGRMATION:Scheduled MonumentUST INTRY NUMBER:1020017CONTION:Generally satifactory but with significant localised problemsINEND:DecliningRINCIPAL VULNER/ABUTY:VandalismNew BATR?:NoOWNER TYPE:Private, multiple ownersCONTACT:Charlotte Russell 012/1 831505DER Control VULNER/ABUTY:Duck decoy 250 metres north west of MoredonVENTACT:Charlotte Russell 012/1 831505DER Control VILLDuck decoy 250 metres north west of MoredonVENTACT:DecliningCONTACT:Scheduled MonumentUST ENTRY NUMBER:101444CONTACT:Scheduled MonumentINFND:NoCONTACT:Scheduled MonumentUST ENTRY NUMBER:1016414CONTACT:Charlotte Russell 012/1 831505INFND:NoSTRENAR:Two bowl barrows 210 metres and 600 metresVENTACT:Charlotte Russell 012/1 831505STRENAR:Two bowl barrows 210 metres and 600 metresVENTACT:Charlotte Russell 012/1 831505STRENAR:Scheduled MonumentUST ENTRY NUMBER:1016414CONTACT:Charlotte Russell 012/1 831505INFND:NoScheduled Monument, part in RPG grade IIUST ENTRY NUMBER:1002957SCHOLINGN:Scheduled Monument, part in RPG grade IIUST ENTRY NUMBER:1002957SCHOLINGN:Scheduled Monument, part in RPG grade IIUST ENT	CONDITION:		TREND:	Declining	
ATTEXAMPLE         Four medical fish weirs 500 metres east of the U-V-VI interead           DESIGNATION         Scheduled Monument         UST ENTRY NUMBERS         102017           DESIGNATION         Generally satisfactory but with significant localised problems         TREND:         Declining           RINCERNI, VULNERABILITY:         Vandalism         New ENTRY:         No           OWNER TYPE:         Duck decory 250 metres north west of Moredon I-V-V-V-V-V-V-V-V-V-V-V-V-V-V-V-V-V-V-V	PRINCIPAL VULNERABILITY:	Vehicle damage/erosion - moderate	NEW ENTRY?:	No	
DesignationScheduled MonumentLIST ENTRY NUMBER1020017CONDITION:Generally satisfactory but with significant localised problemsTREND:DecliningRENDERATIVEVandalismNEW ENTRY:NoWINDER TYPE:Duck decoy 250 metres north west of Moredon HULLY:North CET:Charlotte Russell 01271 831505STEENAME:Duck decoy 250 metres north west of Moredon HULLY:North CET:ID14441Scheduled MonumentUST ENTRY NUMBER1014441Scheduled MonumentUST ENTRY NUMBERDecliningScheduled MonumentServe TypeNoScheduled MonumentNEW ENTRY:NoScheduled MonumentServe TypeNoScheduled MonumentUST ENTRY NUMBERNoSCHARTON:Scheduled MonumentUST ENTRY NUMBERNoSCHARTON:Scheduled MonumentUST ENTRY NUMBERNoSCHARTON:Scheduled MonumentUST ENTRY NUMBER1016414SCHARTON:Scheduled MonumentUST ENTRY NUMBER1016414SCHARTON:Scheduled MonumentUST ENTRY NUMBER1016414SCHARTON:Scheduled Monument part in RPG grade IINoNoSCHARTON:Scheduled Monument, part in RPG grade IIUST ENTRY NUMBER1002957SCHARTON:Scheduled Monument, part in RPG grade IINEW ENTRY:NoSCHARTON:Scheduled Monument, part in RPG grade IINEW ENTRY:NoSCHARTON:Scheduled Monument, part in RPG grade IINEW ENTRY:NoSCHARTON:Scheduled	OWNER TYPE:	Private	CONTACT:	Charlotte Russell 01271 831505	
ConcorrConcorrConcorrCondition:Generally satisfactory but with significant localised problemsTREND:DecliningRENCEAL VULNERABILITY:VandalismNeW ENTRY:NoOWNER TYPE:Private, multiple ownersCONTACT:Charlotte Russell 01271 831505STEENAME:Duck decoy 250 metres north west of Moredon H-USE, North CurryInternational Control CurryDERINGRAA TION:Scheduled MonumentUST ENTRY NUMBER:International CurryCONDITION:Generally statisfactory with major localised problemsTREND:DecliningCONDITION:Generally unsatisfactory with major localised problemsTREND:NoCONDITION:Scheduled MonumentUST ENTRY NUMBER:NoCONDITION:Scheduled MonumentUST ENTRY NUMBER:NoCONDITION:Scheduled MonumentUST ENTRY NUMBER:InfoDEGINITION:Scheduled MonumentUST ENTRY NUMBER:InfoCONDITION:Scheduled MonumentUST ENTRY NUMBER:InfoCONDITION:Scheduled Monument, part in RPG grade IIUST ENTRY NUMBER:InfoCONDITION:Scheduled MonumentUST ENTRY NUMBER:Info <t< td=""><td>SITE NAME:</td><td>Four medieval fish weirs 500 metres east of the Ha</td><td>arbour, Minehead</td><td></td></t<>	SITE NAME:	Four medieval fish weirs 500 metres east of the Ha	arbour, Minehead		
ProblemsproblemsProblemsDecliningRINCIPAL VULNERABILITY:VandalismNAMENoSTE NAME:Duck decoy 250 metres north west of Moredon HUSER NORTHY:Charlotte Russell 01271 831505STE NAME:Duck decoy 250 metres north west of Moredon HUSER NUMBERIO14441CONDITIONScheduled MonumentUST ENTRY NUMBERIO14441CONDITIONGenerally unsatisfactory with major localised problemsNoDecliningRINCIPAL VULNERABILITY:Scrub/tree growthNEW ENTRY:NoDOWNER TYPE:PrivateCONTACT:Charlotte Russell 01271 831505Stenduled MonumentUST ENTRY NUMBERIO16414CONDITIONScheduled MonumentUST ENTRY NUMBERIO16414CONDITIONScheduled MonumentUST ENTRY NUMBERIO16414CONDITIONScheduled MonumentISEND:DecliningRINCIPAL VULNERABILITY:Arable ploughingNEW ENTRY:NoCONDITIONPrivatePrivateONTACT:Charlotte Russell 01271 831505STE NAME:Poundisford Park Pale, Pitminster / TrullISEND:DecliningCONDITIONScheduled Monument, part in RPG grade IIUST ENTRY NUMBER1002957CONDITIONScheduled Monument, part in RPG grade IIISEND:DecliningCONDITIONScheduled Monument, part in RPG grade IIISEND:DecliningCONDITIONGenerally satisfactory but with significant localised problemsISEND:NoCONDITIONScheduled MonumentISEND:CONTACT: <t< td=""><td>DESIGNATION:</td><td>Scheduled Monument</td><td>LIST ENTRY NUMBER:</td><td>1020017</td></t<>	DESIGNATION:	Scheduled Monument	LIST ENTRY NUMBER:	1020017	
WMRR TYPE:Private, multiple ownersCONTACT:Charlotte Russell 01271 831505HTTE NAME:Duck decoy 250 metres north west of Moredon HUSE, NORTH CUTURE101441DEBIGNATION:Scheduled MonumentUIST ENTRY NUMBER101441CONDITION:Generally unsatisfactory with major localised problemsTREND.DecliningRINCIRAL VULNERABILITY:Scrub/tree growthNEW ENTRY:NoDOWNER TYPE:PrivateeCONTACT:Charlotte Russell 01271 831505DESIGNATION:Scheduled MonumentUIST ENTRY NUMBER:1016414CONDITION:Extensive significant problemsTREND.DecliningCONTACT:Contractioning1016414DecliningCONDITION:Extensive significant problemsNEW ENTRY:NoCONDITION:Extensive significant problemsNEW ENTRY:NoCONDITION:PrivateOurdisford Park Pale, Pitminster / TrullOurdisford Park Pale, Pitminster / TrullCONDITION:Scheduled Monument, part in RPG grade IIUIST ENTRY NUMBER1002957CONDITION:Scheduled Monument, part in RPG grade IIUIST ENTRY NUMBER1002957CONTACT:Scheduled Monument, part in RPG grade IIUIST ENTRY NUMBERNoCONTACT:Scheduled Monument, part in RPG grade IIUIST ENTRY NUMBERNoCONTACT:Scheduled MonumentCONTACT:Charlotte Russell 01271 831505CONTACT:Scheduled MonumentUIST ENTRY NUMBERNoCONTACT:Scheduled MonumentUIST ENTRY NUMBERNoCON	CONDITION:		TREND:	Declining	
ATTE NAME:         Duck decoy 250 metres north west of Moredon House, North Curry           DESIGNATION:         Scheduled Monument         UST ENTRY NUMBER:         1014441           CONDITION:         Generally unsatisfactory with major localised problems         TREND:         Declining           PRINCIPAL VULNERABILITY:         Scrub/tree growth         NEW ENTRY NUMBER:         No           DWINER TYPE:         Private         CONTACT:         Charlotte Russell 01271 831505           STEE NAME:         Two bowl barrows 210 metres and 600 metres north west of Brown Cottage, Otterford           DESIGNATION:         Scheduled Monument         LIST ENTRY NUMBER:         1016414           CONDITION:         Extensive significant problems         TREND:         Declining           DEVIDERABILITY:         Arable ploughing         NEW ENTRY:         No           DOWNER TYPE:         Private         CONTACT:         Charlotte Russell 01271 831505           STEE NAME:         Declining         Scheduled Monument, part in RPG grade II         UST ENTRY NUMBER:         1002957           DESIGNATION:         Scheduled Monument, part in RPG grade II         UST ENTRY NUMBER:         1002957           CONDITION:         Generally satisfactory but with significant localised problems         IREND:         Declining           CONDITION:         <	PRINCIPAL VULNERABILITY:	Vandalism	NEW ENTRY?:	No	
Designation:Scheduled MonumentUST ENTRY NUMBER101441CONDITION:Generally unsatisfactory with major localised problemsTREND:DecliningRRINCIPAL VULINERABILITY:Scrub/tree growthNEW ENTRY:NoDOWNER TYPE:PrivateCONTACT:Charlotte Russell 01271 831505DESIGNATION:Scheduled MonumentUST ENTRY NUMBER:1016414CONDITION:Scheduled MonumentINFEND:DecliningCONTACT:Charlotte Russell 01271 831505NEW ENTRY:NoCONDITION:Extensive significant problemsTREND:DecliningCONDITION:Arable ploughingNEW ENTRY:NoOWNER TYPE:Poindisford Park Pale, Pitminster / TrullCharlotte Russell 01271 831505CONDITION:Scheduled Monument, part in RPG grade IIUST ENTRY NUMBER:1002957CONDITION:Generally satisfactory but with significant localised problemsINEND:NoCONDITION:Scheduled Monument, part in RPG grade IIUST ENTRY NUMBER:1002957CONDITION:Generally satisfactory but with significant localised problemsINEND:NoCONDITION:Scheduled MonumentCONTACT:Charlotte Russell 01271 831505CONDITION:Scheduled MonumentUST ENTRY NUMBER:1002957CONDITION:Scheduled MonumentINEND:NoCONTACT:Scheduled MonumentINEND:NoCONTACT:Scheduled MonumentINEND:NoCONTACT:Scheduled MonumentINEND:No <t< td=""><td>OWNER TYPE:</td><td>Private, multiple owners</td><td>CONTACT:</td><td>Charlotte Russell 01271 831505</td></t<>	OWNER TYPE:	Private, multiple owners	CONTACT:	Charlotte Russell 01271 831505	
CONDITION:Generally unsatisfactory with major localised problemsTREND:DecliningRINCIPAL VULNERABILITY:Scrub/tree growthNEW ENTRY:NoDWINER TYPE:PrivateCONTACT:Charlotte Russell 01271 831505DESIGNATION:Two bowl barrows 210 metres and 600 metres or Vest of Brown Cottage, OtterfordDESIGNATION:Scheduled MonumentUST ENTRY NUMBER:1016414CONDITION:Scheduled MonumentINEW ENTRY:NoPrivateContact:016414Internet Scheduled MonumentCONDITION:Scheduled MonumentNEW ENTRY:NoPrivateArable ploughingNEW ENTRY:NoDOWNER TYPE:PrivateContact::Internet Russell 01271 831505DESIGNATION:Scheduled Monument, part in RPG grade IIUST ENTRY NUMBER:102957CONDITION:Scheduled Monument, part in RPG grade IIUST ENTRY NUMBER:102957CONDITION:Scheduled Monument, part in RPG grade IIUST ENTRY NUMBER:NoCONDITION:Scheduled Monument, part in RPG grade IIUST ENTRY NUMBER:NoCONDITION:Scheduled Monument, part in RPG grade IINEW ENTRY:NoCONDITION:Scheduled Monument, part in RPG grade IIUST ENTRY NUMBER:102957CONDITION:Scheduled Monument, part in RPG grade IINEW ENTRY:NoCONDITION:Scheduled MonumentScheduled MonumentScheduled MonumentCONDITION:Scheduled MonumentScheduled MonumentScheduled MonumentCONDITION:Schedu	SITE NAME:	Duck decoy 250 metres north west of Moredon H	louse, North Curry	/	
problemsproblemsproblemsDecliningPRINCIPAL VULNERABILITY:Scrub/tree growthNEW ENTRY:NoDWNER TYPE:PrivateCONTACT:Charlotte Russell 01271 831505DESIGNATION:Scheduled MonumentLIST ENTRY NUMBER:1016414DESIGNATION:Scheduled MonumentLIST ENTRY NUMBER:1016414CONDITION:Extensive significant problemsTREND:DecliningPRINCIPAL VULNERABILITY:Arable ploughingNEW ENTRY:NoDWNER TYPE:PrivateCONTACT:Charlotte Russell 01271 831505DESIGNATION:Scheduled Monument, part in RPG grade IILIST ENTRY NUMBER:1002957DESIGNATION:Scheduled Monument, part in RPG grade IILIST ENTRY NUMBER:1002957CONDITION:Scheduled Monument, part in RPG grade IILIST ENTRY NUMBER:1002957CONDITION:Scheduled Monument, part in RPG grade IINoCONTACT:Contract:Contact:DecliningCONDITION:Scheduled Monument, part in RPG grade IILIST ENTRY NUMBER:1002957CONDITION:Scheduled Monument, part in RPG grade IILIST ENTRY NUMBER:NoDWNER TYPE:Scheduled MonumentLIST ENTRY NUMBER:NoDWNER TYPE:Curdon Wood Camp, StogumberContact::NoDESIGNATION:Scheduled MonumentLIST ENTRY NUMBER:1006158DESIGNATION:Scheduled MonumentLIST ENTRY NUMBER:1006158DESIGNATION:Scheduled MonumentLIST ENTRY NUMBER:1006158	DESIGNATION:	Scheduled Monument	LIST ENTRY NUMBER:	1014441	
DWN RET TYPE:PrivateCONTACT:Charlotte Russell 01271 831505SITE NAME:Two bowl barrows 210 metres and 600 metres west of Brow-West of Brow-West Oddage, Otdage, Ot	CONDITION:		TREND:	Declining	
STE NAME:       Two bowl barrows 210 metres and 600 metres	PRINCIPAL VULNERABILITY:	Scrub/tree growth NEW ENTRY		No	
DeSIGNATION:Scheduled MonumentLIST ENTRY NUMBER:1016414CONDITION:Extensive significant problemsTREND:DecliningPRINCIPAL VULNERABILITY:Arable ploughingNEW ENTRY:NoDOWNER TYPE:PrivateCONTACT:Charlotte Russell 01271 831505DESIGNATION:Scheduled Monument, part in RPG grade IILIST ENTRY NUMBER:1002957CONDITION:Generally satisfactory but with significant localised problemsTREND:1002957CONDITION:Scrub/tree growthNEW ENTRY:NoDOWNER TYPE:Mixed, multiple ownersCONTACT:Charlotte Russell 01271 831505CONDITION:Crudon Wood Camp, StogumberCONTACT:NoSTE NAME:Curdon Wood Camp, StogumberCONTACT:Charlotte Russell 01271 831505CONDITION:Scheduled MonumentLIST ENTRY NUMBER:1006158CONDITION:Generally satisfactory but with significant localised problemsTREND:NoSTE NAME:Curdon Wood Camp, StogumberCONTACT:Charlotte Russell 01271 831505CONDITION:Scheduled MonumentLIST ENTRY NUMBER:1006158CONDITION:Scheduled MonumentLIST ENTRY NUMBER:1006158CONDITION:Generally satisfactory but with significant localised problemsTREND:DecliningCONDITION:Scheduled MonumentNEW ENTRY:NoCONDITION:Scheduled MonumentNEW ENTRY NUMBER:1006158CONDITION:Scheduled MonumentNEW ENTRYNEW ENTRY:No	OWNER TYPE:	Private	CONTACT:	Charlotte Russell 01271 831505	
CONDITION:Extensive significant problemsTREND:DecliningPRINCIPAL VULNERABILITY:Arable ploughingNEW ENTRY?:NoDWNER TYPE:PrivateCONTACT:Charlotte Russell 01271 831505SITE NAME:Poundisford Park Pale, Pitminster / TrullISTE ENTRY NUMBER:1002957DESIGNATION:Scheduled Monument, part in RPG grade IIISTE ENTRY NUMBER:1002957CONDITION:Generally satisfactory but with significant localised problemsIREND:DecliningCONTACT:Scrub / tree growthNEW ENTRY?:NoDWNER TYPE:Curdon Wood Camp, StogumberCONTACT:Charlotte Russell 01271 831505STE NAME:Curdon Wood Camp, StogumberIST ENTRY NUMBER:1006158CONDITION:Scheduled Monument bignificant localised problemsIST ENTRY NUMBER:1006158Stre NAME:Curdon Wood Camp, StogumberIST ENTRY NUMBER:IO06158CONDITION:Scheduled MonumentIst ENTRY NUMBER:IOEcliningCONDITION:ForestryNew ENTRY?No	SITE NAME:	Two bowl barrows 210 metres and 600 metres no	orth west of Brown	Down Cottage, Otterford	
RRINCIPAL VULNERABILITY:       Arable ploughing       NEW ENTRY?:       No         DWNER TYPE:       Private       CONTACT:       Charlotte Russell 01271 831505         STEE NAME:       Poundisford Park Pale, Pitminster / Trull       Internet in RPG grade II       Internet in RPG g	DESIGNATION:	Scheduled Monument	LIST ENTRY NUMBER:	1016414	
DWNER TYPE:PrivateCONTACT:Charlotte Russell 01271 831505STE NAME:Poundisford Park Pale, Pitminster / TrullUST ENTRY NUMBER1002957DESIGNATION:Scheduled Monument, part in RPG grade IIUST ENTRY NUMBER1002957CONDITION:Generally satisfactory but with significant localised problemsTREND:DecliningPRINCIPAL VULNERABILITY:Scrub/tree growthNEW ENTRY?:NoDWNER TYPE:Mixed, multiple ownersCONTACT:Charlotte Russell 01271 831505STE NAME:Curdon Wood Camp, StogumberUST ENTRY NUMBER:1006158Scheduled MonumentUST ENTRY NUMBER:1006158CONDITION:Scheduled MonumentUST ENTRY NUMBER:1006158ConDITION:Generally satisfactory but with significant localised problemsTREND:DecliningCONDITION:ForestryKew ENTRY:No	CONDITION:	Extensive significant problems	TREND:	Declining	
Ante:       Poundisford Park Pale, Pitminster / Trull         DesignATION:       Scheduled Monument, part in RPG grade II       INTE ENTRY NUMBER:       1002957         CONDITION:       Generally satisfactory but with significant localised problems       TREND:       Declining         RINCIPAL VULNERABILITY:       Scrub/tree growth       NEW ENTRY?:       No         OWNER TYPE:       Mixed, multiple owners       ConTACT:       Charlotte Russell 01271 831505         STE NAME:       Scheduled Monument       INTER NUMBER:       1006158         CONDITION:       Scheduled Monument       Inter Number:       1006158         CONDITION:       Generally satisfactory but with significant localised problems       Inter Number:       Inter Number:         CONDITION:       Scheduled Monument       Inter Number:       Inter Number:       Inter Number:         CONDITION:       Scheduled Monument       Inter Number:       Inter Number:       Inter Number:         CONDITION:       Scheduled Monument       Inter Number:       Inter Number:       Inter Number:         CONDITION:       Scheduled Monument       Inter Number:       Inter Number:       Inter Number:         CONDITION:       Scheduled Monument       Inter Number:       Inter Number:       Inter Number:         CONDITION:	PRINCIPAL VULNERABILITY:	Arable ploughing	NEW ENTRY?:	No	
Designation:Scheduled Monument, part in RPG grade IILIST ENTRY NUMBER:1002957CONDITION:Generally satisfactory but with significant localised problemsTREND:DecliningPRINCIPAL VULNERABILITY:Scrub/tree growthNEW ENTRY?NoDWNER TYPE:Mixed, multiple ownersCONTACT:Charlotte Russell 01271 831505SITE NAME:Curdon Wood Camp, StogumberUST ENTRY NUMBER:1006158Designation:Scheduled MonumentLIST ENTRY NUMBER:1006158CONDITION:Generally satisfactory but with significant localised problemsTREND:DecliningCONDITION:ForestryForestryNew ENTRY:No	OWNER TYPE:	Private	CONTACT:	Charlotte Russell 01271 831505	
CONDITION:Generally satisfactory but with significant localised problemsTREND:DecliningPRINCIPAL VULNERABILITY:Scrub/tree growthNEW ENTRY?:NoDOWNER TYPE:Mixed, multiple ownersCONTACT:Charlotte Russell 01271 831505SITE NAME:Curdon Wood Camp, StogumberUST ENTRY NUMBER:1006158Designation:Scheduled MonumentLIST ENTRY NUMBER:1006158CONDITION:Generally satisfactory but with significant localised problemsTREND:DecliningPRINCIPAL VULNERABILITY:ForestryNew ENTRY?:No	SITE NAME:	Poundisford Park Pale, Pitminster / Trull			
Principal vulnerability:Scrub/tree growthNew ENTRY?:NoPRINCIPAL VULNERABILITY:Scrub/tree growthCONTACT:Charlotte Russell 01271 831505Designation:Curdon Wood Camp, StogumberContact:Charlotte Russell 01271 831505Stite NAME:Curdon Wood Camp, StogumberIIST ENTRY NUMBER:1006158Designation:Scheduled MonumentIIST ENTRY NUMBER:1006158Condition:Generally satisfactory but with significant localised problemsTREND:DecliningPRINCIPAL VULNERABILITY:ForestryNew ENTRY?:No	DESIGNATION:	Scheduled Monument, part in RPG grade II	LIST ENTRY NUMBER:	1002957	
DWNER TYPE:Mixed, multiple ownersCONTACT:Charlotte Russell 01271 831505SITE NAME:Curdon Wood Camp, StogumberDESIGNATION:Scheduled MonumentLIST ENTRY NUMBER:1006158CONDITION:Generally satisfactory but with significant localised problemsTREND:DecliningPRINCIPAL VULNERABILITY:ForestryNew ENTRY:No	CONDITION:		TREND:	Declining	
SITE NAME:       Curdon Wood Camp, Stogumber         DESIGNATION:       Scheduled Monument       LIST ENTRY NUMBER:       1006158         CONDITION:       Generally satisfactory but with significant localised problems       TREND:       Declining         PRINCIPAL VULNERABILITY:       Forestry       New ENTRY?:       No	PRINCIPAL VULNERABILITY:	Scrub/tree growth	NEW ENTRY ?:	No	
Designation:     Scheduled Monument     LIST ENTRY NUMBER:     1006158       CONDITION:     Generally satisfactory but with significant localised problems     TREND:     Declining       PRINCIPAL VULNERABILITY:     Forestry     New ENTRY?:     No	OWNER TYPE:	Mixed, multiple owners	CONTACT:	Charlotte Russell 01271 831505	
CONDITION:Generally satisfactory but with significant localised problemsTREND:DecliningPRINCIPAL VULNERABILITY:ForestryNEW ENTRY?:No	SITE NAME:	Curdon Wood Camp, Stogumber			
problems     New ENTRY?:     No	DESIGNATION:	Scheduled Monument	LIST ENTRY NUMBER:	1006158	
	CONDITION:		TREND:	Declining	
DWNER TYPE: Private CONTACT: Charlotte Russell 01271 831505	PRINCIPAL VULNERABILITY:	Forestry	NEW ENTRY ?:	No	
	OWNER TYPE:	Private	CONTACT:	Charlotte Russell 01271 831505	

#### PRIORITY CATEGORIES

#### Immediate risk of further rapid deterioration or loss of fabric; no А

- B Immediate risk of further rapid deterioration or loss of fabric; solution agreed.
   C Slow decay; no solution agreed.

 D Slow decay; solution agreed but F not yet implemented.
 E Under repair or in fair to good repair, but no user identified; or under threat of vacancy with no obvious new user (applicable only to buildings capable of beneficial use) use).

Repair scheme in progress and (where applicable) end use or user identified; or functionally redundant buildings with new use agreed but not yet implemented.

NOTE Last year's priority category is shown in brackets (otherwise, New Entry is noted).

- CA Conservation Area LB Listed Building LPA Local Planning Authon NP National Park RPG Registered Park and 0 SM Scheduled Monumen UA Unitary Authority WHS World Heritage Site Conservation Area Listed Building Local Planning Authority National Park Registered Park and Garden Scheduled Monument

#### HERITAGE AT RISK 2022 / SOUTH WEST / SOMERSET WEST AND TAUNTON

	Stringston churc	hyard cross, Stringston		
DESIGNATION:	Scheduled Monument, 2 LBs		LIST ENTRY NUMBER:	1006171
CONDITION:	Generally satisfactory but with significant localised problems		TREND:	Declining
PRINCIPAL VULNERABILITY:	Deterioration - in need of management		NEW ENTRY?:	No
OWNER TYPE:	Religious organisa	ation	CONTACT:	Charlotte Russell 01271 831505
SITE NAME:	Cairn 280 metres south of Triscombe Stone, West E		t Bagborough	
DESIGNATION:	Scheduled Monument		LIST ENTRY NUMBER:	1016707
CONDITION:	Generally unsatis problems	factory with major localised	TREND:	Declining
PRINCIPAL VULNERABILITY:	Bracken		NEW ENTRY?:	No
OWNER TYPE:	Private		CONTACT:	Charlotte Russell 01271 831505
SITE NAME:	Two bowl barro	ws and a round cairn on Lydeard H	Hill, 750 metres no	rth of Tilbury Farm, West Bagborough
DESIGNATION:	Scheduled Monu	ment	LIST ENTRY NUMBER:	1016499
CONDITION:	Optimal/general	ly satisfactory	TREND:	Declining
PRINCIPAL VULNERABILITY:	Bracken		NEW ENTRY?:	Yes
OWNER TYPE:	Private		CONTACT:	Charlotte Russell 01271 831505
SITE NAME:	Round barrow cemetery at Battle Gore immediately		ly west of North R	oad, Williton
DESIGNATION:	Scheduled Monument		LIST ENTRY NUMBER:	1019032
CONDITION:	Generally unsatisfactory with major localised problems		TREND:	Declining
PRINCIPAL VULNERABILITY:	Arable clipping		NEW ENTRY?:	No
OWNER TYPE:	Private		CONTACT:	Charlotte Russell 01271 831505
SITE NAME:	Camp south of N	1anor Farm, Wiveliscombe		
DESIGNATION:	Scheduled Monu	ment	LIST ENTRY NUMBER:	1006167
CONDITION:	Extensive significa	ant problems	TREND:	Declining
PRINCIPAL VULNERABILITY:	Arable ploughing		NEW ENTRY?:	No
OWNER TYPE:	Commercial com	ipany	CONTACT:	Charlotte Russell 01271 831505
	SITE NAME:	St Audries (House), West Quantoxhead / Williton	mansion, togethe	pleasure grounds, surrounding a C19 er with parkland developed from the mid
	DESIGNATION:	Registered Park and Garden grade II, 16 LBs	succession of inst	ed in the mid-C19. St Audries has had a titutional uses. The parkland is mostly and few parkland trees survive. St Audr
	CONDITION:	Generally satisfactory but with significant localised problems	house and garder walled garden, fo	ns are in use as a wedding venue. In the ormer school buildings have recently been dding accommodation.
	VULNERABILITY:	ULNERABILITY: Medium		
	TREND:	Improving		
	NEW ENTRY?:	No		
	OWNER TYPE:	Mixed, multiple owners		
	OWNER TYPE:	Mixed, multiple owners	Contact: Jo McA	llister 0117 975 0696

SITE NAME:	Wellington		
DESIGNATION:	Conservation Area, 90 LBs	NEW ENTRY?:	No
CONDITION:	Very bad	TREND:	Deteriorating significantly
VULNERABILITY:	Low	CONTACT:	Nigel Pratt (LPA) 01823 356492

#### PRIORITY CATEGORIES

Immediate risk of further rapid deterioration or loss of fabric; no А

Immediate risk of further rapid deterioration or loss of fabric; solution agreed but not yet В

implemented. C Slow decay; no solution agreed.

 D Slow decay; solution agreed but F not yet implemented.
 E Under repair or in fair to good repair, but no user identified; or under threat of vacancy with no obvious new user (applicable only to buildings capable of beneficial use) use).

Repair scheme in progress and (where applicable) end use or user identified; or functionally redundant buildings with new use agreed but not yet implemented.

NOTE Last year's priority category is shown in brackets (otherwise, New Entry is noted).

- CA Conservation Area LB Listed Building LPA Local Planning Authon NP National Park RPG Registered Park and 0 SM Scheduled Monumen UA Unitary Authority WHS World Heritage Site
  - Conservation Area Listed Building Local Planning Authority National Park Registered Park and Garden Scheduled Monument

SITE NAME:

DESIGNATION:

CONDITION:

OCCUPANCY:

OWNER TYPE:

CONDITION:

OCCUPANCY:

OWNER TYPE:

PRIORITY CATEGORY:

LIST ENTRY NUMBER:

# SOUTH SOMERSET

SITE NAME:	Top mill building, Higher Flax Mills, Torbay Road, Castle Cary	This mid C19 former mill has been sold and an application approved for conversion to one live/work unit in 2011.
DESIGNATION:	Listed Building grade II*, CA	Works are underway and making slow but good progress. The southern roof is now complete. The building is mostly
CONDITION:	Poor	occupied. Work is still ongoing as of 2022.
OCCUPANCY:	Part occupied/part in use	
PRIORITY CATEGORY:	F (F)	
OWNER TYPE:	Private	
LIST ENTRY NUMBER:	1056226	Contact: Rhiannon Rhys 0117 975 0685

© South Somerset District Council



			,
	SITE NAME:	Chard School, Fore Street, Chard Town	The building dates to 1583. It became Chard Grammar School in 1671 and has been a school ever since. It has an
	DESIGNATION:	Listed Building grade II*, CA	L-Plan layout with five bays, a rear wing and two storeys with attics. The building was an advanced plan form for its
	CONDITION:	Poor	date, notable for passage access to the main rooms. Features include squared chert Hamstone dressings,
	OCCUPANCY:	Occupied/in use	window hoods and mullions, plain tile roof and brick
	PRIORITY CATEGORY:	C (C)	stacks. The rainwater goods are inadequate, areas of water ingress and structural issues where trusses have been
	OWNER TYPE:	Educational (independent)	altered.
	LIST ENTRY NUMBER:	1205594	Contact: Annie Evans 0117 975 0673

Waterloo House and Manor

and I3A, Fore Street, Chard

Listed Building grade I, CA

Part occupied/part in use

Mixed, multiple owners

Gatehouse to Cathanger, Cathanger Lane, Fivehead

Listed Building grade II\*

Vacant/not in use

Town

Poor

C (C)

Poor

C (C)

Private

1249561

1197449

Court House, 7A, 7B, 9, 11, 13

© Historic England

© Historic England



© Historic England

	SITE NAME:	Madey Mill, East Street, Martock	Water mill with medieval origins, although current buildings
	DESIGNATION:	Listed Building grade II*	are largely C17. The building is situated on a working farm, is under-used and is suffering from lack of maintenance.
	CONDITION:	Poor	Viable new uses and/or funding opportunities need to be investigated to obtain adequate funding for repairs. A
	OCCUPANCY:	Part occupied/part in use	Historic England funded condition survey has been
	PRIORITY CATEGORY:	C (C)	completed, identifying urgent repairs but as of 2019 the condition remains poor. Historic England hopes to work
	OWNER TYPE:	Private	further with the owners regarding repair and reuse.
	LIST ENTRY NUMBER:	1226550	Contact: Chris Miners 0117 975 1355

© Historic England

#### PRIORITY CATEGORIES

Immediate risk of further rapid deterioration or loss of fabric; no

- solution agreed. Immediate risk of further rapid В deterioration or loss of fabric; solution agreed but not yet implemented.
- С Slow decay; no solution agreed.
- Slow decay; solution agreed but F not yet implemented. Under repair or in fair to good

D

Е

repair, but no user identified; or under threat of vacancy with no obvious new user (applicable only to buildings capable of beneficial use)

Repair scheme in progress and (where applicable) end use or user identified; or functionally redundant buildings with new use agreed but not yet implemented.

NOTE Last year's priority category is shown in brackets (otherwise, New Entry is noted).

# ABBREVIATIONS

Late C16/early C17 group of shops, offices, houses and

Authority commissioned a feasibility study with Historic

England grant-aid. Work to repair the three-storey porch to 7A was completed in 2018 with Historic England grant-

aid. Discussions with the multiple owners over options for

Late CI6 gatehouse to Cathanger Manor, with central

trusses have spread and wall plates have moved outwards. Crude props inserted to support the collars are causing

significant deflection to first floor and damage to partition

and door jamb. Decay to main beam and joists on south.

provided advice and temporary roof repair has been

Thatch thin with water ingress. Historic England staff have

throughway and first floor over. Banded lias and Ham stone, thatched roof, wood coving to eaves. Principal

porches. A 2010 planning appeal refused a proposed subdivision to create smaller units. In 2014 the Local

the building are continuing.

carried out by the owners.

Contact: Annie Evans 0117 975 0673

Contact: Annie Evans 0117 975 0673

flats with two prominent projecting two and three storey

- Conservation Area Listed Building
- LB I PA
- Local Planning Authority National Park NP
- Registered Park and Garden Scheduled Monument RPG
- SM
- ΪA Unitary Authority World Heritage Site WHS

HERITAGE AT RISK 2022 / SOUTH	WEST / SOUTH SOME	RSET	
	SITE NAME:	Secular college at Parsonage Farm, Stoke Sub Hamdon	Attached to this chantry college is a group of medieval and C16 farm buildings, some of which are in poor condition
	DESIGNATION:	Scheduled Monument and Listed Buildings - I grade I; 6 grade II, CA	and unroofed. However others, such as the threshing barn, are capable of beneficial use. Owned by the National Trust, Historic England has had a number of meetings on site and funded an options appraisal to consider ways of bringing
	CONDITION:	Poor	the buildings back into use. In 2020, Historic England and the National Trust jointly funded the first phase of repair
	OCCUPANCY:	Vacant/not in use	work to the Dovecote. The National Trust is considering
	PRIORITY CATEGORY:	D (D)	ways to improve the use of the site.
© Historic England	OWNER TYPE:	Charity (heritage)	
	LIST ENTRY NUMBER:	1020665 and 1260178; 1242240; 1260179; 1242150; 1260105; 1260180; 1242246	Contact: Annie Evans 0117 975 0673
	SITE NAME:	The east Rope Walk, at Job Gould's West of England Twine Works, East Street, West Coker	Early C19 Rope walk. Extremely long (97 metres) building of three-storeys, partly open at ground floor level, oak trusses with weatherboarding and windows along the east and west; later brick southern end; undulating double
	DESIGNATION:	Listed Building grade II*, CA	roman clay tile roof, five ropewalks on two levels, some original machinery. The building is fragile, roof has been
	CONDITION:	Poor	patched but battens have slipped in numerous places
	OCCUPANCY:	Vacant/not in use	allowing in water; trusses fractured and structure under stress. Historic England grant-aided works to support the
States and States	PRIORITY CATEGORY:	D (D)	structure in 2016 and since 2020 the building is being gradually repaired by a new owner.
© Historic England	OWNER TYPE:	Private	gradually repaired by a new owner.
	LIST ENTRY NUMBER:	1057116	Contact: Annie Evans 0117 975 0673
-	SITE NAME:	White Horse Hotel, 4, High Street, Wincanton	Inn dated 1733 built by Nathaniel Ireson in free baroque style. Local stone cut and squared with painted ashlar
um mit mit	DESIGNATION:	Listed Building grade II*, CA	dressings; plain clay tile roof behind parapet, simple gables; brick end chimney stacks. Three-storey and three bays to
	CONDITION:	Poor	road. Building in poor condition with façade parting from roof, and floors decayed. As of Spring 2022, the site was
	OCCUPANCY:	Vacant/not in use	the subject of an application for a repair and change of use
	PRIORITY CATEGORY:	C (D)	of the main building.
Contraction of the local division of the loc	OWNER TYPE:	Commercial company	
© Historic England	LIST ENTRY NUMBER:	1274102	Contact: Rhiannon Rhys 0117 975 0685
A	SITE NAME:	Church of St Mary Magdalene, Church Lane	Parish church C13 and later. Ham stone roughly squared and coursed, with ashlar dressings; plain clay tiles between
	DESIGNATION:	Listed Place of Worship grade II*	coped gables to chancel south aisle and nave, stone slates to south porch. Chancel is an 1885 rebuild incorporating
	CONDITION:	Poor	earlier fragments. The tower roof is in poor condition, the bell frame needs work and the nave and aisle roofs are also
	PRIORITY CATEGORY:	D (D)	in poor condition. The church has been awarded a
T MA	OWNER TYPE:	Religious organisation	National Lottery Heritage Fund Grant for Places of Worship and repairs started in 2019.
	LIST ENTRY NUMBER:	1057217	Contact: Annie Evans 0117 975 0673
© Historic England			
	SITE NAME:	Church of St Thomas a Becket, South Cadbury	Anglican parish church. C13 and C15, restored in 1850s and 1870s. Chancel nave and south aisle, with north porch,
	DESIGNATION:	Listed Place of Worship grade II*, CA	south-east vestry and west tower. Cary and lias stone, mostly ashlar, with some doulting stone dressings; plain clay tile roofs with stone slate base courses to chancel,
	CONDITION:	Fair	slate over stone to nave, both between stepped coped gables. Interior has work of many periods. Church suffered
	PRIORITY CATEGORY:	A (A)	heritage crime in early 2020. Temporary repairs have been
a part and a	OWNER TYPE:	Religious organisation	made but re-roofing is still required.
	LIST ENTRY NUMBER:	1258922	Contact: Annie Evans 0117 975 0673
© Historic England Archive			

© Historic England Archive

#### PRIORITY CATEGORIES

- A Immediate risk of further rapid deterioration or loss of fabric; no
- B Immediate risk of further rapid deterioration or loss of fabric; solution agreed.
   C Slow decay; no solution agreed.

- D Slow decay; solution agreed but F not yet implemented.
   E Under repair or in fair to good repair, but no user identified; or under threat of vacancy with no obvious new user (applicable only to buildings capable of beneficial use) use).
  - Repair scheme in progress and (where applicable) end use or user identified; or functionally redundant buildings with new use agreed but not yet implemented.
- NOTE Last year's priority category is shown in brackets (otherwise, New Entry is noted).

- CA Conservation Area LB Listed Building LPA Local Planning Authon NP National Park RPG Registered Park and 0 SM Scheduled Monumen UA Unitary Authority WHS World Heritage Site Conservation Area Listed Building Local Planning Authority National Park Registered Park and Garden Scheduled Monument

	SITE NAME:	Church of St Mary, West Charlton	Parish church. C13 origins, but restored in 1792-1794 and in 1847. Local lias stone cut and squared, with Ham stone
	DESIGNATION:	Listed Place of Worship grade II*, CA	ashlar dressings. Stone slate roof between coped gable Signs in the churchyard warning of the danger of slippin roof slates. All roofs need recovering as the fixings have
	CONDITION:	Poor	rusted and the stone tiles are laminating.
	PRIORITY CATEGORY:	C (C)	
	OWNER TYPE:	Religious organisation	
	LIST ENTRY NUMBER:	1056728	Contact: Annie Evans 0117 975 0673
ric England			

	SITE NAME:	Church of St Andrew, Aller	Small church of Saxon origin with C12/C13 and C15
	DESIGNATION:	Listed Place of Worship grade II*	additions and major restoration 1861 to 1862 by H John Norton. Tower stonework was repaired under the joint
	CONDITION:	Poor	National Lottery Heritage Fund and Historic England Repair Grant for Places for Worship scheme in 2013. The
	PRIORITY CATEGORY:	C (C)	church was offered a Listed Places of Worship Roof
	OWNER TYPE:	Religious organisation	Repairs Grant and in 2017-18 the nave and south porch roofs were recovered, and ceilings repaired. The chancel,
(Sol)	LIST ENTRY NUMBER:	1227327	north aisle and north porch roofs remain in poor condition
			Contact: Annie Evans 0117 975 0673

© Historic England

© Histori

SITE NAME:	Church of the Holy Trinity, Main Street, Ash	Parish church built in 1841 by Sampson Kempthorne, chancel added 1887, and tower added 1919. Ham stone
DESIGNATION:	Listed Place of Worship grade II	cut and squared with ashlar dressings and a Welsh slate roof between coped gables. The coping stones have
CONDITION:	Poor	become dangerous and the tower masonry is in poor condition.
PRIORITY CATEGORY:	C (C)	
OWNER TYPE:	Religious organisation	
LIST ENTRY NUMBER:	1057286	Contact: Annie Evans 0117 975 0673

© Historic England

SITE NAME:	Church of St Nicholas, Bratton Seymour	Parish church with CI3 origins. Two-cell plan, of two-bay chancel and three-bay nave, with west tower and south
DESIGNATION:	Listed Place of Worship grade II*	porch, and small north-east vestry. Interior with ceilings at risk of falling and some plaster already having fallen.
CONDITION:	Poor	
PRIORITY CATEGORY:	C (A)	
OWNER TYPE:	Religious organisation	
LIST ENTRY NUMBER:	1177220	Contact: Annie Evans 0117 975 0673
	DESIGNATION: CONDITION: PRIORITY CATEGORY: OWNER TYPE:	SeymourDESIGNATION:Listed Place of Worship grade II*CONDITION:PoorPRIORITY CATEGORY:C (A)OWNER TYPE:Religious organisation

© Historic England



SITE NAME:	Church of St John the Baptist, Charcroft Hill, Brewham	Parish church reputed to date from the C13 with much C19 rebuilding. The tower is inhabited by birds making
DESIGNATION:	Listed Place of Worship grade II*	inspection difficult. The church has been subject to heritage crime previously and the roofs are generally in need of
CONDITION:	Poor	repair. The rainwater goods are in poor condition.
PRIORITY CATEGORY:	C (C)	
OWNER TYPE:	Religious organisation	
LIST ENTRY NUMBER:	1056463	Contact: Annie Evans 0117 975 0673

© Historic England

# PRIORITY CATEGORIES

- Immediate risk of further rapid deterioration or loss of fabric; no А
- Immediate risk of further rapid deterioration or loss of fabric; solution agreed but not yet В implemented.
- C Slow decay; no solution agreed.
- D Slow decay; solution agreed but F not yet implemented.
   E Under repair or in fair to good repair, but no user lidentified; or under threat of vacancy with no obvious new user (applicable only to buildings capable of beneficial use) use).

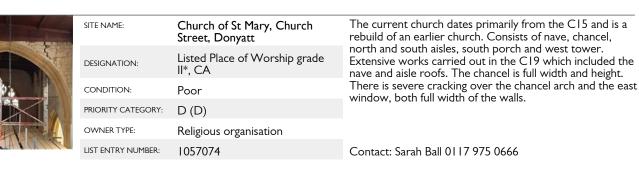
Repair scheme in progress and (where applicable) end use or user identified; or functionally redundant buildings with new use agreed but not yet implemented.

NOTE Last year's priority category is shown in brackets (otherwise, New Entry is noted).

- CA LB LPA NP RPG SM
- Conservation Area Listed Building Local Planning Authority National Park Registered Park and Garden Scheduled Monument
- UA Unitary Authority WHS World Heritage Site

	SITE NAME:	Church of St Vincent, Chilton Cantelo	Parish church i tiny comm. C13 and later. Local stone with Ham stone dressings and banded clay tile roof. Nave and
	DESIGNATION:	Listed Place of Worship grade I	Chancel with south porch and western bell turret. C13 fenestration to chancel C15 traceried windows and door
	CONDITION:	Fair	to nave. Reordered in 1878 but retaining C17 box pews, pulpit with tester and readers desk. The parish has
	PRIORITY CATEGORY:	C (C)	managed to repair the roof and interior but the CI5
had the set	OWNER TYPE:	Religious organisation	bellcote is in poor structural condition and temporarily repaired with strapping. Very small parish with limited
	LIST ENTRY NUMBER:	1345984	resources.
			Contact: Annie Evans 0117 975 0673

© Historic England

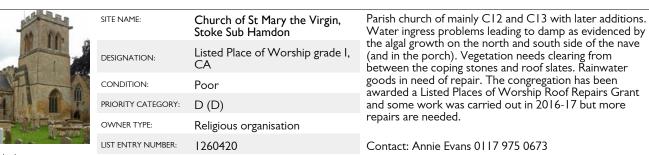


© Historic England



	SITE NAME:	Church of St Martin, Church Street, Kingsbury Episcopi	Anglican parish church. C14, C15, with C19 restoration. Predominantly Perpendicular and symmetrical plan with
	DESIGNATION:	Listed Place of Worship grade I, CA	aisles and chancel aisles. Dominant tower, with elaborate stonework. The church suffered from heritage crime in early 2020. Repairs have been made to part, but funding
	CONDITION:	Fair	for the main repairs is still needed.
	PRIORITY CATEGORY:	A (A)	
	OWNER TYPE:	Religious organisation	
	LIST ENTRY NUMBER:	1056885	Contact: Annie Evans 0117 975 0673

© Historic England



© Historic England

SITE NAME:	Roman villa north of Dunnock's Lane, East Coker		
DESIGNATION:	Scheduled Monument	LIST ENTRY NUMBER:	1003029
CONDITION:	Extensive significant problems	TREND:	Declining
PRINCIPAL VULNERABILITY:	Arable ploughing	NEW ENTRY?:	No
OWNER TYPE:	Private, multiple owners	CONTACT:	John Ette 0117 975 0687
SITE NAME:	Low Ham Roman villa, High Ham		
SITE NAME: DESIGNATION:	Low Ham Roman villa, High Ham Scheduled Monument	LIST ENTRY NUMBER:	1006192
		LIST ENTRY NUMBER:	1006192 Stable
DESIGNATION:	Scheduled Monument Generally unsatisfactory with major localised		

#### PRIORITY CATEGORIES

#### Immediate risk of further rapid deterioration or loss of fabric; no А

solution agreed. Immediate risk of further rapid В deterioration or loss of fabric; solution agreed but not yet implemented.

C Slow decay; no solution agreed.

Slow decay; solution agreed but F not yet implemented. Under repair or in fair to good repair, but no user identified; or under threat of vacancy with no obvious new user (applicable only to buildings capable of beneficial

D

Е

use).

Repair scheme in progress and (where applicable) end use or user identified; or functionally redundant buildings with new use agreed but not yet implemented.

NOTE Last year's priority category is shown in brackets (otherwise, New Entry is noted).

# ABBREVIATIONS

CA LB

- I PA
- Conservation Area Listed Building Local Planning Authority National Park NP
- RPG Registered Park and Garden Scheduled Monument SM

ŬA Unitary Authority World Heritage Site WHS

#### HERITAGE AT RISK 2022 / SOUTH WEST / SOUTH SOMERSET / SOUTH GLOUCESTERSHIRE (UA)

CONDITION:

VULNERABILITY:

NEW ENTRY?:

OWNER TYPE:

LIST ENTRY NUMBER:

TREND:

SITE NAME:	Northover Hous	se, late Roman cemetery, Ilchester		
DESIGNATION:	Scheduled Monu	ment, CA	LIST ENTRY NUMBER:	1006128
CONDITION:	Generally unsatis problems	factory with major localised	TREND:	Stable
PRINCIPAL VULNERABILITY:	Scrub/tree grow	th	NEW ENTRY?:	No
OWNER TYPE:	Charity (heritage)		CONTACT:	Annie Evans 0117 975 0673
SITE NAME:	Hamdon Hill can	np, Montacute / Norton Sub Hamo	lon / Stoke Sub Ha	mdon
DESIGNATION:	Scheduled Monument, LB grade II, part in CA		LIST ENTRY NUMBER:	1003678
CONDITION:	Generally satisfactory but with significant localised problems		TREND:	Improving
PRINCIPAL VULNERABILITY:	Mineral extraction/related subsidence		NEW ENTRY?:	No
OWNER TYPE:	Local authority		CONTACT:	Alessandra Perrone 0117 975 1345
	SITE NAME:	Redlynch Park, Bruton / Shepton Montague	Redlynch is a larg	ncipal seat of the Earls of Ilchester, ge landscape park near Wincanton. The
	DESIGNATION:	Registered Park and Garden grade II, 10 LBs	are now in multi	gone and the stables and ancillary buildings ple ownership. The majority of the g has disappeared, boundary walls and

Generally unsatisfactory with

major localised problems

Private, multiple owners

Medium

1000420

Stable

No

© Historic England



SITE NAME: Cricket House, Cricket St. Thomas / Winsham Registered Park and Garden DESIGNATION: grade II\*, 8 LBs Generally satisfactory but with CONDITION: significant localised problems VULNERABILITY: Medium TREND: Stable NEW ENTRY ?: No OWNER TYPE: Mixed, multiple owners LIST ENTRY NUMBER: 1001142

© Historic England

D

Е



SITE NAME:	Whitfield Tabernacle, Park Road
DESIGNATION:	Listed Building grade I, CA
CONDITION:	Poor
OCCUPANCY:	Vacant/not in use
PRIORITY CATEGORY:	F (F)
OWNER TYPE:	Private
LIST ENTRY NUMBER:	1116201

Former chapel, built in 1741. The building has been redundant for many years and a fire has placed the building in an even more vulnerable position. In 2020 Historic England grant-aided a programme of emergency repairs and consolidation has now been completed. A programme of full repairs and conversion to the newly identified community and arts use is now underway.

parkland planting has disappeared, boundary walls and estate railings are generally in poor condition. There are

also on-going development pressures. An C18 Gothic

longer at risk, and sections of the park wall have been

repaired with a Natural England Stewardship Scheme.

C18 landscape park and pleasure grounds surrounding

listed mansion, partly by Sir John Soane. Under multiple ownership, with pressure for development from a large

Parts of the park have been restored through a Natural

hotel and from farm diversification into the leisure market.

Contact: Jo McAllister 0117 975 0696

Contact: Jo McAllister 0117 975 0696

England Stewardship Scheme.

gatehouse, The Towers, was repaired in 2012 and is no

Contact: Alessandra Perrone 0117 975 1345

#### PRIORITY CATEGORIES

- Immediate risk of further rapid deterioration or loss of fabric; no
- solution agreed. Immediate risk of further rapid В deterioration or loss of fabric; solution agreed but not yet implemented.
- С Slow decay; no solution agreed.
- Slow decay; solution agreed but F not yet implemented. Under repair or in fair to good

repair, but no user identified; or under threat of vacancy with no obvious new user (applicable only to buildings capable of beneficial use)

Repair scheme in progress and (where applicable) end use or user identified; or functionally redundant buildings with new use agreed but not yet implemented.

#### NOTE Last year's priority category is shown in brackets (otherwise. New Entry is noted).

- Conservation Area Listed Building
- LB I PA
- Local Planning Authority National Park NP
- RPG
- Registered Park and Garden Scheduled Monument SM
- ΪA Unitary Authority World Heritage Site WHS

#### HERITAGE AT RISK 2022 / SOUTH WEST / SOUTH GLOUCESTERSHIRE (UA)

SITE NAME:

DESIGNATION:

CONDITION:

OCCUPANCY:

1	SITE NAME:	Monument to Lord Robert Edward Somerset, Hawkesbury	A tall tapering stone tower ashlar monument by Lewis Vulliamy dated 1846. Repairs needed at high-level to cast
	DESIGNATION:	Listed Building grade II*, CA	iron balcony and stonework.
	CONDITION:	Poor	
	OCCUPANCY:	N/A	
A ad	PRIORITY CATEGORY:	C (C)	
	OWNER TYPE:	Private	
rchive	LIST ENTRY NUMBER:	1320834	Contact: Sarah Ball 0117 975 0666

© Historic England Arc



	SITE NAME:	Ragged Castle or Keeper's Lodge, Badminton Park, Hawkesbury	Folly Castle. Set on a motte at end of a main drive from Badminton House, c1750 by Thomas Wright of Durham. Largely hidden by trees. Shell of structure is in poor
	DESIGNATION:	Listed Building grade II*, RPG grade I	condition. Interior has been lost. There has been clearance of vegetation on and around the structure.
	CONDITION:	Poor	
	OCCUPANCY:	Vacant/not in use	
	PRIORITY CATEGORY:	C (C)	
	OWNER TYPE:	Private	
	LIST ENTRY NUMBER:	1156209	Contact: Sarah Ball 0117 975 0666

Brandy Bottom Colliery,

Scheduled Monument

Pucklechurch

Poor

N/A



© Historic England

© Historic England



© Historic England



ALL .	PRIORITY CATEGORY:	C (C)	interpretation. A Heritage Partnership Agreement document forms the basis of an on-going programme of
(Sector)	OWNER TYPE:	Commercial company	repair and research.
	LIST ENTRY NUMBER:	1019400	Contact: Alessandra Perrone 0117 975 1345
	SITE NAME:	Outer Court of Thornbury Castle and Wall of Kitchen Court, Church Road, Thornbury	Thornbury Castle outer court walls are currently in a poor condition. Vegetation overgrowth has gone unchecked. As a result ivy, brambles, and trees are growing out of the stonework and completely concealing certain features of
	DESIGNATION:	Listed Building grade I, part in RPG grade II, CA	the walls. It is also causing the portcullis archway to become increasingly unstable. Previously public access was allowed, however a fence has been installed which
	CONDITION:	Poor	prevents people from experiencing the history of the site properly. Overall the condition of the walls requires urgent
	OCCUPANCY:	Vacant/not in use	attention.
	PRIORITY CATEGORY:	A (A)	
	OWNER TYPE:	Commercial company	
	LIST ENTRY NUMBER:	32  32	Contact: Chris Miners 0117 975 1355
	SITE NAME:	Coach House and stables north east of Oxwick Farmhouse, Oxwick Lane, Yate, Wickwar	Coach house and stables, built 1722 in a mannered provincial baroque. The building is under a temporary roof. Listed Building Consent was approved in 2011 for
	DESIGNATION:	Listed Building grade II*	substantial repair works. A separate application was made for a wind turbine which was approved in 2013 on the
and the second second	CONDITION:	Very bad	basis that the revenue generated from it should assist in funding the repairs to both listed properties on the site.
	OCCUPANCY:	N/A	Historic England provided structural advice in early 2018
a de la constante de			

© Historic England

#### PRIORITY CATEGORIES

- Immediate risk of further rapid deterioration or loss of fabric; no А
- solution agreed. Immediate risk of further rapid deterioration or loss of fabric; В solution agreed but not yet implemented.
- C Slow decay; no solution agreed.
- Slow decay; solution agreed but F not yet implemented.

D (D)

Private

1312305

PRIORITY CATEGORY:

LIST ENTRY NUMBER:

OWNER TYPE:

D

Е

Under repair or in fair to good repair, but no user identified; or under threat of vacancy with no obvious new user (applicable only to buildings capable of beneficial use).

Repair scheme in progress and (where applicable) end use or user identified; or functionally redundant buildings with new use agreed but not yet implemented.

NOTE Last year's priority category is shown in brackets (otherwise, New Entry is noted).

Contact: Stephen Guy 0117 975 0725

#### ABBREVIATIONS

on the condition of the scaffolding with the view of securing

maintenance works to the temporary supporting structure.

A former C19 steam-powered colliery built on the site of

taken on the site and run regular work parties. They have

C18 colliery. The Avon Industrial Buildings Trust have

undertaken vegetation clearance and minor repairs to stabilise the structures. Historic England grant aided works

since 2014 have included repairs to the chimney, the structures within the Old Pit and New Pit and some

interpretation. A Heritage Partnership Agreement

- CA LB
- LPA
- Conservation Area Listed Building Local Planning Authority National Park NP
  - RPG
  - Registered Park and Garden Scheduled Monument SM
  - UA Unitary Authority WHS World Heritage Site

#### HERITAGE AT RISK 2022 / SOUTH WEST / SOUTH GLOUCESTERSHIRE (UA)

	SITE NAME:	Oxwick Farmhouse, Oxwick Lane, Yate, Wickwar	Farmhouse dated 1722, in flamboyant artisan mannerist/baroque style. Part occupied. Vacant part has
1 Alex	DESIGNATION:	Listed Building grade II*	serious decay of floor structures and in areas is unsafe, but emergency repairs have been implemented. Discussions
	CONDITION:	Poor	over full repair remain on-going. Some enabling development has been permitted in the form of renewable
	OCCUPANCY:	Part occupied/part in use	energy.
	PRIORITY CATEGORY:	C (C)	
	OWNER TYPE:	Private	
Historic England	LIST ENTRY NUMBER:	1321124	Contact: Stephen Guy 0117 975 0725
	SITE NAME:	Parish Church of St Andrew, Church Lane, Cromhall	Parish church. C12, rebuilt in C13/C14 and altered C15; restored 1852. Rubble with freestone dressings; stone slate
	DESIGNATION:	Listed Place of Worship grade I	roof with coped raised verges, slate to the nave. The sandstone slates have slipped or are missing. The rainwater
A TO FILE	CONDITION:	Poor	system is rusted and leaking. There is structural cracking

© Historic England

٥I

et.		Church Lane, Cromhall	restored 1652. Rubble with freestone dressings, stone state
	DESIGNATION:	Listed Place of Worship grade I	roof with coped raised verges, slate to the nave. The sandstone slates have slipped or are missing. The rainwater
	CONDITION:	Poor	system is rusted and leaking. There is structural cracking over the south aisle east window and over the west
	PRIORITY CATEGORY:	A (A)	window.
	OWNER TYPE:	Religious organisation	
	LIST ENTRY NUMBER:	4974	Contact: Chris Miners 0117 975 1355

Large urban parish church with a nave, chancel, aisles, SITE NAME: Church of St Mary the Virgin, transepts and west tower. Sandstone with limestone Church Road, Yate dressings and roofed with stone slates. Localised leaks over DESIGNATION: Listed Place of Worship grade I many years are steadily worsening over much of the roof. The north aisle and the south chancel roofs should be the CONDITION: Poor first to be repaired. C (C) PRIORITY CATEGORY: OWNER TYPE: Religious organisation LIST ENTRY NUMBER: Contact: Chris Miners 0117 975 1355 1128753

© Historic England

SITE NAME:	Round barrow on Barrow Hill, Bitton		
DESIGNATION:	Scheduled Monument, CA	LIST ENTRY NUMBER:	1004521
CONDITION:	Extensive significant problems	TREND:	Declining
PRINCIPAL VULNERABILITY:	Animal burrowing - moderate	NEW ENTRY?:	No
OWNER TYPE:	Private	CONTACT:	Alessandra Perrone 0117 975 1345
SITE NAME:	Roman villa and earlier settlement remains in Badm Hawkesbury	inton Park, 340 me	etres south of Hinnegar Lodges,
DESIGNATION:	Scheduled Monument, RPG grade I	LIST ENTRY NUMBER:	1021415
CONDITION:	Generally satisfactory but with minor localised problems	TREND:	Unknown
PRINCIPAL VULNERABILITY:	Arable ploughing	NEW ENTRY?:	No
OWNER TYPE:	Private	CONTACT:	Alessandra Perrone 0117 975 1345
SITE NAME:	Bury Hill camp, Moorend, Winterbourne		
DESIGNATION:	Scheduled Monument	LIST ENTRY NUMBER:	1007023
CONDITION:	Generally satisfactory but with significant localised problems	TREND:	Declining
PRINCIPAL VULNERABILITY:	Scrub/tree growth	NEW ENTRY?:	No
OWNER TYPE:	Private	CONTACT:	Alessandra Perrone 0117 975 1345

#### PRIORITY CATEGORIES

#### Immediate risk of further rapid deterioration or loss of fabric; no А

D

Е

- solution agreed. Immediate risk of further rapid deterioration or loss of fabric; В solution agreed but not yet implemented.
- C Slow decay; no solution agreed.

Slow decay; solution agreed but F not yet implemented.

Under repair or in fair to good repair, but no user identified; or under threat of vacancy with no obvious new user (applicable only to buildings capable of beneficial use).

Repair scheme in progress and (where applicable) end use or user identified; or functionally redundant buildings with new use agreed but not yet implemented.

NOTE Last year's priority category is shown in brackets (otherwise, New Entry is noted).

# ABBREVIATIONS

- CA
- LB LPA
- Conservation Area Listed Building Local Planning Authority National Park NP RPG
  - Registered Park and Garden Scheduled Monument
- SM

UA Unitary Authority WHS World Heritage Site

#### HERITAGE AT RISK 2022 / SOUTH WEST / SOUTH GLOUCESTERSHIRE (UA) / SWINDON (UA)

	SITE NAME:	Tortworth Court, Cromhall / Falfield / Tortworth	Important Victorian house and grounds, including renowned arboretum. House now a hotel and part of
Albert 2	DESIGNATION:	Registered Park and Garden grade II*, 7 LBs, part in SM	grounds lost to Leyhill Open Prison. Walled garden being redeveloped for light industrial use. Arboretum neglected. Extensive loss of trees in park. The registered area is in
	CONDITION:	Generally unsatisfactory with major localised problems	multiple ownership and suffers from a lack of holistic management. In 2016 a Conservation Management Plan fo part of the registered park was produced with grant aid
Carrie / Carl	VULNERABILITY:	High	from Historic England. This was followed in 2017 by a gran
and the second s	TREND:	Stable	to assist with de-silting the lake (now completed), which forms the centrepiece of the design.
© Historic England	NEW ENTRY?:	No	
	OWNER TYPE:	Mixed, multiple owners	
	LIST ENTRY NUMBER:	1000394	Contact: Jo McAllister 0117 975 0696
	SITE NAME:	Stoke Park, Stoke Gifford	Mid-C18 park laid out around crenellated Dower House.
and the second	DESIGNATION:	Registered Park and Garden grade II, 10 LBs, SM, part in CA	The park is in a dramatic location on a hill overlooking city of Bristol and is embellished by monuments and ex- catchers. Now bisected by the M32 motorway. Setting
Della contraction	CONDITION:	Generally unsatisfactory with major localised problems	compromised by dense residential development. Park under pressure from heavy and occasionally anti-social use particularly affecting park structures. In 2012, the majority
A statement of the	VULNERABILITY:	Medium	of the site was transferred to Bristol City Council who
	TREND:	Improving	received Historic England grant towards a Conservation Management Plan in 2015-16 which is now being
	NEW ENTRY?:	No	implemented under Natural England Stewardship.
© Historic England	OWNER TYPE:	Mixed, multiple owners	
	LIST ENTRY NUMBER:	1000129	Contact: Jo McAllister 0117 975 0696
SITE NAME:	Warmley, Siston	/ Oldland	
DESIGNATION:	Conservation Are	ea, 9 LBs, RPG grade II, SM	NEW ENTRY?: No

CONDITION:	Very bad	TREND:	Deteriorating
VULNERABILITY:	Low	CONTACT:	lan Gething (LPA) 01454 863578
SITE NAME:	Whitfield Tabernacle		
DESIGNATION:	Conservation Area, 3 LBs	NEW ENTRY?:	No
CONDITION:	Very bad	TREND:	Improving
VULNERABILITY:	Low	CONTACT:	lan Gething (LPA) 01454 863578

# SWINDON (UA)

· · ·			
	SITE NAME:	The Mechanics Institute, Emlyn Square	Mechanics Institute, 1853-5; now vacant. Outstanding example at heart of railway village. The shell of the building
	DESIGNATION:	Listed Building grade II*, CA	has been stabilised and managed internal access is once again possible. The "Railway Village", of which the
AG ROL	CONDITION:	Poor	Mechanics forms the centrepiece, is now a Historic England Heritage Action Zone. An options appraisal for the future
	OCCUPANCY:	Vacant/not in use	use of the building has now been completed and survey
	PRIORITY CATEGORY:	B (B)	works to inform a project to restore the building are in progress.
	OWNER TYPE:	Commercial company	
© Historic England Archive	LIST ENTRY NUMBER:	98947	Contact: Simon Hickman 0117 975 0717

SITE NAME: Bowl barrow on Hinton Downs, Bishopstone DESIGNATION: Scheduled Monument LIST ENTRY NUMBER: 1010461 Generally unsatisfactory with major localised CONDITION: TREND: Declining problems PRINCIPAL VULNERABILITY: NEW ENTRY ?: Animal burrowing - extensive No OWNER TYPE: Private CONTACT: Nick Croxson 07795 665645

#### PRIORITY CATEGORIES

Immediate risk of further rapid deterioration or loss of fabric; no А

solution agreed. Immediate risk of further rapid deterioration or loss of fabric; В solution agreed but not yet implemented.

C Slow decay; no solution agreed.

D Slow decay; solution agreed but F not yet implemented.

Е

Under repair or in fair to good repair, but no user identified; or under threat of vacancy with no obvious new user (applicable only to buildings capable of beneficial use).

Repair scheme in progress and (where applicable) end use or user identified; or functionally redundant buildings with new use agreed but not yet implemented.

NOTE Last year's priority category is shown in brackets (otherwise, New Entry is noted).

# ABBREVIATIONS

CA LB

- LPA
- Conservation Area Listed Building Local Planning Authority National Park
- NP RPG
- Registered Park and Garden Scheduled Monument SM

UA Unitary Authority WHS World Heritage Site

#### HERITAGE AT RISK 2022 / SOUTH WEST / SWINDON (UA)

SITE NAME:	Disc barrow on Burderop Down, I kilometre nort	h east of Upper He	erdswick Farm, Chiseldon
DESIGNATION:	Scheduled Monument	LIST ENTRY NUMBER:	1010457
CONDITION:	Generally unsatisfactory with major localised problems	TREND:	Declining
PRINCIPAL VULNERABILITY:	Scrub/tree growth	NEW ENTRY ?:	No
OWNER TYPE:	Private	CONTACT:	Nick Croxson 07795 665645
SITE NAME:	Bowl barrow I kilometre west of Sheppard's Farm	Dairy, Chiseldon /	Ogbourne St. George
DESIGNATION:	Scheduled Monument	LIST ENTRY NUMBER:	1012439
CONDITION:	Extensive significant problems	TREND:	Declining
PRINCIPAL VULNERABILITY:	Animal burrowing - Badger - extensive	NEW ENTRY?:	No
OWNER TYPE:	Private	CONTACT:	Nick Croxson 07795 665645
SITE NAME:	Field system and earthwork enclosure on Burdero	p Down, Chiseldon	/ Ogbourne St. George
DESIGNATION:	Scheduled Monument	LIST ENTRY NUMBER:	1016383
CONDITION:	Generally satisfactory but with significant localised problems	TREND:	Declining
PRINCIPAL VULNERABILITY:	Vehicle damage/erosion - extensive	NEW ENTRY?:	No
OWNER TYPE:	Private	CONTACT:	Nick Croxson 07795 665645
SITE NAME:	Four Highworth circles 150 metres north east of P	ickett's Copse, Hig	hworth
DESIGNATION:	Scheduled Monument	LIST ENTRY NUMBER:	1016386
CONDITION:	Extensive significant problems	TREND:	Declining
PRINCIPAL VULNERABILITY:	Arable ploughing	NEW ENTRY?:	No
OWNER TYPE:	Private	CONTACT:	Nick Croxson 07795 665645
SITE NAME:	Three Highworth circles 600 metres east of North	ı Leaze Farm, Highv	vorth
DESIGNATION:	Scheduled Monument	LIST ENTRY NUMBER:	1018221
CONDITION:	Extensive significant problems	TREND:	Stable
PRINCIPAL VULNERABILITY:	Arable ploughing	NEW ENTRY ?:	No
OWNER TYPE:	Mixed, multiple owners	CONTACT:	Nick Croxson 07795 665645
SITE NAME:	Site of Roman town, west of Wanborough House,	Wanborough / Co	vingham
DESIGNATION:	Scheduled Monument	LIST ENTRY NUMBER:	1004684
CONDITION:	Generally unsatisfactory with major localised problems	TREND:	Unknown
PRINCIPAL VULNERABILITY:	Other	NEW ENTRY?:	No
OWNER TYPE:	Mixed, multiple owners	CONTACT:	Nick Croxson 07795 665645
SITE NAME:	Bowl barrow 700 metres south west of Liddington	Warren Farm, Lido	dington
DESIGNATION:	Scheduled Monument	LIST ENTRY NUMBER:	1009634
CONDITION:	Generally satisfactory but with significant localised problems	TREND:	Declining
PRINCIPAL VULNERABILITY:	Arable clipping	NEW ENTRY ?:	No
PRINCIPAL VULNERABILITY: OWNER TYPE:	Arable clipping Private, multiple owners	NEW ENTRY?: CONTACT:	No Nick Croxson 07795 665645

# PRIORITY CATEGORIES

#### Immediate risk of further rapid deterioration or loss of fabric; no А

- B Immediate risk of further rapid deterioration or loss of fabric; solution agreed.
   C Slow decay; no solution agreed.

 D Slow decay; solution agreed but F not yet implemented.
 E Under repair or in fair to good repair, but no user identified; or under threat of vacancy with no obvious new user (applicable only to buildings capable of beneficial use) use).

Repair scheme in progress and (where applicable) end use or user identified; or functionally redundant buildings with new use agreed but not yet implemented.

NOTE Last year's priority category is shown in brackets (otherwise, New Entry is noted).

- CA Conservation Area LB Listed Building LPA Local Planning Authon NP National Park RPG Registered Park and 0 SM Scheduled Monumen UA Unitary Authority WHS World Heritage Site
  - Conservation Area Listed Building Local Planning Authority National Park Registered Park and Garden Scheduled Monument

#### HERITAGE AT RISK 2022 / SOUTH WEST / SWINDON (UA) / TORBAY (UA)

SITE NAME:Long barrow 700 metres north of Liddington Warrer Farm, Liddingtor WarrerVanboroughDESIGNATION:Scheduled MonumentLIST ENTRY NUMBER1009631CONDITION:Extensive significant problemsTREND:DecliningPRINCIPAL VULNERABILITY:Arable clippingNEW ENTRY:NoOWNER TYPE:Private, multiple ownersCONTACT:Nick Croxson 07795 665645SITE NAME:Remains of Holy Rood Church, The Lawn, Old TowVIST ENTRY NUMBER1018057DESIGNATION:Scheduled Monument, 3 LBsUST ENTRY NUMBER1018057CONDITION:Generally unsatisfactory with major localised problemsTREND:DecliningPRINCIPAL VULNERABILITY:VandalismNEW ENTRY:NoOWNER TYPE:Local authorityCONTACT:Nick Croxson 07795 665645
CONDITION:Extensive significant problemsTREND:DecliningPRINCIPAL VULNERABILITY:Arable clippingNEW ENTRY?:NoOWNER TYPE:Private, multiple ownersCONTACT:Nick Croxson 07795 665645SITE NAME:Remains of Holy Rood Church, The Lawn, Old TowrIIST ENTRY NUMBER:1018057DESIGNATION:Scheduled Monument, 3 LBsIIST ENTRY NUMBER:1018057CONDITION:Generally unsatisfactory with major localised problemsTREND:DecliningPRINCIPAL VULNERABILITY:VandalismNEW ENTRY?:No
PRINCIPAL VULNERABILITY:Arable clippingNEW ENTRY?:NoOWNER TYPE:Private, multiple ownersCONTACT:Nick Croxson 07795 665645SITE NAME:Remains of Holy Rood Church, The Lawn, Old TownDESIGNATION:Scheduled Monument, 3 LBsLIST ENTRY NUMBER:1018057CONDITION:Generally unsatisfactory with major localised problemsTREND:DecliningPRINCIPAL VULNERABILITY:VandalismNEW ENTRY?:No
OWNER TYPE:Private, multiple ownersCONTACT:Nick Croxson 07795 665645SITE NAME:Remains of Holy Rood Church, The Lawn, Old Tow-DESIGNATION:Scheduled Monument, 3 LBsLIST ENTRY NUMBER:1018057CONDITION:Generally unsatisfactory with major localised problemsTREND:DecliningPRINCIPAL VULNERABILITY:VandalismNEW ENTRY?:No
SITE NAME:       Remains of Holy Rood Church, The Lawn, Old Town         DESIGNATION:       Scheduled Monument, 3 LBs       LIST ENTRY NUMBER:       1018057         CONDITION:       Generally unsatisfactory with major localised problems       TREND:       Declining         PRINCIPAL VULNERABILITY:       Vandalism       NEW ENTRY?:       No
DESIGNATION:     Scheduled Monument, 3 LBs     LIST ENTRY NUMBER:     1018057       CONDITION:     Generally unsatisfactory with major localised problems     TREND:     Declining       PRINCIPAL VULNERABILITY:     Vandalism     NEW ENTRY?:     No
CONDITION:     Generally unsatisfactory with major localised problems     TREND:     Declining       PRINCIPAL VULNERABILITY:     Vandalism     NEW ENTRY?:     No
PRINCIPAL VULNERABILITY:     Vandalism     NEW ENTRY?:     No
Valdasti
OWNER TYPE: Local authority CONTACT: Nick Croxson 07795 665645

# TORBAY (UA)



© Historic England



© Historic England



© Historic England

LIST ENTRY NUMBER:	1195173	Contact: Annie Evans 0117 975 0673
LIST ENTRY NUMBER:	1195173	( onfact: Annie Evans $()   1 / 9 / 5 () 6 / 3$
OWNER TYPE:	Charity (heritage)	required.
PRIORITY CATEGORY:	C (D)	including a trial area of repair to the Italianate Garden, in 2017-18. Further major funding from other sources is still
OCCUPANCY:	Part occupied/part in use	the house and ancillary structures, and emergency repairs
CONDITION:	Poor	activities. Historic England grant-aided development work to the Italianate Garden in 2015, and a condition survey of
DESIGNATION:	Listed Building grade II*, RPG grade II*	garden. Altered after a fire in 1928. In use as a school from mid C20 to 2004. A charitable trust has acquired the house and parts are used for weddings and community health
SITE NAME:	Lupton House (Gramercy Hall School)	C18 and C19 country house remodelled by G Wightwick c1840, with extensive ancillary buildings and fine Italianate
	DESIGNATION: CONDITION: OCCUPANCY: PRIORITY CATEGORY: OWNER TYPE:	School)DESIGNATION:Listed Building grade II*, RPG grade II*CONDITION:PoorOCCUPANCY:Part occupied/part in usePRIORITY CATEGORY:C (D)OWNER TYPE:Charity (heritage)

	SITE NAME:	llsham Manor Oratory, Ilsham Road, Ilsham	Redundant oratory, part of the demolished medieval IIsham Manor. Sited in the grounds of a school, which closed in
	DESIGNATION:	Listed Building grade II*	2015. Neglected and in poor condition, when assessed in 2012 the chapel was not in use. By 2015 large holes in the
	CONDITION:	Poor	roof coverings had opened up and the rainwater goods were missing, causing significant water ingress. Historic
	OCCUPANCY:	Vacant/not in use	England grant-aided a condition survey in 2016 and urgent
	PRIORITY CATEGORY:	C (D)	repairs to the roof were completed with Historic England grant-aid in 2017. Repointing, window, and interior repairs
	OWNER TYPE:	Charity (non-heritage)	remain to be tackled.
	LIST ENTRY NUMBER:	1206789	Contact: Annie Evans 0117 975 0673

著作が	SITE NAME:	The Bishop's Palace, Tower Road, Paignton	C14 curtain wall and tower, forming part of the medieval fortified residence of the Bishop of Exeter. Vegetation
	DESIGNATION:	Scheduled Monument, 2 LBs, CA	growth, especially valerian on the wall tops and growing from crevices, threatens the medieval walls. Their root system grows to a large bulbous form within the wall,
	CONDITION:	Poor	pushing stones out of line and leading to breakdown of the structure. Ivy has also taken hold and is rapidly spreading
	OCCUPANCY:	N/A	along the south wall. In 2016 Historic England grant-aide
	PRIORITY CATEGORY:	D (D)	programme of vegetation removal and door rerfubishment.
	OWNER TYPE:	Religious organisation	
	LIST ENTRY NUMBER:	1020764	Contact: Charlotte Russell 01271 831505

#### PRIORITY CATEGORIES

- Immediate risk of further rapid deterioration or loss of fabric; no А
- Immediate risk of further rapid deterioration or loss of fabric; solution agreed but not yet В implemented.
- C Slow decay; no solution agreed.
- D Slow decay: solution agreed but F not yet implemented.
   E Under repair or in fair to good repair, but no user identified; or under threat of vacancy with no obvious new user (applicable only to buildings capable of beneficial use) use).

Repair scheme in progress and (where applicable) end use or user identified; or functionally redundant buildings with new use agreed but not yet implemented.

# NOTE Last year's priority category is shown in brackets (otherwise, New Entry is noted).

- CA LB
- LPA NP RPG SM
- Conservation Area Listed Building Local Planning Authority National Park Registered Park and Garden Scheduled Monument
- UA Unitary Authority WHS World Heritage Site

#### HERITAGE AT RISK 2022 / SOUTH WEST / TORBAY (UA)

	(- )		
	SITE NAME:	Torbay Cinema, Torbay Road, Paignton	Cinema first licensed in 1912 and frequented by Agatha Christie. An extremely well preserved example of an early
	DESIGNATION:	Listed Building grade II*	purpose-built cinema which closed in 1999. In 2015 Historic England helped with the transfer of ownership of
	CONDITION:	Poor	the building to a new Trust. Repairs to the front elevation and two-storey bay window have been completed in 2021
	OCCUPANCY:	Vacant/not in use	with grant aid from Historic England. Further feasibility work has been undertaken by theTrust to look at futur uses within the building and the first phase of its re-use
	PRIORITY CATEGORY:	C (C)	
	OWNER TYPE:	Charity (heritage)	be developed with money from the Future High Streets Fund.
© Torbay Council	LIST ENTRY NUMBER:	1208209	Contact: Annie Evans 0117 975 0673

	SITE NAME:	Church of St Mary Magdalene, Upper Union Street, Torquay	Parish church built 1843-49 to the designs of A Salvin, by contractor Jacob Harvey. Altered and partly re-fitted under
	DESIGNATION:	Listed Place of Worship grade II*, CA	GG Scott 1881-82; further embellishment 1906 and 1927. Local grey limestone rubble with Bath stone dressings; slate roof. Recipient of a 2017 Listed Places of Worship Roof
	CONDITION:	Poor	Repairs Grant when rainwater goods were overhauled. High level stonework is in poor condition and difficult to
	PRIORITY CATEGORY:	C (C)	access. The clerestory stonework is spalling badly and
•	OWNER TYPE:	Religious organisation	windows require conservation. Quite a lot of work has been done but there is still more to complete.
	LIST ENTRY NUMBER:	1219197	Contact: Annie Evans 0117 975 0673

© Historic England

10

e

SITE NAME:	Ashhole Cavern, Brixham			
DESIGNATION:	Scheduled Monur	nent, part in CA	LIST ENTRY NUMBER:	1019133
CONDITION:	Generally satisfactory but with significant localised problems		TREND:	Declining
PRINCIPAL VULNERABILITY:	Vandalism		NEW ENTRY?:	No
OWNER TYPE:	Local authority		CONTACT:	Charlotte Russell 01271 831505
	SITE NAME:	Church of St Mary the Virgin, Drew Street, Brixham	Parish church. C15, re-roofed 1867, restored by Tait and Harvey in 1905. Chancel, nave, north and south aisles, north and south transepts, north and south chancel chapels, west tower, south porch. Solid roughcast walls with Beer and red sandstone dresssings, slate roofs. Wat	
	DESIGNATION:	Listed Place of Worship grade II*, CA		
	CONDITION:	Poor	penetration through exposed tower buttresses cau damage to exposed stonework and embedded time	ugh exposed tower buttresses causing
	PRIORITY CATEGORY:	C (C)	beam ends. Furth	ner damp to north transept. Failing
	OWNER TYPE:	Religious organisation	rainwater goods and lack of adequate below ground drainage. 2018 programme of repair to parapet gut	and lack of adequate below ground rogramme of repair to parapet gutters an
	LIST ENTRY NUMBER:	1195156	rendering of stair	r turrets; further work required.
© Historic England			Contact: Annie E	Evans 0117 975 0673

SITE NAME:	Prehistoric field system at Walls Hill, Babbacombe Bay		
DESIGNATION:	Scheduled Monument	LIST ENTRY NUMBER:	1019134
CONDITION:	Generally satisfactory but with significant localised problems	TREND:	Declining
PRINCIPAL VULNERABILITY:	Visitor erosion - limited/localised	NEW ENTRY?:	No
OWNER TYPE:	Local authority	CONTACT:	Charlotte Russell 01271 831505

#### PRIORITY CATEGORIES

Immediate risk of further rapid deterioration or loss of fabric; no А

- solution agreed. Immediate risk of further rapid deterioration or loss of fabric; solution agreed but not yet implemented. В
- C Slow decay; no solution agreed.

 D Slow decay; solution agreed but F not yet implemented.
 E Under repair or in fair to good repair, but no user lidentified; or under threat of vacancy with no obvious new user (applicable only to buildings capable of beneficial use) use).

Repair scheme in progress and (where applicable) end use or user identified; or functionally redundant buildings with new use agreed but not yet implemented.

NOTE Last year's priority category is shown in brackets (otherwise, New Entry is noted).

- CA Conservation Area LB Listed Building LPA Local Planning Authon NP National Park RPG Registered Park and 0 SM Scheduled Monumen UA Unitary Authority WHS World Heritage Site
  - Conservation Area Listed Building Local Planning Authority National Park Registered Park and Garden Scheduled Monument

# HERITAGE AT RISK 2022 / SOUTH WEST / TORBAY (UA) / WILTSHIRE (UA)

	SITE NAME:	Princess Gardens and Royal	Important formal Victorian seaside park with later phases
	LIST ENTRY NUMBER:	1001368	Contact:  o McAllister 01 17 975 0696
storic England	OWNER TYPE:	Private	
	NEW ENTRY ?:	No	
	TREND:	Declining	
	VULNERABILITY:	Medium	ownership, with no scheme identified.
	CONDITION:	Generally unsatisfactory with major localised problems	in 2012 for mixed-use development, including a hotel in the main house and housing in the grounds, but this was never implemented. The property remains in Local Authority
	DESIGNATION:	Registered Park and Garden grade II, 12 LBs	apparently inspired by the Palace of Versailles. Built by the Singer sewing machine dynasty, the grounds have been steadily rationalised and simplified. Permission was granted
and the second second	SITE NAME:	Oldway Mansion	Formal gardens laid out to complement a grand house,



	LIST ENTRY NUMBER:	1001368	Contact: Jo McAllister 0117 975 0696
	SITE NAME:	Princess Gardens and Royal Terrace Gardens, Torquay	Important formal Victorian seaside park with later phases and additions. Major development agreed, including a
	DESIGNATION:	Registered Park and Garden grade II, 4 LBs, 2 CAs	multi-storey, mixed-use building to be attached to the grade II listed Pavilion and the seasonal installation of a Ferris wheel. A condition report and management plan for
	CONDITION:	Generally satisfactory but with significant localised problems	the gardens was completed in early 2017.
100	VULNERABILITY:	Medium	
	TREND:	Stable	
	NEW ENTRY?:	No	
	OWNER TYPE:	Local authority	
	LIST ENTRY NUMBER:	1001507	Contact: Jo McAllister 0117 975 0696

DEVON

© Historic

© Historic England

© Hist

# TORBAY (UA) / SOUTH HAMS

. ,			
ic Ergland	SITE NAME:	Lupton Park, Kingswear	The designed landscape was principally developed from th
	DESIGNATION:	Registered Park and Garden grade II*, 7 LBs, part in CA	late-C18 through to mid-C19. After World War II the house became a hotel, then a school. Today a trust occupies the house (at risk) with the degraded Italianate
	CONDITION:	Generally unsatisfactory with major localised problems	garden, while other owners occupy the park, walled garden, pleasure grounds and woodlands. In 2015 Historic England funded a condition report for the Italianate Garde
	VULNERABILITY:	Medium	and a further grant for development work on the house
	TREND:	Stable	and garden was offered with work underway in 2017-19. The condition of the park is being tackled by a Natural
	NEW ENTRY ?:	No	England Stewardship Scheme.
	OWNER TYPE:	Mixed, multiple owners	
	LIST ENTRY NUMBER:	1000696	Contact: Jo McAllister 0117 975 0696

WILTSHIRE (UA)

SMA	8 2	K. C.	1
Aller .	de		
		hi	
	-		
		271	

SITE NAME:	Rudloe Manor, Box
DESIGNATION:	Listed Building grade II*
CONDITION:	Poor
OCCUPANCY:	Vacant/not in use
PRIORITY CATEGORY:	F (C)
OWNER TYPE:	Commercial company
LIST ENTRY NUMBER:	1022808

Late C17 manor house surrounded by ancillary buildings including a grade II listed barn. The house was part of a larger Ministry of Defence site which was vacated in 1998. The current owners have consent for a residential scheme with enabling development. Work has been undertaken to the exterior of the listed building to make it watertight but it remains vacant. The property has recently been sold and the new owner has begun works in a phased manner starting with the outbuildings.

Contact: Jacqueline Smith 0117 975 0667

#### PRIORITY CATEGORIES

© Historic England

#### Immediate risk of further rapid deterioration or loss of fabric; no А

- solution agreed. Immediate risk of further rapid deterioration or loss of fabric; В solution agreed but not yet implemented.
- C Slow decay; no solution agreed.
- Slow decay; solution agreed but F not yet implemented.

D

Е

Under repair or in fair to good repair, but no user identified; or under threat of vacancy with no obvious new user (applicable only to buildings capable of beneficial use).

# Repair scheme in progress and (where applicable) end use or user identified; or functionally redundant buildings with new use agreed but not yet implemented.

#### NOTE Last year's priority category is shown in brackets (otherwise, New Entry is noted).

- CA LB
- Conservation Area Listed Building Local Planning Authority National Park LPA
- NP RPG
- Registered Park and Garden Scheduled Monument SM
- UA Unitary Authority WHS World Heritage Site



Former coach house, stable and brewhouse to rear of SITE NAME: Buildings to the rear of the Lansdowne Arms Hotel. Buildings range from mid C17 to Lansdowne Arms Hotel, The Strand, Calne mid C19. Condition of roofs and coverings are continuing to degenerate leading to further internal decay. Urgent DESIGNATION: Listed Building grade II\*, CA Works Notices have previously been complied with; however, the condition of these buildings continues to CONDITION: Poor decline. Pre-application discussions and assessment work OCCUPANCY: on-going, with progress meetings having taken place in Vacant/not in use 2018. PRIORITY CATEGORY: C (C) OWNER TYPE: Private LIST ENTRY NUMBER: 1247495 Contact: Jacqueline Smith 0117 975 0667

© Wiltshire Council



SITE NAME: The Lansdowne Monument, Obelisk constructed in 1845 by Sir Charles Barry for the 3rd Marguess of Lansdowne in memory of Sir William Calne Without Petty, ancestor of the Petty-Fitzmaurice family. The DESIGNATION: Listed Building grade II\*, SM condition of this monumental local landmark is in decline due to the effect of weathering on the stonework. Planning CONDITION: Poor Permission and Listed Building Consent to maintain the OCCUPANCY: N/A temporary protection were granted in March 2020 on a temporary basis for five years. The National Trust are PRIORITY CATEGORY: A (A) developing proposals for the repair of the monument and have been in discussions with Historic England during 2022. OWNER TYPE: Charity (heritage) LIST ENTRY NUMBER: 1253569 Contact: Sarah Ball 0117 975 0666

Former hangars at Yatesbury

Listed Building grade II\*, CA

Former Law Courts and County

Police Station, Northgate

Listed Building grade II\*, CA

Street, Devizes

Vacant/not in use

Commercial company

Airfield, Cherhill

Vacant/not in use

Poor

E (E)

Private

1283146

Very bad

D (D)

1251744

Two aircraft hangars, built c1917 as part of a training

New application for redevelopment currently being

use of hangar as storage only.

conversion for use as a museum.

Contact: Jacqueline Smith 0117 975 0667

Contact: Jacqueline Smith 0117 975 0667

reviewed by Wiltshire Council but application proposes

Law courts and police station, 1835. Wind and weather

none have been implemented. Planning Permission and

Urgent works carried out in 2015. Purchase by Wiltshire

Historic Buildings Trust completed in 2018 and site is now in ownership of Assize Courts Trust. Emergency work is

largely complete. There are proposed plans to carry out

Listed Building Consent granted in 2012 for a new residential scheme was renewed 2015 and expired 2018.

tight. Interior has been gutted. Several schemes have been

granted consent, including residential and nightclub use, but

centre. Two hangars from the first years of military flying. One hangar has been repaired, though there is no current

end use. The other hangar has been demolished. Previous application for development of the site not implemented.

© Historic England



SITE NAME:

DESIGNATION:

CONDITION

OCCUPANCY:

OWNER TYPE:

SITE NAME:

DESIGNATION:

CONDITION:

OCCUPANCY:

OWNER TYPE:

PRIORITY CATEGORY:

LIST ENTRY NUMBER:


PRIORITY CATEGORY:

LIST ENTRY NUMBER:

© Historic England



© Historic England Archive



Impressive stable block of 1818, by Thomas Cundy, SITE NAME: Stable block to Tottenham located 150 metres NNW of Tottenham House. Following House, Great Bedwyn neglect, the structure suffered a collapse in 2019. A new Listed Building grade II\*, RPG owner has now restored the main structure of the building DESIGNATION: grade II\* and works to complete a schame approved underway. This scheme will see Tottenham House returned to a single CONDITION: Fair family dwelling and the Stable Block converted ancillary use. OCCUPANCY. Vacant/not in use PRIORITY CATEGORY: F (A) OWNER TYPE: Private LIST ENTRY NUMBER: 1365488 Contact: Jacqueline Smith 0117 975 0667

PRIORITY CATEGORIES

- Immediate risk of further rapid deterioration or loss of fabric; no
- solution agreed. Immediate risk of further rapid deterioration or loss of fabric; solution agreed but not yet implemented.
- Slow decay; no solution agreed. С
- Slow decay; solution agreed but F not yet implemented. Under repair or in fair to good

D


Е

repair, but no user identified; or under threat of vacancy with no obvious new user (applicable only to buildings capable of beneficial use)

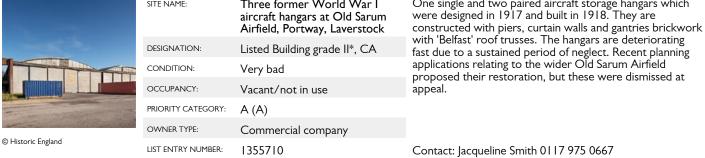
Repair scheme in progress and (where applicable) end use or user identified; or functionally redundant buildings with new use agreed but not yet implemented.

NOTE Last year's priority category is shown in brackets (otherwise. New Entry is noted).

- Conservation Area Listed Building
- LB I PA
- Local Planning Authority National Park NP
- Registered Park and Garden Scheduled Monument RPG
- SM ΪA
- Unitary Authority World Heritage Site WHS



Country house 1825 by Thomas Cundy, situated in park, SITE NAME: Tottenham House, Great developed from CI5 to CI7 and landscaped by Lancelot Bedwyn 'Capability' Brown in the 1760s. Previously used as a Listed Building grade I, RPG preparatory school (from the 1950s) now vacant. Planning DESIGNATION: grade II\* consent granted in early 2018 to return Tottenham House to a single family dwelling with some additional CONDITION: Fair development and the conversion of the Stable Block for OCCUPANCY: ancillary leisure use. The site is now under new ownership Vacant/not in use and good progress is being made on repairs and alterations PRIORITY CATEGORY: F (D) that will result in the buildings being removed from the Heritage at Risk Register. OWNER TYPE: Private LIST ENTRY NUMBER: 1183809 Contact: Jacqueline Smith 0117 975 0667 SITE NAME: Three former World War I One single and two paired aircraft storage hangars which were designed in 1917 and built in 1918. They are



© Historic England

SITE NAME: Early C15 former chapel in curtilage of a listed house. In Chapel at Knowle House, Little poor condition and needs some work and repair to roof Bedwyn and gable wall. DESIGNATION: Scheduled Monument CONDITION: Poor OCCUPANCY: Unknown PRIORITY CATEGORY: C (C) OWNER TYPE: Private LIST ENTRY NUMBER: 1004708 Contact: Sarah Ball 0117 975 0666

SITE NAME:	The Red House at Eastwell Manor, Eastwell Road, Potterne	Red brick garden building. Built c l 700. One of several buildings on this site that are presently disused and in a
DESIGNATION:	Listed Building grade II*	decaying condition. An Enforcement Notice has been served in respect of unauthorised alterations. An appeal
CONDITION:	Poor	was lodged by the owner but was rejected by the planning inspector. Access to the site is currently restricted.
OCCUPANCY:	r: N/A	inspector. Access to the site is currently resultced.
PRIORITY CATEGORY:	C (C)	
OWNER TYPE:	Private	
LIST ENTRY NUMBER:	1258775	Contact: Jacqueline Smith 0117 975 0667



SITE NAME:	Courtfield House, Polebarn Road, Trowbridge	Courtfield House is a clothier's house built c1754 with an earlier C17 building to rear. The house was used as a
DESIGNATION:	Listed Building grade II*, CA	preparatory school which closed in April 2012. Adjoining the house is a relatively unaltered wool store. The roof
CONDITION:	Poor	structure of the house is in poor condition with a collapsing valley gutter. The property is currently vacant and subject
OCCUPANCY:	Vacant/not in use	to vandalism. Purchased in April 2016 by a developer to
PRIORITY CATEGORY:	A (A)	convert the main house to residential units with new build residential in the grounds. Planning permission was granted
OWNER TYPE:	Private	May 2022 subject to a S106 Agreement which is being finalised.
LIST ENTRY NUMBER:	1021635	Contact: Simon Hickman 0117 975 0717

#### PRIORITY CATEGORIES

© Historic England

# Immediate risk of further rapid deterioration or loss of fabric; no

D

Е

- solution agreed. Immediate risk of further rapid В deterioration or loss of fabric; solution agreed but not yet implemented.
- С Slow decay; no solution agreed.
- Slow decay; solution agreed but F not yet implemented.

Under repair or in fair to good repair, but no user identified; or under threat of vacancy with no obvious new user (applicable only to buildings capable of beneficial use)

Repair scheme in progress and (where applicable) end use or user identified; or functionally redundant buildings with new use agreed but not yet implemented.

NOTE Last year's priority category is shown in brackets (otherwise, New Entry is noted).

- Conservation Area Listed Building
- LB I PA
- Local Planning Authority National Park NP
- RPG
- Registered Park and Garden Scheduled Monument SM
- ΪA Unitary Authority World Heritage Site WHS



	SITE NAME:	Chapel, immediately north of Pythouse, Pythouse Park, West Tisbury	Former private chapel to country house, c1827. Built by John Bennett of Pythouse for his wife nee Lucy Lambert of Boyton. The chapel is derelict and overgrown and the
という	DESIGNATION:	Listed Building grade II*	stonework has been vandalised. The building is now scaffolded. Some of the vegetation has been removed.
10.00	CONDITION:	Very bad	-
	OCCUPANCY:	Vacant/not in use	
	PRIORITY CATEGORY:	A (A)	
	OWNER TYPE:	Private	
	LIST ENTRY NUMBER:	3  62	Contact: Sarah Ball 0117 975 0666

© Salisbury District Council



SITE NAME: Phipps Mausoleum, Westbury Late C19 privately owned mausoleum, within a local authority municipal cemetery. The building is currently Cemetery, Bratton Road, disused and continues to deteriorate. It is the subject of Westbury on-going vandalism but has been secured against break-ins. DESIGNATION: Listed Building grade II\* CONDITION: Very bad OCCUPANCY: N/A PRIORITY CATEGORY: C (C) OWNER TYPE: Private © Historic England Archive LIST ENTRY NUMBER: Contact: Sarah Ball 0117 975 0666 1364424

/interslow Roche Old Court is as an example of an unusually high-
II* status late C17 farmhouse that is characteristic of the domestic architectural style of the period. It is the principal
building in the farmstead group that includes the C17 barn and C18 stables, that by the early C19 formed part of the
new Roche Court (Grade II*) estate of Francis Thomas
Egerton Esq. The house is in a deteriorated state but has recently been sold to a new owner who proposes
ers restoration and repair of the property, although no permissions have been granted as of June 2022.
Contact: Jacqueline Smith 0117 975 0667

© Historic England

	SITE NAME:	Church of St Peter, Calne Without	Parish church, probably C13, altered and extended 1859 and restored 1907 by CE Ponting. Rubble stone coped
	DESIGNATION:	Listed Place of Worship grade II*	chancel gable and gabled stone slate hung west bellcote. The church has structural movement and monitoring was
FT. 7	CONDITION:	Poor	carried out for over a year to inform a specification for
	PRIORITY CATEGORY:	B (B)repair. Advice on repairs was given by Historic England in Spring 2018 following which the congregation are	
PE	OWNER TYPE:	Religious organisation	progressing a repair project.
-	LIST ENTRY NUMBER:	1261936	Contact: Sarah Ball 0117 975 0666

© Historic England

State and	SITE NAME:	Zeals House, Zeals	Zeals House is a Grade I country house originally
	DESIGNATION:	Listed Building grade I	constructed in the late CI4 with phases of alterations dated to the CI7, CI8 and 1860s, the latter for William
	CONDITION:	Poor	Chafyn-Grove. The house is currently unoccupied and is falling into a state of disrepair that is exposing historic fabric
	OCCUPANCY:	Vacant/not in use	to conditions that will expedite its deterioration. It is
	PRIORITY CATEGORY:	C (C)	currently on the market but has not been sold.
	OWNER TYPE:	Private	
	LIST ENTRY NUMBER:	1318497	Contact: Jacqueline Smith 0117 975 0667

© Historic England

# PRIORITY CATEGORIES

Immediate risk of further rapid deterioration or loss of fabric; no А

- solution agreed. Immediate risk of further rapid deterioration or loss of fabric; В solution agreed but not yet implemented.
- C Slow decay; no solution agreed.

D

Е

Slow decay; solution agreed but F not yet implemented. Under repair or in fair to good repair, but no user identified; or under threat of vacancy with no obvious now user (applicable only obvious new user (applicable only to buildings capable of beneficial use).

Repair scheme in progress and (where applicable) end use or user identified; or functionally redundant buildings with new use agreed but not yet implemented.

NOTE Last year's priority category is shown in brackets (otherwise, New Entry is noted).

- CA LB
- LPA
- Conservation Area Listed Building Local Planning Authority National Park
- NP RPG
- Registered Park and Garden Scheduled Monument SM
- UA Unitary Authority WHS World Heritage Site

	SITE NAME:	Church of St Peter, Charlton	Parish church. C16 and 1857-8 by JL Pearson. Medieval
	DESIGNATION:	Listed Place of Worship grade II*, CA	work in ashlar limestone. C19 work in flint banded with limestone ashlar and brick. Tiled roof. North porch with tower over and north chapel, all C15-C16. Nave and
	CONDITION:	Poor	chancel in one, rebuilding original work. The plain clay tiles to the roof are failing and although regular patching and
	PRIORITY CATEGORY:	C (C)	repair is being undertaken, the roof will need renewing.
	OWNER TYPE:	Religious organisation	
	LIST ENTRY NUMBER:	1365532	Contact: Sarah Ball 0117 975 0666

© Historic England



	SITE NAME:	Church of St Nicholas, Baydon	Anglican parish church with fabric dating from C12, C13
	DESIGNATION:	Listed Place of Worship grade II*, CA	and C15 with C19 restorations in 1857, 1876 and 1892. Consists of nave, north aisle, chancel, north vestry and west tower. East window by GE Street dated 1857-58.
	CONDITION:	Poor	Severe vertical cracking in east and north walls of chancel. Emergency propping erected in February 2019 which
A.	PRIORITY CATEGORY:	A (A)	remains in place whilst a repair solution is found.
ł	OWNER TYPE:	Religious organisation	
Ň	LIST ENTRY NUMBER:	1034135	Contact: Sarah Ball 0117 975 0666

© Historic England

	SITE NAME:	Church of St Mary, Church Road, Kilmington	Church of England parish church. C15 tower, chancel rebuilt 1864, complete rebuilding 1869, tower restored
	DESIGNATION:	Listed Place of Worship grade II*	1903 by CE Ponting. Dressed limestone, rubblestone, tiled roof with ceramic ridge cresting and coped verges. West
	CONDITION:	Poor	tower and entrance, nave and north aisle, south transept, north vestry and chancel. Narrow three-stage tower of
OWNER	PRIORITY CATEGORY:	D (D)	Somerset type. Roofs and masonry in poor condition,
	OWNER TYPE:	Religious organisation	particularly tower. Unsuccessful in attempts to obtain National Lottery Heritage Fund grant. Repair of tower and
	LIST ENTRY NUMBER:	1318459	chancel roofs have been completed.
			Contact: Sarah Ball 0117 975 0666

© Marcus Chantrey, Benjamin Beauchamp Architects

SITE NAME: Church of St Peter, Swindon Parish church, c1200, c1300, C14 and C15, carefully restored 1890 (chancel) by CE Ponting and 1898 (nave and north aisle) by H Brakspear. Rubble stone with stone slate Road, Langley Burrell Without DESIGNATION: Listed Place of Worship grade I roofs and coped gables. Nave, north aisle, transeptal south tower with porch, chancel and south east chapel. Stone CONDITION: Poor tiles to nave roof in poor condition and rainwater goods PRIORITY CATEGORY: C (C) require overhauling. OWNER TYPE: Religious organisation LIST ENTRY NUMBER: Contact: Sarah Ball 0117 975 0666 1199423

© Historic England



SITE NAME:	Church of St Anne, Bowden Hill, Lacock	Church of England parish church 1856-7 by SB Gabriel of Bristol. Consists of nave, chancel and north porch in Early
DESIGNATION:	Listed Place of Worship grade II, CA	English style with Romanesque style north east tower. There has been past structural movement in the church but since Summer 2018 this has accelerated and large cracks
CONDITION:	Poor	have opened around the chancel arch. Emergency propping was erected externally in the south-east corner of the nave
PRIORITY CATEGORY:	B (A)	in October 2018. The propping was increased in March
OWNER TYPE:	Religious organisation	2020 following further structural movement and is still in place. A repair solution has been agreed and funding is
LIST ENTRY NUMBER:	1363962	being sought.
		Contact: Sarah Ball 0117 975 0666

© Marcus Chantrey, Benjamin Beauchamp Architects

D

Е

PRIORITY CATEGORIES

#### Immediate risk of further rapid deterioration or loss of fabric; no А

- solution agreed. Immediate risk of further rapid deterioration or loss of fabric; В solution agreed but not yet implemented.
- C Slow decay; no solution agreed.
- Slow decay; solution agreed but  $\ \ F$  not yet implemented.

Under repair or in fair to good repair, but no user identified; or under threat of vacancy with no obvious new user (applicable only to buildings capable of beneficial use).

Repair scheme in progress and (where applicable) end use or user identified; or functionally redundant buildings with new use agreed but not yet implemented.

NOTE Last year's priority category is shown in brackets (otherwise, New Entry is noted).

# ABBREVIATIONS

- CA
- LB LPA
- Conservation Area Listed Building Local Planning Authority National Park NP RPG
  - Registered Park and Garden Scheduled Monument
- SM
- UA WHS

Unitary Authority World Heritage Site

	SITE NAME:	All Saints Chapel, Swan Lane, Leigh	Church of England parish church. C14 and 1896 by CE Ponting. Squared limestone rubble, stone slate roof. Nave
	DESIGNATION:	Listed Place of Worship grade II*	rebuilt from old church and new chancel added. C14 porch entrance with wave moulding and hood. Sundial above.
	CONDITION:	Poor	Stone slate roof and rainwater goods are in poor cond Render to bell turret is failing.
	PRIORITY CATEGORY:	C (C)	Render to ben turret is failing.
	OWNER TYPE:	Religious organisation	
A State	LIST ENTRY NUMBER:	1356042	Contact: Sarah Ball 0117 975 0666

© Historic England

	SITE NAME:	Church of St Andrew, Church Lane, Melksham	Church of England parish church, 1876 by Charles Adye. Ashlar, decorative tiled roof with coped verges, cross finials
	DESIGNATION:	Listed Place of Worship grade II	and cresting. Nave and chancel with south door and north vestry. Early English style. The clay tiled roofs and rainwater
	CONDITION:	Poor	goods to the nave and chancel are in poor condition. In 2017, a scheme was drawn up to redevelop the modern
	PRIORITY CATEGORY:	C (C)	extension to provide community use as part of the church.
	OWNER TYPE:	Religious organisation	Funding sources for this will be explored.
	LIST ENTRY NUMBER:	1286098	Contact: Sarah Ball 0117 975 0666

© Historic England

	SITE NAME:	Abbey Church of St Mary and St Aldhelm, Market Cross, Malmesbury	Malmesbury Abbey (1160-1180) was a massive church with a C14 spire taller than Salisbury Catherdral's but which collapsed in 1479. After the Dissolution everything
	DESIGNATION:	Listed Place of Worship grade I, SM, CA	east of the crossing became ruinous, some of which survives. The current church has six bays of the nave with clerestories, north and south aisles, and a south porch with
	CONDITION:	Poor	exceptional Romanesque sculpture. Partial restoration by Goodridge, 1830 and Brakespear 1903. The nave and both
	PRIORITY CATEGORY:	C (New entry)	aisle roofs are leaking and in need of reroofing and repair of
a	OWNER TYPE:	Religious organisation	their timber roof structures. Some Romanesque stonework is vulnerable.
© Historic England	LIST ENTRY NUMBER:	1269316	Contact: Sarah Ball 0117 975 0666

SITE NAME:	Wermere pond, Alvediston		
DESIGNATION:	Scheduled Monument	LIST ENTRY NUMBER:	1004774
CONDITION:	Generally unsatisfactory with major localised problems	TREND:	Declining
PRINCIPAL VULNERABILITY:	Arable clipping	NEW ENTRY?:	No
OWNER TYPE:	Private	CONTACT:	Nick Croxson 07795 665645
SITE NAME:	A bell barrow and two bowl barrows east of The A cemetery, Amesbury	venue on Countes	ss Farm: part of a linear round barrow
DESIGNATION:	Scheduled Monument, WHS	LIST ENTRY NUMBER:	1010331
CONDITION:	Generally satisfactory but with significant localised problems	TREND:	Stable
PRINCIPAL VULNERABILITY:	Scrub/tree growth	NEW ENTRY?:	No
OWNER TYPE:	Private	CONTACT:	Nick Croxson 07795 665645
SITE NAME:	Bell barrow 550 metres east of New Barn, Earl's Fa	rm Down, Amesbu	ury
DESIGNATION:	Scheduled Monument	LIST ENTRY NUMBER:	1009872
CONDITION:	Generally unsatisfactory with major localised problems	TREND:	Declining
PRINCIPAL VULNERABILITY:	Arable ploughing	NEW ENTRY?:	No
OWNER TYPE:	Private	CONTACT:	Nick Croxson 07795 665645

#### PRIORITY CATEGORIES

Immediate risk of further rapid deterioration or loss of fabric; no А

B Immediate risk of further rapid deterioration or loss of fabric; solution agreed.
 C Slow decay; no solution agreed.

 D Slow decay; solution agreed but F not yet implemented.
 E Under repair or in fair to good repair, but no user lidentified; or under threat of vacancy with no obvious new user (applicable only to buildings capable of beneficial use) use).

Repair scheme in progress and (where applicable) end use or user identified; or functionally redundant buildings with new use agreed but not yet implemented.

NOTE Last year's priority category is shown in brackets (otherwise, New Entry is noted).

- CA Conservation Area LB Listed Building LPA Local Planning Authon NP National Park RPG Registered Park and 0 SM Scheduled Monumen UA Unitary Authority WHS World Heritage Site
  - Conservation Area Listed Building Local Planning Authority National Park Registered Park and Garden Scheduled Monument

SITE NAME:	Bowl barrow 50 metres south of A303, Amesbu	ry		
DESIGNATION:	Scheduled Monument, WHS	LIST ENTRY NUMBER:	1012131	
CONDITION:	Extensive significant problems	TREND:	Declining	
PRINCIPAL VULNERABILITY:	Arable ploughing	NEW ENTRY?:	No	
OWNER TYPE:	Private	CONTACT:	Nick Croxson 07795 665645	
SITE NAME:	Bowl barrow 70 metres south of A303, Amesbu	ry		
DESIGNATION:	Scheduled Monument, WHS	LIST ENTRY NUMBER:	1012130	
CONDITION:	Extensive significant problems	TREND:	Declining	
PRINCIPAL VULNERABILITY:	Arable ploughing	NEW ENTRY?:	No	
OWNER TYPE:	Private	CONTACT:	Nick Croxson 07795 665645	
SITE NAME:	Bowl barrow 100 metres north of the A303 on	Countess Farm, Ames	sbury	
DESIGNATION:	Scheduled Monument, WHS	LIST ENTRY NUMBER:	1009143	
CONDITION:	Generally unsatisfactory with major localised problems	TREND:	Declining	
PRINCIPAL VULNERABILITY:	Arable ploughing	NEW ENTRY ?:	Yes	
OWNER TYPE:	Private	CONTACT:	Nick Croxson 07795 665645	
SITE NAME:	Bowl barrow 150 metres north of the A303 on Countess Farm, Amesbury			
DESIGNATION:	Scheduled Monument, WHS	LIST ENTRY NUMBER:	1009151	
CONDITION:	Generally unsatisfactory with major localised problems	TREND:	Declining	
PRINCIPAL VULNERABILITY:	Arable ploughing	NEW ENTRY ?:	Yes	
OWNER TYPE:	Private	CONTACT:	Nick Croxson 07795 665645	
SITE NAME:	Bowl barrow 170 metres south east of Strangwa	ys on Countess Farm	, Amesbury	
DESIGNATION:	Scheduled Monument, WHS	LIST ENTRY NUMBER:	1009145	
CONDITION:	Generally unsatisfactory with major localised problems	TREND:	Declining	
PRINCIPAL VULNERABILITY:	Arable ploughing	NEW ENTRY?:	Yes	
OWNER TYPE:	Private	CONTACT:	Nick Croxson 07795 665645	
SITE NAME:	Bowl barrow 200 metres north of the A303 on	Countess Farm, Ames	sbury	
DESIGNATION:	Scheduled Monument, WHS	LIST ENTRY NUMBER:	1009144	
CONDITION:	Generally unsatisfactory with major localised problems	TREND:	Declining	
PRINCIPAL VULNERABILITY:	Arable ploughing	NEW ENTRY ?:	Yes	
	Private	CONTACT:	Nick Croxson 07795 665645	
OWNER TYPE:				
	Bowl barrow 250 metres north of the A303 on	Countess Farm, Ames	sbury	
SITE NAME:	Bowl barrow 250 metres north of the A303 on Scheduled Monument, WHS	Countess Farm, Ames	sbury 1014087	
SITE NAME: DESIGNATION:			•	
OWNER TYPE: SITE NAME: DESIGNATION: CONDITION: PRINCIPAL VULNERABILITY:	Scheduled Monument, WHS Generally unsatisfactory with major localised	LIST ENTRY NUMBER:	1014087	
SITE NAME: DESIGNATION: CONDITION:	Scheduled Monument, WHS Generally unsatisfactory with major localised problems	LIST ENTRY NUMBER: TREND:	1014087 Declining	

#### PRIORITY CATEGORIES

#### Immediate risk of further rapid deterioration or loss of fabric; no А

- B Immediate risk of further rapid deterioration or loss of fabric; solution agreed.
   C Slow decay; no solution agreed.

 D Slow decay; solution agreed but F not yet implemented.
 E Under repair or in fair to good repair, but no user identified; or under threat of vacancy with no obvious new user (applicable only to buildings capable of beneficial use) use).

Repair scheme in progress and (where applicable) end use or user identified; or functionally redundant buildings with new use agreed but not yet implemented.

NOTE Last year's priority category is shown in brackets (otherwise, New Entry is noted).

- CA Conservation Area LB Listed Building LPA Local Planning Authon NP National Park RPG Registered Park and 0 SM Scheduled Monumen UA Unitary Authority WHS World Heritage Site

- Conservation Area Listed Building Local Planning Authority National Park Registered Park and Garden Scheduled Monument

SITE NAME:	Bowl barrow 260 metres north of the A303 on	Countess Farm, Ames	sbury
DESIGNATION:	Scheduled Monument, WHS	LIST ENTRY NUMBER:	1009139
CONDITION:	Generally unsatisfactory with major localised problems	TREND:	Declining
PRINCIPAL VULNERABILITY:	Arable ploughing	NEW ENTRY?:	Yes
OWNER TYPE:	Private	CONTACT:	Nick Croxson 07795 665645
SITE NAME:	Bowl barrow 400 metres north of the A303 on Countess Farm, Amesbury		
DESIGNATION:	Scheduled Monument, WHS	LIST ENTRY NUMBER:	1009138
CONDITION:	Generally unsatisfactory with major localised problems	TREND:	Declining
PRINCIPAL VULNERABILITY:	Arable ploughing	NEW ENTRY?:	Yes
OWNER TYPE:	Private	CONTACT:	Nick Croxson 07795 665645
SITE NAME:	Bowl barrow 450 metres north of the A303, on	Countess Farm, Ame	sbury
DESIGNATION:	Scheduled Monument, WHS	LIST ENTRY NUMBER:	1009137
CONDITION:	Optimal/generally satisfactory	TREND:	Stable
PRINCIPAL VULNERABILITY:	Arable ploughing	NEW ENTRY ?:	Yes
OWNER TYPE:	Private	CONTACT:	Nick Croxson 07795 665645
SITE NAME:	Bowl barrow 500 metres north of the A303 on Countess Farm, Amesbury		
DESIGNATION:	Scheduled Monument, WHS	LIST ENTRY NUMBER:	1009150
CONDITION:	Generally unsatisfactory with major localised problems	TREND:	Declining
PRINCIPAL VULNERABILITY:	Arable ploughing	NEW ENTRY?:	Yes
OWNER TYPE:	Private	CONTACT:	Nick Croxson 07795 665645
SITE NAME:	Bowl barrow forming part of Normanton Down round barrow cemetery, Amesbury		
DESIGNATION:	Scheduled Monument, WHS	LIST ENTRY NUMBER:	1010330
CONDITION:	Generally unsatisfactory with major localised problems	TREND:	Declining
PRINCIPAL VULNERABILITY:	Arable clipping	NEW ENTRY ?:	No
OWNER TYPE:	Charity (heritage)	CONTACT:	Nick Croxson 07795 665645
SITE NAME:	Henge monument 400 metres south of Stonehe	nge Cottages, Amesbu	ıry
DESIGNATION:	Scheduled Monument, WHS	LIST ENTRY NUMBER:	1012376
CONDITION:	Generally unsatisfactory with major localised problems	TREND:	Declining
PRINCIPAL VULNERABILITY:	Arable ploughing	NEW ENTRY?:	No
OWNER TYPE:	Charity (heritage)	CONTACT:	Nick Croxson 07795 665645
SITE NAME:	Linear boundary earthwork on Amesbury Dowr	west of Stock Botton	n, Amesbury
DESIGNATION:	Scheduled Monument	LIST ENTRY NUMBER:	1015218
CONDITION:	Generally unsatisfactory with major localised problems	TREND:	Unknown
PRINCIPAL VULNERABILITY:	Arable ploughing	NEW ENTRY?:	No
OWNER TYPE:	Private	CONTACT:	Nick Croxson 07795 665645

#### PRIORITY CATEGORIES

#### Immediate risk of further rapid deterioration or loss of fabric; no А

- B Immediate risk of further rapid deterioration or loss of fabric; solution agreed.
   C Slow decay; no solution agreed.

 D Slow decay; solution agreed but F not yet implemented.
 E Under repair or in fair to good repair, but no user identified; or under threat of vacancy with no obvious new user (applicable only to buildings capable of beneficial use) use).

Repair scheme in progress and (where applicable) end use or user identified; or functionally redundant buildings with new use agreed but not yet implemented.

NOTE Last year's priority category is shown in brackets (otherwise, New Entry is noted).

- CA Conservation Area LB Listed Building LPA Local Planning Authon NP National Park RPG Registered Park and 0 SM Scheduled Monumen UA Unitary Authority WHS World Heritage Site Conservation Area Listed Building Local Planning Authority National Park Registered Park and Garden Scheduled Monument

SITE NAME:	Lynchets at Southmill Hill, Amesbury		
DESIGNATION:	Scheduled Monument	LIST ENTRY NUMBER:	1015220
CONDITION:	Generally unsatisfactory with major localised problems	TREND:	Declining
PRINCIPAL VULNERABILITY:	Scrub/tree growth	NEW ENTRY?:	No
OWNER TYPE:	Private	CONTACT:	Nick Croxson 07795 665645
SITE NAME:	Part of Stonehenge Avenue and two adjacent round	barrows, Amesbu	ıry
DESIGNATION:	Scheduled Monument, LB grade II, part in CA, WHS	LIST ENTRY NUMBER:	1010140
CONDITION:	Generally unsatisfactory with major localised problems	TREND:	Declining
PRINCIPAL VULNERABILITY:	Arable ploughing	NEW ENTRY?:	No
OWNER TYPE:	Mixed, multiple owners	CONTACT:	Nick Croxson 07795 665645
SITE NAME:	Three bell barrows 300 metres north east of New	Barn, Earl's Farm D	Down, Amesbury
DESIGNATION:	Scheduled Monument	LIST ENTRY NUMBER:	1009572
CONDITION:	Generally unsatisfactory with major localised problems	TREND:	Declining
PRINCIPAL VULNERABILITY:	Arable clipping	NEW ENTRY?:	No
OWNER TYPE:	Educational (state sector)	CONTACT:	Nick Croxson 07795 665645
SITE NAME:	Three bowl barrows 220 metres west of Vespasian'	s Camp, Amesbur	y
DESIGNATION:	Scheduled Monument, WHS	LIST ENTRY NUMBER:	1012132
CONDITION:	Extensive significant problems	TREND:	Declining
PRINCIPAL VULNERABILITY:	Arable ploughing	NEW ENTRY?:	No
OWNER TYPE:	Private	CONTACT:	Nick Croxson 07795 665645
ITE NAME:	Linear boundary earthwork 250 metres west of Sto	ckport, Amesbury	/ Idmiston
DESIGNATION:	Scheduled Monument	LIST ENTRY NUMBER:	1015689
CONDITION:	Extensive significant problems	TREND:	Unknown
PRINCIPAL VULNERABILITY:	Arable ploughing	NEW ENTRY?:	No
OWNER TYPE:	Private	CONTACT:	Nick Croxson 07795 665645
SITE NAME:	Beckhampton round barrow cemetery 150 metres	north east of the "	Waggon and Horses', Avebury
DESIGNATION:	Scheduled Monument, WHS	LIST ENTRY NUMBER:	1008221
CONDITION:	Generally satisfactory but with significant localised problems	TREND:	Declining
PRINCIPAL VULNERABILITY:	Animal burrowing - extensive	NEW ENTRY?:	No
OWNER TYPE:	Mixed, multiple owners	CONTACT:	Nick Croxson 07795 665645
SITE NAME:	Earthwork enclosure 950 metres SSE of Manor Farr	n, Avebury	
DESIGNATION:	Scheduled Monument, WHS	LIST ENTRY NUMBER:	1014031
CONDITION:	Extensive significant problems	TREND:	Declining
PRINCIPAL VULNERABILITY:	Arable ploughing	NEW ENTRY?:	No
	Charity (heritage)	CONTACT:	Nick Croxson 07795 665645
OWNER TYPE:	Chanty (heritage)		

#### PRIORITY CATEGORIES

#### Immediate risk of further rapid deterioration or loss of fabric; no А

- Immediate risk of further rapid deterioration or loss of fabric; solution agreed but not yet В
- implemented. C Slow decay; no solution agreed.

 D Slow decay; solution agreed but F not yet implemented.
 E Under repair or in fair to good repair, but no user identified; or under threat of vacancy with no obvious new user (applicable only to buildings capable of beneficial use) use).

Repair scheme in progress and (where applicable) end use or user identified; or functionally redundant buildings with new use agreed but not yet implemented.

NOTE Last year's priority category is shown in brackets (otherwise, New Entry is noted).

- CA Conservation Area LB Listed Building LPA Local Planning Authon NP National Park RPG Registered Park and 0 SM Scheduled Monumen UA Unitary Authority WHS World Heritage Site Conservation Area Listed Building Local Planning Authority National Park Registered Park and Garden Scheduled Monument

SITE NAME:	Pair of round barrows 200 metres SSE of Windmil Avebury	I Hill: part of the ₩	/indmill Hill round barrow cemetery.
DESIGNATION:	Scheduled Monument, WHS	LIST ENTRY NUMBER:	1008447
CONDITION:	Generally satisfactory but with significant localised problems	TREND:	Declining
PRINCIPAL VULNERABILITY:	Animal burrowing - Badger - moderate	NEW ENTRY?:	No
OWNER TYPE:	Private	CONTACT:	Nick Croxson 07795 665645
SITE NAME:	Pair of round barrows 400 metres west of the Ridg on Avebury Down, Avebury	geway, forming par	t of a round barrow cemetery situate
DESIGNATION:	Scheduled Monument, WHS	LIST ENTRY NUMBER:	1008075
CONDITION:	Extensive significant problems	TREND:	Declining
PRINCIPAL VULNERABILITY:	Animal burrowing - extensive	NEW ENTRY?:	No
OWNER TYPE:	Charity (heritage)	CONTACT:	Nick Croxson 07795 665645
SITE NAME:	Pair of round barrows forming part of the Bronze . West Kennett Farm, Avebury	Age round barrow	cemetery 400 metres north east of
DESIGNATION:	Scheduled Monument, WHS	LIST ENTRY NUMBER:	1008101
CONDITION:	Extensive significant problems	TREND:	Declining
PRINCIPAL VULNERABILITY:	Arable ploughing	NEW ENTRY?:	No
OWNER TYPE:	Charity (heritage)	CONTACT:	Nick Croxson 07795 665645
SITE NAME:	Remains of 'Falkner's Circle', a Neolithic stone circle 180 metres east of the West Kennet Avenue, Avebu		
DESIGNATION:	Scheduled Monument, WHS	LIST ENTRY NUMBER:	1008109
CONDITION:	Extensive significant problems	TREND:	Declining
PRINCIPAL VULNERABILITY:	Arable ploughing	NEW ENTRY?:	No
OWNER TYPE:	Charity (heritage)	CONTACT:	Nick Croxson 07795 665645
SITE NAME:	Round barrow cemetery 400 metres south of Ave	bury henge monum	ent on Waden Hill, Avebury
DESIGNATION:	Scheduled Monument, WHS	LIST ENTRY NUMBER:	1008216
CONDITION:	Generally unsatisfactory with major localised problems	TREND:	Declining
PRINCIPAL VULNERABILITY:	Arable ploughing	NEW ENTRY ?:	No
OWNER TYPE:	Charity (heritage)	CONTACT:	Nick Croxson 07795 665645
SITE NAME:	Ten barrows forming part of Fox Covert round ba	rrow cemetery, W	'est Down, Avebury
DESIGNATION:	Scheduled Monument, WHS	LIST ENTRY NUMBER:	1008293
CONDITION:	Generally unsatisfactory with major localised problems	TREND:	Declining
PRINCIPAL VULNERABILITY:	Animal burrowing - extensive	NEW ENTRY?:	No
OWNER TYPE:	Local authority	CONTACT:	Nick Croxson 07795 665645
SITE NAME:	West Kennet Avenue and an earthwork bank east	of West Kennett F	arm, Avebury
DESIGNATION:	Scheduled Monument, LB grade II, 2 CAs, WHS	LIST ENTRY NUMBER:	1015547
CONDITION:	Generally satisfactory but with significant localised problems	TREND:	Declining
PRINCIPAL VULNERABILITY:	Vehicle damage/erosion - extensive	NEW ENTRY?:	No
OWNER TYPE:	Mixed, multiple owners	CONTACT:	Nick Croxson 07795 665645

#### PRIORITY CATEGORIES

#### Immediate risk of further rapid deterioration or loss of fabric; no А

- B Immediate risk of further rapid deterioration or loss of fabric; solution agreed.
   C Slow decay; no solution agreed.

 D Slow decay; solution agreed but F not yet implemented.
 E Under repair or in fair to good repair, but no user identified; or under threat of vacancy with no obvious new user (applicable only to buildings capable of beneficial use) use).

Repair scheme in progress and (where applicable) end use or user identified; or functionally redundant buildings with new use agreed but not yet implemented.

NOTE Last year's priority category is shown in brackets (otherwise, New Entry is noted).

- CA Conservation Area LB Listed Building LPA Local Planning Authon NP National Park RPG Registered Park and 0 SM Scheduled Monumen UA Unitary Authority WHS World Heritage Site
  - Conservation Area Listed Building Local Planning Authority National Park Registered Park and Garden Scheduled Monument

SITE NAME:	A henge, four Bronze Age barrows and part of a // / Bishops Cannings	Roman road 500 me	tres south west of Fox Covert, Ave
DESIGNATION:	Scheduled Monument	LIST ENTRY NUMBER:	1007491
CONDITION:	Extensive significant problems	TREND:	Unknown
PRINCIPAL VULNERABILITY:	Arable ploughing	NEW ENTRY?:	No
OWNER TYPE:	Mixed, multiple owners	CONTACT:	Nick Croxson 07795 665645
SITE NAME:	West Kennett Farm palisaded enclosures, Avebur	y / East Kennett	
DESIGNATION:	Scheduled Monument, 2 LBs, part in CA, WHS	LIST ENTRY NUMBER:	1015157
CONDITION:	Extensive significant problems	TREND:	Declining
PRINCIPAL VULNERABILITY:	Arable ploughing	NEW ENTRY?:	No
OWNER TYPE:	Mixed, multiple owners	CONTACT:	Nick Croxson 07795 665645
SITE NAME:	Grovely Ditch, Barford St. Martin / Burcombe Wi	thout / Great Wishi	ford / Wilton
DESIGNATION:	Scheduled Monument	LIST ENTRY NUMBER:	1005584
CONDITION:	Generally unsatisfactory with major localised problems	TREND:	Unknown
PRINCIPAL VULNERABILITY:	Arable ploughing	NEW ENTRY?:	No
OWNER TYPE:	Charity (heritage)	CONTACT:	Nick Croxson 07795 665645
ITE NAME:	Bowl barrow 300 metres east of Furze Knoll, Bish	nops Cannings	
DESIGNATION:	Scheduled Monument	LIST ENTRY NUMBER:	1013068
CONDITION:	Extensive significant problems	TREND:	Unknown
PRINCIPAL VULNERABILITY:	Arable ploughing	NEW ENTRY?:	No
OWNER TYPE:	Crown	CONTACT:	Nick Croxson 07795 665645
SITE NAME:	Bowl barrow 550 metres north east of Baltic Farr	n, Bishops Cannings	
DESIGNATION:	Scheduled Monument	LIST ENTRY NUMBER:	1012629
CONDITION:	Extensive significant problems	TREND:	Unknown
PRINCIPAL VULNERABILITY:	Arable ploughing	NEW ENTRY?:	No
OWNER TYPE:	Crown	CONTACT:	Nick Croxson 07795 665645
SITE NAME:	Bowl barrow 950 metres SSW of Beckhampton P Horton Down, Bishops Cannings	lantation, forming pa	art of a round barrow cemetery on
DESIGNATION:	Scheduled Monument	LIST ENTRY NUMBER:	1012983
CONDITION:	Extensive significant problems	TREND:	Unknown
PRINCIPAL VULNERABILITY:	Arable ploughing	NEW ENTRY?:	No
OWNER TYPE:	Crown	CONTACT:	Nick Croxson 07795 665645
SITE NAME:	Bowl barrow situated 500 metres SSW of Shephe	erds' Shore, Bishops	Cannings
DESIGNATION:	Scheduled Monument, RB	LIST ENTRY NUMBER:	1013756
CONDITION:	Extensive significant problems	TREND:	Unknown
PRINCIPAL VULNERABILITY:	Arable ploughing	NEW ENTRY?:	No
OWNER TYPE:	Crown	CONTACT:	Nick Croxson 07795 665645

# PRIORITY CATEGORIES

#### Immediate risk of further rapid deterioration or loss of fabric; no А

- Immediate risk of further rapid deterioration or loss of fabric; solution agreed but not yet В implemented. C Slow decay; no solution agreed.

 D Slow decay; solution agreed but F not yet implemented.
 E Under repair or in fair to good repair, but no user lidentified; or under threat of vacancy with no obvious new user (applicable only to buildings capable of beneficial use) use).

Repair scheme in progress and (where applicable) end use or user identified; or functionally redundant buildings with new use agreed but not yet implemented.

NOTE Last year's priority category is shown in brackets (otherwise, New Entry is noted).

- CA Conservation Area LB Listed Building LPA Local Planning Authon NP National Park RPG Registered Park and 0 SM Scheduled Monumen UA Unitary Authority WHS World Heritage Site Conservation Area Listed Building Local Planning Authority National Park Registered Park and Garden Scheduled Monument

SITE NAME:	Eleven round barrows 1000 metres north of Baltic enclosed Iron Age farmstead on North Down, Bisl	Farm forming part	of a barrow cemetery, and a probab
DESIGNATION:	Scheduled Monument	LIST ENTRY NUMBER:	1013773
CONDITION:	Generally satisfactory but with significant localised problems	TREND:	Declining
PRINCIPAL VULNERABILITY:	Animal burrowing - extensive	NEW ENTRY ?:	No
OWNER TYPE:	Crown	CONTACT:	Nick Croxson 07795 665645
SITE NAME:	Enclosed Iron Age farmstead 450 metres south of	Down Barn on Bisł	nop's Cannings Down, Bishops Cannii
DESIGNATION:	Scheduled Monument	LIST ENTRY NUMBER:	1013230
CONDITION:	Extensive significant problems	TREND:	Unknown
PRINCIPAL VULNERABILITY:	Arable ploughing	NEW ENTRY?:	No
OWNER TYPE:	Crown	CONTACT:	Nick Croxson 07795 665645
GITE NAME:	Five round barrows 1040 metres NNE of Baltic Fa Bishops Cannings	rm forming part of	a barrow cemetery on North Down,
DESIGNATION:	Scheduled Monument	LIST ENTRY NUMBER:	1014737
CONDITION:	Generally satisfactory but with significant localised problems	TREND:	Declining
PRINCIPAL VULNERABILITY:	Animal burrowing - extensive	NEW ENTRY?:	No
OWNER TYPE:	Crown	CONTACT:	Nick Croxson 07795 665645
SITE NAME:	Four bowl barrows forming part of a cemetery 270 Cannings	0 metres east of lor	ng barrow on Roughridge Hill, Bishop
DESIGNATION:	Scheduled Monument	LIST ENTRY NUMBER:	1014027
CONDITION:	Extensive significant problems	TREND:	Unknown
PRINCIPAL VULNERABILITY:	Arable ploughing	NEW ENTRY ?:	No
OWNER TYPE:	Crown	CONTACT:	Nick Croxson 07795 665645
SITE NAME:	Group of three bowl barrows 250 metres north east of Shepherds' Shore, Bishops Cannings		
DESIGNATION:	Scheduled Monument	LIST ENTRY NUMBER:	1013232
CONDITION:	Extensive significant problems	TREND:	Unknown
PRINCIPAL VULNERABILITY:	Arable ploughing	NEW ENTRY?:	No
OWNER TYPE:	Crown	CONTACT:	Nick Croxson 07795 665645
SITE NAME:	Bowl barrow: one of a group of round barrows so	uth of Bulford, Bulf	ord
DESIGNATION:	Scheduled Monument	LIST ENTRY NUMBER:	1009545
CONDITION:	Extensive significant problems	TREND:	Declining
PRINCIPAL VULNERABILITY:	Arable ploughing	NEW ENTRY?:	No
OWNER TYPE:	Government or agency	CONTACT:	Nick Croxson 07795 665645
ITE NAME:	Kitchen Barrow: a long barrow on Kitchen Barrow	/ Hill, Bishops Canr	nings
DESIGNATION:	Scheduled Monument	LIST ENTRY NUMBER:	1012519
CONDITION:	Generally unsatisfactory with major localised problems	TREND:	Declining
PRINCIPAL VULNERABILITY:	Animal burrowing - extensive	NEW ENTRY?:	No
OWNER TYPE:	Crown	CONTACT:	Nick Croxson 07795 665645
OWNER TYPE:	Crown	CONTACT:	Nick Croxson 07795 665645

#### PRIORITY CATEGORIES

#### Immediate risk of further rapid deterioration or loss of fabric; no А

- Immediate risk of further rapid deterioration or loss of fabric; solution agreed but not yet В
- implemented. C Slow decay; no solution agreed.

 D Slow decay; solution agreed but F not yet implemented.
 E Under repair or in fair to good repair, but no user lidentified; or under threat of vacancy with no obvious new user (applicable only to buildings capable of beneficial use) use).

Repair scheme in progress and (where applicable) end use or user identified; or functionally redundant buildings with new use agreed but not yet implemented.

NOTE Last year's priority category is shown in brackets (otherwise, New Entry is noted).

- CA Conservation Area LB Listed Building LPA Local Planning Authon NP National Park RPG Registered Park and 0 SM Scheduled Monumen UA Unitary Authority WHS World Heritage Site Conservation Area Listed Building Local Planning Authority National Park Registered Park and Garden Scheduled Monument

ITE NAME:	Bowl barrow: one of a group of round barrows south of Bulford, Bulford		
DESIGNATION:	Scheduled Monument	LIST ENTRY NUMBER:	1009564
CONDITION:	Generally unsatisfactory with major localised problems	TREND:	Declining
RINCIPAL VULNERABILITY:	Arable ploughing	NEW ENTRY?:	No
OWNER TYPE:	Government or agency	CONTACT:	Nick Croxson 07795 665645
ITE NAME:	Long barrow 650 metres WSW of Shepherds' Shore, Bishops Cannings		
DESIGNATION:	Scheduled Monument, RB	LIST ENTRY NUMBER:	1014030
CONDITION:	Extensive significant problems	TREND:	Unknown
RINCIPAL VULNERABILITY:	Arable ploughing	NEW ENTRY?:	No
OWNER TYPE:	Crown	CONTACT:	Nick Croxson 07795 665645
ITE NAME:	Bowl barrow: one of a group of round barrows so	uth of Bulford, Bulfo	ord
DESIGNATION:	Scheduled Monument	LIST ENTRY NUMBER:	1009602
CONDITION:	Extensive significant problems	TREND:	Declining
RINCIPAL VULNERABILITY:	Arable ploughing	NEW ENTRY?:	No
OWNER TYPE:	Government or agency	CONTACT:	Nick Croxson 07795 665645
ITE NAME:	Long barrow on Easton Down, Bishops Cannings		
DESIGNATION:	Scheduled Monument	LIST ENTRY NUMBER:	1013366
CONDITION:	Generally satisfactory but with significant localised problems	TREND:	Declining
RINCIPAL VULNERABILITY:	Animal burrowing - extensive	NEW ENTRY?:	No
OWNER TYPE:	Crown	CONTACT:	Nick Croxson 07795 665645
ITE NAME:	Bowl barrow: one of a group of round barrows so	uth of Bulford, Bulfo	ord
DESIGNATION:	Scheduled Monument	LIST ENTRY NUMBER:	1009604
CONDITION:	Extensive significant problems	TREND:	Declining
RINCIPAL VULNERABILITY:	Arable ploughing	NEW ENTRY?:	No
OWNER TYPE:	Government or agency	CONTACT:	Nick Croxson 07795 665645
ITE NAME:	Saucer barrow 600 metres west of Beckhampton E	Buildings, Bishops C	annings
DESIGNATION:	Scheduled Monument	LIST ENTRY NUMBER:	1012193
CONDITION:	Extensive significant problems	TREND:	Unknown
RINCIPAL VULNERABILITY:	Arable ploughing	NEW ENTRY?:	No
OWNER TYPE:	Crown	CONTACT:	Nick Croxson 07795 665645
ITE NAME:	Bowl barrow: one of a group of round barrows so	uth of Bulford, Bulfo	ord
DESIGNATION:	Scheduled Monument	LIST ENTRY NUMBER:	1009605
CONDITION:	Generally unsatisfactory with major localised problems	TREND:	Declining
RINCIPAL VULNERABILITY:	Arable ploughing	NEW ENTRY?:	No
OWNER TYPE:	Government or agency	CONTACT:	Nick Croxson 07795 665645

#### PRIORITY CATEGORIES

#### Immediate risk of further rapid deterioration or loss of fabric; no А

- B Immediate risk of further rapid deterioration or loss of fabric; solution agreed.
   C Slow decay; no solution agreed.

use).

D Slow decay; solution agreed but F not yet implemented.
 E Under repair or in fair to good repair, but no user identified; or under threat of vacancy with no obvious new user (applicable only to buildings capable of beneficial use)

Repair scheme in progress and (where applicable) end use or user identified; or functionally redundant buildings with new use agreed but not yet implemented.

NOTE Last year's priority category is shown in brackets (otherwise, New Entry is noted).

- CA Conservation Area LB Listed Building LPA Local Planning Authon NP National Park RPG Registered Park and 0 SM Scheduled Monumen UA Unitary Authority WHS World Heritage Site Conservation Area Listed Building Local Planning Authority National Park Registered Park and Garden Scheduled Monument

SITE NAME:	Two saucer barrows and a pair of bowl barrows of a round barrow cemetery on Horton Down,		Beckhampton Plantation, forming pa	
DESIGNATION:	Scheduled Monument	LIST ENTRY NUMBER:	1012982	
CONDITION:	Extensive significant problems	TREND:	Unknown	
PRINCIPAL VULNERABILITY:	Arable clipping	NEW ENTRY?:	No	
OWNER TYPE:	Crown	CONTACT:	Nick Croxson 07795 665645	
SITE NAME:	Bowl barrow 85 metres north of Bishopstrow H	ouse, Bishopstrow		
DESIGNATION:	Scheduled Monument, CA	LIST ENTRY NUMBER:	1019507	
CONDITION:	Generally unsatisfactory with major localised problems	TREND:	Declining	
PRINCIPAL VULNERABILITY:	Animal burrowing - extensive	NEW ENTRY ?:	No	
OWNER TYPE:	Mixed, multiple owners	CONTACT:	Nick Croxson 07795 665645	
SITE NAME:	Long barrow 240 metres south west of Green B	arrow Farm, Castle (	Combe	
DESIGNATION:	Scheduled Monument	LIST ENTRY NUMBER:	1018419	
CONDITION:	Extensive significant problems	TREND:	Declining	
PRINCIPAL VULNERABILITY:	Arable ploughing	NEW ENTRY ?:	No	
OWNER TYPE:	Private	CONTACT:	Nick Croxson 07795 665645	
ITE NAME:	Motte and double ringwork east of Bishopstrow Farm, Bishopstrow			
DESIGNATION:	Scheduled Monument	LIST ENTRY NUMBER:	1009891	
CONDITION:	Extensive significant problems	TREND:	Declining	
PRINCIPAL VULNERABILITY:	Arable ploughing	NEW ENTRY?:	No	
OWNER TYPE:	Government or agency	CONTACT:	Nick Croxson 07795 665645	
SITE NAME:	Bowl barrow 350 metres north east of White H	orse Plantation, Cher	hill	
DESIGNATION:	Scheduled Monument	LIST ENTRY NUMBER:	1010134	
CONDITION:	Generally unsatisfactory with major localised problems	TREND:	Declining	
PRINCIPAL VULNERABILITY:	Arable clipping	NEW ENTRY ?:	No	
OWNER TYPE:	Private	CONTACT:	Nick Croxson 07795 665645	
ITE NAME:	Corton long barrow, Boyton			
DESIGNATION:	Scheduled Monument	LIST ENTRY NUMBER:	1010518	
CONDITION:	Generally unsatisfactory with major localised problems	TREND:	Declining	
PRINCIPAL VULNERABILITY:	Scrub/tree growth	NEW ENTRY ?:	No	
OWNER TYPE:	Commercial company	CONTACT:	Nick Croxson 07795 665645	
SITE NAME:	Bowl barrow 700 metres south east of Field Bar	n, Chicklade		
DESIGNATION:	Scheduled Monument	LIST ENTRY NUMBER:	1015937	
CONDITION:	Extensive significant problems	TREND:	Declining	
PRINCIPAL VULNERABILITY:	Arable ploughing	NEW ENTRY ?:	No	
OWNER TYPE:	Commercial company	CONTACT:	Nick Croxson 07795 665645	

#### PRIORITY CATEGORIES

#### Immediate risk of further rapid deterioration or loss of fabric; no А

- Immediate risk of further rapid deterioration or loss of fabric; solution agreed but not yet В
- implemented. C Slow decay; no solution agreed.

 D Slow decay; solution agreed but F not yet implemented.
 E Under repair or in fair to good repair, but no user identified; or under threat of vacancy with no obvious new user (applicable only to buildings capable of beneficial use) use).

Repair scheme in progress and (where applicable) end use or user identified; or functionally redundant buildings with new use agreed but not yet implemented.

NOTE Last year's priority category is shown in brackets (otherwise, New Entry is noted).

- CA Conservation Area LB Listed Building LPA Local Planning Authon NP National Park RPG Registered Park and 0 SM Scheduled Monumen UA Unitary Authority WHS World Heritage Site
  - Conservation Area Listed Building Local Planning Authority National Park Registered Park and Garden Scheduled Monument

SITE NAME:	Long barrow on Cold Kitchen Hill, Brixton Deveri	I	
DESIGNATION:	Scheduled Monument	LIST ENTRY NUMBER:	1010416
CONDITION:	Generally satisfactory but with significant localised problems	TREND:	Declining
PRINCIPAL VULNERABILITY:	Animal burrowing - moderate	NEW ENTRY ?:	No
OWNER TYPE:	Private	CONTACT:	Nick Croxson 07795 665645
SITE NAME:	Long barrow on Pertwood Down, 1400 metres no	rth west of Lower	Pertwood, Brixton Deverill
DESIGNATION:	Scheduled Monument	LIST ENTRY NUMBER:	1010463
CONDITION:	Generally satisfactory but with significant localised problems	TREND:	Declining
PRINCIPAL VULNERABILITY:	Animal burrowing - extensive	NEW ENTRY?:	No
OWNER TYPE:	Private	CONTACT:	Nick Croxson 07795 665645
SITE NAME:	Three bowl barrows in Colerne Park, 450 metres	north of Keeper's (	Cottage, Colerne
DESIGNATION:	Scheduled Monument	LIST ENTRY NUMBER:	1010758
CONDITION:	Generally unsatisfactory with major localised problems	TREND:	Unknown
PRINCIPAL VULNERABILITY:	Arable clipping	NEW ENTRY?:	No
OWNER TYPE:	Private	CONTACT:	Nick Croxson 07795 665645
SITE NAME:	Knowle Hill round barrow, Broad Chalke		
DESIGNATION:	Scheduled Monument	LIST ENTRY NUMBER:	1003033
CONDITION:	Extensive significant problems	TREND:	Declining
PRINCIPAL VULNERABILITY:	Arable ploughing	NEW ENTRY?:	No
OWNER TYPE:	Private	CONTACT:	Nick Croxson 07795 665645
SITE NAME:	Round barrow 860 yards (786 metres) south east o	of Knighton Hill Bu	ildings, Broad Chalke
DESIGNATION:	Scheduled Monument	LIST ENTRY NUMBER:	1004771
CONDITION:	Generally unsatisfactory with major localised problems	TREND:	Declining
PRINCIPAL VULNERABILITY:	Arable clipping	NEW ENTRY?:	No
OWNER TYPE:	Private	CONTACT:	Nick Croxson 07795 665645
SITE NAME:	Knighton Roman road (stretching from Reddish Go	ore to reservoir), B	road Chalke / Bishopstone
DESIGNATION:	Scheduled Monument	LIST ENTRY NUMBER:	1003728
CONDITION:	Generally unsatisfactory with major localised problems	TREND:	Declining
PRINCIPAL VULNERABILITY:	Arable ploughing	NEW ENTRY?:	No
OWNER TYPE:	Private, multiple owners	CONTACT:	Nick Croxson 07795 665645
SITE NAME:	Crowdown Clump earthwork (Godsbury), Colling	bourne Kingston / I	Burbage
DESIGNATION:	Scheduled Monument	LIST ENTRY NUMBER:	1004759
CONDITION:	Generally unsatisfactory with major localised problems	TREND:	Declining
PRINCIPAL VULNERABILITY:	Arable clipping	NEW ENTRY?:	No
OWNER TYPE:	Private	CONTACT:	Nick Croxson 07795 665645

#### PRIORITY CATEGORIES

#### Immediate risk of further rapid deterioration or loss of fabric; no А

- Immediate risk of further rapid deterioration or loss of fabric; solution agreed but not yet В
- implemented. C Slow decay; no solution agreed.

 D Slow decay; solution agreed but F not yet implemented.
 E Under repair or in fair to good repair, but no user identified; or under threat of vacancy with no obvious new user (applicable only to buildings capable of beneficial use) use).

Repair scheme in progress and (where applicable) end use or user identified; or functionally redundant buildings with new use agreed but not yet implemented.

NOTE Last year's priority category is shown in brackets (otherwise, New Entry is noted).

- CA Conservation Area LB Listed Building LPA Local Planning Authon NP National Park RPG Registered Park and 0 SM Scheduled Monumen UA Unitary Authority WHS World Heritage Site
  - Conservation Area Listed Building Local Planning Authority National Park Registered Park and Garden Scheduled Monument

SITE NAME:	Bowl barrow on Little Toyd Down, 650 metres sou	th west of Grims	Lodge Farm, Coombe Bissett
DESIGNATION:	Scheduled Monument	LIST ENTRY NUMBER:	1015704
CONDITION:	Extensive significant problems	TREND:	Declining
PRINCIPAL VULNERABILITY:	Arable ploughing	NEW ENTRY?:	No
OWNER TYPE:	Private	CONTACT:	Nick Croxson 07795 665645
SITE NAME:	Moated site and surrounding earthwork enclosure,	100 metres south	of Chelworth Farm, Cricklade
DESIGNATION:	Scheduled Monument	LIST ENTRY NUMBER:	1013353
CONDITION:	Generally unsatisfactory with major localised problems	TREND:	Declining
PRINCIPAL VULNERABILITY:	Scrub/tree growth	NEW ENTRY?:	No
OWNER TYPE:	Commercial company	CONTACT:	Nick Croxson 07795 665645
SITE NAME:	Devizes Castle, Devizes		
DESIGNATION:	Scheduled Monument and Listed Building grade II, 3 LBs, part in CA	LIST ENTRY NUMBER:	1021375 and 1249362
CONDITION:	Extensive significant problems	TREND:	Stable
PRINCIPAL VULNERABILITY:	Collapse	NEW ENTRY?:	No
OWNER TYPE:	Private, multiple owners	CONTACT:	Nick Croxson 07795 665645
SITE NAME:	Berwick Coombe ditch, Donhead St. Andrew / Ber	wick St. John	
DESIGNATION:	Scheduled Monument	LIST ENTRY NUMBER:	1005587
CONDITION:	Generally satisfactory but with significant localised problems	TREND:	Declining
PRINCIPAL VULNERABILITY:	Arable clipping	NEW ENTRY?:	No
OWNER TYPE:	Private, multiple owners	CONTACT:	Nick Croxson 07795 665645
SITE NAME:	Long barrow on Ashmore Down, 775 metres north	of Ashgrove Cott	ages, Donhead St. Mary
DESIGNATION:	Scheduled Monument	LIST ENTRY NUMBER:	1015938
CONDITION:	Generally unsatisfactory with major localised problems	TREND:	Declining
PRINCIPAL VULNERABILITY:	Animal burrowing - extensive	NEW ENTRY?:	No
OWNER TYPE:	Mixed, multiple owners	CONTACT:	Nick Croxson 07795 665645
SITE NAME:	Motte and bailey castle 600 metres north of Castle	Combe, Castle Co	ombe
DESIGNATION:	Scheduled Monument, CA	LIST ENTRY NUMBER:	1009580
CONDITION:	Generally unsatisfactory with major localised problems	TREND:	Declining
PRINCIPAL VULNERABILITY:	Scrub/tree growth	NEW ENTRY?:	No
OWNER TYPE:	Private, multiple owners	CONTACT:	Nick Croxson 07795 665645
SITE NAME:	Ogbury camp, Durnford		
DESIGNATION:	Scheduled Monument	LIST ENTRY NUMBER:	1005677
CONDITION:	Generally satisfactory but with significant localised problems	TREND:	Improving
PRINCIPAL VULNERABILITY:	Arable ploughing	NEW ENTRY?:	No
OWNER TYPE:	Private	CONTACT:	Nick Croxson 07795 665645

# PRIORITY CATEGORIES

### Immediate risk of further rapid deterioration or loss of fabric; no А

- B Immediate risk of further rapid deterioration or loss of fabric; solution agreed.
   C Slow decay; no solution agreed.

 D Slow decay; solution agreed but F not yet implemented.
 E Under repair or in fair to good repair, but no user identified; or under threat of vacancy with no obvious new user (applicable only to buildings capable of beneficial use) use).

Repair scheme in progress and (where applicable) end use or user identified; or functionally redundant buildings with new use agreed but not yet implemented.

NOTE Last year's priority category is shown in brackets (otherwise, New Entry is noted).

- CA Conservation Area LB Listed Building LPA Local Planning Authon NP National Park RPG Registered Park and 0 SM Scheduled Monumen UA Unitary Authority WHS World Heritage Site
  - Conservation Area Listed Building Local Planning Authority National Park Registered Park and Garden Scheduled Monument

SITE NAME:	Moated site and fishponds south east of Rowden Farm, Chippenham			
DESIGNATION:	Scheduled Monument, CA	LIST ENTRY NUMBER:	1013876	
CONDITION:	Generally satisfactory but with significant localised problems	TREND:	Declining	
PRINCIPAL VULNERABILITY:	Plant growth	NEW ENTRY?:	No	
OWNER TYPE:	Private	CONTACT:	Nick Croxson 07795 665645	
SITE NAME:	Nine bowl barrows, two disc barrows and two sau cemetery on Durrington Down, Durrington	icer barrows formii	ng the majority of a round barrow	
DESIGNATION:	Scheduled Monument, WHS	LIST ENTRY NUMBER:	1008943	
CONDITION:	Generally satisfactory but with significant localised problems	TREND:	Declining	
PRINCIPAL VULNERABILITY:	Animal burrowing - extensive	NEW ENTRY?:	No	
OWNER TYPE:	Government or agency	CONTACT:	Nick Croxson 07795 665645	
SITE NAME:	Nine round barrows forming a round barrow ceme Durrington	etery 400 metres n	orth of the eastern end of The Cursu	
DESIGNATION:	Scheduled Monument, WHS	LIST ENTRY NUMBER:	1009067	
CONDITION:	Generally satisfactory but with significant localised problems	TREND:	Improving	
PRINCIPAL VULNERABILITY:	Animal burrowing - extensive	NEW ENTRY?:	No	
OWNER TYPE:	Government or agency	CONTACT:	Nick Croxson 07795 665645	
SITE NAME:	East Kennett long barrow, 600 metres south of East Kennett church, East Kennett			
DESIGNATION:	Scheduled Monument, WHS	LIST ENTRY NUMBER:	1012323	
CONDITION:	Generally unsatisfactory with major localised problems	TREND:	Declining	
PRINCIPAL VULNERABILITY:	Animal burrowing - extensive	NEW ENTRY?:	No	
OWNER TYPE:	Private	CONTACT:	Nick Croxson 07795 665645	
SITE NAME:	Edington Priory (site of), Edington			
DESIGNATION:	Scheduled Monument, LB grade I, CA	LIST ENTRY NUMBER:	1004709	
CONDITION:	Generally satisfactory but with significant localised problems	TREND:	Stable	
PRINCIPAL VULNERABILITY:	Collapse	NEW ENTRY?:	No	
OWNER TYPE:	Private, multiple owners	CONTACT:	Nick Croxson 07795 665645	
ITE NAME:	Long barrow, Tinhead Hill, Edington			
DESIGNATION:	Scheduled Monument	LIST ENTRY NUMBER:	1009783	
CONDITION:	Generally unsatisfactory with major localised problems	TREND:	Declining	
PRINCIPAL VULNERABILITY:	Animal burrowing - Badger - extensive	NEW ENTRY?:	No	
OWNER TYPE:	Government or agency	CONTACT:	Nick Croxson 07795 665645	
SITE NAME:	Roundway Hill Farm round barrows, Devizes / Bisł	nops Cannings		
DESIGNATION:	Scheduled Monument, RB	LIST ENTRY NUMBER:	1004773	
CONDITION:	Extensive significant problems	TREND:	Declining	
PRINCIPAL VULNERABILITY:	Arable ploughing	NEW ENTRY?:	No	
OWNER TYPE:	Crown	CONTACT:	Nick Croxson 07795 665645	

### PRIORITY CATEGORIES

### Immediate risk of further rapid deterioration or loss of fabric; no А

- Immediate risk of further rapid deterioration or loss of fabric; solution agreed but not yet В
- implemented. C Slow decay; no solution agreed.

 D Slow decay; solution agreed but F not yet implemented.
 E Under repair or in fair to good repair, but no user identified; or under threat of vacancy with no obvious new user (applicable only to buildings capable of beneficial use) use).

Repair scheme in progress and (where applicable) end use or user identified; or functionally redundant buildings with new use agreed but not yet implemented.

NOTE Last year's priority category is shown in brackets (otherwise, New Entry is noted).

- CA Conservation Area LB Listed Building LPA Local Planning Authon NP National Park RPG Registered Park and 0 SM Scheduled Monumen UA Unitary Authority WHS World Heritage Site
  - Conservation Area Listed Building Local Planning Authority National Park Registered Park and Garden Scheduled Monument

SITE NAME:	Grovely Castle and earthworks north of Grovely Martin	v Wood, Great Wisht	ford / Steeple Langford / Barford St.
DESIGNATION:	Scheduled Monument	LIST ENTRY NUMBER:	1005604
CONDITION:	Generally unsatisfactory with major localised problems	TREND:	Unknown
PRINCIPAL VULNERABILITY:	Arable ploughing	NEW ENTRY ?:	No
OWNER TYPE:	Private	CONTACT:	Nick Croxson 07795 665645
SITE NAME:	Bowl barrow 340 metres east of Holly Bush Farr	n, Grittleton	
DESIGNATION:	Scheduled Monument	LIST ENTRY NUMBER:	1018418
CONDITION:	Extensive significant problems	TREND:	Unknown
PRINCIPAL VULNERABILITY:	Arable ploughing	NEW ENTRY?:	No
OWNER TYPE:	Private	CONTACT:	Nick Croxson 07795 665645
ITE NAME:	Bell barrow, three bowl barrows and gas testing	trenches on Idmistor	n Down, Idmiston
DESIGNATION:	Scheduled Monument	LIST ENTRY NUMBER:	1014818
CONDITION:	Generally unsatisfactory with major localised problems	TREND:	Declining
PRINCIPAL VULNERABILITY:	Animal burrowing - extensive	NEW ENTRY?:	No
OWNER TYPE:	Government or agency	CONTACT:	Nick Croxson 07795 665645
ITE NAME:	Bronze Age enclosure and two bowl barrows 52 Down, Idmiston	0 metres north east o	of Moll Harris's Clump on Idmiston
DESIGNATION:	Scheduled Monument	LIST ENTRY NUMBER:	1014819
CONDITION:	Generally unsatisfactory with major localised problems	TREND:	Declining
PRINCIPAL VULNERABILITY:	Animal burrowing - extensive	NEW ENTRY?:	No
OWNER TYPE:	Government or agency	CONTACT:	Nick Croxson 07795 665645
SITE NAME:	Saucer barrow 400 metres north east of the spo Idmiston Down, Idmiston	rts ground: one of a g	group of round barrows north west o
DESIGNATION:	Scheduled Monument	LIST ENTRY NUMBER:	1013970
CONDITION:	Generally unsatisfactory with major localised problems	TREND:	Declining
RINCIPAL VULNERABILITY:	Animal burrowing - extensive	NEW ENTRY ?:	No
OWNER TYPE:	Government or agency	CONTACT:	Nick Croxson 07795 665645
DITE NAME:	Two disc barrows and two bowl barrows 900 m Idmiston	etres north of Moll ⊢	larris's Clump on Idmiston Down,
DESIGNATION:	Scheduled Monument	LIST ENTRY NUMBER:	1015557
CONDITION:	Generally unsatisfactory with major localised problems	TREND:	Declining
PRINCIPAL VULNERABILITY:	Animal burrowing - extensive	NEW ENTRY?:	No
OWNER TYPE:	Government or agency	CONTACT:	Nick Croxson 07795 665645
ITE NAME:	Bowl barrow on Keysley Down, 250 metres wes Deverill	t of the A350 Warmi	inster-Shaftesbury Road, Kingston
	Scheduled Monument	LIST ENTRY NUMBER:	1013877
DESIGNATION:			
designation: Condition:	Generally unsatisfactory with major localised problems	TREND:	Declining
		TREND: NEW ENTRY?:	Declining No

### PRIORITY CATEGORIES

Immediate risk of further rapid deterioration or loss of fabric; no А

B Immediate risk of further rapid deterioration or loss of fabric; solution agreed.
 C Slow decay; no solution agreed.

 D Slow decay; solution agreed but F not yet implemented.
 E Under repair or in fair to good repair, but no user identified; or under threat of vacancy with no obvious new user (applicable only to buildings capable of beneficial use) use).

Repair scheme in progress and (where applicable) end use or user identified; or functionally redundant buildings with new use agreed but not yet implemented.

NOTE Last year's priority category is shown in brackets (otherwise, New Entry is noted).

- CA Conservation Area LB Listed Building LPA Local Planning Authon NP National Park RPG Registered Park and 0 SM Scheduled Monumen UA Unitary Authority WHS World Heritage Site
  - Conservation Area Listed Building Local Planning Authority National Park Registered Park and Garden Scheduled Monument

SITE NAME:	Settlement west of Latton, Latton		
DESIGNATION:	Scheduled Monument	LIST ENTRY NUMBER:	1004689
CONDITION:	Extensive significant problems	TREND:	Declining
PRINCIPAL VULNERABILITY:	Mineral extraction/related subsidence	NEW ENTRY ?:	No
OWNER TYPE:	Commercial company	CONTACT:	Nick Croxson 07795 665645
SITE NAME:	Medieval pottery kilns, Milford Farm, Laverstock		
DESIGNATION:	Scheduled Monument	LIST ENTRY NUMBER:	1003252
CONDITION:	Extensive significant problems	TREND:	Unknown
PRINCIPAL VULNERABILITY:	Arable ploughing	NEW ENTRY?:	No
OWNER TYPE:	Mixed, multiple owners	CONTACT:	Nick Croxson 07795 665645
SITE NAME:	Bell barrow on Rook Hill, 200 metres west of Pe	ertwood Wood, Long	bridge Deverill
DESIGNATION:	Scheduled Monument	LIST ENTRY NUMBER:	1010470
CONDITION:	Generally unsatisfactory with major localised problems	TREND:	Unknown
PRINCIPAL VULNERABILITY:	Arable clipping	NEW ENTRY ?:	No
OWNER TYPE:	Private	CONTACT:	Nick Croxson 07795 665645
SITE NAME:	Two saucer barrows 775 metres south east of R	odmead Farm, Maide	n Bradley with Yarnfield
DESIGNATION:	Scheduled Monument	LIST ENTRY NUMBER:	1017697
CONDITION:	Extensive significant problems	TREND:	Unknown
PRINCIPAL VULNERABILITY:	Arable ploughing	NEW ENTRY?:	No
OWNER TYPE:	Commercial company	CONTACT:	Nick Croxson 07795 665645
SITE NAME:	Town defences, Malmesbury		
DESIGNATION:	Scheduled Monument, CA	LIST ENTRY NUMBER:	1004681
CONDITION:	Generally unsatisfactory with major localised problems	TREND:	Declining
PRINCIPAL VULNERABILITY:	Scrub/tree growth	NEW ENTRY?:	No
OWNER TYPE:	Religious organisation	CONTACT:	Nick Croxson 07795 665645
SITE NAME:	Bowl barrow 190 metres north east of Burton F	arm, Mere	
DESIGNATION:	Scheduled Monument	LIST ENTRY NUMBER:	1017711
CONDITION:	Generally unsatisfactory with major localised problems	TREND:	Declining
PRINCIPAL VULNERABILITY:	Arable clipping	NEW ENTRY?:	No
OWNER TYPE:	Crown	CONTACT:	Nick Croxson 07795 665645
SITE NAME:	Black Field Roman site, Mildenhall		
DESIGNATION:	Scheduled Monument, part in CA	LIST ENTRY NUMBER:	1004726
CONDITION:	Extensive significant problems	TREND:	Declining
PRINCIPAL VULNERABILITY:	Arable ploughing	NEW ENTRY?:	No
	Commercial company	CONTACT:	Nick Croxson 07795 665645
OWNER TYPE:	Commercial company		

### PRIORITY CATEGORIES

### Immediate risk of further rapid deterioration or loss of fabric; no А

- B Immediate risk of further rapid deterioration or loss of fabric; solution agreed.
   C Slow decay; no solution agreed.

use).

D Slow decay; solution agreed but F not yet implemented.
 E Under repair or in fair to good repair, but no user identified; or under threat of vacancy with no obvious new user (applicable only to buildings capable of beneficial use)

Repair scheme in progress and (where applicable) end use or user identified; or functionally redundant buildings with new use agreed but not yet implemented.

NOTE Last year's priority category is shown in brackets (otherwise, New Entry is noted).

- CA Conservation Area LB Listed Building LPA Local Planning Authon NP National Park RPG Registered Park and 0 SM Scheduled Monumen UA Unitary Authority WHS World Heritage Site Conservation Area Listed Building Local Planning Authority National Park Registered Park and Garden Scheduled Monument

DESIGNATION:	Bowl barrow 200 metres north east of Everleigh A	shes, Milton Lilbou	rne
	Scheduled Monument	LIST ENTRY NUMBER:	1009543
CONDITION:	Generally satisfactory but with significant localised problems	TREND:	Unknown
PRINCIPAL VULNERABILITY:	Arable clipping	NEW ENTRY?:	No
OWNER TYPE:	Private	CONTACT:	Nick Croxson 07795 665645
SITE NAME:	Roman tile and brick kiln site 1000 yards (900 metr	res) west of Tidling	Corner, Minety
DESIGNATION:	Scheduled Monument	LIST ENTRY NUMBER:	1004702
CONDITION:	Extensive significant problems	TREND:	Stable
PRINCIPAL VULNERABILITY:	Arable ploughing	NEW ENTRY?:	No
OWNER TYPE:	Private	CONTACT:	Nick Croxson 07795 665645
SITE NAME:	Early medieval settlement, palace, church and Bron Norton	ze Age ring ditches	340 metres east of Cowage Farm,
DESIGNATION:	Scheduled Monument	LIST ENTRY NUMBER:	1018389
CONDITION:	Extensive significant problems	TREND:	Unknown
PRINCIPAL VULNERABILITY:	Arable ploughing	NEW ENTRY?:	No
OWNER TYPE:	Mixed, multiple owners	CONTACT:	Nick Croxson 07795 665645
SITE NAME:	Bowl barrow: one of a group of dispersed barrows	south east of Nort	on Plantation, Norton Bavant
DESIGNATION:	Scheduled Monument	LIST ENTRY NUMBER:	1009830
CONDITION:	Extensive significant problems	TREND:	Stable
PRINCIPAL VULNERABILITY:	Arable ploughing	NEW ENTRY?:	No
OWNER TYPE:	Government or agency	CONTACT:	Nick Croxson 07795 665645
SITE NAME:	Round barrow on the south side of Cotley Hill, No	orton Bavant	
DESIGNATION:	Scheduled Monument	LIST ENTRY NUMBER:	1009835
CONDITION:	Extensive significant problems	TREND:	Declining
PRINCIPAL VULNERABILITY:	Arable ploughing	NEW ENTRY?:	No
OWNER TYPE:	Government or agency	CONTACT:	Nick Croxson 07795 665645
JWNER TTPE:			
	Bell barrow 200 metres north of Rockley Plantation	n, Ogbourne St. An	drew
SITE NAME:	Bell barrow 200 metres north of Rockley Plantation Scheduled Monument	n, Ogbourne St. An List entry number:	drew 1012195
SITE NAME: DESIGNATION:		-	
SITE NAME: DESIGNATION: CONDITION:	Scheduled Monument	LIST ENTRY NUMBER:	1012195
SITE NAME: DESIGNATION: CONDITION: PRINCIPAL VULNERABILITY:	Scheduled Monument Extensive significant problems	LIST ENTRY NUMBER: TREND:	1012195 Declining
SITE NAME: DESIGNATION: CONDITION: PRINCIPAL VULNERABILITY: OWNER TYPE:	Scheduled Monument Extensive significant problems Animal burrowing - extensive	LIST ENTRY NUMBER: TREND: NEW ENTRY?: CONTACT:	1012195 Declining No Nick Croxson 07795 665645
SITE NAME: DESIGNATION: CONDITION: PRINCIPAL VULNERABILITY: OWNER TYPE: SITE NAME:	Scheduled Monument Extensive significant problems Animal burrowing - extensive Private	LIST ENTRY NUMBER: TREND: NEW ENTRY?: CONTACT:	1012195 Declining No Nick Croxson 07795 665645
SITE NAME: DESIGNATION: CONDITION: PRINCIPAL VULNERABILITY: OWNER TYPE: SITE NAME: DESIGNATION:	Scheduled Monument Extensive significant problems Animal burrowing - extensive Private Bowl barrow 375 metres east of Wick Bottom Bar	LIST ENTRY NUMBER: TREND: NEW ENTRY?: CONTACT: n, Ogbourne St. Ar	1012195 Declining No Nick Croxson 07795 665645
SITE NAME: DESIGNATION: CONDITION: PRINCIPAL VULNERABILITY: OWNER TYPE: SITE NAME: DESIGNATION: CONDITION:	Scheduled Monument Extensive significant problems Animal burrowing - extensive Private Bowl barrow 375 metres east of Wick Bottom Bar Scheduled Monument	LIST ENTRY NUMBER: TREND: NEW ENTRY?: CONTACT: n, Ogbourne St. Ar LIST ENTRY NUMBER:	1012195 Declining No Nick Croxson 07795 665645 ndrew 1015814
SITE NAME: DESIGNATION: CONDITION: PRINCIPAL VULNERABILITY: OWNER TYPE: SITE NAME: DESIGNATION: CONDITION: PRINCIPAL VULNERABILITY:	Scheduled Monument         Extensive significant problems         Animal burrowing - extensive         Private         Bowl barrow 375 metres east of Wick Bottom Bar         Scheduled Monument         Extensive significant problems	LIST ENTRY NUMBER: TREND: NEW ENTRY?: CONTACT: n, Ogbourne St. Ar LIST ENTRY NUMBER: TREND:	1012195 Declining No Nick Croxson 07795 665645 drew 1015814 Declining
SITE NAME: DESIGNATION: CONDITION: PRINCIPAL VULNERABILITY: OWNER TYPE: SITE NAME: DESIGNATION: CONDITION: PRINCIPAL VULNERABILITY: OWNER TYPE:	<ul> <li>Scheduled Monument</li> <li>Extensive significant problems</li> <li>Animal burrowing - extensive</li> <li>Private</li> <li>Bowl barrow 375 metres east of Wick Bottom Bar</li> <li>Scheduled Monument</li> <li>Extensive significant problems</li> <li>Arable ploughing</li> </ul>	LIST ENTRY NUMBER: TREND: NEW ENTRY?: CONTACT: DBbourne St. Ar LIST ENTRY NUMBER: TREND: NEW ENTRY?: CONTACT:	1012195 Declining No Nick Croxson 07795 665645 1015814 Declining No Nick Croxson 07795 665645
SITE NAME: DESIGNATION: CONDITION: PRINCIPAL VULNERABILITY: OWNER TYPE: SITE NAME: CONDITION: PRINCIPAL VULNERABILITY: OWNER TYPE: SITE NAME:	Scheduled Monument         Extensive significant problems         Animal burrowing - extensive         Private         Bowl barrow 375 metres east of Wick Bottom Bar         Scheduled Monument         Extensive significant problems         Arable ploughing         Commercial company	LIST ENTRY NUMBER: TREND: NEW ENTRY?: CONTACT: DBbourne St. Ar LIST ENTRY NUMBER: TREND: NEW ENTRY?: CONTACT:	1012195 Declining No Nick Croxson 07795 665645 1015814 Declining No Nick Croxson 07795 665645
SITE NAME: DESIGNATION: CONDITION: PRINCIPAL VULNERABILITY: OWNER TYPE: SITE NAME: DESIGNATION: CONDITION: PRINCIPAL VULNERABILITY: OWNER TYPE: SITE NAME: DESIGNATION:	Scheduled Monument         Extensive significant problems         Animal burrowing - extensive         Private         Bowl barrow 375 metres east of Wick Bottom Bar         Scheduled Monument         Extensive significant problems         Arable ploughing         Commercial company         Bowl barrow 630 metres north east of Wick Bottom	LIST ENTRY NUMBER: TREND: NEW ENTRY?: CONTACT: CONTACT: ILST ENTRY NUMBER: TREND: NEW ENTRY?: CONTACT:	1012195 Declining No Nick Croxson 07795 665645 drew 1015814 Declining No Nick Croxson 07795 665645 St. Andrew
SITE NAME: CONDITION: PRINCIPAL VULNERABILITY: OWNER TYPE: SITE NAME: CONDITION: PRINCIPAL VULNERABILITY: OWNER TYPE: SITE NAME: CONDITION: PRINCIPAL VULNERABILITY: CONDITION: PRINCIPAL VULNERABILITY:	<ul> <li>Scheduled Monument</li> <li>Extensive significant problems</li> <li>Animal burrowing - extensive</li> <li>Private</li> <li>Bowl barrow 375 metres east of Wick Bottom Bar</li> <li>Scheduled Monument</li> <li>Extensive significant problems</li> <li>Arable ploughing</li> <li>Commercial company</li> <li>Bowl barrow 630 metres north east of Wick Bottom</li> </ul>	LIST ENTRY NUMBER: TREND: NEW ENTRY?: CONTACT: LIST ENTRY NUMBER: TREND: NEW ENTRY?: CONTACT: CONTACT: DIM Barn, Ogbourne LIST ENTRY NUMBER:	1012195 Declining No Nick Croxson 07795 665645 1015814 Declining No Nick Croxson 07795 665645 St. Andrew 1015803

### PRIORITY CATEGORIES

Immediate risk of further rapid deterioration or loss of fabric; no А

B Immediate risk of further rapid deterioration or loss of fabric; solution agreed.
 C Slow decay; no solution agreed.

 D Slow decay; solution agreed but F not yet implemented.
 E Under repair or in fair to good repair, but no user identified; or under threat of vacancy with no obvious new user (applicable only to buildings capable of beneficial use) use).

Repair scheme in progress and (where applicable) end use or user identified; or functionally redundant buildings with new use agreed but not yet implemented.

NOTE Last year's priority category is shown in brackets (otherwise, New Entry is noted).

- CA Conservation Area LB Listed Building LPA Local Planning Authon NP National Park RPG Registered Park and 0 SM Scheduled Monumen UA Unitary Authority WHS World Heritage Site Conservation Area Listed Building Local Planning Authority National Park Registered Park and Garden Scheduled Monument

			INC. VIUX SULLUT 7.1 00.004.3		
PRINCIPAL VULNERABILITY:	Arable ploughing Private	NEW ENTRY?: CONTACT:	No Nick Croxson 07795 665645		
	Extensive significant problems		Declining		
designation: condition:	Scheduled Monument	TREND:	1004763		
SITE NAME:	Preshute Down field system, Preshute	LIST ENTRY NUMBER:	1004742		
	Drachura Davin Gild anna 2011				
OWNER TYPE:	Private	CONTACT:	Nick Croxson 07795 665645		
PRINCIPAL VULNERABILITY:	Arable ploughing	NEW ENTRY?:	No		
CONDITION:	Extensive significant problems	TREND:	Declining		
DESIGNATION:	Scheduled Monument	LIST ENTRY NUMBER:	1003034		
SITE NAME:	Group of round barrows on Rough Hill, Preshute	2			
OWNER TYPE:	Private	CONTACT:	Nick Croxson 07795 665645		
PRINCIPAL VULNERABILITY:	Arable ploughing	NEW ENTRY?:	No		
CONDITION:	Extensive significant problems	TREND:	Unknown		
DESIGNATION:	Scheduled Monument	LIST ENTRY NUMBER:	1012294		
SITE NAME:	Bowl barrow 300 metres east of Ivy House Farm	, Preshute			
OWNER TYPE:	Private	CONTACT:	Nick Croxson 07795 665645		
PRINCIPAL VULNERABILITY:	Animal burrowing - extensive	NEW ENTRY?:	No		
CONDITION:	Generally unsatisfactory with major localised problems	TREND:	Declining		
DESIGNATION:	Scheduled Monument	LIST ENTRY NUMBER:	1012152		
SITE NAME:	Moated site 300 metres north east of Potterne P	Moated site 300 metres north east of Potterne Park Farm, Potterne			
OWNER TYPE:	Local authority	CONTACT:	Nick Croxson 07795 665645		
PRINCIPAL VULNERABILITY:	Arable ploughing	NEW ENTRY?:	No		
	Extensive significant problems		Unknown		
	Scheduled Monument		1005623		
SITE NAME:	Long barrow, Winterbourne, Pitton and Farley		1005(22		
OWNER TYPE:	Private	CONTACT:	Nick Croxson 07795 665645		
PRINCIPAL VULNERABILITY:	Arable ploughing	NEW ENTRY?:	No		
CONDITION:	Generally unsatisfactory with major localised problems	TREND:	Declining		
DESIGNATION:	Scheduled Monument	LIST ENTRY NUMBER:	1005638		
SITE NAME:	The Spectacles, Pewsey				
OWNER TYPE:	Commercial company	CONTACT:	Nick Croxson 07795 665645		
PRINCIPAL VULNERABILITY:	Arable clipping	NEW ENTRY?:	No		
CONDITION:	Generally unsatisfactory with major localised problems	TREND:	Declining		
DESIGNATION:	Scheduled Monument	LIST ENTRY NUMBER:	1016779		
SITE NAME:	Round barrow cemetery 320 metres south east o	of Down Farm, Pews	еу		
OWNER TYPE:	Private	CONTACT:	Nick Croxson 07795 665645		
PRINCIPAL VULNERABILITY:	Animal burrowing - extensive	NEW ENTRY?:	No		
CONDITION:	Extensive significant problems	TREND:	Declining		
DESIGNATION:	Scheduled Monument	LIST ENTRY NUMBER:	1012197		

A Immediate risk of further rapid deterioration or loss of fabric; no solution agreed.
B Immediate risk of further rapid deterioration or loss of fabric; no solution agreed but not yet implemented.
C Slow decay; no solution agreed.
D Slow decay; solution agreed but F not yet implemented.
C Slow decay; no solution agreed.
D Slow decay; solution agreed but F not yet implemented.
D Slow decay; solution agreed but ot yet implemented.
D Slow decay; solution agreed but F not yet implemented.
D Slow decay; solution agreed but ot yet implemented.
D Slow decay; solution agreed but ot yet implemented.
D Slow decay; solution agreed but ot yet implemented.
D Slow decay; solution agreed but ot yet implemented.
D Slow decay; solution agreed but ot yet implemented.
D Slow decay; solution agreed but ot yet implemented.
D Slow decay; solution agreed but ot yet implemented.
D Slow decay; solution agreed but ot yet implemented.

Repair scheme in progress and (where applicable) end use or user identified; or functionally redundant buildings with new use agreed but not yet implemented.

NOTE Last year's priority category is shown in brackets (otherwise, New Entry is noted).

CA Conservation Area LB Listed Building LPA Local Planning Authon NP National Park RPG Registered Park and 0 SM Scheduled Monumen UA Unitary Authority WHS World Heritage Site

- Conservation Area Listed Building Local Planning Authority National Park Registered Park and Garden Scheduled Monument

SITE NAME:	Sharpridge field system, Preshute		
DESIGNATION:	Scheduled Monument	LIST ENTRY NUMBER:	1004764
CONDITION:	Extensive significant problems	TREND:	Declining
PRINCIPAL VULNERABILITY:	Arable ploughing	NEW ENTRY?:	No
OWNER TYPE:	Private, multiple owners	CONTACT:	Nick Croxson 07795 665645
SITE NAME:	Bowl barrow 450 metres north of Cross Droves, S	Shalbourne	
DESIGNATION:	Scheduled Monument	LIST ENTRY NUMBER:	1012274
CONDITION:	Extensive significant problems	TREND:	Declining
PRINCIPAL VULNERABILITY:	Arable ploughing	NEW ENTRY?:	No
OWNER TYPE:	Private	CONTACT:	Nick Croxson 07795 665645
SITE NAME:	Bowl barrow on Rivar Down, Shalbourne		
DESIGNATION:	Scheduled Monument	LIST ENTRY NUMBER:	1012514
CONDITION:	Generally satisfactory but with significant localised problems	TREND:	Declining
PRINCIPAL VULNERABILITY:	Vehicle damage/erosion - extensive	NEW ENTRY?:	No
OWNER TYPE:	Private	CONTACT:	Nick Croxson 07795 665645
SITE NAME:	Long barrow on Smay Down, 300 metres east of T	The Hassock, Shalbo	ourne
DESIGNATION:	Scheduled Monument	LIST ENTRY NUMBER:	1010467
CONDITION:	Extensive significant problems	TREND:	Declining
RINCIPAL VULNERABILITY:	Arable ploughing	NEW ENTRY?:	No
OWNER TYPE:	Private	CONTACT:	Nick Croxson 07795 665645
SITE NAME:	Wansdyke: Daniel's Lane section, Shalbourne		
DESIGNATION:	Scheduled Monument	LIST ENTRY NUMBER:	1005594
CONDITION:	Generally unsatisfactory with major localised problems	TREND:	Declining
PRINCIPAL VULNERABILITY:	Arable clipping	NEW ENTRY?:	No
OWNER TYPE:	Private, multiple owners	CONTACT:	Nick Croxson 07795 665645
SITE NAME:	Great Botley Copse long barrow, and disc barrow	near it, Shalbourne	e / Grafton
DESIGNATION:	Scheduled Monument	LIST ENTRY NUMBER:	1005692
CONDITION:	Generally unsatisfactory with major localised problems	TREND:	Declining
PRINCIPAL VULNERABILITY:	Arable clipping	NEW ENTRY?:	No
OWNER TYPE:	Mixed, multiple owners	CONTACT:	Nick Croxson 07795 665645
SITE NAME:	Long barrow 250 metres east of Boyton Field Barn	n, Sherrington / Boy	ton
DESIGNATION:	Scheduled Monument	LIST ENTRY NUMBER:	1010520
CONDITION:	Extensive significant problems	TREND:	Unknown
PRINCIPAL VULNERABILITY:	Arable clipping	NEW ENTRY?:	No
OWNER TYPE:	Commercial company	CONTACT:	Nick Croxson 07795 665645

### PRIORITY CATEGORIES

### Immediate risk of further rapid deterioration or loss of fabric; no А

- B Immediate risk of further rapid deterioration or loss of fabric; solution agreed.
   C Slow decay; no solution agreed.

 D Slow decay; solution agreed but F not yet implemented.
 E Under repair or in fair to good repair, but no user identified; or under threat of vacancy with no obvious new user (applicable only to buildings capable of beneficial use) use).

Repair scheme in progress and (where applicable) end use or user identified; or functionally redundant buildings with new use agreed but not yet implemented.

NOTE Last year's priority category is shown in brackets (otherwise, New Entry is noted).

- CA Conservation Area LB Listed Building LPA Local Planning Authon NP National Park RPG Registered Park and 0 SM Scheduled Monumen UA Unitary Authority WHS World Heritage Site Conservation Area Listed Building Local Planning Authority National Park Registered Park and Garden Scheduled Monument

SITE NAME:	Newton Barrow, South Newton		
DESIGNATION:	Scheduled Monument	LIST ENTRY NUMBER:	1005687
CONDITION:	Generally satisfactory but with significant localised problems	TREND:	Stable
PRINCIPAL VULNERABILITY:	Arable clipping	NEW ENTRY?:	No
OWNER TYPE:	Private	CONTACT:	Nick Croxson 07795 665645
SITE NAME:	Stapleford Castle, Stapleford		
DESIGNATION:	Scheduled Monument	LIST ENTRY NUMBER:	1005686
CONDITION:	Extensive significant problems	TREND:	Declining
PRINCIPAL VULNERABILITY:	Arable ploughing	NEW ENTRY?:	No
OWNER TYPE:	Private	CONTACT:	Nick Croxson 07795 665645
SITE NAME:	Barrow north of 'The Spectacles', Steeple Langford		
DESIGNATION:	Scheduled Monument	LIST ENTRY NUMBER:	1004742
CONDITION:	Extensive significant problems	TREND:	Declining
PRINCIPAL VULNERABILITY:	Arable ploughing	NEW ENTRY?:	No
OWNER TYPE:	Private	CONTACT:	Nick Croxson 07795 665645
SITE NAME:	Bowl barrow 240 metres east of The Penning, Stee	ple Langford	
DESIGNATION:	Scheduled Monument	LIST ENTRY NUMBER:	1015025
CONDITION:	Extensive significant problems	TREND:	Unknown
PRINCIPAL VULNERABILITY:	Arable ploughing	NEW ENTRY?:	No
OWNER TYPE:	Private	CONTACT:	Nick Croxson 07795 665645
SITE NAME:	Deptford Down round barrow, Steeple Langford		
DESIGNATION:	Scheduled Monument	LIST ENTRY NUMBER:	1005615
CONDITION:	Extensive significant problems	TREND:	Unknown
PRINCIPAL VULNERABILITY:	Arable ploughing	NEW ENTRY?:	No
OWNER TYPE:	Private, multiple owners	CONTACT:	Nick Croxson 07795 665645
SITE NAME:	Little Langford round barrow, north of Upper Farm	Down, Steeple La	ngford
DESIGNATION:	Scheduled Monument	LIST ENTRY NUMBER:	1005605
CONDITION:	Generally unsatisfactory with major localised problems	TREND:	Declining
PRINCIPAL VULNERABILITY:	Arable clipping	NEW ENTRY?:	No
OWNER TYPE:	Mixed, multiple owners	CONTACT:	Nick Croxson 07795 665645
SITE NAME:	Round barrow 230 yards (210 metres) north west	of New Field Plant	ation, Steeple Langford
DESIGNATION:	Scheduled Monument	LIST ENTRY NUMBER:	1004725
CONDITION:	Extensive significant problems	TREND:	Unknown
PRINCIPAL VULNERABILITY:	Arable ploughing	NEW ENTRY?:	No
OWNER TYPE:	Private	CONTACT:	Nick Croxson 07795 665645
SITE NAME:	Bell barrow on Parsonage Down, 1.3 kilometres so	uth east of Lord's I	Hill Farm, Sutton Veny
DESIGNATION:	Scheduled Monument	LIST ENTRY NUMBER:	1016677
CONDITION:	Generally satisfactory but with significant localised problems	TREND:	Declining
PRINCIPAL VULNERABILITY:	Arable clipping	NEW ENTRY?:	No
OWNER TYPE:	Private	CONTACT:	Nick Croxson 07795 665645
<ul> <li>PRIORITY CATEGORIES</li> <li>A Immediate risk of further rapid deterioration or loss of fabric; no solution agreed.</li> <li>B Immediate risk of further rapid deterioration or loss of fabric; solution agreed but not yet implemented.</li> <li>C Slow decay; no solution agreed.</li> </ul>	<ul> <li>D Slow decay; solution agreed but not yet implemented.</li> <li>F Repair scheme in progress a (where applicable) end use duser identified; or functional redundant buildings with new agreed but not yet implemented but not yet implemented but not yet implemented use).</li> </ul>	or Last year's prio ly shown in brack w use New Entry is r	ABBREVIATIONS CA Conservation Area LB Listed Building LPA Local Planning Authority NP National Park RPG Registered Park and Garde SM Scheduled Monument UA Unitary Authority WHS World Heritage Site

SITE NAME:	Bowl barrow on Littlecombe Down, Sutton Veny		
DESIGNATION:	Scheduled Monument	LIST ENTRY NUMBER:	1005683
CONDITION:	Extensive significant problems	TREND:	Declining
PRINCIPAL VULNERABILITY:	Arable ploughing	NEW ENTRY?:	No
OWNER TYPE:	Private	CONTACT:	Nick Croxson 07795 665645
SITE NAME:	Fosbury camp, Tidcombe and Fosbury		
DESIGNATION:	Scheduled Monument	LIST ENTRY NUMBER:	1005682
CONDITION:	Generally satisfactory but with significant localised problems	TREND:	Declining
PRINCIPAL VULNERABILITY:	Scrub/tree growth	NEW ENTRY?:	No
OWNER TYPE:	Private	CONTACT:	Nick Croxson 07795 665645
SITE NAME:	Castle Ditches camp, Tisbury		
DESIGNATION:	Scheduled Monument	LIST ENTRY NUMBER:	1005701
CONDITION:	Generally satisfactory but with significant localised problems	TREND:	Unknown
PRINCIPAL VULNERABILITY:	Arable ploughing	NEW ENTRY?:	No
OWNER TYPE:	Private, multiple owners	CONTACT:	Nick Croxson 07795 665645
SITE NAME:	Casterley Camp and associated monuments, Upavo	on	
DESIGNATION:	Scheduled Monument	LIST ENTRY NUMBER:	1010074
CONDITION:	Extensive significant problems	TREND:	Declining
PRINCIPAL VULNERABILITY:	Arable ploughing	NEW ENTRY?:	No
OWNER TYPE:	Government or agency	CONTACT:	Nick Croxson 07795 665645
SITE NAME:	Bowl barrow 500 metres south of Upton Scudamo	re, Upton Scudamo	pre
DESIGNATION:	Scheduled Monument	LIST ENTRY NUMBER:	1010398
CONDITION:	Generally satisfactory but with significant localised problems	TREND:	Declining
PRINCIPAL VULNERABILITY:	Arable clipping	NEW ENTRY?:	No
OWNER TYPE:	Private	CONTACT:	Nick Croxson 07795 665645
SITE NAME:	Enclosure and linear earthworks between Bishopst Bishopstrow / Norton Bavant	row Down and So	uth Down Sleight, Warminster /
DESIGNATION:	Scheduled Monument	LIST ENTRY NUMBER:	1010283
CONDITION:	Generally unsatisfactory with major localised problems	TREND:	Declining
PRINCIPAL VULNERABILITY:	Vehicle damage/erosion - extensive	NEW ENTRY?:	No
OWNER TYPE:	Government or agency	CONTACT:	Nick Croxson 07795 665645
SITE NAME:	Bowl barrow in The Belt, 350 metres north east of	f Hill Barn, West O	Verton
DESIGNATION:	Scheduled Monument	LIST ENTRY NUMBER:	1019901
CONDITION:	Generally unsatisfactory with major localised problems	TREND:	Declining
PRINCIPAL VULNERABILITY:	Animal burrowing - extensive	NEW ENTRY?:	No
OWNER TYPE:	Commercial company	CONTACT:	Nick Croxson 07795 665645

# PRIORITY CATEGORIES

### Immediate risk of further rapid deterioration or loss of fabric; no А

- B Immediate risk of further rapid deterioration or loss of fabric; solution agreed.
   C Slow decay; no solution agreed.

 D Slow decay; solution agreed but F not yet implemented.
 E Under repair or in fair to good repair, but no user identified; or under threat of vacancy with no obvious new user (applicable only to buildings capable of beneficial use) use).

Repair scheme in progress and (where applicable) end use or user identified; or functionally redundant buildings with new use agreed but not yet implemented.

NOTE Last year's priority category is shown in brackets (otherwise, New Entry is noted).

- CA Conservation Area LB Listed Building LPA Local Planning Authon NP National Park RPG Registered Park and 0 SM Scheduled Monumen UA Unitary Authority WHS World Heritage Site Conservation Area Listed Building Local Planning Authority National Park Registered Park and Garden Scheduled Monument

percentationScheduled Monument, WHSMETAWINEXAMEN1010831consultationGenerally unstitutation with major localisedwww.DecliningMINICIPAL WALKWALMAnable ploughingNGW UTTVPNoMINICIPAL WALKWALMAnable ploughingNGW UTTVPNick Crosson 07795 66545arrs wateThe book barrows, frie disc barrows, a bell barrowarrs wateNick Crosson 07795 66545arrs wateScheduled Monument, WHSIst a WINTWINENick Crosson 07795 66545arrs wateScheduled Monument, WHSNick Crosson 07795 66545Nick Crosson 07795 66545arrs wateScheduled Monument, WHSUS WINTWINENick Crosson 07795 66545arrs wateProblemsScheduled Monument, RPG grade 1MIN WINTWINEWate WaterGroenally unstitutation with major localisedTrocsDecliningarrs wateGenerally unstitutation with major localisedMIN WINTWINENoarrs waterGenerally unstitutation with major localisedMIN WINTWINENoarrs waterGenerally unstitutation with major localisedMIN WINTWINENoarrs waterGenerally unstitutation with major localisedMIN WINTWINENoarrs wat	SITE NAME:	Bowl barrow 400 metres west of Normanton Gor	se, Wilsford cum L	ake
problemsproblemsMarketDeclaringBackmit W20040001111Arable ploughingMCM_DMTM1NoBackmit W20040001111PrivateConstruct:Nick Crosson 07795 665645Backmit W2004000111Ten bowl barrow cemetery, Wilsford cum LakeSolomotonGenerally satisfactory but with significant localised problemsInternoDackningBackmit W2004000111Anima burrowing - extensiveMCM_DMTM1NoNoBackmit W2004000111Anima burrowing - extensiveMCM_DMTM1NoBackmit W2004000111Scheduled Monument, WHSMCM_DMTM1NoBackmit W1004000111Gontarct:NoBackmit W1004000111Gontarct:NoBackmit W1004000111Arable ploughingMCM_DMTM1NoBackmit W1004000111Arable ploughingMCM_DMTM1NoBackmit W1004000111Gontarct:NoBackmit W1004000111Gontarct:NoBackmit W1004000111Gontarct:NoBackmit W10040000111Gontarct:NoBackmit W10040000111Gontarct:NoBackmit W10040000111Gontarct:NoBackmit W10040000111Gonta	DESIGNATION:	Scheduled Monument, WHS	LIST ENTRY NUMBER:	1010831
NUMBER TIPPEPrivateCONTACT:Nick Crosson 07795 665645IIII MARPETen bow barrow server wildsford couldsstatuer barrow forming the Wildford couldsstatuer barrow forming the problemsREGISTATIONControlControlDecliningREGISTATIONAnabourowing - extensivewww.misraNoREGISTATIONControlNick Crosson 07795 665645REGISTATIONPrivateCONTACT:Nick Crosson 07795 665645REGISTATIONControlControlDecliningREGISTATIONScheduled Monument, WHSINTENTIVE MARPERNoREGISTATIONControlControlDecliningREGISTATIONControlControlDecliningREGISTATIONControlControlDecliningREGISTATIONControlNoControlREGISTATIONControlRENDDecliningREGISTATIONControlRENDNoREGISTATIONAnabe ploughingRENDNoREGISTATIONControlRENDDecliningREGISTATIONScheduled Monument, RPG grade1RENDNoREGISTATIONControlControlNoREGISTATIONControlRENDNoREGISTATIONControlScheduled MonumentRENDREGISTATIONControlScheduled MonumentRENDNoREGISTATIONControlScheduled MonumentRENDNoREGISTATIONControlScheduled MonumentRENDNoREGISTATIONS	CONDITION:		TREND:	Declining
Interaction         Interaction         Interaction           Interaction         Ten book barrows, five disc barrows, a boll barrow and a saucer barrow forming the Wilsford round barrow cenetery, Wilsford cut Lake         Ist NITER MARRAW           Scheduled Monument, WHS         Ist NITER MARRAW         No           NINGEN, WARRAWER         Animal burrowing - extensive         NEW YESTMIN         No           NINGEN, WARRAWER         Private         CONTACT:         Nick Crosson 07795 665645           MEREMANDER         Bowl barrow forming part of the Normation Down round barrow centery, Wilsford cut Lake / Amesburgen         No           MEREMANDER         Scheduled Monument, WHS         Ist NITER MARRAW         Declining           MEREMANDER         Scheduled Monument, WHS         Ist NITER MARRAWE         Declining           Scheduled Monument, WHS         Ist NITER MARRAWE         No         No           Scheduled Monument, RPG grade I         Ist NITER MARRAWER         No         No           Scheduled Monument, RPG grade I         Ist NITER MARRAWER         No         No           Scheduled Monument, RPG grade I         Ist NITER MARRAWER         No         No           Scheduled Monument, RPG grade I         Ist NITER MARRAWER         No         No           Scheduled Monument, RPG grade I         Ist NITER MARRAWER         <	RINCIPAL VULNERABILITY:	Arable ploughing	NEW ENTRY?:	No
Number         Wilsford round barrow ceneery, Wilsford cum Lake'         Interview	OWNER TYPE:	Private	CONTACT:	Nick Croxson 07795 665645
ConventionGenerally satisfactory but with significant localised problemsINEND:DecliningRINCERAL YULKERABULTI:Animal burrowing - extensiveNoWINER TYPE:PrivateCONTACT:Nick Crosson 07795 665645RINCERAL YULKERABULTI:Bool barrow forming part of the Normanton DorUST ENTRY INAMESE1009616RINCERAL YULKERABULTI:Scheduled Monument, WHSIST ENTRY INAMESEDecliningRINCERAL YULKERABULTI:Arable ploughingNew ENTRY:NoRINCERAL YULKERABULTI:Arable ploughingNew ENTRY:NoRINCERAL YULKERABULTI:Hare Warren Control Station, WiltonISTENTRY INAMESE1417594RINCERAL YULKERABULTI:Generally satisfactory with major localised problemsISENITNoRINCERAL YULKERABULTI:VandalismNoISTENTRY INAMESE1417594RINCERAL YULKERABULTI:VandalismNoISTENTRY INAMESEIOS610RINCERAL YULKERABULTI:VandalismNoISTENTRY INAMESENoRINCERAL YULKERABULTI:VandalismISTENTRY INAMESEIOS610RINCERAL YULKERABULTI:Kostend mort tragencyCONI ACI:Nick Crosson 07795 665645RINCERAL YULKERABULTI:Kostend mort tragencyISTENTRY INAMESEIOS610RINCERAL YULKERABULTI:Kostend mort tragencyCONI ACI:Nick Crosson 07795 665645RINCERAL YULKERABULTI:Kostend mort tragencyISTENTRY INAMESEIOS610RINCERAL YULKERABULTI:Kostend mort tragencyISTENTRY INAMESEIOS610RINCERAL YULKERA	ITE NAME:	Ten bowl barrows, five disc barrows, a bell barrow Wilsford round barrow cemetery, Wilsford cum L	v, a pond barrow ar ake	nd a saucer barrow forming the
Problems         Problems         Prior Prior         Prior Prior         Prior           NNAMER TOPE         Private         CONTACT:         Nob           NAMER TOPE         Private         CONTACT:         Nick Crosson 07795 665645           Statistication         Scheduled Monument, WHS         UST ENTRY NUMBER         1009616           Statistication         Generally satisfactory but with significant localised problems         mesu:         Declining           Statistication         Arable ploughing         New DITTRY:         No           Statistication         Scheduled Monument, RPG grade 1         UST ENTRY NUMBER         Interview           Statistication         Private         Contract:         Nick Crosson 07795 665645           Statistication         Mitter Variant         Optimiter Variant         No           Statistication         Mitter Variant         No         No           Statistication         Mitter Variant         No         No           Statistication         Mitter Variant         No         No           Statistication         Government or agency         Contract:         No           Statistication         Mitter Variants         No         No           Statistication         Government or agency	DESIGNATION:	Scheduled Monument, WHS	LIST ENTRY NUMBER:	1010874
WINER THTE:         Private         CONTACT:         Nick Crosson 07795 665645           WILE NAME:         Bow barrow forming part of the Normanton Dow         IUNIDATA         1009616           WILE NAME:         Scheduled Monument, WHS         List ENTRY MARREE         1009616           CONDITION:         Generally satisfactory but with significant localised problems         IREND:         Declining           SINCERNI WILL NERABILITY:         Arable ploughing         NEW ENTRY:         Nick Crosson 07795 665645           SINCERNI WILL NERABILITY:         Anato         CONTACT:         Nick Crosson 07795 665645           SINCERNI WILL NERABILITY:         Arable ploughing         NEW ENTRY:         No           SINCERNI WILL NERABILITY:         Scheduled Monument, RPG grade I         LIST ENTRY NERREE:         Idefining           SINCERNI WILL NERABILITY:         Vandalism         NEW ENTRY:         No           SINCERNI WILL NERABILITY:         Vandalism         NEW ENTRY:         Nick Crosson 07795 665645           SINCERNI WILL NERABILITY:         Scheduled Monument, IPG Incalised         IREND:         Declining           SINCERNI WILL NERABILITY:         Arable clipping         NEW ENTRY:         Nick Crosson 07795 665645           SINCERNI WILL NERABILITY:         Arable clipping         NEW ENTRY:         Nick Crosson 07795 665645	CONDITION:		TREND:	Declining
International         Bowl barrow forming part of the Normanton Dow         UST ENTRY NUMBERA         IO09616           ESIGNATION         Scheduled Monument, WHS         UST ENTRY NUMBERA         IO09616           SCONDION         Generally satisfactory but with significant localised problems         IREND:         Declining           RINGRAM, WULRERABUTY:         Arable ploughing         New ENTRY:         No           WINERT         Private         CONTACT:         No           Private         CONTACT:         No         CONTACT:           Private         CONTACT:         No         CONTACT:           Private         Control Control Station, Wilton         Inter Warren Control Station, Wilton         Internation           Private         Control Control Station, Wilton         Internation         Internation           Problems         Government or agency         Control Network         No           Private         Government or agency         Control Network         Nick Crosson 07795 665645           Private         Scheduled Monument         Internation         Internation         No           Problems         Government or agency         Control Network         No           Problems         Government or agency         Contract:         Nick Crosson 07795 665645	PRINCIPAL VULNERABILITY:	Animal burrowing - extensive	NEW ENTRY ?:	No
Design ATTON:         Scheduled Monument, WHS         UST ENTRY NUMBER.         1009616           condition.         Generally satisfactory but with significant localised problems         TREND.         Declining           SIRINCERAL VULNERABUTY:         Arable ploughing         NEW ENTRY:         Nick Crosson 07795 665645           SIRINCERAL VULNERABUTY:         Arable ploughing         UST ENTRY NUMBER.         Hare Warren Control Station, Wilton           SERINCERAL VULNERABUTY:         Scheduled Monument, RPG grade I         UST ENTRY NUMBER.         1417594           SCHODTION         Generally unsatisfactory with major localised problems         TREND.         Declining           SCHODTION         Generally unsatisfactory with major localised problems         NEW ENTRY:         No           SCHODTION         Generally unsatisfactory with major localised problems         INTER NUMBER.         IO05610           SIRINCERAL VULNERABUTY:         Vandalism         UST ENTRY NUMBER.         IO05610           SCHODTION         Generally unsatisfactory with major localised problems         TREND.         Declining           SIRINCERAL VULNERABUTY:         Arable clipping         New ENTRY:         No           SCHODTION         Generally unsatisfactory but with significant localised problems         TREND.         Declining           SIRINCERAL VULNERABUTY:	OWNER TYPE:	Private	CONTACT:	Nick Croxson 07795 665645
Condention         Generally satisfactory but with significant localised problems         THEND:         Declining           RINCIPAL VULNERABULTY:         Arable ploughing         NEW ENTRY:         No           OWNER TYPE:         Private         CONTACT:         Nick Crosson 07795 665645           TITE NAME:         Hare Warren Control Station, Wilton         UST ENTRY NUMBER:         [417594           Declining         Scheduled Monument, RPG grade I         UST ENTRY NUMBER:         [417594           Condition:         Scheduled Monument, RPG grade I         UST ENTRY NUMBER:         [417594           Condition:         Generally unsatisfactory with major localised problems         TERND:         Declining           SINCIPAL VULNERABUTY:         Vandalism         NEW ENTRY:         No           SINCIPAL VULNERABUTY:         Vandalism         UST ENTRY NUMBER:         [005610           SCHEQUIDED MONITOR:         Generally unsatisfactory with major localised problems         TERND:         Declining           SCHEQUIDED MONITOR:         Generally unsatisfactory with major localised problems         No         Interno           SCHEQUIDED MONITOR:         Government or agency         CONTACT:         Nick Crosson 07795 665645           SCHEQUIDED MONITOR:         Government or agency         CONTACT:         Nick Crosson 07795 665645 </td <td>ITE NAME:</td> <td>Bowl barrow forming part of the Normanton Dow</td> <td>vn round barrow ce</td> <td>emetery, Wilsford cum Lake / Amesbu</td>	ITE NAME:	Bowl barrow forming part of the Normanton Dow	vn round barrow ce	emetery, Wilsford cum Lake / Amesbu
Decidinitial         problems         Problems         Problems         Decining           RINCEAL VULNERABULTY:         Arable ploughing         New ENTRY:         No           RINCEAL VULNERABULTY:         Arable ploughing         New ENTRY:         Nick Crosson 07795 665645           STRENDER TYPE:         Private         CONTACT:         Nick Crosson 07795 665645           SEGMENTION         Scheduled Monument, RPG grade I         LIST ENTRY NUMBER         1417594           CONDITION         Generally unsatisfactory with major localised problems         TREND:         Declining           RINCEAL VULNERABUTY:         Vandalism         NEW ENTRY:         No           SWINER TYPE:         Government or agency         CONTACT:         Nick Crosson 07795 665645           STRENDERLY VULNERABUTY:         Vandalism         NEW ENTRY:         No           SCHEduled Monument         LIST ENTRY NUMBER         1005610           CONTACT:         REND:         Declining           CONTROLT:         Government or agency         CONTACT:         Nick Crosson 07795 665645           CONTROLT:         Acausewayed enclosure, the core of a round barrow centery, part of a prehistoric field system and an associated mortuary enclosure on Windmill Hill, Winterbourne Monkton, Avebury         No           SCHEDULED MONUMENT, VULNERABULTY: <t< td=""><td>DESIGNATION:</td><td>Scheduled Monument, WHS</td><td>LIST ENTRY NUMBER:</td><td>1009616</td></t<>	DESIGNATION:	Scheduled Monument, WHS	LIST ENTRY NUMBER:	1009616
DYNNER TYPE:         Private         CONTACT:         Nick Crosson 07795 665645           ITTE NAME:         Hare Warren Control Station, Wilton         Ide ENTRY NUMBER:         1417594           Deskinkation:         Scheduled Monument, RPG grade I         List ENTRY NUMBER:         1417594           CONDITION:         Generally unsatisfactory with major localised problems         TREND:         Declining           RINCIPAL VULNERABULTY:         Vandalism         NEW ENTRY:         No           OWNER TYPE:         Government or agency         CONTACT:         Nick Crosson 07795 665645           OWNER TYPE:         Government or agency         CONTACT:         Nick Crosson 07795 665645           OSONITION:         Generally unsatisfactory with major localised problems         TREND:         Declining           CONDITION:         Generally unsatisfactory with major localised problems         TREND:         No           CONDITION:         Generally unsatisfactory with major localised problems         TREND:         No           CONDITION:         Generally satisfactory with major localised problems         TREND:         No           CONDITION:         Generally satisfactory but with significant localised problems         TREND:         No           CONDITION:         Generally satisfactory but with significant localised problems         TREND: <td>CONDITION:</td> <td></td> <td>TREND:</td> <td>Declining</td>	CONDITION:		TREND:	Declining
Hare Warren Control Station, Wilton           DeskGNATION:         Scheduled Monument, RPG grade I         UST ENTRY NUMBER:         [417594]           CONDITION:         Generally unsatisfactory with major localised problems         TRUND:         Declining           RINCIRAL WULNERABILTY:         Vandalism         NEW ENTRY:         No           OWNER TYPE:         Government or agency         CONTACT:         Nick Crosson 07795 665645           STET NAME:         Horse Barrow, Winterbourne / Idmiston         ISTE ENTRY NUMBER:         1005610           CONDITION:         Generally unsatisfactory with major localised problems         INEW ENTRY:         No           CONDITION:         Generally unsatisfactory with major localised problems         INEW ENTRY:         No           CONDITION:         Generally unsatisfactory with major localised problems         New ENTRY:         No           CONDITION:         Generally unsatisfactory with major localised problems         New ENTRY:         No           Streaduled Monument, WHS         UST ENTRY NUMBER:         100610           CONDITION:         Generally satisfactory but with significant localised problems         INEW ENTRY:         No           Streaduled Monument, WHS         UST ENTRY NUMBER:         1008446         INEW ENTRY:           CONDITION:         Generally satisfactory but	'RINCIPAL VULNERABILITY:	Arable ploughing	NEW ENTRY?:	No
BEREGRATION:Scheduled Monument, RPG grade IUST ENTRY NUMBER:1417594CONDITION:Generally unsatisfactory with major localised problemsREND:DecliningRINCIRAL VULNERABILIT?VandalismNew ENTRY:NoOWNER TYPE:Government or agencyCONTACT:Nick Croxson 07795 665645CONDITION:Scheduled MonumentLST ENTRY NUMBER:1005610CONDITION:Scheduled MonumentUST ENTRY NUMBER:1005610CONDITION:Generally unsatisfactory with major localised problemsREND:DecliningCONDITION:Generally unsatisfactory with major localised problemsREND:NoCONDITION:Generally unsatisfactory with major localised problemsREND:DecliningCONDITION:Generally unsatisfactory with major localised problemsREND:NoCONDITION:Arable clippingNEW ENTRY:NoCONDITION:Acausewayed enclosure, the core of a round barrow:Perlistorin field system and an associated mortuary enclosure on Windmill Hill, Witterbourne / Avebury.NoCONDITION:Scheduled Monument, WHSUST ENTRY NUMBER:1008446CONDITION:Generally satisfactory but with significant localised problemsNew ENTRY:NoCONDITION:Bell barrow 450 metres south east of Greenland Far- orbitemsNick Crosson 07795 665645Arte NAME:Bell barrow 450 metres south east of Greenland Far- orbitemsNick Crosson 07795 665645Arte NAME:Bell barrow 450 metres south east of Greenland Far- orbitemsNick Crosson	OWNER TYPE:	Private	CONTACT:	Nick Croxson 07795 665645
CONDITION:Generally unsatisfactory with major localised problemsTREND:DecliningRINCERAL VULNERABILITY:VandalismNEW ENTRY?:NoWINER TYPE:Government or agencyCONTACT:Nick Crosson 07795 665645WINER TYPE:Government or agencyCONTACT:Nick Crosson 07795 665645TITE NAME:Horse Barrow, Winterbourne / IdmistonUST ENTRY NUMBER:1005610DecliningScheduled MonumentUST ENTRY NUMBER:1005610CONDITION:Generally unsatisfactory with major localised problemsTREND:DecliningRINCIPAL VULNERABILITY:Arable clippingNEW ENTRY?:NoWINER TYPE:Government or agencyCONTACT:Nick Crosson 07795 665645TITE NAME:A causewayed enclosure, the core of a round barrow cemetery, part of a prehistoric field system and an associated mortuary enclosure on Windmill Hill, Winterbourne Monkton / AveburyDEEBIGNATION:Scheduled Monument, WHSUST ENTRY NUMBER:1008446CONTACT:Nick Crosson 07795 665645TREND:DecliningCONTACT:Scheduled Monument, WHSUST ENTRY NUMBER:NoCONTACT:Nick Crosson 07795 665645TREND:DecliningCONTACT:CONTACT:Nick Crosson 07795 665645TREND:CONTACT:Scheduled Monument, WHSUST ENTRY NUMBER:1010899CONTACT:Scheduled Monument, WHSUST ENTRY NUMBER:1010899CONTACT:Scheduled Monument, WHSUST ENTRY NUMBER:1010899CONTACT:Scheduled Monument, WHS	ITE NAME:	Hare Warren Control Station, Wilton		
DecliningProblemsNameDecliningRINCIPAL VULNERABILITY:VandalismNEW ENTRY:NoWINER TYPE:Government or agencyCONTACT:Nick Croxson 07795 665645TITE NAME:Horse Barrow, Winterbourne / IdmistonUST ENTRY NUMBER:1005610DESIGNATION:Scheduled MonumentLIST ENTRY NUMBER:1005610CONDITION:Generally unsatisfactory with major localised problemsTREND:DecliningRINCIPAL VULNERABILITY:Arable clippingNEW ENTRY:NoOWNER TYPE:Government or agencyCONTACT:Nick Croxson 07795 665645TITE NAME:A causewayed enclosure, the core of a round barrow cemetery, part of a prehistoric field system and an associated mortuary enclosure on Windmill Hill, Winterbourne Monkton / AveburyDESIGNATION:Scheduled Monument, WHSLIST ENTRY NUMBER:1008446CONTITON:Generally satisfactory but with significant localised problemsTREND:DecliningRINCIPAL VULNERABILITY:Animal burrowing - Badger - moderateNEW ENTRY:NoWINER TYPE:Charity (heritage)CONTACT:Nick Croxson 07795 665645WINER TYPE:Charity (heritage)CONTACT:Nick Croxson 07795 665645WINER TYPE:Scheduled Monument, WHSLIST ENTRY NUMBER:1010899WINER TYPE:Scheduled Monument, WHSLIST ENTRY NUMBER:1010899WINER TYPE:Scheduled Monument, WHSLIST ENTRY NUMBER:1010899WINER TYPE:Scheduled Monument, WHSLIST ENTRY NUMBER:1010899L	DESIGNATION:	Scheduled Monument, RPG grade I	LIST ENTRY NUMBER:	1417594
WANKER TYPE:Government or agencyCONTACT:Nick Crosson 07795 665645ITE NAME:Horse Barrow, Winterbourne / IdmistonDESIGNATION:Scheduled MonumentLIST ENTRY NUMBER:1005610CONDITION:Generally unsatisfactory with major localised problemsTREND:DecliningRINCIPAL VULNERABILITY:Arable clippingNEW ENTRY:NoWILER TYPE:Government or agencyCONTACT:Nick Crosson 07795 665645WILER TYPE:Acausewayed enclosure, the core of a round barrow cemetery, part of Associated mortuary enclosure on Windmill Hill, Witterbourne Monk:No8446CONDITION:Scheduled Monument, WHSLIST ENTRY NUMBER:1008446CONDITION:Generally satisfactory but with significant localised problemsTREND:NoCONDITION:Generally satisfactory but with significant localised problemsTREND:NoCONDITION:Generally satisfactory but with significant localised problemsTREND:NoWILER TYPE:Charity (heritage)CONTACT:Nick Crosson 07795 665645WILER TYPE:Scheduled Monument, WHSLIST ENTRY NUMBER:Interar round bar	CONDITION:		TREND:	Declining
HTE NAME:       Horse Barrow, Winterbourne / Idmiston         DESIGNATION:       Scheduled Monument       LIST ENTRY NUMBER:       1005610         CONDITION:       Generally unsatisfactory with major localised problems       TREND:       Declining         RINCIPAL VULNERABILITY:       Arable clipping       NEW ENTRY?:       No         DWNER TYPE:       Government or agency       CONTACT:       Nick Crosson 07795 665645         TITE NAME:       Acausewayed enclosure, the core of a round barrow cemetery, part of a prehistoric field system and an associated mortuary enclosure on Windmill Hill, Winterbourne Monk	PRINCIPAL VULNERABILITY:	Vandalism	NEW ENTRY?:	No
Designation:Scheduled MonumentLIST ENTRY NUMBER:1005610CONDITION:Generally unsatisfactory with major localised problemsTREND:DecliningRINCIPAL VULNERABILITY:Arable clippingNEW ENTRY:NoOWNER TYPE:Government or agencyCONTACT:Nick Croxson 07795 665645Arten NAME:Acausewayed enclosure, the core of a round barr/verbourne Monktor / AveburyIntername:Option Name:Scheduled Monument, WHSLIST ENTRY NUMBER:1008446CONDITION:Generally satisfactory but with significant localised problemsREND:DecliningCONDITION:Generally clipting:New ENTRY:NoCONDITION:Contact:New ENTRY:NoCondition:Scheduled Monument, WHSNEW ENTRY:NoCondition:Generally satisfactory but with significant localised problemsREND:NoContact:Contact:Nick Croxson 07795 665645Contact:Scheduled Monument, WHSNew ENTRY:Nick Croxson 07795 665645Contact:Bell barrow 450 metres south east of Greenland Fartry forming part of a linear round barrow cemetery were of the Lesser Cursus, Winterbourne StokeIntername:1010899Condition:Scheduled Monument, WHSLIST ENTRY NUMBER:1010899Condition:Scheduled Monument, WHSLIST ENTRY NUMBER:Intername:DecliningScheduled Monument, WHSLIST ENTRY NUMBER:1010899Condition:Scheduled Monument, WHSLIST ENTRY NUMBER:1010899Condition:Schedu	OWNER TYPE:	Government or agency	CONTACT:	Nick Croxson 07795 665645
CONDITION:Generally unsatisfactory with major localised problemsTREND:DecliningRINCIPAL VULNERABILITY:Arable clippingNEW ENTRY:NoWINER TYPE:Government or agencyCONTACT:Nick Crosson 07795 665645WITE NAME:A causewayed enclosure, the core of a round barrow temetery, part of a prehistoric field system and an associated mortuary enclosure on Windmill Hill, Winterbourne Montry: DESIGNATION:NoDESIGNATION:Scheduled Monument, WHSUIST ENTRY NUMBER1008446CONDITION:Generally satisfactory but with significant localised problemsTREND:DecliningRINCIPAL VULNERABILITY:Animal burrowing - Badger - moderateNEW ENTRY:NoDESIGNATION:Scheduled Monument, WHSNew ENTRY:Nick Crosson 07795 665645CONDITION:Generally satisfactory but with significant localised problemsNEW ENTRY:NoDEVINER TYPE:Charity (heritage)CONTACT:Nick Crosson 07795 665645DEVINER TYPE:Scheduled Monument, WHSUIST ENTRY NUMBERInterar round barrow cemetery west of the Lesser Cursus, Winterbourne StokeDESIGNATION:Scheduled Monument, WHSUIST ENTRY NUMBERInterar round barrow cemetery west of the Lesser Cursus, Winterbourne StokeDESIGNATION:Scheduled Monument, WHSUIST ENTRY NUMBERInterar ound barrow cemetery west of the Lesser Cursus, Winterbourne StokeDESIGNATION:Scheduled Monument, WHSUIST ENTRY NUMBERInterar ound barrow cemetery west of the Lesser Cursus, Winterbourne StokeDESIGNATION:Scheduled Monument, W	ITE NAME:	Horse Barrow, Winterbourne / Idmiston		
CondensionproblemsProblemsDecliningRINCIPAL VULNERABILITY:Arable clippingNEW ENTRY?:NoRINCIPAL VULNERABILITY:Covernment or agencyCONTACT:Nick Croxson 07795 665645DecliningCONTACT:Nick Croxson 07795 665645DEFE NAME:A causewayed enclosure, the core of a round barrow cemetery, part of a prehistoric field system and an associated mortuary enclosure on Windmill Hill, Winterbourne Monkton / AveburyDESIGNATION:Scheduled Monument, WHSUST ENTRY NUMBER:1008446CONDITION:Generally satisfactory but with significant localised problemsTREND:DecliningRINCIPAL VULNERABILITY:Animal burrowing - Badger - moderateNEW ENTRY?:NoDWNER TYPE:Charity (heritage)CONTACT:Nick Croxson 07795 665645DEFE NAME:Bell barrow 450 metres south east of Greenland Farm, forming part of a linear round barrow cemetery wes of the Lesser Cursus, Winterbourne StokeUST ENTRY NUMBER:1010899DEFE NAME:Scheduled Monument, WHSUST ENTRY NUMBER:1010899CONDITION:Generally satisfactory but with significant localised problemsTREND:DecliningDEFE NAME:Scheduled Monument, WHSUST ENTRY NUMBER:1010899DEFE NAME:Generally satisfactory but with significant localised problemsTREND:DecliningDEFE NAME:Generally satisfactory but with significant localised problemsNew ENTRY NUMBER:NoDEFE NAME:Generally satisfactory but with significant localised problemsNew ENTRY NUMBER:No <td>DESIGNATION:</td> <td>Scheduled Monument</td> <td>LIST ENTRY NUMBER:</td> <td>1005610</td>	DESIGNATION:	Scheduled Monument	LIST ENTRY NUMBER:	1005610
DWNER TYPE:       Government or agency       CONTACT:       Nick Crosson 07795 665645         A causewayed enclosure, the core of a round barrow cemetery, part of a prehistoric field system and an associated mortuary enclosure on Windmill Hill, Winterbourne Monkton / Avebury       Image: Contract:       Nick Crosson 07795 665645         DESIGNATION:       Scheduled Monument, WHS       LIST ENTRY NUMBER:       1008446         CONDITION:       Generally satisfactory but with significant localised problems       TREND:       Declining         DEVINCIPAL VULNERABILITY:       Animal burrowing - Badger - moderate       NEW ENTRY?:       No         DOWNER TYPE:       Charity (heritage)       CONTACT:       Nick Crosson 07795 665645         DESIGNATION:       Bell barrow 450 metres south east of Greenland Farming part of the Lesser Cursus, Winterbourne Stoke       Internet of the Lesser Cursus, Winterbourne Stoke       Internet of the Lesser Cursus, Winterbourne Stoke         DESIGNATION:       Scheduled Monument, WHS       LIST ENTRY NUMBER:       1010899         CONDITION:       Generally satisfactory but with significant localised problems       TREND:       Declining         DESIGNATION:       Scheduled Monument, WHS       LIST ENTRY NUMBER:       1010899         CONDITION:       Generally satisfactory but with significant localised problems       TREND:       Declining         DESIGNATION:       Scheduled Monume	CONDITION:		TREND:	Declining
A causewayed enclosure, the core of a round barrow cemetery, part of a prehistoric field system and an associated mortuary enclosure on Windmill Hill, Winterbourne Monkton / Avebury         DESIGNATION:       Scheduled Monument, WHS       LIST ENTRY NUMBER:       1008446         CONDITION:       Generally satisfactory but with significant localised problems       TREND:       Declining         CONDITION:       Animal burrowing - Badger - moderate       NEW ENTRY?:       No         DWNER TYPE:       Charity (heritage)       CONTACT:       Nick Crosson 07795 665645         ITE NAME:       Bell barrow 450 metres south east of Greenland Farm, forming part of a linear round barrow cemetery west of the Lesser Cursus, Winterbourne Stoke       1010899         CONDITION:       Generally satisfactory but with significant localised problems       TREND:       Declining         MITE NAME:       Scheduled Monument, WHS       LIST ENTRY NUMBER:       1010899         MITE NAME:       Scheduled Monument, WHS       LIST ENTRY NUMBER:       1010899         CONDITION:       Generally satisfactory but with significant localised problems       TREND:       Declining         MITE NAME:       Animal burrowing - moderate       NEW ENTRY:       No	PRINCIPAL VULNERABILITY:	Arable clipping	NEW ENTRY?:	No
Internationassociated mortuary enclosure on Windmill Hill, Winterbourne Monkton / AveburyDesignation:Scheduled Monument, WHSLIST ENTRY NUMBER:1008446CONDITION:Generally satisfactory but with significant localised problemsTREND:DecliningRINCIPAL VULNERABILITY:Animal burrowing - Badger - moderateNEW ENTRY:NoDWNER TYPE:Charity (heritage)CONTACT:Nick Croxson 07795 665645DWNER TYPE:Bell barrow 450 metres south east of Greenland Farm, forming part of the Lesser Cursus, Winterbourne StokeLIST ENTRY NUMBER:1010899DESIGNATION:Scheduled Monument, WHSLIST ENTRY NUMBER:1010899CONDITION:Generally satisfactory but with significant localised problemsTREND:DecliningDESIGNATION:Animal burrowing - moderateNEW ENTRY:No	DWNER TYPE:	Government or agency	CONTACT:	Nick Croxson 07795 665645
CONDITION:Generally satisfactory but with significant localised problemsTREND:DecliningRINCIPAL VULNERABILITY:Animal burrowing - Badger - moderateNEW ENTRY?:NoDWNER TYPE:Charity (heritage)CONTACT:Nick Croxson 07795 665645WITE NAME:Bell barrow 450 metres south east of Greenland Farture forming part of the Lesser Cursus, Winterbourne StokeIIST ENTRY NUMBER:Io10899DESIGNATION:Scheduled Monument, WHSILST ENTRY NUMBER:Io10899CONDITION:Generally satisfactory but with significant localised problemsTREND:DecliningRINCIPAL VULNERABILITY:Animal burrowing - moderateNEW ENTRY?:No	SITE NAME:			
Declining     problems     problems     Declining       PRINCIPAL VULNERABILITY:     Animal burrowing - Badger - moderate     NEW ENTRY?:     No       DWWER TYPE:     Charity (heritage)     CONTACT:     Nick Croxson 07795 665645       AITE NAME:     Bell barrow 450 metres south east of Greenland Farm, forming part of a linear round barrow cemetery west of the Lesser Cursus, Winterbourne Stoke     LIST ENTRY NUMBER:     1010899       DESIGNATION:     Scheduled Monument, WHS     LIST ENTRY NUMBER:     1010899       CONDITION:     Generally satisfactory but with significant localised problems     TREND:     Declining	DESIGNATION:	Scheduled Monument, WHS	LIST ENTRY NUMBER:	1008446
DWNER TYPE:Charity (heritage)CONTACT:Nick Croxson 07795 665645INTE NAME:Bell barrow 450 metres south east of Greenland Farm, forming part of a linear round barrow cemetery west of the Lesser Cursus, Winterbourne StokeINTE NAME:INTE NUMBER:DESIGNATION:Scheduled Monument, WHSINST ENTRY NUMBER:1010899CONDITION:Generally satisfactory but with significant localised problemsTREND:DecliningRINCIPAL VULNERABILITY:Animal burrowing - moderateNEW ENTRY?:No	CONDITION:		TREND:	Declining
Bell barrow 450 metres south east of Greenland Farm, forming part of a linear round barrow cemetery wes         Designation:       Scheduled Monument, WHS       LIST ENTRY NUMBER:       1010899         CONDITION:       Generally satisfactory but with significant localised problems       TREND:       Declining         RINCIPAL VULNERABILITY:       Animal burrowing - moderate       NEW ENTRY?:       No	PRINCIPAL VULNERABILITY:	Animal burrowing - Badger - moderate	NEW ENTRY ?:	No
Instruction     of the Lesser Cursus, Winterbourne Stoke       Designation:     Scheduled Monument, WHS       CONDITION:     Generally satisfactory but with significant localised problems       RINCIPAL VULNERABILITY:     Animal burrowing - moderate	OWNER TYPE:	Charity (heritage)	CONTACT:	Nick Croxson 07795 665645
CONDITION:       Generally satisfactory but with significant localised problems       TREND:       Declining         RINCIPAL VULNERABILITY:       Animal burrowing - moderate       NEW ENTRY?:       No	ITE NAME:		arm, forming part c	of a linear round barrow cemetery wes
Principal VULNERABILITY: Animal burrowing - moderate NEW ENTRY?: No	DESIGNATION:	Scheduled Monument, WHS	LIST ENTRY NUMBER:	1010899
	CONDITION:		TREND:	Declining
DWNER TYPE: Private CONTACT: Nick Croxson 07795 665645	PRINCIPAL VULNERABILITY:	Animal burrowing - moderate	NEW ENTRY ?:	No
	OWNER TYPE:	Private	CONTACT:	Nick Croxson 07795 665645

# PRIORITY CATEGORIES

Immediate risk of further rapid deterioration or loss of fabric; no А

B Immediate risk of further rapid deterioration or loss of fabric; solution agreed.
 C Slow decay; no solution agreed.

 D Slow decay; solution agreed but F not yet implemented.
 E Under repair or in fair to good repair, but no user identified; or under threat of vacancy with no obvious new user (applicable only to buildings capable of beneficial use) use).

Repair scheme in progress and (where applicable) end use or user identified; or functionally redundant buildings with new use agreed but not yet implemented.

NOTE Last year's priority category is shown in brackets (otherwise, New Entry is noted).

- CA Conservation Area LB Listed Building LPA Local Planning Authon NP National Park RPG Registered Park and 0 SM Scheduled Monumen UA Unitary Authority WHS World Heritage Site
  - Conservation Area Listed Building Local Planning Authority National Park Registered Park and Garden Scheduled Monument

SITE NAME:	Bowl barrow 350 metres north west of Greenla	nd Farm, Winterbour	rne Stoke
DESIGNATION:	Scheduled Monument	LIST ENTRY NUMBER:	1010892
CONDITION:	Extensive significant problems	TREND:	Unknown
PRINCIPAL VULNERABILITY:	Arable ploughing	NEW ENTRY ?:	No
OWNER TYPE:	Private, multiple owners	CONTACT:	Nick Croxson 07795 665645
SITE NAME:	Bowl barrow 830 metres south west of Greenla	nds Bungalow, east of	f Shrewton, Winterbourne Stoke
DESIGNATION:	Scheduled Monument	LIST ENTRY NUMBER:	1015217
CONDITION:	Generally unsatisfactory with major localised problems	TREND:	Declining
PRINCIPAL VULNERABILITY:	Arable ploughing	NEW ENTRY?:	No
OWNER TYPE:	Private	CONTACT:	Nick Croxson 07795 665645
SITE NAME:	Tithe barn, Roche Old Court, Winterslow		
DESIGNATION:	Scheduled Monument	LIST ENTRY NUMBER:	1002995
CONDITION:	Generally unsatisfactory with major localised problems	TREND:	Declining
PRINCIPAL VULNERABILITY:	Deterioration - in need of management	NEW ENTRY?:	No
OWNER TYPE:	Private	CONTACT:	Nick Croxson 07795 665645
SITE NAME:	Bronze Age enclosure and bowl barrow 100 met Stoke Down, Winterbourne Stoke	res west of Longbarr	row Cross Roads on Winterbourne
DESIGNATION:	Scheduled Monument	LIST ENTRY NUMBER:	1011048
CONDITION:	Extensive significant problems	TREND:	Unknown
PRINCIPAL VULNERABILITY:	Arable ploughing	NEW ENTRY ?:	No
OWNER TYPE:	Private	CONTACT:	Nick Croxson 07795 665645
SITE NAME:	Disc barrow and pond barrow 350 metres NNV	V of Greenland Farm	, Winterbourne Stoke
DESIGNATION:	Scheduled Monument, WHS	LIST ENTRY NUMBER:	1010891
CONDITION:	Extensive significant problems	TREND:	Unknown
PRINCIPAL VULNERABILITY:	Arable ploughing	NEW ENTRY ?:	No
OWNER TYPE:	Private, multiple owners	CONTACT:	Nick Croxson 07795 665645
	SITE NAME: Tottenham House and Savernake Forest, Savernake /	Extensive landsc	ape of rides linking Savernake Forest land and pleasure grounds around th



© Historic England

	Scheduled Monument, WHS		LIST ENTRY NUMBER:	1010891		
	Extensive significant problems		TREND:	Unknown		
	Arable ploughing		NEW ENTRY ?:	No		
	Private, multiple owners		CONTACT:	Nick Croxson 07795 665645		
	SITE NAME:	Tottenham House and Savernake Forest, Savernake / Burbage / Great Bedwyn / Little Bedwyn / Marlborough / Mildenhall	ornamental parkla house. Exemplifie and others. Plann lapsed. The house	pe of rides linking Savernake Forest with and and pleasure grounds around the s the work of Burlington, Brown, Cundy ing permission for hotel development has e and core of the landscape have been		
1	DESIGNATION:	Registered Park and Garden grade II*, 20 LBs, 7 SMs	sold to a private owner and the process of conservati- and repair has begun, allied to major development proposals. The Forestry Commission manages Savern Forest on a long lease. There is a Natural England Stewardship Scheme over part of the park.			
F 3	CONDITION:	Generally unsatisfactory with major localised problems				
	VULNERABILITY:	RABILITY: Medium				
	TREND:	Improving				
	NEW ENTRY ?:	No				
	OWNER TYPE:	Mixed, multiple owners				
	LIST ENTRY NUMBER:	1000472	Contact: Jo McAl	lister 0117 975 0696		

### PRIORITY CATEGORIES

- Immediate risk of further rapid deterioration or loss of fabric; no А
- Immediate risk of further rapid deterioration or loss of fabric; solution agreed but not yet В
- implemented. C Slow decay; no solution agreed.
- D Slow decay; solution agreed but F not yet implemented.
   E Under repair or in fair to good repair, but no user identified; or under threat of vacancy with no obvious new user (applicable only to buildings capable of beneficial use) use).

Repair scheme in progress and (where applicable) end use or user identified; or functionally redundant buildings with new use agreed but not yet implemented.

NOTE Last year's priority category is shown in brackets (otherwise, New Entry is noted).

- CA Conservation Area LB Listed Building LPA Local Planning Authon NP National Park RPG Registered Park and 0 SM Scheduled Monumen UA Unitary Authority WHS World Heritage Site
  - Conservation Area Listed Building Local Planning Authority National Park Registered Park and Garden Scheduled Monument

This document is one in a series of regional registers produced as part of Historic England's national Heritage at Risk programme. The registers for other regions and previous Heritage at Risk publications can be found at historicengland.org.uk/advice/heritage-at-risk/ registers-and-publications/ More information about Historic England's Heritage at Risk programme can be found at historicengland.org.uk/advice/heritage-at-risk/

Heritage at Risk Published November 2022 4th Floor, Cannon Bridge House 25 Dowgate Hill London EC4R 2YA © Copyright Historic England 2022 Product code: HE0076



South West Register 2022