Heritage at **Risk**



North East & Yorkshire Register 2022

Contents

The Register	
Criteria	
Key statistics	VI
Key to the Entries	VII
Entries on the Register by local planning authority	IX
County Durham (UA)	I
Northumberland (UA)	9
Northumberland (NP)	25
Tees Valley	30
Darlington (UA) Hartlepool (UA) Middlesbrough (UA) North York Moors (NP) Redcar and Cleveland (UA) Stockton-on-Tees (UA)	30 31 32 32 32 34
Tyne and Wear	35
Gateshead Newcastle upon Tyne North Tyneside South Tyneside Sunderland	35 37 40 40 41
East Riding of Yorkshire (UA)	43
Kingston upon Hull, City of (UA)	58
North Yorkshire	58
Craven Hambleton Harrogate North York Moors (NP) Richmondshire Ryedale Scarborough Selby Yorkshire Dales (NP)	58 58 61 63 69 72 83 86 89
South Yorkshire	93
Barnsley Doncaster Peak District (NP) Rotherham Sheffield	93 95 99 99 102
West Yorkshire	106
Bradford Calderdale Kirklees Leeds	06 0 4 9

Wakefield124York (UA)126

THE REGISTER

The Heritage at Risk Register includes historic buildings and sites that are at risk of loss through neglect, decay or development, or are vulnerable to becoming so. It includes all types of designated heritage assets, including Conservation Areas, which are designated and assessed by Local Planning Authorities.

The aim of the Register is to focus attention on those places in greatest need. Historic England, in partnership with others, is able to help tackle heritage at risk. We work with owners, friends groups, developers and other stakeholders to find imaginative solutions for historic places and sites at risk across England.

More information about our role, the advice and funding available, and useful <u>publications</u> and <u>guidance</u> is available on our <u>website</u>.

Criteria for inclusion on the Register

RISK ASSESSMENTS

Heritage assets included on the Register are assessed according to the nature of the site. The risk assessment methodologies outlined below are based on factors which can threaten the different types of heritage assets and lead to them becoming at risk.

BUILDINGS AND STRUCTURES

To be considered for inclusion on the Register, buildings or structures must be listed on the National Heritage List for England; and in secular (non-worship) use. And either:

- a grade I or II* listed building, or
- a grade II listed building in London, or
- a structural scheduled monument with upstanding remains.

Buildings or structures are assessed on the basis of condition and, where applicable, occupancy (or use) reflecting the fact that a building which is occupied is generally less vulnerable than one that is not.

Occupancy (or use) is assessed as 'vacant', 'partoccupied', 'occupied', 'not applicable', or occasionally, 'unknown'. Many structures fall into the 'not applicable' category, for example: ruins, walls, gates, headstones or boundary stones.

Condition is assessed as 'very bad', 'poor', 'fair' or 'good'. The condition of buildings or structures on the Register is typically very bad or poor, but can be fair or, very occasionally, good. This reflects the fact that some buildings or structures are vulnerable because they are empty, underused or face redundancy without a new use to secure their future. A few buildings remain on the Register in good condition whilst solutions are being implemented as a reminder of the need for monitoring, and to ensure that repair and re-use are seen through to completion.

Buildings or structures are removed from the Register when they are fully repaired/consolidated, and their future secured either through occupation and use, or through the adoption of appropriate management.

PLACES OF WORSHIP

To be considered for inclusion on the Register, places of worship must be listed grade I, grade II* or grade II on the National Heritage List for England and be used as a public place of worship at least six times a year.

The method used to assess whether a place of worship is at risk is essentially the same as that used to assess other historic buildings or structures (as outlined above), with one important difference: the criterion as to whether a building is occupied is not used as by their nature, places of worship are in use. Places of worship will be assessed as at risk and added to the Register if their condition is assessed to be very bad or poor.

It is often the case that only part of a church building, e.g. the tower or one of the aisles, is in very bad or poor condition, and it then becomes a matter of professional judgement whether this puts the whole building at risk. Usually if a major or a very significant element of a church is considered to be at risk then the judgement is made that the whole building is at risk and it is included in the Register.

Once on the Register, places of worship can move through the condition categories (e.g. from very bad to poor, to fair, even to good) as repairs are implemented and the condition improves, until they are fully repaired and can be removed from the Register. This means that there are some places of worship in good condition on the Register but with outstanding issues still to be resolved at the time when they were assessed.

ARCHAEOLOGY

To be considered for inclusion on the Register, archaeological sites must be designated as scheduled monuments on the National Heritage List for England.

Archaeology assessments cover scheduled earthworks and buried archaeology.

The risk assessment is based on their condition and vulnerability, the trend in their condition, and their likely future vulnerability. A site's condition is expressed in terms of the scale and severity of adverse effects on it, ranging from 'extensive significant problems' to 'minor localised problems'. The trend will also be recorded as 'improving', 'stable', 'declining' or 'unknown'.

Archaeological entries are removed from the Register once sufficient progress has been made to address the identified issues, and a significant reduction in the level of risk has been demonstrated.

PARKS AND GARDENS

To be considered for inclusion on the Register, parks and gardens must be designated as grade I, grade II* or grade II on the National Heritage List for England. Parks and gardens are assessed in terms of their condition and vulnerability, the trend in their condition, and their likely future vulnerability. Steps being taken by owners to address problems are also taken into consideration.

Parks and gardens assessed as being at risk are typically affected by development and neglect. They have frequently been altered by development or are faced with major change. The original function of these landscapes has often changed and divided ownership leads to the loss of their cohesive historic design.

Park and garden entries are removed from the Register once steps have been taken to address issues and positive progress is being made.

BATTLEFIELDS

To be considered for inclusion on the Register, battlefields must be included on the National Heritage List for England. Battlefields deemed to be at risk of loss of cultural significance are included on the Register.

Each battlefield is assessed against four key criteria:

• Landscape readability – is it possible to understand the context of the battle?

- Landscape features are hedgerows, walls and trees which had a significant impact on the battle still in place?
- Archaeological integrity is the archaeology of the battle being disturbed?
- Ambiance are activities such as development having a negative impact on the setting of the site?

Current condition, future vulnerability and trend are all taken into account.

Battlefields are removed from the Register either when damaging activities cease/are managed, or when threats recede due to effective planning.

WRECK SITES

To be considered for inclusion on the Register, wrecks must be designated as protected wreck sites on the National Heritage List for England.

Wreck sites are assessed based on their condition and vulnerability, the trend in their condition, and their likely future vulnerability.

Wrecks are considered to be at risk if there is a significant likelihood of loss or further loss of historical, archaeological or artistic significance from it within the foreseeable future.

Wrecks are vulnerable to both environmental and human impacts. Risks that contribute to inclusion on the Register range from unauthorised access to erosion and fishing damage. The monitoring process ensures that the significance of the site is identified and maintained.

Wrecks are removed from the Register once an appropriate management and monitoring regime is operational.

CONSERVATION AREAS

Once a year Historic England asks every local authority in England to consider the state of its conservation areas and fill in (and update as appropriate) risk assessment questionnaires for those that cause concern or are believed to no longer be at risk.

Conservation areas that are deteriorating or are in very bad or poor condition and not expected to change significantly in the next three years are defined as being at risk.

Categories for condition, vulnerability and trend are included for each conservation area on the Heritage at Risk Register. The approach taken to assess conservation areas at risk has been refined since the first survey in 2008/2009. Conservation areas identified as at risk in 2009 but not reassessed since using the revised methodology are included on the Register but with limited information.

Conservation area entries are removed from the Register once issues have been identified, plans put in place to address them, and positive progress is being made.

THE EFFECT OF COVID-19 ON THE COLLECTION AND COLLATION OF THE STATISTICS USED FOR THE 2022 REGISTERS

Since early 2020, the Covid-19 pandemic has impacted on data collection and collation for both our staff and our local authority colleagues. As there was less disruption during the 2022 reporting year, we have been able to carry out more on-site checks of entries on, additions to and removals from the Register. Where this hasn't been possible deskbased assessments and updates have been carried out.

Key Heritage at Risk Statistics for North East & Yorkshire 2022

BUILDINGS AND STRUCTURES

- Of the 22,516 grade I and II* listed buildings (excluding places of worship) in England, 756 (3.4%) are on the Register. Of the 2,535 listed secular buildings in the North East & Yorkshire, 116 (4.6%) are on the Register. The North East & Yorkshire also has 2 grade I or II* listed secular buildings on the Register which form part of a listed place of worship but are in secular use.
- In addition to this, of the 3,988 scheduled monuments in the North East & Yorkshire, 58 (1.5%) are on the Register assessed as structural scheduled monuments (i.e. using the buildings or structures methodology).
- 14 building or structure entries (including structural scheduled monuments) have been removed from the previous North East & Yorkshire Register (2021) for positive reasons and 5 have been added.

PLACES OF WORSHIP

- Of the 14,792 listed places of worship in England, 919 (6.2%) are on the Register. Of the 1,814 listed places of worship in the North East & Yorkshire 83 (4.6%) are on the Register.
- 2 places of worship entries have been removed from the previous North East & Yorkshire Register (2021) for positive reasons and 4 have been added.

ARCHAEOLOGY

- Of the 19,933 scheduled monuments in England, 1,961 (9.8%) are on the Register assessed as archaeology. Of the 3,988 scheduled monuments in the North East & Yorkshire, 420 (10.5%) are on the Register assessed as archaeology.
- 6 archaeology entries have been removed from the previous North East & Yorkshire Register (2021) for positive reasons, and 6 have been added.

PARKS AND GARDENS

• Of the 1,699 registered parks and gardens in England 104 (6.1%) are on the Register. Of the 182 registered parks and gardens in the North East & Yorkshire, 17 (9.3%) are on the Register. • No park and garden entries have been removed for positive reasons and none have been added to the previous North East & Yorkshire Register (2021).

BATTLEFIELDS

- Of the 47 registered battlefields in England, 3 (6.4%) are on the Register. Of the 13 registered battlefields in the North East & Yorkshire, 3 (23.1%) are on the Register.
- No battlefields entries have been removed for positive reasons or added to the previous North East & Yorkshire Register (2021).

WRECK SITES

• Of the 54 protected wreck sites around England's coast, 4 (7.4%) are on the Register. None of the 3 protected wreck sites in the North East & Yorkshire are on the Register.

CONSERVATION AREAS

- There are 490 conservation areas on the Register across England. Of these, 84 are in the North East & Yorkshire.
- 2 conservation areas have been removed from the previous North East & Yorkshire Register (2021) for positive reasons and 3 have been added.

HISTORIC ENGLAND FUNDING

- £1.13 million in grant was spent on 27 entries (including conservation areas) on the North East & Yorkshire Register during 2021/22.
- In addition, £0.84 million of Covid-19 pandemic recovery funding was spent on 2 entries.

Risk assessments of heritage assets are based on the nature of the site. Buildings and structures include structural scheduled monuments and listed buildings (excluding listed places of worship); archaeology assessments include earthworks and buried archaeology. Please note that some sites may have more than one entry under different risk assessment methodologies, for example if a site has more than one listing for its different elements or if it consists of both buried and structural remains.

2022 HAR data as at 11am 11 July 2022 2021 HAR data as at 12am 19 July 2021

Key to the entries

The Register includes the following risk assessment types:

- Building or structure (for grade I and II* listed Buildings, grade II listed buildings in London and structural scheduled monuments)
- Place of worship (for grade I, II* and II listed buildings)
- Archaeology (for scheduled monuments earthworks and buried archaeology)
- Park and garden (for Registered parks and gardens)
- Battlefield (for Registered battlefields)
- Wreck site (for Protected wreck sites)
- Conservation area (for conservation areas)

(Please note not all assessment types appear in each of the regional registers.)

ORDER OF ENTRIES

Please refer to the 'Contents' page to see the order that the Planning Authorities are presented in.

Please note that Unitary Authorities are ordered under their own names and may not appear in the same section as the other planning authorities in their ceremonial (or former) county.

Sites that straddle more than one local planning authority are included under the lead authority.

Within each planning authority, entries are grouped by risk assessment type in the following order:

- Buildings or structures
- Places of worship
- Archaeology
- Parks and gardens
- Battlefields
- Wreck sites
- Conservation areas

Within each risk assessment type, entries are ordered alphabetically by parish, locality and street/site name (except for conservation areas and protected wreck sites which are ordered by site name only).

DESIGNATION/LISTING

The principal designation/listing type is noted for each entry:

- Listed Building (LB) grade I, II* or II
- Scheduled Monument (SM)
- Registered Park and Garden (RPG) grade I, II* or II
- Registered Battlefield (RB)
- Protected Wreck Site (PWS)
- Conservation Area (CA)

Any other listing types that also apply to the site are also noted (e.g. location within a World Heritage Site (WHS); where a LB or SM is sited within a CA or RPG; or where a CA contains many LBs or SMs).

If an entry is dual designated on the National Heritage List for England (i.e. it is both a listed building and a scheduled monument) the two designations will be joined with an 'and' (e.g. 'Scheduled Monument and Listed Building grade I').

The National Heritage List Entry Number is included for all entries (except conservation areas). If a site has dual list entries, all relevant List Entry Numbers are noted.

CONDITION

For buildings (including places of worship), condition is graded as: 'very bad', 'poor', 'fair' and 'good'.

For sites that cover areas (scheduled monuments – archaeology assessments, parks and gardens, battlefields and wreck sites) one overall condition category is recorded. The category may relate only to the part of the site or monument that is at risk and not the whole site:

- extensive significant problems
- generally unsatisfactory with major localised problems
- generally satisfactory but with significant localised problems
- generally satisfactory but with minor localised problems
- optimal
- unknown (noted for a number of scheduled monuments that are below-ground and where their condition cannot be established)

For conservation areas, condition is categorised as: 'very bad', 'poor', 'fair' and 'optimal'.

If a site has suffered from heritage crime it is noted in the summary. Heritage crime is defined as any offence which harms the heritage asset or its setting and includes arson, graffiti, lead theft and vandalism.

OCCUPANCY/USE

For buildings (excluding places of worship) that can be occupied or have a use, the main vulnerability is vacancy or under-use.

Occupancy (or use) is noted as follows:

- vacant (or not in use)
- part occupied (part in use)
- occupied (in use)
- unknown
- not applicable (for structural scheduled monuments)

VULNERABILITY

Principal vulnerability is noted for archaeology assessments and may relate only to the part of the site that is at risk:

- animal burrowing
- arable ploughing
- coastal erosion
- collapse
- deterioration in need of management
- scrub/tree growth
- visitor erosion

For parks and gardens, battlefields, wreck sites and conservation areas, vulnerability is noted as 'high', 'medium' or 'low'.

PRIORITY CATEGORY

Priority for action is assessed on a scale of A to F, where 'A' is the highest priority for a site which is deteriorating rapidly with no solution to secure its future, and 'F' is the lowest priority.

For buildings and structures and places of worship the following priority categories are used as an indication of trend and as a means of prioritising action:

- A Immediate risk of further rapid deterioration or loss of fabric; no solution agreed
- B Immediate risk of further rapid deterioration or loss of fabric; solution agreed but not yet implemented
- C Slow decay; no solution agreed
- D Slow decay; solution agreed but not yet implemented
- E Under repair or in fair to good repair, but no user identified; or under threat of vacancy with no obvious new user (applicable only to buildings capable of beneficial use)
- F Repair scheme in progress and (where applicable) end use or user identified; or functionally redundant buildings with new use agreed but not yet implemented

For battlefields and wreck sites the following priority categories are used as a means of prioritising action:

- A No action/strategy identified or agreed (where trend is declining or unknown)
- B Action/strategy agreed but not yet implemented (where trend is declining or unknown)
- C No action/strategy identified or agreed (where trend is stable or improving)
- D Action/strategy agreed but not yet implemented (where trend is stable or improving)
- E Monitoring as appropriate (any trend)
- F Action implemented/strategy underway/scheme in progress (any trend)

The priority category for the previous year for the entry is given in brackets, otherwise 'New entry' is noted.

'New entry – re-assessed' indicates an existing site on the Register that has been re-assessed using a different risk assessment methodology and is included on this year's Register under the new assessment type.

TREND

Trend for archaeology entries, parks and gardens, battlefields and wreck sites may relate only to the part of the site that is at risk and is categorised as:

- declining
- stable
- improving
- unknown

For conservation areas trend is categorised as:

- deteriorating
- deteriorating significantly
- no significant change
- improving
- improving significantly
- unknown

OWNERSHIP

A principal ownership category is given for each entry, and if sites are in divided ownership, a 'multiple' ownership category is noted.

CONTACT

This is the member of the Historic England local team who acts as a first point of contact for the case, and to whom enquiries should be addressed.

For conservation areas, the contact is the conservation/planning officer at the relevant local planning authority (indicated by 'LPA').

- CA Conservation Area
- HE Historic England
- NLHF National Lottery Heritage Fund
- LB Listed Building
- LPA Local Planning Authority
- NP National Park
- PWS Protected Wreck Site
- RB Registered Battlefield
- RPG Registered Park and Garden
- SM Scheduled Monument
- UA Unitary Authority
- WHS World Heritage Site

Entries on the Register by local planning authority

Local planning authority	Building and structure entries	Place of worship entries	Archaeology entries	Park and garden entries	Battlefield entries	Wreck site entries	Conservation area entries
COUNTY DURHAM (UA)							
County Durham (UA)	22	4	16		0	0	5
NORTHUMBERLAND (UA)							-
Northumberland (UA)	28	3	62	2	0	0	5
NORTHUMBERLAND (NP)						_	
Northumberland (NP)	0	0	32	0	0	0	0
TEES VALLEY		1					
Darlington (UA)	3	2	0	0	0	0	3
Hartlepool (UA)	0	2	I	0	0	0	4
Middlesbrough (UA)	0	0	0	0	0	0	2
North York Moors (NP)	0	0	I	0	0	0	0
Redcar and Cleveland (UA)	4	I	3	I	0	0	2
Stockton-on-Tees (UA)	2	0	0	0	0	0	0
TYNE AND WEAR		1					
Gateshead	4	1	3	0	0	0	I
Newcastle upon Tyne	5	5	2	2	0	0	0
Northumberland (UA) / Newcastle upon Tyne [†]	0	0	1	0	0	0	0
Newcastle upon Tyne / Gateshead [†]	0	0	0	0	I	0	0
North Tyneside	0	0	0	0	0	0	2
South Tyneside	1	2	0	0	0	0	3
Sunderland	2	3	I	0	0	0	3
Sunderland / Gateshead [†]	1	0	0	0	0	0	0
EAST RIDING OF YORKSHIP	RE (UA)						
East Riding of Yorkshire (UA)	4	7	90	2	0	0	2
KINGSTON UPON HULL, C	ITY OF (UA)	-					
Kingston upon Hull, City of (UA)	0	0	0	0	0	0	2
NORTH YORKSHIRE							
Craven	1	1	0	0	0	0	0
Hambleton	2	2	12	0	0	0	0
Harrogate	2	0	6	2	I	0	0
North York Moors (NP)	4	0	35	0	0	0	0
Richmondshire	7	0	10	0	0	0	I
Ryedale	10	4	58	I	0	0	0
Scarborough	I	2	10	I	0	0	5
Selby	4	1	16	0	0	0	2
Yorkshire Dales (NP)	4	I	6	0	0	0	2
CUMBRIA							
Yorkshire Dales (NP)	3	0	3	0	0	0	1
SOUTH YORKSHIRE							
Barnsley	5	2	4	0	0	0	1
Barnsley / Rotherham [†]	0	0	I	0	0	0	0
Doncaster	2	7	9	0	0	0	7
Peak District (NP)	0	0	3	0	0	0	0
Rotherham	5	0	7	0	0	0	3
Sheffield	7	4	6	2	0	0	4
WEST YORKSHIRE							
Bradford	5	7	2		0	0	11
Bradford / Kirklees / Leeds [†]	0	0	0	0	I	0	0
Calderdale	12	5	5	0	0	0	3
Kirklees	8	10	3	0	0	0	4

Local planning authority	Building and structure entries	Place of worship entries	Archaeology entries	Park and garden entries	Battlefield entries	Wreck site entries	Conservation area entries
Leeds / Harrogate [†]	0	0	I	0	0	0	0
Leeds / Selby [†]	0	0	I	0	0	0	0
Wakefield	5	I	5	0	0	0	I
YORK (UA)							
York (UA)	1		0	0	0	0	0
TOTAL	176	83	420	17	3	0	84
[†] Sites that cross local planni	ng authority boundar	es.					

^T Sites that cross local planning authority boundaries

OWNER TYPE:

SITE NAME:

DESIGNATION:

CONDITION:

OCCUPANCY:

OWNER TYPE:

D

Е

PRIORITY CATEGORY:

LIST ENTRY NUMBER:

LIST ENTRY NUMBER:

COUNTY DURHAM (UA)

	9				
	SITE NAME:	No.4, and castle wall incorporated, North Bailey	The castle walls in this section are of varying periods, from the medieval through to modern repair. The walls are in a		
	DESIGNATION:	Listed Building grade II*, CA	poor condition, with open joints, eroding foundations and structural cracks. Management of the walls is impeded by		
	CONDITION:	Poor	difficulty of access. A Historic England grant towards project development was completed in 2019 and a detailed		
	OCCUPANCY:	Occupied/in use	scheme for repair has been prepared.		
	PRIORITY CATEGORY:	B (B)			
	OWNER TYPE:	Charity (non-heritage)			
		, (
© Historic England	LIST ENTRY NUMBER:	1121421	Contact: Sara Rushton 0191 4031642		
© Historic England	LIST ENTRY NUMBER:	1121421	Contact: Sara Rushton 0191 4031642		
© Historic England	LIST ENTRY NUMBER:	UI21421 Durham Prison Officers' Club, ('The Tithe Barn'), Hallgarth Street, Durham	C15 granary building, erroneously known as 'The Tithe Barn', forming part of an important group of medieval farm buildings. The building lies outside the secure perimeter of		
© Historic England		Durham Prison Officers' Club, ('The Tithe Barn'), Hallgarth	CI5 granary building, erroneously known as 'The Tithe Barn', forming part of an important group of medieval farm		
© Historic England	SITE NAME:	Durham Prison Officers' Club, ('The Tithe Barn'), Hallgarth Street, Durham	C15 granary building, erroneously known as 'The Tithe Barn', forming part of an important group of medieval farm buildings. The building lies outside the secure perimeter of the adjoining prison and is used as part of the Prison Officers' Club. The roof, stonework and close-studded upper floor require attention. Repointing of the barn has		
© Historic England	SITE NAME: DESIGNATION:	Durham Prison Officers' Club, ('The Tithe Barn'), Hallgarth Street, Durham Listed Building grade II*, CA	C15 granary building, erroneously known as 'The Tithe Barn', forming part of an important group of medieval farm buildings. The building lies outside the secure perimeter of the adjoining prison and is used as part of the Prison Officers' Club. The roof, stonework and close-studded		

Government or agency

Charity (non-heritage)

1322845

Prebends Bridge, Durham and

1120616

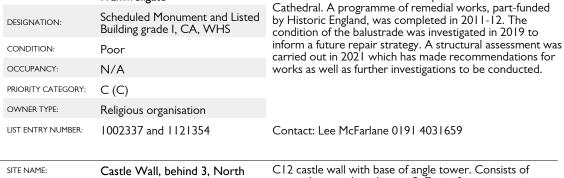
Framwellgate

© Historic England



© Historic England





coursed squared sandstone. Suffering from progressive Bailey, Durham and collapse of wall face and the core requires urgent attention Framwellgate to avoid further substantial failure. A Historic England grant Listed Building grade I, CA towards project development was completed in 2019 and a detailed scheme for repair has been prepared. Very bad N/A B (B)

Contact: Sara Rushton 0191 4031642

Contact: Maria Carballeira 0191 4031650

Bridge over the River Wear designed in 1772-8 by George

Nicholson for the Dean and Chapter of Durham

© Niven Architects



SITE NAME:	Lamb Bridge, Lambton Park, Bournmoor / North Lodge	Ashlar sandstone bridge over the River Wear. Built in 1819 by Ignatius Bonomi for John Lambton, first Earl of Durham.
DESIGNATION:	Listed Building grade II*, RPG grade II	The bridge has structural distortions that are causing concern about its stability. Some works have been undertaken, including on-going structural monitoring. A
CONDITION:	Very bad	substantive repair programme has yet to be undertaken but options are now being explored to help secure the
OCCUPANCY:	N/A	long-term future of the various historic buildings and
PRIORITY CATEGORY:	B (B)	structures on the estate.
OWNER TYPE:	Private	
LIST ENTRY NUMBER:	1120952	Contact: Rosa Teira Paz 0191 4031620

© Historic England

PRIORITY CATEGORIES

- Immediate risk of further rapid deterioration or loss of fabric; no
- solution agreed. Immediate risk of further rapid В deterioration or loss of fabric; solution agreed but not yet implemented.
- C Slow decay; no solution agreed.
- Slow decay; solution agreed but $\ \ F$ not yet implemented.
- Under repair or in fair to good repair, but no user identified; or under threat of vacancy with no obvious new user (applicable only to buildings capable of beneficial use).

Repair scheme in progress and (where applicable) end use or user identified; or functionally redundant buildings with new use agreed but not yet implemented.

NOTE Last year's priority category is shown in brackets (otherwise, New Entry is noted).

- Conservation Area Listed Building CA LB
- I PA
- Local Planning Authority National Park NP
- RPG Registered Park and Garden Scheduled Monument
- SM UÁ
- Unitary Authority World Heritage Site WHS

HERITAGE AT RISK 2022 / NORTH	I EAST AND YORKSHIR	E / COUNTY DURHAM (UA)	
	SITE NAME:	Brancepeth Castle, Brancepeth	Brancepeth Castle is a medieval fortress, greatly enlarged in
and the	DESIGNATION:	Listed Building grade I, RPG grade II, CA	the CI9 by architects John Paterson and (later) Anthony Salvin. It was occupied by the army during World War II and then by glassware makers, J A Joblings. Parts of the
	CONDITION:	Poor	building are currently occupied while others are used for events. Urgent repair works were completed in 2018. CRF
	OCCUPANCY:	Part occupied/part in use	grants have allowed repairs to sash windows in the Billiard
Carlo and Carlos and	PRIORITY CATEGORY:	D (D)	Room and Constable Tower and renewed the roof coverings to the Grand Stair and Entrance Hall, Russell
	OWNER TYPE:	Private	Tower and Junction Rooms. Some roof areas still remain at risk.
© Historic England	LIST ENTRY NUMBER:	1159012	Contact: Rosa Teira Paz 0191 4031620
18 22	SITE NAME:	Hedleyhill Colliery coke works, 500 metres south west of Hazlet House, Brandon and Byshottles / Hedleyhope	C18-C19 lines of brick-built coke ovens. Many bricks have been dislodged by livestock sheltering within the ovens. Livestock has also eroded the grassy banks between each oven and established tree growth occurs along the entire
Bush-	DESIGNATION:	Scheduled Monument	structure.
	CONDITION:	Very bad	
Sector Sector	OCCUPANCY:	N/A	
	PRIORITY CATEGORY:	A (A)	
© Historic England	OWNER TYPE:	Private	
	LIST ENTRY NUMBER:	1018230	Contact: Tom Gledhill 0191 4031623
	SITE NAME:	Church, 50 metres north east	Medieval former church with nave dating back to late CII
		of Croxdale Hall, Croxdale Hall, Croxdale and Hett	and chancel to late C12, on the Croxdale Estate. Altered in later centuries but Norman south doorway contains the original door with iron hinges. Planning approval was
	DESIGNATION:	Scheduled Monument and Listed Buildings - I grade I; I grade II, RPG grade II*, CA	granted in 2021 for change of use to a civil wedding venue and repair works were undertaken with a grant from the Covid-19 Emergency Heritage at Risk Response Fund (roof
	CONDITION:	Poor	abutments; masonry repair; lime washing and repairs to the ceiling). There are still unresolved damp issues currently
	OCCUPANCY:	Vacant/not in use	being investigated.
© Historic England	PRIORITY CATEGORY:	D (C)	
	OWNER TYPE:	Private	
	LIST ENTRY NUMBER:	1019820 and 1120740; 1120741	Contact: Maria Carballeira 0191 4031650
111	SITE NAME:	Ushaw Home Farm, main block and wall attached, Esh	Part of a planned farm, constructed 1851-2 to designs by Joseph Hansom. Of three storeys, the main range is built
1	DESIGNATION:	Listed Building grade II*	into the bankside so that the lower two floors have ground level access. Two attached side wings and a projecting
	CONDITION:	Poor	central bay create an E-shaped plan. Many original internal features survive. There is general deterioration to most
11111	OCCUPANCY:	Vacant/not in use	external elements, including missing or displaced verge
	PRIORITY CATEGORY:	A (A)	stones to some gable ends, defective rainwater goods and cracking to masonry walls. Many areas of slipped or
	OWNER TYPE:	Charity (non-heritage)	displaced roof slates are allowing the ingress of rainwater.
© Historic England	LIST ENTRY NUMBER:	1185963	Contact: Maria Carballeira 0191 4031650
	SITE NAME:	Former Junior Seminary Chapel of St Aloysius, Ushaw College, Ushaw, Esh	Former Roman Catholic junior seminary chapel of 1857-59 by Edward W Pugin in the Gothic Revival style. Temporary urgent repairs were undertaken at the end of 2015 to stop
	DESIGNATION:	Listed Building grade II* Poor	significant water ingress caused by heritage crime. Discussions are in progress to define an economically viable strategy for the site as a whole and to ensure the
	OCCUPANCY:	Vacant/not in use	early completion of a substantive phase of permanent repairs to the chapel.
	PRIORITY CATEGORY:		
	OWNER TYPE:	A (A) Charity (non-heritage)	
© Historic England	LIST ENTRY NUMBER:	l 299434	Contact: Maria Carballeira 0191 4031650
	LIST ENTRY NOTIBER:		Contact. Maria CarDallell a 0171 4031030

PRIORITY CATEGORIES

- Immediate risk of further rapid deterioration or loss of fabric; no А
- B Immediate risk of further rapid deterioration or loss of fabric; solution agreed.
 C Slow decay; no solution agreed.
- D Slow decay; solution agreed but F not yet implemented.
 E Under repair or in fair to good repair, but no user identified; or under threat of vacancy with no obvious new user (applicable only to buildings capable of beneficial use)

use).

Repair scheme in progress and (where applicable) end use or user identified; or functionally redundant buildings with new use agreed but not yet implemented.

NOTE Last year's priority category is shown in brackets (otherwise, New Entry is noted).

- CA Conservation Area LB Listed Building LPA Local Planning Authon NP National Park RPG Registered Park and 0 SM Scheduled Monumen UA Unitary Authority WHS World Heritage Site

 - Conservation Area Listed Building Local Planning Authority National Park Registered Park and Garden Scheduled Monument

SITE NAME:	Medieval chapel at Harbour House Farm, Plawsworth, Kimblesworth and Plawsworth	Former chapel. A rare survival of a private manorial chapel dating to the C13-C14. A buttress was built in 2008 to support the leaning southern wall; however, further
DESIGNATION:	Scheduled Monument and Listed Building grade II	consolidation and repointing work is required.
CONDITION:	Poor	
OCCUPANCY:	N/A	
PRIORITY CATEGORY:	C (C)	
OWNER TYPE:	Private	
LIST ENTRY NUMBER:	1002325 and 1120959	Contact: Tom Gledhill 0191 4031623

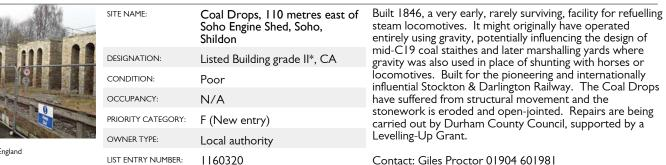


SITE NAME:	Church of St Mary, Rokeby, Rokeby	Former parish church, consecrated in 1778 with the chancel added in 1877. It stands on high ground within
DESIGNATION:	Listed Building grade II*, RPG grade II*	Rokeby Park (registered grade II*) and just 30 metres from the A66. The building has been subject to multiple instances of heritage crime leading to water ingress issues,
CONDITION:	Fair	which have now been resolved for the short-term.
OCCUPANCY:	Part occupied/part in use	
PRIORITY CATEGORY:	C (C)	
OWNER TYPE:	Private	
LIST ENTRY NUMBER:	2 673	Contact: Maria Carballeira 0191 4031650

© Historic England



Late-medieval gateway to grade I medieval fortified manor SITE NAME: Gateway, Mortham Tower, house, set within landscaped Rokeby Park (registered Rokeby grade II*). There is structural movement in the gateway. A Listed Building grade I, RPG support scaffold has been installed due to safety concerns. DESIGNATION: grade II* The flanking courtyard walls are also showing signs of deterioration with some invasive plant growth. CONDITION: Poor N/A OCCUPANCY: PRIORITY CATEGORY: C (C) OWNER TYPE: Private LIST ENTRY NUMBER: 1160832 Contact: Maria Carballeira 0191 4031650



© Historic England

© Historic England



D

Е

SITE NAME:	Sherburn House Bridge, Shincliffe	Medieval stone bridge dating from 1335 but upper part rebuilt at unknown later date. Tree growth and water
DESIGNATION:	Scheduled Monument, CA	ingress has started to push out masonry, as evidenced by pronounced gaps running throughout the structure.
CONDITION:	Very bad	Drainage channels empty adjacent to the bridge abutments and this compounds the ongoing erosion.
OCCUPANCY:	N/A	
PRIORITY CATEGORY:	A (A)	
OWNER TYPE:	Private	
LIST ENTRY NUMBER:	1002341	Contact: Tom Gledhill 0191 4031623

PRIORITY CATEGORIES

© Historic England Archive

- Immediate risk of further rapid deterioration or loss of fabric; no
- solution agreed. Immediate risk of further rapid В deterioration or loss of fabric; solution agreed but not yet implemented.
- С Slow decay; no solution agreed.
- Slow decay; solution agreed but F not yet implemented.
- Under repair or in fair to good repair, but no user identified; or under threat of vacancy with no obvious new user (applicable only to buildings capable of beneficial use)

Repair scheme in progress and (where applicable) end use or user identified; or functionally redundant buildings with new use agreed but not yet implemented.

NOTE Last year's priority category is shown in brackets (otherwise. New Entry is noted).

- Conservation Area Listed Building LB
- I PA
- Local Planning Authority National Park NP
- Registered Park and Garden Scheduled Monument RPG
- SM ΪA
- Unitary Authority World Heritage Site WHS

The second	SITE NAME:	Brandon Walls lead mine, Stanhope	Mid-C19 lead mining complex situated on the east bank of the Rookhope Burn. The site was abandoned around 190			
四十十	DESIGNATION:	Scheduled Monument	and some elements of the complex are now in need of conservation action.			
	CONDITION:	Poor				
	OCCUPANCY:	Vacant/not in use				
	PRIORITY CATEGORY:	C (C)				
103 M	OWNER TYPE:	Private				
	LIST ENTRY NUMBER:	1015831	Contact: Tom Gledhill 0191 4031623			

© Historic England

© Historic England

1	SITE NAME:	Westgate Primitive Methodist	Former Primitive Methodist chapel, with attached			
	LIST ENTRY NUMBER:	1015828 and 1231495; 1231496; 1231634; 1231675; 1278086; 1278087	Contact: Tom Gledhill 0191 4031623			
	OWNER TYPE:	Private				
	PRIORITY CATEGORY:	A (A)				
	OCCUPANCY:	N/A				
	CONDITION:	Very bad				
	DESIGNATION:	Scheduled Monument and Listed Buildings - 6 grade II	the necessary repair works has yet to be identified.			
	SITE NAME:	Middle Level lead mine, Greenlaws, Daddry Shield, Stanhope	C18 and C19 lead mine suffering from extensive flood damage and erosion problems. A Conservation Management Plan has been prepared. Funding to delive			

APP F	SITE NAME:	Westgate Primitive Methodist Chapel, Westgate, Stanhope	Former Primitive Methodist chapel, with attached schoolroom, constructed in 1871 to the design of George
	DESIGNATION:	Listed Building grade II*, CA	Race Junior & Atkinson and incorporating parts of an earlier C19 chapel. Investigative works and urgent repairs,
	CONDITION:	Fair	part-funded by Historic England, were completed in 2013. While an agreed viable use for the chapel and schoolroom
	OCCUPANCY:	Vacant/not in use	has yet to be found, an updated condition assessment and
	PRIORITY CATEGORY:	E (E)	conservation statement have been prepared to help infor a management plan. Urgent roof repairs were carried ou
	OWNER TYPE:	Charity (heritage)	in 2017 with funding from Historic England.
© Historic England	LIST ENTRY NUMBER:	1232510	Contact: Tom Gledhill 0191 4031623

	SITE NAME:	Coke ovens at Inkerman Farm, Tow Law / Cornsay	Post-medieval beehive coke ovens. The management of the site was reviewed in 1998 with the involvement of Tow
	DESIGNATION:	Scheduled Monument	Law Town Council, which had a local heritage initiative. Historic England grant-aided the consolidation works,
	CONDITION:	Poor	excavation and recording of finds. The initial repair
	OCCUPANCY:	N/A	programme is complete and half of the site is now open to the public. However, consolidation of the rest of the site is
	PRIORITY CATEGORY:	C (C)	still required.
Per John II	OWNER TYPE:	Private	
	LIST ENTRY NUMBER:	1018228	Contact: Tom Gledhill 0191 4031623

© Historic England



Stat Ma	SITE NAME:	Clock Tower, Windlestone Hall, Windlestone Park, Windlestone	Early-C19 clock tower and stables gateway by Ignatius Bonomi. The cupola was repaired with a Historic England grant in 1989, but stonework repairs and general
	DESIGNATION:	Listed Building grade II*, RPG grade II, CA	maintenance are now needed. The clock faces have been removed.
	CONDITION:	Poor	
	OCCUPANCY:	N/A	
	PRIORITY CATEGORY:	C (C)	
	OWNER TYPE:	Private	
	LIST ENTRY NUMBER:	1160369	Contact: Martin Lowe 0191 4031653

PRIORITY CATEGORIES

© Historic England Archive

- Immediate risk of further rapid deterioration or loss of fabric; no А
- В
- Immediate risk of further rapid deterioration or loss of fabric; solution agreed but not yet implemented.
- C Slow decay; no solution agreed.
- Slow decay; solution agreed but F not yet implemented. Under repair or in fair to good repair, but no user identified; or under threat of vacancy with no obvious new user (applicable only to buildings capable of beneficial use)

D

Е

use).

Repair scheme in progress and (where applicable) end use or user identified; or functionally redundant buildings with new use agreed but not yet implemented.

NOTE Last year's priority category is shown in brackets (otherwise, New Entry is noted).

- CA LB LPA NP RPG SM
- Conservation Area Listed Building Local Planning Authority National Park Registered Park and Garden Scheduled Monument

 - UA Unitary Authority WHS World Heritage Site

	SITE NAME:	Windlestone Hall, Windlestone Park, Windlestone	Large house, circa 1835, by Ignatius Bonomi for Sir Robert Johnson Eden. Surrounded by gardens and parkland and a
	DESIGNATION:	Listed Building grade II*, RPG grade II, CA	cluster of estate buildings, including stables. Roof repairs undertaken and further repair underway with an end use identified.
	CONDITION:	Poor	
	OCCUPANCY:	Vacant/not in use	
	PRIORITY CATEGORY:	F (F)	
and the second sec	OWNER TYPE:	Private	
and	LIST ENTRY NUMBER:	1160327	Contact: Martin Lowe 0191 4031653

A	SITE NAME:	Harperley Working Camp, World War II Prisoner of War camp at Craigside, Wolsingham	A very rare surviving example of a World War II Prisoner of War camp. Used by both German and Italian prisoners of war. 85% of original buildings are in roofed condition
	DESIGNATION:	Scheduled Monument	and wall paintings and internal fittings have also survived. Following a series of investigative surveys, a programme of
	CONDITION:	Very bad	conservation works, funded by Historic England, commenced in 2011. A second phase of work to the
	OCCUPANCY:	Part occupied/part in use	canteen and theatre was completed in 2013. Discussions
	PRIORITY CATEGORY:	A (A)	continue with the owner to agree a programme of work to maintain the site subject to agreeing details and securing
	OWNER TYPE:	Private	funding.
oric England Archive	LIST ENTRY NUMBER:	1020730	Contact: Lee McFarlane 0191 4031659

	SITE NAME:	Christ Church, Church Street, Consett	Christ Church was built in 1866 in a distinctive Neo- Norman style. It has a squat west tower and semicircular
THE BE	DESIGNATION:	Listed Place of Worship grade II	chancel. The tower is in need of a comprehensive programme of repairs due to open cracks, voids and
171	CONDITION:	Poor	eroded pointing.
To De	PRIORITY CATEGORY:	B (D)	
	OWNER TYPE:	Religious organisation	
	LIST ENTRY NUMBER:	1242728	Contact: Maria Carballeira 0191 4031650

© Historic England

1

© Historic Englar

© Histo

	SITE NAME:	Church of St Ives, Leadgate, Consett	A large stone church of 1865-8 by the architect, Charles Hodgson Fowler. Roofing works were completed in 2017
- Aller L	DESIGNATION:	Listed Place of Worship grade II	with a Listed Places of Worship Roof Repairs Grant. There is structural movement at the east end of the building.
TE STREET	CONDITION:	Very bad	together with open joints and deep pockets of stone erosion to other areas of external walling. Investigatory
	PRIORITY CATEGORY:	B (C)	works are being undertaken and funding options are being
	OWNER TYPE:	Religious organisation	explored for urgent repairs.
	LIST ENTRY NUMBER:	1240559	Contact: Maria Carballeira 0191 4031650

© Historic England



SITE NAME:	Church of St Anne, Market Place, Bishop Auckland	Church of 1846-8 by William Thompson, on the site of a medieval chapel. Tall aisled nave with clerestory windows,
DESIGNATION:	Listed Place of Worship grade II, CA	gabled south porch and distinctive west belfry. Chancel with organ chamber and vestry. A first phase of repairs (north roof slopes) was completed in 2015 with funding
CONDITION:	Poor	rom the National Lottery Heritage Fund and Historic England. Funding to enable a second phase of repairs
PRIORITY CATEGORY:	C (D)	(south roof slopes and high-level masonry) is being
OWNER TYPE:	Religious organisation	pursued. Discussions are on-going regarding an internal flexible layout. The site is in the Bishop Auckland Heritage
LIST ENTRY NUMBER:	1292201	Action Zone.

© Historic England

Contact: Maria Carballeira 0191 4031650

PRIORITY CATEGORIES

- Immediate risk of further rapid deterioration or loss of fabric; no А
- Immediate risk of further rapid deterioration or loss of fabric; solution agreed but not yet В implemented.
- C Slow decay; no solution agreed.

 D Slow decay; solution agreed but F not yet implemented.
 E Under repair or in fair to good repair, but no user identified; or under threat of vacancy with no obvious new user (applicable only to buildings capable of beneficial use) use).

Repair scheme in progress and (where applicable) end use or user identified; or functionally redundant buildings with new use agreed but not yet implemented.

NOTE Last year's priority category is shown in brackets (otherwise, New Entry is noted).

- CA LB LPA NP RPG SM
- Conservation Area Listed Building Local Planning Authority National Park Registered Park and Garden Scheduled Monument

- UA Unitary Authority WHS World Heritage Site

	SITE NAME:	Church of St Mary, Town End, Middleton in Teesdale	The present church was built in 1878 on the site of an earlier building. Repair works to defective gutters and
	DESIGNATION:	Listed Place of Worship grade II, CA	downpipes, together with leaking gable coping stones and other roof details, were completed in 2018 to stop water ingress into the fabric. Internal lighting has been renewed
	CONDITION:	Poor	but redecoration has not been completed due to the discovery of a major outbreak of dry rot to the floor.
AND AND AND	PRIORITY CATEGORY:	C (D)	Discussions are underway to agree a repair and use
	OWNER TYPE:	Religious organisation	strategy that will guarantee the long-term future of the building; funding options are being explored.
	LIST ENTRY NUMBER:	1322768	Contact: Maria Carballeira 0191 4031650

© Historic England

SITE NAME:	Derwentcote steel cementation furnace, iron finery	forge and drift co	al mine
DESIGNATION:	Scheduled Monument, LB grade I	LIST ENTRY NUMBER:	1015522
CONDITION:	Generally unsatisfactory with major localised problems	TREND:	Stable
PRINCIPAL VULNERABILITY:	Plant growth	NEW ENTRY?:	No
OWNER TYPE:	English Heritage	CONTACT:	Tom Gledhill 0191 4031623
SITE NAME:	Barnard Castle: ringwork, shell keep castle, chapel a	and dovecote, Barr	nard Castle
DESIGNATION:	Scheduled Monument, 2 LBs, CA	LIST ENTRY NUMBER:	1007505
CONDITION:	Generally satisfactory but with significant localised problems	TREND:	Declining
PRINCIPAL VULNERABILITY:	Deterioration - in need of management	NEW ENTRY?:	No
OWNER TYPE:	Private, multiple owners	CONTACT:	Tom Gledhill 0191 4031623
SITE NAME:	Ring cairn 350 metres east of Haythwaite, Barningh	am Moor, Barningl	nam
DESIGNATION:	Scheduled Monument	LIST ENTRY NUMBER:	1017424
CONDITION:	Generally unsatisfactory with major localised problems	TREND:	Declining
PRINCIPAL VULNERABILITY:	Plant growth	NEW ENTRY?:	No
OWNER TYPE:	Private	CONTACT:	Tom Gledhill 0191 4031623
SITE NAME:	Grange and chapel, Bear Park, Bearpark		
DESIGNATION:	Scheduled Monument, LB grade II	LIST ENTRY NUMBER:	1002346
CONDITION:	Generally satisfactory but with significant localised problems	TREND:	Declining
PRINCIPAL VULNERABILITY:	Vandalism	NEW ENTRY?:	No
OWNER TYPE:	Local authority	CONTACT:	Tom Gledhill 0191 4031623
SITE NAME:	Enclosures and industrial workings on Cockfield Fel Softley	l, Cockfield / Even	wood and Barony / Lynesack and
DESIGNATION:	Scheduled Monument, 2 CAs	LIST ENTRY NUMBER:	1002314
CONDITION:	Generally satisfactory but with significant localised problems	TREND:	Declining
PRINCIPAL VULNERABILITY:	Collapse	NEW ENTRY?:	No
OWNER TYPE:	Mixed, multiple owners	CONTACT:	Lee McFarlane 0191 4031659
SITE NAME:	Remains of the Stockton and Darlington Railway, Et	herley / Shildon / Y	West Auckland
designation:	Scheduled Monument and Listed Buildings - 2 grade II, part in CA	LIST ENTRY NUMBER:	1002315 and 1159141; 1160402
CONDITION:	Extensive significant problems	TREND:	Improving
PRINCIPAL VULNERABILITY:	Deterioration - in need of management	NEW ENTRY?:	No
OWNER TYPE:	Mixed, multiple owners	CONTACT:	Lee McFarlane 0191 4031659

PRIORITY CATEGORIES

Immediate risk of further rapid deterioration or loss of fabric; no А

Immediate risk of further rapid deterioration or loss of fabric; solution agreed but not yet В

implemented. C Slow decay; no solution agreed.

D Slow decay; solution agreed but F not yet implemented.
 E Under repair or in fair to good repair, but no user identified; or under threat of vacancy with no obvious new user (applicable only to buildings capable of beneficial use)

use).

Repair scheme in progress and (where applicable) end use or user identified; or functionally redundant buildings with new use agreed but not yet implemented.

NOTE Last year's priority category is shown in brackets (otherwise, New Entry is noted).

- CA Conservation Area LB Listed Building LPA Local Planning Authon NP National Park RPG Registered Park and 0 SM Scheduled Monumen UA Unitary Authority WHS World Heritage Site
 - Conservation Area Listed Building Local Planning Authority National Park Registered Park and Garden Scheduled Monument

SITE NAME:	Roman period native settlement at Calf Holm, imm	nediately west of D	ine Holm Scar, Forest and Frith
DESIGNATION:	Scheduled Monument	LIST ENTRY NUMBER:	1019162
CONDITION:	Generally satisfactory but with significant localised problems	TREND:	Declining
PRINCIPAL VULNERABILITY:	Scrub/tree growth	NEW ENTRY?:	No
OWNER TYPE:	Private	CONTACT:	Tom Gledhill 0191 4031623
SITE NAME:	Roman period native settlement and a bloomery 1	60 metres north w	est of Bleabeck Force, Holwick
DESIGNATION:	Scheduled Monument	LIST ENTRY NUMBER:	1017120
CONDITION:	Generally unsatisfactory with major localised problems	TREND:	Declining
PRINCIPAL VULNERABILITY:	Plant growth	NEW ENTRY?:	No
OWNER TYPE:	Private	CONTACT:	Tom Gledhill 0191 4031623
SITE NAME:	Two Romano-British hut circles and three shielings Holwick	s on Holwick Scars,	, 250 metres south of Hungry Hall,
DESIGNATION:	Scheduled Monument	LIST ENTRY NUMBER:	1019455
CONDITION:	Generally satisfactory but with significant localised problems	TREND:	Declining
PRINCIPAL VULNERABILITY:	Plant growth	NEW ENTRY?:	No
OWNER TYPE:	Private	CONTACT:	Tom Gledhill 0191 4031623
SITE NAME:	Lanchester Roman fort (Longovicium), Lanchester		
DESIGNATION:	Scheduled Monument	LIST ENTRY NUMBER:	1002361
CONDITION:	Generally satisfactory but with significant localised problems	TREND:	Unknown
PRINCIPAL VULNERABILITY:	Arable ploughing	NEW ENTRY?:	No
OWNER TYPE:	Mixed, multiple owners	CONTACT:	Tom Gledhill 0191 4031623
SITE NAME:	Area of carved bedrock, 120 metres south of The	Rigg, Lartington	
DESIGNATION:	Scheduled Monument	LIST ENTRY NUMBER:	1018253
CONDITION:	Generally unsatisfactory with major localised problems	TREND:	Declining
PRINCIPAL VULNERABILITY:	Natural erosion - extensive	NEW ENTRY?:	No
OWNER TYPE:	Private	CONTACT:	Tom Gledhill 0191 4031623
SITE NAME:	Carved bedrock with cups and grooves, 170 metre	es south east of The	e Rigg, Lartington
DESIGNATION:	Scheduled Monument	LIST ENTRY NUMBER:	1018251
CONDITION:	Generally unsatisfactory with major localised problems	TREND:	Declining
PRINCIPAL VULNERABILITY:	Natural erosion - extensive	NEW ENTRY?:	No
OWNER TYPE:	Private	CONTACT:	Tom Gledhill 0191 4031623
SITE NAME:	Cup, ring and groove-marked rock 170 metres sou	ith west of West L	oups's, Cotherstone Moor, Lartingtor
DESIGNATION:	Scheduled Monument	LIST ENTRY NUMBER:	1016595
CONDITION:	Generally satisfactory but with significant localised problems	TREND:	Stable
PRINCIPAL VULNERABILITY:	Natural erosion - moderate	NEW ENTRY?:	No
OWNER TYPE:	Private	CONTACT:	Tom Gledhill 0191 4031623

PRIORITY CATEGORIES

Immediate risk of further rapid deterioration or loss of fabric; no А

- Immediate risk of further rapid deterioration or loss of fabric; solution agreed but not yet В
- implemented. C Slow decay; no solution agreed.

 D Slow decay; solution agreed but F not yet implemented.
 E Under repair or in fair to good repair, but no user identified; or under threat of vacancy with no obvious new user (applicable only to buildings capable of beneficial use) use).

Repair scheme in progress and (where applicable) end use or user identified; or functionally redundant buildings with new use agreed but not yet implemented.

NOTE Last year's priority category is shown in brackets (otherwise, New Entry is noted).

- CA Conservation Area LB Listed Building LPA Local Planning Authon NP National Park RPG Registered Park and 0 SM Scheduled Monumen UA Unitary Authority WHS World Heritage Site
- Conservation Area Listed Building Local Planning Authority National Park Registered Park and Garden Scheduled Monument

SITE NAME:	Four areas of car	ving on a rock outcrop 200 metre	s south west of Th	e Rigg, Lartington
DESIGNATION:	Scheduled Monur	ment	LIST ENTRY NUMBER:	1018250
CONDITION:	Generally unsatis [.] problems	factory with major localised	TREND:	Declining
PRINCIPAL VULNERABILITY:	Natural erosion -	extensive	NEW ENTRY?:	No
OWNER TYPE:	Private		CONTACT:	Tom Gledhill 0191 4031623
SITE NAME:	Pike Law lead hu	shes and mines, Newbiggin / Fores	t and Frith	
DESIGNATION:	Scheduled Monur	nent	LIST ENTRY NUMBER:	1015835
CONDITION:	Generally satisfac problems	tory but with significant localised	TREND:	Declining
PRINCIPAL VULNERABILITY:	Animal burrowing	g - extensive	NEW ENTRY?:	No
OWNER TYPE:	Private		CONTACT:	Tom Gledhill 0191 4031623
SITE NAME:	Park Level lead n	nine with ore works on Killhope B	urn, Stanhope	
DESIGNATION:	Scheduled Monur	ment, 5 LBs	LIST ENTRY NUMBER:	1015853
CONDITION:	Generally satisfac problems	tory but with significant localised	TREND:	Declining
PRINCIPAL VULNERABILITY:	Deterioration - ir	n need of management	NEW ENTRY?:	No
OWNER TYPE:	Local authority		CONTACT:	Tom Gledhill 0191 4031623
	SITE NAME:	Croxdale Hall, Croxdale and Hett	A late-C18 walled garden accompanying a courset in parkland of early to mid-C18 origin. The	
	DESIGNATION: grade II*, 17 LBs, 2 SMs, part in CA the C15. Maintenance of the g recent years and the water bo		is been the seat of the Salvin family since nance of the gardens has fallen back in the water bodies are in poor and	
Call of Balling	CONDITION:	Generally unsatisfactory with major localised problems	deteriorating condition. The notable 'cranked' wall the orangery are in an advanced state of decay. His England has carried out recent research into the significance of the walled garden.	
	VULNERABILITY:	Medium		
) Historic England	TREND:	Declining		
Ŭ	NEW ENTRY ?:	No		
	OWNER TYPE:	Private		
	LIST ENTRY NUMBER:	1001271	Contact: Chris M	1ayes 0191 4031646
SITE NAME:	Annfield Plain, St	•		
DESIGNATION:	Conservation Are	ea, 2 LBs	NEW ENTRY?:	No
CONDITION:	Very bad		TREND:	No significant change
VULNERABILITY:	High		CONTACT:	David Sparkes (LPA) 03000 267125
	High Bishop Auckland		CONTACT:	David Sparkes (LPA) 03000 267125
VULNERABILITY: SITE NAME: DESIGNATION:	Bishop Auckland	ea, 73 LBs, part in RPG grade II*, 2	CONTACT: NEW ENTRY?:	David Sparkes (LPA) 03000 267125 No
SITE NAME:	Bishop Auckland Conservation Are	ea, 73 LBs, part in RPG grade II*, 2		
SITE NAME: DESIGNATION:	Bishop Auckland Conservation Are SMs	ea, 73 LBs, part in RPG grade II*, 2	NEW ENTRY?:	No
SITE NAME: DESIGNATION: CONDITION:	Bishop Auckland Conservation Are SMs Very bad	ea, 73 LBs, part in RPG grade II*, 2	NEW ENTRY?: TREND:	No Improving significantly
SITE NAME: DESIGNATION: CONDITION: VULNERABILITY:	Bishop Auckland Conservation Are SMs Very bad Medium Cockfield	ea, 73 LBs, part in RPG grade II*, 2 ea, 10 LBs, part in SM	NEW ENTRY?: TREND:	No Improving significantly
SITE NAME: DESIGNATION: CONDITION: VULNERABILITY: SITE NAME:	Bishop Auckland Conservation Are SMs Very bad Medium Cockfield		NEW ENTRY?: TREND: CONTACT:	No Improving significantly David Sparkes (LPA) 03000 267125

PRIORITY CATEGORIES

Immediate risk of further rapid deterioration or loss of fabric; no А

- Immediate risk of further rapid deterioration or loss of fabric; solution agreed but not yet В implemented.
- C Slow decay; no solution agreed.

 D Slow decay; solution agreed but F not yet implemented.
 E Under repair or in fair to good repair, but no user identified; or under threat of vacancy with no obvious new user (applicable only to buildings capable of beneficial use) use).

Repair scheme in progress and (where applicable) end use or user identified; or functionally redundant buildings with new use agreed but not yet implemented.

NOTE Last year's priority category is shown in brackets (otherwise, New Entry is noted).

- CA Conservation Area LB Listed Building LPA Local Planning Authon NP National Park RPG Registered Park and 0 SM Scheduled Monumen UA Unitary Authority WHS World Heritage Site
 - Conservation Area Listed Building Local Planning Authority National Park Registered Park and Garden Scheduled Monument

HERITAGE AT RISK 2022 / NORTH EAST AND YORKSHIRE / COUNTY DURHAM (UA) / NORTHUMBERLAND (UA)

SITE NAME:	Seaham		
DESIGNATION:	Conservation Area, 9 LBs	NEW ENTRY?:	No
CONDITION:	Very bad	TREND:	Improving
VULNERABILITY:	Medium	CONTACT:	David Sparkes (LPA) 03000 267125
SITE NAME:	Windlestone Park, Windlestone		
SITE NAME: DESIGNATION:	Windlestone Park, Windlestone Conservation Area, 17 LBs, part in RPG grade II	NEW ENTRY?:	No
		NEW ENTRY?: TREND:	No No significant change

NORTHUMBERLAND (UA)

	SITE NAME:	Adderstone Hall, Adderstone with Lucker	C19 classical style country house by William Burn. Main hall with five bays to main elevations, three bays to side.
	DESIGNATION:	Listed Building grade II*	Lower service wing to north-west and adjoining service yard. At main house, failed roof coverings and rainwater
TITLE TU	CONDITION:	Poor	disposal systems are causing widespread water ingress at wall-head level, leading to possible masonry instability. The
	OCCUPANCY:	Vacant/not in use	service range roof has slipped slates and rainwater good
	PRIORITY CATEGORY:	C (New entry)	are missing. The service yard has a pronounced movement crack. There are overall issues of longstanding lack of
	OWNER TYPE:	Private	regular maintenance and external joinery is in disrepair.
storic England	LIST ENTRY NUMBER:	1370965	Contact: Martin Lowe 0191 4031653



This late-medieval bastle has random rubble walls over one SITE NAME Akeld Bastle and attached metre thick and a tunnel vault on the first floor. The walling to south, Akeld original doorway in the west wall has a chamfered DESIGNATION: surround with drawbar holes. The upper storey appears to have been rebuilt in the C16 or C17 and incorporates a Listed Building grade II* CONDITION: Poor dovecote with five stone alighting ledges in the north gable. OCCUPANCY: Unknown The Welsh slate roof is in poor condition and has a hole caused by the adjacent ash tree rubbing on it. PRIORITY CATEGORY: C (C) OWNER TYPE: Commercial company LIST ENTRY NUMBER: 1042370 Contact: Sara Rushton 0191 4031642

© Historic England

© Histo



© Historic England



SITE NAME:	Holmslinn lead mine, 200 metres south east of Holmes, Sinderhope, Allendale	A series of standing and buried remains of one of four mine shafts in the East Allen valley. The shaft, 70 metres deep, was dug in 1855. The tower base enclosing the shaft, the
DESIGNATION:	Scheduled Monument and Listed Building grade II	engine bed and wheel pit (grade II listed) are being damaged by tree roots. Parts of the wheel pit collapsed in 2011. A broad repair solution has been agreed, and a
CONDITION:	Very bad	Management Plan prepared, with support from Natural England. Funding has yet to be identified for the necessary
OCCUPANCY:	N/A	works.
PRIORITY CATEGORY:	C (C)	
OWNER TYPE:	Private	
LIST ENTRY NUMBER:	1015848 and 1154939	Contact: Sara Rushton 0191 4031642

nsel	SITE NAME:	Bondgate Tower, Bondgate Within, Alnwick	The east gate of the former town wall, built circa 1450 by the second Earl of Northumberland. Consists of a recessed
11	DESIGNATION:	Scheduled Monument and Listed Building grade I, CA	central portal between two projecting semi-octagonal towers. The main defects relate to damage from high-sided vehicles passing through the central portal. Further impact
	CONDITION:	Very bad	of a similar nature could cause a serious collapse.
	OCCUPANCY:	Vacant/not in use	
	PRIORITY CATEGORY:	A (A)	
	OWNER TYPE:	Private	
	LIST ENTRY NUMBER:	1006597 and 1041513	Contact: Maria Carballeira 0191 4031650

PRIORITY CATEGORIES

© Historic England

- Immediate risk of further rapid deterioration or loss of fabric; no А
- solution agreed. Immediate risk of further rapid deterioration or loss of fabric; В solution agreed but not yet implemented.
- C Slow decay; no solution agreed.
- Slow decay; solution agreed but F not yet implemented. D Under repair or in fair to good repair, but no user identified; or under threat of vacancy with no obvious new user (applicable only to buildings capable of beneficial

Е

use).

Repair scheme in progress and (where applicable) end use or user identified; or functionally redundant buildings with new use agreed but not yet implemented.

NOTE Last year's priority category is shown in brackets (otherwise, New Entry is noted).

- CA
- LB LPA
- NP
- Conservation Area Listed Building Local Planning Authority National Park RPG
- Registered Park and Garden Scheduled Monument SM
- UA Unitary Authority WHS World Heritage Site

SITE NAME:

OCCUPANCY:

OWNER TYPE:

PRIORITY CATEGORY:

LIST ENTRY NUMBER:

N/A

A (A)

Mixed, multiple owners

1006441 and 1370576; 1155212

	SITE NAME:	General Lambert's House, 31 and 33, Narrowgate, Alnwick	Early-C19 re-fronting of two C18 century townhouses. Much of the original interior detailing is still present. The
	DESIGNATION:	Listed Building grade II*, CA	owner has consent to convert the building to a new use. Urgent repair works have been completed with a grant
	CONDITION:	Poor	from Historic England (structural underpinning; re-roofing and high-level masonry). External joinery in poor condition
	OCCUPANCY:	Vacant/not in use	and masonry spalling and delamination.
	PRIORITY CATEGORY:	F (F)	
	OWNER TYPE:	Private	
	LIST ENTRY NUMBER:	1041425	Contact: Maria Carballeira 0191 4031650

© Historic England

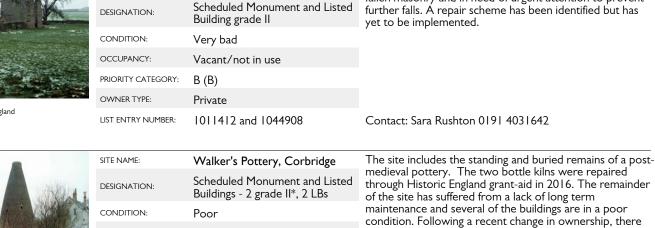
© Hist

storic England	SITE NAME:	Woodhorn Colliery, east & west shaft head gear and Walker fan house, Ashington	The first colliery shaft was sunk in 1894. Production stopped in 1981 and the site opened as a museum in 1989. Repairs were completed to the east shaft head gear and
	DESIGNATION:	Scheduled Monument, 2 LBs	enclosing structure in 2014. Significant corrosion has reappeared and the enclosing structure is leaking. The roof
	CONDITION:	Poor	to the adjoining Walker Fan House is also leaking and the steelwork to the west shaft head gear is corroding and in
	OCCUPANCY:	Part occupied/part in use	need of repair. Discussions are progressing regarding a
	PRIORITY CATEGORY:	C (C)	prioritised programme of repair and maintenance works to the site as a whole.
	OWNER TYPE:	Local authority	
	LIST ENTRY NUMBER:	1016976	Contact: Lee McFarlane 0191 4031659

Little Swinburne Tower, Little Swinburne, Chollerton



© Historic England



© Historic England



SITE NAME:	Twizel Bridge, Cornhill-on- Tweed / Duddo	Remains of a medieval single-span bridge of early C16 date, spanning the River Till near Twizel Castle. The bridge
DESIGNATION:	Scheduled Monument, LB grade II*, RPG grade II*	retains its medieval appearance and character and has been the subject of some repairs, probably in the C18, but no major strengthening works. It was by-passed by a modern
CONDITION:	Poor	road bridge to the south in the 1980s. The eastern abutment is leaning to the south and has structural issues.
OCCUPANCY:	N/A	In 2017-18 conservation re-pointing was done to the arch,
PRIORITY CATEGORY:	A (A)	parapets and abutments. Works to repair the leaning eastern abutments has not yet progressed.
OWNER TYPE:	Local authority	, , ,
LIST ENTRY NUMBER:	1020743	Contact: Lee McFarlane 0191 4031659

© Historic England

- Immediate risk of further rapid deterioration or loss of fabric; no
- solution agreed. Immediate risk of further rapid deterioration or loss of fabric; В solution agreed but not yet implemented.
- С Slow decay; no solution agreed.
- Slow decay; solution agreed but F not yet implemented. Under repair or in fair to good

D

Е

repair, but no user identified; or under threat of vacancy with no obvious new user (applicable only to buildings capable of beneficial use)

Repair scheme in progress and (where applicable) end use or user identified; or functionally redundant buildings with new use agreed but not yet implemented.

NOTE Last year's priority category is shown in brackets (otherwise, New Entry is noted).

ABBREVIATIONS

Remote C15 tower house in a poor state of repair. Part of

Little Swinburne shrunken medieval village. Surrounded by fallen masonry and in need of urgent attention to prevent

have been positive steps taken to improve the

Contact: Sara Rushton 0191 4031642

management of the site.

- CA
- LB I PA
- Conservation Area Listed Building Local Planning Authority National Park NP
- RPG
- Registered Park and Garden Scheduled Monument SM
- ŬA Unitary Authority World Heritage Site WHS

	SITE NAME:	Twizel medieval tower house and folly, Twizel, Duddo	The present building incorporates the remains of a medieval tower house which continued to be developed	
of the	DESIGNATION:	Scheduled Monument and Listed Building grade II*, part in RPG grade II*	and added to into the C19. Much of the C19 structure was demolished and the building, which was once five storeys high, now stands to three storeys. The site has been subject to longstanding lack of regular maintenance. It	
ete all	CONDITION:	Very bad	shows signs of structural instability, including substantial	
	OCCUPANCY:	N/A	vertical cracks around many of the arches and window openings. A measured survey has been completed.	
a starting	PRIORITY CATEGORY:	C (C)		
© Historic England	OWNER TYPE:	Private		
	LIST ENTRY NUMBER:	1018445 and 1042168	Contact: Sara Rushton 0191 4031642	
la, 1	SITE NAME:	Ford Colliery, Ford	Monument including above and below ground remains	
	DESIGNATION:	Scheduled Monument and Listed Building grade II	Ford Colliery. The colliery worked from at least the middle of the C17 through to 1919. The site includes the engine house chimney which was repaired in 2008-9. A condition	
	CONDITION:	Poor	survey has been prepared for the engine house and pit	
	OCCUPANCY:	Vacant/not in use	head. A programme of archaeological recording and borehole investigations has informed the preparation of a	
	PRIORITY CATEGORY:	D (D)	full repair scheme, funded by Historic England. The repair scheme now needs to be implemented to enable public	
A CONTRACTOR OF THE PARTY OF TH	OWNER TYPE:	Charity (non-heritage)	access to these structures.	
© Historic England	LIST ENTRY NUMBER:	1020746 and 1154125	Contact: Sara Rushton 0191 4031642	
Kaidha K	SITE NAME:	Pair of bastles, north-west of the Green at Chesterwood, Haydon Bridge, Haydon	The site consists of the scheduled remains of four defende farmhouses dating from between 1575 and 1650. Those to the south and west of the Green have recently been	
	DESIGNATION:	Scheduled Monument and Listed Buildings - 3 grade II	repaired and converted to residential use. The pair to the far north-west of the Green are not actively used and are deteriorating. There are areas of loose, unstable and open	
COLOR CONTRACTOR	CONDITION:	Very bad	jointed stone walling and a bulge on the west gable. The ti	
	OCCUPANCY:	N/A	roof of the eastern bastle had to be dismantled due to health and safety concerns during periods of high winds.	
Station and Station	PRIORITY CATEGORY:	A (C)	Discussions are underway to agree a repair strategy.	
© Historic England	OWNER TYPE:	Private		
	LIST ENTRY NUMBER:	1006432 and 1042501; 1154494; 1154518	Contact: Maria Carballeira 0191 4031650	
	SITE NAME:	Stublick Colliery beam engine house, Haydon	The beam engine house is part of the Stublick Colliery the finest group of early-C19 colliery buildings in the	
	DESIGNATION:	Listed Building grade II*, SM	region. Although other grade II* buildings on the site are in	
	CONDITION:		fair condition, the engine house is in urgent need of repair. The ground around the colliery buildings was scheduled in	
		Poor	November 2003.	
TOMPLE	OCCUPANCY:	N/A		
A DECK DECK	PRIORITY CATEGORY:	C (C)		
CALL AND AND A	OWNER TYPE:	Private		
© Historic England	LIST ENTRY NUMBER:	1370425	Contact: Sara Rushton 0191 4031642	
-	SITE NAME:	Crawley Tower (with cottage inside), Crawley, Hedgeley	Remains of an early-C14 tower house, with a C18 cottage built inside when the ruins were altered to form an eye-	
	DESIGNATION:	Listed Building grade II*	catcher on the Shawdon Estate. Constructed of massive squared stone; the cottage has a slate roof. The interior is	
	CONDITION:	Poor	now gutted and contains structural propping. The tower is	
	OCCUPANCY:	Vacant/not in use	vacant with no identified use, although the adjacent buildings form part of a working farm. A budget for project	
	PRIORITY CATEGORY:	C (C)	development work has been identified.	
	OWNER TYPE:	Private		
© Historic England	LIST ENTRY NUMBER:	1057698	Contact: Sara Rushton 0191 4031642	
PRIORITY CATEGORIES A Immediate risk of further rapid deterioration or loss of fabric; no solution agreed. B Immediate risk of further rapid deterioration or loss of fabric; solution agreed but not yet implemented. C Slow decay; no solution agreed.	 D Slow decay; solution not yet implemented E Under repair or in fa repair, but no user id under threat of vaca obvious new user (a to buildings capable use). 	I. (where applicable) end use o ir to good user identified; or functionally dentified; or redundant buildings with new ney with no agreed but not yet implemen pplicable only	r Last year's priority category is LB Listed Building shown in brackets (otherwise, LPA Local Planning Authority use New Entry is noted). NP National Park	

- B Immediate risk of further rapid deterioration or loss of fabric; no solution agreed.
 B Immediate risk of further rapid deterioration or loss of fabric; solution agreed but not yet implemented.
 C Slow decay; no solution agreed.

- E Under repair or in fair to good repair, but no user identified; or under threat of vacancy with no obvious new user (applicable only to buildings capable of beneficial use) use).

- shown in brackets (otherwise, New Entry is noted).

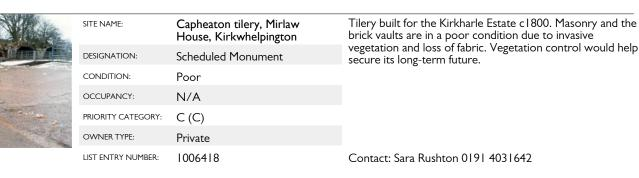
A SAME AND A	SIT
paine free manage	DE
ALL ALL	СС
1 TALES	00
1	PRI
	OV

SITE NAME:	Bastle, 100 metres south west of Ray Cottages, Kirkwhelpington	Ruined medieval defended farmhouse, situated in the grounds of Ray Castle, with 1.4 metres thick stone walls standing to a maximum height of 2.2 metres. Recent
DESIGNATION:	Scheduled Monument	clearance of mature vegetation has reduced the risk of disturbance, although some areas of loose, displaced or
CONDITION:	Poor	unstable stones remain. Discussions are underway to help establish a planned maintenance and repair regime for the
OCCUPANCY:	N/A	site.
PRIORITY CATEGORY:	C (C)	
OWNER TYPE:	Private	
LIST ENTRY NUMBER:	1011107	Contact: Tom Gledhill 0191 4031623

© Historic England

© Historic England

©۲



	SITE NAME:	Barmoor Castle, Barmoor, Lowick	Country house of 1801 that incorporates earlier masonry. The building received grant-aid towards repairs in 1986 but
	DESIGNATION:	Listed Building grade II*	further deterioration has occurred. A grant was offered by Historic England in 2011 towards a package of project
	CONDITION:	Very bad	development works. That work, which included the preparation of a conservation plan and condition survey, is helping to inform discussions about the site's future.
	OCCUPANCY:	Vacant/not in use	
	PRIORITY CATEGORY:	B (B)	
	OWNER TYPE:	Private	
Historic England	LIST ENTRY NUMBER:	1156023	Contact: Martin Lowe 0191 4031653

	SITE NAME:	Pithead baths at Lynemouth Colliery, Lynemouth	Pithead baths of 1938 by FG Frizzell in Modern Movement style. Vacant for over twenty years and previously subject
	DESIGNATION:	Listed Building grade II*	to vandalism. Site around the building now used reducing the likelihood of vandalism but no plans for the re-use of
	CONDITION:	Very bad	the building at present.
	OCCUPANCY:	Vacant/not in use	
	PRIORITY CATEGORY:	A (A)	
4	OWNER TYPE:	Commercial company	
Council	LIST ENTRY NUMBER:	1156081	Contact: Martin Lowe 0191 4031653



Late CII motte and bailey castle converted to a shell keep SITE NAME Mitford Castle, Mitford in the CI2. The five-sided keep of the CI3 includes a CI2 Scheduled Monument and Listed curtain wall, curtain wall structures and mid C12 chapel. It DESIGNATION Buildings - 5 grade I is now a roofless ruin but capable of consolidation. Grantaided photographic recording for the castle is now CONDITION: Poor complete. Historic England offered grants towards three OCCUPANCY: N/A phases of the repair programme, the first two of which are now complete. PRIORITY CATEGORY: D (D) OWNER TYPE: Commercial company 1017318 and 1370755; Contact: Sara Rushton 0191 4031642 LIST ENTRY NUMBER: 1042645; 1370756; 1042647; 1042646

© Historic England

© Northumberland Co

PRIORITY CATEGORIES

- Immediate risk of further rapid deterioration or loss of fabric; no А
- solution agreed. Immediate risk of further rapid В deterioration or loss of fabric; solution agreed but not yet implemented.
- C Slow decay; no solution agreed.
- Slow decay; solution agreed but F not yet implemented. Under repair or in fair to good

D

Е

repair, but no user identified; or under threat of vacancy with no obvious new user (applicable only to buildings capable of beneficial use).

Repair scheme in progress and (where applicable) end use or user identified; or functionally redundant buildings with new use agreed but not yet implemented.

NOTE Last year's priority category is shown in brackets (otherwise, New Entry is noted).

- Conservation Area Listed Building CA
- LB I PA
- Local Planning Authority National Park NP
- RPG Registered Park and Garden Scheduled Monument
- SM
- ŬA Unitary Authority World Heritage Site WHS

	SITE NAME:	Church of St Mary, Woodhorn, Newbiggin by the Sea	Former parish church with surviving pre-Conquest elements. Significant rebuilding work took place throughout
i i	DESIGNATION:	Listed Building grade I	the C12 and C13 before a major rebuild was carried out in 1843-44 by B & J Green architects. The church closed as a
	CONDITION:	Poor	place of worship in 1972 and was subsequently used as a museum and workspace for artists. Structural movement
	OCCUPANCY:	Vacant/not in use	has been identified in some parts of the building and other
	PRIORITY CATEGORY:	C (C)	repairs are required.
	OWNER TYPE:	Local authority	
	LIST ENTRY NUMBER:	1304471	Contact: Maria Carballeira 0191 4031650

© Historic England

100 March

10

MEARIN	SITE NAME:	Hydraulic silo, 70 metres east of Cragend Farmhouse, Rothbury	Experimental hydraulic silo, circa 1895, by Lord Armstrong. Linear plan comprising a rectangular silage bay on each side
	DESIGNATION:	Listed Building grade II*	of a taller cross-gabled centre. The interior contains a hydraulic engine and turbine. Repairs have been completed
	CONDITION:	Poor	ilding grade II* hydraulic engine and turbine. Repairs have been completed to the roof of the central section. A further phase of works commenced in 2019 with funding from the Historic Houses Foundation.
	OCCUPANCY:	commenced in 2019 with funding from the Historic	
A CONTRACTOR	PRIORITY CATEGORY:	D (D)	
	OWNER TYPE:	Private	
	LIST ENTRY NUMBER:	1153196	Contact: Maria Carballeira 0191 4031650

© Historic England

© Historic England



Antipute	SITE NAME:	North west pillbox, Fort House, A193 (east side of), Hartley, Seaton Sluice, Seaton Valley	Pillbox or defensible latrine, circa 1917. Rare survival as part of a World War I fort. Suffering from structural problems and lack of maintenance. A repair scheme has
1.	DESIGNATION:	Listed Building grade II*	been drawn up with funding from Historic England which has informed an updated structural report in April 2019.
12. 5	CONDITION:	Poor	Proposals for the repair and reuse of the pillbox are well advanced.
	OCCUPANCY:	N/A	
	PRIORITY CATEGORY:	D (D)	
	OWNER TYPE:	Private	
	LIST ENTRY NUMBER:	1041329	Contact: Rosa Teira Paz 0191 4031620



© Northumberland Council

SITE NAME: Water tank incorporating former ablutions building, built Water tank, Fort House, A193 circa 1917 and a rare survival of part of a World War I (east side), Hartley, Seaton fort. Suffering from structural problems and lack of Sluice, Seaton Valley maintenance. A repair scheme has been drawn up with DESIGNATION: Listed Building grade II* funding from Historic England which has informed an updated structural report in April 2019. Proposals for the CONDITION: Poor repair and reuse of the water tank are well advanced. OCCUPANCY: Part occupied/part in use PRIORITY CATEGORY: D (D) OWNER TYPE: Private LIST ENTRY NUMBER: 1303566 Contact: Rosa Teira Paz 0191 4031620

S M	SITE NAME:	Mausoleum, east of Seaton Delaval Hall, Seaton Delaval, Seaton Valley	Mausoleum of 1766; the focal point of a walk to the east of the Hall, overlooking parkland to the south. The Hall was built 1718-29 by Vanbrugh, with early-C18 landscaping
RALE	DESIGNATION:	Listed Building grade II*, RPG grade II*, CA	incorporating earlier and later features. The mausoleum is roofless and has been subjected to graffiti and vandalism in the past. Recent consolidation and repair work to both the
	CONDITION:	Poor	building and surrounding ha-ha walls have reduced deterioration and anti-social behaviour significantly.
	OCCUPANCY:	N/A	deterior alor and anti-social behaviour significantly.
	PRIORITY CATEGORY:	C (C)	
© Historic England	OWNER TYPE:	Charity (heritage)	
	LIST ENTRY NUMBER:	1154937	Contact: Chris Mayes 0191 4031646

PRIORITY CATEGORIES

- Immediate risk of further rapid deterioration or loss of fabric; no А
- solution agreed. Immediate risk of further rapid deterioration or loss of fabric; В solution agreed but not yet implemented.
- C Slow decay; no solution agreed.
- Slow decay; solution agreed but F not yet implemented.

D

Е

Under repair or in fair to good repair, but no user identified; or under threat of vacancy with no obvious new user (applicable only to buildings capable of beneficial use).

Repair scheme in progress and (where applicable) end use or user identified; or functionally redundant buildings with new use agreed but not yet implemented.

NOTE Last year's priority category is shown in brackets (otherwise, New Entry is noted).

- CA LB
- LPA
- Conservation Area Listed Building Local Planning Authority National Park NP RPG
 - Registered Park and Garden Scheduled Monument
- SM
- UA Unitary Authority WHS World Heritage Site

SITE NAME:

DESIGNATION:

CONDITION:

OCCUPANCY:

OWNER TYPE:

SITE NAME:

DESIGNATION:

CONDITION:

OWNER TYPE:

D

Е

PRIORITY CATEGORY:

LIST ENTRY NUMBER:

PRIORITY CATEGORY:

LIST ENTRY NUMBER:

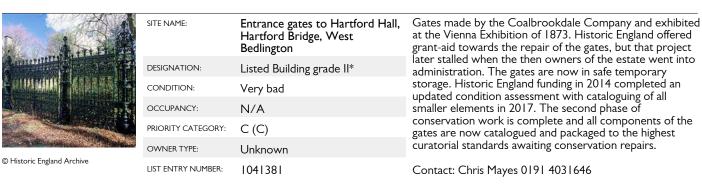
	SITE
	DESI
	CON
	occ
Town in the second	PRIO
	IWO

© Historic England

© Historic E

SITE NAME:	Simonburn Castle, Castle Lane, Simonburn	C13 tower house with C18 Gothick style additions to create a folly. The basement vault has suffered some
DESIGNATION:	Scheduled Monument and Listed Building grade II	collapse and there is damaging vegetation growth. The building is in need of urgent repair. A Management Agreement was established with the owner to clear some
CONDITION:	Very bad	of the vegetation.
OCCUPANCY:	Vacant/not in use	
PRIORITY CATEGORY:	A (A)	
OWNER TYPE:	Private	
LIST ENTRY NUMBER:	1012414 and 1302543	Contact: Sara Rushton 0191 4031642

がすべ	SITE NAME:	Cocklaw Tower, East Cocklaw, Wall	C14 tower containing wall paintings of probable C16 date. The tower is roofless, with self-seeded shrubs in the wall
DESIGNATION:	DESIGNATION:	Scheduled Monument and Listed Building grade I, WHS	tops and over the first floor barrel-vaulting. Areas of the wall tops are vulnerable and there has been a partial collapse of the vaulting. The wall paintings show recent loss
C Ch-	CONDITION:	Poor	and are highly vulnerable, but have been subject to detailed archaeological recording.
	OCCUPANCY:	Vacant/not in use	
2. A.M.	PRIORITY CATEGORY:	D (D)	
	OWNER TYPE:	Private	
England	LIST ENTRY NUMBER:	1006602 and 1156641	Contact: Mike Collins 0191 4031632



Fair

C (C)

1155472

II*, CA

Poor

C (C)

1154539

Street, Haydon

Vacant/not in use

Commercial company

Religious organisation

Folly, probably 1720s, by Archdeacon Sharpe, Rector of Sharpe's Folly, Rothbury, Rothbury. Ashlar round tower c30 feet high. Probably the Tosson, Whitton and Tosson earliest folly in the county, said to have been built partly to Listed Building grade II*, CA alleviate local unemployment and partly to satisfy the Archdeacon's taste for astronomy. Historic England funding in 2017 completed a survey report, building work schedule and options appraisal.

Contact: Tom Gledhill 0191 4031623

The church was erected in 1796 by the Greenwich Church of St Cuthbert, Church Hospital Trustees, to whom the Derwentwater estates passed in the C18. It has an elegant west tower, narrower Listed Place of Worship grade , than the nave, which is topped by a pagoda-like roof. A north transept was added in 1869 to accommodate children from the Shaftoe Trust School. The chancel was enlarged, and other alterations made, in 1898. There is structural movement in the transept and rainwater ingress.

Contact: Maria Carballeira 0191 4031650

© Historic England

© Historic England

PRIORITY CATEGORIES

- Immediate risk of further rapid deterioration or loss of fabric; no
- solution agreed. Immediate risk of further rapid deterioration or loss of fabric; solution agreed but not yet implemented.
- C Slow decay; no solution agreed.
- Slow decay; solution agreed but F not yet implemented. Under repair or in fair to good
- repair, but no user identified; or under threat of vacancy with no obvious new user (applicable only to buildings capable of beneficial use)

Repair scheme in progress and (where applicable) end use or user identified; or functionally redundant buildings with new use agreed but not yet implemented.

NOTE Last year's priority category is shown in brackets (otherwise. New Entry is noted).

ABBREVIATIONS

- Conservation Area Listed Building LB
- I PA
- Local Planning Authority National Park NP
- Registered Park and Garden Scheduled Monument RPG
- SM

ΪA Unitary Authority World Heritage Site WHS

1	SITE NAME:	Haydon Old Church, Old Haydon, Haydon	Former parish church, still used for occasional worship, with C12 chancel and C14 south chapel. With a grant from
	DESIGNATION:	Listed Place of Worship grade I	the Covid-19 Emergency Heritage at Risk Response Fund, gutters and rainwater pipes were replaced with
	CONDITION:	Poor	appropriately sized cast iron sections; external ground levels were lowered at north and west sides; the drainage
	PRIORITY CATEGORY:	C (D)	system was improved; timber fascia boards were replaced
1995年1991	OWNER TYPE:	Religious organisation	at eaves level; external walls were repointed and water tables re-laid. The stone slated roof is in poor condition
LIST ENTRY NUMBER: 1042512	1042512	and in need of replacement. Discussions are underway about enhancing the building's future use.	
nd			Contact: Maria Carballeira 0191 4031650

© Historic England

	SITE NAME:	Church of Our Lady, Seaton Delaval, Seaton Valley	Originally the private chapel of the Delaval family, the church has a short and tall nave, lower chancel and west
	DESIGNATION:	Listed Place of Worship grade I, RPG grade II*, CA	porch. It dates from the early-C12 but may incorporate earlier fabric. Structural movement affecting two internal arches and the east wall has been monitored since 1998.
	CONDITION:	Poor	Following a specialist report in 2011, some remedial work was completed in 2017 with funding from the National
	PRIORITY CATEGORY:	C (C)	Lottery Heritage Fund Grants for Places of Worship
	OWNER TYPE:	Religious organisation	scheme. With a grant from the Covid-19 Emergency Heritage at Risk Response Fund, drains were installed to
	LIST ENTRY NUMBER:	1041317	south and west sides and the doorway repaired.
land			Contact: Maria Carballeira 0191 4031650

© Historic Engla

SITE NAME:	Defended settlement, 1.05 kilometres north west o	of North Farm, Add	derstone with Lucker
DESIGNATION:	Scheduled Monument	LIST ENTRY NUMBER:	1006478
CONDITION:	Generally satisfactory but with significant localised problems	TREND:	Declining
PRINCIPAL VULNERABILITY:	Plant growth	NEW ENTRY?:	No
OWNER TYPE:	Private	CONTACT:	Sara Rushton 0191 4031642
SITE NAME:	Iron Age defended settlement and cultivation terra	ces 600 metres no	rth east of Brown's Law Cottage, Akelo
DESIGNATION:	Scheduled Monument	LIST ENTRY NUMBER:	1019139
CONDITION:	Generally unsatisfactory with major localised problems	TREND:	Unknown
PRINCIPAL VULNERABILITY:	Plant growth	NEW ENTRY?:	No
OWNER TYPE:	Private	CONTACT:	Sara Rushton 0191 4031642
SITE NAME:	Haggerston dovecote, Ancroft		
DESIGNATION:	Scheduled Monument, LB grade II	LIST ENTRY NUMBER:	1006570
CONDITION:	Generally unsatisfactory with major localised problems	TREND:	Declining
PRINCIPAL VULNERABILITY:	Deterioration - in need of management	NEW ENTRY?:	No
OWNER TYPE:	Private	CONTACT:	Maria Carballeira 0191 4031650
SITE NAME:	Round barrow 520 metres WNW of Quarry Cott	age, Bamburgh	
DESIGNATION:	Scheduled Monument	LIST ENTRY NUMBER:	1014503
CONDITION:	Generally unsatisfactory with major localised problems	TREND:	Unknown
PRINCIPAL VULNERABILITY:	Animal burrowing - moderate	NEW ENTRY?:	No
OWNER TYPE:	Private	CONTACT:	Sara Rushton 0191 4031642

PRIORITY CATEGORIES

Immediate risk of further rapid deterioration or loss of fabric; no А

- solution agreed. Immediate risk of further rapid deterioration or loss of fabric; solution agreed but not yet В implemented.
- C Slow decay; no solution agreed.

 D Slow decay; solution agreed but F not yet implemented.
 E Under repair or in fair to good repair, but no user identified; or under threat of vacancy with no obvious new user (applicable only to buildings capable of beneficial use) use).

Repair scheme in progress and (where applicable) end use or user identified; or functionally redundant buildings with new use agreed but not yet implemented.

NOTE Last year's priority category is shown in brackets (otherwise, New Entry is noted).

- CA Conservation Area LB Listed Building LPA Local Planning Authon NP National Park RPG Registered Park and 0 SM Scheduled Monumen UA Unitary Authority WHS World Heritage Site
 - Conservation Area Listed Building Local Planning Authority National Park Registered Park and Garden Scheduled Monument
- 15

SITE NAME:	Defended settlement and Roman signal station 410	metres south of V	Vest Crindledikes, Bardon Mill
DESIGNATION:	Scheduled Monument, WHS	LIST ENTRY NUMBER:	1018536
CONDITION:	Generally satisfactory but with significant localised problems	TREND:	Improving
PRINCIPAL VULNERABILITY:	Bracken	NEW ENTRY?:	No
OWNER TYPE:	Private	CONTACT:	Mike Collins 0191 4031632
SITE NAME:	Benthall round cairn, Beadnell		
DESIGNATION:	Scheduled Monument	LIST ENTRY NUMBER:	1008430
CONDITION:	Generally unsatisfactory with major localised problems	TREND:	Declining
PRINCIPAL VULNERABILITY:	Animal burrowing - moderate	NEW ENTRY?:	No
OWNER TYPE:	Private	CONTACT:	Sara Rushton 0191 4031642
SITE NAME:	St Ebba's chapel and monastic site, Beadnell		
DESIGNATION:	Scheduled Monument	LIST ENTRY NUMBER:	1008563
CONDITION:	Generally unsatisfactory with major localised problems	TREND:	Declining
PRINCIPAL VULNERABILITY:	Coastal erosion	NEW ENTRY?:	No
OWNER TYPE:	Local authority	CONTACT:	Sara Rushton 0191 4031642
SITE NAME:	Chester's Hill camps, Belford / Middleton		
DESIGNATION:	Scheduled Monument, part in CA	LIST ENTRY NUMBER:	1006513
CONDITION:	Generally unsatisfactory with major localised problems	TREND:	Declining
PRINCIPAL VULNERABILITY:	Scrub/tree growth	NEW ENTRY?:	No
OWNER TYPE:	Mixed, multiple owners	CONTACT:	Sara Rushton 0191 4031642
SITE NAME:	Halidon Hill settlement, Berwick-upon-Tweed		
DESIGNATION:	Scheduled Monument, RB	LIST ENTRY NUMBER:	1003657
CONDITION:	Generally unsatisfactory with major localised problems	TREND:	Unknown
PRINCIPAL VULNERABILITY:	Arable ploughing	NEW ENTRY?:	No
OWNER TYPE:	Private	CONTACT:	Sara Rushton 0191 4031642
SITE NAME:	Springhill Roman camp, Berwick-upon-Tweed		
DESIGNATION:	Scheduled Monument	LIST ENTRY NUMBER:	1003655
CONDITION:	Generally unsatisfactory with major localised problems	TREND:	Unknown
PRINCIPAL VULNERABILITY:	Arable ploughing	NEW ENTRY?:	No
OWNER TYPE:	Private	CONTACT:	Sara Rushton 0191 4031642
SITE NAME:	Romano-British farmstead, 520 metres north east o	of Birtley Shields, B	irtley
DESIGNATION:	Scheduled Monument	LIST ENTRY NUMBER:	1009676
CONDITION:	Generally unsatisfactory with major localised problems	TREND:	Declining
PRINCIPAL VULNERABILITY:	Forestry	NEW ENTRY?:	No
OWNER TYPE:	Private	CONTACT:	Sara Rushton 0191 4031642

PRIORITY CATEGORIES

Immediate risk of further rapid deterioration or loss of fabric; no А

- Immediate risk of further rapid deterioration or loss of fabric; solution agreed but not yet В
- implemented. C Slow decay; no solution agreed.

 D Slow decay; solution agreed but F not yet implemented.
 E Under repair or in fair to good repair, but no user identified; or under threat of vacancy with no obvious new user (applicable only to buildings capable of beneficial use) use).

Repair scheme in progress and (where applicable) end use or user identified; or functionally redundant buildings with new use agreed but not yet implemented.

NOTE Last year's priority category is shown in brackets (otherwise, New Entry is noted).

- CA Conservation Area LB Listed Building LPA Local Planning Authon NP National Park RPG Registered Park and 0 SM Scheduled Monumen UA Unitary Authority WHS World Heritage Site
 - Conservation Area Listed Building Local Planning Authority National Park Registered Park and Garden Scheduled Monument

SITE NAME:	Romano-British settlement, 300 metres north of T	he Heugh, Birtley	
DESIGNATION:	Scheduled Monument	LIST ENTRY NUMBER:	1010045
CONDITION:	Generally unsatisfactory with major localised problems	TREND:	Declining
PRINCIPAL VULNERABILITY:	Forestry	NEW ENTRY?:	No
OWNER TYPE:	Private	CONTACT:	Sara Rushton 0191 4031642
SITE NAME:	Tinkler's Dene univallate hillfort, 400 metres north	east of Dancing H	all Farm, Callaly
DESIGNATION:	Scheduled Monument	LIST ENTRY NUMBER:	1011095
CONDITION:	Extensive significant problems	TREND:	Declining
PRINCIPAL VULNERABILITY:	Bracken	NEW ENTRY?:	No
OWNER TYPE:	Private	CONTACT:	Sara Rushton 0191 4031642
SITE NAME:	Defended settlement, 450 metres NNW of Ferney	Chesters, Caphea	ton
DESIGNATION:	Scheduled Monument	LIST ENTRY NUMBER:	1011835
CONDITION:	Generally unsatisfactory with major localised problems	TREND:	Unknown
PRINCIPAL VULNERABILITY:	Plant growth	NEW ENTRY?:	No
OWNER TYPE:	Private	CONTACT:	Sara Rushton 0191 4031642
SITE NAME:	Romano-British settlement and Iron Age defended Capheaton / Wallington Demesne	settlement, 550 me	etres north east of Shaftoe Grange,
DESIGNATION:	Scheduled Monument	LIST ENTRY NUMBER:	1013757
CONDITION:	Generally unsatisfactory with major localised problems	TREND:	Unknown
PRINCIPAL VULNERABILITY:	Plant growth	NEW ENTRY?:	No
OWNER TYPE:	Private	CONTACT:	Sara Rushton 0191 4031642
SITE NAME:	Buttony Wood camp, Horton Moor, Chatton		
DESIGNATION:	Scheduled Monument	LIST ENTRY NUMBER:	1006531
CONDITION:	Extensive significant problems	TREND:	Improving
PRINCIPAL VULNERABILITY:	Bracken	NEW ENTRY?:	No
OWNER TYPE:	Private	CONTACT:	Sara Rushton 0191 4031642
SITE NAME:	Iron Age defended settlement in Fox Covert, Chat	ton	
DESIGNATION:	Scheduled Monument	LIST ENTRY NUMBER:	1016246
CONDITION:	Generally unsatisfactory with major localised problems	TREND:	Unknown
PRINCIPAL VULNERABILITY:	Forestry	NEW ENTRY?:	No
OWNER TYPE:	Private	CONTACT:	Sara Rushton 0191 4031642
SITE NAME:	Simonside camp, Chatton		
DESIGNATION:	Scheduled Monument	LIST ENTRY NUMBER:	1002907
CONDITION:	Generally satisfactory but with significant localised problems	TREND:	Unknown
	Bracken	NEW ENTRY ?:	No
PRINCIPAL VULNERABILITY:	Dracken		
PRINCIPAL VULNERABILITY: OWNER TYPE:	Commercial company	CONTACT:	Sara Rushton 0191 4031642

PRIORITY CATEGORIES

Immediate risk of further rapid deterioration or loss of fabric; no А

- Immediate risk of further rapid deterioration or loss of fabric; solution agreed but not yet В
- implemented. C Slow decay; no solution agreed.

 D Slow decay; solution agreed but F not yet implemented.
 E Under repair or in fair to good repair, but no user identified; or under threat of vacancy with no obvious new user (applicable only to buildings capable of beneficial use) use).

Repair scheme in progress and (where applicable) end use or user identified; or functionally redundant buildings with new use agreed but not yet implemented.

NOTE Last year's priority category is shown in brackets (otherwise, New Entry is noted).

- CA Conservation Area LB Listed Building LPA Local Planning Authon NP National Park RPG Registered Park and 0 SM Scheduled Monumen UA Unitary Authority WHS World Heritage Site Conservation Area Listed Building Local Planning Authority National Park Registered Park and Garden Scheduled Monument

SITE NAME:	Two cairn cemeteries west of Willie Law, Chatton / Chillingham		
DESIGNATION:	Scheduled Monument	LIST ENTRY NUMBER:	1006451
CONDITION:	Extensive significant problems	TREND:	Declining
PRINCIPAL VULNERABILITY:	Forestry	NEW ENTRY?:	No
OWNER TYPE:	Government or agency	CONTACT:	Sara Rushton 0191 4031642
SITE NAME:	Hepburn Crags camp, Chillingham		
DESIGNATION:	Scheduled Monument	LIST ENTRY NUMBER:	1006547
CONDITION:	Generally unsatisfactory with major localised problems	TREND:	Unknown
PRINCIPAL VULNERABILITY:	Plant growth	NEW ENTRY?:	No
OWNER TYPE:	Private	CONTACT:	Sara Rushton 0191 4031642
SITE NAME:	Corbridge (Corstopitum) Roman station, Corbridge	e / Sandhoe	
DESIGNATION:	Scheduled Monument, LB grade II, part in CA, WHS	LIST ENTRY NUMBER:	1006611
CONDITION:	Extensive significant problems	TREND:	Declining
PRINCIPAL VULNERABILITY:	Arable ploughing	NEW ENTRY?:	No
OWNER TYPE:	Mixed, multiple owners	CONTACT:	Mike Collins 0191 4031632
SITE NAME:	Hadrian's Wall and vallum between the track to Por in wall miles 22 and 23, Corbridge / Sandhoe / Wall		I the field boundary east of milecastle
DESIGNATION:	Scheduled Monument, WHS	LIST ENTRY NUMBER:	1010626
CONDITION:	Generally unsatisfactory with major localised problems	TREND:	Stable
PRINCIPAL VULNERABILITY:	Plant growth	NEW ENTRY?:	No
OWNER TYPE:	Private, multiple owners	CONTACT:	Mike Collins 0191 4031632
SITE NAME:	Hadrian's Wall and vallum between the Fence Burn Corbridge / Whittington	and the track to F	Portgate Cottage in wall miles 21 and 2
DESIGNATION:	Scheduled Monument, LB grade II, WHS	LIST ENTRY NUMBER:	1010625
CONDITION:	Generally unsatisfactory with major localised problems	TREND:	Stable
PRINCIPAL VULNERABILITY:	Arable ploughing	NEW ENTRY?:	No
OWNER TYPE:	Private, multiple owners	CONTACT:	Mike Collins 0191 4031632
SITE NAME:	Cornhill Castle, Cornhill-on-Tweed		
DESIGNATION:	Scheduled Monument	LIST ENTRY NUMBER:	1006508
CONDITION:	Generally unsatisfactory with major localised problems	TREND:	Declining
PRINCIPAL VULNERABILITY:	Scrub/tree growth	NEW ENTRY?:	No
OWNER TYPE:	Private	CONTACT:	Sara Rushton 0191 4031642
SITE NAME:	Enclosed settlement, 620 metres south east of Corr	nhill Castle, Cornh	ill-on-Tweed
DESIGNATION:	Scheduled Monument	LIST ENTRY NUMBER:	1006409
CONDITION:	Extensive significant problems	TREND:	Unknown
PRINCIPAL VULNERABILITY:	Arable ploughing	NEW ENTRY?:	No
OWNER TYPE:	Private	CONTACT:	Sara Rushton 0191 4031642

PRIORITY CATEGORIES

Immediate risk of further rapid deterioration or loss of fabric; no А

- Immediate risk of further rapid deterioration or loss of fabric; solution agreed but not yet В
- implemented. C Slow decay; no solution agreed.

 D Slow decay; solution agreed but F not yet implemented.
 E Under repair or in fair to good repair, but no user identified; or under threat of vacancy with no obvious new user (applicable only to buildings capable of beneficial use) use).

Repair scheme in progress and (where applicable) end use or user identified; or functionally redundant buildings with new use agreed but not yet implemented.

NOTE Last year's priority category is shown in brackets (otherwise, New Entry is noted).

- CA Conservation Area LB Listed Building LPA Local Planning Authon NP National Park RPG Registered Park and 0 SM Scheduled Monumen UA Unitary Authority WHS World Heritage Site
 - Conservation Area Listed Building Local Planning Authority National Park Registered Park and Garden Scheduled Monument

SITE NAME:	Heiferlaw defended settlement, 100 metres north	ot Holywell, Denwi	ck
DESIGNATION:	Scheduled Monument	LIST ENTRY NUMBER:	1014080
CONDITION:	Generally unsatisfactory with major localised problems	TREND:	Declining
PRINCIPAL VULNERABILITY:	Forestry	NEW ENTRY?:	No
OWNER TYPE:	Private	CONTACT:	Sara Rushton 0191 4031642
SITE NAME:	Incised rocks, 500 metres north west of Doddingto	on Dean Wood, Do	oddington
DESIGNATION:	Scheduled Monument	LIST ENTRY NUMBER:	1006555
CONDITION:	Generally satisfactory but with significant localised problems	TREND:	Declining
PRINCIPAL VULNERABILITY:	Natural erosion - extensive	NEW ENTRY?:	No
OWNER TYPE:	Private, multiple owners	CONTACT:	Sara Rushton 0191 4031642
SITE NAME:	Roughting Linn camp, Doddington		
DESIGNATION:	Scheduled Monument	LIST ENTRY NUMBER:	1006601
CONDITION:	Generally unsatisfactory with major localised problems	TREND:	Declining
PRINCIPAL VULNERABILITY:	Scrub/tree growth	NEW ENTRY?:	No
OWNER TYPE:	Private	CONTACT:	Sara Rushton 0191 4031642
SITE NAME:	The Ringses camp, Doddington Moor, 3/4 mile (1200m) E of Doddington, Doddington		
DESIGNATION:	Scheduled Monument	LIST ENTRY NUMBER:	1006585
CONDITION:	Generally satisfactory but with significant localised problems	TREND:	Declining
PRINCIPAL VULNERABILITY:	Bracken	NEW ENTRY?:	No
OWNER TYPE:	Private	CONTACT:	Tom Gledhill 0191 4031623
SITE NAME:	Two camps and cup and ring marked rocks on Do	d Law, Doddington	
DESIGNATION:	Scheduled Monument	LIST ENTRY NUMBER:	1002946
CONDITION:	Generally unsatisfactory with major localised problems	TREND:	Unknown
PRINCIPAL VULNERABILITY:	Plant growth	NEW ENTRY?:	No
OWNER TYPE:	Private	CONTACT:	Sara Rushton 0191 4031642
SITE NAME:	Enclosure on Fadden Hill, Duddo		
DESIGNATION:	Scheduled Monument	LIST ENTRY NUMBER:	1006437
CONDITION:	Generally satisfactory but with significant localised problems	TREND:	Unknown
PRINCIPAL VULNERABILITY:	Arable ploughing	NEW ENTRY?:	No
OWNER TYPE:	Private	CONTACT:	Sara Rushton 0191 4031642
SITE NAME:	Iron Age defended settlement in Camp Plantation,	350 metres north	west of North Charlton Mill, Eglingha
DESIGNATION:	Scheduled Monument	LIST ENTRY NUMBER:	1017955
CONDITION:	Generally unsatisfactory with major localised problems	TREND:	Unknown
PRINCIPAL VULNERABILITY:	Plant growth	NEW ENTRY?:	No
OWNER TYPE:	Private	CONTACT:	Sara Rushton 0191 4031642

PRIORITY CATEGORIES

Immediate risk of further rapid deterioration or loss of fabric; no А

- Immediate risk of further rapid deterioration or loss of fabric; solution agreed but not yet В
- implemented. C Slow decay; no solution agreed.

 D Slow decay; solution agreed but F not yet implemented.
 E Under repair or in fair to good repair, but no user identified; or under threat of vacancy with no obvious new user (applicable only to buildings capable of beneficial use) use).

Repair scheme in progress and (where applicable) end use or user identified; or functionally redundant buildings with new use agreed but not yet implemented.

NOTE Last year's priority category is shown in brackets (otherwise, New Entry is noted).

- CA Conservation Area LB Listed Building LPA Local Planning Authon NP National Park RPG Registered Park and 0 SM Scheduled Monumen UA Unitary Authority WHS World Heritage Site Conservation Area Listed Building Local Planning Authority National Park Registered Park and Garden Scheduled Monument

SITE NAME:	Circular enclosure west of Second Linthaugh, Fo	rd	
DESIGNATION:	Scheduled Monument	LIST ENTRY NUMBER:	1006430
CONDITION:	Generally unsatisfactory with major localised problems	TREND:	Unknown
PRINCIPAL VULNERABILITY:	Arable ploughing	NEW ENTRY ?:	No
OWNER TYPE:	Private	CONTACT:	Sara Rushton 0191 4031642
SITE NAME:	Flodden camp, Ford		
DESIGNATION:	Scheduled Monument	LIST ENTRY NUMBER:	1006481
CONDITION:	Generally unsatisfactory with major localised problems	INLIND.	
PRINCIPAL VULNERABILITY:	Arable ploughing	NEW ENTRY?:	No
OWNER TYPE:	Private	CONTACT:	Sara Rushton 0191 4031642
SITE NAME:	Two incised rocks on Broom Ridge, Hunter's M	oor, Ford	
DESIGNATION:	Scheduled Monument	LIST ENTRY NUMBER:	1006554
CONDITION:	Generally unsatisfactory with major localised problems	TREND:	Declining
PRINCIPAL VULNERABILITY:	Natural erosion - extensive	NEW ENTRY ?:	No
OWNER TYPE:	Private	CONTACT:	Sara Rushton 0191 4031642
SITE NAME:	Round cairn, 220m north of Tom's Crags, Greys	tead	
DESIGNATION:	Scheduled Monument	LIST ENTRY NUMBER:	1010040
CONDITION:	Generally unsatisfactory with major localised problems	TREND:	Unknown
PRINCIPAL VULNERABILITY:	Forestry	NEW ENTRY ?:	No
OWNER TYPE:	Government or agency	CONTACT:	Sara Rushton 0191 4031642
SITE NAME:	Langley Barony lead mines, Haydon Bridge, Hayo	lon	
DESIGNATION:	Scheduled Monument	LIST ENTRY NUMBER:	1006413
CONDITION:	Extensive significant problems	TREND:	Declining
PRINCIPAL VULNERABILITY:	Deterioration - in need of management	NEW ENTRY ?:	No
OWNER TYPE:	Mixed, multiple owners	CONTACT:	Sara Rushton 0191 4031642
SITE NAME:	Defended settlement, Romano-British settlemer Lantern, Hedgeley	t and field system, 10	0 metres south and east of Jenny's
DESIGNATION:	Scheduled Monument	LIST ENTRY NUMBER:	1008839
CONDITION:	Generally unsatisfactory with major localised problems	TREND:	Stable
PRINCIPAL VULNERABILITY:	Bracken	NEW ENTRY ?:	No
OWNER TYPE:	Private	CONTACT:	Sara Rushton 0191 4031642
SITE NAME:	Multivallate defended settlement, 350m north-ea	st of Wood House, H	Hedgeley
DESIGNATION:	Scheduled Monument	LIST ENTRY NUMBER:	1007453
CONDITION:	Extensive significant problems	TREND:	Declining
PRINCIPAL VULNERABILITY:	Bracken	NEW ENTRY?:	No
OWNER TYPE:	Private	CONTACT:	Sara Rushton 0191 4031642

PRIORITY CATEGORIES

Immediate risk of further rapid deterioration or loss of fabric; no А

- Immediate risk of further rapid deterioration or loss of fabric; solution agreed but not yet В
- implemented. C Slow decay; no solution agreed.

 D Slow decay; solution agreed but F not yet implemented.
 E Under repair or in fair to good repair, but no user identified; or under threat of vacancy with no obvious new user (applicable only to buildings capable of beneficial use) use).

Repair scheme in progress and (where applicable) end use or user identified; or functionally redundant buildings with new use agreed but not yet implemented.

NOTE Last year's priority category is shown in brackets (otherwise, New Entry is noted).

- CA Conservation Area LB Listed Building LPA Local Planning Authon NP National Park RPG Registered Park and 0 SM Scheduled Monumen UA Unitary Authority WHS World Heritage Site

 - Conservation Area Listed Building Local Planning Authority National Park Registered Park and Garden Scheduled Monument

SITE NAME:	Romano-British enclosed settlement on Beanley Moor, 800m south east of Broomhouse, Hedgeley		
DESIGNATION:	Scheduled Monument	LIST ENTRY NUMBER:	1011548
CONDITION:	Extensive significant problems	TREND:	Improving
PRINCIPAL VULNERABILITY:	Plant growth	NEW ENTRY?:	No
OWNER TYPE:	Private	CONTACT:	Sara Rushton 0191 4031642
SITE NAME:	Romano-British enclosed settlement, 800 metres r	orth west of East B	Bolton, Hedgeley
DESIGNATION:	Scheduled Monument	LIST ENTRY NUMBER:	1007446
CONDITION:	Generally satisfactory but with significant localised problems	TREND:	Unknown
PRINCIPAL VULNERABILITY:	Bracken	NEW ENTRY?:	No
OWNER TYPE:	Private	CONTACT:	Sara Rushton 0191 4031642
SITE NAME:	Romano-British farmstead on Beanley Moor, 500m	SSE of Broom Hou	use, Hedgeley
DESIGNATION:	Scheduled Monument	LIST ENTRY NUMBER:	1007452
CONDITION:	Extensive significant problems	TREND:	Declining
PRINCIPAL VULNERABILITY:	Plant growth	NEW ENTRY?:	No
OWNER TYPE:	Private	CONTACT:	Sara Rushton 0191 4031642
SITE NAME:	The Ringses camp, group of burial mounds and two	o cairns, Beanley Me	oor, Hedgeley
DESIGNATION:	Scheduled Monument	LIST ENTRY NUMBER:	1006594
CONDITION:	Generally unsatisfactory with major localised problems	TREND:	Declining
PRINCIPAL VULNERABILITY:	Plant growth	NEW ENTRY?:	No
OWNER TYPE:	Private	CONTACT:	Sara Rushton 0191 4031642
SITE NAME:	Nafferton castle and tower house, 750 metres east	t of Nafferton Farm	, Horsley
DESIGNATION:	Scheduled Monument	LIST ENTRY NUMBER:	1018369
CONDITION:	Generally unsatisfactory with major localised problems	TREND:	Declining
PRINCIPAL VULNERABILITY:	Forestry	NEW ENTRY ?:	No
OWNER TYPE:	Private	CONTACT:	Sara Rushton 0191 4031642
SITE NAME:	Remains of medieval bridge, Chollerford, Humshau	ıgh	
DESIGNATION:	Scheduled Monument, WHS	LIST ENTRY NUMBER:	1006567
CONDITION:	Extensive significant problems	TREND:	Unknown
PRINCIPAL VULNERABILITY:	Other	NEW ENTRY?:	No
OWNER TYPE:	Private	CONTACT:	Sara Rushton 0191 4031642
SITE NAME:	Round cairn 790 metres west of Smithy Strip, Ilder	ton	
DESIGNATION:	Scheduled Monument	LIST ENTRY NUMBER:	1016248
	Generally unsatisfactory with major localised problems	TREND:	Unknown
CONDITION:	problems		
	Forestry	NEW ENTRY?:	No
CONDITION: PRINCIPAL VULNERABILITY: OWNER TYPE:		NEW ENTRY?: CONTACT:	No Sara Rushton 0191 4031642

PRIORITY CATEGORIES

Immediate risk of further rapid deterioration or loss of fabric; no А

- Immediate risk of further rapid deterioration or loss of fabric; solution agreed but not yet В implemented. C Slow decay; no solution agreed.

 D Slow decay; solution agreed but F not yet implemented.
 E Under repair or in fair to good repair, but no user identified; or under threat of vacancy with no obvious new user (applicable only to buildings capable of beneficial use) use).

Repair scheme in progress and (where applicable) end use or user identified; or functionally redundant buildings with new use agreed but not yet implemented.

NOTE Last year's priority category is shown in brackets (otherwise, New Entry is noted).

- CA Conservation Area LB Listed Building LPA Local Planning Authon NP National Park RPG Registered Park and 0 SM Scheduled Monumen UA Unitary Authority WHS World Heritage Site Conservation Area Listed Building Local Planning Authority National Park Registered Park and Garden Scheduled Monument

SITE NAME:	Bran's Walls Romano-British enclosed settlements, 400m SSE of Kielder Head, Kielder		
DESIGNATION:	Scheduled Monument	LIST ENTRY NUMBER:	1009670
CONDITION:	Extensive significant problems	TREND:	Declining
PRINCIPAL VULNERABILITY:	Bracken	NEW ENTRY?:	No
OWNER TYPE:	Government or agency	CONTACT:	Sara Rushton 0191 4031642
SITE NAME:	Kershope Castle, Kielder		
DESIGNATION:	Scheduled Monument	LIST ENTRY NUMBER:	1018956
CONDITION:	Extensive significant problems	TREND:	Declining
PRINCIPAL VULNERABILITY:	Forestry	NEW ENTRY?:	No
OWNER TYPE:	Government or agency	CONTACT:	Sara Rushton 0191 4031642
SITE NAME:	Romano-British enclosed settlement, 720m north o	east of Catcleugh, K	Kielder
DESIGNATION:	Scheduled Monument	LIST ENTRY NUMBER:	1009669
CONDITION:	Generally unsatisfactory with major localised problems	TREND:	Declining
PRINCIPAL VULNERABILITY:	Bracken	NEW ENTRY?:	No
OWNER TYPE:	Government or agency	CONTACT:	Sara Rushton 0191 4031642
SITE NAME:	Kyloe camp, Kyloe		
DESIGNATION:	Scheduled Monument	LIST ENTRY NUMBER:	1006479
CONDITION:	Generally satisfactory but with significant localised problems	TREND:	Stable
PRINCIPAL VULNERABILITY:	Bracken	NEW ENTRY?:	No
OWNER TYPE:	Private	CONTACT:	Sara Rushton 0191 4031642
SITE NAME:	Earthwork 370 yards (340 metres) east of Low Ste	ad, Lowick	
DESIGNATION:	Scheduled Monument	LIST ENTRY NUMBER:	1006529
CONDITION:	Generally unsatisfactory with major localised problems	TREND:	Declining
PRINCIPAL VULNERABILITY:	Scrub/tree growth	NEW ENTRY?:	No
OWNER TYPE:	Private	CONTACT:	Sara Rushton 0191 4031642
SITE NAME:	Newminster Abbey, Mitford Road, Morpeth		
DESIGNATION:	Scheduled Monument and Listed Building grade II	LIST ENTRY NUMBER:	1006563 and 1155952
CONDITION:	Generally unsatisfactory with major localised problems	TREND:	Declining
PRINCIPAL VULNERABILITY:	Scrub/tree growth	NEW ENTRY?:	No
OWNER TYPE:	Private	CONTACT:	Sara Rushton 0191 4031642
SITE NAME:	Camp in Oakwood, south east of Plenmeller village	e, Plenmeller with V	Vhitfield
DESIGNATION:	Scheduled Monument	LIST ENTRY NUMBER:	1006484
CONDITION:	Generally unsatisfactory with major localised problems	TREND:	Declining
PRINCIPAL VULNERABILITY:	Scrub/tree growth	NEW ENTRY?:	No
OWNER TYPE:	Private	CONTACT:	Tom Gledhill 0191 4031623

PRIORITY CATEGORIES

Immediate risk of further rapid deterioration or loss of fabric; no А

- Immediate risk of further rapid deterioration or loss of fabric; solution agreed but not yet В
- implemented. C Slow decay; no solution agreed.

 D Slow decay; solution agreed but F not yet implemented.
 E Under repair or in fair to good repair, but no user identified; or under threat of vacancy with no obvious new user (applicable only to buildings capable of beneficial use) use).

Repair scheme in progress and (where applicable) end use or user identified; or functionally redundant buildings with new use agreed but not yet implemented.

NOTE Last year's priority category is shown in brackets (otherwise, New Entry is noted).

- CA Conservation Area LB Listed Building LPA Local Planning Authon NP National Park RPG Registered Park and 0 SM Scheduled Monumen UA Unitary Authority WHS World Heritage Site Conservation Area Listed Building Local Planning Authority National Park Registered Park and Garden Scheduled Monument

SITE NAME:	Ellsnook round barrow, 175 metres north east of I	Heiferlaw Bridge, R	ennington
DESIGNATION:	Scheduled Monument	LIST ENTRY NUMBER:	1006564
CONDITION:	Generally satisfactory but with significant localised problems	TREND:	Stable
PRINCIPAL VULNERABILITY:	Forestry	NEW ENTRY?:	No
OWNER TYPE:	Private	CONTACT:	Sara Rushton 0191 4031642
SITE NAME:	Cairn 210m north-east of Westhills Farm, Rothbur	у	
DESIGNATION:	Scheduled Monument	LIST ENTRY NUMBER:	1011286
CONDITION:	Generally unsatisfactory with major localised problems	TREND:	Declining
PRINCIPAL VULNERABILITY:	Bracken	NEW ENTRY?:	No
OWNER TYPE:	Private	CONTACT:	Sara Rushton 0191 4031642
SITE NAME:	Cairn, 900 metres north east of Old Rothbury hillf	ort, Rothbury	
DESIGNATION:	Scheduled Monument	LIST ENTRY NUMBER:	1008757
CONDITION:	Generally unsatisfactory with major localised problems	TREND:	Unknown
PRINCIPAL VULNERABILITY:	Plant growth	NEW ENTRY?:	No
OWNER TYPE:	Private	CONTACT:	Sara Rushton 0191 4031642
SITE NAME:	Old Rothbury multivallate hillfort and cairnfield, Ro	othbury	
DESIGNATION:	Scheduled Monument	LIST ENTRY NUMBER:	1011616
CONDITION:	Extensive significant problems	TREND:	Improving
PRINCIPAL VULNERABILITY:	Plant growth	NEW ENTRY?:	No
OWNER TYPE:	Private	CONTACT:	Sara Rushton 0191 4031642
SITE NAME:	The vallum between Oatens Bank, Harlow Hill, and	l Whittle Dene Wa	atercourse in wall mile 16, Stamfordhar
DESIGNATION:	Scheduled Monument, WHS	LIST ENTRY NUMBER:	1010621
CONDITION:	Extensive significant problems	TREND:	Unknown
PRINCIPAL VULNERABILITY:	Arable ploughing	NEW ENTRY?:	No
OWNER TYPE:	Private	CONTACT:	Mike Collins 0191 4031632
SITE NAME:	Hadrian's Wall and vallum between St Oswald's Co miles 25, 26 and 27, Wall	ottages, east of Bru	nton Gate and the North Tyne in wall
DESIGNATION:	Scheduled Monument, WHS	LIST ENTRY NUMBER:	1018581
CONDITION:	Generally satisfactory but with significant localised problems	TREND:	Improving
PRINCIPAL VULNERABILITY:	Metal detecting - unlicensed	NEW ENTRY?:	No
OWNER TYPE:	Other	CONTACT:	Mike Collins 0191 4031632
site name:	Medieval monastic sheep farm (bercaria), 550 metr	es north east of W	hittondean Farm, Whitton and Tosson
DESIGNATION:	Scheduled Monument	LIST ENTRY NUMBER:	1011292
CONDITION:	Extensive significant problems	TREND:	Declining
PRINCIPAL VULNERABILITY:	Bracken	NEW ENTRY?:	No
OWNER TYPE:	Mixed, multiple owners	CONTACT:	Sara Rushton 0191 4031642

PRIORITY CATEGORIES

А

- В
- implemented. C Slow decay; no solution agreed.

 Immediate risk of further rapid deterioration or loss of fabric; no solution agreed.
 D
 Slow decay; solution agreed but not yet implemented.
 F

 Immediate risk of further rapid deterioration or loss of fabric; solution agreed but not yet implemented.
 D
 Slow decay; solution agreed but not yet implemented.
 F

 Slow decay; solution agreed but deterioration or loss of fabric; solution agreed but not yet implemented.
 D
 Slow decay; solution agreed but under repair or in fair to good repair, but no user identified; or obvious new user (applicable only to buildings capable of beneficial user)

 use).

Repair scheme in progress and (where applicable) end use or user identified; or functionally redundant buildings with new use agreed but not yet implemented.

NOTE Last year's priority category is shown in brackets (otherwise, New Entry is noted).

- CA Conservation Area LB Listed Building LPA Local Planning Authon NP National Park RPG Registered Park and 0 SM Scheduled Monumen UA Unitary Authority WHS World Heritage Site Conservation Area Listed Building Local Planning Authority National Park Registered Park and Garden Scheduled Monument

OWNER TYPE:

LIST ENTRY NUMBER:

SITE NAME:	Two round cair	ns, 590 metres and 610 metres eas	t of Burn Brae, Wł	nitton and Tosson
DESIGNATION:	Scheduled Monument		LIST ENTRY NUMBER:	1017197
CONDITION:	Generally satisfactory but with significant localised problems		TREND:	Unknown
PRINCIPAL VULNERABILITY:	Plant growth		NEW ENTRY?:	No
OWNER TYPE:	Private, multiple owners		CONTACT:	Sara Rushton 0191 4031642
SITE NAME:	Low Chibburn n	nedieval preceptory, C16 house an	d World War II pil	llbox, Widdrington Village
DESIGNATION:	Scheduled Monument		LIST ENTRY NUMBER:	1014679
CONDITION:	Generally unsatisfactory with major localised problems		TREND:	Declining
PRINCIPAL VULNERABILITY:	Metal detecting -	Metal detecting - unlicensed		No
OWNER TYPE:	Private		CONTACT:	Sara Rushton 0191 4031642
K	SITE NAME:	Tillmouth Park, Cornhill-on- Tweed / Duddo	formal gardens.	19 picturesque pleasure grounds and The picturesque walks alongside the River
	DESIGNATION:	Registered Park and Garden grade II*, 11 LBs, 2 SMs	are masked by n other heritage as	Dean and to the 'eye-catcher' Twizel Castle atural woodland regeneration. Several ssets situated within the park and garden
	CONDITION:	Generally unsatisfactory with major localised problems	are in poor conc an ornate Gothi	lition, including ha-ha walls, garden walls, ck bridge and the Henlaw Tunnel.
	VULNERABILITY:	High		
	TREND:	Declining		
© Historic England	NEW ENTRY ?:	Νο		

Local authority, multiple owners

1001053



© Historic England

KA	SITE NAME:	Seaton Delaval, Seaton Valley	Remains of an early-C18 park and garden, partially
	DESIGNATION:	Registered Park and Garden grade II*, 20 LBs, part in CA	restored in the 1950s-60s. The house and landscape designs are attributed to Sir John Vanbrugh in 1719. The approach avenue is deteriorating, and woodland
	CONDITION:	Generally satisfactory but with significant localised problems	regeneration is concealing key landscape features, including earthworks and the mausoleum. A Conservation Management Plan has been produced. The site was
VULNERABILITY: TREND:	VULNERABILITY:	Medium	awarded a National Lottery Heritage Fund grant in 2016
	TREND:	Improving	and major conservation and repair works have now been completed. A Historic England Repair Grant has resulted in
	NEW ENTRY?:	No	repairs to the ha-ha walls and corner bastion enclosing the churchyard.
	OWNER TYPE:	Charity (heritage)	
	LIST ENTRY NUMBER:	1001052	Contact: Chris Mayes 0191 4031646

SITE NAME:	Berwick-upon-Tweed		
DESIGNATION:	Conservation Area, 265 LBs, 4 SMs	NEW ENTRY?:	No
CONDITION:	Very bad	TREND:	Improving significantly
VULNERABILITY:	Low	CONTACT:	Liz Williams (LPA) 01670 620305
SITE NAME:			
SHERVILE.	Blyth Central, Blyth		
DESIGNATION:	Blyth Central, Blyth Conservation Area, LB grade II	NEW ENTRY?:	No
		NEW ENTRY?: TREND:	No Deteriorating
DESIGNATION:	Conservation Area, LB grade II		

PRIORITY CATEGORIES

Immediate risk of further rapid deterioration or loss of fabric; no А

Immediate risk of further rapid deterioration or loss of fabric; solution agreed but not yet В implemented.

C Slow decay; no solution agreed.

 D Slow decay; solution agreed but F not yet implemented.
 E Under repair or in fair to good repair, but no user identified; or under threat of vacancy with no obvious new user (applicable only to buildings capable of beneficial use) use).

Repair scheme in progress and (where applicable) end use or user identified; or functionally redundant buildings with new use agreed but not yet implemented.

NOTE Last year's priority category is shown in brackets (otherwise, New Entry is noted).

Contact: Chris Mayes 0191 4031646

- CA LB LPA NP RPG SM
- Conservation Area Listed Building Local Planning Authority National Park Registered Park and Garden Scheduled Monument
- UA Unitary Authority WHS World Heritage Site

HERITAGE AT RISK 2022 / NORTH EAST AND YORKSHIRE / NORTHUMBERLAND (UA) / NORTHUMBERLAND (NP)

DESIGNATION	Hexham		
DESIGNATION:	Conservation Area, 182 LBs, RPG grade I, 2 SMs	NEW ENTRY?:	No
CONDITION:	Poor	TREND:	Deteriorating
VULNERABILITY:	Medium	CONTACT:	Sara Rushton (LPA) 01670 620305
SITE NAME:	Spittal, Berwick-upon-Tweed		
DESIGNATION:	Conservation Area, 7 LBs	NEW ENTRY?:	Yes
CONDITION:	Poor	TREND:	Deteriorating
VULNERABILITY:	Medium	CONTACT:	Liz Williams (LPA) 01670 620305
SITE NAME:	Tweedmouth, Berwick-upon-Tweed		
DESIGNATION:	Conservation Area, 18 LBs, part in SM	NEW ENTRY?:	No
CONDITION:	Very bad	TREND:	Deteriorating
VULNERABILITY:	Low	CONTACT:	Liz Williams (LPA) 01670 620305
NORTHUMBERLAND (NP)		
SITE NAME:	Glead's Cleugh Iron Age promontory fort, Akeld, 1	Northumberland (U	JA)
DESIGNATION:	Scheduled Monument	LIST ENTRY NUMBER:	1014930
CONDITION:	Generally satisfactory but with significant localised problems	TREND:	Declining
PRINCIPAL VULNERABILITY:	Bracken	NEW ENTRY ?:	Yes
OWNER TYPE:	Private	CONTACT:	Tom Gledhill 0191 4031623
SITE NAME:	Romano-British farmstead 900 metres north east c Northumberland (UA)	of triangulation poin	rt on Gains Law, Akeld,
DESIGNATION:	Scheduled Monument, RB	LIST ENTRY NUMBER:	1017381
CONDITION:	Generally unsatisfactory with major localised problems	TREND:	Stable
PRINCIPAL VULNERABILITY:	Bracken	NEW ENTRY ?:	No
OWNER TYPE:	Private	CONTACT:	Sara Rushton 0191 4031642
SITE NAME:	Two medieval shielings on Akeld Hill, 680m WNW	V of Gleadscleugh, A	Akeld, Northumberland (UA)
DESIGNATION:	Scheduled Monument	LIST ENTRY NUMBER:	1018349
CONDITION:	Generally unsatisfactory with major localised problems	TREND:	Unknown
		NEW ENTRY?:	No
PRINCIPAL VULNERABILITY:	Bracken		
	Bracken Private	CONTACT:	Tom Gledhill 0191 4031623
OWNER TYPE:			
OWNER TYPE:	Private Unenclosed scooped settlement on the east slope		
OWNER TYPE: SITE NAME: DESIGNATION:	Private Unenclosed scooped settlement on the east slope Cottages, Akeld, Northumberland (UA)	of Harehope Hill, 7	50 metres south east of High Akeld
PRINCIPAL VULNERABILITY: OWNER TYPE: SITE NAME: DESIGNATION: CONDITION: PRINCIPAL VULNERABILITY:	Private Unenclosed scooped settlement on the east slope Cottages, Akeld, Northumberland (UA) Scheduled Monument, RB Generally unsatisfactory with major localised	of Harehope Hill, 7	50 metres south east of High Akeld

PRIORITY CATEGORIES

Immediate risk of further rapid deterioration or loss of fabric; no А

- Immediate risk of further rapid deterioration or loss of fabric; solution agreed but not yet В implemented. C Slow decay; no solution agreed.

 D Slow decay; solution agreed but F not yet implemented.
 E Under repair or in fair to good repair, but no user identified; or under threat of vacancy with no obvious new user (applicable only to buildings capable of beneficial use) use).

Repair scheme in progress and (where applicable) end use or user identified; or functionally redundant buildings with new use agreed but not yet implemented.

NOTE Last year's priority category is shown in brackets (otherwise, New Entry is noted).

- CA Conservation Area LB Listed Building LPA Local Planning Authon NP National Park RPG Registered Park and 0 SM Scheduled Monumen UA Unitary Authority WHS World Heritage Site Conservation Area Listed Building Local Planning Authority National Park Registered Park and Garden Scheduled Monument

SITE NAME:	Enclosures on Meggrim's Knowe, Alnham, Northu	mberland (UA)	
DESIGNATION:	Scheduled Monument	LIST ENTRY NUMBER:	1006589
CONDITION:	Generally unsatisfactory with major localised problems	TREND:	Declining
PRINCIPAL VULNERABILITY:	Bracken	NEW ENTRY?:	No
OWNER TYPE:	Private	CONTACT:	Sara Rushton 0191 4031642
SITE NAME:	Three cross dykes on Middle Hill, Alwinton, North	numberland (UA)	
DESIGNATION:	Scheduled Monument	LIST ENTRY NUMBER:	1007525
CONDITION:	Generally unsatisfactory with major localised problems		
PRINCIPAL VULNERABILITY:	Forestry	NEW ENTRY?:	No
OWNER TYPE:	Mixed, multiple owners	CONTACT:	Sara Rushton 0191 4031642
SITE NAME:	Haltwhistle Burn Roman temporary camps 2 and 3 Northumberland (UA)	and area of cord r	ig cultivation, Haltwhistle,
DESIGNATION:	Scheduled Monument, WHS	LIST ENTRY NUMBER:	1010946
CONDITION:	Generally satisfactory but with significant localised problems	TREND:	Stable
PRINCIPAL VULNERABILITY:	Stock erosion - moderate	NEW ENTRY?:	No
OWNER TYPE:	Charity (heritage)	CONTACT:	Mike Collins 0191 4031632
SITE NAME:	Cross dyke, south of Campville, Harbottle, North	umberland (UA)	
DESIGNATION:	Scheduled Monument	LIST ENTRY NUMBER:	1011396
CONDITION:	Generally unsatisfactory with major localised problems	TREND:	Declining
PRINCIPAL VULNERABILITY:	Plant growth	NEW ENTRY?:	No
OWNER TYPE:	Government or agency	CONTACT:	Sara Rushton 0191 4031642
SITE NAME:	Hadrian's Wall and associated features between th of milecastle 36 in wall miles 34, 35 and 36, Haydo		
DESIGNATION:	Scheduled Monument, WHS	LIST ENTRY NUMBER:	1010964
CONDITION:	Generally satisfactory but with significant localised problems	TREND:	Stable
PRINCIPAL VULNERABILITY:	Animal burrowing - moderate	NEW ENTRY?:	No
OWNER TYPE:	Mixed, multiple owners	CONTACT:	Mike Collins 0191 4031632
SITE NAME:	Shieling, 500 metres south west of Spy Crags, Hen	shaw, Northumber	land (UA)
DESIGNATION:	Scheduled Monument	LIST ENTRY NUMBER:	1011839
CONDITION:	Generally unsatisfactory with major localised problems	TREND:	Declining
PRINCIPAL VULNERABILITY:	Plant growth	NEW ENTRY ?:	No
OWNER TYPE:	Private	CONTACT:	Sara Rushton 0191 4031642
SITE NAME:	Seatsides I Roman temporary camp and section of from Once Brewed to the south side of the B6318	f the Stanegate Rom 3, Henshaw / Melkri	nan road from the west side of the roa dge, Northumberland (UA)
DESIGNATION:	Scheduled Monument, WHS	LIST ENTRY NUMBER:	1010940
CONDITION:	Generally satisfactory but with significant localised problems	TREND:	Stable
PRINCIPAL VULNERABILITY:	Stock erosion - moderate	NEW ENTRY?:	No

PRIORITY CATEGORIES

Immediate risk of further rapid deterioration or loss of fabric; no А

Immediate risk of further rapid deterioration or loss of fabric; solution agreed but not yet В

implemented. C Slow decay; no solution agreed.

 D Slow decay; solution agreed but F not yet implemented.
 E Under repair or in fair to good repair, but no user identified; or under threat of vacancy with no obvious new user (applicable only to buildings capable of beneficial use) use).

Repair scheme in progress and (where applicable) end use or user identified; or functionally redundant buildings with new use agreed but not yet implemented.

NOTE Last year's priority category is shown in brackets (otherwise, New Entry is noted).

- CA Conservation Area LB Listed Building LPA Local Planning Authon NP National Park RPG Registered Park and 0 SM Scheduled Monumen UA Unitary Authority WHS World Heritage Site Conservation Area Listed Building Local Planning Authority National Park Registered Park and Garden Scheduled Monument

HERITAGE AT RISK 2022 / NORTH EAST AND YORKSHIRE / NORTHUMBERLAND (NP)

SITE NAME:	C18 water mill at Grasslees, Hepple, Northumberl	and (UA)	
DESIGNATION:	Scheduled Monument	LIST ENTRY NUMBER:	1006404
CONDITION:	Generally unsatisfactory with major localised TREND: Declining problems		
PRINCIPAL VULNERABILITY:	Natural erosion - moderate	NEW ENTRY?:	No
OWNER TYPE:	Mixed, multiple owners	CONTACT:	Sara Rushton 0191 4031642
SITE NAME:	Lordenshaw multivallate hillfort, Romano-British se cemetery, rock art and medieval park pale, Hesleyh (UA)	ettlements, field sys nurst / Hollinghill / '	tem, cairnfield, cross dyke, round cair Whitton and Tosson, Northumberlan
DESIGNATION:	Scheduled Monument	LIST ENTRY NUMBER:	1017196
CONDITION:	Generally unsatisfactory with major localised problems	TREND:	Declining
PRINCIPAL VULNERABILITY:	Bracken	NEW ENTRY?:	Yes
OWNER TYPE:	Private	CONTACT:	Tom Gledhill 0191 4031623
SITE NAME:	Bastle 150 metres south west of Morrelhirst, Holli	nghill, Northumber	land (UA)
DESIGNATION:	Scheduled Monument	LIST ENTRY NUMBER:	1018994
CONDITION:	Generally unsatisfactory with major localised problems	TREND:	Declining
PRINCIPAL VULNERABILITY:	Natural erosion - moderate	NEW ENTRY?:	No
OWNER TYPE:	Private	CONTACT:	Sara Rushton 0191 4031642
SITE NAME:	Hut circle 320 metres west of Threestoneburn Ho	use, Ilderton, Nort	humberland (UA)
DESIGNATION:	Scheduled Monument	LIST ENTRY NUMBER:	1019924
CONDITION:	Generally unsatisfactory with major localised problems	TREND:	Unknown
PRINCIPAL VULNERABILITY:	Bracken	NEW ENTRY?:	No
OWNER TYPE:	Government or agency	CONTACT:	Sara Rushton 0191 4031642
SITE NAME:	Ancient settlements on Hartside Hill, Ingram, Nort	humberland (UA)	
DESIGNATION:	Scheduled Monument	LIST ENTRY NUMBER:	1006539
CONDITION:	Generally satisfactory but with significant localised problems	TREND:	Unknown
PRINCIPAL VULNERABILITY:	Bracken	NEW ENTRY?:	Yes
OWNER TYPE:	Private	CONTACT:	Tom Gledhill 0191 4031623
SITE NAME:	Greaves Ash camp, Ingram, Northumberland (UA)		
DESIGNATION:	Scheduled Monument	LIST ENTRY NUMBER:	1006588
CONDITION:	Generally satisfactory but with significant localised problems	TREND:	Unknown
PRINCIPAL VULNERABILITY:	Animal burrowing - moderate	NEW ENTRY?:	No
OWNER TYPE:	Private	CONTACT:	Sara Rushton 0191 4031642
SITE NAME:	Settlement on south east slope of Ewe Hill, Ingram	, Northumberland	(UA)
DESIGNATION:	Scheduled Monument	LIST ENTRY NUMBER:	1002916
CONDITION:	Extensive significant problems	TREND:	Declining
PRINCIPAL VULNERABILITY:	Forestry	NEW ENTRY?:	No
OWNER TYPE:	Private	CONTACT:	Sara Rushton 0191 4031642

PRIORITY CATEGORIES

Immediate risk of further rapid deterioration or loss of fabric; no А

- Immediate risk of further rapid deterioration or loss of fabric; solution agreed but not yet В
- implemented. C Slow decay; no solution agreed.

 D Slow decay; solution agreed but F not yet implemented.
 E Under repair or in fair to good repair, but no user identified; or under threat of vacancy with no obvious new user (applicable only to buildings capable of beneficial use) use).

Repair scheme in progress and (where applicable) end use or user identified; or functionally redundant buildings with new use agreed but not yet implemented.

NOTE Last year's priority category is shown in brackets (otherwise, New Entry is noted).

- CA Conservation Area LB Listed Building LPA Local Planning Authon NP National Park RPG Registered Park and 0 SM Scheduled Monumen UA Unitary Authority WHS World Heritage Site Conservation Area Listed Building Local Planning Authority National Park Registered Park and Garden Scheduled Monument

HERITAGE AT RISK 2022 / NORTH EAST AND YORKSHIRE / NORTHUMBERLAND (NP)

SITE NAME:	Unenclosed hut circle settlement, field system, cair Linhope Spout, Ingram, Northumberland (UA)	nfield and cord rig	cultivation immediately north west c
DESIGNATION:	Scheduled Monument	LIST ENTRY NUMBER:	1020247
CONDITION:	Generally unsatisfactory with major localised problems	TREND:	Declining
PRINCIPAL VULNERABILITY:	Plant growth	NEW ENTRY?:	No
OWNER TYPE:	Private	CONTACT:	Sara Rushton 0191 4031642
SITE NAME:	Ingram Farm: prehistoric to post-medieval settleme Northumberland (UA)	ent, agricultural and	l funerary remains, Ingram / Alnham,
DESIGNATION:	Scheduled Monument	LIST ENTRY NUMBER:	1021382
CONDITION:	Extensive significant problems	TREND:	Improving
PRINCIPAL VULNERABILITY:	Plant growth	NEW ENTRY?:	No
OWNER TYPE:	Private	CONTACT:	Tom Gledhill 0191 4031623
SITE NAME:	Roman period native enclosed farmstead 320 metr Northumberland (UA)	es north west of So	outhernknowe, Kirknewton,
DESIGNATION:	Scheduled Monument	LIST ENTRY NUMBER:	1014488
CONDITION:	Generally satisfactory but with minor localised problems	TREND:	Stable
PRINCIPAL VULNERABILITY:	Bracken	NEW ENTRY?:	No
OWNER TYPE:	Private	CONTACT:	Tom Gledhill 0191 4031623
SITE NAME:	Roman period native enclosed farmstead 370 metr Northumberland (UA)	res WNW of South	ernknowe, Kirknewton,
DESIGNATION:	Scheduled Monument	LIST ENTRY NUMBER:	1014491
CONDITION:	Extensive significant problems	TREND:	Declining
PRINCIPAL VULNERABILITY:	Bracken	NEW ENTRY?:	No
OWNER TYPE:	Private	CONTACT:	Tom Gledhill 0191 4031623
SITE NAME:	Roman period native enclosed settlement 270 met	res ESE of Fleehope	e, Kirknewton, Northumberland (UA
DESIGNATION:	Scheduled Monument	LIST ENTRY NUMBER:	1014501
CONDITION:	Generally unsatisfactory with major localised problems	TREND:	Declining
PRINCIPAL VULNERABILITY:	Forestry	NEW ENTRY?:	No
OWNER TYPE:	Private	CONTACT:	Tom Gledhill 0191 4031623
SITE NAME:	Roman period native enclosed settlement and med Kirknewton, Northumberland (UA)	lieval sheiling 165 m	netres north east of Dunsdale,
DESIGNATION:	Scheduled Monument	LIST ENTRY NUMBER:	1014680
CONDITION:	Generally satisfactory but with significant localised problems	TREND:	Declining
PRINCIPAL VULNERABILITY:	Natural erosion - moderate	NEW ENTRY?:	No
OWNER TYPE:	Private	CONTACT:	Tom Gledhill 0191 4031623
SITE NAME:	Settlement north of White Law, Kirknewton, Nort	thumberland (UA)	
DESIGNATION:	Scheduled Monument	LIST ENTRY NUMBER:	1006456
	Generally satisfactory but with significant localised	TREND:	Unknown
CONDITION:	problems		
CONDITION: PRINCIPAL VULNERABILITY:	problems Bracken	NEW ENTRY?:	No

PRIORITY CATEGORIES

Immediate risk of further rapid deterioration or loss of fabric; no А

Immediate risk of further rapid deterioration or loss of fabric; solution agreed but not yet В

implemented. C Slow decay; no solution agreed.

 D Slow decay; solution agreed but F not yet implemented.
 E Under repair or in fair to good repair, but no user identified; or under threat of vacancy with no obvious new user (applicable only to buildings capable of beneficial use) use).

Repair scheme in progress and (where applicable) end use or user identified; or functionally redundant buildings with new use agreed but not yet implemented.

NOTE Last year's priority category is shown in brackets (otherwise, New Entry is noted).

ABBREVIATIONS

CA Conservation Area LB Listed Building LPA Local Planning Authon NP National Park RPG Registered Park and 0 SM Scheduled Monumen UA Unitary Authority WHS World Heritage Site

- Conservation Area Listed Building Local Planning Authority National Park Registered Park and Garden Scheduled Monument

HERITAGE AT RISK 2022 / NORTH EAST AND YORKSHIRE / NORTHUMBERLAND (NP)

SITE NAME:	Settlement on the east slope of The Bell, Kirknewton, Northumberland (UA)				
DESIGNATION:	Scheduled Monument	1006465			
CONDITION:	Generally satisfactory but with significant localised problems	TREND:	Declining		
PRINCIPAL VULNERABILITY:	Plant growth	NEW ENTRY?:	No		
OWNER TYPE:	Private	CONTACT:	Sara Rushton 0191 4031642		
SITE NAME:	Settlement, field systems and terraces on the south east slope of Yeavering Bell, Kirknewton, Northumberland (UA)				
DESIGNATION:	Scheduled Monument	LIST ENTRY NUMBER:	1006460		
CONDITION:	Extensive significant problems	TREND:	Improving		
PRINCIPAL VULNERABILITY:	Bracken	NEW ENTRY?:	No		
OWNER TYPE:	Private	CONTACT:	Sara Rushton 0191 4031642		
SITE NAME:	Three Roman period native settlements and later on Northumberland (UA)	droveway 750m sou	ith west of Torleehouse, Kirknewton		
DESIGNATION:	Scheduled Monument	LIST ENTRY NUMBER:	1016138		
CONDITION:	Generally satisfactory but with significant localised problems	TREND:	Declining		
PRINCIPAL VULNERABILITY:	Bracken	NEW ENTRY?:	No		
OWNER TYPE:	Private	CONTACT:	Tom Gledhill 0191 4031623		
SITE NAME:	Romano-British farmstead 850 metres south of Tro	oughend, Otterburi	n, Northumberland (UA)		
DESIGNATION:	Scheduled Monument	LIST ENTRY NUMBER:	1009380		
CONDITION:	Extensive significant problems	TREND:	Declining		
PRINCIPAL VULNERABILITY:	Bracken	NEW ENTRY ?:	No		
OWNER TYPE:	Mixed, multiple owners	CONTACT:	Sara Rushton 0191 4031642		
SITE NAME:	Fishponds, 450 metres north east of Sewingshields, Simonburn, Northumberland (UA)				
DESIGNATION:	Scheduled Monument	LIST ENTRY NUMBER:	1011081		
CONDITION:	Generally unsatisfactory with major localised problems	TREND:	Stable		
PRINCIPAL VULNERABILITY:	Stock erosion - moderate	NEW ENTRY?:	No		
OWNER TYPE:	Private	CONTACT:	Mike Collins 0191 4031632		
SITE NAME:	Walwick Fell Roman temporary camp, Warden, No	,)		
DESIGNATION:	Scheduled Monument, WHS	LIST ENTRY NUMBER:	1010935		
CONDITION:	Extensive significant problems	TREND:	Stable		
PRINCIPAL VULNERABILITY:	Scrub/tree growth	NEW ENTRY?:	No		
OWNER TYPE:	Private	CONTACT:	Mike Collins 0191 4031632		
SITE NAME:	Romano-British farmstead, 175 metres south of Co	ockpit Well, Whitte			
DESIGNATION:	Scheduled Monument	LIST ENTRY NUMBER:	1009582		
CONDITION:	Extensive significant problems	TREND:	Declining		
PRINCIPAL VULNERABILITY:	Bracken	NEW ENTRY?:	No		
OWNER TYPE:	Commercial company	CONTACT:	Sara Rushton 0191 4031642		

PRIORITY CATEGORIES

Immediate risk of further rapid deterioration or loss of fabric; no А

- Immediate risk of further rapid deterioration or loss of fabric; solution agreed but not yet В
- implemented. C Slow decay; no solution agreed.

 D Slow decay; solution agreed but F not yet implemented.
 E Under repair or in fair to good repair, but no user identified; or under threat of vacancy with no obvious new user (applicable only to buildings capable of beneficial use) use).

Repair scheme in progress and (where applicable) end use or user identified; or functionally redundant buildings with new use agreed but not yet implemented.

NOTE Last year's priority category is shown in brackets (otherwise, New Entry is noted).

- CA Conservation Area LB Listed Building LPA Local Planning Authon NP National Park RPG Registered Park and 0 SM Scheduled Monumen UA Unitary Authority WHS World Heritage Site Conservation Area Listed Building Local Planning Authority National Park Registered Park and Garden Scheduled Monument

TEES VALLEY

DARLINGTON (UA)			
	SITE NAME:	Goods Shed at North Road Station, Darlington	Built in 1833, the goods shed is an early component of the Stockton & Darlington Railway, the world's first modern with the stockton is further that is 1920, 40 its tweet the stock of the
A LOGI	DESIGNATION:	Listed Building grade II*, CA	railway. Extended in 1839-40, it was the main goods handling facility for the railway. Of a single storey, it
-1010-	CONDITION:	Poor	consists of two parallel ranges of sandstone with classical detailing. There is some structural movement, particularly
	OCCUPANCY:	Occupied/in use	to the clock tower, and the building has suffered from
	PRIORITY CATEGORY:	D (D)	heritage crime. The building is to be used as part of Darlington's Railway Heritage Quarter and will be repaired
	OWNER TYPE:	Local authority	in advance of the bicentenary of the Stockton & Darlington Railway in 2025.
© Historic England	LIST ENTRY NUMBER:	1121262	Contact: Giles Proctor 01904 601981
	SITE NAME:	Dovecote, 45 metres east of Manor House, Houghton Bank Lane, Houghton Le Side	Dovecote, probably medieval. Disused and requires roof repairs, repointing and removal of vegetation from walls. These works, alongside internal clearance of debris and
1 STANDER	DESIGNATION:	Listed Building grade II*	lime washing of the external stonework, were granted Listed Building Consent in May 2019, as part of a wider
	CONDITION:	Poor	scheme for the residential conversion of the farmstead.
	OCCUPANCY:	N/A	
	PRIORITY CATEGORY:	D (D)	
	OWNER TYPE:	Commercial company	
© Historic England	LIST ENTRY NUMBER:	1121194	Contact: Rosa Teira Paz 0191 4031620
	SITE NAME:	Church of All Saints, Sockburn Lane, Neasham	An important site containing the ruined remains of a pre- Conquest church. Repair works were completed in 2006,
	DESIGNATION:	Scheduled Monument and Listed Building grade I	and again in 2010, with Historic England funding. Discussions are underway about the site's future, with interest from a new owner.
	CONDITION:	Fair	
and the second se	OCCUPANCY:	Vacant/not in use	
	PRIORITY CATEGORY:	E (E)	
	OWNER TYPE:	Religious organisation	
© Historic England	LIST ENTRY NUMBER:	1002340 and 1185947	Contact: Sara Rushton 0191 4031642
4	SITE NAME:	Church of St Cuthbert, Market Place, Darlington	St Cuthbert's is one of the most important churches in the Early English style of Gothic architecture in the north of
	DESIGNATION:	Listed Place of Worship grade I, CA	England. The nave, transepts and chancel are housed beneath steeply pitched roofs whose covering is affected by significant problems. The building is becoming
	CONDITION:	Poor	increasingly difficult to maintain in a weathertight condition. A first phase of roof repairs was undertaken in 2016,
	PRIORITY CATEGORY:	D (D)	followed by a second phase in 2018. Both phases were made possible with funding from the National Lottery
	OWNER TYPE:	Religious organisation	Heritage Fund Grants for Places of Worship scheme.
© Historic England	LIST ENTRY NUMBER:	1121280	Further works are being planned. Contact: Maria Carballeira 0191 4031650
	SITE NAME:	Church of St Hilda, Park Gate, Darlington	Built 1887-88 in red brick in the Early English style by eminent C19 church architect JL Pearson. The stained glass and interior fittings were removed soon after closure in
REAL	DESIGNATION:	Listed Place of Worship grade II, CA	1986. The church then suffered a fire before being acquired and re-used for worship by the Life and Light Mission. Roof
	CONDITION:	Poor	coverings are reaching the end of their life and low level brickwork is in need of repair.
	PRIORITY CATEGORY:	C (C)	
A REAL PROPERTY AND A REAL	OWNER TYPE:	Religious organisation	
© Historic England	LIST ENTRY NUMBER:	1322955	Contact: Maria Carballeira 0191 4031650
			ABBREVIATIONS

PRIORITY CATEGORIES

- implemented. C Slow decay; no solution agreed.
- A Immediate risk of further rapid deterioration or loss of fabric; no solution agreed.
 B Immediate risk of further rapid deterioration or loss of fabric; solution agreed but not yet implemented.
 C Slow decay; no solution agreed. use).
 - Repair scheme in progress and (where applicable) end use or user identified; or functionally redundant buildings with new use agreed but not yet implemented.
- NOTE Last year's priority category is shown in brackets (otherwise, New Entry is noted).

- CA Conservation Area LB Listed Building LPA Local Planning Authon NP National Park RPG Registered Park and 0 SM Scheduled Monumen UA Unitary Authority WHS World Heritage Site Conservation Area Listed Building Local Planning Authority National Park Registered Park and Garden Scheduled Monument

HERITAGE AT RISK 2022 / NORTH EAST AND YORKSHIRE / DARLINGTON (UA) / HARTLEPOOL (UA)

SITE NAME:	Northgate		
DESIGNATION:	Conservation Area, 15 LBs, part in SM	NEW ENTRY?:	No
CONDITION:	Very bad	TREND:	Deteriorating
VULNERABILITY:	Low	CONTACT:	Conservation Officer (LPA) 01325 406326
SITE NAME:	Victoria Embankment		
DESIGNATION:	Conservation Area, LB grade II, part in RPG grade II	NEW ENTRY?:	No
CONDITION:	Poor	TREND:	Deteriorating
VULNERABILITY:	Low	CONTACT:	Conservation Officer (LPA) 01325 406326
SITE NAME:	West End		
DESIGNATION:	Conservation Area, 39 LBs, part in RPG grade II	NEW ENTRY?:	No
CONDITION:	Poor	TREND:	Deteriorating
VULNERABILITY:	Low	CONTACT:	Conservation Officer (LPA) 01325 406326

HARTLEPOOL (UA)

Forlard	SITE NAME:	Church of St Mary, Durham Street, Hartlepool, Headland	Designed in 1850 by the architect JA Hansom, St Mary's church has a west tower (from which a spire was removed
	DESIGNATION:	Listed Place of Worship grade II, CA	c1945) and a bowed apsidal chancel. The external limestone walls are displaying numerous problems, including multiple vertical fractures at the west end of the
	CONDITION:	Poor	building, some pockets of deep erosion, open joints, internal powdering and inappropriate cement repairs which
	PRIORITY CATEGORY:	C (C)	are failing. Funding is being pursued as part of a site-wide
	OWNER TYPE:	Religious organisation	strategy that includes the repair of the adjoining Presbytery and a neighbouring property.
	LIST ENTRY NUMBER:	1250263	Contact: Maria Carballeira 0191 4031650

© Historic England

	SITE NAME:	Church of St Hilda, High Street, Hartlepool Headland, Headland	Built on an exposed site near the sea, around 1200 on the site of a C7 monastery, incorporating the remains of an
	DESIGNATION:	Listed Place of Worship grade I, CA	early-C12 church. The church includes Saxon and medieval architectural fragments and has undergone several re- designs, being fully restored between 1925 -1932.
	CONDITION:	Poor	Continued structural movement of the tower; missing roof flashings causing dampness in walls and timber roofs.
	PRIORITY CATEGORY:	A (C)	Masonry decay and clerestory ferramenta severely
	OWNER TYPE:	Religious organisation	corroded. The building has been the subject of heritage crime. Funding is being explored after an unsuccessful bid in
	LIST ENTRY NUMBER:	1263355	2017 to the National Lottery Heritage Fund.
ınd			Contact: Maria Carballeira 0191 4031650

© Historic England

SITE NAME:Low Throston deserted medieval villageDESIGNATION:Scheduled MonumentINTE NUTMBER:106765CONDITION:Generally satisfactory but with significant localisia problemsIREND:StablePRINCIPAL VULNERABILITY:Deterioration - in need of managementNEW ENTRY:NoOWNER TYPE:PrivateCONTACT:Lee McFarlane 0191 4031659SITE NAME:Charch Street, HartlepoolNEW ENTRY:NoDESIGNATION:Conservation Area, 18 LBSNEW ENTRY:NoONDITION:Very badIREND:ImprovingVULNERABILITY:MediumContact:Stah Scarr (LPA) 01429 523275				
CONDITION:Generally satisfactory but with significant localised problemsTREND:StablePRINCIPAL VULNERABILITY:Deterioration - in need of managementNEW ENTRY?:NoOWNER TYPE:PrivateCONTACT:Lee McFarlane 0191 4031659SITE NAME:Church Street, HartlepoolSTERNAME:NEW ENTRY?:NoDESIGNATION:Conservation Area, 18 LBsNEW ENTRY?:NoCONDITION:Very badTREND:Improving	SITE NAME:	Low Throston deserted medieval village		
PRINCIPAL VULNERABILITY: Deterioration - in need of management NEW ENTRY?: No OWNER TYPE: Private CONTACT: Lee McFarlane 0191 4031659 SITE NAME: Church Street, Hartlepool VILINERABILITY: No DESIGNATION: Conservation Area, 18 LBs NEW ENTRY?: No CONDITION: Very bad TREND: Improving	DESIGNATION:	Scheduled Monument	LIST ENTRY NUMBER:	1006765
OWNER TYPE: Private CONTACT: Lee McFarlane 0191 4031659 SITE NAME: Church Street, Hartlepool DESIGNATION: Conservation Area, 18 LBs NEW ENTRY?: No CONDITION: Very bad TREND: Improving	CONDITION:		TREND:	Stable
SITE NAME: Church Street, Hartlepool DESIGNATION: Conservation Area, 18 LBs CONDITION: Very bad	PRINCIPAL VULNERABILITY:	Deterioration - in need of management	NEW ENTRY?:	No
DESIGNATION: Conservation Area, 18 LBs NEW ENTRY?: No CONDITION: Very bad TREND: Improving	OWNER TYPE:	Private	CONTACT:	Lee McFarlane 0191 4031659
CONDITION: Very bad TREND: Improving	SITE NAME:	Church Street, Hartlepool		
inproving	DESIGNATION:	Conservation Area, 18 LBs	NEW ENTRY?:	No
VULNERABILITY: Medium CONTACT: Sarah Scarr (LPA) 01429 523275	CONDITION:	Very bad	TREND:	Improving
	VULNERABILITY:	Medium	CONTACT:	Sarah Scarr (LPA) 01429 523275

PRIORITY CATEGORIES

Immediate risk of further rapid deterioration or loss of fabric; no А

Immediate risk of further rapid deterioration or loss of fabric; solution agreed but not yet В implemented.

C Slow decay; no solution agreed.

 D Slow decay; solution agreed but F not yet implemented.
 E Under repair or in fair to good repair, but no user identified; or under threat of vacancy with no obvious new user (applicable only to buildings capable of beneficial use) use).

Repair scheme in progress and (where applicable) end use or user identified; or functionally redundant buildings with new use agreed but not yet implemented.

NOTE Last year's priority category is shown in brackets (otherwise, New Entry is noted).

- CA LB LPA NP RPG SM
- Conservation Area Listed Building Local Planning Authority National Park Registered Park and Garden Scheduled Monument
- UA Unitary Authority WHS World Heritage Site

HERITAGE AT RISK 2022 / NORTH EAST AND YORKSHIRE / HARTLEPOOL (UA) / MIDDLESBROUGH (UA) / NORTH YORK MOORS (NP) / REDCAR AND CLEVELAND (UA)

SITE NAME:	Headland, Hartlepool, Headland		
DESIGNATION:	Conservation Area, 35 LBs, 2 SMs	NEW ENTRY?:	No
CONDITION:	Very bad	TREND:	Deteriorating
VULNERABILITY:	High	CONTACT:	Sarah Scarr (LPA) 01429 523275
SITE NAME:	Park, Hartlepool		
DESIGNATION:	Conservation Area, 10 LBs, RPG grade II	NEW ENTRY?:	No
CONDITION:	Fair	TREND:	Deteriorating significantly
VULNERABILITY:	High	CONTACT:	Sarah Scarr (LPA) 01429 523275
SITE NAME:	Seaton Carew, Hartlepool		
DESIGNATION:	Conservation Area, 17 LBs	NEW ENTRY?:	No
CONDITION:	Very bad	TREND:	Deteriorating
VULNERABILITY:	High	CONTACT:	Sarah Scarr (LPA) 01429 523275

MIDDLESBROUGH (UA)

SITE NAME:	Acklam Hall, Acklam		
DESIGNATION:	Conservation Area, LB grade I	NEW ENTRY?:	No
CONDITION:	Fair	TREND:	Deteriorating
VULNERABILITY:	Medium	CONTACT:	Heather Nelson (LPA) 01642 729116
SITE NAME:	Middlesbrough Historic Quarter		
SITE NAME: DESIGNATION:	Middlesbrough Historic Quarter Conservation Area, 20 LBs	NEW ENTRY?:	No
	-	NEW ENTRY?: TREND:	No Improving

NORTH YORK MOORS (NP)

SITE NAME:	Pinchinthorpe Hall moated site and post medieval gardens, Guisborough, Redcar and Cleveland (UA)			
DESIGNATION:	Scheduled Monument, 2 LBs	LIST ENTRY NUMBER:	1013215	
CONDITION:	Generally unsatisfactory with major localised problems	TREND:	Stable	
PRINCIPAL VULNERABILITY:	Gardening	NEW ENTRY ?:	No	
OWNER TYPE:	Private	CONTACT:	Tom Gledhill 0191 4031623	

REDCAR AND CLEVELAND (UA)

	SITE NAME:	Bastion and ha-ha wall, north of Kirkleatham Hall Stables, Kirkleatham, Redcar	Early to mid-C18 bastion and adjoining ha-ha. The bastion is badly vandalised and robbed of much stonework. A conservation plan for structures on the Kirkleatham Hall
	DESIGNATION:	Listed Building grade II*, CA	estate was completed in 2008. Some consolidation work, part-funded by Historic England, was carried out on the
toric England	CONDITION:	Very bad	bastion during 2011-12 but further repairs are required and the ha-ha remains in a very poor condition.
	OCCUPANCY:	N/A	the na haremans in a very poor condition.
	PRIORITY CATEGORY:	A (A)	
	OWNER TYPE:	Local authority	
	LIST ENTRY NUMBER:	1329608	Contact: Martin Lowe 0191 4031653

© Histo

PRIORITY CATEGORIES

- Immediate risk of further rapid deterioration or loss of fabric; no А
- solution agreed. Immediate risk of further rapid deterioration or loss of fabric; В solution agreed but not yet implemented.
- C Slow decay; no solution agreed.

 D Slow decay; solution agreed but F not yet implemented.
 E Under repair or in fair to good repair, but no user identified; or under threat of vacancy with no obvious new user (applicable only to buildings capable of beneficial use) use).

Repair scheme in progress and (where applicable) end use or user identified; or functionally redundant buildings with new use agreed but not yet implemented.

NOTE Last year's priority category is shown in brackets (otherwise, New Entry is noted).

- CA LB
- LPA NP RPG SM
- Conservation Area Listed Building Local Planning Authority National Park Registered Park and Garden Scheduled Monument
- UA Unitary Authority WHS World Heritage Site

HERITAGE AT RISK 2022 / NORTH EAST AND YORKSHIRE / REDCAR AND CLEVELAND (UA)



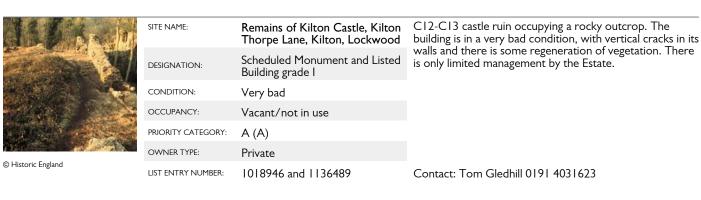
A STATE OF	SITE NAME:	Bastion, north west of Kirkleatham Hall Stables, Kirkleatham, Redcar	Mid-C18 bastion. Badly vandalised and robbed of much stonework. A conservation plan for structures on the Kirkleatham Hall estate was completed in 2008. Some
	DESIGNATION:	Listed Building grade II*, CA	urgent repairs, part-funded by Historic England, were carried out during 2011-12 but further works are required
	CONDITION:	Poor	to complete the consolidation of the structure.
	OCCUPANCY:	N/A	
	PRIORITY CATEGORY:	C (C)	
	OWNER TYPE:	Local authority	
	LIST ENTRY NUMBER:	1160124	Contact: Martin Lowe 0191 4031653

© Redcar and Cleveland Borough Council



	SITE NAME:	Kirkleatham Hall Stables, Kirkleatham, Redcar	Early-C18 stable block. A conservation plan for structures on the Kirkleatham Hall estate was completed in 2008. The
	DESIGNATION:	Listed Building grade II*, CA	stable block was repaired, part-funded by Historic England grant-aid, during 2011-12 and is now in good condition.
min fi	CONDITION:	Good	The Local Planning Authority has commissioned a detailed feasibility study which will look at potential new uses.
	OCCUPANCY:	Vacant/not in use	leasionity study which will look at potential new uses.
	PRIORITY CATEGORY:	E (E)	
-	OWNER TYPE:	Local authority	
	LIST ENTRY NUMBER:	1160085	Contact: Martin Lowe 0191 4031653

© Historic England Archive



4	SITE NAME:	Christ Church, Coatham Road, Redcar	Christ Church was built in 1854 and its soaring spire of sandstone with limestone dressings is a local landmark. The
A	DESIGNATION:	Listed Place of Worship grade II, CA	external stonework is subject to advanced weathering and decay; but essential repairs to the spire and the tower were completed in 2020 through the National Lottery
	CONDITION:	Poor	Heritage Fund Grants for Places of Worship scheme. The slated roof coverings are reaching the end of their
	PRIORITY CATEGORY:	С (В)	serviceable life, and so far only the roofs to either side of
4912181211	OWNER TYPE:	Religious organisation	the chancel valley and the north porch roof have been re- roofed. Windows are in disrepair and upper clerestory
	LIST ENTRY NUMBER:	1159776	windows are particularly vulnerable.
Historic England			Contact: Maria Carballeira 0191 4031650

©Ні

SITE NAME:	Bowl barrow, I kilometre north west of High Cour	t Green, Guisboro	ugh
DESIGNATION:	Scheduled Monument	LIST ENTRY NUMBER:	1011285
CONDITION:	Generally unsatisfactory with major localised problems	TREND:	Improving
PRINCIPAL VULNERABILITY:	Stock erosion - extensive	NEW ENTRY ?:	No
OWNER TYPE:	Private	CONTACT:	Tom Gledhill 0191 4031623

PRIORITY CATEGORIES

Immediate risk of further rapid deterioration or loss of fabric; no А

D

Е

- solution agreed. Immediate risk of further rapid deterioration or loss of fabric; В solution agreed but not yet implemented.
- C Slow decay; no solution agreed.

Slow decay; solution agreed but F not yet implemented.

Under repair or in fair to good repair, but no user identified; or under threat of vacancy with no obvious new user (applicable only to buildings capable of beneficial use).

Repair scheme in progress and (where applicable) end use or user identified; or functionally redundant buildings with new use agreed but not yet implemented.

NOTE Last year's priority category is shown in brackets (otherwise, New Entry is noted).

ABBREVIATIONS

- CA
- LB LPA
- Conservation Area Listed Building Local Planning Authority National Park NP RPG
- Registered Park and Garden Scheduled Monument SM

UA WHS Unitary Authority World Heritage Site

HERITAGE AT RISK 2022 / NORTH EAST AND YORKSHIRE / REDCAR AND CLEVELAND (UA) / STOCKTON-ON-TEES (UA)

SITE NAME:	Eston Nab hill fo	rt, palisaded settlement and beaco	n, Guisborough	
DESIGNATION:	Scheduled Monu	ment	LIST ENTRY NUMBER:	1011273
CONDITION:	Generally satisfac problems	tory but with significant localised	TREND:	Declining
PRINCIPAL VULNERABILITY:	Vandalism		NEW ENTRY ?:	No
OWNER TYPE:	Local authority		CONTACT:	Lee McFarlane 0191 4031659
SITE NAME:	Manorial settlem Marske and New		l system, immediat	ely north of Marske Inn Farm, Saltburn,
DESIGNATION:	Scheduled Monu	ment	LIST ENTRY NUMBER:	1018948
CONDITION:	Generally satisfac problems	tory but with significant localised	TREND:	Stable
PRINCIPAL VULNERABILITY:	Stock erosion - m	noderate	NEW ENTRY?:	No
OWNER TYPE:	Local authority		CONTACT:	Tom Gledhill 0191 4031623
15	SITE NAME:	Valley Gardens, Saltburn, Saltburn, Marske and New Marske / Skelton and Brotton	principally by Jos subsided and tre	rounds developed from 1861 to designs eph Newton. Paths and steps have e and shrub growth has been allowed to
	DESIGNATION:	Registered Park and Garden grade II, 2 LBs, CA	nature of the site	ed, mainly due to the steeply sloping e. The Albert Memorial and other d the site have suffered from vandalism bu
- all - all -	CONDITION:	Generally satisfactory but with significant localised problems	has divided the c	epair. Development of a private residence wnership of the site. An active 'friends established and a Conservation
State of the state	VULNERABILITY:	Medium	Management Pla	n has been produced. Coastal
© Historic England	TREND:	Improving	_ Communities Re _ further works.	vival Fund money has been awarded for
	NEW ENTRY?:	No		
	OWNER TYPE:	Local authority, multiple owners		

SITE NAME:	Coatham (formerly Redcar)		
DESIGNATION:	Conservation Area, 5 LBs	NEW ENTRY?:	No
CONDITION:	Very bad	TREND:	No significant change
VULNERABILITY:	Medium	CONTACT:	Tim Brown (LPA) 01287 612616
SITE NAME:	Loftus		
site name: designation:	Loftus Conservation Area, 31 LBs	NEW ENTRY ?:	No
		NEW ENTRY?: TREND:	No Deteriorating

STOCKTON-ON-TEES (UA)

-				
An I	Mark.	en alle	E. On	-
		- P		- 110
	A.F.	Side C	S.A.B	1
e fe	-			
			AL TI	

- (-	,		
	SITE NAME:	Ruins of Church of St Thomas a Becket, Durham Road	Ruins of late-C12 church that was altered significantly in 1789. Now a roofless, part-collapsed, ruin and
	DESIGNATION:	Scheduled Monument and Listed Building grade I	consolidation of the remains is required.
1.4	CONDITION:	Very bad	
PACH	OCCUPANCY:	Vacant/not in use	
	PRIORITY CATEGORY:	A (A)	
	OWNER TYPE:	Private	
	LIST ENTRY NUMBER:	1017321 and 1329821	Contact: Tom Gledhill 0191 4031623

© Historic England Archive

PRIC	DRIT	Y	CA	ΓE	GC	R	ES

- Immediate risk of further rapid deterioration or loss of fabric; no А
- Immediate risk of further rapid deterioration or loss of fabric; solution agreed but not yet В implemented.
- C Slow decay; no solution agreed.

LIST ENTRY NUMBER:

1001429

 D Slow decay; solution agreed but F not yet implemented.
 E Under repair or in fair to good repair, but no user identified; or under threat of vacancy with no obvious new user (applicable only to buildings capable of beneficial use) use).

Repair scheme in progress and (where applicable) end use or user identified; or functionally redundant buildings with new use agreed but not yet implemented.

NOTE Last year's priority category is shown in brackets (otherwise, New Entry is noted).

Contact: Chris Mayes 0191 4031646

- CA Conservation Area LB Listed Building LPA Local Planning Authon NP National Park RPG Registered Park and 0 SM Scheduled Monumen UA Unitary Authority WHS World Heritage Site

 - Conservation Area Listed Building Local Planning Authority National Park Registered Park and Garden Scheduled Monument

HERITAGE AT RISK 2022 / NORTH EAST AND YORKSHIRE / STOCKTON-ON-TEES (UA) / GATESHEAD

		()	
	SITE NAME:	Phosphate rock silo (No. 15), Haverton Hill, Former ICI., Billingham	Reinforced concrete silo of 1928-29. Parabolic cross- section with reinforced concrete arches, with ribs at the ends. Designed by Monnoyer British Construction Ltd, for
	DESIGNATION:	Listed Building grade II*	the storage of phosphate rock imported for the production of fertilizer. This is the earliest surviving example of this
	CONDITION:	Poor	type of silo in England. The owner is considering options for repair and re-use.
	OCCUPANCY:	Vacant/not in use	
Street Street in the second se	PRIORITY CATEGORY:	C (C)	
	OWNER TYPE:	Commercial company	
© Historic England Archive	LIST ENTRY NUMBER:	1115821	Contact: Martin Lowe 0191 4031653

TYNE AND WEAR

C ^ 7	FECL	IEAD
GAI	டை	IEAD

STATE ST	SITE NAME:	Dunston Staiths	Built by North Eastern Railway Company, opened 1893.
A XA	DESIGNATION:	Scheduled Monument and Listed Building grade II	Closed in 1970s after being the last working staiths on the Tyne. Fire damage in 2003, 2010 and 2020. A conservation plan, condition survey and feasibility study have been
	CONDITION:	Poor	produced. Repairs in 2016 funded by National Lottery Heritage Fund and Historic England, also funder of further
	OCCUPANCY:	N/A	project development work 2018. Current multi-
	PRIORITY CATEGORY:	D (D)	partnership collaboration to find a long-term solution. Cultural Recovery Fund grant to install temporary access
	OWNER TYPE:	Charity (heritage)	scaffold and other improvements. Community Rénewal Fund (2022) enabling further project development.
© Historic England	LIST ENTRY NUMBER:	1005898 and 1248994	Contact: Sara Rushton 0191 4031642
A	SITE NAME:	Gibside Hall, B6314, Gibside Estate, Rowlands Gill, Whickham	Large house/hall of 1603-20, enlarged in the C18 and altered early in the C19. Fell into disrepair early in the C20 and now a roofless shell in poor condition. Set in an early
	SITE NAME: DESIGNATION:	Estate, Rowlands Gill,	altered early in the C19. Fell into disrepair early in the C20 and now a roofless shell in poor condition. Set in an early to mid-C18 park. Some stabilisation works undertaken but
		Estate, Rowlands Gill, Whickham Scheduled Monument and Listed Building grade II*, RPG grade I,	altered early in the C19. Fell into disrepair early in the C20 and now a roofless shell in poor condition. Set in an early to mid-C18 park. Some stabilisation works undertaken but comprehensive approach to consolidation and potential for
	Designation:	Estate, Rowlands Gill, Whickham Scheduled Monument and Listed Building grade II*, RPG grade I, CA	altered early in the C19. Fell into disrepair early in the C20 and now a roofless shell in poor condition. Set in an early to mid-C18 park. Some stabilisation works undertaken but comprehensive approach to consolidation and potential for
© Historic England	DESIGNATION: CONDITION:	Estate, Rowlands Gill, Whickham Scheduled Monument and Listed Building grade II*, RPG grade I, CA Very bad	altered early in the C19. Fell into disrepair early in the C20 and now a roofless shell in poor condition. Set in an early to mid-C18 park. Some stabilisation works undertaken but comprehensive approach to consolidation and potential for

1017224 and 1299730

LIST ENTRY NUMBER:



SITE NAME:	Ravensworth Castle (Nash House), Lamesley	Nash house of 1808 for Sir Thomas Liddell, completed 1846 but now a ruin following extensive demolition in
DESIGNATION:	Listed Building grade II*, CA	1950s. Urgent repairs were completed by the owners in 2015 following a condition survey commissioned by the
CONDITION:	Very bad	Local Authority using Historic England grant-aid. An outline scope of works and costings for repair have also been
OCCUPANCY:	N/A	produced. In-principle agreement with the owner to repair
PRIORITY CATEGORY:	B (B)	all of the designated heritage assets within the castle complex as ruins on a phased basis, beginning with the
OWNER TYPE:	Private	scheduled medieval remains, a process which began in 2018.
LIST ENTRY NUMBER:	1025151	Contact: Mike Collins 0191 4031632

© Historic England

PRIORITY CATEGORIES

- Immediate risk of further rapid deterioration or loss of fabric; no А
- Immediate risk of further rapid deterioration or loss of fabric; solution agreed but not yet В implemented.
- C Slow decay; no solution agreed.

 D Slow decay; solution agreed but F not yet implemented.
 E Under repair or in fair to good repair, but no user identified; or under threat of vacancy with no obvious new user (applicable only to buildings capable of beneficial use) use).

Repair scheme in progress and (where applicable) end use or user identified; or functionally redundant buildings with new use agreed but not yet implemented.

NOTE Last year's priority category is shown in brackets (otherwise, New Entry is noted).

Contact: Martin Lowe 0191 4031653

- CA LB LPA NP RPG SM

- Conservation Area Listed Building Local Planning Authority National Park Registered Park and Garden Scheduled Monument
- UA Unitary Authority WHS World Heritage Site

HERITAGE AT RISK 2022 / NORTH EAST AND YORKSHIRE / GATESHEAD

HERITAGE AT RISK 2022 / NORTH				
A second and	SITE NAME:	Ravensworth Castle, Cross Lane, Lamesley	Medieval castle of which two C14 corner towers a of its curtain wall survive in poor condition, as well	
	DESIGNATION: Scheduled Monument and Listed Building grade II*, LB grade II, CA		associated archaeological deposits. A detailed repair scheme for the medieval castle remains began in 2018, to be phased over 5 years.	
	CONDITION:	Very bad		
	OCCUPANCY:	N/A		
	PRIORITY CATEGORY:	D (E)		
© Historic England	OWNER TYPE:	Private		
	LIST ENTRY NUMBER:	1016975 and 1025190	Contact: Mike C	ollins 0191 4031632
	SITE NAME:	Church of St Chad, Rawling Road, Gateshead		form in plan with a large octagonal tower igned by the architect William Searle
The Mai	DESIGNATION:	Listed Place of Worship grade II*	Hicks, it was con	secrated in 1903. The slated roof proaching the end of their serviceable life
	CONDITION:	Poor	and there is som	e water ingress internally. The roofs of th
A BU ATY	PRIORITY CATEGORY:	D (D)		were replaced in 2016 through funding ces of Worship Roof Repairs Grant, and
	OWNER TYPE:	Religious organisation		rom the National Churches Trust is re-roofing works. Funding options are
	LIST ENTRY NUMBER:	1277841	currently being e	xplored for the repair of the remaining
© Historic England			roofs. Contact: Maria Carballeira 0191 4031650	
SITE NAME:	Coal mining rema	ains at Dunston Hill		
DESIGNATION:	Scheduled Monur	nent, part in CA	LIST ENTRY NUMBER:	1018227
CONDITION:	Generally satisfact problems	tory but with significant localised	TREND:	Declining
PRINCIPAL VULNERABILITY:	Road construction	n	NEW ENTRY?:	No
OWNER TYPE:	Private		CONTACT:	Sara Rushton 0191 4031642
SITE NAME:	Washingwells Ro	man fort, Whickham		
DESIGNATION:	Scheduled Monur	nent	LIST ENTRY NUMBER:	1018645
CONDITION:	Extensive significa	nt problems	TREND:	Declining
PRINCIPAL VULNERABILITY:	Arable ploughing		NEW ENTRY?:	No
OWNER TYPE:	Local authority		CONTACT:	Sara Rushton 0191 4031642
SITE NAME:	Site of Ravenswo	rth coalmill, 600 metres north east	of Ravensworth (Castle, Lamesley
DESIGNATION:	Scheduled Monur	nent, part in CA	LIST ENTRY NUMBER:	1015922
CONDITION:	Generally satisfact problems	tory but with significant localised	TREND:	Unknown
PRINCIPAL VULNERABILITY:	Scrub/tree growt	h	NEW ENTRY?:	No
OWNER TYPE:	Private		CONTACT:	Sara Rushton 0191 4031642
SITE NAME:	Ravensworth, Lar	mesley		
DESIGNATION:	Conservation Are	ea, 11 LBs, 2 SMs	NEW ENTRY?:	No
CONDITION:	Poor		TREND:	Deteriorating
	Low		CONTACT:	Clare Richardson (LPA) 0191 433

PRIORITY CATEGORIES

- Immediate risk of further rapid deterioration or loss of fabric; no А
- Immediate risk of further rapid deterioration or loss of fabric; solution agreed but not yet В
- implemented. C Slow decay; no solution agreed.

 D Slow decay; solution agreed but F not yet implemented.
 E Under repair or in fair to good repair, but no user lidentified; or under threat of vacancy with no obvious new user (applicable only to buildings capable of beneficial use) use).

Repair scheme in progress and (where applicable) end use or user identified; or functionally redundant buildings with new use agreed but not yet implemented.

NOTE Last year's priority category is shown in brackets (otherwise, New Entry is noted).

- CA Conservation Area LB Listed Building LPA Local Planning Authon NP National Park RPG Registered Park and 0 SM Scheduled Monumen UA Unitary Authority WHS World Heritage Site Conservation Area Listed Building Local Planning Authority National Park Registered Park and Garden Scheduled Monument

NEWCASTLE UPON TYNE

	SITE NAME:	32, Close (The Cooperage)	One of a group of late-medieval buildings on the		
	DESIGNATION:	Listed Building grade II*, CA	Newcastle-upon-Tyne water front. Sandstone ground floor, supporting timber-framed upper floors. Gabled front		
	CONDITION:	Poor	of one bay and three storeys, with jettied first and second floors. Originally a merchant house and more recently a		
	OCCUPANCY:	Vacant/not in use	public house and restaurant. The building is vacant and		
	PRIORITY CATEGORY:	C (C)	deteriorating due to a lack of maintenance.		
	OWNER TYPE:	Commercial company			
	LIST ENTRY NUMBER:	1024916	Contact: Maria Carballeira 0191 4031650		

© Historic England



9	SITE NAME:	The Keelmen's Hospital, City Road, Newcastle upon Tyne	Almshouses constructed in 1701 for keelmen and keelmen's widows. The building was last used as student
m	DESIGNATION:	Listed Building grade II*	accommodation but is now vacant and disused. It was a target for vandalism but the owner has improved security.
	CONDITION:	Fair	Options for re-use are being actively explored.
	OCCUPANCY:	Vacant/not in use	
	PRIORITY CATEGORY:	C (C)	
	OWNER TYPE:	Local authority	
	LIST ENTRY NUMBER:	1024902	Contact: Martin Lowe 0191 4031653

© Historic England

© Historic England

	SITE NAME:	5-13, Grey Street, Newcastle upon Tyne	Four-storey shops and houses built circa 1835, probably by John Wardle for Richard Grainger. The property is now
-	DESIGNATION:	Listed Building grade II*, CA	largely vacant and roof and rainwater goods in a poor condition with spalling and delamination shown on
-	CONDITION: Poor	Poor	elevations. Treatment for dry rot currently being considered and proposals for re-use are being discussed.
	OCCUPANCY:	Part occupied/part in use	considered and proposals for reliase are being discussed.
14	PRIORITY CATEGORY:	C (C)	
-	OWNER TYPE:	Private	
	LIST ENTRY NUMBER:	1139021	Contact: Martin Lowe 0191 4031653



A three-storey presbytery, attached to the south-east Presbytery attached to St corner of St Michael's church, with a gabled front, stone Michael's church, Westmorland walls and slated roofs. The building has not been actively Road, Newcastle upon Tyne used for some time. Gutters are choked with vegetation, DESIGNATION: Listed Place of Worship grade II* there is some water ingress, and internal cracks adjacent to the end gable wall could indicate structural movement. Poor Many of the external building elements are deteriorating OCCUPANCY: and in need of a comprehensive programme of repairs. Vacant/not in use PRIORITY CATEGORY: C (C) OWNER TYPE: Religious organisation LIST ENTRY NUMBER: 1024743 Contact: Maria Carballeira 0191 4031650

A compact late-CI7 country house, with later additions. It SITE NAME Woolsington Hall, Woolsington has service buildings, all set in gardens and parkland. A Listed Building grade II*, RPG planning application to convert the building to a five-star DESIGNATION: grade II hotel and spa was approved by the Local Authority in 2015. The Hall was gutted by a fire in December 2015 and CONDITION: Very bad the owners are now carrying out stabilisation and repair OCCUPANCY: Vacant/not in use works to make the structure wind and weather tight. PRIORITY CATEGORY: F (F) OWNER TYPE: Commercial company LIST ENTRY NUMBER: 1123737 Contact: Martin Lowe 0191 4031653 © Historic England

PRIORITY CATEGORIES

- Immediate risk of further rapid deterioration or loss of fabric; no
- solution agreed. Immediate risk of further rapid В deterioration or loss of fabric; solution agreed but not yet implemented.
- C Slow decay; no solution agreed.
- Slow decay; solution agreed but F not yet implemented.

D

Е

Under repair or in fair to good repair, but no user identified; or under threat of vacancy with no obvious new user (applicable only to buildings capable of beneficial use)

Repair scheme in progress and (where applicable) end use or user identified; or functionally redundant buildings with new use agreed but not yet implemented.

NOTE Last year's priority category is shown in brackets (otherwise, New Entry is noted).

- Conservation Area Listed Building LB
- I PA
- Local Planning Authority National Park NP
- RPG Registered Park and Garden Scheduled Monument
- SM ÍΙΑ
- Unitary Authority World Heritage Site WHS

HERITAGE AT RISK 2022 / NORTH EAST AND YORKSHIRE / NEWCASTLE UPON TYNE

	SITE NAME:	Christ Church (and hall attached), Shieldfield Green, Newcastle upon Tyne	Parish church of 1859-61, by AB Higham, constructed of squared sandstone with ashlar dressings and Welsh slate roofs. Funding, through the National Lottery Heritage Fu			
R: 0	DESIGNATION:	Listed Place of Worship grade II*	and Historic England Repair Grants for Places of Worship scheme, allowed a first phase of roof repairs above the			
	CONDITION:	Fair	nave and the aisles to be completed in 2015. The roofs above the chancel, the Lady Chapel and the organ chamber			
	PRIORITY CATEGORY:	C (D)	are coming to the end of their life and the valley gutter			
	OWNER TYPE:	Religious organisation	between the nave and the south aisle is not discharging satisfactorily; water ingress is damaging internal plaster			
	LIST ENTRY NUMBER:	1024748	work and ceilings.			
			Contact: Maria Carballeira 0191 4031650			

© Historic England



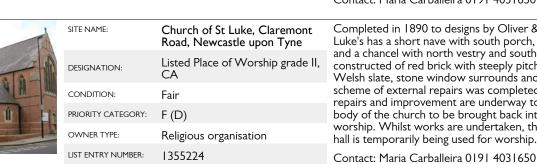
	SITE NAME:	Church of St Michael with St Lawrence, Avondale Road, Byker	Parish church built in 1862-63 to the design of WL Moffat. A north aisle and vestry were added in 1936. The building has suffered from roof leaks, general dampness and
	DESIGNATION:	Listed Place of Worship grade II	heritage crime. Urgent repairs were completed in 2013. Further funding was awarded in 2017, through the National
Post -	CONDITION:	Fair	Lottery Heritage Fund Grants for Places of Worship scheme, for a supplementary phase of repairs to enable the
	PRIORITY CATEGORY:	D (D)	building to dry out. Those repairs were completed and
	OWNER TYPE:	Religious organisation	work continues towards developing a project to use the building as a multi-functional community hub.
18	LIST ENTRY NUMBER:	1024948	Contact: Maria Carballeira 0191 4031650

© Historic England



	SITE NAME:	Life Transformation Church (former Church of St Paul), Havelock Place, High Elswick	Former parish church of 1856-9 designed by John Dobson. Closed in 2006, the church lay vacant and subject to heritage crime. It was taken over by the Life
	DESIGNATION:	Listed Place of Worship grade II	Transformation Ministry in 2009. Funding through the National Lottery Heritage Fund and Historic England
	CONDITION:	Poor	Repair Grants for Places of Worship scheme enabled a phase of urgent repairs to be completed in 2014. Furthe
PRIORITY CATEGORY:	C (D)	funding from the National Lottery Heritage Fund Grants for	
	OWNER TYPE:	Religious organisation	Places of Worship scheme facilitated a second phase of urgent repairs, completed in 2017. Further works are
	LIST ENTRY NUMBER:	1024846	required to secure the site's long-term use.
			Contact: Maria Carballeira 0191 4031650

© Historic England



Completed in 1890 to designs by Oliver & Leeson, St Luke's has a short nave with south porch, paired transepts and a chancel with north vestry and south chapel. It is constructed of red brick with steeply pitched roofs of Welsh slate, stone window surrounds and a west belfry. A scheme of external repairs was completed in 2014. Internal repairs and improvement are underway to enable the main body of the church to be brought back into use for worship. Whilst works are undertaken, the adjoining parish hall is temporarily being used for worship.

© Historic England



SITE NAME:	Church of St Matthew, Summerhill Street, Newcastle upon Tyne	Built in 1877 by the local architect RJ Johnson, with a striking west tower added in 1895 by Hicks & Charlewood. The church has sandstone walls and a roof of plain clay
DESIGNATION:	Listed Place of Worship grade II*, CA	tiles. The interior is tall and spacious with double aisles on either side of the nave. Funding, through the National Lottery Heritage Fund and Historic England Repair Grants
CONDITION:	Fair	for Places of Worship scheme, enabled the completion of repairs to the nave and chancel roofs, and rainwater pipes,
PRIORITY CATEGORY:	C (D)	in 2014. Investigative work is required to assess issues
OWNER TYPE:	Religious organisation	affecting high level masonry.
LIST ENTRY NUMBER:	1024757	Contact: Maria Carballeira 0191 4031650

© Historic England

PRIORITY	CATEGORIES

- Immediate risk of further rapid deterioration or loss of fabric; no
- solution agreed. Immediate risk of further rapid deterioration or loss of fabric; В solution agreed but not yet implemented.
- C Slow decay; no solution agreed.
- Slow decay; solution agreed but F not yet implemented.

D

Е

Under repair or in fair to good repair, but no user identified; or under threat of vacancy with no obvious new user (applicable only to buildings capable of beneficial use).

Repair scheme in progress and (where applicable) end use or user identified; or functionally redundant buildings with new use agreed but not yet implemented.

NOTE Last year's priority category is shown in brackets (otherwise, New Entry is noted).

- CA
- LB LPA
- Conservation Area Listed Building Local Planning Authority National Park
- NP RPG Registered Park and Garden Scheduled Monument
- SM
- UA WHS Unitary Authority World Heritage Site

HERITAGE AT RISK 2022 / NORTH EAST AND YORKSHIRE / NEWCASTLE UPON TYNE / NORTHUMBERLAND (UA)

		(E / NEWCASTLE UPON TTNE / NORTHUR	. ,	
SITE NAME:	Dewley Hill roun	d barrow and associated features,	350 metres north	west of Dewley Farm
DESIGNATION:	Scheduled Monument		LIST ENTRY NUMBER:	1018678
CONDITION:	Extensive significant problems		TREND:	Declining
PRINCIPAL VULNERABILITY:	Animal burrowing	g - extensive	NEW ENTRY?:	No
OWNER TYPE:	Private		CONTACT:	Sara Rushton 0191 4031642
SITE NAME:	Hadrian's Wall ar	nd vallum in wall mile 9, Blucher to	Dene House	
DESIGNATION:	Scheduled Monur	ment, WHS	LIST ENTRY NUMBER:	1003790
CONDITION:	Generally unsatist problems	factory with major localised	TREND:	Declining
PRINCIPAL VULNERABILITY:	Arable ploughing		NEW ENTRY?:	No
OWNER TYPE:	Private, multiple o	owners	CONTACT:	Mike Collins 0191 4031632
	SITE NAME:	St John's Cemetery, Newcastle upon Tyne	northern entrand	emetery of 1857 where the twinned ce lodges and ornate joining arch (all listed
	DESIGNATION:	Registered Park and Garden grade II, 4 LBs	grade II) are derelict and subsiding, the latter perman propped. The chapels (grade II) are unused and fence although in fair condition. Boundary walls are subsidin Many monuments are in poor condition, including the Mather Tomb (grade II), which is also fenced off to p further damage. Terraces and steps on Miser Hill are poor condition and overgrown.	
ALA	CONDITION:	Generally satisfactory but with significant localised problems		
E SEAST	VULNERABILITY:	Medium		
	TREND:	Declining		
© Historic England	NEW ENTRY?:	No		
	OWNER TYPE:	Local authority		
	LIST ENTRY NUMBER:	1000761	Contact: Chris N	1ayes 0191 4031646
	SITE NAME:	Westgate Hill Cemetery, Newcastle upon Tyne	One of the earliest garden cemeteries in England (I and the earliest in the North East. Despite having lo	
and the second	DESIGNATION:	Registered Park and Garden grade II, 4 LBs, part in CA, WHS	vegetation, the c	original layout being obscured by haracter of the site remains legible. The ments are of a style particular to early
	CONDITION:	Generally unsatisfactory with major localised problems	cemeteries and r weathering, vanc	many have been damaged through dalism and ivy growth. Invasive weeds and n vandalism, anti-social behaviour and
	VULNERABILITY:	Medium	minimal manager	ment, risks the loss of further legibility and
and a start	TREND:	Declining	fabric. A Conser for the site.	vation Management Plan is now in place
© Historic England	NEW ENTRY?:	No		
	OWNER TYPE:	Local authority		
	LIST ENTRY NUMBER:	1001680	Contact: Chris N	1ayes 0191 4031646

NORTHUMBERLAND (UA) / NEWCASTLE UPON TYNE

SITE NAME:	Hadrian's Wall and vallum from Throckley to East Town House, Heddon-on-the-Wall in wall mile 11, Heddon-on-the-Wall		
DESIGNATION:	Scheduled Monument, WHS	LIST ENTRY NUMBER:	1010616
CONDITION:	Generally satisfactory but with significant localised problems	TREND:	Improving
PRINCIPAL VULNERABILITY:	Arable ploughing	NEW ENTRY?:	No
OWNER TYPE:	Mixed, multiple owners	CONTACT:	Mike Collins 0191 4031632

PRIORITY CATEGORIES

Immediate risk of further rapid deterioration or loss of fabric; no А

- solution agreed. Immediate risk of further rapid deterioration or loss of fabric; solution agreed but not yet В implemented.
- C Slow decay; no solution agreed.

 D Slow decay; solution agreed but F not yet implemented.
 E Under repair or in fair to good repair, but no user identified; or under threat of vacancy with no obvious new user (applicable only to buildings capable of beneficial use) use).

Repair scheme in progress and (where applicable) end use or user identified; or functionally redundant buildings with new use agreed but not yet implemented.

NOTE Last year's priority category is shown in brackets (otherwise, New Entry is noted).

ABBREVIATIONS

- CA LB LPA NP RPG SM
- Conservation Area Listed Building Local Planning Authority National Park Registered Park and Garden Scheduled Monument

UA Unitary Authority WHS World Heritage Site

NEWCASTLE UPON TYNE / GATESHEAD

Here . C	SITE NAME:	Battle of Newburn Ford	The Battle of Newburn Ford (1640) was the only battle of
	DESIGNATION:	Registered Battlefield, 6 LBs, 2 CAs	the Second Bishops' War. The Scottish Army took Newcastle by defeating the English at this river crossing. The Scottish campaign forced Charles I to raise an army
1 Americante	CONDITION:	Generally satisfactory but with significant localised problems	against them and, after the loss of Newcastle, to pay them off. This expense meant Charles had to recall Parliament, which proved to be a critical step towards the English Civil
	VULNERABILITY:	High	War. The battlefield has been subject to piecemeal,
A Real Providence	TREND:	Stable	peripheral development. A report on the significance of the battlefield is now being used to inform planning decisions.
	PRIORITY CATEGORY:	B (B)	The impact is being monitored.
© Historic England	OWNER TYPE:	Private, multiple owners	
	LIST ENTRY NUMBER:	1000025	Contact: Tom Gledhill 0191 4031623

NORTH TYNESIDE

SITE NAME:	St Mary's Island		
DESIGNATION:	Conservation Area, 2 LBs	NEW ENTRY ?:	Yes
CONDITION:	Poor	TREND:	Deteriorating
VULNERABILITY:	High	CONTACT:	Planning Policy (LPA) 0191 6432310
SITE NAME:	St Peter's, Wallsend		
SITE NAME: DESIGNATION:	St Peter's, Wallsend Conservation Area, 3 LBs	NEW ENTRY?:	No
	,	NEW ENTRY?: TREND:	No Deteriorating

Detached chimney at Cleadon

SOUTH TYNESIDE



SITE NAME:

	Pumping Station, off Sunniside Lane	1860-62 in Italianate style by Thomas Hawksley. A prominent local landmark and one of a series of pumping
DESIGNATION:	Listed Building grade II*, CA	stations along the north east coast. A condition survey and schedule of repairs have been prepared with funding from
CONDITION:	Poor	Historic England. Discussions are underway about a first phase of work.
OCCUPANCY:	N/A	
PRIORITY CATEGORY:	C (C)	
OWNER TYPE:	Commercial company	
LIST ENTRY NUMBER:	1416041	Contact: Maria Carballeira 0191 4031650



C7 foundation, part of the monastery of St Paul. Formerly SITE NAME: Church of St Paul, Church Bank, two separate churches: eastern Saxon church (now arrow chancel); central tower C9 to C12; western former basilica Listed Place of Worship grade I, (now nave), rebuilt in 1782. 1866 alterations and additions DESIGNATION: CA of large north aisle and north porch by George Gilbert Scott. Restored in 1972 and roofs repaired in summer CONDITION: Poor 2008. A 2021 structural assessment identified structural PRIORITY CATEGORY: defects on the tower. Halting repairs have been C (New entry) undertaken, and netting installed on the SW corner. OWNER TYPE: Religious organisation Discussions are on-going regarding a long-term solution. LIST ENTRY NUMBER: 1355091 Contact: Maria Carballeira 0191 4031650

© Historic England

© Historic England

D

Е

PRIORITY CATEGORIES

- Immediate risk of further rapid deterioration or loss of fabric; no А
- solution agreed. Immediate risk of further rapid В deterioration or loss of fabric; solution agreed but not yet implemented.
- C Slow decay; no solution agreed.
- Slow decay; solution agreed but F not yet implemented.
- Under repair or in fair to good repair, but no user identified; or under threat of vacancy with no obvious new user (applicable only to buildings capable of beneficial use).

Repair scheme in progress and (where applicable) end use or user identified; or functionally redundant buildings with new use agreed but not yet implemented.

NOTE Last year's priority category is shown in brackets (otherwise, New Entry is noted).

ABBREVIATIONS

Large square chimney, detached from boiler house. Built in

- Conservation Area Listed Building CA
- LB I PA
- Local Planning Authority National Park NP
- RPG Registered Park and Garden Scheduled Monument
- SM
- ŬA Unitary Authority World Heritage Site WHS

HERITAGE AT RISK 2022 / NORTH EAST AND YORKSHIRE / SOUTH TYNESIDE / SUNDERLAND



E NAME:	Christ Church, Grange Road West, Jarrow
SIGNATION:	Listed Place of Worship grade II
NDITION:	Poor
ORITY CATEGORY:	C (C)
VNER TYPE:	Religious organisation
FENTRY NUMBER:	1025199

Parish church of 1868 by Johnson and Hicks in the Early English style. It has an aisled nave with steeply pitched slated roofs, a south porch and tall spire. Remedial works have been completed to the tip of the spire: however concerns remain about the deteriorating condition of the tower stonework. Discussions have taken place to identify potential sources of funding for repairs.

Contact: Maria Carballeira 0191 4031650

© Historic England

SITE NAME:	Cleadon, South Tyneside		
DESIGNATION:	Conservation Area, 15 LBs	NEW ENTRY?:	No
CONDITION:	Poor	TREND:	Deteriorating
VULNERABILITY:	Low	CONTACT:	Lucy Routledge (LPA) 0191 424 7592
SITE NAME:	East Boldon, South Tyneside		
DESIGNATION:	Conservation Area, 8 LBs	NEW ENTRY ?:	No
CONDITION:	Poor	TREND:	Deteriorating
VULNERABILITY:	Low	CONTACT:	Lucy Routledge (LPA) 0191 424 7592
SITE NAME:	Whitburn, South Tyneside		
DESIGNATION:	Conservation Area, 23 LBs	NEW ENTRY?:	No
CONDITION:	Poor	TREND:	Deteriorating
VULNERABILITY:	Low	CONTACT:	Lucy Routledge (LPA) 0191 424 7592

SUNDERLAND

Ø Historic England	SITE NAME:	'F' Pit Museum - colliery engine house, Albany Way (East side)	'F' Pit was sunk in 1777 but the engine house wasn't built until 1926. The pit closed in 1968 and the site was cleared,
	DESIGNATION:	Scheduled Monument and Listed Building grade II	apart from the engine house. Representing an example of the winding technology used in the north east coalfield, the building re-opened as a museum in 1976. The museum
	CONDITION:	Very bad	continues to open to limited, seasonal, hours. Scheduled Monument Consent was granted in late 2020 for repairs to
	OCCUPANCY:	Part occupied/part in use	ensure the building is weatherproof as well as structural
	PRIORITY CATEGORY:	C (C)	repairs to steelwork including the head frame. Works were delayed due to COVID-19, but are still on-going in 2022.
	OWNER TYPE:	Local authority	,
	LIST ENTRY NUMBER:	1018224 and 1025422	Contact: Lee McFarlane 0191 4031659



© Historic England

	SITE NAME:	Monkwearmouth Station Museum, with screen walls, footbridge and waiting room, Sunderland	Former railway station, built in 1848 with additions of 1879, now a football museum. The site includes the main station building with pedimented portico and screen walls, an attached cast iron footbridge to the rear, and a waiting
	DESIGNATION:	Listed Building grade II*	room and long screen wall to the west platform. There is a maintenance backlog, resulting in decay and some water
CONDITION:	CONDITION:	Fair	ingress. A package of urgent repairs has recently been completed, and initial discussions have taken place to try
Ē	OCCUPANCY:	Part occupied/part in use	and establish a maintenance regime for the site as a whole.
1	PRIORITY CATEGORY:	C (C)	
	OWNER TYPE:	Mixed, multiple owners	
	LIST ENTRY NUMBER:	1209029	Contact: Maria Carballeira 0191 4031650

PRIORITY CATEGORIES

- Immediate risk of further rapid deterioration or loss of fabric; no А
- solution agreed. Immediate risk of further rapid deterioration or loss of fabric; В solution agreed but not yet implemented.
- C Slow decay; no solution agreed.
- Slow decay; solution agreed but F not yet implemented.

D

Е

Under repair or in fair to good repair, but no user identified; or under threat of vacancy with no obvious new user (applicable only to buildings capable of beneficial use).

Repair scheme in progress and (where applicable) end use or user identified; or functionally redundant buildings with new use agreed but not yet implemented.

NOTE Last year's priority category is shown in brackets (otherwise, New Entry is noted).

- CA
- LB LPA
- Conservation Area Listed Building Local Planning Authority National Park NP RPG
 - Registered Park and Garden Scheduled Monument
- SM
- UA Unitary Authority WHS World Heritage Site

HERITAGE AT RISK 2022 / NORTH EAST AND YORKSHIRE / SUNDERLAND

Million Indiana	SITE NAME:	Chapel of Light, the former Church of St Columba, Cornhill Road, Sunderland	A large red brick church of 1888-90 by the prolific ecclesiastical architect Charles Hodgson Fowler. Italianate in style, it contains a complete scheme of interior
	DESIGNATION:	Listed Place of Worship grade II	decoration by the artist James Eadie-Reid, including a series of wall paintings. The paintings are starting to deteriorate
main	CONDITION:	Poor	due to water penetration and dampness caused, in part, by defective rainwater gutters and pipes and by the absence of
	PRIORITY CATEGORY:	D (D)	an efficient internal heating system. A strategy for the
	OWNER TYPE:	Religious organisation	building's future is being developed.
	LIST ENTRY NUMBER:	1208179	Contact: Maria Carballeira 0191 4031650
ric England			

© Historic England

	SITE NAME:	Church of Holy Trinity, Usworth	Designed by John and Benjamin Green of Newcastle, Holy Trinity church was built in 1831-2. It consists of a wide
	DESIGNATION:	Listed Place of Worship grade II	aisleless nave with a bellcote over the west gable and a chancel with a south lean-to vestry. The slated roof
	CONDITION:	Poor	coverings over the nave are showing significant signs that they are reaching the end of their serviceable life, with
	PRIORITY CATEGORY:	D (D)	many areas of slipped and patched slating and some water
	OWNER TYPE:	Religious organisation	leakage internally. An unsuccessful funding bid for repairs was submitted in 2017 through the National Lottery
	LIST ENTRY NUMBER:	1025382	Heritage Fund Grants for Places of Worship scheme. The Hall has been re-roofed.
			Contact: Maria Carballeira 0191 4031650

© Historic England

© Historic England



			Hall has been re-roofed.
			Contact: Maria Carballeira 0191 4031650
	SITE NAME:	Guru Gobind Singh Gurdwara Sikh Centre (Formerly Christ Church), Ryhope Road, Sunderland	Formerly a parish church, built in 1862-64 by James Murray of Coventry. Closed by the Church of England, the building has been acquired by the Sikh community and continues as a place of worship. It contains high quality stained glass. A
Z	DESIGNATION:	Listed Place of Worship grade II, CA	first phase of urgent repairs, including works to rainwater pipes and gutters, was completed in 2014 with funding from the National Lottery Heritage Fund and Historic
	CONDITION:	Poor	England Repair Grants for Places of Worship scheme. The spire is in need of urgent repair.
	PRIORITY CATEGORY:	C (C)	spire is in need of digent repair.
	OWNER TYPE:	Religious organisation	
	LIST ENTRY NUMBER:	1209657	Contact: Maria Carballeira 0191 4031650

SITE NAME:	Hasting Hill cursus and causewayed enclosure, 600	Om south of Hasting	Hill Farm
DESIGNATION:	Scheduled Monument	LIST ENTRY NUMBER:	1016977
CONDITION:	Extensive significant problems	TREND:	Unknown
PRINCIPAL VULNERABILITY:	Arable ploughing	NEW ENTRY?:	No
OWNER TYPE:	Private	CONTACT:	Sara Rushton 0191 4031642
SITE NAME:	Old Sunderland		
DESIGNATION:	Conservation Area, 10 LBs	NEW ENTRY?:	No
CONDITION:	Very bad	TREND:	Improving
VULNERABILITY:	Medium	CONTACT:	Mark Taylor (LPA) 0191 5611515
SITE NAME:	Old Sunderland Riverside		
DESIGNATION:	Conservation Area, 11 LBs	NEW ENTRY?:	No
CONDITION:	Very bad	TREND:	Improving
VULNERABILITY:	Low	CONTACT:	Mark Taylor (LPA) 0191 5611515
SITE NAME:	Sunniside		
DESIGNATION:	Conservation Area, 45 LBs, part in RPG grade II	NEW ENTRY ?:	No
CONDITION:	Very bad	TREND:	Improving
VULNERABILITY:	Low	CONTACT:	Mark Taylor (LPA) 0191 5611515

PRIORITY CATEGORIES

Immediate risk of further rapid deterioration or loss of fabric; no А

Immediate risk of further rapid deterioration or loss of fabric; solution agreed but not yet В implemented.

C Slow decay; no solution agreed.

 D Slow decay; solution agreed but F not yet implemented.
 E Under repair or in fair to good repair, but no user identified; or under threat of vacancy with no obvious new user (applicable only to buildings capable of beneficial use) use).

Repair scheme in progress and (where applicable) end use or user identified; or functionally redundant buildings with new use agreed but not yet implemented.

NOTE Last year's priority category is shown in brackets (otherwise, New Entry is noted).

ABBREVIATIONS

CA Conservation Area LB Listed Building LPA Local Planning Authon NP National Park RPG Registered Park and 0 SM Scheduled Monumen UA Unitary Authority WHS World Heritage Site

- Conservation Area Listed Building Local Planning Authority National Park Registered Park and Garden Scheduled Monument

SUNDERLAND / GATESHEAD

	SITE NAME:	Bowes Railway, track, wagon shop, hauler houses and associated sheds, structures and incline, Bowes Railway, Lamesley	Track and inclined track bed, sheds, hauler houses and associated workshops comprising part of the Bowes Railway, one of the earliest and best preserved examples of a rope haulage system. The site is vulnerable to vandalism and heritage crime. Since 2003, several repair schemes
	DESIGNATION:	Scheduled Monument	have been undertaken, all part-funded by Historic England. These include repairs to the stone walling of the
	CONDITION:	Very bad	engineering shop at Springwell, completed in 2017. A condition survey of the track bed and related structures
	OCCUPANCY:	Part occupied/part in use	between Blackfell and Blackham Hill hauler houses has
© Gateshead Metropolitan Borough Council	PRIORITY CATEGORY:	B (B)	been prepared with Historic England funding.
	OWNER TYPE:	Charity (heritage)	
	LIST ENTRY NUMBER:	1003723	Contact: Sara Rushton 0191 4031642

EAST RIDING OF YORKSHIRE (UA)

1	SITE NAME:	Boat hoist on south side of south dock, Bridge Street, Goole	Boat hoist of c1862 invented by WH Bartholomew to transfer coal from canal compartment boats, known as 'Tom Puddings', into seagoing vessels. The compartment
	DESIGNATION:	Listed Building grade II*, CA	boats were raised hydraulically and tipped to empty their contents down a chute and into the hold of the waiting
	CONDITION:	Poor	vessel. There were originally five of these hoists, which
i Alia	OCCUPANCY:	Vacant/not in use	were peculiar to Goole; this is the last remaining example. Structural timber and cladding repairs were carried out
	PRIORITY CATEGORY:	C (C)	with funding from Historic England and the owner in 2016. Further phases of work are required to put all timbers and
	OWNER TYPE:	Commercial company	steelwork into good repair.
© Historic England	LIST ENTRY NUMBER:	1083214	Contact: Bryan Davies 01904 601867
	SITE NAME:	Paull Point Battery, coastal artillery battery and Submarine Mining Establishment, Paull	A gun battery was established in 1542 and rebuilt in 1807. The present large complex was built in 1861-4 and remodelled in 1894. It was designed to defend Hull and
	SITE NAME: DESIGNATION:	artillery battery and Submarine	The present large complex was built in 1861-4 and remodelled in 1894. It was designed to defend Hull and the Humber. Earthen banks enclose a vast irregular pentagon parallel with the Humber with long brick-built
		artillery battery and Submarine Mining Establishment, Paull Scheduled Monument, LB grade	The present large complex was built in 1861-4 and remodelled in 1894. It was designed to defend Hull and the Humber. Earthen banks enclose a vast irregular pentagon parallel with the Humber with long brick-built single-storey barrack blocks on the north side. The buildings are deteriorating, with significant water ingress
	DESIGNATION:	artillery battery and Submarine Mining Establishment, Paull Scheduled Monument, LB grade II, part in CA	The present large complex was built in 1861-4 and remodelled in 1894. It was designed to defend Hull and the Humber. Earthen banks enclose a vast irregular pentagon parallel with the Humber with long brick-built single-storey barrack blocks on the north side. The
	designation: condition:	artillery battery and Submarine Mining Establishment, Paull Scheduled Monument, LB grade II, part in CA Very bad	The present large complex was built in 1861-4 and remodelled in 1894. It was designed to defend Hull and the Humber. Earthen banks enclose a vast irregular pentagon parallel with the Humber with long brick-built single-storey barrack blocks on the north side. The buildings are deteriorating, with significant water ingress through the flat roofs and the earthen ramparts are
© Historic England	DESIGNATION: CONDITION: OCCUPANCY:	artillery battery and Submarine Mining Establishment, Paull Scheduled Monument, LB grade II, part in CA Very bad Vacant/not in use	The present large complex was built in 1861-4 and remodelled in 1894. It was designed to defend Hull and the Humber. Earthen banks enclose a vast irregular pentagon parallel with the Humber with long brick-built single-storey barrack blocks on the north side. The buildings are deteriorating, with significant water ingress through the flat roofs and the earthen ramparts are



© Historic England

	SITE NAME:	Paull Holme Tower, Thorngumbald Road, Paull	Mid-C15 three storey brick tower house in a scheduled moated site, originally part of a larger manorial complex. A unique survival for this region. Restored and re-roofed in 1871, but it subsequently became ruinous again. Historic England Grant has supported the reinstatement of the roof
	DESIGNATION:	Scheduled Monument and Listed Building grade I	
	CONDITION:	Fair	and the rebuilding of the crenellations. Some further repairs are required to low-level brickwork and the ground
	OCCUPANCY:	Vacant/not in use	floor vault.
	PRIORITY CATEGORY:	D (D)	
	OWNER TYPE:	Private	
	LIST ENTRY NUMBER:	1007875 and 1366242	Contact: Giles Proctor 01904 601981

PRIORITY CATEGORIES

- А
- В
- C Slow decay; no solution agreed.
- Immediate risk of further rapid deterioration or loss of fabric; no solution agreed. Immediate risk of further rapid deterioration or loss of fabric; solution agreed but not yet implemented. Slow decay; solution agreed but F Under repair or in fair to good repair, but no user identified; or obvious new user (applicable only to buildings capable of beneficial user. use).

Repair scheme in progress and (where applicable) end use or user identified; or functionally redundant buildings with new use agreed but not yet implemented.

NOTE Last year's priority category is shown in brackets (otherwise, New Entry is noted).

- CA LB
- LB LPA NP RPG SM
- Conservation Area Listed Building Local Planning Authority National Park Registered Park and Garden Scheduled Monument
- UA Unitary Authority WHS World Heritage Site

- Maria	
A STORE OF THE OWNER	

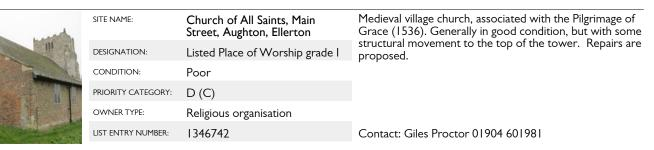
SITE NAME:	Haltemprice Priory Farmhouse, Abbey Lane, Willerby	Fragmentary remains of a farmhouse dating largely from the C17 to C19, incorporating sections of reused medieval and
DESIGNATION:	Scheduled Monument and Listed Building grade II*	C16 fabric. In a very advanced state of decay. The site has recently been sold with planning permission for reconstruction to form new dwelling.
CONDITION:	Very bad	
OCCUPANCY:	Vacant/not in use	
PRIORITY CATEGORY:	В (В)	
OWNER TYPE:	Private	
LIST ENTRY NUMBER:	1019825 and 1103364	Contact: Nicky Brown 01904 601985

© Historic England



À	SITE NAME:	Church of St Mary, Cowlam Lane, Cowlam, Cottam	A small church, incorporating medieval fabric, but restored and rebuilt in 1853, apparently by Miss Sykes of Sledmere
	DESIGNATION:	Listed Place of Worship grade II	House. It has an outstanding Norman font. The church is unusually located in a farmyard. The roofs are in poor
	CONDITION:	Poor	condition and the stonework is deteriorating.
	PRIORITY CATEGORY:	C (C)	
	OWNER TYPE:	Religious organisation	
	LIST ENTRY NUMBER:	1083789	Contact: Giles Proctor 01904 601981

© Historic England



© Historic England

	SITE NAME:	Church of St Mary, The Green, Full Sutton	A small medieval church extensively rebuilt in 1845 by GT Andrews. The calcareous sandstone of the walls is eroding
	DESIGNATION:	Listed Place of Worship grade II	and the roof is in poor condition. Repairs are planned.
the fun	CONDITION:	Poor	
	PRIORITY CATEGORY:	D (C)	
	OWNER TYPE:	Religious organisation	
	LIST ENTRY NUMBER:	1083836	Contact: Giles Proctor 01904 601981

© Historic England

	SITE NAME:	Church of St John, Church Street, Goole	An early Victorian church, dominating the skyline of Goole The stonework to the upper part of the central tower is
	DESIGNATION:	Listed Place of Worship grade II, CA	eroding. The chancel roof has been re-covered with a grant from the Covid-19 Emergency Heritage at Risk Response Fund and is now in good condition, but the other roofs are
	CONDITION:	Poor	in poor condition. Further works are underway, including work to increase use of the church by the community.
	PRIORITY CATEGORY:	F (C)	work to increase use of the charch by the community.
	OWNER TYPE:	Religious organisation	
	LIST ENTRY NUMBER:	1083215	Contact: Giles Proctor 01904 601981

© Historic England

PRIORITY	CATEGORIES

- Immediate risk of further rapid deterioration or loss of fabric; no А
- Immediate risk of further rapid deterioration or loss of fabric; solution agreed but not yet В implemented.
- C Slow decay; no solution agreed.
- Slow decay; solution agreed but F not yet implemented.

D

Е

Under repair or in fair to good repair, but no user identified; or under threat of vacancy with no obvious new user (applicable only to buildings capable of beneficial use).

Repair scheme in progress and (where applicable) end use or user identified; or functionally redundant buildings with new use agreed but not yet implemented.

NOTE Last year's priority category is shown in brackets (otherwise, New Entry is noted).

- CA
- LB LPA
- Conservation Area Listed Building Local Planning Authority National Park NP RPG
 - Registered Park and Garden Scheduled Monument
- SM
- UA Unitary Authority WHS World Heritage Site

MAL .	SITE NAME:	Church of St Augustine, Church Lane, Hedon	Large and important medieval church, C13 to C15. The central tower dominates the town. A programme of repairs over the years has addressed many issues, but parts of the building are still in poor repair, including the chancel and south transept roofs and the north transept and nave
TIPEL	DESIGNATION:	Listed Place of Worship grade I, CA	
The	CONDITION:	Poor	aisle stonework.
III	PRIORITY CATEGORY:	C (C)	
	OWNER TYPE:	Religious organisation	
	LIST ENTRY NUMBER:	1346568	Contact: Giles Proctor 01904 601981
gland			

© Historic Engla



-	SITE NAME:	Church of St Mary, Church Lane, Hook	Small medieval church. The roof coverings are in poor condition and there is some deterioration of the
	DESIGNATION:	Listed Place of Worship grade II*	stonework. A scheme to widen the use of the church has been developed.
	CONDITION:	Poor	
1	PRIORITY CATEGORY:	D (D)	
	OWNER TYPE:	Religious organisation	
	LIST ENTRY NUMBER:	1160360	Contact: Giles Proctor 01904 601981

© Historic England

1	SITE NAME:	Church of St Lawrence, High Street, Snaith and Cowick	Large parish church incorporating fabric dating to C12 and a C13 tower. A National Lottery Heritage Fund Grants for
	DESIGNATION:	Listed Place of Worship grade I, CA	Places of Worship Repair grant was accepted in 2018 and repair works to the roofs and high level masonry have been completed. A further phase of work to repair low level
	CONDITION:	Fair	masonry is still required.
- ACONTA	PRIORITY CATEGORY:	C (C)	
	OWNER TYPE:	Religious organisation	
	LIST ENTRY NUMBER:	1161899	Contact: Giles Proctor 01904 601981

© Historic England

SITE NAME:	Bewick Hall moated site, Aldbrough		
DESIGNATION:	Scheduled Monument	LIST ENTRY NUMBER:	1007848
CONDITION:	Generally satisfactory but with significant localised problems	TREND:	Declining
PRINCIPAL VULNERABILITY:	Scrub/tree growth	NEW ENTRY?:	No
OWNER TYPE:	Private	CONTACT:	Nicky Brown 01904 601985
SITE NAME:	Four round barrows 780m north east of Littlewoo	d Lodge, Bishop Bı	irton
DESIGNATION:	Scheduled Monument	LIST ENTRY NUMBER:	1007563
CONDITION:	Extensive significant problems	TREND:	Declining
PRINCIPAL VULNERABILITY:	Arable ploughing	NEW ENTRY?:	No
OWNER TYPE:	Private	CONTACT:	Richard Butterfield 01904 601995
SITE NAME:	Round barrow 900m north east of Littlewood Lod	ge, Bishop Burton	
DESIGNATION:	Scheduled Monument	LIST ENTRY NUMBER:	1007440
CONDITION:	Extensive significant problems	TREND:	Declining
PRINCIPAL VULNERABILITY:	Arable ploughing	NEW ENTRY?:	No
OWNER TYPE:	Private	CONTACT:	Richard Butterfield 01904 601995

PRIORITY CATEGORIES

Immediate risk of further rapid deterioration or loss of fabric; no А

- Immediate risk of further rapid deterioration or loss of fabric; solution agreed but not yet В implemented.
- C Slow decay; no solution agreed.

 D Slow decay; solution agreed but F not yet implemented.
 E Under repair or in fair to good repair, but no user lidentified; or under threat of vacancy with no obvious new user (applicable only to buildings capable of beneficial use) use).

Repair scheme in progress and (where applicable) end use or user identified; or functionally redundant buildings with new use agreed but not yet implemented.

NOTE Last year's priority category is shown in brackets (otherwise, New Entry is noted).

- CA Conservation Area LB Listed Building LPA Local Planning Authon NP National Park RPG Registered Park and 0 SM Scheduled Monumen UA Unitary Authority WHS World Heritage Site

 - Conservation Area Listed Building Local Planning Authority National Park Registered Park and Garden Scheduled Monument

SITE NAME:	Three round barrows 800m north east of Littlewo	od Lodge, Bishop E	Burton
DESIGNATION:	Scheduled Monument	LIST ENTRY NUMBER:	1007573
CONDITION:	Extensive significant problems	TREND:	Declining
PRINCIPAL VULNERABILITY:	Arable ploughing	NEW ENTRY?:	No
OWNER TYPE:	Private	CONTACT:	Richard Butterfield 01904 601995
SITE NAME:	Five round barrows 700m north east of Littlewood	d Lodge, Bishop Bu	rton / Newbald
DESIGNATION:	Scheduled Monument	LIST ENTRY NUMBER:	1007401
CONDITION:	Extensive significant problems	TREND:	Declining
PRINCIPAL VULNERABILITY:	Arable ploughing	NEW ENTRY?:	No
OWNER TYPE:	Private	CONTACT:	Richard Butterfield 01904 601995
SITE NAME:	Round barrow 300m south west of Cot Nab Farm	, Bishop Wilton	
DESIGNATION:	Scheduled Monument	LIST ENTRY NUMBER:	1008319
CONDITION:	Generally unsatisfactory with major localised problems	TREND:	Unknown
PRINCIPAL VULNERABILITY:	Arable ploughing	NEW ENTRY?:	No
OWNER TYPE:	Private	CONTACT:	Richard Butterfield 01904 601995
SITE NAME:	Round barrow south east of Cot Nab Farm, Bisho	p Wilton	
DESIGNATION:	Scheduled Monument	LIST ENTRY NUMBER:	1009386
CONDITION:	Extensive significant problems	TREND:	Declining
PRINCIPAL VULNERABILITY:	Arable ploughing	NEW ENTRY?:	No
OWNER TYPE:	Private	CONTACT:	Richard Butterfield 01904 601995
SITE NAME:	Site of Archbishop's moated palace and fishponds,	Hall Garth, Bishop	Wilton
DESIGNATION:	Scheduled Monument, part in CA	LIST ENTRY NUMBER:	1009383
CONDITION:	Generally satisfactory but with significant localised problems	TREND:	Declining
PRINCIPAL VULNERABILITY:	Drainage/dewatering	NEW ENTRY?:	No
OWNER TYPE:	Private	CONTACT:	Nicky Brown 01904 601985
SITE NAME:	Romano-British villa at Cockle Pits, near Brantingh	am, Brantingham	
DESIGNATION:	Scheduled Monument	LIST ENTRY NUMBER:	1014736
CONDITION:	Extensive significant problems	TREND:	Declining
PRINCIPAL VULNERABILITY:	Arable ploughing	NEW ENTRY?:	No
OWNER TYPE:	Private	CONTACT:	Richard Butterfield 01904 601995
ITE NAME:	Bowl barrow, 500m south of Buckton Barn, Bridlir	ngton	
DESIGNATION:	Scheduled Monument	LIST ENTRY NUMBER:	1013624
CONDITION:	Extensive significant problems	TREND:	Declining
PRINCIPAL VULNERABILITY:	Arable ploughing	NEW ENTRY?:	No
OWNER TYPE:	Private	CONTACT:	Richard Butterfield 01904 601995
SITE NAME:	Bowl barrow, 500m SSW of Buckton Barn, Bridling	gton	
DESIGNATION:	Scheduled Monument	LIST ENTRY NUMBER:	1013623
CONDITION:	Generally unsatisfactory with major localised problems	TREND:	Declining
PRINCIPAL VULNERABILITY:	Arable ploughing	NEW ENTRY?:	No
OWNER TYPE:	Private	CONTACT:	Nicky Brown 01904 601985
PRIORITY CATEGORIES A Immediate risk of further rapi deterioration or loss of fabric solution agreed. B Immediate risk of further rapi	d D Slow decay; solution agreed but F Repair scheme in progress ; no not yet implemented. (where applicable) end use E Under repair or in fair to good user identified; or functiona	and NOTE or Last year's pri ally shown in brac	ABBREVIATIONS CA Conservation Area ority category is LB Listed Building kets (otherwise, LPA Local Planning Auth

solution agreed.
 B Immediate risk of further rapid deterioration or loss of fabric; solution agreed but not yet implemented.
 C Slow decay; no solution agreed.

Under repair or in fair to good repair, but no user identified; or under threat of vacancy with no obvious new user (applicable only to buildings capable of beneficial

use).

user identified; or functionally redundant buildings with new use agreed but not yet implemented.

New Entry is noted).

- LPA
 Local Planning Authority

 NP
 National Park

 RPG
 Registered Park and Garden

 SM
 Scheduled Monument

 UA
 Unitary Authority

 WHS
 World Heritage Site

46

SITE NAME:	Moated site at North Park Farm, Burstwick		
DESIGNATION:	Scheduled Monument	LIST ENTRY NUMBER:	1008047
CONDITION:	Generally satisfactory but with significant localised problems	TREND:	Declining
PRINCIPAL VULNERABILITY:	Scrub/tree growth	NEW ENTRY?:	No
OWNER TYPE:	Private	CONTACT:	Nicky Brown 01904 601985
SITE NAME:	Site revealed by aerial photography north west of A	Argam Cottages, Bu	irton Fleming
DESIGNATION:	Scheduled Monument	LIST ENTRY NUMBER:	1005211
CONDITION:	Extensive significant problems	TREND:	Declining
PRINCIPAL VULNERABILITY:	Arable ploughing	NEW ENTRY?:	No
OWNER TYPE:	Private	CONTACT:	Richard Butterfield 01904 601995
SITE NAME:	Bowl barrow 200m west of Crest Cottages, Carna	by	
DESIGNATION:	Scheduled Monument	LIST ENTRY NUMBER:	1007733
CONDITION:	Extensive significant problems	TREND:	Declining
PRINCIPAL VULNERABILITY:	Arable ploughing	NEW ENTRY?:	No
OWNER TYPE:	Private	CONTACT:	Nicky Brown 01904 601985
SITE NAME:	Moated site and two fishponds 80m south west of	Parkhouse Farm, C	herry Burton
DESIGNATION:	Scheduled Monument	LIST ENTRY NUMBER:	1007842
CONDITION:	Generally satisfactory but with significant localised problems	TREND:	Declining
PRINCIPAL VULNERABILITY:	Scrub/tree growth	NEW ENTRY?:	No
OWNER TYPE:	Private	CONTACT:	Nicky Brown 01904 601985
SITE NAME:	Round barrow 700m north east of Collingwood Fa	rm, Cottam	
DESIGNATION:	Scheduled Monument	LIST ENTRY NUMBER:	1007861
CONDITION:	Extensive significant problems	TREND:	Declining
PRINCIPAL VULNERABILITY:	Arable ploughing	NEW ENTRY?:	No
OWNER TYPE:	Private	CONTACT:	Richard Butterfield 01904 601995
SITE NAME:	Baynard Castle, Cottingham		
DESIGNATION:	Scheduled Monument, LB grade II, CA	LIST ENTRY NUMBER:	1019823
CONDITION:	Generally satisfactory but with significant localised problems	TREND:	Declining
PRINCIPAL VULNERABILITY:	Drainage/dewatering	NEW ENTRY?:	No
OWNER TYPE:	Private	CONTACT:	Richard Butterfield 01904 601995
SITE NAME:	Money Hill round barrow, Dalton Holme		
DESIGNATION:	Scheduled Monument	LIST ENTRY NUMBER:	1007923
CONDITION:	Generally satisfactory but with significant localised problems	TREND:	Declining
PRINCIPAL VULNERABILITY:	Arable ploughing	NEW ENTRY?:	No
PRINCIPAL VULNERABILITY: OWNER TYPE:	Arable ploughing Private	NEW ENTRY?: CONTACT:	No Richard Butterfield 01904 601995

PRIORITY CATEGORIES

Immediate risk of further rapid deterioration or loss of fabric; no А

- Immediate risk of further rapid deterioration or loss of fabric; solution agreed but not yet В
- implemented. C Slow decay; no solution agreed.

 D Slow decay; solution agreed but F not yet implemented.
 E Under repair or in fair to good repair, but no user identified; or under threat of vacancy with no obvious new user (applicable only to buildings capable of beneficial use) use).

Repair scheme in progress and (where applicable) end use or user identified; or functionally redundant buildings with new use agreed but not yet implemented.

NOTE Last year's priority category is shown in brackets (otherwise, New Entry is noted).

- CA Conservation Area LB Listed Building LPA Local Planning Authon NP National Park RPG Registered Park and 0 SM Scheduled Monumen UA Unitary Authority WHS World Heritage Site Conservation Area Listed Building Local Planning Authority National Park Registered Park and Garden Scheduled Monument

SITE NAME:	Site of deserted village of Grimston, East Garton		
DESIGNATION:	Scheduled Monument	LIST ENTRY NUMBER:	1021241
CONDITION:	Generally unsatisfactory with major localised problems	TREND:	Declining
PRINCIPAL VULNERABILITY:	Coastal erosion	NEW ENTRY?:	No
OWNER TYPE:	Utility	CONTACT:	Richard Butterfield 01904 601995
SITE NAME:	Motte and bailey castle, fishpond and moated site	e north and east of A	ughton church, Ellerton
DESIGNATION:	Scheduled Monument	LIST ENTRY NUMBER:	1007973
CONDITION:	Generally satisfactory but with minor localised problems	TREND:	Improving
PRINCIPAL VULNERABILITY:	Scrub/tree growth	NEW ENTRY?:	No
OWNER TYPE:	Private	CONTACT:	Richard Butterfield 01904 601995
ITE NAME:	Bowl barrow 150m NNE of Towthorpe High Ba	rn, Fimber	
DESIGNATION:	Scheduled Monument	LIST ENTRY NUMBER:	1013702
CONDITION:	Extensive significant problems	TREND:	Declining
PRINCIPAL VULNERABILITY:	Arable ploughing	NEW ENTRY?:	No
OWNER TYPE:	Private	CONTACT:	Richard Butterfield 01904 601995
SITE NAME:	Settlement at Blealands Nook, Fimber / Sledmer	e / Wetwang	
DESIGNATION:	Scheduled Monument	LIST ENTRY NUMBER:	1005205
CONDITION:	Extensive significant problems	TREND:	Declining
PRINCIPAL VULNERABILITY:	Arable ploughing	NEW ENTRY?:	No
OWNER TYPE:	Private	CONTACT:	Richard Butterfield 01904 601995
SITE NAME:	Round barrow 350m south east of Low Farm, G	arton	
DESIGNATION:	Scheduled Monument	LIST ENTRY NUMBER:	1007852
CONDITION:	Extensive significant problems	TREND:	Declining
PRINCIPAL VULNERABILITY:	Arable ploughing	NEW ENTRY?:	No
OWNER TYPE:	Private	CONTACT:	Richard Butterfield 01904 601995
SITE NAME:	Round barrow 400m south west of Low Farm, C	iarton	
DESIGNATION:	Scheduled Monument	LIST ENTRY NUMBER:	1007856
CONDITION:	Extensive significant problems	TREND:	Declining
PRINCIPAL VULNERABILITY:	Arable ploughing	NEW ENTRY?:	No
OWNER TYPE:	Private	CONTACT:	Richard Butterfield 01904 601995
SITE NAME:	Round barrow 420m south west of Low Farm, C	arton	
DESIGNATION:	Scheduled Monument	LIST ENTRY NUMBER:	1007857
CONDITION:	Extensive significant problems	TREND:	Declining
PRINCIPAL VULNERABILITY:	Arable ploughing	NEW ENTRY?:	No
OWNER TYPE:	Private	CONTACT:	Richard Butterfield 01904 601995
SITE NAME:	Round barrow 440m south west of Low Farm, C	arton	
DESIGNATION:	Scheduled Monument	LIST ENTRY NUMBER:	1007854
CONDITION:	Extensive significant problems	TREND:	Declining
PRINCIPAL VULNERABILITY:	Arable ploughing	NEW ENTRY?:	No
	Private	CONTACT:	Richard Butterfield 01904 601995

PRIORITY CATEGORIES

Immediate risk of further rapid deterioration or loss of fabric; no А

Immediate risk of further rapid deterioration or loss of fabric; solution agreed but not yet В

implemented. C Slow decay; no solution agreed.

use).

D Slow decay; solution agreed but F not yet implemented.
 E Under repair or in fair to good repair, but no user identified; or under threat of vacancy with no obvious new user (applicable only to buildings capable of beneficial use)

Repair scheme in progress and (where applicable) end use or user identified; or functionally redundant buildings with new use agreed but not yet implemented.

NOTE Last year's priority category is shown in brackets (otherwise, New Entry is noted).

- CA Conservation Area LB Listed Building LPA Local Planning Authon NP National Park RPG Registered Park and 0 SM Scheduled Monumen UA Unitary Authority WHS World Heritage Site
 - Conservation Area Listed Building Local Planning Authority National Park Registered Park and Garden Scheduled Monument

SITE NAME:	Round barrow 450m south west of Low Farm	,	
DESIGNATION:	Scheduled Monument	LIST ENTRY NUMBER:	1007853
CONDITION:		TREND:	
PRINCIPAL VULNERABILITY:	Extensive significant problems	NEW ENTRY?:	Declining No
OWNER TYPE:	Arable ploughing Private	CONTACT:	Richard Butterfield 01904 601995
		CONTACT.	
SITE NAME:	Round barrow 500m south east of Low Farm,	, Garton	
DESIGNATION:	Scheduled Monument	LIST ENTRY NUMBER:	1008810
CONDITION:	Extensive significant problems	TREND:	Declining
PRINCIPAL VULNERABILITY:	Arable ploughing	NEW ENTRY?:	No
OWNER TYPE:	Private	CONTACT:	Richard Butterfield 01904 601995
SITE NAME:	Round barrow 500m south of Low Farm, Gar	ton	
DESIGNATION:	Scheduled Monument	LIST ENTRY NUMBER:	1009394
CONDITION:	Extensive significant problems	TREND:	Declining
PRINCIPAL VULNERABILITY:	Arable ploughing	NEW ENTRY?:	No
OWNER TYPE:	Private	CONTACT:	Richard Butterfield 01904 601995
SITE NAME:	Round barrow 700m south of Low Farm, Gar	ton	
DESIGNATION:	Scheduled Monument	LIST ENTRY NUMBER:	1007850
CONDITION:	Extensive significant problems	TREND:	Declining
PRINCIPAL VULNERABILITY:	Arable ploughing	NEW ENTRY?:	No
OWNER TYPE:	Private	CONTACT:	Richard Butterfield 01904 601995
SITE NAME:	Round barrow 700m south of Low Farm, Gar	ton	
DESIGNATION:	Scheduled Monument	LIST ENTRY NUMBER:	1007855
CONDITION:	Extensive significant problems	TREND:	Declining
PRINCIPAL VULNERABILITY:	Arable ploughing	NEW ENTRY?:	No
OWNER TYPE:	Private	CONTACT:	Richard Butterfield 01904 601995
SITE NAME:	Round barrow 750m south of Low Farm. Gar	*	
DESIGNATION:	Scheduled Monument	LIST ENTRY NUMBER:	1007851
	Extensive significant problems		Declining
PRINCIPAL VULNERABILITY:	Arable ploughing	NEW ENTRY?:	No
OWNER TYPE:	Private	CONTACT:	Richard Butterfield 01904 601995
SITE NAME:	Linear earthwork running from the head of W settlement site, Garton / Sledmere / Wetwang		dmere Field Farm and associated
DESIGNATION:	Scheduled Monument	LIST ENTRY NUMBER:	1007736
CONDITION:	Extensive significant problems	TREND:	Declining
PRINCIPAL VULNERABILITY:	Arable ploughing	NEW ENTRY?:	No
OWNER TYPE:	Private, multiple owners	CONTACT:	Richard Butterfield 01904 601995
SITE NAME:	Bowl barrow 550m north east of Goodmanha	um Wold Farm. Goodma	nham
DESIGNATION:	Scheduled Monument	LIST ENTRY NUMBER:	1008933
CONDITION:	Generally unsatisfactory with major localised	TREND:	Unknown
	problems		
PRINCIPAL VULNERABILITY:	Arable ploughing Private	NEW ENTRY?: CONTACT:	No Nicky Brown 01904 601985

PRIORITY CATEGORIES

Immediate risk of further rapid deterioration or loss of fabric; no А

Immediate risk of further rapid deterioration or loss of fabric; solution agreed but not yet В

implemented. C Slow decay; no solution agreed.

D Slow decay; solution agreed but F not yet implemented.
 E Under repair or in fair to good repair, but no user identified; or under threat of vacancy with no obvious new user (applicable only to buildings capable of beneficial use)

use).

Repair scheme in progress and (where applicable) end use or user identified; or functionally redundant buildings with new use agreed but not yet implemented.

NOTE Last year's priority category is shown in brackets (otherwise, New Entry is noted).

ABBREVIATIONS

CA Conservation Area LB Listed Building LPA Local Planning Authon NP National Park RPG Registered Park and 0 SM Scheduled Monumen UA Unitary Authority WHS World Heritage Site Conservation Area Listed Building Local Planning Authority National Park Registered Park and Garden Scheduled Monument

SITE NAME:	Bowl barrow 550m south west of Enthorp	e House, Goodmanham	
DESIGNATION:	Scheduled Monument	LIST ENTRY NUMBER:	1008923
CONDITION:	Extensive significant problems	TREND:	Declining
PRINCIPAL VULNERABILITY:	Arable ploughing	NEW ENTRY?:	No
OWNER TYPE:	Private	CONTACT:	Nicky Brown 01904 601985
SITE NAME:	Bowl barrow 1000m north east of Goodm	nanham Wold Farm, Goodm	hanham
DESIGNATION:	Scheduled Monument	LIST ENTRY NUMBER:	1008934
CONDITION:	Extensive significant problems	TREND:	Declining
PRINCIPAL VULNERABILITY:	Arable ploughing	NEW ENTRY?:	No
OWNER TYPE:	Private	CONTACT:	Nicky Brown 01904 601985
SITE NAME:	Twelve bowl barrows 800m north of Goo	dmanham Wold Farm, Goo	dmanham
DESIGNATION:	Scheduled Monument	LIST ENTRY NUMBER:	1007642
CONDITION:	Extensive significant problems	TREND:	Declining
PRINCIPAL VULNERABILITY:	Arable ploughing	NEW ENTRY?:	No
OWNER TYPE:	Private	CONTACT:	Nicky Brown 01904 601985
SITE NAME:	Bowl barrow 400m NNW of East Greenw	vick Farm, Huggate	
DESIGNATION:	Scheduled Monument	LIST ENTRY NUMBER:	1014727
CONDITION:	Extensive significant problems	TREND:	Stable
PRINCIPAL VULNERABILITY:	Arable ploughing	NEW ENTRY?:	No
OWNER TYPE:	Private	CONTACT:	Richard Butterfield 01904 601995
SITE NAME:	Bowl barrow on Huggate Wold, 840m EN	E of Watermanhole Reserve	oir, Huggate
DESIGNATION:	Scheduled Monument	LIST ENTRY NUMBER:	1013860
CONDITION:	Extensive significant problems	TREND:	Declining
PRINCIPAL VULNERABILITY:	Arable ploughing	NEW ENTRY?:	No
OWNER TYPE:	Private	CONTACT:	Richard Butterfield 01904 601995
SITE NAME:	Round barrow 320m south west of High B	Barn Farm, Huggate	
DESIGNATION:	Scheduled Monument	LIST ENTRY NUMBER:	1012479
CONDITION:	Extensive significant problems	TREND:	Declining
PRINCIPAL VULNERABILITY:	Arable ploughing	NEW ENTRY?:	No
OWNER TYPE:	Private	CONTACT:	Nicky Brown 01904 601985
SITE NAME:	Round barrow 390m south west of High B	Barn Farm, Huggate	
DESIGNATION:	Scheduled Monument	LIST ENTRY NUMBER:	1012489
CONDITION:	Extensive significant problems	TREND:	Declining
PRINCIPAL VULNERABILITY:	Arable ploughing	NEW ENTRY?:	No
OWNER TYPE:	Private	CONTACT:	Nicky Brown 01904 601985
SITE NAME:	Sections of linear boundary dyke in Cow I	Dale Plantation, Rabbit Dale	and Oxland Plantation, Huggate
DESIGNATION:	Scheduled Monument	LIST ENTRY NUMBER:	1015570
	Extensive significant problems	TREND:	Declining
CONDITION:			
CONDITION: PRINCIPAL VULNERABILITY:	Arable ploughing	NEW ENTRY ?:	No

PRIORITY CATEGORIES

Immediate risk of further rapid deterioration or loss of fabric; no А

Immediate risk of further rapid deterioration or loss of fabric; solution agreed but not yet В

implemented. C Slow decay; no solution agreed.

 D Slow decay; solution agreed but F not yet implemented.
 E Under repair or in fair to good repair, but no user identified; or under threat of vacancy with no obvious new user (applicable only to buildings capable of beneficial use) use).

Repair scheme in progress and (where applicable) end use or user identified; or functionally redundant buildings with new use agreed but not yet implemented.

NOTE Last year's priority category is shown in brackets (otherwise, New Entry is noted).

- CA Conservation Area LB Listed Building LPA Local Planning Authon NP National Park RPG Registered Park and 0 SM Scheduled Monumen UA Unitary Authority WHS World Heritage Site Conservation Area Listed Building Local Planning Authority National Park Registered Park and Garden Scheduled Monument

SITE NAME:	Two bowl barrows on Huggate Wold, 600m north	west of Horsedale	Plantation, Huggate
DESIGNATION:	Scheduled Monument	LIST ENTRY NUMBER:	1013855
CONDITION:	Extensive significant problems	TREND:	Declining
PRINCIPAL VULNERABILITY:	Arable ploughing	NEW ENTRY?:	No
OWNER TYPE:	Private	CONTACT:	Richard Butterfield 01904 601995
SITE NAME:	Shaw Fosse moated site, Humbleton		
DESIGNATION:	Scheduled Monument	LIST ENTRY NUMBER:	1007847
CONDITION:	Generally satisfactory but with significant localised problems	TREND:	Stable
PRINCIPAL VULNERABILITY:	Scrub/tree growth	NEW ENTRY?:	No
OWNER TYPE:	Private	CONTACT:	Nicky Brown 01904 601985
SITE NAME:	Nunnery Hill and adjacent earthworks, Little Kelk,	Kelk	
DESIGNATION:	Scheduled Monument	LIST ENTRY NUMBER:	1005202
CONDITION:	Extensive significant problems	TREND:	Declining
PRINCIPAL VULNERABILITY:	Arable ploughing	NEW ENTRY?:	No
OWNER TYPE:	Private	CONTACT:	Nicky Brown 01904 601985
SITE NAME:	Gallows Hill round barrow, Kilham		
DESIGNATION:	Scheduled Monument	LIST ENTRY NUMBER:	1016737
CONDITION:	Extensive significant problems	TREND:	Declining
PRINCIPAL VULNERABILITY:	Arable ploughing	NEW ENTRY?:	No
OWNER TYPE:	Private	CONTACT:	Richard Butterfield 01904 601995
SITE NAME:	Round barrow 350m south east of Fordham Farm,	Kirby Underdale	
DESIGNATION:	Scheduled Monument	LIST ENTRY NUMBER:	1013165
CONDITION:	Extensive significant problems	TREND:	Stable
PRINCIPAL VULNERABILITY:	Arable ploughing	NEW ENTRY?:	No
OWNER TYPE:	Private	CONTACT:	Richard Butterfield 01904 601995
SITE NAME:	Round barrow 850m north east of Wayrham Farm	, Kirby Underdale	
DESIGNATION:	Scheduled Monument	LIST ENTRY NUMBER:	1008351
CONDITION:	Extensive significant problems	TREND:	Declining
PRINCIPAL VULNERABILITY:	Arable ploughing	NEW ENTRY?:	No
OWNER TYPE:	Private	CONTACT:	Richard Butterfield 01904 601995
ITE NAME:	Round barrow 900m north east of Wayrham Farm	, Kirby Underdale	
DESIGNATION:	Scheduled Monument	LIST ENTRY NUMBER:	1008362
CONDITION:	Extensive significant problems	TREND:	Declining
PRINCIPAL VULNERABILITY:	Arable ploughing	NEW ENTRY?:	No
OWNER TYPE:	Private	CONTACT:	Richard Butterfield 01904 601995
SITE NAME:	Round barrow south east of South Wold Farm, Kir	by Underdale	
DESIGNATION:	Scheduled Monument	LIST ENTRY NUMBER:	1009384
CONDITION:	Generally satisfactory but with significant localised problems	TREND:	Declining
		NEW ENTRY ?:	No
PRINCIPAL VULNERABILITY:	Arable clipping		110

PRIORITY CATEGORIES

Immediate risk of further rapid deterioration or loss of fabric; no А

Immediate risk of further rapid deterioration or loss of fabric; solution agreed but not yet В

implemented. C Slow decay; no solution agreed.

D Slow decay; solution agreed but F not yet implemented.
 E Under repair or in fair to good repair, but no user identified; or under threat of vacancy with no obvious new user (applicable only to buildings capable of beneficial use)

use).

Repair scheme in progress and (where applicable) end use or user identified; or functionally redundant buildings with new use agreed but not yet implemented.

NOTE Last year's priority category is shown in brackets (otherwise, New Entry is noted).

ABBREVIATIONS

CA Conservation Area LB Listed Building LPA Local Planning Authon NP National Park RPG Registered Park and 0 SM Scheduled Monumen UA Unitary Authority WHS World Heritage Site

- Conservation Area Listed Building Local Planning Authority National Park Registered Park and Garden Scheduled Monument

SITE NAME:	Section of linear boundary dyke 390m west of Sou	th Wold Farm, Kirt	by Underdale
DESIGNATION:	Scheduled Monument	LIST ENTRY NUMBER:	1015610
CONDITION:	Generally unsatisfactory with major localised problems	TREND:	Declining
PRINCIPAL VULNERABILITY:	Arable ploughing	NEW ENTRY?:	No
OWNER TYPE:	Private	CONTACT:	Richard Butterfield 01904 601995
SITE NAME:	Moated site at Metham Hall Farm, Laxton		
DESIGNATION:	Scheduled Monument	LIST ENTRY NUMBER:	1007972
CONDITION:	Generally unsatisfactory with major localised problems	TREND:	Declining
PRINCIPAL VULNERABILITY:	Scrub/tree growth	NEW ENTRY?:	No
OWNER TYPE:	Private	CONTACT:	Nicky Brown 01904 601985
SITE NAME:	Moated site 100m north of Parkhouse Farm, Lecor	nfield	
DESIGNATION:	Scheduled Monument	LIST ENTRY NUMBER:	1008292
CONDITION:	Generally satisfactory but with significant localised problems	TREND:	Declining
PRINCIPAL VULNERABILITY:	Scrub/tree growth	NEW ENTRY?:	No
OWNER TYPE:	Private	CONTACT:	Nicky Brown 01904 601985
SITE NAME:	Moated site 550m south east of Scorborough Hall,	Leconfield	
DESIGNATION:	Scheduled Monument	LIST ENTRY NUMBER:	1016250
CONDITION:	Generally unsatisfactory with major localised problems	TREND:	Unknown
PRINCIPAL VULNERABILITY:	Scrub/tree growth	NEW ENTRY?:	No
OWNER TYPE:	Private	CONTACT:	Nicky Brown 01904 601985
SITE NAME:	Moated site of Leconfield Castle, Leconfield		
DESIGNATION:	Scheduled Monument	LIST ENTRY NUMBER:	1007949
CONDITION:	Generally satisfactory but with significant localised problems	TREND:	Declining
PRINCIPAL VULNERABILITY:	Drainage/dewatering	NEW ENTRY?:	No
OWNER TYPE:	Private	CONTACT:	Nicky Brown 01904 601985
SITE NAME:	Hayholme moated site, Leven		
DESIGNATION:	Scheduled Monument	LIST ENTRY NUMBER:	1008043
CONDITION:	Generally unsatisfactory with major localised problems	TREND:	Declining
PRINCIPAL VULNERABILITY:	Scrub/tree growth	NEW ENTRY?:	No
OWNER TYPE:	Private	CONTACT:	Nicky Brown 01904 601985
SITE NAME:	Hall Garth motte and bailey, Lockington		
DESIGNATION:	Scheduled Monument, part in CA	LIST ENTRY NUMBER:	1021289
CONDITION:	Generally satisfactory but with significant localised problems	TREND:	Unknown
PRINCIPAL VULNERABILITY:	Dewatering	NEW ENTRY?:	No
OWNER TYPE:	Private	CONTACT:	Richard Butterfield 01904 601995

PRIORITY CATEGORIES

Immediate risk of further rapid deterioration or loss of fabric; no А

- Immediate risk of further rapid deterioration or loss of fabric; solution agreed but not yet В implemented.
- C Slow decay; no solution agreed.

 D Slow decay; solution agreed but F not yet implemented.
 E Under repair or in fair to good repair, but no user lidentified; or under threat of vacancy with no obvious new user (applicable only to buildings capable of beneficial use) use).

Repair scheme in progress and (where applicable) end use or user identified; or functionally redundant buildings with new use agreed but not yet implemented.

NOTE Last year's priority category is shown in brackets (otherwise, New Entry is noted).

- CA Conservation Area LB Listed Building LPA Local Planning Authon NP National Park RPG Registered Park and 0 SM Scheduled Monumen UA Unitary Authority WHS World Heritage Site

 - Conservation Area Listed Building Local Planning Authority National Park Registered Park and Garden Scheduled Monument

TERITAGE AT RISK 2022 / NO	RTH EAST AND TORRSHIRE / EAST RIDING OF TORRSHIRE	(0A)	
SITE NAME:	Cleaving Hall moated site, Londesborough		
DESIGNATION:	Scheduled Monument	LIST ENTRY NUMBER:	1007817
CONDITION:	Extensive significant problems	TREND:	Declining
PRINCIPAL VULNERABILITY:	Arable ploughing	NEW ENTRY?:	No
OWNER TYPE:	Private	CONTACT:	Nicky Brown 01904 601985
SITE NAME:	Bowl barrow 100m north east of High Wold	d Farm, Market Weighton	
DESIGNATION:	Scheduled Monument	LIST ENTRY NUMBER:	1013672
CONDITION:	Extensive significant problems	TREND:	Declining
PRINCIPAL VULNERABILITY:	Arable ploughing	NEW ENTRY ?:	No
OWNER TYPE:	Private	CONTACT:	Richard Butterfield 01904 601995
SITE NAME:	Bowl barrow 110m east of High Wold Farm	n, Market Weighton	
DESIGNATION:	Scheduled Monument	LIST ENTRY NUMBER:	1012091
CONDITION:	Extensive significant problems	TREND:	Declining
PRINCIPAL VULNERABILITY:	Arable ploughing	NEW ENTRY?:	No
OWNER TYPE:	Private	CONTACT:	Richard Butterfield 01904 601995
SITE NAME:	Bowl barrow 200m south east of High Wold	d Farm, Market Weighton	
DESIGNATION:	Scheduled Monument	LIST ENTRY NUMBER:	1012092
CONDITION:	Extensive significant problems	TREND:	Declining
PRINCIPAL VULNERABILITY:	Arable ploughing	NEW ENTRY?:	No
OWNER TYPE:	Private	CONTACT:	Richard Butterfield 01904 601995
SITE NAME:	Bowl barrow 320m north east of High Wold	d Farm, Market Weighton	
DESIGNATION:	Scheduled Monument	LIST ENTRY NUMBER:	1012090
CONDITION:	Extensive significant problems	TREND:	Declining
PRINCIPAL VULNERABILITY:	Arable ploughing	NEW ENTRY?:	No
OWNER TYPE:	Private	CONTACT:	Richard Butterfield 01904 601995
SITE NAME:	Bowl barrow 400m south of High Wold Far	m, Market Weighton	
DESIGNATION:	Scheduled Monument	LIST ENTRY NUMBER:	1012100
CONDITION:	Extensive significant problems	TREND:	Declining
PRINCIPAL VULNERABILITY:	Arable ploughing	NEW ENTRY?:	No
OWNER TYPE:	Private	CONTACT:	Richard Butterfield 01904 601995
SITE NAME:	Bowl barrow 450m north east of High Wold	d Farm, Market Weighton	
DESIGNATION:	Scheduled Monument	LIST ENTRY NUMBER:	1014256
CONDITION:	Extensive significant problems	TREND:	Declining
PRINCIPAL VULNERABILITY:	Arable ploughing	NEW ENTRY?:	No
OWNER TYPE:	Private	CONTACT:	Richard Butterfield 01904 601995
SITE NAME:	Bowl barrow 450m north of High Wold Far	m, Market Weighton	
DESIGNATION:	Scheduled Monument	LIST ENTRY NUMBER:	1012089
CONDITION:	Extensive significant problems	TREND:	Declining
PRINCIPAL VULNERABILITY:	Arable ploughing	NEW ENTRY?:	No
OWNER TYPE:	Private	CONTACT:	Richard Butterfield 01904 601995

PRIORITY CATEGORIES

Immediate risk of further rapid deterioration or loss of fabric; no А

Immediate risk of further rapid deterioration or loss of fabric; solution agreed but not yet В

implemented. C Slow decay; no solution agreed.

 D Slow decay; solution agreed but F not yet implemented.
 E Under repair or in fair to good repair, but no user identified; or under threat of vacancy with no obvious new user (applicable only to buildings capable of beneficial use) use).

Repair scheme in progress and (where applicable) end use or user identified; or functionally redundant buildings with new use agreed but not yet implemented.

NOTE Last year's priority category is shown in brackets (otherwise, New Entry is noted).

- CA Conservation Area LB Listed Building LPA Local Planning Authon NP National Park RPG Registered Park and 0 SM Scheduled Monumen UA Unitary Authority WHS World Heritage Site Conservation Area Listed Building Local Planning Authority National Park Registered Park and Garden Scheduled Monument

DESIGNATION: Scheduled Monument UST ENTRY NUMBER: 1012088 CONDITION: Extensive significant problems TREND: Declining PRINCIPAL VULNERABILITY: Arable ploughing NEW ENTRY: No OWNER TYPE: Private CONTACT: Richard Butterfield 01904 601 SITE NAME: Six bowl barrows 300m north east of High Wold Farm, Market Weight 1007501 DESIGNATION: Scheduled Monument LIST ENTRY NUMBER: 1007501 CONDITION: Extensive significant problems TREND: Declining PRINCIPAL VULNERABILITY: Arable ploughing NEW ENTRY?: No CONDITION: Extensive significant problems TREND: Declining OWNER TYPE: Four bowl barrows 450m south east of High Wold Farm, Market Weighterfield 01904 601 SITE NAME: Four bowl barrows 450m south east of High Wold Farm, Market Weighterfield 01904 601 SITE NAME: Four bowl barrows 450m south east of High Wold Farm, Market Weighterfield 01904 601 SITE NAME: Scheduled Monument LIST ENTRY NUMBER: 1012103 CONDITION: Extensive significant problems TREND: Declining PRINCIPAL VULNERABILITY: Arable ploughing	
PRINCIPAL VULNERABILITY: Arable ploughing NEW ENTRY?: No OWNER TYPE: Private CONTACT: Richard Butterfield 01904 601 SITE NAME: Six bowl barrows 300m north east of High Wold Farm, Market Weighton Image: Stresson 2000 (Stresson 20000 (Stresson 2000 (Stresson 2000 (Stresson 2000 (Stre	
DWNNER TYPE: Private CONTACT: Richard Butterfield 01904 601 STE NAME: Six bowl barrows 300m north east of High Wold Farr, Market Weight 1007501 DESIGNATION: Scheduled Monument LIST ENTRY NUMBER: 1007501 CONDITION: Extensive significant problems TREND: Declining PRINCIPAL VULNERABILITY: Arable ploughing New ENTRY?: No DWNRE TYPE: Private CONTACT: Richard Butterfield 01904 601 STE NAME: Four bowl barrows 450m south east of High Wold Farr, Market Weighton / Sancton Sancton / Sancton DESIGNATION: Scheduled Monument LIST ENTRY NUMBER: 1012103 STE NAME: Four bowl barrows 450m south east of High Wold Farr, Market Weighton / Sancton Sancton / Sancton DESIGNATION: Scheduled Monument LIST ENTRY NUMBER: 1012103 CONDITION: Extensive significant problems TREND: Declining CONDITION: Arable ploughing New ENTRY? No CONDITION: Extensive significant problems TREND: Declining CONDITION: Extensive significant problems New ENTRY? No OWNER TYPE: P	
SITE NAME: Six bowl barrows 300m north east of High Wold FWRKEt WeigWINDERARD Market WeigWINDERARD IO07501 DESIGNATION: Scheduled Monument IST ENTRY NUMBER: 1007501 CONDITION: Extensive significant problems TREND: Declining PRINCIPAL VULNERABILITY: Arable ploughing New ENTRY?: No OWNER TYPE: Private CONTACT: Richard Butterfield 01904 601 SITE NAME: Four bowl barrows 450m south east of High Wold FWRMERET WEIGHT Sancton DESIGNATION: Scheduled Monument IST ENTRY NUMBER 1012103 CONDITION: Extensive significant problems IST ENTRY NUMBER 1012103 CONDITION: Scheduled Monument IST ENTRY NUMBER 1012103 CONDITION: Extensive significant problems IREND: Declining CONDITION: Arable ploughing NEW ENTRY?: No OWNER TYPE: Private CONTACT: Richard Butterfield 01904 601	
DESIGNATION:Scheduled MonumentLIST ENTRY NUMBER:1007501CONDITION:Extensive significant problemsTREND:DecliningPRINCIPAL VULNERABILITY:Arable ploughingNEW ENTRY?:NoOWNER TYPE:PrivateCONTACT:Richard Butterfield 01904 601SITE NAME:Four bowl barrows 450m south east of High Wold Farm, Market Weistern / SanctoonScheduled MonumentIST ENTRY NUMBER:DESIGNATION:Scheduled MonumentIST ENTRY NUMBER:1012103CONDITION:Extensive significant problemsTREND:DecliningPRINCIPAL VULNERABILITY:Arable ploughingNEW ENTRY?:NoOWNER TYPE:PrivateCONTACT:Richard Butterfield 01904 601PRINCIPAL VULNERABILITY:Arable ploughingNEW ENTRY?:NoOWNER TYPE:PrivateCONTACT:Richard Butterfield 01904 601	995
CONDITION:Extensive significant problemsTREND:DecliningPRINCIPAL VULNERABILITY:Arable ploughingNEW ENTRY?:NoOWNER TYPE:PrivateCONTACT:Richard Butterfield 01904 601STEE NAME:Four bowl barrows 450m south east of High Wold Farm, Market WeithertSanctonDESIGNATION:Scheduled MonumentLIST ENTRY NUMBER:1012103CONDITION:Extensive significant problemsTREND:DecliningPRINCIPAL VULNERABILITY:Arable ploughingNEW ENTRY?:NoOWNER TYPE:PrivatePrivateCONTACT:Richard Butterfield 01904 601	995
PRINCIPAL VULNERABILITY: Arable ploughing NEW ENTRY?: No OWNER TYPE: Private CONTACT: Richard Butterfield 01904 601 SITE NAME: Four bowl barrows 450m south east of High Wold Farm, Market Weighton / Sancton Sancton DESIGNATION: Scheduled Monument LIST ENTRY NUMBER: 1012103 CONDITION: Extensive significant problems TREND: Declining PRINCIPAL VULNERABILITY: Arable ploughing New ENTRY?: No	995
OWNER TYPE: Private CONTACT: Richard Butterfield 01904 60 SITE NAME: Four bowl barrows 450m south east of High Wold Furm, Market Weighton / Sancton DESIGNATION: Scheduled Monument LIST ENTRY NUMBER: 1012103 CONDITION: Extensive significant problems TREND: Declining PRINCIPAL VULNERABILITY: Arable ploughing NEW ENTRY!: No OWNER TYPE: Private CONTACT: Richard Butterfield 01904 60	995
Four bowl barrows 450m south east of High Wold Frm, Market Weithon / Sancton DESIGNATION: Scheduled Monument LIST ENTRY NUMBER: 1012103 CONDITION: Extensive significant problems TREND: Declining PRINCIPAL VULNERABILITY: Arable ploughing New ENTRY?: No OWNER TYPE: Private CONTACT: Richard Butterfield 01904 601	995
Designation: Scheduled Monument LIST ENTRY NUMBER: 1012103 CONDITION: Extensive significant problems TREND: Declining PRINCIPAL VULNERABILITY: Arable ploughing NEW ENTRY?: No DOWNER TYPE: Private CONTACT: Richard Butterfield 01904 601	
CONDITION: Extensive significant problems TREND: Declining PRINCIPAL VULNERABILITY: Arable ploughing NEW ENTRY?: No DWNER TYPE: Private CONTACT: Richard Butterfield 01904 601	
PRINCIPAL VULNERABILITY: Arable ploughing NEW ENTRY?: No OWNER TYPE: Private CONTACT: Richard Butterfield 01904 601	
OWNER TYPE: Private CONTACT: Richard Butterfield 01904 60	
	995
Bowl barrow 340m south east of Watermanhole Reservoir, Millington	
DESIGNATION: Scheduled Monument LIST ENTRY NUMBER: 1013865	
CONDITION: Extensive significant problems TREND: Declining	
PRINCIPAL VULNERABILITY: Arable ploughing NEW ENTRY?: No	
OWNER TYPE: Private CONTACT: Nicky Brown 01904 601985	
SITE NAME: Dane's Graves, Nafferton / Kilham	
DESIGNATION: Scheduled Monument LIST ENTRY NUMBER: 1005230	
CONDITION: Generally unsatisfactory with major localised TREND: Declining problems	
PRINCIPAL VULNERABILITY: Dumping NEW ENTRY?: No	
OWNER TYPE: Private CONTACT: Richard Butterfield 01904 601	995
ITE NAME: Five round barrows 750m south east of Newbald Lodge, Newbald	
DESIGNATION: Scheduled Monument LIST ENTRY NUMBER: 1007325	
CONDITION: Extensive significant problems TREND: Declining	
Extensive significant problems include Declining	
	995
PRINCIPAL VULNERABILITY: Arable ploughing NEW ENTRY?: No	
PRINCIPAL VULNERABILITY: Arable ploughing NEW ENTRY?: No OWNER TYPE: Private CONTACT: Richard Butterfield 01904 601	
PRINCIPAL VULNERABILITY: Arable ploughing NEW ENTRY?: No OWNER TYPE: Private CONTACT: Richard Butterfield 01904 601 SITE NAME: Round barrow 400m south west of Newbald Lodge, Newbald Newbald	
PRINCIPAL VULNERABILITY: Arable ploughing NEW ENTRY?: No OWNER TYPE: Private CONTACT: Richard Butterfield 01904 601 SITE NAME: Round barrow 400m south west of Newbald Lodge, Newbald Scheduled Monument LIST ENTRY NUMBER: 1011654	
PRINCIPAL VULNERABILITY: Arable ploughing NEW ENTRY?: No OWNER TYPE: Private CONTACT: Richard Butterfield 01904 601 SITE NAME: Round barrow 400m south west of Newbald Lodge, Newbald Verbald DESIGNATION: Scheduled Monument LIST ENTRY NUMBER: 1011654 CONDITION: Extensive significant problems TREND: Declining	
PRINCIPAL VULNERABILITY: Arable ploughing NEW ENTRY?: No OWNER TYPE: Private CONTACT: Richard Butterfield 01904 601 SITE NAME: Round barrow 400m south west of Newbald Lodge, Newbald Verbald DESIGNATION: Scheduled Monument LIST ENTRY NUMBER: 1011654 CONDITION: Extensive significant problems TREND: Declining PRINCIPAL VULNERABILITY: Arable ploughing NEW ENTRY?: No	995
PRINCIPAL VULNERABILITY: Arable ploughing NEW ENTRY?: No OWNER TYPE: Private CONTACT: Richard Butterfield 01904 601 SITE NAME: Round barrow 400m south west of Newbald Lodge, Newbald New ENTRY? DESIGNATION: Scheduled Monument LIST ENTRY NUMBER: 1011654 CONDITION: Extensive significant problems TREND: Declining PRINCIPAL VULNERABILITY: Arable ploughing New ENTRY?: No	995
PRINCIPAL VULNERABILITY: Arable ploughing NEW ENTRY?: No OWNER TYPE: Private CONTACT: Richard Butterfield 01904 601 SITE NAME: Round barrow 400m south west of Newbald Lodge, Newbald Ist ENTRY NUMBER: 1011654 DESIGNATION: Scheduled Monument LIST ENTRY NUMBER: 1011654 CONDITION: Extensive significant problems TREND: Declining PRINCIPAL VULNERABILITY: Arable ploughing NEW ENTRY?: No OWNER TYPE: Private CONTACT: Richard Butterfield 01904 601 SITE NAME: Round barrow 620m south east of Newbald Lodge, Newbald New ENTRY?:	995
PRINCIPAL VULNERABILITY: Arable ploughing NEW ENTRY?: No OWNER TYPE: Private CONTACT: Richard Butterfield 01904 601 SITE NAME: Round barrow 400m south west of Newbald Lodge, Newbald Ist ENTRY NUMBER: 1011654 DESIGNATION: Scheduled Monument LIST ENTRY NUMBER: 1011654 CONDITION: Extensive significant problems TREND: Declining PRINCIPAL VULNERABILITY: Arable ploughing NEW ENTRY?: No OWNER TYPE: Private CONTACT: Richard Butterfield 01904 601 SITE NAME: Round barrow 620m south east of Newbald Lodge, Newbald New ENTRY?: No Scheduled Monument LIST ENTRY NUMBER: 1007323	995
PRINCIPAL VULNERABILITY: Arable ploughing NEW ENTRY?: No OWNER TYPE: Private CONTACT: Richard Butterfield 01904 601 SITE NAME: Round barrow 400m south west of Newbald Lodge, Newbald Iost ENTRY NUMBER: 1011654 DESIGNATION: Scheduled Monument LIST ENTRY NUMBER: 1011654 CONDITION: Extensive significant problems TREND: Declining PRINCIPAL VULNERABILITY: Arable ploughing NEW ENTRY?: No OWNER TYPE: Private CONTACT: Richard Butterfield 01904 601 SITE NAME: Round barrow 620m south east of Newbald Lodge, Newbald No SISTE NAME: Scheduled Monument LIST ENTRY NUMBER: 1007323	995

PRIORITY CATEGORIES

Immediate risk of further rapid deterioration or loss of fabric; no А

Immediate risk of further rapid deterioration or loss of fabric; solution agreed but not yet В

implemented. C Slow decay; no solution agreed.

 D Slow decay; solution agreed but F not yet implemented.
 E Under repair or in fair to good repair, but no user identified; or under threat of vacancy with no obvious new user (applicable only to buildings capable of beneficial use) use).

Repair scheme in progress and (where applicable) end use or user identified; or functionally redundant buildings with new use agreed but not yet implemented.

NOTE Last year's priority category is shown in brackets (otherwise, New Entry is noted).

- CA Conservation Area LB Listed Building LPA Local Planning Authon NP National Park RPG Registered Park and 0 SM Scheduled Monumen UA Unitary Authority WHS World Heritage Site

 - Conservation Area Listed Building Local Planning Authority National Park Registered Park and Garden Scheduled Monument

SITE NAME:	Round barrow 700m north east of Littlewood Lod	ge, Newbald	
DESIGNATION:	Scheduled Monument	LIST ENTRY NUMBER:	1007353
CONDITION:	Extensive significant problems	TREND:	Declining
PRINCIPAL VULNERABILITY:	Arable ploughing	NEW ENTRY?:	No
OWNER TYPE:	Private	CONTACT:	Richard Butterfield 01904 601995
SITE NAME:	Paull Point Battery, coastal artillery battery and Sub	omarine Mining Esta	blishment, Paull
DESIGNATION:	Scheduled Monument, LB grade II, part in CA	LIST ENTRY NUMBER:	1020425
CONDITION:	Generally unsatisfactory with major localised problems	TREND:	Declining
PRINCIPAL VULNERABILITY:	Coastal erosion	NEW ENTRY?:	No
OWNER TYPE:	Private	CONTACT:	Giles Proctor 01904 601981
SITE NAME:	Roman villa site, Rudston		
DESIGNATION:	Scheduled Monument	LIST ENTRY NUMBER:	1005222
CONDITION:	Extensive significant problems	TREND:	Declining
PRINCIPAL VULNERABILITY:	Arable ploughing	NEW ENTRY?:	No
OWNER TYPE:	Private	CONTACT:	Richard Butterfield 01904 601995
SITE NAME:	Rudston Beacon and round barrows to east, Rudst	on	
DESIGNATION:	Scheduled Monument	LIST ENTRY NUMBER:	1005231
CONDITION:	Extensive significant problems	TREND:	Declining
PRINCIPAL VULNERABILITY:	Arable ploughing	NEW ENTRY?:	No
OWNER TYPE:	Private	CONTACT:	Richard Butterfield 01904 601995
SITE NAME:	Round barrow 550m south west of Hessleskew, Sa	incton	
DESIGNATION:	Scheduled Monument	LIST ENTRY NUMBER:	1007725
CONDITION:	Extensive significant problems	TREND:	Declining
PRINCIPAL VULNERABILITY:	Arable ploughing	NEW ENTRY?:	No
OWNER TYPE:	Private	CONTACT:	Richard Butterfield 01904 601995
SITE NAME:	Skipsea Castle: 11th century motte and bailey castl	e and inland harbou	ır, Skipsea
DESIGNATION:	Scheduled Monument	LIST ENTRY NUMBER:	1011212
CONDITION:	Generally satisfactory but with significant localised problems	TREND:	Declining
PRINCIPAL VULNERABILITY:	Drainage/dewatering	NEW ENTRY?:	No
OWNER TYPE:	Private	CONTACT:	Nicky Brown 01904 601985
SITE NAME:	Moated site, fishponds and associated earthworks a	at Manor House, Sk	irpenbeck
DESIGNATION:	Scheduled Monument	LIST ENTRY NUMBER:	1015614
CONDITION:	Generally satisfactory but with significant localised problems	TREND:	Declining
PRINCIPAL VULNERABILITY:	Drainage/dewatering	NEW ENTRY?:	No
OWNER TYPE:	Private	CONTACT:	Nicky Brown 01904 601985
SITE NAME:	Round barrow 1300m east of Life Hill, Sledmere		
DESIGNATION:	Scheduled Monument	LIST ENTRY NUMBER:	1007858
CONDITION:	Extensive significant problems	TREND:	Declining
PRINCIPAL VULNERABILITY:	Arable ploughing	NEW ENTRY?:	No
OWNER TYPE:	Private	CONTACT:	Richard Butterfield 01904 601995

A Immediate risk of further rapid deterioration or loss of fabric; no

B Immediate risk of further rapid deterioration or loss of fabric; solution agreed.
 C Slow decay; no solution agreed.

D Slow decay; solution agreed but F not yet implemented.
 E Under repair or in fair to good repair, but no user lidentified; or under threat of vacancy with no obvious new user (applicable only to buildings capable of beneficial use)

use).

Repair scheme in progress and (where applicable) end use or user identified; or functionally redundant buildings with new use agreed but not yet implemented.

NOTE Last year's priority category is shown in brackets (otherwise, New Entry is noted).

- CA Conservation Area LB Listed Building LPA Local Planning Authon NP National Park RPG Registered Park and 0 SM Scheduled Monumen UA Unitary Authority WHS World Heritage Site
- Conservation Area Listed Building Local Planning Authority National Park Registered Park and Garden Scheduled Monument

DESIGNATION: Scheduled Monument LIST ENTRY NUMBER 1007859 CONDITION: Extensive significant problems TREND: Declining PRINCIPAL VULNERABILITY: Arable ploughing NEW ENTRY: No OWNER TYPE: Private CONTACT: Richard Butterfield 01904 60 Stre NAME: Round barrow 1650m east of Life Hill, Sledmere: 1007860 DESIGNATION: Scheduled Monument LIST ENTRY NUMBER: 1007860 CONDITION: Extensive significant problems TREND: Declining CONDITION: Extensive significant problems TREND: No CONDITION: Arable ploughing NEW ENTRY: No OWNER TYPE: Moated site at St Lois Farm, Sutton upon Dervert Richard Butterfield 01904 60 STE NAME: Moated site at St Lois Farm, Sutton upon Dervert 1007818 CONDITION: Scheduled Monument LIST ENTRY NUMBER: 1007818 CONDITION: Generally satisfactory but with significant localised problems TREND: Declining PRINCIPAL VULNERABILITY: Drainage/dewatering NEW ENTRY: No OWNER TYPE: Boul barrow 210m south east of Blanch Farm, WER 1013456 CONDITION: Extensive significant problems TREND: Declining CONDITIO
Arable ploughingNEW ENTRY:NoOWNER TYPE:PrivateCONTACT:Richard Butterfield 01904 60SITE NAME:Round barrow 1650m east of Life Hill, SledmereUST ENTRY NUMBER:1007860DESIGNATION:Scheduled MonumentUST ENTRY NUMBER:1007860CONTACT:Extensive significant problemsTREND:DecliningPRINCIPAL VULNERABILITY:Arable ploughingNEW ENTRY:NoOWNER TYPE:PrivateCONTACT:Richard Butterfield 01904 60CONTACT:Mated site at St Lois Farm, Sutton upon DerwentNEW ENTRY:NoDESIGNATION:Scheduled MonumentUST ENTRY NUMBER:1007818CONTACT:Mated site at St Lois Farm, Sutton upon DerwentDecliningDESIGNATION:Scheduled MonumentUST ENTRY NUMBER:1007818CONDITION:Generally satisfactory but with significant localised problemsTREND:DecliningRRINCIPAL VULNERABILITY:Drainage/dewateringNEW ENTRY:NoOWNER TYPE:Bowl barrow 210m south east of Blanch Farm, WENTERY:NoOWNER TYPE:Scheduled MonumentUST ENTRY NUMBER:1013456CONDITION:Extensive significant problemsTREND:DecliningPRINCIPAL VULNERABILITY:Arable ploughingNEW ENTRY:NoOWNER TYPE:Bowl barrow 210m south east of Blanch Farm, WENTERY:NoPRINCIPAL VULNERABILITY:Arable ploughingNEW ENTRY:NoOWNER TYPE:PrivateCONTACT:Nicky Brown 01904 601985STE NAME:
OWNER TYPE:PrivateCONTACT:Richard Butterfield 01904 60SITE NAME:Round barrow 1650m east of Life Hill, Sledmere007860DESIGNATION:Scheduled MonumentLIST ENTRY NUMBER:1007860CONDITION:Extensive significant problemsTREND:DecliningPRINCIPAL VULNERABILITY:Arable ploughingNEW ENTRY?:NoOWNER TYPE:PrivateCONTACT:Richard Butterfield 01904 60OWNER TYPE:Moated site at St Lois Farm, Sutton upon DerwentISTE ENTRY NUMBER:1007818DESIGNATION:Scheduled MonumentLIST ENTRY NUMBER:1007818CONDITION:Generally satisfactory but with significant localised problemsTREND:DecliningCONTACT:PrivateCONTACT:NoOWNER TYPE:PrivateCONTACT:Nicky Brown 01904 601985SITE NAME:Bowl barrow 210m south east of Blanch Farm, WarterVICKy Brown 01904 601985SITE NAME:Scheduled MonumentLIST ENTRY NUMBER:1013456CONDITION:Extensive significant problemsTREND:DecliningSITE NAME:Bowl barrow 210m south east of Blanch Farm, WarterVocDecliningPRINCIPAL VULNERABILITY:Arable ploughingNEW ENTRY:NoOWINER TYPE:PrivateCONTACT:Nicky Brown 01904 601985SITE NAME:Scheduled MonumentLIST ENTRY NUMBER:1013456CONDITION:Extensive significant problemsTREND:DecliningRINCIPAL VULNERABILITY:Arable ploughingNEW ENTRY:No </td
SITE NAME: Round barrow 1650m east of Life Hill, Sledmere DESIGNATION: Scheduled Monument LIST ENTRY NUMBER: 1007860 CONDITION: Extensive significant problems TREND: Declining CONDITION: Arable ploughing NEW ENTRY: No OWNER TYPE: Private CONTACT: Richard Butterfield 01904 60 SITE NAME: Moated site at St Lois Farm, Sutton upon Derwent ISTE ENTRY NUMBER: 1007818 CONDITION: Scheduled Monument LIST ENTRY NUMBER: 1007818 CONDITION: Generally satisfactory but with significant localised problems REND: Declining CONDITION: Drainage/dewatering NEW ENTRY: No SITE NAME: Bowl barrow 210m south east of Blanch Farm, WUMBER: 1013456 CONDITION: Scheduled Monument LIST ENTRY NUMBER: 1013456 SITE NAME: Scheduled Monument UST ENTRY NUMBER: 1013456 CONDITION: Scheduled Monument UST ENTRY NUMBER: 1013456 SITE NAME: Bowl barrow 210m south east of Blanch Farm, Wumber: 1013456 CONDITION: Extensive significant problems NEW ENTRY: No
DESIGNATION: Scheduled Monument LIST ENTRY NUMBER: 1007860 CONDITION: Extensive significant problems TREND: Declining PRINCIPAL VULNERABILITY: Arable ploughing New ENTRY: No OWNER TYPE: Private CONTACT: Richard Butterfield 01904 60 STEE NAME: Moated site at St Lois Farm, Sutton upon Derwent ISTE ENTRY NUMBER: 1007818 DESIGNATION: Scheduled Monument LIST ENTRY NUMBER: 1007818 CONDITION: Generally satisfactory but with significant localised problems TREND: Declining CONDITION: Drainage/dewatering NEW ENTRY: No OWNER TYPE: Private CONTACT: Nicky Brown 01904 601985 SITE NAME: Bowl barrow 210m south east of Blanch Farm, Watter Declining CONDITION: Extensive significant problems TREND: Declining CONDITION: Scheduled Monument LIST ENTRY NUMBER: 1013456 CONDITION: Extensive significant problems TREND: Declining CONDITION: Extensive significant problems REND: Declining CONDITION: Extensive significant pro
CONDITION:Extensive significant problemsTREND:DecliningPRINCIPAL VULNERABILITY:Arable ploughingNEW ENTRY:NoOWNER TYPE:PrivateCONTACT:Richard Butterfield 01904 60STE NAME:Moated site at St Lois Farm, Sutton upon DerwentUST ENTRY NUMBER:1007818DESIGNATION:Scheduled MonumentUST ENTRY NUMBER:1007818CONDITION:Generally satisfactory but with significant localised problemsTREND:DecliningCONDITION:PrivateContact:New ENTRY:NoOWNER TYPE:PrivateContact:Nicky Brown 01904 601985STE NAME:Bowl barrow 210m south east of Blanch Farm, Warter1013456CONDITION:Scheduled MonumentUST ENTRY NUMBER:1013456CONDITION:Extensive significant problemsTREND:DecliningPRINCIPAL VULNERABILITY:Arable ploughingNEW ENTRY:NoOWNER TYPE:PrivateCONTACT:Nicky Brown 01904 601985STE NAME:Scheduled MonumentUST ENTRY NUMBER:1013456CONDITION:Extensive significant problemsTREND:DecliningPRINCIPAL VULNERABILITY:Arable ploughingNEW ENTRY:NoOWNER TYPE:PrivateContact:Nicky Brown 01904 601985STE NAME:Section of linear boundary dyke between Sylvan DalWarren Farm, north west of Coldwold F
PRINCIPAL VULNERABILITY: Arable ploughing NEW ENTRY?: No OWNER TYPE: Private CONTACT: Richard Butterfield 01904 60 SITE NAME: Moated site at St Lois Farm, Sutton upon Derwent ISTE INTRY NUMBER: 1007818 DESIGNATION: Scheduled Monument IST ENTRY NUMBER: 1007818 CONDITION: Generally satisfactory but with significant localised problems TREND: Declining PRINCIPAL VULNERABILITY: Drainage/dewatering NEW ENTRY?: No OWNER TYPE: Private CONTACT: Nicky Brown 01904 601985 SITE NAME: Bowl barrow 210m south east of Blanch Farm, Warter: I013456 CONDITION: Extensive significant problems TREND: Declining SITE NAME: Bowl barrow 210m south east of Blanch Farm, Warter: I013456 CONDITION: Extensive significant problems TREND: Declining PRINCIPAL VULNERABILITY: Arable ploughing NEW ENTRY?: No OWNER TYPE: Private CONTACT: Nicky Brown 01904 601985 SITE NAME: Section of linear boundary dyke between Sylvan Dale and Warren Farm, north west of Coldwold F SITE NAME: Se
OWNER TYPE:PrivateCONTACT:Richard Butterfield 01904 60SITE NAME:Moated site at St Lois Farm, Sutton upon DerwentISTE INTY NUMBER1007818DESIGNATION:Scheduled MonumentIST ENTRY NUMBER1007818CONDITION:Generally satisfactory but with significant localised problemsIREND:DecliningOWNER TYPE:Drainage/dewateringNeW ENTRY?NoOWNER TYPE:Bowl barrow 210m south east of Blanch Farm, WarterISTE INAME:DecliningDESIGNATION:Scheduled MonumentIST ENTRY NUMBER1013456CONDITION:Extensive significant problemsIREND:DecliningPRINCIPAL VULNERABILITY:Arable ploughingNeW ENTRY?NoOWNER TYPE:FrivateCONTACT:Nicky Brown 01904 601985SITE NAME:Scheduled MonumentIST ENTRY NUMBERIO13456CONDITION:Fatale ploughingNeW ENTRY?NoOWNER TYPE:PrivateCONTACT:Nicky Brown 01904 601985SITE NAME:Section of linear boundary dyke between Sylvan Dat Warren Farty Furth west of Coldwold R
SITE NAME: Moated site at St Lois Farm, Sutton upon Derwent DESIGNATION: Scheduled Monument LIST ENTRY NUMBER: 1007818 CONDITION: Generally satisfactory but with significant localised problems TREND: Declining CONDITION: Drainage/dewatering NEW ENTRY? No OWNER TYPE: Private CONTACT: Nicky Brown 01904 601985 SITE NAME: Bowl barrow 210m south east of Blanch Farm, Warter 1013456 CONDITION: Extensive significant problems TREND: Declining RRINCIPAL VULNERABILITY: Arable ploughing New ENTRY? No OWNER TYPE: Private CONDITION: New ENTRY? No SITE NAME: Scheduled Monument LIST ENTRY NUMBER: 1013456 CONDITION: Extensive significant problems TREND: Declining OWNER TYPE: Private CONTACT: No OWNER TYPE: Private CONTACT: Nicky Brown 01904 601985 SITE NAME: Section of linear boundary dyke between Sylvan Dat-trestry: Noth west of Coldwold F
DESIGNATION: Scheduled Monument LIST ENTRY NUMBER: 1007818 CONDITION: Generally satisfactory but with significant localised problems rREND: Declining PRINCIPAL VULNERABILITY: Drainage/dewatering NEW ENTRY?: No OWNER TYPE: Private CONTACT: Nicky Brown 01904 601985 SITE NAME: Bowl barrow 210m south east of Blanch Farm, Watter 1013456 CONDITION: Extensive significant problems TREND: 1013456 CONDITION: Extensive significant problems TREND: Declining PRINCIPAL VULNERABILITY: Arable ploughing NEW ENTRY?: No OWNER TYPE: Private CONTACT: Disclining CONDITION: Extensive significant problems TREND: Declining REINCIPAL VULNERABILITY: Arable ploughing NEW ENTRY?: No OWNER TYPE: Private CONTACT: Nicky Brown 01904 601985 SITE NAME: Section of linear boundary dyke between Sylvan Dat Watrer Hart wurst of Coldwold Farm, Watrer
CONDITION: Generally satisfactory but with significant localised problems TREND: Declining PRINCIPAL VULNERABILITY: Drainage/dewatering NEW ENTRY?: No DWNER TYPE: Private CONTACT: Nicky Brown 01904 601985 SITE NAME: Bowl barrow 210m south east of Blanch Farm, Warter I 013456 Designation: Scheduled Monument LIST ENTRY NUMBER: 1013456 CONDITION: Extensive significant problems TREND: Declining PRINCIPAL VULNERABILITY: Arable ploughing NEW ENTRY?: No DWNER TYPE: Private CONTACT: Nicky Brown 01904 601985 SITE NAME: Section of linear boundary dyke between Sylvan Dat Warter Warter boundary dyke between Sylvan Dat
problems problems New ENTRY: Declining PRINCIPAL VULNERABILITY: Drainage/dewatering NEW ENTRY: No OWNER TYPE: Private CONTACT: Nicky Brown 01904 601985 SITE NAME: Bowl barrow 210m south east of Blanch Farm, Warter Interview 1013456 DESIGNATION: Scheduled Monument LIST ENTRY NUMBER: 1013456 CONDITION: Extensive significant problems TREND: Declining PRINCIPAL VULNERABILITY: Arable ploughing NEW ENTRY: No OWNER TYPE: Private CONTACT: Nicky Brown 01904 601985 SITE NAME: Section of linear boundary dyke between Sylvan Dale and Warren Farm, north west of Coldwold F
OWNER TYPE:PrivateCONTACT:Nicky Brown 01904 601985SITE NAME:Bowl barrow 210m south east of Blanch Farm, WarterDESIGNATION:Scheduled MonumentLIST ENTRY NUMBER:1013456CONDITION:Extensive significant problemsTREND:DecliningPRINCIPAL VULNERABILITY:Arable ploughingNEW ENTRY?:NoOWNER TYPE:PrivateCONTACT:Nicky Brown 01904 601985SITE NAME:Section of linear boundary dyke between Sylvan Dale and Warren Farm, north west of Coldwold F
Bowl barrow 210m south east of Blanch Farm, Warter DESIGNATION: Scheduled Monument LIST ENTRY NUMBER: 1013456 CONDITION: Extensive significant problems TREND: Declining PRINCIPAL VULNERABILITY: Arable ploughing NEW ENTRY?: No OWNER TYPE: Private Section of linear boundary dyke between Sylvan Da' Warren Farm, north west of Coldwold F
DESIGNATION: Scheduled Monument LIST ENTRY NUMBER: 1013456 CONDITION: Extensive significant problems TREND: Declining PRINCIPAL VULNERABILITY: Arable ploughing NEW ENTRY?: No OWNER TYPE: Private Contact: Nicky Brown 01904 601985 SITE NAME: Section of linear boundary dyke between Sylvan Da's with west of Coldwold F
CONDITION: Extensive significant problems TREND: Declining PRINCIPAL VULNERABILITY: Arable ploughing NEW ENTRY?: No OWNER TYPE: Private CONTACT: Nicky Brown 01904 601985 SITE NAME: Section of linear boundary dyke between Sylvan Dale and Warren Farm, north west of Coldwold F
PRINCIPAL VULNERABILITY: Arable ploughing NEW ENTRY?: No OWNER TYPE: Private CONTACT: Nicky Brown 01904 601985 SITE NAME: Section of linear boundary dyke between Sylvan Dale and Warren Farm, north west of Coldwold F
OWNER TYPE: Private CONTACT: Nicky Brown 01904 601985 SITE NAME: Section of linear boundary dyke between Sylvan Dale and Warren Farm, north west of Coldwold F
SITE NAME: SITE NAME:
Warter
DESIGNATION: Scheduled Monument LIST ENTRY NUMBER: 1016191
CONDITION: Generally satisfactory but with significant localised TREND: Declining problems
PRINCIPAL VULNERABILITY: Arable clipping NEW ENTRY?: No
OWNER TYPE: Private CONTACT: Nicky Brown 01904 601985
SITE NAME: Two bowl barrows 300m south east of Blanch Farm, Warter
DESIGNATION: Scheduled Monument LIST ENTRY NUMBER: 1013458
CONDITION: Extensive significant problems TREND: Declining
PRINCIPAL VULNERABILITY: Arable ploughing NEW ENTRY?: No
OWNER TYPE: Private CONTACT: Nicky Brown 01904 601985
SITE NAME: Haltemprice Augustinian priory, Willerby
SITE NAME: Haltemprice Augustinian priory, Willerby
SITE NAME: Haltemprice Augustinian priory, Willerby DESIGNATION: Scheduled Monument and Listed Building grade II* LIST ENTRY NUMBER: 1019825 and 1103364 CONDITION: Generally unsatisfactory with major localised TREND: Declining

PRIORITY CATEGORIES

Immediate risk of further rapid deterioration or loss of fabric; no А

- Immediate risk of further rapid deterioration or loss of fabric; solution agreed but not yet В
- implemented. C Slow decay; no solution agreed.

 D Slow decay; solution agreed but F not yet implemented.
 E Under repair or in fair to good repair, but no user identified; or under threat of vacancy with no obvious new user (applicable only to buildings capable of beneficial use) use).

Repair scheme in progress and (where applicable) end use or user identified; or functionally redundant buildings with new use agreed but not yet implemented.

NOTE Last year's priority category is shown in brackets (otherwise, New Entry is noted).

- CA Conservation Area LB Listed Building LPA Local Planning Authon NP National Park RPG Registered Park and 0 SM Scheduled Monumen UA Unitary Authority WHS World Heritage Site Conservation Area Listed Building Local Planning Authority National Park Registered Park and Garden Scheduled Monument

SITE NAME:	Bowl barrow 58	0m west of High Fordon Farm, W		
DESIGNATION:	Scheduled Monu	ment	LIST ENTRY NUMBER:	1007743
CONDITION:	Extensive significa	ant problems	TREND:	Declining
PRINCIPAL VULNERABILITY:	Arable ploughing		NEW ENTRY ?:	No
OWNER TYPE:	Private		CONTACT:	Richard Butterfield 01904 601995
SITE NAME:	Bowl barrow 60	0m west of High Fordon Farm, W	old Newton	
DESIGNATION:	Scheduled Monu	ment	LIST ENTRY NUMBER:	1007742
CONDITION:	Extensive significa	ant problems	TREND:	Declining
PRINCIPAL VULNERABILITY:	Arable ploughing	Arable ploughing		No
OWNER TYPE:	Private		CONTACT: Richard Butterfield 01904 6019	
	SITE NAME:	Thwaite Hall, Cottingham	Grounds of a villa developed mainly in the 1870s modified in the mid-C20 to provide accommoda	
	DESIGNATION:	Registered Park and Garden grade II, CA	the University Co as a botanical gai	ollege of Hull. Grounds partly developed rden. Problems with flood damage in 20
	CONDITION:	Generally satisfactory but with significant localised problems	lawns around the	blems are affecting mature planting and e lake. Buildings on site are currently elopment proposals for conversion and
	VULNERABILITY:	High	additional housin	ng have been submitted to the local
the are	TREND:	Declining	planning authorit	у.
	NEW ENTRY?:	No		
) Historic England	OWNER TYPE:	Private		
	LIST ENTRY NUMBER:	1000137	Contact: Chris Mayes 0191 4031646	
	SITE NAME:	Londesborough Park,	Gardens laid out in the late C17 wholly or partly by R Hooke for the first Lord Burlington, with alterations a additions by the third Lord Burlington in the early to r C18. Park with avenues of early C18 date, park has ear	
	DESIGNATION:	Londesborough Registered Park and Garden		
	DESIGNATION.	grade II*, 5 LBs, part in CA	origins. Kitchen g	garden of 1730-5 with cascades and
A HAT LARM	CONDITION:	Generally satisfactory but with significant localised problems	parkland requirir	d with parkland avenues. Extensive 1g more detailed study of historic the planting design, key avenues and vist
例子: 主义 13. 13. 13. 43.	VULNERABILITY:	High	Structures in wal	lled garden in state of deterioration. The been repaired and some management o
	TREND:	Improving	the avenue has b	
) Historic England	NEW ENTRY?:	No		
	OWNER TYPE:	Private, multiple owners		
	LIST ENTRY NUMBER:	1000924	Contact: Chris M	1ayes 0191 4031646
SITE NAME:	Bridlington Quay	, Bridlington, Bridlington		
DESIGNATION:	Conservation Ar	ea, 19 LBs	NEW ENTRY?:	No
CONDITION:	Very bad		TREND:	Improving
VULNERABILITY:	Low		CONTACT:	Stephen Walker (LPA) 01482 392724
SITE NAME:	Goole, East Ridii	ng of Yorkshire		
DESIGNATION:	Conservation Ar	ea, 12 LBs	NEW ENTRY?:	No
CONDITION:	Very bad		TREND:	Deteriorating significantly

PRIORITY CATEGORIES

Immediate risk of further rapid deterioration or loss of fabric; no А

- solution agreed. Immediate risk of further rapid deterioration or loss of fabric; solution agreed but not yet implemented. В
- C Slow decay; no solution agreed.

 D Slow decay; solution agreed but F not yet implemented.
 E Under repair or in fair to good repair, but no user identified; or under threat of vacancy with no obvious new user (applicable only to buildings capable of beneficial use) use).

Repair scheme in progress and (where applicable) end use or user identified; or functionally redundant buildings with new use agreed but not yet implemented.

NOTE Last year's priority category is shown in brackets (otherwise, New Entry is noted).

ABBREVIATIONS

- CA Conservation Area LB Listed Building LPA Local Planning Authon NP National Park RPG Registered Park and 0 SM Scheduled Monumen UA Unitary Authority WHS World Heritage Site Conservation Area Listed Building Local Planning Authority National Park Registered Park and Garden Scheduled Monument

57

KINGSTON UPON HULL	., CITY OF (UA)		
SITE NAME:	Beverley Road, Hull		
DESIGNATION:	Conservation Area, 12 LBs	NEW ENTRY?:	No
CONDITION:	Very bad	TREND:	Improving
VULNERABILITY:	Low	CONTACT:	Philip Hampel (LPA) 01482 612343
SITE NAME:	St Andrew's Dock, Hull		
DESIGNATION:	Conservation Area, LB grade II	NEW ENTRY ?:	No
CONDITION:	Very bad	TREND:	No significant change
VULNERABILITY:	Low	CONTACT:	Philip Hampel (LPA) 01482 612343

NORTH YORKSHIRE

CRAVEN

	SITE NAME:	Dale End Mill, Lothersdale	Mill dating from 1795 with later extensions and alterations.
	DESIGNATION:	Listed Building grade II*, part in CA	The waterwheel of 1861, which is in very poor condition, is considered to be the largest internal wheel in England. The roofs of the mill are deteriorating and the base of the mill
	CONDITION:	Poor	chimney is in poor condition. Grant aid for drawings and specifications has been awarded to repair the roof and
	OCCUPANCY:	Part occupied/part in use	stabilise the wheel. This work is currently underway.
	PRIORITY CATEGORY:	C (C)	
	OWNER TYPE:	Private	
Historic England Archive	LIST ENTRY NUMBER:	32272	Contact: Bryan Davies 01904 601867

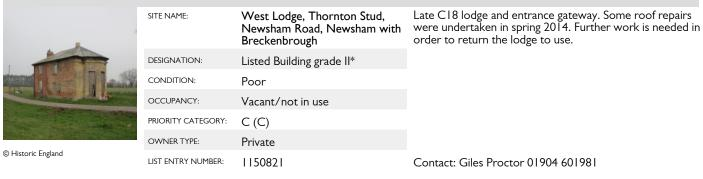
©Н



	SITE NAME:	Church of the Holy Trinity, Main Street, Rathmell	Mid-C19 church with chancel and vestry added in 1883. Constructed from slobbered rubble with squared dressings
À	DESIGNATION:	Listed Place of Worship grade II	and slate roof. Located in small, isolated hamlet, but maintained in regular use. A National Lottery Heritage
11	CONDITION:	Fair	Fund Grant for Places of Worship has supported the first phase of repair to the lower roofs, but further works to the
LH	PRIORITY CATEGORY:	C (C)	tower are required.
山坪	OWNER TYPE:	Religious organisation	
-	LIST ENTRY NUMBER:	1317050	Contact: Giles Proctor 01904 601981

© Historic England

HAMBLETON



PRIORITY CATEGORIES

Immediate risk of further rapid deterioration or loss of fabric; no А

D

Е

- solution agreed. Immediate risk of further rapid deterioration or loss of fabric; В solution agreed but not yet implemented.
- C Slow decay; no solution agreed.
- Slow decay; solution agreed but F not yet implemented.

Under repair or in fair to good repair, but no user identified; or under threat of vacancy with no obvious new user (applicable only to buildings capable of beneficial use).

Repair scheme in progress and (where applicable) end use or user identified; or functionally redundant buildings with new use agreed but not yet implemented.

NOTE Last year's priority category is shown in brackets (otherwise, New Entry is noted).

- LB
- LPA
- Conservation Area Listed Building Local Planning Authority National Park NP RPG
- Registered Park and Garden Scheduled Monument SM
- UA Unitary Authority WHS World Heritage Site

HERITAGE AT RISK 2022 / NORTH EAST AND YORKSHIRE / HAMBLETON

LIST ENTRY NUMBER:

1150818

h	SITE NAME:	Snape Castle, Snape with Thorp	Castle dated to c1430, with additions and alterations in the		
	DESIGNATION:	Scheduled Monument and Listed Building grade I, RPG grade II, part in CA	C16 and C18. It is comprised of extensive ruins, including some vaulted rooms and two towers. The rear ranges are in a poor condition. The upper parts of the towers are particularly unstable. Much repointing is required		
	CONDITION:	Very bad	elsewhere. The front range is divided into two dwellings.		
	OCCUPANCY:	Part occupied/part in use			
	PRIORITY CATEGORY:	A (A)			
	OWNER TYPE:	Private			
© Historic England	LIST ENTRY NUMBER:	1004908 and 1190147	Contact: Nicky Brown 01904 601985		
1 - A	SITE NAME:	Church of St John the Evangelist, Main Street, Dalton	Church by William Butterfield, 1868. Exterior of stone and slate, but elaborate interior of coloured brick and tile.		
	DESIGNATION:	Listed Place of Worship grade II*	Morris glass. The rainwater goods are in poor repair and some of the stonework is in need of repointing.		
the state	CONDITION:	Poor			
	PRIORITY CATEGORY:	C (C)			
a manufacture	OWNER TYPE:	Religious organisation			

© Historic England

•	SITE NAME:	Church of St Wilfrid, Great Langton	Small medieval country church of roughcast cobble under a slate roof. The roof is in poor condition and the roughcast
L alla	DESIGNATION:	Listed Place of Worship grade II	is deteriorating.
-	CONDITION:	Very bad	
	PRIORITY CATEGORY:	RITY CATEGORY: C (C)	
	OWNER TYPE:	Religious organisation	
	LIST ENTRY NUMBER:	1315473	Contact: Giles Proctor 01904 601981

© Historic England

SITE NAME:	Medieval moated grange 160m south east of The G	irange, Balk	
DESIGNATION:	Scheduled Monument	LIST ENTRY NUMBER:	1015920
CONDITION:	Generally satisfactory but with significant localised problems	TREND:	Declining
PRINCIPAL VULNERABILITY:	Drainage/dewatering	NEW ENTRY?:	No
OWNER TYPE:	Private	CONTACT:	Nicky Brown 01904 601985
SITE NAME:	Round barrow 300m west of Quarry House, Brand	lsby-cum-Stearsby	
DESIGNATION:	Scheduled Monument	LIST ENTRY NUMBER:	1013602
CONDITION:	Extensive significant problems	TREND:	Improving
PRINCIPAL VULNERABILITY:	Bracken	NEW ENTRY?:	No
OWNER TYPE:	Private	CONTACT:	Richard Butterfield 01904 601995
SITE NAME:	Moated site immediately south of Danby Wiske ch	urch, Danby Wiske	with Lazenby
DESIGNATION:	Scheduled Monument	LIST ENTRY NUMBER:	1020346
CONDITION:	Generally satisfactory but with minor localised problems	TREND:	Stable
PRINCIPAL VULNERABILITY:	Gardening	NEW ENTRY?:	No

PRIORITY CATEGORIES

Immediate risk of further rapid deterioration or loss of fabric; no А

- Immediate risk of further rapid deterioration or loss of fabric; solution agreed but not yet В implemented.
- C Slow decay; no solution agreed.

 D Slow decay; solution agreed but F not yet implemented.
 E Under repair or in fair to good repair, but no user identified; or under threat of vacancy with no obvious new user (applicable only to buildings capable of beneficial use) use).

Repair scheme in progress and (where applicable) end use or user identified; or functionally redundant buildings with new use agreed but not yet implemented.

NOTE Last year's priority category is shown in brackets (otherwise, New Entry is noted).

Contact: Giles Proctor 01904 601981

- CA Conservation Area LB Listed Building LPA Local Planning Authon NP National Park RPG Registered Park and 0 SM Scheduled Monumen UA Unitary Authority WHS World Heritage Site

 - Conservation Area Listed Building Local Planning Authority National Park Registered Park and Garden Scheduled Monument

HERITAGE AT RISK 2022 / NORTH EAST AND YORKSHIRE / HAMBLETON

SITE NAME:	Deighton moated site, Deighton		
DESIGNATION:	Scheduled Monument	LIST ENTRY NUMBER:	1004099
CONDITION:	Generally satisfactory but with minor localised problems	TREND:	Unknown
PRINCIPAL VULNERABILITY:	Drainage/dewatering	NEW ENTRY?:	No
OWNER TYPE:	Private	CONTACT:	Nicky Brown 01904 601985
SITE NAME:	Lime kilns 400m south west of Furlands, Kepwick /	Borrowby	
DESIGNATION:	Scheduled Monument	LIST ENTRY NUMBER:	1021190
CONDITION:	Generally satisfactory but with significant localised problems	TREND:	Improving
PRINCIPAL VULNERABILITY:	Deterioration - in need of management	NEW ENTRY ?:	No
OWNER TYPE:	Private	CONTACT:	Richard Butterfield 01904 601995
SITE NAME:	Section of cross ridge dyke and earthworks in Ron	nan Plantation, Oul	ston Moor, Oulston
DESIGNATION:	Scheduled Monument, part in RPG grade II	LIST ENTRY NUMBER:	1013438
CONDITION:	Generally unsatisfactory with major localised problems	TREND:	Improving
PRINCIPAL VULNERABILITY:	Bracken	NEW ENTRY?:	No
OWNER TYPE:	Private	CONTACT:	Richard Butterfield 01904 601995
SITE NAME:	A moated site 100m east of St Mary Magdalene's C	Church, Thirsk	
DESIGNATION:	Scheduled Monument, CA	LIST ENTRY NUMBER:	1008179
CONDITION:	Generally unsatisfactory with major localised problems	TREND:	Declining
PRINCIPAL VULNERABILITY:	Drainage/dewatering	NEW ENTRY?:	No
OWNER TYPE:	Private	CONTACT:	Nicky Brown 01904 601985
SITE NAME:	Round barrow known as Gospel Hill, 80m south w	vest of Pasture Hou	ise, Thornton Watlass
DESIGNATION:	Scheduled Monument	LIST ENTRY NUMBER:	1018922
CONDITION:	Generally satisfactory but with significant localised problems	TREND:	Unknown
PRINCIPAL VULNERABILITY:	Arable clipping	NEW ENTRY?:	No
OWNER TYPE:	Private	CONTACT:	Richard Butterfield 01904 601995
SITE NAME:	Maiden Bower and Cock Lodge: a motte and bailey outwork, Topcliffe	v castle, moated sit	e, windmill mound and associated linea
DESIGNATION:	Scheduled Monument	LIST ENTRY NUMBER:	1011612
CONDITION:	Generally satisfactory but with minor localised problems	TREND:	Stable
PRINCIPAL VULNERABILITY:	Vehicle damage/erosion - moderate	NEW ENTRY?:	No
OWNER TYPE:	Private	CONTACT:	Richard Butterfield 01904 601995
SITE NAME:	Earth circles, cursus, pit alignments and burial sites round barrow, West Tanfield / East Tanfield	near Nosterfield a	nd Thornborough, including Centre Hi
DESIGNATION:	Scheduled Monument	LIST ENTRY NUMBER:	1004912
CONDITION:	Generally satisfactory but with significant localised problems	TREND:	Improving
PRINCIPAL VULNERABILITY:	Animal burrowing - extensive	NEW ENTRY?:	No
OWNER TYPE:	Private	CONTACT:	Nicky Brown 01904 601985

PRIORITY CATEGORIES

Immediate risk of further rapid deterioration or loss of fabric; no А

Immediate risk of further rapid deterioration or loss of fabric; solution agreed but not yet В

implemented. C Slow decay; no solution agreed.

 D Slow decay; solution agreed but F not yet implemented.
 E Under repair or in fair to good repair, but no user identified; or under threat of vacancy with no obvious new user (applicable only to buildings capable of beneficial use) use).

Repair scheme in progress and (where applicable) end use or user identified; or functionally redundant buildings with new use agreed but not yet implemented.

NOTE Last year's priority category is shown in brackets (otherwise, New Entry is noted).

ABBREVIATIONS

- CA Conservation Area LB Listed Building LPA Local Planning Authon NP National Park RPG Registered Park and 0 SM Scheduled Monumen UA Unitary Authority WHS World Heritage Site Conservation Area Listed Building Local Planning Authority National Park Registered Park and Garden Scheduled Monument

60

HERITAGE AT RISK 2022 / NORTH EAST AND YORKSHIRE / HAMBLETON / HARROGATE

SITE NAME:	Round barrow on Rabbit Hill, 120m north of High	Park House, Winto	on, Stank and Hallikeld
DESIGNATION:	Scheduled Monument	LIST ENTRY NUMBER:	1020353
CONDITION:	Unknown	TREND:	Unknown
PRINCIPAL VULNERABILITY:	Arable clipping	NEW ENTRY?:	No
OWNER TYPE:	Private	CONTACT:	Richard Butterfield 01904 601995
SITE NAME:	Two round barrows on Yearsley Moor 550m south	n west of High Lion	s' Lodge, Yearsley
SITE NAME: DESIGNATION:	Two round barrows on Yearsley Moor 550m south Scheduled Monument, RPG grade II	n west of High Lion	is' Lodge, Yearsley 1013449
		J	0 1
DESIGNATION:	Scheduled Monument, RPG grade II Generally satisfactory but with significant localised	LIST ENTRY NUMBER:	1013449

HARROGATE

	SITE NAME:	Church of St Mary, Harlow Terrace, Harrogate	Former church built c1916 by Sir Walter Tapper in C14 style. Deterioration of the stone has occurred from an
	DESIGNATION:	Listed Building grade II*, CA	early date. The mineral felt to the aisle roofs is leaking. Proposals to convert the church to a new use are being
	CONDITION:	Very bad	developed and Historic England has given advice.
	OCCUPANCY:	Vacant/not in use	
	PRIORITY CATEGORY:	C (D)	
	OWNER TYPE:	Commercial company	
Historic England	LIST ENTRY NUMBER:	1149482	Contact: Giles Proctor 01904 601981

	SITE NAME:	Dob Park Lodge, Dob Park Lane, Weston	Ruins of a C17 park lodge, now a roofless structure three storeys high. Historic England has grant-aided emergency
	DESIGNATION:	Scheduled Monument	works. Proposals to restore and convert it into a dwelling were approved by Harrogate Borough Council on 8th
	CONDITION:	Poor	January 2019. The scheme would consolidate the existing fabric and new additions would partially reconstruct the
	OCCUPANCY:	Vacant/not in use	original design. Plans are currently on hold.
	PRIORITY CATEGORY:	D (D)	
	OWNER TYPE:	Private	
1	LIST ENTRY NUMBER:	1015630	Contact: Giles Proctor 01904 601981

© Historic England

SITE NAME:

© Hi

Cairnfield, enclosures, boulder walling, hollow way and carved rocks towards edge of Snowden Carr centred at 370m south east of Crag House, Askwith

DESIGNATION:	Scheduled Monument	LIST ENTRY NUMBER:	1014304
CONDITION:	Generally satisfactory but with significant localised problems	TREND:	Declining
PRINCIPAL VULNERABILITY:	Bracken	NEW ENTRY?:	No
OWNER TYPE:	Private	CONTACT:	Richard Butterfield 01904 601995
SITE NAME:	Line of Number 200ms another of Number of Linester	<u>^</u>	
0112101121	Henge monument 300m north of Nunwick, Hutton	Conyers	
DESIGNATION:	Scheduled Monument	LIST ENTRY NUMBER:	1012724

CONDITION:	Extensive significant problems	TREND:	Declining
PRINCIPAL VULNERABILITY:	Arable ploughing	NEW ENTRY ?:	No
OWNER TYPE:	Private	CONTACT:	Nicky Brown 01904 601985

PRIORITY CATEGORIES

Immediate risk of further rapid deterioration or loss of fabric; no А

- Immediate risk of further rapid deterioration or loss of fabric; solution agreed but not yet В implemented.
- C Slow decay; no solution agreed.

 D Slow decay: solution agreed but F not yet implemented.
 E Under repair or in fair to good repair, but no user identified; or under threat of vacancy with no obvious new user (applicable only to buildings capable of beneficial use) use).

Repair scheme in progress and (where applicable) end use or user identified; or functionally redundant buildings with new use agreed but not yet implemented.

NOTE Last year's priority category is shown in brackets (otherwise, New Entry is noted).

ABBREVIATIONS

- CA LB
- LPA NP RPG SM
- Conservation Area Listed Building Local Planning Authority National Park

 - Registered Park and Garden Scheduled Monument

UA Unitary Authority WHS World Heritage Site

HERITAGE AT RISK 2022 / NORTH EAST AND YORKSHIRE / HARROGATE

SITE NAME:	Hutton Hall (site	of), Hutton Conyers			
DESIGNATION:	Scheduled Monur		LIST ENTRY NUMBER:	1004074	
CONDITION:	Generally satisfactory but with significant localised problems		TREND:	Stable	
PRINCIPAL VULNERABILITY:	Drainage/dewatering		NEW ENTRY ?:	No	
OWNER TYPE:	Private		CONTACT:	Nicky Brown 01904 601985	
SITE NAME:	Round barrow in	Harland's Plantation, Hutton Cony	vers		
DESIGNATION:	Scheduled Monument		LIST ENTRY NUMBER:	1009785	
CONDITION:	Generally unsatisfactory with major localised problems		TREND:	Declining	
PRINCIPAL VULNERABILITY:	Forestry		NEW ENTRY?:	No	
OWNER TYPE:	Private		CONTACT:	Nicky Brown 01904 601985	
SITE NAME:	Medieval monastic fishponds immediately east of Park House, Markington with Wallerthwaite				
DESIGNATION:	Scheduled Monur	ment, WHS	LIST ENTRY NUMBER:	1018691	
CONDITION:	Generally unsatisfactory with major localised problems		TREND:	Declining	
PRINCIPAL VULNERABILITY:	Vehicle damage/	erosion - extensive	NEW ENTRY ?:	No	
OWNER TYPE:	Private		CONTACT:	Nicky Brown 01904 601985	
SITE NAME:	Howe Hill motte	and bailey castle, North Deighton			
DESIGNATION:	Scheduled Monur	ment	LIST ENTRY NUMBER:	1015541	
CONDITION:	Generally unsatisfactory with major localised problems		TREND:	Declining	
PRINCIPAL VULNERABILITY:	Animal burrowing - Badger - extensive		NEW ENTRY?:	No	
OWNER TYPE:	Private		CONTACT: Nicky Brown 01904 601985 Mid-C19 terraced gardens which provide the setting for a country house, surrounded by parkland which was enlarged in the 1720s and reworked in the 1770s. C20 woodland planting has significantly changed the character of the historic landscape. The parkland buildings and follies have recently been repaired and management of the planting has improved. Some further work is required to the bridge over the decoy pond and to the iron park fencing.		
5 5 3 10	SITE NAME:	Allerton Park, Allerton Mauleverer with Hopperton / Flaxby			
	DESIGNATION:	Registered Park and Garden grade II, 19 LBs			
	CONDITION:	Generally satisfactory but with minor localised problems			
	VULNERABILITY:	Medium			
© Historic England	TREND:	Improving			
	NEW ENTRY?:	No			
	OWNER TYPE:	Mixed, multiple owners			
	LIST ENTRY NUMBER:	1000402	Contact: Chris Mayes 0191 4031646		
	SITE NAME:	Swinton Castle, Swinton with	Gardens and exte	ensive pleasure grounds with grottos,	
		Warthermarske	rustic bridges and	rustic bridges and rockwork laid out between 1796 and c1820 under the direction of Adam Mickle the second an	
	DESIGNATION:	Registered Park and Garden grade II*, 6 LBs	others for Sir William Danby, incorporating lakes and landscaping of c1760. The park probably has C17 or earlie origins. A significant proportion of the tree cover has reached maturity and beyond. Some structures are in poo condition and need maintenance and repair. Some of the water bodies have recently been de-silted.		
	CONDITION:	Generally satisfactory but with significant localised problems			
	VULNERABILITY:	Medium			
and the second	TREND:	Improving			
Historic England	NEW ENTRY?:	No			
	OWNER TYPE:	Private, multiple owners			
	LIST ENTRY NUMBER:	1001074	Contact: Chris M		

PRIORITY CATEGORIES

- Immediate risk of further rapid deterioration or loss of fabric; no А
- Immediate risk of further rapid deterioration or loss of fabric; solution agreed but not yet В
- implemented. C Slow decay; no solution agreed.
- D Slow decay; solution agreed but F not yet implemented.
 E Under repair or in fair to good repair, but no user identified; or under threat of vacancy with no obvious new user (applicable only to buildings capable of beneficial use) use).

Repair scheme in progress and (where applicable) end use or user identified; or functionally redundant buildings with new use agreed but not yet implemented.

NOTE Last year's priority category is shown in brackets (otherwise, New Entry is noted).

- CA Conservation Area LB Listed Building LPA Local Planning Authon NP National Park RPG Registered Park and 0 SM Scheduled Monumen UA Unitary Authority WHS World Heritage Site Conservation Area Listed Building Local Planning Authority National Park Registered Park and Garden Scheduled Monument



© Battlefields Trust

SITE NAME:

SITE NAME:	Battle of Boroughbridge, Boroughbridge / Langthorpe / Milby	Thomas Earl of Lancaster's 1322 revolt against Edward II ended with defeat as his army attempted to retreat north and cross the River Ure. Much of the battlefield lies under
DESIGNATION:	Registered Battlefield, LB grade II, part in CA	modern Boroughbridge and there is further pressure for expansion north of the river.
CONDITION:	Generally satisfactory but with significant localised problems	
VULNERABILITY:	Medium	
TREND:	Stable	
PRIORITY CATEGORY:	D (D)	
OWNER TYPE:	Private	
LIST ENTRY NUMBER:	1000003	Contact: Keith Emerick 01904 601988

Ruins of Whorlton Castle

NORTH YORK MOORS (NP)



© Historic England A



© Historic England A

	SITE MALTE:	Undercroft, Castle Bank, Whorlton, Hambleton	Repairs have been carried out with the support of the Culture Recovery fund. Management of the site needs to
	DESIGNATION:	Scheduled Monument and Listed Buildings - 2 grade I; I grade II*, part in CA	be improved in the hope that this will help to avert further vandalism.
	CONDITION:	Good	
	OCCUPANCY:	N/A	
Archive	PRIORITY CATEGORY:	D (F)	
	OWNER TYPE:	Private	
	LIST ENTRY NUMBER:	1007641 and 1151332; 1294328; 1189310	Contact: Giles Proctor 01904 601981
ha			
	SITE NAME:	Whorlton Castle Gatehouse, Castle Bank, Whorlton, Hambleton	Shell remains of a late CI4 gatehouse, which was altered in the CI6. Repairs have been carried out with the support of the Culture Recovery fund. The management of the site
	SITE NAME: DESIGNATION:	Castle Bank, Whorlton,	the CI6. Repairs have been carried out with the support of
		Castle Bank, Whorlton, Hambleton Scheduled Monument and Listed Buildings - 2 grade I; 1 grade II*,	the CI6. Repairs have been carried out with the support of the Culture Recovery fund. The management of the site needs to be improved in the hope that this will help to
	DESIGNATION:	Castle Bank, Whorlton, Hambleton Scheduled Monument and Listed Buildings - 2 grade I; I grade II*, part in CA	the CI6. Repairs have been carried out with the support of the Culture Recovery fund. The management of the site needs to be improved in the hope that this will help to
Archive	DESIGNATION: CONDITION:	Castle Bank, Whorlton, Hambleton Scheduled Monument and Listed Buildings - 2 grade I; 1 grade II*, part in CA Good	the CI6. Repairs have been carried out with the support of the Culture Recovery fund. The management of the site needs to be improved in the hope that this will help to
Archive	DESIGNATION: CONDITION: OCCUPANCY:	Castle Bank, Whorlton, Hambleton Scheduled Monument and Listed Buildings - 2 grade I; I grade II*, part in CA Good N/A	the CI6. Repairs have been carried out with the support of the Culture Recovery fund. The management of the site needs to be improved in the hope that this will help to



and a	SITE NAME:	Arden Mill, Nr. Main Lane, Hawnby, Ryedale	Early C18 water-powered corn mill, containing original - mainly timber - machinery, with some C19 cast iron
	DESIGNATION:	Listed Building grade II*	replacements. Damaged in floods in 2007; holding repairs undertaken, timber machinery now in need of stabilisation.
E.	CONDITION:	CONDITION: Poor	
NICO	OCCUPANCY: Vacant/not in use		
	PRIORITY CATEGORY:	C (C)	
	OWNER TYPE:	Private	
	LIST ENTRY NUMBER:	1391800	Contact: Richard Butterfield 01904 601995

© Historic England

PRIORITY	CATEGORIES

- Immediate risk of further rapid deterioration or loss of fabric; no А
- Immediate risk of further rapid deterioration or loss of fabric; solution agreed but not yet В implemented.
- C Slow decay; no solution agreed.

D

Е

Slow decay; solution agreed but F not yet implemented. Under repair or in fair to good repair, but no user identified; or under threat of vacancy with no obvious new user (applicable only to buildings capable of beneficial use) use).

Repair scheme in progress and (where applicable) end use or user identified; or functionally redundant buildings with new use agreed but not yet implemented.

NOTE Last year's priority category is shown in brackets (otherwise, New Entry is noted).

CI4 castle. Parts of two vaulted chambers remain.

- CA
- LB LPA NP RPG
- Conservation Area Listed Building Local Planning Authority National Park
- Registered Park and Garden Scheduled Monument
- SM
- UA Unitary Authority WHS World Heritage Site

The second second

© Hi

	SITE NAME:	Rosedale East Mines: South 'Stone' kilns and North 'Iron' kilns, Rosedale East Side, Ryedale	South 'Stone' kilns; massive rectangular stone structure 90 metres long. Part of the C19 iron mining complex at Rosedale East. Recent major collapse in several places. North 'Iron' kilns; also a rectangular stone structure 90
	DESIGNATION:	Scheduled Monument	metres long, partly constructed with wrought iron plates which were removed following abandonment. Recent
	CONDITION:	Fair	collapse. Now under repair as part of a project to preserve and promote the story of ironstone mining and associated
	OCCUPANCY:	N/A	railways. Called This Exploited Land, it is an initiative of the North York Moors National Park and supported by the
and the second	PRIORITY CATEGORY:	F (F)	North Fork Moors National Park and supported by the National Lottery Heritage Fund.
Historic England	OWNER TYPE:	Private	
	LIST ENTRY NUMBER:	1018981	Contact: Richard Butterfield 01904 601995

SITE NAME:	Round barrow 550m east of Cam House, Bilsdal	e Midcable, Hambletc	on
DESIGNATION:	Scheduled Monument	LIST ENTRY NUMBER:	1012488
CONDITION:	Generally unsatisfactory with major localised problems	TREND:	Declining
PRINCIPAL VULNERABILITY:	Other	NEW ENTRY ?:	No
OWNER TYPE:	Private	CONTACT:	Richard Butterfield 01904 601995
SITE NAME:	Pit alignment forming part of the Cleave Dyke sy Hambleton	stem 1000m north w	rest of Dialstone Farm, Boltby,
DESIGNATION:	Scheduled Monument	LIST ENTRY NUMBER:	1010345
CONDITION:	Extensive significant problems	TREND:	Declining
PRINCIPAL VULNERABILITY:	Arable ploughing	NEW ENTRY?:	No
OWNER TYPE:	Private	CONTACT:	Richard Butterfield 01904 601995
SITE NAME:	Pit alignment, part of the Cleave Dyke prehistori High Paradise, Boltby, Hambleton	c boundary system ar	nd round barrow 450m south east o
DESIGNATION:	Scheduled Monument	LIST ENTRY NUMBER:	1015576
CONDITION:	Extensive significant problems	TREND:	Declining
PRINCIPAL VULNERABILITY:	Arable ploughing	NEW ENTRY ?:	No
OWNER TYPE:	Private	CONTACT:	Richard Butterfield 01904 601995
SITE NAME:	Round barrow 650m east of South Woods, Bolt	by, Hambleton	
DESIGNATION:	Scheduled Monument	LIST ENTRY NUMBER:	1010343
CONDITION:	Extensive significant problems	TREND:	Declining
PRINCIPAL VULNERABILITY:	Arable ploughing	NEW ENTRY?:	No
OWNER TYPE:	Private	CONTACT:	Richard Butterfield 01904 601995
SITE NAME:	Great Ayton Moor cairn cemetery and earthwor	ks, Great Ayton, Har	nbleton
DESIGNATION:	Scheduled Monument	LIST ENTRY NUMBER:	1004102
CONDITION:	Generally satisfactory but with significant localised problems	TREND:	Unknown
PRINCIPAL VULNERABILITY:	Visitor erosion - moderate	NEW ENTRY?:	No
OWNER TYPE:	Private	CONTACT:	Richard Butterfield 01904 601995

PRIORITY CATEGORIES

Immediate risk of further rapid deterioration or loss of fabric; no А

- Immediate risk of further rapid deterioration or loss of fabric; solution agreed but not yet В implemented.
- C Slow decay; no solution agreed.

use).

D Slow decay; solution agreed but F not yet implemented.
 E Under repair or in fair to good repair, but no user identified; or under threat of vacancy with no obvious new user (applicable only to buildings capable of beneficial use)

Repair scheme in progress and (where applicable) end use or user identified; or functionally redundant buildings with new use agreed but not yet implemented.

NOTE Last year's priority category is shown in brackets (otherwise, New Entry is noted).

- CA Conservation Area LB Listed Building LPA Local Planning Authon NP National Park RPG Registered Park and 0 SM Scheduled Monumen UA Unitary Authority WHS World Heritage Site Conservation Area Listed Building Local Planning Authority National Park Registered Park and Garden Scheduled Monument

SITE NAME:	Section of the Cleave Dyke system known as Hesk Byland and Scawton / Boltby, Hambleton	eth Dike and Silver	r Hill round barrow, Hawnby / Old
DESIGNATION:	Scheduled Monument	LIST ENTRY NUMBER:	1015575
CONDITION:	Generally satisfactory but with significant localised problems	TREND:	Declining
PRINCIPAL VULNERABILITY:	Arable clipping	NEW ENTRY?:	No
OWNER TYPE:	Private	CONTACT:	Richard Butterfield 01904 601995
SITE NAME:	Round barrow 480m east of Yorkshire Gliding Clu	b, Kilburn High and	d Low, Hambleton
DESIGNATION:	Scheduled Monument	LIST ENTRY NUMBER:	1014564
CONDITION:	Generally satisfactory but with significant localised problems	TREND:	Unknown
PRINCIPAL VULNERABILITY:	Arable ploughing	NEW ENTRY?:	No
OWNER TYPE:	Private	CONTACT:	Richard Butterfield 01904 601995
SITE NAME:	Two round barrows on Low Common, Appleton-I	e-Moors, Ryedale	
DESIGNATION:	Scheduled Monument	LIST ENTRY NUMBER:	1003660
CONDITION:	Generally unsatisfactory with major localised problems	TREND:	Declining
PRINCIPAL VULNERABILITY:	Arable clipping	NEW ENTRY?:	No
OWNER TYPE:	Private	CONTACT:	Richard Butterfield 01904 601995
SITE NAME:	Byland Moor round cairns, Byland with Wass, Ryeo	lale	
DESIGNATION:	Scheduled Monument	LIST ENTRY NUMBER:	1003144
CONDITION:	Extensive significant problems	TREND:	Declining
PRINCIPAL VULNERABILITY:	Arable ploughing	NEW ENTRY?:	No
OWNER TYPE:	Private	CONTACT:	Richard Butterfield 01904 601995
SITE NAME:	Blackpark medieval farmstead 140m south of Black	park Lodge, Cropt	on, Ryedale
DESIGNATION:	Scheduled Monument	LIST ENTRY NUMBER:	1018595
CONDITION:	Generally satisfactory but with significant localised problems	TREND:	Declining
PRINCIPAL VULNERABILITY:	Bracken	NEW ENTRY?:	No
OWNER TYPE:	Private, multiple owners	CONTACT:	Richard Butterfield 01904 601995
SITE NAME:	Horn Ridge cross dyke, cairnfield, round cairn and	prehistoric hut cire	cles, Farndale West, Ryedale
DESIGNATION:	Scheduled Monument	LIST ENTRY NUMBER:	1019969
CONDITION:	Generally satisfactory but with significant localised problems	TREND:	Declining
PRINCIPAL VULNERABILITY:	Bracken	NEW ENTRY?:	No
OWNER TYPE:	Private	CONTACT:	Richard Butterfield 01904 601995
SITE NAME:	Round barrow 150m north east of Silver Hill Farm,	, Hawnby, Ryedale	
DESIGNATION:	Scheduled Monument	LIST ENTRY NUMBER:	1016052
CONDITION:	Generally unsatisfactory with major localised problems	TREND:	Declining
PRINCIPAL VULNERABILITY:	Arable clipping	NEW ENTRY?:	No
OWNER TYPE:	Private	CONTACT:	Richard Butterfield 01904 601995

PRIORITY CATEGORIES

Immediate risk of further rapid deterioration or loss of fabric; no А

- Immediate risk of further rapid deterioration or loss of fabric; solution agreed but not yet В
- implemented. C Slow decay; no solution agreed.

 D Slow decay; solution agreed but F not yet implemented.
 E Under repair or in fair to good repair, but no user identified; or under threat of vacancy with no obvious new user (applicable only to buildings capable of beneficial use) use).

Repair scheme in progress and (where applicable) end use or user identified; or functionally redundant buildings with new use agreed but not yet implemented.

NOTE Last year's priority category is shown in brackets (otherwise, New Entry is noted).

- CA Conservation Area LB Listed Building LPA Local Planning Authon NP National Park RPG Registered Park and 0 SM Scheduled Monumen UA Unitary Authority WHS World Heritage Site
 - Conservation Area Listed Building Local Planning Authority National Park Registered Park and Garden Scheduled Monument

SITE NAME:	Round barrow 500m east of Silver Hill Farm, Hawr	nby, Ryedale	
DESIGNATION:	Scheduled Monument	LIST ENTRY NUMBER:	1016066
CONDITION:	Generally unsatisfactory with major localised problems	TREND:	Declining
PRINCIPAL VULNERABILITY:	Arable clipping	NEW ENTRY?:	No
OWNER TYPE:	Private	CONTACT:	Richard Butterfield 01904 601995
SITE NAME:	Two round barrows east of Wild Middle Gill, Haw	nby, Ryedale	
DESIGNATION:	Scheduled Monument	LIST ENTRY NUMBER:	1008514
CONDITION:	Generally satisfactory but with significant localised problems	TREND:	Declining
PRINCIPAL VULNERABILITY:	Bracken	NEW ENTRY?:	No
OWNER TYPE:	Private	CONTACT:	Richard Butterfield 01904 601995
SITE NAME:	Cross dyke on Saltergate Brow, 750m south east o	of Barr Farm, Lockt	on, Ryedale
DESIGNATION:	Scheduled Monument	LIST ENTRY NUMBER:	1021166
CONDITION:	Generally satisfactory but with significant localised problems	TREND:	Declining
PRINCIPAL VULNERABILITY:	Stock erosion - moderate	NEW ENTRY?:	No
OWNER TYPE:	Private	CONTACT:	Richard Butterfield 01904 601995
SITE NAME:	Cross dyke centred 480m south of Fox and Rabbit	Farm, Lockton / T	hornton-le-Dale, Ryedale
DESIGNATION:	Scheduled Monument	LIST ENTRY NUMBER:	1021170
CONDITION:	Generally unsatisfactory with major localised problems	TREND:	Declining
PRINCIPAL VULNERABILITY:	Bracken	NEW ENTRY?:	No
OWNER TYPE:	Mixed, multiple owners	CONTACT:	Richard Butterfield 01904 601995
SITE NAME:	Medieval lordly residence immediately west of Chu	ırch Farm, Old Byla	and and Scawton, Ryedale
DESIGNATION:	Scheduled Monument	LIST ENTRY NUMBER:	1020313
CONDITION:	Generally satisfactory but with significant localised problems	TREND:	Declining
PRINCIPAL VULNERABILITY:	Other	NEW ENTRY?:	No
OWNER TYPE:	Private	CONTACT:	Richard Butterfield 01904 601995
SITE NAME:	Four round barrows 875m north west of High Blar	nsby, Pickering, Rye	edale
DESIGNATION:	Scheduled Monument	LIST ENTRY NUMBER:	1020818
CONDITION:	Generally satisfactory but with significant localised problems	TREND:	Declining
PRINCIPAL VULNERABILITY:	Arable clipping	NEW ENTRY?:	No
OWNER TYPE:	Crown	CONTACT:	Richard Butterfield 01904 601995
SITE NAME:	Linear boundary earthwork 370m east of Oscar Pa	ırk Farm, Rievaulx,	Ryedale
DESIGNATION:	Scheduled Monument	LIST ENTRY NUMBER:	1019340
CONDITION:	Generally satisfactory but with significant localised problems	TREND:	Declining
PRINCIPAL VULNERABILITY:	Plant growth	NEW ENTRY?:	No
OWNER TYPE:	Private	CONTACT:	Richard Butterfield 01904 601995

PRIORITY CATEGORIES

Immediate risk of further rapid deterioration or loss of fabric; no А

- Immediate risk of further rapid deterioration or loss of fabric; solution agreed but not yet В
- implemented. C Slow decay; no solution agreed.

 D Slow decay; solution agreed but F not yet implemented.
 E Under repair or in fair to good repair, but no user identified; or under threat of vacancy with no obvious new user (applicable only to buildings capable of beneficial use) use).

Repair scheme in progress and (where applicable) end use or user identified; or functionally redundant buildings with new use agreed but not yet implemented.

NOTE Last year's priority category is shown in brackets (otherwise, New Entry is noted).

- CA Conservation Area LB Listed Building LPA Local Planning Authon NP National Park RPG Registered Park and 0 SM Scheduled Monumen UA Unitary Authority WHS World Heritage Site
 - Conservation Area Listed Building Local Planning Authority National Park Registered Park and Garden Scheduled Monument

	Pry Rigg round barrows, Sproxton, Ryedale		
DESIGNATION:	Scheduled Monument	LIST ENTRY NUMBER:	1004086
CONDITION:	Extensive significant problems	TREND:	Declining
PRINCIPAL VULNERABILITY:	Arable ploughing	NEW ENTRY?:	No
OWNER TYPE:	Private	CONTACT:	Richard Butterfield 01904 601995
SITE NAME:	Medieval dyke known as War Dike, Scarborough		
DESIGNATION:	Scheduled Monument	LIST ENTRY NUMBER:	1020118
CONDITION:	Generally unsatisfactory with major localised problems	TREND:	Declining
PRINCIPAL VULNERABILITY:	Bracken	NEW ENTRY?:	No
OWNER TYPE:	Private	CONTACT:	Richard Butterfield 01904 601995
SITE NAME:	Regular aggregate field system on Troutsdale Moor Troutsdale, Scarborough	r, 470m north west	of Rock House Farm, Broxa-cum-
DESIGNATION:	Scheduled Monument	LIST ENTRY NUMBER:	1020839
CONDITION:	Generally unsatisfactory with major localised problems	TREND:	Declining
PRINCIPAL VULNERABILITY:	Scrub/tree growth	NEW ENTRY ?:	No
OWNER TYPE:	Private	CONTACT:	Richard Butterfield 01904 601995
SITE NAME:	One of four round barrows known as Robin Hood north east of Black Beck Swang, Danby, Scarborou		nt enclosed Bronze Age urnfield, 530r
DESIGNATION:	Scheduled Monument	LIST ENTRY NUMBER:	1020349
CONDITION:	Generally unsatisfactory with major localised problems	TREND:	Declining
PRINCIPAL VULNERABILITY:	Bracken	NEW ENTRY?:	No
OWNER TYPE:	Private	CONTACT:	Richard Butterfield 01904 601995
	Round cairn on Skivick Crag, 380m south west of N	Wheeldale Lodge, E	gton, Scarborough
DITE INAME:			1021250
	Scheduled Monument	LIST ENTRY NUMBER:	1021258
DESIGNATION:	Scheduled Monument Generally unsatisfactory with major localised problems	LIST ENTRY NUMBER:	Declining
designation: Condition:	Generally unsatisfactory with major localised		
DESIGNATION: CONDITION: PRINCIPAL VULNERABILITY:	Generally unsatisfactory with major localised problems	TREND:	Declining
DESIGNATION: CONDITION: PRINCIPAL VULNERABILITY: OWNER TYPE:	Generally unsatisfactory with major localised problems Bracken	TREND: NEW ENTRY?: CONTACT:	Declining No
DESIGNATION: CONDITION: PRINCIPAL VULNERABILITY: OWNER TYPE: SITE NAME:	Generally unsatisfactory with major localised problems Bracken Other	TREND: NEW ENTRY?: CONTACT:	Declining No
DESIGNATION: CONDITION: PRINCIPAL VULNERABILITY: OWNER TYPE: SITE NAME: DESIGNATION:	Generally unsatisfactory with major localised problems Bracken Other Fyling medieval deer park wall section, Fylingdales,	TREND: NEW ENTRY?: CONTACT: Scarborough	Declining No Richard Butterfield 01904 601995
DESIGNATION: CONDITION: PRINCIPAL VULNERABILITY: OWNER TYPE: SITE NAME: DESIGNATION: CONDITION:	Generally unsatisfactory with major localised problems Bracken Other Fyling medieval deer park wall section, Fylingdales, Scheduled Monument Generally satisfactory but with significant localised	TREND: NEW ENTRY?: CONTACT: Scarborough LIST ENTRY NUMBER:	Declining No Richard Butterfield 01904 601995 1015542
DESIGNATION: CONDITION: PRINCIPAL VULNERABILITY: OWNER TYPE: SITE NAME: DESIGNATION: CONDITION: PRINCIPAL VULNERABILITY:	Generally unsatisfactory with major localised problems Bracken Other Fyling medieval deer park wall section, Fylingdales, Scheduled Monument Generally satisfactory but with significant localised problems	TREND: NEW ENTRY?: CONTACT: Scarborough LIST ENTRY NUMBER: TREND:	Declining No Richard Butterfield 01904 601995 1015542 Improving
SITE NAME: DESIGNATION: CONDITION: PRINCIPAL VULNERABILITY: OWNER TYPE: SITE NAME: CONDITION: PRINCIPAL VULNERABILITY: OWNER TYPE: SITE NAME: SITE NAME:	Generally unsatisfactory with major localised problems Bracken Other Fyling medieval deer park wall section, Fylingdales, Scheduled Monument Generally satisfactory but with significant localised problems Collapse	TREND: NEW ENTRY?: CONTACT: SCarborough LIST ENTRY NUMBER: TREND: NEW ENTRY?: CONTACT:	Declining No Richard Butterfield 01904 601995 1015542 Improving No Richard Butterfield 01904 601995
DESIGNATION: CONDITION: PRINCIPAL VULNERABILITY: OWNER TYPE: SITE NAME: DESIGNATION: CONDITION: PRINCIPAL VULNERABILITY: OWNER TYPE:	Generally unsatisfactory with major localised problems Bracken Other Fyling medieval deer park wall section, Fylingdales, Scheduled Monument Generally satisfactory but with significant localised problems Collapse Private Round barrow in Springwood Heights Plantation, 2	TREND: NEW ENTRY?: CONTACT: SCarborough LIST ENTRY NUMBER: TREND: NEW ENTRY?: CONTACT:	Declining No Richard Butterfield 01904 601995 1015542 Improving No Richard Butterfield 01904 601995
DESIGNATION: CONDITION: PRINCIPAL VULNERABILITY: OWNER TYPE: SITE NAME: CONDITION: PRINCIPAL VULNERABILITY: OWNER TYPE: SITE NAME:	Generally unsatisfactory with major localised problems Bracken Other Fyling medieval deer park wall section, Fylingdales, Scheduled Monument Generally satisfactory but with significant localised problems Collapse Private Round barrow in Springwood Heights Plantation, 2 Scarborough	TREND: NEW ENTRY?: CONTACT: Scarborough LIST ENTRY NUMBER: TREND: NEW ENTRY?: CONTACT: 20m north west of	Declining No Richard Butterfield 01904 601995 1015542 Improving No Richard Butterfield 01904 601995 Springwood Cottage, Hackness,
DESIGNATION: CONDITION: PRINCIPAL VULNERABILITY: OWNER TYPE: SITE NAME: CONDITION: PRINCIPAL VULNERABILITY: OWNER TYPE: SITE NAME: SITE NAME: DESIGNATION:	Generally unsatisfactory with major localised problems Bracken Other Fyling medieval deer park wall section, Fylingdales, Scheduled Monument Generally satisfactory but with significant localised problems Collapse Private Round barrow in Springwood Heights Plantation, 2 Scarborough Scheduled Monument Generally satisfactory but with significant localised	TREND: NEW ENTRY?: CONTACT: CONTACT: CONTACT: TREND: NEW ENTRY?: CONTACT: CONTACT: CONTACT:	Declining No Richard Butterfield 01904 601995 1015542 Improving No Richard Butterfield 01904 601995 Springwood Cottage, Hackness, 1019620

PRIORITY CATEGORIES

Immediate risk of further rapid deterioration or loss of fabric; no А

Immediate risk of further rapid deterioration or loss of fabric; solution agreed but not yet В

implemented. C Slow decay; no solution agreed.

 D Slow decay; solution agreed but F not yet implemented.
 E Under repair or in fair to good repair, but no user identified; or under threat of vacancy with no obvious new user (applicable only to buildings capable of beneficial use) use).

Repair scheme in progress and (where applicable) end use or user identified; or functionally redundant buildings with new use agreed but not yet implemented.

NOTE Last year's priority category is shown in brackets (otherwise, New Entry is noted).

- CA Conservation Area LB Listed Building LPA Local Planning Authon NP National Park RPG Registered Park and 0 SM Scheduled Monumen UA Unitary Authority WHS World Heritage Site Conservation Area Listed Building Local Planning Authority National Park Registered Park and Garden Scheduled Monument

SITE NAME:	Moated site at Low Laithes Farm, Whitby Laithes,	Hawsker-cum-Stain	sacre, Scarborough
DESIGNATION:	Scheduled Monument	LIST ENTRY NUMBER:	1020402
CONDITION:	Generally satisfactory but with minor localised problems	TREND:	Unknown
PRINCIPAL VULNERABILITY:	Dewatering	NEW ENTRY?:	No
OWNER TYPE:	Private	CONTACT:	Richard Butterfield 01904 601995
SITE NAME:	Saltwick Nab alum quarries, Hawsker-cum-Stainsac	cre, Scarborough	
DESIGNATION:	Scheduled Monument	LIST ENTRY NUMBER:	1017779
CONDITION:	Generally satisfactory but with significant localised problems	TREND:	Declining
PRINCIPAL VULNERABILITY:	Coastal erosion	NEW ENTRY?:	No
OWNER TYPE:	Charity (heritage)	CONTACT:	Richard Butterfield 01904 601995
SITE NAME:	Round barrow immediately south of California Bel	t, 190m east of Fox	Head, Hutton Buscel, Scarborough
DESIGNATION:	Scheduled Monument	LIST ENTRY NUMBER:	1017158
CONDITION:	Generally satisfactory but with significant localised problems	TREND:	Declining
PRINCIPAL VULNERABILITY:	Arable ploughing	NEW ENTRY?:	Yes
OWNER TYPE:	Private	CONTACT:	Richard Butterfield 01904 601995
SITE NAME:	Round barrow on Brockrigg, 400m east of Brockri	gg Farm, Lythe, Sca	rborough
DESIGNATION:	Scheduled Monument	LIST ENTRY NUMBER:	1016539
CONDITION:	Extensive significant problems	TREND:	Unknown
PRINCIPAL VULNERABILITY:	Arable ploughing	NEW ENTRY?:	No
OWNER TYPE:	Private	CONTACT:	Richard Butterfield 01904 601995
SITE NAME:	Round barrow 920m south west of Silpho Brow Fa	arm, Silpho, Scarbo	rough
DESIGNATION:	Scheduled Monument	LIST ENTRY NUMBER:	1019626
CONDITION:	Generally satisfactory but with significant localised problems	TREND:	Unknown
PRINCIPAL VULNERABILITY:	Arable ploughing	NEW ENTRY?:	Yes
OWNER TYPE:	Private	CONTACT:	Richard Butterfield 01904 601995
SITE NAME:	Prehistoric linear boundary and associated features south east of Moorsome Farm, Snainton / Brompto	s including a mediev on, Scarborough	al monastic grange, north, east and
DESIGNATION:	Scheduled Monument	LIST ENTRY NUMBER:	1020836
CONDITION:	Generally satisfactory but with significant localised problems	TREND:	Declining
PRINCIPAL VULNERABILITY:	Animal burrowing - Other - extensive	NEW ENTRY?:	No
OWNER TYPE:	Private	CONTACT:	Richard Butterfield 01904 601995
SITE NAME:	The Thieves' Dikes: prehistoric linear boundaries a Scarborough	ind associated featu	res, Suffield-cum-Everley / Silpho,
DESIGNATION:	Scheduled Monument	LIST ENTRY NUMBER:	1019627
CONDITION:	Generally unsatisfactory with major localised problems	TREND:	Improving
PRINCIPAL VULNERABILITY:	Arable clipping	NEW ENTRY?:	No
OWNER TYPE:	Mixed, multiple owners	CONTACT:	Richard Butterfield 01904 601995

PRIORITY CATEGORIES

Immediate risk of further rapid deterioration or loss of fabric; no А

- Immediate risk of further rapid deterioration or loss of fabric; solution agreed but not yet В
- implemented. C Slow decay; no solution agreed.

 D Slow decay; solution agreed but F not yet implemented.
 E Under repair or in fair to good repair, but no user identified; or under threat of vacancy with no obvious new user (applicable only to buildings capable of beneficial use) use).

Repair scheme in progress and (where applicable) end use or user identified; or functionally redundant buildings with new use agreed but not yet implemented.

NOTE Last year's priority category is shown in brackets (otherwise, New Entry is noted).

- CA Conservation Area LB Listed Building LPA Local Planning Authon NP National Park RPG Registered Park and 0 SM Scheduled Monumen UA Unitary Authority WHS World Heritage Site Conservation Area Listed Building Local Planning Authority National Park Registered Park and Garden Scheduled Monument

HERITAGE AT RISK 2022 / NORTH EAST AND YORKSHIRE / NORTH YORK MOORS (NP) / RICHMONDSHIRE

SITE NAME:	Northern of two round barrows known as Row H Scarborough	Howes, 640m south	east of East Moor Farm, Wykeham,
DESIGNATION:	Scheduled Monument	LIST ENTRY NUMBER:	1019369
CONDITION:	Generally unsatisfactory with major localised problems	TREND:	Declining
PRINCIPAL VULNERABILITY:	Arable clipping	NEW ENTRY?:	No
OWNER TYPE:	Private	CONTACT:	Richard Butterfield 01904 601995
SITE NAME:	Southern of two round barrows known as Row H Scarborough	Howes, 680m south e	east of East Moor Farm, Wykeham,
SITE NAME: DESIGNATION:		Howes, 680m south e	east of East Moor Farm, Wykeham, 1019370
	Scarborough		· • •
DESIGNATION:	Scarborough Scheduled Monument Generally unsatisfactory with major localised	LIST ENTRY NUMBER:	1019370
DESIGNATION: CONDITION:	Scarborough Scheduled Monument Generally unsatisfactory with major localised problems	LIST ENTRY NUMBER: TREND:	1019370 Declining

RICHMONDSHIRE

	SITE NAME:	Grotto and Icehouse	A late C18 Grotto and Icehouse, constructed of cyclopean
	DESIGNATION:	Listed Building grade II*, RPG grade II	dry-stone masonry forming three roundish arches. It stands at the head of the lake in Forcett Park. The stonework is eroding and stones are becoming loose. The estate has
	CONDITION:	Poor	recently changed hands.
	OCCUPANCY:	N/A	
	PRIORITY CATEGORY:	C (C)	
	OWNER TYPE:	Private	
	LIST ENTRY NUMBER:	1157748	Contact: Giles Proctor 01904 601981

© Historic England



SITE NAME:	The Old Gatehouse (occupied part), Jervaulx Park, East Witton	The house, known as the Old Gatehouse, was probably constructed from re-used medieval masonry in the C19, on medieval foundations. Part of the building is occupied and
DESIGNATION:	Listed Building grade I, SM	being repaired but the western end is ruinous and in need of repair. This entry relates to the occupied part of the
CONDITION:	Very bad	Gatehouse.
OCCUPANCY:	Part occupied/part in use	
PRIORITY CATEGORY:	C (C)	
OWNER TYPE:	Private	
LIST ENTRY NUMBER:	1318555	Contact: Nicky Brown 01904 601985

© Historic England Archive



© Historic England Archive

	SITE NAME:	The Old Gatehouse (unoccupied part), Jervaulx Park, East Witton	The house, known as the Old Gatehouse, was probably constructed from re-used medieval masonry in the C19, on medieval foundations and it is occupied and in fair repair.
	DESIGNATION:	Scheduled Monument and Listed Buildings - I grade I; I grade II, LB grade I	The western end of the house is built into in situ medieval fabric, which is ruinous and in need of repair. This entry relates to the non-occupied ruins of the Gatehouse.
	CONDITION:	Very bad	
	OCCUPANCY:	Part occupied/part in use	
	PRIORITY CATEGORY:	C (C)	
	OWNER TYPE:	Private	
	LIST ENTRY NUMBER:	1020493 and 1130961; 1130962	Contact: Nicky Brown 01904 601985

PRIORITY CATEGORIES

- Immediate risk of further rapid deterioration or loss of fabric; no А
- Immediate risk of further rapid deterioration or loss of fabric; solution agreed but not yet В implemented.
- C Slow decay; no solution agreed.

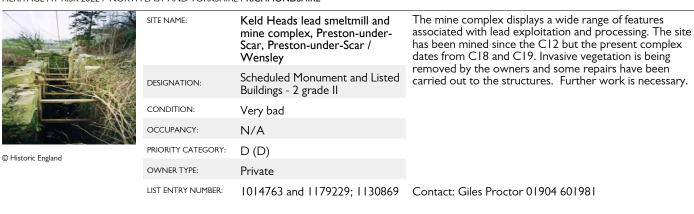
 D Slow decay: solution agreed but F not yet implemented.
 E Under repair or in fair to good repair, but no user identified; or under threat of vacancy with no obvious new user (applicable only to buildings capable of beneficial use) use).

Repair scheme in progress and (where applicable) end use or user identified; or functionally redundant buildings with new use agreed but not yet implemented.

NOTE Last year's priority category is shown in brackets (otherwise, New Entry is noted).

- CA LB LPA NP RPG SM
- Conservation Area Listed Building Local Planning Authority National Park Registered Park and Garden Scheduled Monument
- UA Unitary Authority WHS World Heritage Site

HERITAGE AT RISK 2022 / NORTH EAST AND YORKSHIRE / RICHMONDSHIRE



Ravensworth Castle and park wall, The Green, Ravensworth



Scheduled Monument and Listed DESIGNATION: Building grade I, part in CA CONDITION: Poor OCCUPANCY: N/A PRIORITY CATEGORY: A (A) OWNER TYPE: Private LIST ENTRY NUMBER: 1013087 and 1166522

SITE NAME:

Late CI4, small roofless keep/gate tower and ruins of ancillary buildings, together with impressive water defences later adapted to form water gardens. Much repointing and consolidation is needed to all parts of the building. Significant parts of the standing remains, including the gate tower, are now at risk. A detailed record of the standing fabric has been completed.

Contact: Nicky Brown 01904 601985

© Historic England Archive



	SITE NAME:	Old Grandstand, Richmond	A rare example of a C18 racecourse grandstand. The
	DESIGNATION:	Listed Building grade II*, CA	racecourse was closed in the late CI9 and the Grandstand became derelict. It was partially demolished c1960. Ruins
	CONDITION:	Poor	cleared and stonework sorted c1995. The Racecourse is now a conservation area. Options for the conservation of
	OCCUPANCY:	N/A	the structures are being explored.
	PRIORITY CATEGORY:	C (C)	
	OWNER TYPE:	Commercial company	
	LIST ENTRY NUMBER:	1131277	Contact: Giles Proctor 01904 601981

	SITE NAME:	St Martins Priory Ruins, A6136, St. Martin's	The ruins of a small medieval monastic house, of C12 (possibly earlier) and C15. Part of a church, small gate
	DESIGNATION:	Scheduled Monument and Listed Building grade I, CA	tower and the ruined walls of other buildings also remain. Extensive consolidation and repointing work is required.
	CONDITION:	Poor	
	OCCUPANCY:	N/A	
	PRIORITY CATEGORY:	A (A)	
	OWNER TYPE:	Private	
© Historic England	LIST ENTRY NUMBER:	1012995 and 1131548	Contact: Nicky Brown 01904 601985

SITE NAME:	Section of Scots Dyke linear boundary 150m ENE of Olliver, Aske		
DESIGNATION:	Scheduled Monument	LIST ENTRY NUMBER:	1013780
CONDITION:	Generally unsatisfactory with major localised problems	TREND:	Declining
PRINCIPAL VULNERABILITY:	Arable clipping	NEW ENTRY ?:	No
OWNER TYPE:	Private	CONTACT:	Nicky Brown 01904 601985

PRIORITY CATEGORIES

Immediate risk of further rapid deterioration or loss of fabric; no

D

Е

- solution agreed. Immediate risk of further rapid В deterioration or loss of fabric; solution agreed but not yet implemented.
- C Slow decay; no solution agreed.

Slow decay; solution agreed but F not yet implemented.

Under repair or in fair to good repair, but no user identified; or under threat of vacancy with no obvious new user (applicable only to buildings capable of beneficial use)

Repair scheme in progress and (where applicable) end use or user identified; or functionally redundant buildings with new use agreed but not yet implemented.

NOTE Last year's priority category is shown in brackets (otherwise, New Entry is noted).

ABBREVIATIONS

WHS

- Conservation Area Listed Building CA LB
- I PA
- Local Planning Authority National Park NP
- RPG
- Registered Park and Garden Scheduled Monument SM
- ÍΙΑ
 - Unitary Authority World Heritage Site

HERITAGE AT RISK 2022 / NORTH EAST AND YORKSHIRE / RICHMONDSHIRE

SITE NAME:	St Giles medieval hospital, post-medieval farmsteac Giles Farm, Brough with St. Giles	and Iron Age occu	upation site immediately north of St
DESIGNATION:	Scheduled Monument	LIST ENTRY NUMBER:	1021210
CONDITION:	Generally satisfactory but with significant localised problems	TREND:	Declining
PRINCIPAL VULNERABILITY:	Natural erosion - extensive	NEW ENTRY?:	No
OWNER TYPE:	Private	CONTACT:	Richard Butterfield 01904 601995
SITE NAME:	Cataractonium Roman forts and town, Brough with	h St. Giles / Catteri	ick / Brompton-on-Swale
DESIGNATION:	Scheduled Monument, LB grade II	LIST ENTRY NUMBER:	1021181
CONDITION:	Generally satisfactory but with significant localised problems	TREND:	Declining
PRINCIPAL VULNERABILITY:	Vehicle damage/erosion - extensive	NEW ENTRY?:	No
OWNER TYPE:	Private	CONTACT:	Richard Butterfield 01904 601995
ITE NAME:	Medieval settlement of Dalton upon Tees and asso	ciated field system,	Dalton-on-Tees
DESIGNATION:	Scheduled Monument	LIST ENTRY NUMBER:	1019724
CONDITION:	Generally satisfactory but with significant localised problems	TREND:	Stable
PRINCIPAL VULNERABILITY:	Permitted development	NEW ENTRY?:	No
OWNER TYPE:	Private	CONTACT:	Richard Butterfield 01904 601995
DITE NAME:	Two moated sites, the site of a dovecote and furth of The Old Hall, East Layton	er associated featu	res 120m north west and 180m nort
DESIGNATION:	Scheduled Monument, part in CA	LIST ENTRY NUMBER:	1021039
CONDITION:	Generally satisfactory but with significant localised problems	TREND:	Stable
PRINCIPAL VULNERABILITY:	Drainage/dewatering	NEW ENTRY?:	No
OWNER TYPE:	Private	CONTACT:	Nicky Brown 01904 601985
SITE NAME:	Medieval village of Hunton and field system, Hunto	n	
DESIGNATION:	Scheduled Monument	LIST ENTRY NUMBER:	1018380
CONDITION:	Generally satisfactory but with significant localised problems	TREND:	Declining
PRINCIPAL VULNERABILITY:	Permitted development	NEW ENTRY?:	No
OWNER TYPE:	Private	CONTACT:	Richard Butterfield 01904 601995
SITE NAME:	Section of Scots Dyke linear boundary east of Lang	dale Rush, Melsont	ру
DESIGNATION:	Scheduled Monument	LIST ENTRY NUMBER:	1014240
CONDITION:	Generally satisfactory but with significant localised problems	TREND:	Stable
PRINCIPAL VULNERABILITY:	Scrub/tree growth	NEW ENTRY?:	No
OWNER TYPE:	Private	CONTACT:	Richard Butterfield 01904 601995
SITE NAME:	William's Hill, Middleham		
DESIGNATION:	Scheduled Monument, part in CA	LIST ENTRY NUMBER:	1004907
CONDITION:	Generally satisfactory but with significant localised problems	TREND:	Declining
PRINCIPAL VULNERABILITY:	Stock erosion - extensive	NEW ENTRY?:	No
OWNER TYPE:	Private	CONTACT:	Richard Butterfield 01904 601995

PRIORITY CATEGORIES

Immediate risk of further rapid deterioration or loss of fabric; no А

- B Immediate risk of further rapid deterioration or loss of fabric; solution agreed.
 C Slow decay; no solution agreed.

 D Slow decay; solution agreed but F not yet implemented.
 E Under repair or in fair to good repair, but no user identified; or under threat of vacancy with no obvious new user (applicable only to buildings capable of beneficial use) use).

Repair scheme in progress and (where applicable) end use or user identified; or functionally redundant buildings with new use agreed but not yet implemented.

NOTE Last year's priority category is shown in brackets (otherwise, New Entry is noted).

- CA Conservation Area LB Listed Building LPA Local Planning Authon NP National Park RPG Registered Park and 0 SM Scheduled Monumen UA Unitary Authority WHS World Heritage Site Conservation Area Listed Building Local Planning Authority National Park Registered Park and Garden Scheduled Monument

HERITAGE AT RISK 2022 / NORTH EAST AND YORKSHIRE / RICHMONDSHIRE / RYEDALE

SITE NAME:	Section of Scots Dyke linear boundary and portion / Easby	of field system 100	Im east of Whitefields Farm, Richmond
DESIGNATION:	Scheduled Monument	LIST ENTRY NUMBER:	1013777
CONDITION:	Generally satisfactory but with significant localised problems	TREND:	Declining
PRINCIPAL VULNERABILITY:	Permitted development	NEW ENTRY?:	No
OWNER TYPE:	Private	CONTACT:	Richard Butterfield 01904 601995
SITE NAME:	Section of the Scots Dyke linear boundary 225m so	outh of St Martin's	Priory, St. Martin's
DESIGNATION:	Scheduled Monument	LIST ENTRY NUMBER:	1018143
CONDITION:	Generally satisfactory but with significant localised problems	TREND:	Declining
PRINCIPAL VULNERABILITY:	Dumping	NEW ENTRY?:	No
OWNER TYPE:	Local authority	CONTACT:	Richard Butterfield 01904 601995
SITE NAME:	Newsham		
DESIGNATION:	Conservation Area, 11 LBs	NEW ENTRY?:	No
CONDITION:	Poor	TREND:	Deteriorating
VULNERABILITY:	High	CONTACT:	Ann Smith (LPA) 01748 901130

RYEDALE

	SITE NAME:	Lime Kilns, A170, Allerston	Bank of four lime kilns c1800. For Sir George Osbaldeston.
	DESIGNATION:	Scheduled Monument and Listed Building grade II	Situated in woodland. These are in a poor state of repair. Some parts are starting to collapse. Section 17 Management Agreement works to remove damaging trees
	CONDITION:	Fair	completed.
	OCCUPANCY:	N/A	
and the second	PRIORITY CATEGORY:	C (C)	
The second second	OWNER TYPE:	Private	
© Historic England	LIST ENTRY NUMBER:	1021084 and 1206153	Contact: Richard Butterfield 01904 601995

	SITE NAME:	Old church, Birdsall	Ruined church adjacent to country house. C12 chancel arch, C14 arcade, 1601 datestone on tower probably
	DESIGNATION:	Scheduled Monument, LB grade II	arch, C14 arcade, 1601 datestone on tower probably resited, C18 window inserted on west front. Some work required on wall tops but main concern is deterioration of
	CONDITION:	Poor	stone on south arcade and impost moulding on Norman chancel arch.
	OCCUPANCY:	N/A	
	PRIORITY CATEGORY:	C (C)	
	OWNER TYPE:	Private	
England	LIST ENTRY NUMBER:	1004881	Contact: Richard Butterfield 01904 601995

© Historic Er



	SITE NAME:	Wall of cascade approximately 100 metres north of Ebberston Hall, A170, Ebberston and Yedingham	Rubble stone cascade within a water garden of c1718, situated in the narrow valley of Kirk Dale approximately 100 metres to the north of the Hall by Colen Campbell. Forms the middle cascade of the three in the water garden
	DESIGNATION:	Listed Building grade II*, RPG grade II*	The cascade leaks severely and the pond does not hold water.
	CONDITION:	Poor	
1	OCCUPANCY:	N/A	
	PRIORITY CATEGORY:	C (C)	
	OWNER TYPE:	Private	
	LIST ENTRY NUMBER:	1315781	Contact: Chris Mayes 0191 4031646

PRIORITY CATEGORIES

© Historic England

- Immediate risk of further rapid deterioration or loss of fabric; no А
- Immediate risk of further rapid deterioration or loss of fabric; solution agreed but not yet В implemented.
- C Slow decay; no solution agreed.
- D Slow decay; solution agreed but F not yet implemented.
 E Under repair or in fair to good repair, but no user identified; or under threat of vacancy with no obvious new user (applicable only to buildings capable of beneficial use)

use).

Repair scheme in progress and (where applicable) end use or user identified; or functionally redundant buildings with new use agreed but not yet implemented.

NOTE Last year's priority category is shown in brackets (otherwise, New Entry is noted).

- CA Conservation Area LB Listed Building LPA Local Planning Authon NP National Park RPG Registered Park and 0 SM Scheduled Monumen UA Unitary Authority WHS World Heritage Site

 - Conservation Area Listed Building Local Planning Authority National Park Registered Park and Garden Scheduled Monument

LIST ENTRY NUMBER:



SITE NAME: Wall of cascade approximately 50 metres north of Ebberston Hall, A170, Ebberston and Yedingham Listed Building grade II*, RPG DESIGNATION: grade II* CONDITION: Fair OCCUPANCY: N/A PRIORITY CATEGORY: C (C) OWNER TYPE: Private

1206196

Stepped cascade within a water garden of c1718, situated in the narrow valley of Kirk Dale circa 50 metres to the north of the Hall by Colen Campbell. Forms the lower cascade of the three in the water garden. Although the pond holds water, the cascade is very mossy, concealing its condition.

Contact: Chris Mayes 0191 4031646

© Historic England



XA	SITE NAME:	Walled garden gate piers to Central north-south Lane, Henderskelfe	Pairs of monumental gate piers crossing the walled garden at Castle Howard, probably by Vanbrugh. The stonework is suffering from the effects of rusting iron cramps and frost
	DESIGNATION:	Listed Building grade II*, RPG grade I	damage. A strategy for the estate's buildings is under development.
	CONDITION:	Poor	
	OCCUPANCY:	N/A	
	PRIORITY CATEGORY:	C (D)	
	OWNER TYPE:	Private	
	LIST ENTRY NUMBER:	1173032	Contact: Giles Proctor 01904 601981

© Historic England



© Historic England Archive

Mausoleum by Hawksmoor, from 1729 to 1742, modelled SITE NAME: The Mausoleum and bastion on the tomb of Metella. Situated on a bluff circa 1.2 wall with gates and railings, Kirk kilometres east of the mansion and visible from the Temple Hill, Castle Howard Estate, Terrace and the Temple of the Four Winds, both south Henderskelfe east of the mansion. The columns were repaired with a grant in the 1980s. The entablature and bastions continue Listed Building grade I, RPG DESIGNATION: grade l to decay; much of the damage is due to rusting cramps. The staircase balustrade is collapsing. A condition survey CONDITION Poor has been completed and the repair of the Mausoleum is OCCUPANCY: under discussion. N/A PRIORITY CATEGORY: C (C) OWNER TYPE: Private



LIST ENTRY NUMBER:	1149010	Contact: Giles Proctor 01904 601981
SITE NAME:	Walls to walled garden with gates and corner piers, Castle Howard Estate, Henderskelfe	Walls to the walled garden, early C18 by Sir John Vanbrugh. The brick walls are in fair condition but the calcareous sandstone piers are decaying, largely due to
DESIGNATION:	Listed Building grade I, RPG grade I	corrosion of iron cramps. They are in need of extensive repair. A strategy for the estate's buildings is under development.
CONDITION:	Poor	
OCCUPANCY:	N/A	
PRIORITY CATEGORY:	C (D)	
OWNER TYPE:	Private	
LIST ENTRY NUMBER:	1296425	Contact: Giles Proctor 01904 601981

© Historic England

PRIORITY CATEGORIES

- Immediate risk of further rapid deterioration or loss of fabric; no А
- solution agreed. Immediate risk of further rapid В deterioration or loss of fabric; solution agreed but not yet implemented.
- C Slow decay; no solution agreed.
- Slow decay; solution agreed but $\ \ F$ not yet implemented.

D

Е

Under repair or in fair to good repair, but no user identified; or under threat of vacancy with no obvious new user (applicable only to buildings capable of beneficial use)

Repair scheme in progress and (where applicable) end use or user identified; or functionally redundant buildings with new use agreed but not yet implemented.

NOTE Last year's priority category is shown in brackets (otherwise, New Entry is noted).

ABBREVIATIONS

WHS

- Conservation Area Listed Building CA
- LB I PA
- Local Planning Authority National Park NP
- RPG Registered Park and Garden Scheduled Monument
- SM UÁ
 - - Unitary Authority World Heritage Site



Screen wall, north west of Courtyard wall c1604, part of the screen wall to the outer SITE NAME: forecourt of the former mansion of Lord Eure, the remains Malton Lodge, Old Maltongate, Malton of which are now known as Malton Lodge. Very heavily decayed and potentially unstable. DESIGNATION: Listed Building grade II*, SM, CA CONDITION: Very bad OCCUPANCY: N/A PRIORITY CATEGORY: A (A) OWNER TYPE: Private LIST ENTRY NUMBER: 1219922 Contact: Giles Proctor 01904 601981



© Historic England

© Historic England

with
l Phase ete. e. The
et

	SITE NAME:	Slingsby Castle, Slingsby	CI6 Great House built on the site of a medieval castle.
	DESIGNATION:	Scheduled Monument and Listed Building grade II, part in CA	Ruinous, but surviving up to the eaves in height. In need of urgent consolidation; the site is deteriorating as a result of natural erosion and some vandalism.
	CONDITION:	Very bad	
	OCCUPANCY:	N/A	
T. Contactor	PRIORITY CATEGORY:	C (C)	
E CONTRACTOR	OWNER TYPE:	Private	
© Historic England	LIST ENTRY NUMBER:	1004178 and 1149761	Contact: Nicky Brown 01904 601985

Lane, Amotherby Fowler Jones between	Partly medieval church, extensively restored by George Fowler Jones between 1870 and 1872. Decay to medieval		
	DESIGNATION:	Listed Place of Worship grade II	west tower. Repairs are being undertaken to the lower masonry, roof and windows.
	CONDITION:	Poor	
	PRIORITY CATEGORY:	F(C)	
	OWNER TYPE:	Religious organisation	
	LIST ENTRY NUMBER:	1149153	Contact: Giles Proctor 01904 601981

© Historic England



*	SITE NAME:	Church of St Michael, Main Street, Barton-le-Street	Church dating to 1871, but incorporating C12 fabric. Constructed from sandstone ashlar with a slate roof. The	
	DESIGNATION:	Listed Place of Worship grade I, CA	church is well maintained and in a good condition internally However, externally the roof ridges are loose, a number of slates are missing and some of the stonework is severely	
à.	CONDITION: Poor ero	eroded. The rainwater goods need attention.		
	PRIORITY CATEGORY:	C (C)		
	Religious organisation			
1.00	LIST ENTRY NUMBER:	48993	Contact: Giles Proctor 01904 601981	

© Historic England

PRIORITY CATEGORIES

Immediate risk of further rapid deterioration or loss of fabric; no А

- solution agreed. Immediate risk of further rapid deterioration or loss of fabric; В solution agreed but not yet implemented.
- C Slow decay; no solution agreed.
- Slow decay; solution agreed but F not yet implemented.

D

Е

Under repair or in fair to good repair, but no user identified; or under threat of vacancy with no obvious new user (applicable only to buildings capable of beneficial use).

Repair scheme in progress and (where applicable) end use or user identified; or functionally redundant buildings with new use agreed but not yet implemented.

NOTE Last year's priority category is shown in brackets (otherwise, New Entry is noted).

- CA
- LB LPA
- Conservation Area Listed Building Local Planning Authority National Park NP RPG
 - Registered Park and Garden Scheduled Monument
- SM
- UA Unitary Authority WHS World Heritage Site

	SITE NAME:	Church of St Martin, Town Street, Scampston	Small village church from 1845 to 1846 by GT Andrews, with fittings from 1906 to 1914 by Temple Moore. The
4/1	DESIGNATION:	Listed Place of Worship grade II	slating to the south roof slopes is deteriorating and the bellcote has been split by rusting ironwork.
	CONDITION:	Poor	
20m	PRIORITY CATEGORY:	C (C)	
1	OWNER TYPE:	Religious organisation	
1 The	LIST ENTRY NUMBER:	1315719	Contact: Giles Proctor 01904 601981

© Historic England

	SITE NAME:	Church of St Giles, Village Street, Lockton, Ryedale	Medieval church at the centre of a moorland village. Generally well maintained, but significant repair needed to
	DESIGNATION: Listed Place of Worship grade II*, CA	the tower. The drainage needs to be overhauled.	
	CONDITION:	Poor	
# F.M.	PRIORITY CATEGORY:	C (C)	
	OWNER TYPE:	Religious organisation	
A CARLES AND	LIST ENTRY NUMBER:	1260741	Contact: Giles Proctor 01904 601981

© Historic England

SITE NAME:	Round barrow 250m NNE of Easthorpe Cottage	s, Amotherby	
DESIGNATION:	Scheduled Monument	LIST ENTRY NUMBER:	1014566
CONDITION:	Extensive significant problems	TREND:	Declining
PRINCIPAL VULNERABILITY:	Arable ploughing	NEW ENTRY ?:	No
OWNER TYPE:	Private	CONTACT:	Richard Butterfield 01904 601995
SITE NAME:	Round barrow 310m NNE of Easthorpe Lodge, A	Amotherby	
DESIGNATION:	Scheduled Monument	LIST ENTRY NUMBER:	1014565
CONDITION:	Extensive significant problems	TREND:	Declining
PRINCIPAL VULNERABILITY:	Arable ploughing	NEW ENTRY?:	No
OWNER TYPE:	Private	CONTACT:	Richard Butterfield 01904 601995
SITE NAME:	Iron Age settlement, Barton-le-Street		
DESIGNATION:	Scheduled Monument	LIST ENTRY NUMBER:	1003666
CONDITION:	Extensive significant problems	TREND:	Declining
PRINCIPAL VULNERABILITY:	Arable ploughing	NEW ENTRY?:	No
OWNER TYPE:	Private	CONTACT:	Nicky Brown 01904 601985
SITE NAME:	Pockley Gates round barrow 600m west of Beac	llam Grange, Beadlam	l
DESIGNATION:	Scheduled Monument	LIST ENTRY NUMBER:	1019341
CONDITION:	Extensive significant problems	TREND:	Declining
PRINCIPAL VULNERABILITY:	Arable ploughing	NEW ENTRY?:	No
OWNER TYPE:	Private	CONTACT:	Richard Butterfield 01904 601995
SITE NAME:	Hedon Howe tumulus, Burythorpe		
DESIGNATION:	Scheduled Monument	LIST ENTRY NUMBER:	1005487
CONDITION:	Generally unsatisfactory with major localised problems	TREND:	Declining
PRINCIPAL VULNERABILITY:	Arable ploughing	NEW ENTRY ?:	No
OWNER TYPE:	Private	CONTACT:	Richard Butterfield 01904 601995

PRIORITY CATEGORIES

Immediate risk of further rapid deterioration or loss of fabric; no А

Immediate risk of further rapid deterioration or loss of fabric; solution agreed but not yet В implemented.

C Slow decay; no solution agreed.

 D Slow decay; solution agreed but F not yet implemented.
 E Under repair or in fair to good repair, but no user identified; or under threat of vacancy with no obvious new user (applicable only to buildings capable of beneficial use) use).

Repair scheme in progress and (where applicable) end use or user identified; or functionally redundant buildings with new use agreed but not yet implemented.

NOTE Last year's priority category is shown in brackets (otherwise, New Entry is noted).

ABBREVIATIONS

CA Conservation Area LB Listed Building LPA Local Planning Authon NP National Park RPG Registered Park and 0 SM Scheduled Monumen UA Unitary Authority WHS World Heritage Site

- Conservation Area Listed Building Local Planning Authority National Park Registered Park and Garden Scheduled Monument

	Bossall Hall: a quadrangular castle, Buttercrambe w	vith Bossall	
DESIGNATION:	Scheduled Monument, LB grade II	LIST ENTRY NUMBER:	1008016
CONDITION:	Generally satisfactory but with minor localised problems	TREND:	Declining
PRINCIPAL VULNERABILITY:	Drainage/dewatering	NEW ENTRY?:	No
OWNER TYPE:	Private	CONTACT:	Nicky Brown 01904 601985
SITE NAME:	Cawthorne medieval settlement remains 150m nor	rth east of West Ca	wthorne, Cropton
DESIGNATION:	Scheduled Monument	LIST ENTRY NUMBER:	1018951
CONDITION:	Generally satisfactory but with minor localised problems	TREND:	Stable
PRINCIPAL VULNERABILITY:	Stock erosion - localised/limited	NEW ENTRY?:	No
OWNER TYPE:	Private	CONTACT:	Nicky Brown 01904 601985
SITE NAME:	Round barrow 350m north west of Hen Flatts, Cro	opton	
DESIGNATION:	Scheduled Monument	LIST ENTRY NUMBER:	1018408
CONDITION:	Extensive significant problems	TREND:	Declining
PRINCIPAL VULNERABILITY:	Arable ploughing	NEW ENTRY?:	No
OWNER TYPE:	Private	CONTACT:	Richard Butterfield 01904 601995
SITE NAME:	Round barrow 550m north of High Nova Farm, Cr	opton	
DESIGNATION:	Scheduled Monument	LIST ENTRY NUMBER:	1015440
CONDITION:	Extensive significant problems	TREND:	Stable
PRINCIPAL VULNERABILITY:	Arable ploughing	NEW ENTRY?:	No
OWNER TYPE:	Private	CONTACT:	Richard Butterfield 01904 601995
SITE NAME:	Long barrow 630m north west of Scamridge Farm,	Ebberston and Yeo	lingham / Allerston
DESIGNATION:	Scheduled Monument	LIST ENTRY NUMBER:	1020832
CONDITION:	Generally satisfactory but with significant localised problems	TREND:	Declining
PRINCIPAL VULNERABILITY:	Arable clipping	NEW ENTRY?:	No
OWNER TYPE:	Private	CONTACT:	Nicky Brown 01904 601985
SITE NAME:	Boythorpe settlement site, Foxholes		
DESIGNATION:	Scheduled Monument	LIST ENTRY NUMBER:	1004059
CONDITION:	Extensive significant problems	TREND:	Declining
PRINCIPAL VULNERABILITY:	Arable ploughing	NEW ENTRY?:	No
OWNER TYPE:	Private	CONTACT:	Nicky Brown 01904 601985
SITE NAME:	Settlement site at Butterwick, Foxholes		
DESIGNATION:	Scheduled Monument	LIST ENTRY NUMBER:	1004047
CONDITION:	Extensive significant problems	TREND:	Declining
	Arable ploughing	NEW ENTRY?:	No
PRINCIPAL VULNERABILITY:	Private	CONTACT:	Nicky Brown 01904 601985
OWNER TYPE:	Round barrow 350m NNE of High Baxtonhowe, Fi	ryton	
OWNER TYPE:		ryton LIST ENTRY NUMBER:	1013681
PRINCIPAL VULNERABILITY: OWNER TYPE: SITE NAME: DESIGNATION: CONDITION:	Round barrow 350m NNE of High Baxtonhowe, Fi		1013681 Declining
OWNER TYPE: SITE NAME: DESIGNATION: CONDITION:	Round barrow 350m NNE of High Baxtonhowe, Fi Scheduled Monument	LIST ENTRY NUMBER:	
OWNER TYPE: SITE NAME: DESIGNATION:	Round barrow 350m NNE of High Baxtonhowe, Fr Scheduled Monument Extensive significant problems	LIST ENTRY NUMBER: TREND:	Declining

A Immediate risk of further rapid deterioration or loss of fabric; no solution agreed.
B Immediate risk of further rapid deterioration or loss of fabric; solution agreed but not yet implemented.
C Slow decay; no solution agreed.

use).

D Slow decay; solution agreed but F not yet implemented.
 E Under repair or in fair to good repair, but no user lidentified; or under threat of vacancy with no obvious new user (applicable only to buildings capable of beneficial use)

Repair scheme in progress and (where applicable) end use or user identified; or functionally redundant buildings with new use agreed but not yet implemented.

NOTE Last year's priority category is shown in brackets (otherwise, New Entry is noted).

EVIATIONS

- CA Conservation Area LB Listed Building LPA Local Planning Authon NP National Park RPG Registered Park and 0 SM Scheduled Monumen UA Unitary Authority WHS World Heritage Site

 - Conservation Area Listed Building Local Planning Authority National Park Registered Park and Garden Scheduled Monument

SITE NAME:	Round barrow 350m north east of Hollin Hill, Fryt	on	
DESIGNATION:	Scheduled Monument	LIST ENTRY NUMBER:	1013690
CONDITION:	Generally satisfactory but with significant localised problems	TREND:	Improving
PRINCIPAL VULNERABILITY:	Forestry	NEW ENTRY?:	No
OWNER TYPE:	Private	CONTACT:	Richard Butterfield 01904 601995
SITE NAME:	Round barrow 400m north east of Hollin Hill, Fryte	on	
DESIGNATION:	Scheduled Monument	LIST ENTRY NUMBER:	1013691
CONDITION:	Generally unsatisfactory with major localised problems	TREND:	Improving
PRINCIPAL VULNERABILITY:	Forestry	NEW ENTRY?:	No
OWNER TYPE:	Private	CONTACT:	Richard Butterfield 01904 601995
SITE NAME:	Round barrow 800m north east of High Baxtonhov	we, Fryton	
DESIGNATION:	Scheduled Monument	LIST ENTRY NUMBER:	1013688
CONDITION:	Generally unsatisfactory with major localised problems	TREND:	Improving
PRINCIPAL VULNERABILITY:	Forestry	NEW ENTRY?:	No
OWNER TYPE:	Private	CONTACT:	Richard Butterfield 01904 601995
SITE NAME:	Round barrow 250m ENE of High Baxtonhowe, Fr	yton / Hovingham	
DESIGNATION:	Scheduled Monument	LIST ENTRY NUMBER:	1013682
CONDITION:	Generally satisfactory but with significant localised problems	TREND:	Improving
PRINCIPAL VULNERABILITY:	Animal burrowing - Rabbit - localised/limited	NEW ENTRY?:	No
OWNER TYPE:	Private	CONTACT:	Richard Butterfield 01904 601995
SITE NAME:	Round barrow 450m south west of Coney Hill Farr	m, Gilling East	
DESIGNATION:	Scheduled Monument	LIST ENTRY NUMBER:	1014082
CONDITION:	Extensive significant problems	TREND:	Declining
PRINCIPAL VULNERABILITY:	Arable ploughing	NEW ENTRY?:	No
OWNER TYPE:	Private	CONTACT:	Richard Butterfield 01904 601995
SITE NAME:	Round barrow 500m SSW of Coney Hill Farm, Gill	ing East	
DESIGNATION:	Scheduled Monument	LIST ENTRY NUMBER:	1014083
CONDITION:	Extensive significant problems	TREND:	Unknown
PRINCIPAL VULNERABILITY:	Arable clipping	NEW ENTRY?:	No
OWNER TYPE:	Private	CONTACT:	Richard Butterfield 01904 601995
SITE NAME:	Round barrow 530m NNW of Maidensworth Farm	n, Grimstone	
DESIGNATION:	Scheduled Monument	LIST ENTRY NUMBER:	1013599
CONDITION:	Generally unsatisfactory with major localised problems	TREND:	Improving
PRINCIPAL VULNERABILITY:	Bracken	NEW ENTRY?:	No
OWNER TYPE:	Private	CONTACT:	Richard Butterfield 01904 601995

PRIORITY CATEGORIES

Immediate risk of further rapid deterioration or loss of fabric; no А

- B Immediate risk of further rapid deterioration or loss of fabric; solution agreed.
 C Slow decay; no solution agreed.

 D Slow decay; solution agreed but F not yet implemented.
 E Under repair or in fair to good repair, but no user identified; or under threat of vacancy with no obvious new user (applicable only to buildings capable of beneficial use) use).

Repair scheme in progress and (where applicable) end use or user identified; or functionally redundant buildings with new use agreed but not yet implemented.

NOTE Last year's priority category is shown in brackets (otherwise, New Entry is noted).

- CA Conservation Area LB Listed Building LPA Local Planning Authon NP National Park RPG Registered Park and 0 SM Scheduled Monumen UA Unitary Authority WHS World Heritage Site Conservation Area Listed Building Local Planning Authority National Park Registered Park and Garden Scheduled Monument

SITE NAME:	Round barrow 400m SSW of Low Gaterley Cottag	ges, Henderskelfe	
DESIGNATION:	Scheduled Monument, RPG grade I	LIST ENTRY NUMBER:	1013694
CONDITION:	Generally unsatisfactory with major localised problems	TREND:	Improving
PRINCIPAL VULNERABILITY:	Forestry	NEW ENTRY?:	No
OWNER TYPE:	Private	CONTACT:	Richard Butterfield 01904 601995
SITE NAME:	East Heslerton Brow barrow group: a bowl barrow	v 1,300m east of M	anor Wold Farm, Heslerton
DESIGNATION:	Scheduled Monument	LIST ENTRY NUMBER:	1011579
CONDITION:	Extensive significant problems	TREND:	Declining
PRINCIPAL VULNERABILITY:	Arable ploughing	NEW ENTRY?:	No
OWNER TYPE:	Private	CONTACT:	Richard Butterfield 01904 601995
SITE NAME:	New Bield round barrow and ringwork, Heslerton		
DESIGNATION:	Scheduled Monument	LIST ENTRY NUMBER:	1004105
CONDITION:	Extensive significant problems	TREND:	Declining
PRINCIPAL VULNERABILITY:	Arable ploughing	NEW ENTRY?:	No
OWNER TYPE:	Private	CONTACT:	Nicky Brown 01904 601985
SITE NAME:	Moated site known as Vivers Hill Castle, 300m nor	th east of the paris	h church, Kirkbymoorside
DESIGNATION:	Scheduled Monument	LIST ENTRY NUMBER:	1015811
CONDITION:	Generally satisfactory but with significant localised problems	TREND:	Declining
PRINCIPAL VULNERABILITY:	Scrub/tree growth	NEW ENTRY?:	No
OWNER TYPE:	Private	CONTACT:	Richard Butterfield 01904 601995
SITE NAME:	Starfits round barrow, 450m north east of Starfits	House, Kirkbymoo	rside
DESIGNATION:	Scheduled Monument	LIST ENTRY NUMBER:	1015810
CONDITION:	Extensive significant problems	TREND:	Declining
PRINCIPAL VULNERABILITY:	Arable ploughing	NEW ENTRY ?:	No
OWNER TYPE:	Private	CONTACT:	Nicky Brown 01904 601985
SITE NAME:	Three bowl barrows 200m west of Belle Vue Farm	, Luttons	
DESIGNATION:	Scheduled Monument	LIST ENTRY NUMBER:	1011514
CONDITION:	Extensive significant problems	TREND:	Declining
PRINCIPAL VULNERABILITY:	Arable ploughing	NEW ENTRY?:	No
OWNER TYPE:	Private	CONTACT:	Richard Butterfield 01904 601995
SITE NAME:	Middleton Heights round barrow, Middleton		
DESIGNATION:	Scheduled Monument	LIST ENTRY NUMBER:	1003258
CONDITION:	Extensive significant problems	TREND:	Declining
PRINCIPAL VULNERABILITY:	Arable ploughing	NEW ENTRY?:	No
OWNER TYPE:	Private	CONTACT:	Nicky Brown 01904 601985
SITE NAME:	Black Howe round barrow, Newton		
DESIGNATION:	Scheduled Monument	LIST ENTRY NUMBER:	1019777
CONDITION:	Generally satisfactory but with significant localised problems	TREND:	Improving
PRINCIPAL VULNERABILITY:	Bracken	NEW ENTRY?:	No
			Richard Butterfield 01904 601995

A Immediate risk of further rapid deterioration or loss of fabric; no solution agreed.
 B Immediate risk of further rapid deterioration or loss of fabric; solution agreed but not yet implemented.
 C Slow decay; no solution agreed.

 D Slow decay; solution agreed but not yet implemented.
 E Under repair or in fair to good repair, but no user identified; or under threat of vacancy with no obvious new user (applicable only to buildings capable of beneficial use) use).

Kepair scheme in progress and (where applicable) end use or user identified; or functionally redundant buildings with new use agreed but not yet implemented.

Last year's priority category is shown in brackets (otherwise, New Entry is noted).

- LB Listed Building LPA Local Planning Authol NP National Park RPG Registered Park and (SM Scheduled Monumen UA Unitary Authority WHS World Heritage Site
- Listed Building Local Planning Authority National Park Registered Park and Garden Scheduled Monument

SITE NAME:	Round barrow 400m north east of Haugh Rigg, Pic	kering	
DESIGNATION:	Scheduled Monument	LIST ENTRY NUMBER:	1019778
CONDITION:	Extensive significant problems	TREND:	Declining
PRINCIPAL VULNERABILITY:	Arable ploughing	NEW ENTRY?:	No
OWNER TYPE:	Private	CONTACT:	Richard Butterfield 01904 601995
SITE NAME:	Round barrow 570m south of Saintoft Grange, Pick	cering	
DESIGNATION:	Scheduled Monument	LIST ENTRY NUMBER:	1020115
CONDITION:	Extensive significant problems	TREND:	Stable
PRINCIPAL VULNERABILITY:	Arable ploughing	NEW ENTRY?:	No
OWNER TYPE:	Private	CONTACT:	Richard Butterfield 01904 601995
SITE NAME:	Round barrow 600m SSW of Saintoft Grange, Pick	ering	
DESIGNATION:	Scheduled Monument	LIST ENTRY NUMBER:	1020114
CONDITION:	Extensive significant problems	TREND:	Stable
PRINCIPAL VULNERABILITY:	Arable ploughing	NEW ENTRY?:	No
OWNER TYPE:	Private	CONTACT:	Richard Butterfield 01904 601995
SITE NAME:	Iron Age barrow cemetery, East Field, Rillington		
DESIGNATION:	Scheduled Monument	LIST ENTRY NUMBER:	1004072
CONDITION:	Generally unsatisfactory with major localised problems	TREND:	Declining
PRINCIPAL VULNERABILITY:	Metal detecting - unlicensed	NEW ENTRY?:	No
OWNER TYPE:	Private	CONTACT:	Nicky Brown 01904 601985
SITE NAME:	Moated site and ridge and furrow cultivation 230m	south east of Man	or Farm, Scackleton
DESIGNATION:	Scheduled Monument	LIST ENTRY NUMBER:	1015491
CONDITION:	Generally satisfactory but with significant localised problems	TREND:	Unknown
PRINCIPAL VULNERABILITY:	Scrub/tree growth	NEW ENTRY?:	No
OWNER TYPE:	Private	CONTACT:	Nicky Brown 01904 601985
SITE NAME:	Round barrow on Knapton Brow, Scampston		
DESIGNATION:	Scheduled Monument	LIST ENTRY NUMBER:	1004109
CONDITION:	Extensive significant problems	TREND:	Declining
PRINCIPAL VULNERABILITY:	Arable ploughing	NEW ENTRY?:	No
OWNER TYPE:	Private	CONTACT:	Nicky Brown 01904 601985
SITE NAME:	Part of Leppington medieval village, a moated site a Scrayingham	nd site of the form	er parish church of St Helen,
DESIGNATION:	Scheduled Monument	LIST ENTRY NUMBER:	1011515
CONDITION:	Generally satisfactory but with significant localised problems	TREND:	Unknown
PRINCIPAL VULNERABILITY:	' Vehicle damage/erosion - moderate	NEW ENTRY?:	No
	0		

PRIORITY CATEGORIES

Immediate risk of further rapid deterioration or loss of fabric; no А

- B Immediate risk of further rapid deterioration or loss of fabric; solution agreed.
 C Slow decay; no solution agreed.

 D Slow decay; solution agreed but F not yet implemented.
 E Under repair or in fair to good repair, but no user identified; or under threat of vacancy with no obvious new user (applicable only to buildings capable of beneficial use) use).

Repair scheme in progress and (where applicable) end use or user identified; or functionally redundant buildings with new use agreed but not yet implemented.

NOTE Last year's priority category is shown in brackets (otherwise, New Entry is noted).

- CA Conservation Area LB Listed Building LPA Local Planning Authon NP National Park RPG Registered Park and 0 SM Scheduled Monumen UA Unitary Authority WHS World Heritage Site Conservation Area Listed Building Local Planning Authority National Park Registered Park and Garden Scheduled Monument

SITE NAME:	Round barrow north east of Lawson's Wold Ba	rn, Sherburn	
DESIGNATION:	Scheduled Monument	LIST ENTRY NUMBER:	1003140
CONDITION:	Extensive significant problems	TREND:	Declining
PRINCIPAL VULNERABILITY:	Arable ploughing	NEW ENTRY?:	No
OWNER TYPE:	Private	CONTACT:	Nicky Brown 01904 601985
SITE NAME:	Iron Age barrow cemetery, Slingsby		
DESIGNATION:	Scheduled Monument	LIST ENTRY NUMBER:	1004067
CONDITION:	Extensive significant problems	TREND:	Unknown
PRINCIPAL VULNERABILITY:	Arable ploughing	NEW ENTRY?:	No
OWNER TYPE:	Private	CONTACT:	Richard Butterfield 01904 601995
SITE NAME:	Barrow west of Bradeham Farm, Thixendale		
DESIGNATION:	Scheduled Monument	LIST ENTRY NUMBER:	1004170
CONDITION:	Extensive significant problems	TREND:	Improving
PRINCIPAL VULNERABILITY:	Arable ploughing	NEW ENTRY?:	No
OWNER TYPE:	Private	CONTACT:	Nicky Brown 01904 601985
SITE NAME:	Hanging Grimston barrow group: a bowl barrov	v 300m east of Stone	Sleights Farm, Thixendale
DESIGNATION:	Scheduled Monument	LIST ENTRY NUMBER:	1007906
CONDITION:	Extensive significant problems	TREND:	Declining
PRINCIPAL VULNERABILITY:	Arable ploughing	NEW ENTRY?:	No
OWNER TYPE:	Private	CONTACT:	Richard Butterfield 01904 601995
ITE NAME:	Hanging Grimston barrow group: a bowl barrov	v 650m south west of	Thixendale Grange, Thixendale
DESIGNATION:	Scheduled Monument	LIST ENTRY NUMBER:	1008481
CONDITION:	Extensive significant problems	TREND:	Declining
PRINCIPAL VULNERABILITY:	Arable ploughing	NEW ENTRY?:	No
OWNER TYPE:	Private	CONTACT:	Richard Butterfield 01904 601995
SITE NAME:	Hanging Grimston barrow group: a long barrow linear boundary, Thixendale	400m east of Wold F	arm, incorporating part of a prehistor
DESIGNATION:	Scheduled Monument	LIST ENTRY NUMBER:	1007922
CONDITION:	Extensive significant problems	TREND:	Declining
PRINCIPAL VULNERABILITY:	Arable ploughing	NEW ENTRY?:	No
OWNER TYPE:	Private	CONTACT:	Richard Butterfield 01904 601995
ITE NAME:	Hanging Grimston barrow group: four bowl bar Grange, Thixendale	rows and part of a cro	oss dyke 600m 55VV of Thixendale
DESIGNATION:	Scheduled Monument	LIST ENTRY NUMBER:	1008484
CONDITION:	Extensive significant problems	TREND:	Declining
PRINCIPAL VULNERABILITY:	Arable ploughing	NEW ENTRY?:	No
OWNER TYPE:	Private	CONTACT:	Richard Butterfield 01904 601995
SITE NAME:	Hanging Grimston barrow group: four bowl bar	rows on Uncleby Stoo	op, Thixendale
DESIGNATION:	Scheduled Monument	LIST ENTRY NUMBER:	1008474
CONDITION:	Generally unsatisfactory with major localised problems	TREND:	Declining
PRINCIPAL VULNERABILITY:	Arable ploughing	NEW ENTRY ?:	No
OWNER TYPE:	Private	CONTACT:	Richard Butterfield 01904 601995
RIORITY CATEGORIES Immediate risk of further rapideterioration or loss of fabric: solution agreed. Immediate risk of further rapideterioration or loss of fabric; solution agreed but not yet	; no not yet implemented. (where applicable) end E Under repair or in fair to good user identified; or funct d repair, but no user identified; or redundant buildings wit	use or Last year's pri ionally shown in brac h new use New Entry is	ABBREVIATIONS CA Conservation Area LB Listed Building kets (otherwise, LPA Local Planning Authority noted). NP National Park RPG Registered Park and Gar SM Scheduled Monument

solution agreed but not yet implemented. C Slow decay; no solution agreed.

obvious new user (applicable only to buildings capable of beneficial use).

- SM Scheduled Monument UA Unitary Authority WHS World Heritage Site

80

SITE NAME:	Hanging Grimston barrow group: three bowl barro	ows 600m south we	est of Thixendale Grange, Thixendal
DESIGNATION:	Scheduled Monument	LIST ENTRY NUMBER:	1008483
CONDITION:	Extensive significant problems	TREND:	Declining
PRINCIPAL VULNERABILITY:	Arable ploughing	NEW ENTRY?:	No
OWNER TYPE:	Private	CONTACT:	Richard Butterfield 01904 601995
SITE NAME:	Round barrow north of manor house, Thixendale		
DESIGNATION:	Scheduled Monument	LIST ENTRY NUMBER:	1004128
CONDITION:	Extensive significant problems	TREND:	Declining
PRINCIPAL VULNERABILITY:	Arable ploughing	NEW ENTRY?:	No
OWNER TYPE:	Private	CONTACT:	Richard Butterfield 01904 601995
SITE NAME:	Round barrow south east of Gill's Farm, Thixendale	e	
DESIGNATION:	Scheduled Monument	LIST ENTRY NUMBER:	1004537
CONDITION:	Extensive significant problems	TREND:	Declining
PRINCIPAL VULNERABILITY:	Arable ploughing	NEW ENTRY?:	No
OWNER TYPE:	Private	CONTACT:	Richard Butterfield 01904 601995
SITE NAME:	Round barrows south of Gill's Farm, Thixendale		
DESIGNATION:	Scheduled Monument	LIST ENTRY NUMBER:	1004149
CONDITION:	Extensive significant problems	TREND:	Declining
PRINCIPAL VULNERABILITY:	Arable ploughing	NEW ENTRY?:	No
OWNER TYPE:	Private	CONTACT:	Richard Butterfield 01904 601995
SITE NAME:	Round barrows south west of Riggs Farm, Thixend	ale	
DESIGNATION:	Scheduled Monument	LIST ENTRY NUMBER:	1004554
CONDITION:	Extensive significant problems	TREND:	Declining
PRINCIPAL VULNERABILITY:	Arable ploughing	NEW ENTRY?:	No
OWNER TYPE:	Private	CONTACT:	Richard Butterfield 01904 601995
SITE NAME:	Round barrow east of Weaverthorpe Ling, Weaver	rthorpe	
DESIGNATION:	Scheduled Monument	LIST ENTRY NUMBER:	1004098
CONDITION:	Extensive significant problems	TREND:	Declining
PRINCIPAL VULNERABILITY:	Arable ploughing	NEW ENTRY?:	No
OWNER TYPE:	Private	CONTACT:	Nicky Brown 01904 601985
SITE NAME:	Section of linear earthwork in Pasture Plantation, V	Veaverthorpe	
DESIGNATION:	Scheduled Monument	LIST ENTRY NUMBER:	1007864
CONDITION:	Generally unsatisfactory with major localised problems	TREND:	Declining
PRINCIPAL VULNERABILITY:	Dumping	NEW ENTRY?:	No
	Private	CONTACT:	Richard Butterfield 01904 601995
OWNER TYPE:		m	
	Round barrows on Wharram Percy Wold, Wharra		
SITE NAME:	Round barrows on Wharram Percy Wold, Wharra Scheduled Monument	LIST ENTRY NUMBER:	1004127
OWNER TYPE: SITE NAME: DESIGNATION: CONDITION:	Scheduled Monument Generally satisfactory but with significant localised		1004127 Declining
SITE NAME: DESIGNATION:	Scheduled Monument	LIST ENTRY NUMBER:	

PRIORITY CATEGORIES

Immediate risk of further rapid deterioration or loss of fabric; no А

B Immediate risk of further rapid deterioration or loss of fabric; solution agreed.
 C Slow decay; no solution agreed.

D Slow decay; solution agreed but F not yet implemented.
 E Under repair or in fair to good repair, but no user identified; or under threat of vacancy with no obvious new user (applicable only to buildings capable of beneficial use)

use).

Repair scheme in progress and (where applicable) end use or user identified; or functionally redundant buildings with new use agreed but not yet implemented.

NOTE Last year's priority category is shown in brackets (otherwise, New Entry is noted).

- CA Conservation Area LB Listed Building LPA Local Planning Authon NP National Park RPG Registered Park and 0 SM Scheduled Monumen UA Unitary Authority WHS World Heritage Site
 - Conservation Area Listed Building Local Planning Authority National Park Registered Park and Garden Scheduled Monument

SITE NAME:	Bowl barrow 800m west of High Fordon Farm,	Willerby	
DESIGNATION:	Scheduled Monument	LIST ENTRY NUMBER:	1007744
CONDITION:	Extensive significant problems	TREND:	Declining
PRINCIPAL VULNERABILITY:	Arable ploughing	NEW ENTRY ?:	No
OWNER TYPE:	Private	CONTACT:	Nicky Brown 01904 601985
SITE NAME:	Bowl barrow 1100m west of High Fordon Farm	Willerby	
DESIGNATION:	Scheduled Monument	LIST ENTRY NUMBER:	1007745
CONDITION:	Extensive significant problems	TREND:	Declining
PRINCIPAL VULNERABILITY:	Arable ploughing	NEW ENTRY?:	No
OWNER TYPE:	Private	CONTACT:	Nicky Brown 01904 601985
SITE NAME:	Prior Moor round barrow, Willerby		
DESIGNATION:	Scheduled Monument	LIST ENTRY NUMBER:	1004106
CONDITION:	Extensive significant problems	TREND:	Declining
PRINCIPAL VULNERABILITY:	Arable ploughing	NEW ENTRY?:	No
OWNER TYPE:	Private	CONTACT:	Nicky Brown 01904 601985
SITE NAME:	Round barrow south east of Willerby Wold Ho	use, Willerby	
DESIGNATION:	Scheduled Monument	LIST ENTRY NUMBER:	1004112
CONDITION:	Extensive significant problems	TREND:	Declining
PRINCIPAL VULNERABILITY:	Arable ploughing	NEW ENTRY?:	No
OWNER TYPE:	Private	CONTACT:	Nicky Brown 01904 601985
SITE NAME:	Round barrow west of Willerby Wold House, V	Villerby	
DESIGNATION:	Scheduled Monument	LIST ENTRY NUMBER:	1004107
CONDITION:	Extensive significant problems	TREND:	Declining
PRINCIPAL VULNERABILITY:	Arable ploughing	NEW ENTRY?:	No
OWNER TYPE:	Private	CONTACT:	Nicky Brown 01904 601985
SITE NAME:	Wilton Hall moated site 250m south of Manor F	arm, Wilton	
DESIGNATION:	Scheduled Monument	LIST ENTRY NUMBER:	1021269
CONDITION:	Generally satisfactory but with minor localised problems	TREND:	Stable
PRINCIPAL VULNERABILITY:	Drainage/dewatering	NEW ENTRY ?:	No
OWNER TYPE:	Private	CONTACT:	Nicky Brown 01904 601985
SITE NAME:	Round barrow 330yds (300m) NNW of Ladyhill	s, Wintringham	
DESIGNATION:	Scheduled Monument	LIST ENTRY NUMBER:	1003135
CONDITION:	Extensive significant problems	TREND:	Declining
PRINCIPAL VULNERABILITY:	Arable ploughing	NEW ENTRY ?:	No
		Nicky Brown 01904 601985	

PRIORITY CATEGORIES

Immediate risk of further rapid deterioration or loss of fabric; no А

- Immediate risk of further rapid deterioration or loss of fabric; solution agreed but not yet В
- implemented. C Slow decay; no solution agreed.

 D Slow decay; solution agreed but F not yet implemented.
 E Under repair or in fair to good repair, but no user identified; or under threat of vacancy with no obvious new user (applicable only to buildings capable of beneficial use) use).

Repair scheme in progress and (where applicable) end use or user identified; or functionally redundant buildings with new use agreed but not yet implemented.

NOTE Last year's priority category is shown in brackets (otherwise, New Entry is noted).

- CA Conservation Area LB Listed Building LPA Local Planning Authon NP National Park RPG Registered Park and 0 SM Scheduled Monumen UA Unitary Authority WHS World Heritage Site
 - Conservation Area Listed Building Local Planning Authority National Park Registered Park and Garden Scheduled Monument

HERITAGE AT RISK 2022 / NORTH EAST AND YORKSHIRE / RYEDALE / SCARBOROUGH

	SITE NAME:	Ebberston Hall, Ebberston and Yedingham	Gardens with water features (c1718) integral to the design of Ebberston Hall and views of the wider landscape from it.
	DESIGNATION:	Registered Park and Garden grade II*, 5 LBs, 2 SMs	Stepped cascade water features (listed grade II*) are in need of consolidation and repair.
	CONDITION:	Generally satisfactory but with significant localised problems	
and the second	VULNERABILITY:	Medium	
	TREND:	Declining	
and	NEW ENTRY?:	No	
	OWNER TYPE:	Private	
	LIST ENTRY NUMBER:	1001062	Contact: Chris Mayes 0191 4031646

SCARBOROUGH

© Historic Englar

	SITE NAME:	15 and 16, St Hildas Terrace, Whitby	Pair of late C18 houses, three storeys, designed to look like a single mansion with a central pediment and columned
	DESIGNATION:	Listed Building grade II*, CA	porch. Brick with stone dressings and Adamish details. Part of a fine terrace of houses. Number 15 has been declining
	CONDITION:	Very bad	for some years and is now in very poor condition. The local authority have been in contact with the owner.
	OCCUPANCY:	Part occupied/part in use	iocal additionty have been in contact with the owner.
	PRIORITY CATEGORY:	A (A)	
	OWNER TYPE:	Private, multiple owners	
© Historic England	LIST ENTRY NUMBER:	1253878	Contact: Giles Proctor 01904 601981



LA	SITE NAME:	Church of St Martin, Main Street, Seamer	Substantial C12 church with later medieval alterations. Nave roof re-covered and nave south wall repaired with a
	DESIGNATION:	Listed Place of Worship grade I, CA	National Lottery Heritage Fund and Historic England Repair Grant for Places of Worship in 2011. The chancel roof has recently been re-covered, but repairs are still
	CONDITION:	Fair	needed to the chancel stonework.
	PRIORITY CATEGORY:	C (C)	
	OWNER TYPE:	Religious organisation	
	LIST ENTRY NUMBER:	1316472	Contact: Giles Proctor 01904 601981

© Historic England



	SITE NAME:	Glaisdale Head Methodist Church and walls, Glaisdale, Scarborough	Small Georgian Methodist chapel in a moorland setti Gothic sash windows and original benches. The roof covering is deteriorating and the interior is damp - th	
	DESIGNATION:	Listed Place of Worship grade II	chapel is built into the hillside.	
	CONDITION:	Poor		
	PRIORITY CATEGORY:	C (C)		
	OWNER TYPE:	Religious organisation		
No.	LIST ENTRY NUMBER:	1148582	Contact: Giles Proctor 01904 601981	

© Historic England

SITE NAME: Round barrow 460m south of Oliver's Mount Farm				
SHE WILL.	Round barrow room south of Oliver's Mount Fam			
DESIGNATION:	Scheduled Monument	LIST ENTRY NUMBER:	1021233	
CONDITION:	Extensive significant problems	TREND:	Declining	
PRINCIPAL VULNERABILITY:	Arable ploughing	NEW ENTRY?:	No	
OWNER TYPE:	Private	CONTACT:	Richard Butterfield 01904 601995	

PRIORITY CATEGORIES

Immediate risk of further rapid deterioration or loss of fabric; no А

- Immediate risk of further rapid deterioration or loss of fabric; solution agreed but not yet В implemented.
- C Slow decay; no solution agreed.

 D Slow decay; solution agreed but F not yet implemented.
 E Under repair or in fair to good repair, but no user identified; or under threat of vacancy with no obvious new user (applicable only to buildings capable of beneficial use) use).

Repair scheme in progress and (where applicable) end use or user identified; or functionally redundant buildings with new use agreed but not yet implemented.

NOTE Last year's priority category is shown in brackets (otherwise, New Entry is noted).

ABBREVIATIONS

- CA LB LPA NP RPG SM
- Conservation Area Listed Building Local Planning Authority National Park Registered Park and Garden Scheduled Monument

UA Unitary Authority WHS World Heritage Site

HERITAGE AT RISK 2022 / NORTH EAST AND YORKSHIRE / SCARBOROUGH

SITE NAME:	Three barrows at Seamer Beacon and the ruins of	Baron Albert's Tov	ver
DESIGNATION:	Scheduled Monument	LIST ENTRY NUMBER:	1008486
CONDITION:	Generally satisfactory but with significant localised problems	TREND:	Declining
PRINCIPAL VULNERABILITY: Plant growth		NEW ENTRY?:	No
OWNER TYPE:	Local authority	CONTACT:	Richard Butterfield 01904 601995
SITE NAME:	Bowl barrow 920m north of Betton Farm, East Ay	ton	
DESIGNATION:	Scheduled Monument	LIST ENTRY NUMBER:	1008129
CONDITION:	Extensive significant problems	TREND:	Declining
PRINCIPAL VULNERABILITY:	Arable ploughing	NEW ENTRY?:	No
OWNER TYPE:	Private	CONTACT:	Richard Butterfield 01904 601995
SITE NAME:	Roman signal station, Carr Naze, Filey		
DESIGNATION:	Scheduled Monument	LIST ENTRY NUMBER:	1004187
CONDITION:	Extensive significant problems	TREND:	Declining
PRINCIPAL VULNERABILITY:	Coastal erosion	NEW ENTRY?:	No
OWNER TYPE:	Local authority	CONTACT:	Nicky Brown 01904 601985
SITE NAME:	Round barrow on Flixton Wold, Folkton		
DESIGNATION:	Scheduled Monument	LIST ENTRY NUMBER:	1004113
CONDITION:	Extensive significant problems	TREND:	Declining
PRINCIPAL VULNERABILITY:	PAL VULNERABILITY: Arable ploughing		No
OWNER TYPE:	Private	CONTACT:	Nicky Brown 01904 601985
SITE NAME:	Round barrow on Flotmanby Brow, Folkton		
DESIGNATION:	Scheduled Monument	LIST ENTRY NUMBER:	1004096
CONDITION:	Unknown	TREND:	Unknown
PRINCIPAL VULNERABILITY:	Arable ploughing	NEW ENTRY?:	No
OWNER TYPE:	Private	CONTACT:	Nicky Brown 01904 601985
SITE NAME:	Round barrow south of Long Plantation, Folkton		
DESIGNATION:	Scheduled Monument	LIST ENTRY NUMBER:	1004539
CONDITION:	Extensive significant problems	TREND:	Declining
PRINCIPAL VULNERABILITY:	Arable ploughing	NEW ENTRY?:	No
OWNER TYPE:	Private	CONTACT:	Nicky Brown 01904 601985
SITE NAME:	Round barrow south of Grange Farm, Hunmanby		
DESIGNATION:	Scheduled Monument	LIST ENTRY NUMBER:	1004093
CONDITION:	Extensive significant problems	TREND:	Declining
PRINCIPAL VULNERABILITY:	Arable ploughing	NEW ENTRY?:	No
OWNER TYPE:	Private	CONTACT:	Nicky Brown 01904 601985
SITE NAME:	Section of linear earthwork on Seamer Moor Hill,	Seamer	
DESIGNATION:	Scheduled Monument	LIST ENTRY NUMBER:	1008135
CONDITION:	Generally satisfactory but with significant localised problems	TREND:	Stable
PRINCIPAL VULNERABILITY:	Bracken	NEW ENTRY?:	No
OWNER TYPE:	Government or agency	CONTACT:	Richard Butterfield 01904 601995

PRIORITY CATEGORIES

Immediate risk of further rapid deterioration or loss of fabric; no А

Immediate risk of further rapid deterioration or loss of fabric; solution agreed but not yet В

implemented. C Slow decay; no solution agreed.

 D Slow decay; solution agreed but F not yet implemented.
 E Under repair or in fair to good repair, but no user identified; or under threat of vacancy with no obvious new user (applicable only to buildings capable of beneficial use) use).

Repair scheme in progress and (where applicable) end use or user identified; or functionally redundant buildings with new use agreed but not yet implemented.

NOTE Last year's priority category is shown in brackets (otherwise, New Entry is noted).

ABBREVIATIONS

CA Conservation Area LB Listed Building LPA Local Planning Authon NP National Park RPG Registered Park and 0 SM Scheduled Monumen UA Unitary Authority WHS World Heritage Site Conservation Area Listed Building Local Planning Authority National Park Registered Park and Garden Scheduled Monument

HERITAGE AT RISK 2022 / NORTH EAST AND YORKSHIRE / SCARBOROUGH

SITE NAME:	Star Carr Early Mesolithic settlement site, 960m NNW of Woodhouse Farm, Seamer				
DESIGNATION:	Scheduled Monument		LIST ENTRY NUMBER:	1401425	
CONDITION:	Extensive significa	Extensive significant problems		Declining	
PRINCIPAL VULNERABILITY:	Drainage/dewatering		NEW ENTRY?:	No	
OWNER TYPE:	Private		CONTACT:	Nicky Brown 01904 601985	
	SITE NAME: Valley Gardens and South Cliff Gardens		Public gardens, comprising a series of seaside walks and gardens with features from the mid-C19 to the 1930s		
-	DESIGNATION:	Registered Park and Garden grade II, 7 LBs, part in CA	tory but with		
AL	CONDITION:	Generally satisfactory but with minor localised problems			
	VULNERABILITY:	Medium	grant to restore :	substantial elements of the park.	
	TREND:	Improving	Restoration and implemented.	cliff stabilisation works have also been	
© Historic England	NEW ENTRY?:	No			
	OWNER TYPE:	Mixed, multiple owners			
	LIST ENTRY NUMBER:	1001528	Contact: Chris M	1ayes 0191 4031646	
SITE NAME:	Cayton				
DESIGNATION:	Conservation Ar	ea, 2 LBs	NEW ENTRY ?:	No	
CONDITION:	Poor		TREND:	Deteriorating	
VULNERABILITY:	High		CONTACT:	Conservation Officer (LPA) 01723 383685	
SITE NAME:	Dean Road / Mai	nor Road Cemetery			
DESIGNATION:	Conservation Ar	ea, part in RPG grade II	NEW ENTRY ?:	No	
CONDITION:	Very bad		TREND:	Improving	
VULNERABILITY:	Medium		CONTACT:	Scarborough BC Planning Dept 01723 384302	
SITE NAME:	Falsgrave				
DESIGNATION:	Conservation Ar	ea, 22 LBs	NEW ENTRY?:	No	
CONDITION:	Fair		TREND:	Deteriorating	
VULNERABILITY:	Medium		CONTACT:	Scarborough BC Planning Dept 01723 384302	
SITE NAME:	Flixton				
DESIGNATION:	Conservation Ar	ea, 5 LBs	NEW ENTRY?:	No	
CONDITION:	Poor		TREND:	Deteriorating	
VULNERABILITY:	High		CONTACT:	Scarborough BC Planning Dept 01723 384302	
SITE NAME:	Scarborough				
DESIGNATION:	Conservation Ar	ea, 273 LBs, 2 RPGs, 2 SMs	NEW ENTRY ?:	No	
CONDITION:	Poor		TREND:	Deteriorating	
VULNERABILITY:	High		CONTACT:	Scarborough BC Planning Dept 01723 384302	

PRIORITY CATEGORIES

Immediate risk of further rapid deterioration or loss of fabric; no А

- Immediate risk of further rapid deterioration or loss of fabric; solution agreed but not yet В implemented. C Slow decay; no solution agreed.

 D Slow decay; solution agreed but F not yet implemented.
 E Under repair or in fair to good repair, but no user identified; or under threat of vacancy with no obvious new user (applicable only to buildings capable of beneficial use) use).

Repair scheme in progress and (where applicable) end use or user identified; or functionally redundant buildings with new use agreed but not yet implemented.

NOTE Last year's priority category is shown in brackets (otherwise, New Entry is noted).

- CA Conservation Area LB Listed Building LPA Local Planning Authon NP National Park RPG Registered Park and 0 SM Scheduled Monumen UA Unitary Authority WHS World Heritage Site Conservation Area Listed Building Local Planning Authority National Park Registered Park and Garden Scheduled Monument

SELBY



Former chapel with C15 origins, with C16 rebuilding to the SITE NAME: Chapel to Huddleston Hall (now barn), west of house, Laith Staid Lane, Huddleston east and later alterations. The building is disused and the roof coverings are in need of repair, resulting in water ingress to the interior. with Newthorpe DESIGNATION: Listed Building grade II* CONDITION: Fair OCCUPANCY: Vacant/not in use PRIORITY CATEGORY: C (C) OWNER TYPE: Private LIST ENTRY NUMBER: 1167970 Contact: Giles Proctor 01904 601981



	SITE NAME:	Huddleston Hall, Laith Staid Lane, Huddleston with Newthorpe	Late C16 manor house, now used as a farmhouse. The roofs are in poor condition resulting in water ingress to the interior, and there is some decaying stonework. Some
	DESIGNATION:	Listed Building grade II*	urgently required repairs have been carried out to the roofs.
	CONDITION:	Poor	
	OCCUPANCY:	Part occupied/part in use	
	PRIORITY CATEGORY:	C (C)	
5	OWNER TYPE:	Private	
	LIST ENTRY NUMBER:	1167923	Contact: Giles Proctor 01904 601981

© Historic England

© Historic England

© Historic England



Stables of the late CI6 with CI9 additions and alterations. SITE NAME: Stables to Huddleston Hall, south east of house, Laith Staid The roof coverings have some missing tiles. Lane, Huddleston with Newthorpe DESIGNATION: Listed Building grade II* CONDITION: Fair OCCUPANCY: Part occupied/part in use PRIORITY CATEGORY: C (C) OWNER TYPE: Private LIST ENTRY NUMBER: 1167953 Contact: Giles Proctor 01904 601981



A THE MAN	SITE NAME:	Abbot's Staith Buildings, Water Lane, Selby	C15 or early-C16, two storey 'H' shaped plan warehouse built for Selby Abbey. Mainly of magnesian limestone ashlar
	DESIGNATION:	Scheduled Monument and Listed Building grade II*, CA	with some brick, under a modern roof. The building is in poor condition, but Historic England supported the cost of some repairs to the roof in 2019. Discussions with the
	CONDITION:	Fair	owner, a local community group and Selby District Council are on-going regarding the longer term future of the
1	OCCUPANCY:	Part occupied/part in use	building.
1-2	PRIORITY CATEGORY:	C (C)	
and the second s	OWNER TYPE:	Private	
	LIST ENTRY NUMBER:	1004181 and 1167663	Contact: Nicky Brown 01904 601985

© Selby District Council

PRIORITY CATEGORIES

Immediate risk of further rapid deterioration or loss of fabric; no А

D

Е

- solution agreed. Immediate risk of further rapid deterioration or loss of fabric; В solution agreed but not yet implemented.
- C Slow decay; no solution agreed.
- Slow decay; solution agreed but $\ \ F$ not yet implemented.

Under repair or in fair to good repair, but no user identified; or under threat of vacancy with no obvious new user (applicable only to buildings capable of beneficial use).

Repair scheme in progress and (where applicable) end use or user identified; or functionally redundant buildings with new use agreed but not yet implemented.

NOTE Last year's priority category is shown in brackets (otherwise, New Entry is noted).

- LB
- LPA
- Conservation Area Listed Building Local Planning Authority National Park NP
- RPG Registered Park and Garden Scheduled Monument
- SM
- UA WHS Unitary Authority World Heritage Site
- 86

	SITE NAME:	Church of St Edward, Church Street, Brotherton	Church of 1842 by Pritchett of York, of sandstone with cast-iron windows. Some of the stonework is suffering
	DESIGNATION:	Listed Place of Worship grade II	from extensive erosion, particularly to the tower and the south elevation. The tower roof was also in poor
A DESCRIPTION OF THE OWNER	CONDITION:	Poor	condition. A first phase of work to repair the tower, funded by the National Lottery Heritage Fund Grants for
A 4.114	PRIORITY CATEGORY:	C (C)	Places of Worship scheme, was completed in 2018. A
	OWNER TYPE:	Religious organisation	further phase of work is required to return the parapets to good condition.
	LIST ENTRY NUMBER:	1132452	Contact: Bryan Davies 01904 601867

© Historic England

SITE NAME:	St Andrew's College and moat, 440m north east of	f College Farm, Aca	ister Selby
DESIGNATION:	Scheduled Monument	LIST ENTRY NUMBER:	1017457
CONDITION:	Generally satisfactory but with minor localised problems	TREND:	Stable
PRINCIPAL VULNERABILITY:	Animal burrowing - moderate	NEW ENTRY?:	No
OWNER TYPE:	Private	CONTACT:	Nicky Brown 01904 601985
SITE NAME:	Mote Hill: a moated site, two fishponds and part of Appleton Roebuck	f an adjacent field sy	ystem 500m west of Nun Appleton Hal
DESIGNATION:	Scheduled Monument	LIST ENTRY NUMBER:	1008229
CONDITION:	Generally satisfactory but with significant localised problems	TREND:	Unknown
PRINCIPAL VULNERABILITY:	Drainage/dewatering	NEW ENTRY?:	No
OWNER TYPE:	Private	CONTACT:	Nicky Brown 01904 601985
SITE NAME:	Catterton Hall moated site and adjacent building pl	latform, Catterton	
DESIGNATION:	Scheduled Monument	LIST ENTRY NUMBER:	1017456
CONDITION:	Generally satisfactory but with significant localised problems	TREND:	Declining
PRINCIPAL VULNERABILITY:	Drainage/dewatering	NEW ENTRY?:	No
OWNER TYPE:	Private	CONTACT:	Nicky Brown 01904 601985
SITE NAME:	Castle Hill moated site, 350m south of St Peter and	d St Paul's Church,	Drax
DESIGNATION:	Scheduled Monument	LIST ENTRY NUMBER:	1017455
CONDITION:	Generally satisfactory but with significant localised problems	TREND:	Stable
PRINCIPAL VULNERABILITY:	Drainage/dewatering	NEW ENTRY ?:	No
OWNER TYPE:	Private	CONTACT:	Nicky Brown 01904 601985
SITE NAME:	Scurff Hall moated site, Newland		
DESIGNATION:	Scheduled Monument	LIST ENTRY NUMBER:	1017485
CONDITION:	Generally satisfactory but with significant localised problems	TREND:	Unknown
PRINCIPAL VULNERABILITY:	Drainage/dewatering	NEW ENTRY?:	No
OWNER TYPE:	Private	CONTACT:	Nicky Brown 01904 601985
SITE NAME:	Toulston medieval village, manor house site and ea	rly garden earthwo	rks, Newton Kyme cum Toulston
DESIGNATION:	Scheduled Monument	LIST ENTRY NUMBER:	1017922
CONDITION:	Generally satisfactory but with minor localised problems	TREND:	Stable
	Permitted development	NEW ENTRY ?:	No
PRINCIPAL VULNERABILITY:			

PRIORITY CATEGORIES

Immediate risk of further rapid deterioration or loss of fabric; no А

Immediate risk of further rapid deterioration or loss of fabric; solution agreed but not yet В

implemented. C Slow decay; no solution agreed.

use).

D Slow decay; solution agreed but F not yet implemented.
 E Under repair or in fair to good repair, but no user identified; or under threat of vacancy with no obvious new user (applicable only to buildings capable of beneficial use)

Repair scheme in progress and (where applicable) end use or user identified; or functionally redundant buildings with new use agreed but not yet implemented.

NOTE Last year's priority category is shown in brackets (otherwise, New Entry is noted).

- CA Conservation Area LB Listed Building LPA Local Planning Authon NP National Park RPG Registered Park and 0 SM Scheduled Monumen UA Unitary Authority WHS World Heritage Site Conservation Area Listed Building Local Planning Authority National Park Registered Park and Garden Scheduled Monument

SITE NAME:	Two Roman forts, two Roman camps, vicus, Iron A monument west of Newton Kyme, Newton Kyme	Age enclosure, Bror cum Toulston	nze Age barrows and Neolithic heng	
DESIGNATION:	Scheduled Monument	LIST ENTRY NUMBER:	1017693	
CONDITION:	Extensive significant problems	TREND:	Declining	
PRINCIPAL VULNERABILITY:	Arable ploughing	NEW ENTRY?:	No	
OWNER TYPE:	Private	CONTACT:	Nicky Brown 01904 601985	
SITE NAME:	Paradise Lodge moated site and grange of the Prior	r of Bolton, Ryther	cum Ossendyke	
DESIGNATION:	Scheduled Monument	LIST ENTRY NUMBER:	1008225	
CONDITION:	Generally satisfactory but with significant localised problems	TREND:	Declining	
PRINCIPAL VULNERABILITY:	Drainage/dewatering	NEW ENTRY?:	No	
OWNER TYPE:	Local authority	CONTACT:	Nicky Brown 01904 601985	
SITE NAME:	Thorpe Hall moated monastic grange, Selby			
DESIGNATION:	Scheduled Monument, LB grade II	LIST ENTRY NUMBER:	1017460	
CONDITION:	Generally satisfactory but with minor localised problems	TREND:	Unknown	
PRINCIPAL VULNERABILITY:	Drainage/dewatering	NEW ENTRY?:	No	
OWNER TYPE:	Private CONTACT:		Nicky Brown 01904 601985	
SITE NAME:	Danes Hills square barrow cemetery on Crook Mo	oor, Skipwith		
DESIGNATION:	Scheduled Monument	LIST ENTRY NUMBER:	1016619	
CONDITION:	Generally satisfactory but with significant localised problems	TREND:	Declining	
PRINCIPAL VULNERABILITY:	Plant growth	NEW ENTRY?:	No	
OWNER TYPE:	Private	CONTACT:	Nicky Brown 01904 601985	
SITE NAME:	Moated site and fishpond 140m south of St Helen's	Church, Skipwith		
DESIGNATION:	Scheduled Monument	LIST ENTRY NUMBER:	1015543	
CONDITION:	Generally satisfactory but with significant localised problems	TREND:	Improving	
PRINCIPAL VULNERABILITY:	Drainage/dewatering	NEW ENTRY?:	No	
OWNER TYPE:	Private	CONTACT:	Nicky Brown 01904 601985	
SITE NAME:	Round barrow on Skipwith Common, 800m south	east of Adamson F	arm, Skipwith	
DESIGNATION:	Scheduled Monument	LIST ENTRY NUMBER:	1018604	
CONDITION:	Generally unsatisfactory with major localised problems	TREND:	Declining	
PRINCIPAL VULNERABILITY:	Plant growth	NEW ENTRY?:	No	
OWNER TYPE:	Private	CONTACT:	Nicky Brown 01904 601985	
SITE NAME:	Round barrow on Skipwith Common, 810m south	of Skipwith Churcl	h, Skipwith	
DESIGNATION:	Scheduled Monument	LIST ENTRY NUMBER:	1018601	
CONDITION:	Generally unsatisfactory with major localised problems	TREND:	Declining	
PRINCIPAL VULNERABILITY:	Plant growth	NEW ENTRY?:	No	
OWNER TYPE:	Private	CONTACT:	Nicky Brown 01904 601985	

PRIORITY CATEGORIES

Immediate risk of further rapid deterioration or loss of fabric; no А

- Immediate risk of further rapid deterioration or loss of fabric; solution agreed but not yet В
- implemented. C Slow decay; no solution agreed.

 D Slow decay; solution agreed but F not yet implemented.
 E Under repair or in fair to good repair, but no user identified; or under threat of vacancy with no obvious new user (applicable only to buildings capable of beneficial use) use).

Repair scheme in progress and (where applicable) end use or user identified; or functionally redundant buildings with new use agreed but not yet implemented.

NOTE Last year's priority category is shown in brackets (otherwise, New Entry is noted).

- CA Conservation Area LB Listed Building LPA Local Planning Authon NP National Park RPG Registered Park and 0 SM Scheduled Monumen UA Unitary Authority WHS World Heritage Site Conservation Area Listed Building Local Planning Authority National Park Registered Park and Garden Scheduled Monument

HERITAGE AT RISK 2022 / NORTH EAST AND YORKSHIRE / SELBY / YORKSHIRE DALES (NP)

SITE NAME:	Round barrow on Skipwith Common, 830m south	east of Adamson F	arm, Skipwith		
DESIGNATION:	Scheduled Monument	LIST ENTRY NUMBER:	1018605		
CONDITION:	Generally unsatisfactory with major localised problems	TREND:	Declining		
PRINCIPAL VULNERABILITY:	Plant growth	NEW ENTRY?:	No		
OWNER TYPE:	Private	CONTACT:	Nicky Brown 01904 601985		
SITE NAME:	Danes Hills square barrow cemetery, 300m south	of Adamson Farm,	Skipwith / Riccall		
DESIGNATION:	Scheduled Monument	LIST ENTRY NUMBER:	1018603		
CONDITION:	Generally unsatisfactory with major localised problems	TREND:	Stable		
PRINCIPAL VULNERABILITY:	Plant growth	NEW ENTRY ?:	No		
OWNER TYPE:	Private	CONTACT:	Nicky Brown 01904 601985		
SITE NAME:	Steeton Hall medieval magnate's residence and manorial centre, South Milford				
DESIGNATION:	Scheduled Monument, 3 LBs	LIST ENTRY NUMBER:	1015504		
CONDITION:	Generally satisfactory but with significant localised problems	TREND:	Declining		
PRINCIPAL VULNERABILITY:	Permitted development	NEW ENTRY ?:	No		
OWNER TYPE:	Private	CONTACT:	Nicky Brown 01904 601985		
SITE NAME:	Selby, Armoury Road and Brook Street, Selby				
DESIGNATION:	Conservation Area, LB grade II	NEW ENTRY?:	No		
CONDITION:	Very bad	TREND:	No significant change		
VULNERABILITY:	High	CONTACT:	Anne Sims (LPA) 01757 705101		
SITE NAME:	Selby, Millgate, Selby				
DESIGNATION:	Conservation Area, 11 LBs	NEW ENTRY?:	No		
CONDITION:	Poor	TREND:	No significant change		
VULNERABILITY:	High	CONTACT:	Anne Sims (LPA) 01757 705101		

YORKSHIRE DALES (NP)

e Historic England	SITE NAME:	Lodge Hall, Ingman Lodge Road, Selside, Horton in Ribblesdale, Craven	Farmhouse dated 1687. Structural cracks to main (east) front and bulge on north side. Roof leaks, with attendant decay. Integral part of a working farm.
	DESIGNATION:	Listed Building grade II*	
	CONDITION:	Poor	
	OCCUPANCY:	Part occupied/part in use	
	PRIORITY CATEGORY:	C (C)	
	OWNER TYPE:	Private	
	LIST ENTRY NUMBER:	1289489	Contact: Giles Proctor 01904 601981



	SITE NAME:	Nappa Hall, Askrigg, Richmondshire	A fortified manor house built in 1459 for James Metcalf. A wing was added in C17. Most of the medieval portion has
R. 2	DESIGNATION:	Listed Building grade I	not been occupied for some years. The roof of the west tower has leaked and the floor is in a rotten and dangerous
A.S.	CONDITION:	Poor	state. The roof coverings over the great hall and the south east wing are in poor condition, although roof repairs are
	OCCUPANCY:	Vacant/not in use	proposed by the owner. Proposals for the repair and reuse
	PRIORITY CATEGORY:	D (D)	of the hall have received Listed Building Consent.
1	OWNER TYPE:	Private	
	LIST ENTRY NUMBER:	1157398	Contact: Giles Proctor 01904 601981

© Historic England

PRIORITY CATEGORIES

- A Immediate risk of further rapid deterioration or loss of fabric; no
- Immediate risk of further rapid deterioration or loss of fabric; solution agreed but not yet В implemented.
- C Slow decay; no solution agreed.
- D Slow decay; solution agreed but F not yet implemented.
 E Under repair or in fair to good repair, but no user identified; or under threat of vacancy with no obvious new user (applicable only to buildings capable of beneficial use) use).

Repair scheme in progress and (where applicable) end use or user identified; or functionally redundant buildings with new use agreed but not yet implemented.

NOTE Last year's priority category is shown in brackets (otherwise, New Entry is noted).

- CA Conservation Area LB Listed Building LPA Local Planning Authon NP National Park RPG Registered Park and 0 SM Scheduled Monumen UA Unitary Authority WHS World Heritage Site Conservation Area Listed Building Local Planning Authority National Park Registered Park and Garden Scheduled Monument

HERITAGE AT RISK 2022 / NORTH EAST AND YORKSHIRE / YORKSHIRE DALES (NP)

1	SITE NAME:	Low Whita (Bells) Farm (East), Grinton, Richmondshire	Remarkable survival of multiple pre-1700 dwellings for by the subdivision of an earlier farmstead. Alterations r to the buildings, particularly through the C18 and C19,
	DESIGNATION:	Listed Building grade II*, CA	illustrate changing vernacular construction and architecture
-	CONDITION:	Poor	over time. Evidence of a mid-C19 butter factory, a rare survival of a vernacular, small-scale commercial dairy. The
	OCCUPANCY:	Vacant/not in use	buildings have been disused for some years and are in poor
	PRIORITY CATEGORY:	D (D)	condition, although a scheme for reoccupation has been approved and details to meet planning conditions have
	OWNER TYPE:	Private	been submitted.
	LIST ENTRY NUMBER:	1463837	Contact: Giles Proctor 01904 601981

© YDNP

© YDNPA

SIT	SITE NAME:	Low Whita (Bells) Farm (West), Grinton, Richmondshire	Remarkable survival of multiple pre-1700 dwellings formed by the subdivision of an earlier farmstead. Alterations made
	DESIGNATION:	Listed Building grade II*, CA	to the buildings through the C17 and C18 illustrate changing vernacular construction and architecture over
	CONDITION:	Poor	time. The survival of features such as the 1680 inscribed lintel and daisy-wheel marks, which are likely to be
14 . p . 1	OCCUPANCY:	Vacant/not in use	apotropaic symbols from around 1700, are of interest. The
	PRIORITY CATEGORY:	D (D)	buildings have been unoccupied for many years and are in poor condition. A scheme for reoccupation as a dwelling
A STATE OF	OWNER TYPE:	Private	has been approved and details to meet planning conditions have been submitted.
	LIST ENTRY NUMBER:	1462332	Contact: Giles Proctor 01904 601981

ALC: NO	SITE NAME:	Church of Holy Trinity, Melbecks, Richmondshire	A small early C19 church, set in Swaledale. Grant-aided repairs to the windows, under the National Lottery
A	DESIGNATION:	Listed Place of Worship grade II	Heritage Fund Grants for Places of Worship scheme, were completed in 2016. The west wall continues to suffer from
F	CONDITION:	Fair	severe water penetration - an unsuccessful application to the National Lottery Heritage Fund Grants for Places of
LA	PRIORITY CATEGORY:	C (C)	Worship was made in 2017. The parish is now considering
AL.	OWNER TYPE:	Religious organisation	how it might cover the cost of work through fundraising and applications to grant-giving trusts.
	LIST ENTRY NUMBER:	3 863	Contact: Giles Proctor 01904 601981

© Historic England

SITE NAME:	Kinsey Cave, Giggleswick Scar, Giggleswick, Craver	ı	
DESIGNATION:	Scheduled Monument	LIST ENTRY NUMBER:	1010295
CONDITION:	Extensive significant problems	TREND:	Declining
PRINCIPAL VULNERABILITY:	Animal burrowing - Badger - extensive	NEW ENTRY?:	No
OWNER TYPE:	Private	CONTACT:	Nicky Brown 01904 601985
SITE NAME:	Unenclosed prehistoric hut circle settlement and as Hebden, Craven	ssociated field syste	em and cremation cemetery at Blea Gill,
DESIGNATION:	Scheduled Monument	LIST ENTRY NUMBER:	1018689
CONDITION:	Generally unsatisfactory with major localised problems	TREND:	Declining
PRINCIPAL VULNERABILITY:	Bracken	NEW ENTRY?:	No
OWNER TYPE:	Commercial company, multiple owners	CONTACT:	Nicky Brown 01904 601985
SITE NAME:	Meal Bank Quarry Hoffmann kiln, quarry and lime v	works, Ingleton, Cr	raven
DESIGNATION:	Scheduled Monument	LIST ENTRY NUMBER:	1020889
CONDITION:	Generally unsatisfactory with major localised problems	TREND:	Declining
PRINCIPAL VULNERABILITY:	Collapse	NEW ENTRY ?:	Νο
	Compse		

PRIORITY CATEGORIES

Immediate risk of further rapid deterioration or loss of fabric; no А

Immediate risk of further rapid deterioration or loss of fabric; solution agreed but not yet В

implemented. C Slow decay; no solution agreed.

 D Slow decay; solution agreed but F not yet implemented.
 E Under repair or in fair to good repair, but no user identified; or under threat of vacancy with no obvious new user (applicable only to buildings capable of beneficial use) use).

Repair scheme in progress and (where applicable) end use or user identified; or functionally redundant buildings with new use agreed but not yet implemented.

NOTE Last year's priority category is shown in brackets (otherwise, New Entry is noted).

- CA Conservation Area LB Listed Building LPA Local Planning Authon NP National Park RPG Registered Park and 0 SM Scheduled Monumen UA Unitary Authority WHS World Heritage Site
 - Conservation Area Listed Building Local Planning Authority National Park Registered Park and Garden Scheduled Monument

HERITAGE AT RISK 2022 / NORTH EAST AND YORKSHIRE / YORKSHIRE DALES (NP)

SITE NAME:	Large univallate hillfort on Ingleborough Hill, Inglet	on / Clapham cum	Newby, Craven			
DESIGNATION:	Scheduled Monument	LIST ENTRY NUMBER:	1008876			
CONDITION:	Generally unsatisfactory with major localised problems					
PRINCIPAL VULNERABILITY:	Visitor erosion - extensive	NEW ENTRY?:	No			
OWNER TYPE:	Private	CONTACT:	Nicky Brown 01904 601985			
SITE NAME:	Grinton ore hearth lead smelt mill, flue, fuel store	and associated eart	hworks, Grinton, Richmondshire			
DESIGNATION:	Scheduled Monument, 3 LBs	LIST ENTRY NUMBER:	1016203			
CONDITION:	Generally unsatisfactory with major localised problems	TREND:	Declining			
PRINCIPAL VULNERABILITY:	Collapse	NEW ENTRY?:	No			
OWNER TYPE:	Private	CONTACT:	Richard Butterfield 01904 601995			
SITE NAME:	Marrick ore hearth lead smeltmill, Marrick, Richmo	Marrick ore hearth lead smeltmill, Marrick, Richmondshire				
DESIGNATION:	Scheduled Monument, 2 LBs	LIST ENTRY NUMBER:	1015824			
CONDITION:	Generally satisfactory but with significant localised problems	TREND:	Improving			
PRINCIPAL VULNERABILITY:	Dumping	NEW ENTRY?:	No			
OWNER TYPE:	Private	CONTACT:	Nicky Brown 01904 601985			
SITE NAME:	Littondale barns and walls, Halton Gill / Hawkswic	k / Litton / Arncliffe	e / Conistone with Kilnsey, Craven			
DESIGNATION:	Conservation Area, 58 LBs, 3 SMs	NEW ENTRY ?:	No			
CONDITION:	Poor	TREND:	Deteriorating			
VULNERABILITY:	Medium	CONTACT:	Miles Johnson (LPA) 01969 652361			
SITE NAME:	Swaledale and Arkengarthdale barns and walls, Mu Grinton / Marrick / Melbecks, Richmondshire	ker / Reeth, Fremin	gton and Healaugh / Arkengarthdale /			
DESIGNATION:	Conservation Area, 138 LBs, 9 SMs	NEW ENTRY?:	No			
CONDITION:	Very bad	TREND:	Deteriorating			
VULNERABILITY:	Low	CONTACT:	Miles Johnson (LPA) 01969 652361			

CUMBRIA



SITE NAME:	Smardale Gill Lime Kilns, Smardale, Crosby Garrett, Eden	Remains o two kilns a
DESIGNATION:	Scheduled Monument and Listed Building grade II	The right h problems v railway em
CONDITION:	Very bad	Lottery He within the
OCCUPANCY:	N/A	with funds
PRIORITY CATEGORY:	D (D)	
OWNER TYPE:	Charity (heritage)	
LIST ENTRY NUMBER:	1021107 and 1145018	Contact: N

of a major mid-C19 lime production centre, with and related engine house and railway structures. hand wall of the furnace is bulging and there are with the stability of the retaining walls of the nbankments. The site is included in a National leritage Funded landscape partnership project Porkshire Dales National Park extension area s set aside for consolidation work.

Nicky Brown 01904 601985

PRIORITY CATEGORIES

Immediate risk of further rapid deterioration or loss of fabric; no А

Е

- solution agreed. Immediate risk of further rapid deterioration or loss of fabric; В solution agreed but not yet implemented.
- C Slow decay; no solution agreed.

D Slow decay; solution agreed but F not yet implemented.

Under repair or in fair to good repair, but no user identified; or under threat of vacancy with no obvious new user (applicable only to buildings capable of beneficial use).

Repair scheme in progress and (where applicable) end use or user identified; or functionally redundant buildings with new use agreed but not yet implemented.

NOTE Last year's priority category is shown in brackets (otherwise, New Entry is noted).

- CA LB
- LPA
- Conservation Area Listed Building Local Planning Authority National Park NP RPG
- Registered Park and Garden Scheduled Monument SM
- UA Unitary Authority WHS World Heritage Site

HERITAGE AT RISK 2022 / NORTH EAST AND YORKSHIRE / YORKSHIRE DALES (NP)

	SITE NAME:	Lammerside Castle, Wharton, Eden	Collapse of facing stone and rubble core has been c by frost action, root action and stock. Mature trees growing out of the walls. Deterioration has accelera during the past couple of years. Requires major consolidation works. Historic England are in discuss		
RA	DESIGNATION:	Scheduled Monument and Listed Building grade II			
the stand	CONDITION:	Very bad			
	OCCUPANCY:	N/A	with the Yorkshire Dales National Park Authority to look into funding opportunities to undertake recording and		
	PRIORITY CATEGORY: A (A)		consolidation.	consolidation.	
The Area and	OWNER TYPE:	Private			
∋ Historic England	LIST ENTRY NUMBER:	1019580 and 1145017	Contact: Nicky E	Brown 01904 601985	
	SITE NAME:	High Hall Farmhouse including cartshed, Dent, South Lakeland	C17 farmhouse once owned by Richard Trotter, who he the Dent "statesmen" to purchase the manor of Dent fr		
MAL A	DESIGNATION:	Listed Building grade II*	the crown in 167 collapsing.	0. Part occupied, partially derelict and	
	CONDITION:	Very bad	P0-		
	OCCUPANCY:	Part occupied/part in use			
前次 持 上記	PRIORITY CATEGORY:	A (A)			
	OWNER TYPE:	Private			
) Historic England	LIST ENTRY NUMBER:	LIST ENTRY NUMBER: 1383893		Contact: Giles Proctor 01904 601981	
SITE NAME:	Bowl barrow 20	metres east of Ravens' Gill, Crosby	Ravensworth, Ed	en	
DESIGNATION:	Scheduled Monur	ment	LIST ENTRY NUMBER:	1007603	
CONDITION:	Generally unsatist problems	factory with major localised	TREND:	Declining	
PRINCIPAL VULNERABILITY:	Stock erosion - e	xtensive	NEW ENTRY?:	No	
OWNER TYPE:	Private		CONTACT:	Nicky Brown 01904 601985	
SITE NAME:	Medieval shieling	south of Cow Green, Crosby Rave	ensworth, Eden		
DESIGNATION:	Scheduled Monur	ment	LIST ENTRY NUMBER:	1007596	
CONDITION:	Generally unsatist problems	factory with major localised	TREND:	Declining	
PRINCIPAL VULNERABILITY:	Vehicle damage/	erosion - extensive	NEW ENTRY?:	No	
OWNER TYPE:	Private		CONTACT:	Nicky Brown 01904 601985	
SITE NAME:	Lammerside Cast	tle medieval tower house, Whartor	n, Eden		
DESIGNATION:	Scheduled Monur	ment and Listed Building grade II	LIST ENTRY NUMBER:	1019580 and 1145017	
CONDITION:	Extensive significa	ant problems	TREND:	Declining	
PRINCIPAL VULNERABILITY:	Collapse		NEW ENTRY?:	No	
OWNER TYPE:	Private		CONTACT:	Nicky Brown 01904 601985	
SITE NAME:	Farfield Mill (Sed	bergh), Sedbergh, South Lakeland			
DESIGNATION:	Conservation Are	ea, 2 LBs	NEW ENTRY ?:	No	
CONDITION:	Very bad		TREND:	Deteriorating	
CONDITION.	Low				

PRIORITY CATEGORIES

Immediate risk of further rapid deterioration or loss of fabric; no А

- Immediate risk of further rapid deterioration or loss of fabric; solution agreed but not yet В
- implemented. C Slow decay; no solution agreed.

 D Slow decay; solution agreed but F not yet implemented.
 E Under repair or in fair to good repair, but no user identified; or under threat of vacancy with no obvious new user (applicable only to buildings capable of beneficial use) use).

Repair scheme in progress and (where applicable) end use or user identified; or functionally redundant buildings with new use agreed but not yet implemented.

NOTE Last year's priority category is shown in brackets (otherwise, New Entry is noted).

- CA Conservation Area LB Listed Building LPA Local Planning Authon NP National Park RPG Registered Park and 0 SM Scheduled Monumen UA Unitary Authority WHS World Heritage Site
 - Conservation Area Listed Building Local Planning Authority National Park Registered Park and Garden Scheduled Monument

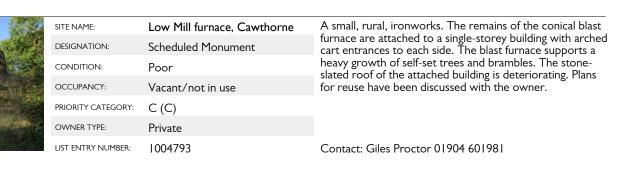
SOUTH YORKSHIRE

BARNSLEY

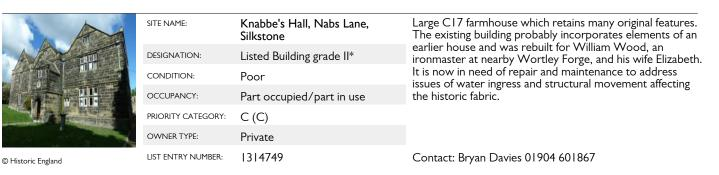


SITE NAME:	Grimethorpe Hall, Brierley Road	House (c1670, altered in C18, C19 and C20), which requires extensive repairs. The setting has been eroded by
DESIGNATION:	Listed Building grade II*	the construction of housing to the west. Following the dissolution of the company that owned the property, it has
CONDITION:	Very bad	become subject to escheat to the Crown. The building has been subject to heritage crime. The majority of openings
OCCUPANCY:	Vacant/not in use	are blocked up, the roof is now failing with significant water
PRIORITY CATEGORY:	A (A)	ingress. Discussions are being undertaken with the local community regarding its possible future use.
OWNER TYPE:	Crown	
LIST ENTRY NUMBER:	1151202	Contact: Bryan Davies 01904 601867

© Historic England



© Historic England



	SITE NAME:	Gun Room, Wentworth Castle, Stainborough	
	DESIGNATION:	Listed Building grade II*, RPG grade I, CA	
	CONDITION:	Fair	
	OCCUPANCY:	Vacant/not in use	
	PRIORITY CATEGORY:	E (E)	
	OWNER TYPE:	Local authority	
Stephen Elliott, Purcell Miller Tritton	LIST ENTRY NUMBER:	1151066	

Probably built as a banqueting house or a bathhouse, the interior has exceptionally fine plasterwork. It was used as a gun room in the CI9. Repairs to the walls and temporary repairs to the roof were completed in 2007, but a further phase of conservation is required to the interior which is in very poor condition. The management of the site has been taken over by the National Trust and some further repairs to the exterior are proposed.

Contact: Giles Proctor 01904 601981

	SITE NAME:	Low Forge, Wortley / Hunshelf	Roofless remains of an early C18 water-powered iron
	DESIGNATION:	Scheduled Monument	forge, including waterwheel and tilt-hammer, associated wheelraces, forge and bloomery building; in need of repair.
	CONDITION:	Poor	Tree and scrub clearance undertaken. Solution agreed for repair of masonry.
	OCCUPANCY:	N/A	
	PRIORITY CATEGORY:	D (D)	
	OWNER TYPE:	Private	
	LIST ENTRY NUMBER:	1020626	Contact: Nicky Brown 01904 601985

© Historic England

ര

PRIORITY CATEGORIES

Immediate risk of further rapid deterioration or loss of fabric; no

- solution agreed. Immediate risk of further rapid В deterioration or loss of fabric; solution agreed but not yet implemented.
- C Slow decay; no solution agreed.
- Slow decay; solution agreed but $\ \ F$ not yet implemented. Under repair or in fair to good

D

Е

repair, but no user identified; or under threat of vacancy with no obvious new user (applicable only to buildings capable of beneficial use)

Repair scheme in progress and (where applicable) end use or user identified; or functionally redundant buildings with new use agreed but not yet implemented.

NOTE Last year's priority category is shown in brackets (otherwise, New Entry is noted).

ABBREVIATIONS

- Conservation Area Listed Building LB
- I PA
- Local Planning Authority National Park NP
- RPG Registered Park and Garden Scheduled Monument
- SM

ÍΙΑ Unitary Authority World Heritage Site WHS

	SITE NAME:	Church of St Peter including attached wall and gateway to south west, Brinckman Street	Church and attached wall and gateway, 1893 to 1910 by Temple Moore. In generally good order; nave appears to have been reslated. Slates to chancel roof appear to be in
	DESIGNATION:	Listed Place of Worship grade II*	poor condition and there is salting brickwork to the Lady Chapel.
	CONDITION:	Poor	
	PRIORITY CATEGORY:	C (C)	
	OWNER TYPE:	Religious organisation	
	LIST ENTRY NUMBER:	1314984	Contact: Bryan Davies 01904 601867
© Historic England			



	SITE NAME:	Church of St Helen, High Street, Thurnscoe	Victorian church with Georgian tower, the rest rebuilt in 1887. Clay tiled roofs to nave and south east corner are
23	DESIGNATION:	Listed Place of Worship grade II	failing and need to be regularly overhauled. Eroded stonework to porch.
	CONDITION:	Poor	
	PRIORITY CATEGORY:	C (C)	
	OWNER TYPE:	Religious organisation	
	LIST ENTRY NUMBER:	1151168	Contact: Giles Proctor 01904 601981

© Historic England

SITE NAME:	East Gawber Hall colliery fanhouse, 800m north	east of Croft Farm	
DESIGNATION:	Scheduled Monument	LIST ENTRY NUMBER:	1017748
CONDITION:	Extensive significant problems	TREND:	Declining
PRINCIPAL VULNERABILITY:	Collapse	NEW ENTRY ?:	No
OWNER TYPE:	Private	CONTACT:	Nicky Brown 01904 601985
site name:	Heavy anti-aircraft gunsite 330m south east of Lo	owfield Farm	
DESIGNATION:	Scheduled Monument	LIST ENTRY NUMBER:	1019872
CONDITION:	Generally unsatisfactory with major localised problems	TREND:	Declining
PRINCIPAL VULNERABILITY:	Scrub/tree growth	NEW ENTRY ?:	No
OWNER TYPE:	Private	CONTACT:	Nicky Brown 01904 601985
SITE NAME:	Romano-British settlements at Finkle Street, Wo	ortley	
DESIGNATION:	Scheduled Monument	LIST ENTRY NUMBER:	1004801
CONDITION:	Generally unsatisfactory with major localised problems	TREND:	Declining
PRINCIPAL VULNERABILITY:	Plant growth	NEW ENTRY ?:	No
OWNER TYPE:	Private	CONTACT:	Nicky Brown 01904 601985
SITE NAME:	Water powered bloomery, iron forge and rolling	g mill at Low Forge, V	Vortley / Hunshelf
DESIGNATION:	Scheduled Monument	LIST ENTRY NUMBER:	1020626
CONDITION:	Extensive significant problems	TREND:	Stable
PRINCIPAL VULNERABILITY:	Collapse	NEW ENTRY?:	No
OWNER TYPE:	Private	CONTACT:	Nicky Brown 01904 601985
SITE NAME:	Worsbrough		
DESIGNATION:	Conservation Area, 9 LBs	NEW ENTRY?:	No
CONDITION:	Very bad	TREND:	Deteriorating
VULNERABILITY:	Low	CONTACT:	Tony Wiles (LPA) 01226 772576

PRIORITY CATEGORIES

Immediate risk of further rapid deterioration or loss of fabric; no А

Immediate risk of further rapid deterioration or loss of fabric; solution agreed but not yet В

implemented. C Slow decay; no solution agreed.

 D Slow decay; solution agreed but F not yet implemented.
 E Under repair or in fair to good repair, but no user identified; or under threat of vacancy with no obvious new user (applicable only to buildings capable of beneficial use) use).

Repair scheme in progress and (where applicable) end use or user identified; or functionally redundant buildings with new use agreed but not yet implemented.

NOTE Last year's priority category is shown in brackets (otherwise, New Entry is noted).

ABBREVIATIONS

Conservation Area Listed Building Local Planning Authority National Park Registered Park and Garden Scheduled Monument

CA Conservation Area LB Listed Building LPA Local Planning Authon NP National Park RPG Registered Park and 0 SM Scheduled Monumen UA Unitary Authority WHS World Heritage Site

HERITAGE AT RISK 2022 / NORTH EAST AND YORKSHIRE / BARNSLEY / DONCASTER

BARNSLEY / ROTHERHAM				
SITE NAME:	The Former Elsecar Ironworks, Wentworth			
DESIGNATION:	Scheduled Monument, 3 LBs, part in CA	LIST ENTRY NUMBER:	1465668	
CONDITION:	Generally unsatisfactory with major localised problems	TREND:	Declining	
PRINCIPAL VULNERABILITY:	Collapse	NEW ENTRY?:	Yes	
OWNER TYPE:	Local authority	CONTACT:	Nicky Brown 01904 601985	

DONCASTER



R	SITE NAME:	Moat Hall ruins, Braithwell	Ruins of medieval monastic grange and post-medieval
	DESIGNATION:	Scheduled Monument, LB grade II	dwelling, consisting of arched doorway and low walls. In bad repair. Programme of works agreed with the owner.
	CONDITION:	Very bad	
	OCCUPANCY:	N/A	
	PRIORITY CATEGORY:	B (B)	
	OWNER TYPE:	Private	
	LIST ENTRY NUMBER:	1012461	Contact: Nicky Brown 01904 601985



© Historic England	LIST ENTRY NUMBER:	1012461	Contact: Nicky Brown 01904 601985
	SITE NAME:	Stable to Hickleton Hall including the Stable Cottage and attached walls and gate piers, Hickleton Hall, Hickleton	Mid-C18 stable block, now store and house with attached walls and gate piers. Possibly by James Paine, who designed Hickleton Hall, between 1745 and 1748, for Godfrey Wentworth. The stable block stands to the north of the
	DESIGNATION:	Listed Building grade II*, RPG grade II, CA	Hall, which occupies an elevated position towards the north end of the registered site. Repairs had previously been carried out to the roofs, but the building fell into
	CONDITION:	Poor	disuse and its condition declined. A planning application for conversion to residential units has been agreed, but the
	OCCUPANCY:	Vacant/not in use	building is currently on the market.
© Historic England	PRIORITY CATEGORY:	D (D)	
	OWNER TYPE:	Private	
	LIST ENTRY NUMBER:	1151659	Contact: Giles Proctor 01904 601981

	SITE NAME:	Church of St Peter, Warmsworth Road	Known as 'The White Church'. Consecrated in 1942 and mentioned in a wartime broadcast from Berlin by the
	DESIGNATION:	Listed Place of Worship grade II	notorious 'Lord Haw Haw'. Designed by Brundell & Faran of Doncaster, built by PP Taylor. Painted and rendered
	CONDITION:	Fair	brick with brick dressings and blue/green glazed pantile roofs. Broad nave with porch to west and domed chancel
	PRIORITY CATEGORY:	C (C)	to east with flanking Lady Chapel to the north east and vestry to the south east. All windows have metal casements with brick cills. Steel-framed windows in poo
	OWNER TYPE:	Religious organisation	
	LIST ENTRY NUMBER:	1096038	condition and some deterioration to the concrete floor structure.
istoric England			Contact: Giles Proctor 01904 601981

© Historic England



SITE NAME:	Church of St George, Church Lane, Doncaster	Major Victorian church by Sir George Gilbert Scott, replacing the medieval parish church which was destroyed
DESIGNATION:	Listed Place of Worship grade I, CA	by fire. Several phases of repair undertaken, but further work required to stonework, including to the central tower.
CONDITION:	Poor	
PRIORITY CATEGORY:	C (C)	
OWNER TYPE:	Religious organisation	
LIST ENTRY NUMBER:	1151447	Contact: Giles Proctor 01904 601981

© Historic England

PRIORITY CATEGORIES

- Immediate risk of further rapid deterioration or loss of fabric; no А
- Immediate risk of further rapid deterioration or loss of fabric; solution agreed but not yet В implemented.
- C Slow decay; no solution agreed.

use).

D Slow decay; solution agreed but F not yet implemented.
 E Under repair or in fair to good repair, but no user identified; or under threat of vacancy with no obvious new user (applicable only to buildings capable of beneficial use)

Repair scheme in progress and (where applicable) end use or user identified; or functionally redundant buildings with new use agreed but not yet implemented.

NOTE Last year's priority category is shown in brackets (otherwise, New Entry is noted).

- CA LB
- LB LPA NP RPG SM
- Conservation Area Listed Building Local Planning Authority National Park Registered Park and Garden Scheduled Monument
- UA Unitary Authority WHS World Heritage Site

	SITE NAME:	Church of All Saints, Central Avenue, Adwick Le Street	Early C20 brick church, designed in the Romanesque style by WH Wood for Charles Thellusson of Brodsworth Hall
	DESIGNATION:	Listed Place of Worship grade II, CA	who gifted the church to the parish upon its consecration in 1913. The church forms a key focal point in the Woodlands Colliery Model Village. Roofs and rainwater
	CONDITION:	Fair	goods are in poor condition. Repairs to the south elev were completed in 2018 with funding from the Nation
	PRIORITY CATEGORY:	C (C)	Lottery Heritage Fund Grants for Places of Worship
	OWNER TYPE:	Religious organisation	scheme and other repairs have recently been undertaken. Further repairs are still required.
	LIST ENTRY NUMBER:	1151514	Contact: Bryan Davies 01904 601867

© Historic England



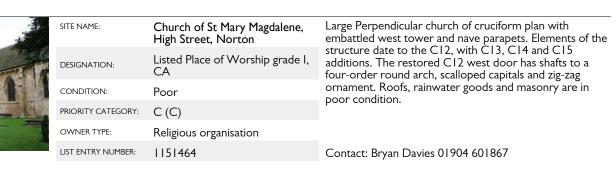
A.V.	SITE NAME:	Church of St Lawrence, Station Road, Hatfield	Norman church of C12 origin with C13 arcades, the rest mostly C15. Altered in 1872 by Thomas Jackson and
	DESIGNATION:	Listed Place of Worship grade I, CA	restoration in 1882 by Edwin Dolby. The tower is in po condition.
	CONDITION:	Poor	
	PRIORITY CATEGORY:	C (C)	
	OWNER TYPE:	Religious organisation	
	LIST ENTRY NUMBER:	1192628	Contact: Bryan Davies 01904 601867

© St Lawrence PCC



Contraction of the second	SITE NAME:	Church of St Helen, Church Lane, Marr	Church of C12 origin. West tower added and rest remodelled C13 to early C14. South porch, tower parapet	
	DESIGNATION:	Listed Place of Worship grade I, CA	and spire added in C15. The church is constructed from rubble limestone with stone slate roofs. Roof coverings, rainwater goods, window tracery and masonry are in poc condition with failing temporary repairs.	
1	CONDITION:	Poor		
and and a	PRIORITY CATEGORY:	C (C)		
	OWNER TYPE:	Religious organisation		
	LIST ENTRY NUMBER:	1192644	Contact: Bryan Davies 01904 601867	

© Historic England



© Historic England



SITE NAME:	Church of All Saints, Stockbridge Lane, Owston	Fine medieval village church adjacent to Owston Hall. C12 west tower and north aisle, C14 south aisle and C15
DESIGNATION:	Listed Place of Worship grade I, CA	clerestory. C14 chancel, restored by Sir GG Scott, containing important monuments by Chantrey. Medieval rood screen. The nave and aisle roofs are in poor
CONDITION:	Poor	condition and water penetration is damaging internal plasterwork. The stone roof of the south porch is leaking.
PRIORITY CATEGORY:	C (New entry)	plaster work. The stone roof of the south porch is leaking.
OWNER TYPE:	Religious organisation	
LIST ENTRY NUMBER:	1192336	Contact: Giles Proctor 01904 601981

© Historic England

- Immediate risk of further rapid deterioration or loss of fabric; no А
- solution agreed. Immediate risk of further rapid deterioration or loss of fabric; В solution agreed but not yet implemented.
- C Slow decay; no solution agreed.
- Slow decay; solution agreed but $\ \ F$ not yet implemented.

D

Е

Under repair or in fair to good repair, but no user identified; or under threat of vacancy with no obvious new user (applicable only to buildings capable of beneficial use).

Repair scheme in progress and (where applicable) end use or user identified; or functionally redundant buildings with new use agreed but not yet implemented.

NOTE Last year's priority category is shown in brackets (otherwise, New Entry is noted).

- CA
- LB LPA
- Conservation Area Listed Building Local Planning Authority National Park NP RPG
- Registered Park and Garden Scheduled Monument
- SM
- UA WHS Unitary Authority World Heritage Site

SITE NAME:	ITE NAME: Castle Hills motte and bailey castle, Langthwaite, Adwick le Street				
DESIGNATION:	Scheduled Monument	LIST ENTRY NUMBER:	1013654		
CONDITION:	Generally unsatisfactory with major localised problems	TREND:	Declining		
PRINCIPAL VULNERABILITY:	Vehicle damage/erosion - extensive	NEW ENTRY?:	No		
OWNER TYPE:	Private	CONTACT:	Nicky Brown 01904 601985		
SITE NAME:	Moat Hills moated site, Bentley				
DESIGNATION:	Scheduled Monument	LIST ENTRY NUMBER:	1013655		
CONDITION:	Generally unsatisfactory with major localised problems	TREND:	Declining		
PRINCIPAL VULNERABILITY:	Scrub/tree growth	NEW ENTRY?:	No		
OWNER TYPE:	Private	CONTACT:	Nicky Brown 01904 601985		
SITE NAME:	Moat Hall moated site and site of external ancillary	v buildings, Braithwe	ell		
DESIGNATION:	Scheduled Monument, LB grade II	LIST ENTRY NUMBER:	1012461		
CONDITION:	Generally satisfactory but with significant localised problems	TREND:	Improving		
PRINCIPAL VULNERABILITY:	Collapse	NEW ENTRY?:	No		
OWNER TYPE:	Private	CONTACT:	Nicky Brown 01904 601985		
SITE NAME:	Roman potteries 300yds (270m) north east of Ros	sington Bridge, Car	tley / Rossington		
DESIGNATION:	Scheduled Monument	LIST ENTRY NUMBER:	1004787		
CONDITION:	Generally satisfactory but with significant localised problems	TREND:	Declining		
PRINCIPAL VULNERABILITY:	Other	NEW ENTRY?:	No		
OWNER TYPE:	Private	CONTACT:	Nicky Brown 01904 601985		
SITE NAME:	Lindholme Neolithic Timber Trackway And Platfor	m, Hatfield			
DESIGNATION:	Scheduled Monument	LIST ENTRY NUMBER:	1443481		
CONDITION:	Extensive significant problems	TREND:	Declining		
PRINCIPAL VULNERABILITY:	Dewatering	NEW ENTRY?:	No		
OWNER TYPE:	Government or agency	CONTACT:	Nicky Brown 01904 601985		
SITE NAME:	Earthworks on Sutton Common, Norton				
DESIGNATION:	Scheduled Monument	LIST ENTRY NUMBER:	1004816		
CONDITION:	Generally satisfactory but with significant localised problems	TREND:	Declining		
PRINCIPAL VULNERABILITY:	Drainage/dewatering	NEW ENTRY?:	No		
OWNER TYPE:	Private	CONTACT:	Nicky Brown 01904 601985		
SITE NAME:	Thorpe in Balne moated site, chapel and fishpond,	Thorpe in Balne			
DESIGNATION:	Scheduled Monument, LB grade II*	LIST ENTRY NUMBER:	1012111		
CONDITION:	Generally satisfactory but with significant localised problems	TREND:	Declining		
PRINCIPAL VULNERABILITY:	Drainage/dewatering	NEW ENTRY?:	No		
OWNER TYPE:	Private	CONTACT:	Nicky Brown 01904 601985		

PRIORITY CATEGORIES

Immediate risk of further rapid deterioration or loss of fabric; no А

- B Immediate risk of further rapid deterioration or loss of fabric; solution agreed.
 C Slow decay; no solution agreed.

 D Slow decay; solution agreed but F not yet implemented.
 E Under repair or in fair to good repair, but no user identified; or under threat of vacancy with no obvious new user (applicable only to buildings capable of beneficial use) use).

Repair scheme in progress and (where applicable) end use or user identified; or functionally redundant buildings with new use agreed but not yet implemented.

NOTE Last year's priority category is shown in brackets (otherwise, New Entry is noted).

- CA Conservation Area LB Listed Building LPA Local Planning Authon NP National Park RPG Registered Park and 0 SM Scheduled Monumen UA Unitary Authority WHS World Heritage Site Conservation Area Listed Building Local Planning Authority National Park Registered Park and Garden Scheduled Monument

SITE NAME:	ells Farm, Tickhill		
DESIGNATION:	Scheduled Monument	LIST ENTRY NUMBER:	1016947
CONDITION:	Generally satisfactory but with significant localised problems	TREND:	Unknown
PRINCIPAL VULNERABILITY:	Animal burrowing - Badger - extensive	NEW ENTRY?:	No
OWNER TYPE:	Private	CONTACT:	Nicky Brown 01904 601985
SITE NAME:	Tickhill Castle, Tickhill		
DESIGNATION:	Scheduled Monument, CA	LIST ENTRY NUMBER:	1004828
CONDITION:	Extensive significant problems	TREND:	Declining
PRINCIPAL VULNERABILITY:	Collapse	NEW ENTRY?:	No
OWNER TYPE:	Crown	CONTACT:	Nicky Brown 01904 601985
SITE NAME:	Hatfield High Street, Hatfield		
DESIGNATION:	Conservation Area, 12 LBs	NEW ENTRY?:	No
CONDITION:	Very bad	TREND:	No significant change
VULNERABILITY:	Medium	CONTACT:	Malcolm Thomas (LPA) 01302 73519
SITE NAME:	Marr		
DESIGNATION:	Conservation Area, 6 LBs	NEW ENTRY?:	No
CONDITION:	Poor	TREND:	Deteriorating
VULNERABILITY:	Medium	CONTACT:	Malcolm Thomas (LPA) 01302 73519
SITE NAME:	Mexborough, Mexborough		
DESIGNATION:	Conservation Area	NEW ENTRY?:	No
CONDITION:	Poor	TREND:	Deteriorating
VULNERABILITY:	High	CONTACT:	Malcolm Thomas (LPA) 01302 7351
SITE NAME:	St George's, Doncaster		
DESIGNATION:	Conservation Area, 2 LBs, SM	NEW ENTRY?:	No
CONDITION:	Very bad	TREND:	No significant change
VULNERABILITY:	Medium	CONTACT:	Malcolm Thomas (LPA) 01302 7351
SITE NAME:	Thorne Central, Thorne, Thorne		
DESIGNATION:	Conservation Area, 14 LBs, SM	NEW ENTRY?:	No
CONDITION:	Very bad	TREND:	Improving
VULNERABILITY:	Low	CONTACT:	Malcolm Thomas (LPA) 01302 7351
SITE NAME:	Thorne Road, Doncaster		
DESIGNATION:	Conservation Area, LB grade II	NEW ENTRY?:	No
CONDITION:	Poor	TREND:	Deteriorating
VULNERABILITY:	Low	CONTACT:	Malcolm Thomas (LPA) 01302 73519
SITE NAME:	Woodlands		
DESIGNATION:	Conservation Area, 26 LBs	NEW ENTRY?:	No
CONDITION:	Very bad	TREND:	Deteriorating
VULNERABILITY:	Medium	CONTACT:	Malcolm Thomas (LPA) 01302 7351

PRIORITY CATEGORIES

Immediate risk of further rapid deterioration or loss of fabric; no А

Immediate risk of further rapid deterioration or loss of fabric; solution agreed but not yet В

implemented. C Slow decay; no solution agreed.

 D Slow decay; solution agreed but F not yet implemented.
 E Under repair or in fair to good repair, but no user identified; or under threat of vacancy with no obvious new user (applicable only to buildings capable of beneficial use) use).

Repair scheme in progress and (where applicable) end use or user identified; or functionally redundant buildings with new use agreed but not yet implemented.

NOTE Last year's priority category is shown in brackets (otherwise, New Entry is noted).

- CA Conservation Area LB Listed Building LPA Local Planning Authon NP National Park RPG Registered Park and 0 SM Scheduled Monumen UA Unitary Authority WHS World Heritage Site Conservation Area Listed Building Local Planning Authority National Park Registered Park and Garden Scheduled Monument

HERITAGE AT RISK 2022 / NORTH EAST AND YORKSHIRE / PEAK DISTRICT (NP) / ROTHERHAM

PEAK DISTRICT (NP)			
SITE NAME:	Bailey Hill motte and bailey castle, High Bradfield, B	radfield, Sheffield	
DESIGNATION:	Scheduled Monument, part in CA	LIST ENTRY NUMBER:	1013217
CONDITION:	Generally satisfactory but with significant localised problems	TREND:	Improving
PRINCIPAL VULNERABILITY:	Plant growth	NEW ENTRY ?:	No
OWNER TYPE:	Private	CONTACT:	Nicky Brown 01904 601985
SITE NAME:	Castle Hill motte and bailey castle, High Bradfield, E	Bradfield, Sheffield	
DESIGNATION:	Scheduled Monument	LIST ENTRY NUMBER:	1017612
CONDITION:	Generally satisfactory but with significant localised problems	TREND:	Declining
PRINCIPAL VULNERABILITY:	Animal burrowing - moderate	NEW ENTRY ?:	No
OWNER TYPE:	Local authority	CONTACT:	Nicky Brown 01904 601985
SITE NAME:	Cowell Flat prehistoric field system, 350m south ea	st of Mortimer Ho	use, Bradfield, Sheffield
DESIGNATION:	Scheduled Monument	LIST ENTRY NUMBER:	1017833
CONDITION:	Generally unsatisfactory with major localised problems	TREND:	Declining
PRINCIPAL VULNERABILITY:	Plant growth	NEW ENTRY?:	No
OWNER TYPE:	Local authority	CONTACT:	Nicky Brown 01904 601985

ROTHERHAM

	SITE NAME:	Rockingham Kiln (Swinton Pottery)	Bottle kiln built in 1815, named to commemorate the Battle of Waterloo. The kiln is the principal surviving
	DESIGNATION:	Listed Building grade II*, SM	element of the celebrated Rockingham Porcelain Factor which was financed by the Earl Fitzwilliam and named
	CONDITION:	Fair	his uncle the Marquis of Rockingham. The upper part is open-jointed with some woody plant growth. Historic
	OCCUPANCY:	N/A	England has supported project development with gran
	PRIORITY CATEGORY:	D (New entry)	
	OWNER TYPE:	Local authority	
England	LIST ENTRY NUMBER:	1314614	Contact: Giles Proctor 01904 601981

© Historic England



		Local additioncy	
	LIST ENTRY NUMBER:	1314614	Contact: Giles Proctor 01904 601981
	SITE NAME:	Thorpe Salvin Old Hall (ruins of), Ladyfield Road, Thorpe Salvin	Gatehouse and imposing three-storey south facade of mid- C16 stone-built mansion built by Henry Sanford (died 1582) standing in an open courtyard. The masonry is in
	DESIGNATION:	Scheduled Monument and Listed Buildings - 2 grade II*, CA	need of consolidation and some vegetation growth is present which needs to be managed.
	CONDITION:	Poor	
	OCCUPANCY:	N/A	
-349	PRIORITY CATEGORY:	C (C)	
	OWNER TYPE:	Private	
	LIST ENTRY NUMBER:	1004788 and 1286372; 1314668	Contact: Nicky Brown 01904 601985

© Historic England

PRIORITY CATEGORIES

- Immediate risk of further rapid deterioration or loss of fabric; no А
- Immediate risk of further rapid deterioration or loss of fabric; solution agreed but not yet В implemented.
- C Slow decay; no solution agreed.

 D Slow decay; solution agreed but F not yet implemented.
 E Under repair or in fair to good repair, but no user identified; or under threat of vacancy with no obvious new user (applicable only to buildings capable of beneficial use) use).

Repair scheme in progress and (where applicable) end use or user identified; or functionally redundant buildings with new use agreed but not yet implemented.

NOTE Last year's priority category is shown in brackets (otherwise, New Entry is noted).

- CA Conservation Area LB Listed Building LPA Local Planning Authon NP National Park RPG Registered Park and 0 SM Scheduled Monumen UA Unitary Authority WHS World Heritage Site Conservation Area Listed Building Local Planning Authority National Park Registered Park and Garden Scheduled Monument

HERITAGE AT RISK 2022 / NORTH EAST AND YORKSHIRE / ROTHERHAM

CONDITION:

LIST ENTRY NUMBER:



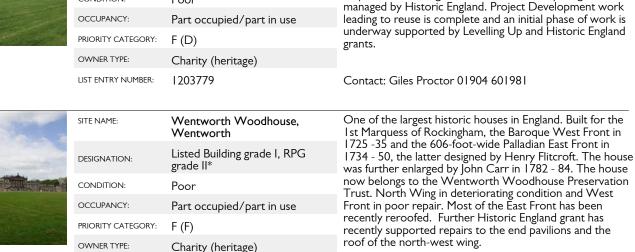
© Historic England

SITE NAME:	Camellia House, Wentworth Woodhouse, Wentworth	Early C19 conservatory incorporating mid-C18 section to rear, south west of the house in the C18 and C19 gardens
DESIGNATION:	Listed Building grade II*, RPG grade II*	to Wentworth Woodhouse, which were remodelled by Humphry Repton in the early 1790s. Now the property of the Wentworth Woodhouse Preservation Trust. The
CONDITION:	Poor	condition of the Camellia House has deteriorated, and the roof glazing has been removed. Historic England and
OCCUPANCY:	Vacant/not in use	National Lottery Heritage Fund grants are supporting full
PRIORITY CATEGOR	^{RY:} F (F)	repair. The building will be used as a tearoom, retaining the historic camellias.
OWNER TYPE:	Charity (heritage)	
LIST ENTRY NUMBE	^{R:} 1286162	Contact: Giles Proctor 01904 601981
SITE NAME:	Stable block and riding school, Wentworth Woodhouse, Wentworth	Monumental stable block and riding school, built in 1768 to the design of John Carr of York, to the north west of the house. Now the property of the Wentworth Woodhouse
	Listed Building grade L RPG	Preservation Trust. The roof coverings are deteriorating

and there is erosion to the stonework, particularly inside

the courtyard. The Riding School has been reroofed with Department for Digital, Culture, Media & Sport grant,

	LEI IN GALS
Service Providence	
Care and	
© Historic England	



grade II*

1132769

Poor

Listed Building grade I, RPG

© Historic England

SITE NAME:	Kimberworth motte and bailey castle		
DESIGNATION:	Scheduled Monument	LIST ENTRY NUMBER:	1013469
CONDITION:	Generally unsatisfactory with major localised problems	TREND:	Declining
PRINCIPAL VULNERABILITY:	Dumping	NEW ENTRY?:	No
OWNER TYPE:	Private	CONTACT:	Nicky Brown 01904 601985
SITE NAME:	Roman Ridge: section 110yds (100m) long, 450yds	(410m) NNE of Kir	nberworth Park Farm
SITE NAME: DESIGNATION:	Roman Ridge: section 110yds (100m) long, 450yds Scheduled Monument	(410m) NNE of Kir List entry number:	nberworth Park Farm 1004835
		. ,	
DESIGNATION:	Scheduled Monument Generally satisfactory but with minor localised	LIST ENTRY NUMBER:	1004835

PRIORITY CATEGORIES

Immediate risk of further rapid deterioration or loss of fabric; no

D

Е

- solution agreed. Immediate risk of further rapid В deterioration or loss of fabric; solution agreed but not yet implemented.
- C Slow decay; no solution agreed.

Slow decay; solution agreed but F not yet implemented.

Under repair or in fair to good repair, but no user identified; or under threat of vacancy with no obvious new user (applicable only to buildings capable of beneficial use)

Repair scheme in progress and (where applicable) end use or user identified; or functionally redundant buildings with new use agreed but not yet implemented.

NOTE Last year's priority category is shown in brackets (otherwise. New Entry is noted).

Contact: Giles Proctor 01904 601981

- Conservation Area Listed Building CA
- LB I PA
- Local Planning Authority National Park NP
- RPG Registered Park and Garden Scheduled Monument
- SM
- ÍΙΑ Unitary Authority World Heritage Site WHS

HERITAGE AT RISK 2022 / NORTH EAST AND YORKSHIRE / ROTHERHAM

SITE NAME:	Roman Ridge: section 400yds (370m) long from Hill Top Lane to Little Common Lane		
DESIGNATION:	Scheduled Monument	LIST ENTRY NUMBER:	1004808
CONDITION:	Generally satisfactory but with significant localised problems	TREND:	Declining
PRINCIPAL VULNERABILITY:	Visitor erosion - moderate	NEW ENTRY?:	No
OWNER TYPE:	Local authority	CONTACT:	Nicky Brown 01904 601985
SITE NAME:	Roman Ridge: section 400yds (370m) long in Wath	Wood	
DESIGNATION:	Scheduled Monument	LIST ENTRY NUMBER:	1004811
CONDITION:	Generally satisfactory but with significant localised problems	TREND:	Declining
PRINCIPAL VULNERABILITY:	Vehicle damage/erosion - moderate	NEW ENTRY?:	No
OWNER TYPE:	Local authority	CONTACT:	Nicky Brown 01904 601985
SITE NAME:	Roman Ridge: south east of Hill Top (section 700y	ds (660m) long, Me	adowhall Road to Hill Top)
DESIGNATION:	Scheduled Monument	LIST ENTRY NUMBER:	1004807
CONDITION:	Generally satisfactory but with significant localised problems	TREND:	Declining
PRINCIPAL VULNERABILITY:	Deterioration - in need of management	NEW ENTRY?:	No
OWNER TYPE:	Local authority	CONTACT:	Nicky Brown 01904 601985
SITE NAME:	Roman Ridge: section 400yds (370m) long south o	f Abdy Farm, Went	worth
DESIGNATION:	Scheduled Monument LIST ENTRY NUMBER: 1004810		1004810
CONDITION:	Generally unsatisfactory with major localised problems	TREND:	Declining
PRINCIPAL VULNERABILITY:	Arable clipping	NEW ENTRY?:	No
OWNER TYPE:	Private	CONTACT:	Nicky Brown 01904 601985
SITE NAME:	Roman Ridge: section 500yds (460m) long, north c	f Dog Kennel Pond	l, Wentworth Park, Wentworth
DESIGNATION:	Scheduled Monument, RPG grade II*	LIST ENTRY NUMBER:	1004832
CONDITION:	Generally unsatisfactory with major localised problems	TREND:	Declining
PRINCIPAL VULNERABILITY:	Stock erosion - extensive	NEW ENTRY?:	No
OWNER TYPE:	Private	CONTACT:	Nicky Brown 01904 601985
SITE NAME:	Doncaster Road, Rotherham Town Centre		
DESIGNATION:	Conservation Area, 2 LBs	NEW ENTRY?:	No
CONDITION:	Very bad	TREND:	Deteriorating significantly
VULNERABILITY:	Low	CONTACT:	Jonathan Bell (LPA) 01709 823811
SITE NAME:	Rotherham Town Centre		
DESIGNATION:	Conservation Area, 20 LBs, part in SM	NEW ENTRY?:	No
CONDITION:	Very bad	TREND:	Improving significantly
VULNERABILITY:	Low	CONTACT:	Jonathan Bell (LPA) 01709 823811
SITE NAME:	Wales, Rotherham South		
DESIGNATION:	Conservation Area, 6 LBs	NEW ENTRY?:	No
CONDITION:	Poor	TREND:	Deteriorating
VULNERABILITY:	Low	CONTACT:	Jonathan Bell (LPA) 01709 823811
VULNERABILITY:	Low	CONTACT:	-

PRIORITY CATEGORIES

Immediate risk of further rapid deterioration or loss of fabric; no А

- Immediate risk of further rapid deterioration or loss of fabric; solution agreed but not yet В
- implemented. C Slow decay; no solution agreed.

use).

D Slow decay; solution agreed but F not yet implemented.
 E Under repair or in fair to good repair, but no user identified; or under threat of vacancy with no obvious new user (applicable only to buildings capable of beneficial use)

Repair scheme in progress and (where applicable) end use or user identified; or functionally redundant buildings with new use agreed but not yet implemented.

NOTE Last year's priority category is shown in brackets (otherwise, New Entry is noted).

- CA Conservation Area LB Listed Building LPA Local Planning Authon NP National Park RPG Registered Park and 0 SM Scheduled Monumen UA Unitary Authority WHS World Heritage Site Conservation Area Listed Building Local Planning Authority National Park Registered Park and Garden Scheduled Monument

SHEFFIELD



SITE NAME:	Beehive Works, Milton Street	Purpose-built cutlery works, constructed in phases
DESIGNATION:	Listed Building grade II*	between the late 1850s, or early 1860s, and c1890. Much of the site has been repaired and is now in use as offices,
CONDITION:	Poor	workshops and other commercial operations. The four- storey workshop range to the rear of the second courtyard
OCCUPANCY:	Part occupied/part in use	is only partially occupied and its vacant upper floors are in
PRIORITY CATEGORY:	D (D)	poor condition having suffered structural movement and water ingress over a prolonged period. Project
OWNER TYPE:	Commercial company	Development, supported by Historic England grant, is complete and the future of the whole site is being
LIST ENTRY NUMBER:	1271239	considered.

© Historic England

© Historic England



			Contact: Giles Proctor 01904 601981
*	SITE NAME:	Cementation furnace, Hoyle Street	Late C19 cementation furnace, brick with wrought iron reinforcement. Conical tower topped with a square flue
-	DESIGNATION:	Scheduled Monument, LB grade II, CA	with an iron flap damper. The sole, intact, survivor of an industrial building once widespread in Sheffield, it remained in use until 1952. Consent was granted for residential
0.00	CONDITION:	Poor	development of the surrounding site in 2018 but has not yet been implemented. The furnace is deteriorating and
	OCCUPANCY:	N/A	woody vegetation is growing from the brickwork.
	PRIORITY CATEGORY:	D (New entry)	
and Que	OWNER TYPE:	Commercial company	
	LIST ENTRY NUMBER:	1004791	Contact: Giles Proctor 01904 601981

	SITE NAME:	Globe Works, Penistone Road	Dating to 1825, with later C19 workshop ranges, this is
	DESIGNATION:	Listed Building grade II*, CA	Sheffield's earliest known surviving example of a purpose- built cutlery and edge tool works retaining both its front
	CONDITION:	Fair	display range and workshop ranges. It incorporates four hand forges and the only known remaining example of
	OCCUPANCY:	Part occupied/part in use	urban back-to-back grinding hulls. The front range of this
	PRIORITY CATEGORY:	F (D)	complex is occupied and in good condition. Some of the rear ranges have been repaired and reoccupied. One range
	OWNER TYPE:	Private	is still derelict and in poor condition, but a scheme of repair and conversion has been approved and has now
	LIST ENTRY NUMBER:	1271128	commenced.
			Contact: Giles Proctor 01904 601981

© Historic England





	SITE NAME:	Bower Spring Cementation Furnace	Remains of two early CI9 brick-built cementation furnaces, with parts of the cone-shaped superstructures
	DESIGNATION:	Scheduled Monument, CA	incorporated in a boundary wall. Very rare survivals of once common furnaces used for early methods of mass
	CONDITION:	Poor	producing steel.
	OCCUPANCY:	N/A	
	PRIORITY CATEGORY:	A (A)	
	OWNER TYPE:	Charity (heritage)	
	LIST ENTRY NUMBER:	1004795	Contact: Nicky Brown 01904 601985

© Elden Minns and Co. Ltd

PRIORITY CATEGORIES

Immediate risk of further rapid deterioration or loss of fabric; no А

- solution agreed. Immediate risk of further rapid deterioration or loss of fabric; В solution agreed but not yet implemented.
- C Slow decay; no solution agreed.
- Slow decay; solution agreed but $\ \ F$ not yet implemented. Under repair or in fair to good repair, but no user identified; or under threat of vacancy with no

D

Е

obvious new user (applicable only to buildings capable of beneficial use).

Repair scheme in progress and (where applicable) end use or user identified; or functionally redundant buildings with new use agreed but not yet implemented.

NOTE Last year's priority category is shown in brackets (otherwise, New Entry is noted).

ABBREVIATIONS

- CA LB
- LPA
- Conservation Area Listed Building Local Planning Authority National Park NP
- RPG Registered Park and Garden Scheduled Monument
- SM

UA WHS

Unitary Authority World Heritage Site

	SITE NAME:	Old Hall Farmhouse, Brightholmlee Lane, Bradfield	C15 yeoman house with cruck frame dating to 1484. The original timber framed dwelling was encased in local
	DESIGNATION:	Listed Building grade II*, CA	gritstone in C17 and a two-storey stone extension was added to the west of the original house. In late-C17 a stone
	CONDITION:	Very bad	parlour block was added to the east. The farmhouse is in very poor condition but has received Planning Permission
	OCCUPANCY:	Vacant/not in use	and Listed Building Consent for a scheme of repair and
	PRIORITY CATEGORY:	B (B)	conversion.
	OWNER TYPE:	Private	
: England	LIST ENTRY NUMBER:	1132870	Contact: Bryan Davies 01904 601867

© Historic E



ALL ALL	SITE NAME:	Loxley United Reformed Church, Loxley Road, Bradfield	Former United Reformed church of 1787, closed in 1994. The building was gutted by fire in August 2016 and is now a shell. Works have been undertaken to stabilise the walls
	DESIGNATION:	Listed Building grade II*	shell. Works have been undertaken to stabilise the walls and to restrict access. Restoration and reuse is under
	CONDITION:	Very bad	discussion.
	OCCUPANCY:	Vacant/not in use	
	PRIORITY CATEGORY:	A (A)	
	OWNER TYPE:	Private	
	LIST ENTRY NUMBER:	1314565	Contact: Giles Proctor 01904 601981

© Historic England



Gothic Revival Victorian chapel, now Seventh Day SITE NAME: Seventh Day Adventist Church Adventist Church, dating to 1865 by William Hill of Leeds adjoining school and boundary wall, Andover Street for the Methodist New Connexion and school dated 1862. Rock-faced stone with ashlar dressings and steep pitched DESIGNATION: Listed Place of Worship grade II gabled and hipped slate roofs with coped gables. Roofs and rainwater goods in poor condition. CONDITION Poor PRIORITY CATEGORY: C (C) OWNER TYPE: Religious organisation LIST ENTRY NUMBER: 1246453 Contact: Bryan Davies 01904 601867

© Historic England

	SITE NAME:	Church of St Mary, Howard Road, Sheffield	Parish church in the Gothic Revival style dating to 1869, with vestry added in 1928. High-level roof coverings and
	DESIGNATION:	Listed Place of Worship grade II	rainwater goods were repaired with grant offered under National Lottery Heritage Fund and Historic England's
Lole	CONDITION:	Poor	former Repair Grants for Places of Worship scheme. North and south aisle roofs remain in poor condition. An
DATA -	PRIORITY CATEGORY:	C (C)	unsuccessful application to National Lottery Heritage
	OWNER TYPE:	Religious organisation	Fund's former Grants for Places of Worship scheme was made in 2017.
	LIST ENTRY NUMBER:	1270449	Contact: Bryan Davies 01904 601867

© Historic England

t	SITE NAME:	Church of St Catherine, Richmond Road, Sheffield	Built in 1959, a Basil Spence design concurrent with Coventry Cathedral. Cracks have appeared in the bell
	DESIGNATION:	Listed Place of Worship grade II	tower, allowing water ingress into the structure and rust jacking. The tower's piers are starting to significantly split
	CONDITION:	Fair	and pull apart. The copper flat roof design original to the build date has now failed in numerous places leading to
	PRIORITY CATEGORY:	C (New entry)	water ingress and damage to the interior. The water
	OWNER TYPE:	Religious organisation	ingress within the roof structure has damaged what we believe is the strammit board, rendering it non-structural.
and the second	LIST ENTRY NUMBER:	1375535	Consequently, access to this roof has restricted maintenance.

© Historic England

Contact: Bryan Davies 01904 601867

PRIORITY CATEGORIES

Immediate risk of further rapid deterioration or loss of fabric; no А

- solution agreed. Immediate risk of further rapid deterioration or loss of fabric; В solution agreed but not yet implemented.
- C Slow decay; no solution agreed.
- Slow decay; solution agreed but F not yet implemented.

D

Е

Under repair or in fair to good repair, but no user identified; or under threat of vacancy with no obvious new user (applicable only to buildings capable of beneficial use).

Repair scheme in progress and (where applicable) end use or user identified; or functionally redundant buildings with new use agreed but not yet implemented.

NOTE Last year's priority category is shown in brackets (otherwise, New Entry is noted).

- CA
- LB LPA
- Conservation Area Listed Building Local Planning Authority National Park NP RPG
 - Registered Park and Garden Scheduled Monument
- SM UA WHS
 - Unitary Authority World Heritage Site

~ ~ 1	SITE NAME:	Church of St Paul, Wordsworth Avenue, Sheffield	1960s church by Sir Basil Spence. Repairs carried out to body of church, but further extensive repair needed to the
	DESIGNATION:	Listed Place of Worship grade II*	concrete cloisters which extend from the front of the church. Some repairs, grant-aided under the National
	CONDITION:	Poor	Lottery Heritage Fund and Historic England's former Repair Grants for Places of Worship scheme, have been
THE SA	PRIORITY CATEGORY:	A (A)	completed, but more work is required.
	OWNER TYPE:	Religious organisation	
	LIST ENTRY NUMBER:	1376605	Contact: Bryan Davies 01904 601867

© Historic England

SITE NAME:	Roman Ridge: section 600yds (550m) long betweer	n Jenkin Lane (now	Road) and Tylers Street
DESIGNATION:	Scheduled Monument	LIST ENTRY NUMBER:	1004806
CONDITION:	Generally unsatisfactory with major localised problems	TREND:	Declining
PRINCIPAL VULNERABILITY:	Visitor erosion - moderate	NEW ENTRY?:	No
OWNER TYPE:	Local authority	CONTACT:	Nicky Brown 01904 601985
SITE NAME:	Bower Spring cementation furnace		
DESIGNATION:	Scheduled Monument, CA	LIST ENTRY NUMBER:	1004795
CONDITION:	Generally unsatisfactory with major localised problems	TREND:	Declining
PRINCIPAL VULNERABILITY:	Deterioration - in need of management	NEW ENTRY ?:	No
OWNER TYPE:	Charity (heritage)	CONTACT:	Nicky Brown 01904 601985
SITE NAME:	Little Matlock rolling mill immediately south and ea	st of Olive Terrace	e, Bradfield
DESIGNATION:	Scheduled Monument, LB grade II*	LIST ENTRY NUMBER:	1019857
CONDITION:	Generally unsatisfactory with major localised problems	TREND:	Declining
PRINCIPAL VULNERABILITY:	Other	NEW ENTRY?:	No
OWNER TYPE: Private		CONTACT:	Nicky Brown 01904 601985
SITE NAME:	Handlands Romano-British settlement, 460m south	n west of Woodsea	ts Farm, Ecclesfield
DESIGNATION:	Scheduled Monument	LIST ENTRY NUMBER:	1017835
CONDITION:	Generally satisfactory but with significant localised problems	TREND:	Declining
PRINCIPAL VULNERABILITY:	Visitor erosion - extensive	NEW ENTRY?:	No
OWNER TYPE:	Private	CONTACT:	Nicky Brown 01904 601985
SITE NAME:	Willow Garth moated site and fishpond, Ecclesfield	1	
DESIGNATION:	Scheduled Monument, CA	LIST ENTRY NUMBER:	1012477
CONDITION:	Generally satisfactory but with significant localised problems	TREND:	Improving
PRINCIPAL VULNERABILITY:	Scrub/tree growth	NEW ENTRY?:	No
OWNER TYPE:	Private	CONTACT:	Nicky Brown 01904 601985
SITE NAME:	Iron Age and Roman quern workings on Wharnclif	fe Rocks, Stocksbri	dge
DESIGNATION:	Scheduled Monument	LIST ENTRY NUMBER:	1004802
	Generally unsatisfactory with major localised	TREND:	Declining
CONDITION:	problems		
CONDITION: PRINCIPAL VULNERABILITY:	problems Bracken	NEW ENTRY?:	No

PRIORITY CATEGORIES

Immediate risk of further rapid deterioration or loss of fabric; no А

Immediate risk of further rapid deterioration or loss of fabric; solution agreed but not yet В

implemented. C Slow decay; no solution agreed.

 D Slow decay; solution agreed but F not yet implemented.
 E Under repair or in fair to good repair, but no user lidentified; or under threat of vacancy with no obvious new user (applicable only to buildings capable of beneficial use) use).

Repair scheme in progress and (where applicable) end use or user identified; or functionally redundant buildings with new use agreed but not yet implemented.

NOTE Last year's priority category is shown in brackets (otherwise, New Entry is noted).

- CA Conservation Area LB Listed Building LPA Local Planning Authon NP National Park RPG Registered Park and 0 SM Scheduled Monumen UA Unitary Authority WHS World Heritage Site
 - Conservation Area Listed Building Local Planning Authority National Park Registered Park and Garden Scheduled Monument

HERITAGE AT RISK 2022 / NORT				
ALL	SITE NAME:	Oakes Park, Sheffield	Gardens and p	pleasure grounds with early to mid-C18
	DESIGNATION:	Registered Park and Garden grade II, 9 LBs	origins, an early C19 terrace and parkland probably dating from the early C19. Park and gardens compromised by multiple uses, condition of park is poor and listed structures in very poor condition.	
	CONDITION:	Extensive significant problems		
de la contraction de la contra	VULNERABILITY:	High		
	TREND:	Declining		
	NEW ENTRY?:	No		
© Historic England	OWNER TYPE:	Mixed, multiple owners		
	LIST ENTRY NUMBER:	1001160	Contact: Chris Mayes 0191 4031646	
	SITE NAME:	Sheffield General Cemetery	Cemetery of I	836 for Nonconformist burials designed by
	designation:	Registered Park and Garden grade II*, 9 LBs, 2 CAs	a cemetery off a quarried hills	tect Samuel Worth with a chapel, catacombs, fice and a layout which makes dramatic use of side site. Extended in 1846 for Anglican
1 JUN	CONDITION:	Generally unsatisfactory with major localised problems	has been rero	It by Robert Marnock. The Anglican Chapel ofed. The Nonconformist Chapel is now in Its venue. Sheffield City Council has been
	VULNERABILITY:	Medium	awarded Natio	onal Lottery Heritage Fund grant for
	TREND:	Improving	conservation measures which are on site and are due completion in 2023.	
	NEW ENTRY?:	No		
© Historic England	OWNER TYPE:	Local authority, multiple owners		
	LIST ENTRY NUMBER:	1001391	Contact: Chris	s Mayes 0191 4031646
				/
				,
SITE NAME:	Furnace Hill, She	ffield	_	,
SITE NAME: DESIGNATION:	Furnace Hill, She Conservation Are		NEW ENTRY?:	, No
			NEW ENTRY?: TREND:	·
DESIGNATION:	Conservation Are			No
DESIGNATION: CONDITION:	Conservation Are Very bad	ea, 7 LBs, 2 SMs	TREND:	No Deteriorating significantly
DESIGNATION: CONDITION: VULNERABILITY:	Conservation Are Very bad Low	ea, 7 LBs, 2 SMs k	TREND:	No Deteriorating significantly
DESIGNATION: CONDITION: VULNERABILITY: SITE NAME:	Conservation Are Very bad Low Hillsborough Par	ea, 7 LBs, 2 SMs k	TREND: CONTACT:	No Deteriorating significantly Neall Bower (LPA) 07880 413976
DESIGNATION: CONDITION: VULNERABILITY: SITE NAME: DESIGNATION:	Conservation Are Very bad Low Hillsborough Par Conservation Are	ea, 7 LBs, 2 SMs k	TREND: CONTACT: NEW ENTRY?:	No Deteriorating significantly Neall Bower (LPA) 07880 413976 No
DESIGNATION: CONDITION: VULNERABILITY: SITE NAME: DESIGNATION: CONDITION:	Conservation Are Very bad Low Hillsborough Par Conservation Are Poor	ea, 7 LBs, 2 SMs k ea, 9 LBs	TREND: CONTACT: NEW ENTRY?: TREND:	No Deteriorating significantly Neall Bower (LPA) 07880 413976 No Deteriorating
DESIGNATION: CONDITION: VULNERABILITY: SITE NAME: DESIGNATION: CONDITION: VULNERABILITY:	Conservation Are Very bad Low Hillsborough Par Conservation Are Poor Low Sheffield General	ea, 7 LBs, 2 SMs k ea, 9 LBs	TREND: CONTACT: NEW ENTRY?: TREND:	No Deteriorating significantly Neall Bower (LPA) 07880 413976 No Deteriorating
DESIGNATION: CONDITION: VULNERABILITY: SITE NAME: DESIGNATION: CONDITION: VULNERABILITY: SITE NAME:	Conservation Are Very bad Low Hillsborough Par Conservation Are Poor Low Sheffield General	ea, 7 LBs, 2 SMs k ea, 9 LBs I Cemetery	TREND: CONTACT: NEW ENTRY?: TREND: CONTACT:	No Deteriorating significantly Neall Bower (LPA) 07880 413976 No Deteriorating Neall Bower (LPA) 07880 413976
DESIGNATION: CONDITION: VULNERABILITY: SITE NAME: DESIGNATION: VULNERABILITY: SITE NAME: DESIGNATION:	Conservation Are Very bad Low Hillsborough Par Conservation Are Poor Low Sheffield General Conservation Are	ea, 7 LBs, 2 SMs k ea, 9 LBs I Cemetery	TREND: CONTACT: NEW ENTRY?: TREND: CONTACT:	No Deteriorating significantly Neall Bower (LPA) 07880 413976 No Deteriorating Neall Bower (LPA) 07880 413976
DESIGNATION: CONDITION: VULNERABILITY: SITE NAME: DESIGNATION: CONDITION: VULNERABILITY: SITE NAME: DESIGNATION: CONDITION:	Conservation Are Very bad Low Hillsborough Par Conservation Are Poor Low Sheffield General Conservation Are Very bad	ea, 7 LBs, 2 SMs k ea, 9 LBs I Cemetery	TREND: CONTACT: NEW ENTRY?: TREND: CONTACT: NEW ENTRY?: TREND:	No Deteriorating significantly Neall Bower (LPA) 07880 413976 No Deteriorating Neall Bower (LPA) 07880 413976 No No No significant change
DESIGNATION: CONDITION: VULNERABILITY: SITE NAME: DESIGNATION: VULNERABILITY: SITE NAME: DESIGNATION: CONDITION: VULNERABILITY: VULNERABILITY:	Conservation Are Very bad Low Hillsborough Par Conservation Are Poor Low Sheffield General Conservation Are Very bad Low	ea, 7 LBs, 2 SMs k ea, 9 LBs I Cemetery ea, 10 LBs, part in RPG grade II*	TREND: CONTACT: NEW ENTRY?: TREND: CONTACT: NEW ENTRY?: TREND:	No Deteriorating significantly Neall Bower (LPA) 07880 413976 No Deteriorating Neall Bower (LPA) 07880 413976 No No No significant change
DESIGNATION: CONDITION: VULNERABILITY: SITE NAME: CONDITION: VULNERABILITY: SITE NAME: DESIGNATION: CONDITION: VULNERABILITY: SITE NAME: SITE NAME:	Conservation Are Very bad Low Hillsborough Par Conservation Are Poor Low Sheffield General Conservation Are Very bad Low	ea, 7 LBs, 2 SMs k ea, 9 LBs I Cemetery ea, 10 LBs, part in RPG grade II*	TREND: CONTACT: NEW ENTRY?: TREND: CONTACT: NEW ENTRY?: TREND: CONTACT:	No Deteriorating significantly Neall Bower (LPA) 07880 413976 No Deteriorating Neall Bower (LPA) 07880 413976 No No significant change Neall Bower (LPA) 07880 413976

PRIORITY CATEGORIES

Immediate risk of further rapid deterioration or loss of fabric; no А

- B Immediate risk of further rapid deterioration or loss of fabric; solution agreed.
 C Slow decay; no solution agreed.

 D Slow decay; solution agreed but F not yet implemented.
 E Under repair or in fair to good repair, but no user identified; or under threat of vacancy with no obvious new user (applicable only to buildings capable of beneficial use) use).

Repair scheme in progress and (where applicable) end use or user identified; or functionally redundant buildings with new use agreed but not yet implemented.

NOTE Last year's priority category is shown in brackets (otherwise, New Entry is noted).

- CA Conservation Area LB Listed Building LPA Local Planning Authon NP National Park RPG Registered Park and 0 SM Scheduled Monumen UA Unitary Authority WHS World Heritage Site Conservation Area Listed Building Local Planning Authority National Park Registered Park and Garden Scheduled Monument


SITE NAME:

OWNER TYPE:

LIST ENTRY NUMBER:

WEST YORKSHIRE

BRADFORD



SITE NAME:	Feversham Street First School, Feversham Street	Gothic Revival style school of 1873 commissioned by the Bradford School Board in response to the 1870 Elementary
DESIGNATION:	Listed Building grade II*	Education Act and designed by Lockwood and Mawson. This school later became the first mixed Higher Elementary
CONDITION:	Poor	Board School in England. It closed as a school in 1993 and its condition has subsequently deteriorated. Roofs are in
OCCUPANCY:	Part occupied/part in use	very poor condition.
PRIORITY CATEGORY:	C (C)	
OWNER TYPE:	Private	
LIST ENTRY NUMBER:	33 62	Contact: Bryan Davies 01904 601867

Silk mill with boiler house, chimney and warehouse. 1870

© Historic England

© Historic England



	SHE NAHL.	buildings and boiler house), Heaton Street, Heaton	to 1873 with later additions. Partial scheme of residential and office conversion complete. A Project Development
	DESIGNATION:	Listed Building grade II*, CA	Grant for Heritage at Risk was awarded by Historic England to develop a scheme to retain and repair the
	CONDITION:	Fair	imposing perimeter wall. Accepted in 2019. Some repairs to the walls have been undertaken with steel propping. A
	OCCUPANCY:	Part occupied/part in use	costed masterplan is complete with new use proposed,
	PRIORITY CATEGORY:	F (D)	structural and architectural treatment to the walls has been drawn up. The perimeter walls are still vunerable.
	OWNER TYPE:	Commercial company	
	LIST ENTRY NUMBER:	1314426	Contact: Bryan Davies 01904 601867
	SITE NAME:	Leventhorpe Hall, 1289 and 1291, Thornton Road, Lower Grange	Late C17 house with C19 additions. Roof structure intact but at risk of further decay and eventual collapse. Main walls, despite significant areas of movement are capable of
	SITE NAME: DESIGNATION:	1291, Thornton Road, Lower	but at risk of further decay and eventual collapse. Main walls, despite significant areas of movement are capable of repair. All the windows require replacement.The Hall
L a		1291, Thornton Road, Lower Grange	but at risk of further decay and eventual collapse. Main walls, despite significant areas of movement are capable of repair. All the windows require replacement. The Hall forms part of a group of historic buildings that includes two grade II listed barns. A new owner has secured Planning
	DESIGNATION:	1291, Thornton Road, Lower Grange Listed Building grade II*	but at risk of further decay and eventual collapse. Main walls, despite significant areas of movement are capable of repair. All the windows require replacement. The Hall forms part of a group of historic buildings that includes two grade II listed barns. A new owner has secured Planning Permission and Listed Building Consent for alterations to bring the property back into use supported by the
	DESIGNATION: CONDITION:	1291, Thornton Road, Lower Grange Listed Building grade II* Poor	but at risk of further decay and eventual collapse. Main walls, despite significant areas of movement are capable of repair. All the windows require replacement. The Hall forms part of a group of historic buildings that includes two grade II listed barns. A new owner has secured Planning Permission and Listed Building Consent for alterations to

Manningham Mill (ancillary

Commercial company

1133692

© Historic England



Worsted mill built between 1866 and 1877 for [&] Craven. SITE NAME: Dalton Mills, all attached The site comprises three multi-storey mills: Tower Mill (not at risk), Genappe Mill and New Mill. There are also buildings and yard surface, Dalton Lane, Keighley several ancillary buildings, chimney and intact surviving DESIGNATION: Listed Building grade II* machinery. Genappe Mill was subject to an extensive fire in March 2022 which resulted in collapse of the internal roof CONDITION Very bad and floor structure with perimeter walls now free-standing. OCCUPANCY: Part occupied/part in use PRIORITY CATEGORY: A (C) OWNER TYPE: Private

© Historic England



	LIST ENTRY NUMBER:	1134129	Contact: Antony Lowe 01904 601869
_	SITE NAME:	Mill Building at Low Mills, Low Mill Lane, Keighley	Late C18. Early cotton mill, adjacent to supermarket and car park. Discussions underway with new owner regarding
	DESIGNATION:	Listed Building grade II*	potential reuse and development.
	CONDITION:	Very bad	
	OCCUPANCY:	Vacant/not in use	
	PRIORITY CATEGORY:	A (A)	
	OWNER TYPE:	Commercial company	
	LIST ENTRY NUMBER:	1200162	Contact: Nicky Brown 01904 601985

© Historic England

PRIORITY CATEGORIES

- Immediate risk of further rapid deterioration or loss of fabric; no А
- solution agreed. Immediate risk of further rapid В deterioration or loss of fabric; solution agreed but not yet implemented.
- С Slow decay; no solution agreed.
- Slow decay; solution agreed but F not yet implemented. D Under repair or in fair to good repair, but no user identified; or under threat of vacancy with no Е obvious new user (applicable only to buildings capable of beneficial

use).

Repair scheme in progress and (where applicable) end use or user identified; or functionally redundant buildings with new use agreed but not yet implemented.

NOTE Last year's priority category is shown in brackets (otherwise, New Entry is noted).

Contact: Bryan Davies 01904 601867

ABBREVIATIONS

- Conservation Area Listed Building CA
- LB LPA

 - Local Planning Authority National Park NP
 - Registered Park and Garden Scheduled Monument RPG
 - SM ŬA
 - Unitary Authority World Heritage Site WHS

V. 1	SITE NAME:	Bradford Synagogue (Reform), Bowland Street	Synagogue of 1880 to 1881 in the Moorish revival style by Francis and Thomas Healey. The principal elevation is of
THE REAL PROPERTY	DESIGNATION:	Listed Place of Worship grade II*	gold and red banded ashlar with bracketed eaves and an ornate pierced parapet. It has a central raised panel with a
	CONDITION:	Fair	Hebrew inscription beneath the cresting incorporating the Star of David. Repair works to the roofs and rainwater
	PRIORITY CATEGORY:	F (F)	goods were carried out in 2015 with funding from the
	OWNER TYPE:	Religious organisation	National Lottery Heritage Fund's former Grants for Places of Worship scheme. An outbreak of dry rot has been
	LIST ENTRY NUMBER:	1227613	treated and the building is being monitored to ensure that it does not recur.

© Historic England



SITE NAME:	Church of St John, Wakefield Road	Dating to 1842, this church was built at the expense of the Bowling Iron Company. The architects, RH and S Sharpe of
DESIGNATION:	Listed Place of Worship grade II	York, were assisted by Fred Stott, works engineer at the Bowling Foundry, as its construction made extensive use of
CONDITION:	Poor	iron. Roof coverings, rainwater goods and cast iron windows are in poor condition. A Faculty has been
PRIORITY CATEGORY:	D (C)	granted for repairs.
OWNER TYPE:	Religious organisation	
LIST ENTRY NUMBER:	3 4 37	Contact: Bryan Davies 01904 601867

Contact: Bryan Davies 01904 601867

© Historic England

	SITE NAME:	Church of St Saviour, Ings Way, Fairweather Green	Church of 1966 with attached hall of 1971, both designed by architect George Pace. Characterised by asymmetric
	DESIGNATION:	Listed Place of Worship grade II	arrangement of roofs, exposed structure and juxtaposition of materials, this is a complete and largely unaltered
	CONDITION:	Poor	example of Pace's work. The asphalt roof and windows are in very poor condition. Repair works to the roof were
	PRIORITY CATEGORY:	C (C)	carried out in 2016 with funding from the National Lottery
	OWNER TYPE:	Religious organisation	Heritage Fund's former Grants for Places of Worship scheme. A further phase of work is required to repair the
	LIST ENTRY NUMBER:	3923 2	windows.
			Contact: Bryan Davies 01904 601867

© Historic England

SITE NAME:	Church of St Paul and St Jud Church Street	dating from 1847 to 1848 by architects Mallinson and
DESIGNATIO	DN: Listed Place of Worship grad CA	e II, Healy. Roofs are in poor condition. Repairs were carried out in 2016 to the tower and spire and the chancel and north transept roofs with funding from the National
CONDITION	N: Poor	Lottery Heritage Fund's former Grants for Places of Worship scheme. Further phases of repair are required to
PRIORITY C	ATEGORY: C (C)	put the roofs of the nave, south transept, choir vestry and
OWNER TY	PE: Religious organisation	aisles into good condition. A Faculty has been granted for some repairs to the north porch.
LIST ENTRY	NUMBER: 332 6	Contact: Bryan Davies 01904 601867

© Historic England



	SITE NAME:	Church of St James, Haworth Road Crossroads, Haworth, Cross Roads and Stanbury	Parish church of 1909 to 1910 designed by JB Bailey & Son of Keighley. The building comprises nave with north and south aisles; chancel with organ chamber, vestry and
í.	DESIGNATION:	Listed Place of Worship grade II	sacristy and a north west porch which was to have formed the lowest stage of a tower that was never built. Aisle
	CONDITION:	Poor	windows incorporate modern stained glass. Aisle roofs, rainwater goods and clerestory windows were repaired in
王	PRIORITY CATEGORY: C (C	C (C)	2016 with funding from the National Lottery Heritage
	OWNER TYPE:	Religious organisation	Fund's former Grants for Places of Worship scheme. High- level roofs have subsequently deteriorated and require a
	LIST ENTRY NUMBER:	1266785	further phase of repair.
			Contact: Bryan Davies 01904 601867

© Historic England

PRIORITY CATEGORIES

implemented.

А

В

Immediate risk of further rapid deterioration or loss of fabric; no

Immediate risk of further rapid deterioration or loss of fabric; solution agreed but not yet

C Slow decay; no solution agreed.

 D Slow decay; solution agreed but F not yet implemented.
 E Under repair or in fair to good repair, but no user identified; or under threat of vacancy with no obvious new user (applicable only to buildings capable of beneficial use) use).

Repair scheme in progress and (where applicable) end use or user identified; or functionally redundant buildings with new use agreed but not yet implemented.

NOTE Last year's priority category is shown in brackets (otherwise, New Entry is noted).

- CA LB
- LPA NP RPG SM
- Conservation Area Listed Building Local Planning Authority National Park Registered Park and Garden Scheduled Monument
- UA Unitary Authority WHS World Heritage Site

	SITE NAME:	Church of St Paul, Kirkgate, Shipley	Commissioners' Church of 1823 to 1825 designed in the Perpendicular style by John Oates of Halifax. Roofs,
	DESIGNATION:	Listed Place of Worship grade II	rainwater goods, high-level masonry and glazing are all in poor condition. Repair works to the south slope of the
	CONDITION:	Fair	nave were carried out in 2015 with funding from the National Lottery Heritage Fund's former Grants for Places
	PRIORITY CATEGORY:	C (C)	of Worship scheme. A second National Lottery Heritage
	OWNER TYPE:	Religious organisation	Fund grant was accepted in 2017 and repairs to the north slope of the nave were completed in 2018. A final phase of
	LIST ENTRY NUMBER:	1133546	work to repair the chancel is still required.
			Contact: Giles Proctor 01904 601981

© Historic England

	SITE NAME:	Church of St Stephen, Donisthorpe Street, Trident	Victorian city church. All roofs were in poor condition leading to extensive water penetration and timber decay
	DESIGNATION:	Listed Place of Worship grade II	throughout the church. Grant-aided repair works to the north, east and south elevations have now been completed
	CONDITION:	Fair	with funding from both the National Lottery Heritage Fund and Historic England's former Repair Grants for Places of
	PRIORITY CATEGORY:	C (C)	Worship scheme and National Lottery Heritage Fund's
	OWNER TYPE:	Religious organisation	former Grants for Places of Worship scheme. Internal repairs including the installation of a new heating system
	LIST ENTRY NUMBER:	33 74	have recently been undertaken. Repairs to the west elevation and tower are still required.
			clevation and tower are still required.

© Historic England

CO PRI OW

SITE NAME:	Twelve Apostles stone circle, Burley Moor, Burle	еу	
DESIGNATION:	Scheduled Monument	LIST ENTRY NUMBER:	1011763
CONDITION:	Generally unsatisfactory with major localised problems	TREND:	Declining
PRINCIPAL VULNERABILITY:	Visitor erosion - extensive	NEW ENTRY?:	No
OWNER TYPE:	Private	CONTACT:	Nicky Brown 01904 601985
SITE NAME:	Late prehistoric enclosed settlement known as C	Catstones Ring on Cat	tstones Hill, Cullingworth
DESIGNATION:	Scheduled Monument	LIST ENTRY NUMBER:	1018240

ONDITION:	Generally unsatisfactory with major localised problems	TREND:	Declining
RINCIPAL VULNERABILITY:	Bracken	NEW ENTRY ?:	No
WNER TYPE:	Private	CONTACT:	Nicky Brown 01904 601985

Whinburn, Keighley

grade II, 3 LBs

High

No

Private

1001643

Declining

Registered Park and Garden

Generally unsatisfactory with

major localised problems



SITE NAME:
DESIGNATION:
CONDITION:
VULNERABILITY:
TREND:

D

Е

NEW ENTRY ?:

OWNER TYPE:

LIST ENTRY NUMBER:

© Historic England

Contact: Chris Mayes 0191 4031646

Gardens and pleasure grounds belonging to Whinburn Lodge partly laid out c1897 with additional formal

landscaping and features dating from 1912 to 1938, with

structures are in need of repair. The house has fine

Edwardian interiors. The property is currently for sale.

some design work in the latter period by TH Mawson and Son. The gardens are overgrown and its buildings and

Contact: Bryan Davies 01904 601867

SITE NAME:	Apsley Crescent, Manningham, Bradford		
DESIGNATION:	Conservation Area, 15 LBs	NEW ENTRY?:	No
CONDITION:	Poor	TREND:	Deteriorating
VULNERABILITY:	Low	CONTACT:	Jon Ackroyd (LPA) 01274 433952

PRIORITY CATEGORIES

Immediate risk of further rapid deterioration or loss of fabric; no А

- solution agreed. Immediate risk of further rapid deterioration or loss of fabric; В solution agreed but not yet implemented.
- C Slow decay; no solution agreed.

Slow decay; solution agreed but F not yet implemented.

Under repair or in fair to good repair, but no user identified; or under threat of vacancy with no obvious new user (applicable only to buildings capable of beneficial use).

Repair scheme in progress and (where applicable) end use or user identified; or functionally redundant buildings with new use agreed but not yet implemented.

NOTE Last year's priority category is shown in brackets (otherwise, New Entry is noted).

- CA
- LB LPA
- Conservation Area Listed Building Local Planning Authority National Park
- NP RPG Registered Park and Garden Scheduled Monument
- SM
- UA Unitary Authority WHS World Heritage Site

SITE NAME:	Devonshire Park and Cliffe Castle, Keighley, Keigh	lley	
DESIGNATION:	Conservation Area, 10 LBs	NEW ENTRY?:	No
CONDITION:	Poor	TREND:	Deteriorating
VULNERABILITY:	Low	CONTACT:	Jon Ackroyd (LPA) 01274 433952
SITE NAME:	Great Horton		
DESIGNATION:	Conservation Area, 43 LBs, part in RPG grade II	NEW ENTRY?:	No
CONDITION:	Very bad	TREND:	Deteriorating
VULNERABILITY:	Low	CONTACT:	Jon Ackroyd (LPA) 01274 433952
SITE NAME:	Heaton Estates		
DESIGNATION:	Conservation Area, 8 LBs	NEW ENTRY?:	No
CONDITION:	Poor	TREND:	Deteriorating
VULNERABILITY:	Low	CONTACT:	Jon Ackroyd (LPA) 01274 433952
SITE NAME:	Idle and The Green		
DESIGNATION:	Conservation Area, 36 LBs	NEW ENTRY?:	No
CONDITION:	Very bad	TREND:	Deteriorating
VULNERABILITY:	Low	CONTACT:	Jon Ackroyd (LPA) 01274 433952
SITE NAME:	Little Horton Lane, Bradford, Trident		
DESIGNATION:	Conservation Area, 60 LBs	NEW ENTRY?:	No
CONDITION:	Poor	TREND:	Deteriorating
VULNERABILITY:	Low	CONTACT:	Jon Ackroyd (LPA) 01274 433952
SITE NAME:	North Park Road		
DESIGNATION:	Conservation Area, 13 LBs, part in RPG grade II	NEW ENTRY?:	No
CONDITION:	Very bad	TREND:	Deteriorating
VULNERABILITY:	Low	CONTACT:	Jon Ackroyd (LPA) 01274 433952
SITE NAME:	Southfield Square, Manningham, Bradford		
DESIGNATION:	Conservation Area, 6 LBs	NEW ENTRY?:	No
CONDITION:	Poor	TREND:	Deteriorating
VULNERABILITY:	Low	CONTACT:	Jon Ackroyd (LPA) 01274 433952
SITE NAME:	St Paul		
DESIGNATION:	Conservation Area, 18 LBs, part in RPG grade II	NEW ENTRY?:	No
CONDITION:	Very bad	TREND:	Deteriorating
VULNERABILITY:	Low	CONTACT:	Jon Ackroyd (LPA) 01274 433952
SITE NAME:	The Goitside, Bradford		
DESIGNATION:	Conservation Area, 5 LBs	NEW ENTRY?:	No
CONDITION:	Very bad	TREND:	Deteriorating
VULNERABILITY:	Low	CONTACT:	Jon Ackroyd (LPA) 01274 433952
SITE NAME:	Thornton		
DESIGNATION:	Conservation Area, 52 LBs	NEW ENTRY?:	No
CONDITION:	Very bad	TREND:	Deteriorating
VULNERABILITY:	Low	CONTACT:	Jon Ackroyd (LPA) 01274 433952

PRIORITY CATEGORIES

Immediate risk of further rapid deterioration or loss of fabric; no А

Immediate risk of further rapid deterioration or loss of fabric; solution agreed but not yet В

implemented. C Slow decay; no solution agreed.

D Slow decay; solution agreed but F not yet implemented.
 E Under repair or in fair to good repair, but no user identified; or under threat of vacancy with no obvious new user (applicable only to buildings capable of beneficial use)

use).

Repair scheme in progress and (where applicable) end use or user identified; or functionally redundant buildings with new use agreed but not yet implemented.

NOTE Last year's priority category is shown in brackets (otherwise, New Entry is noted).

ABBREVIATIONS

CA Conservation Area LB Listed Building LPA Local Planning Authon NP National Park RPG Registered Park and 0 SM Scheduled Monumen UA Unitary Authority WHS World Heritage Site

- Conservation Area Listed Building Local Planning Authority National Park Registered Park and Garden Scheduled Monument

BRADFORD / KIRKLEES /	LEEDS		
1. 1. 1. 1.	SITE NAME:	Battle of Adwalton Moor, Drighlington	The 1643 battle during the English Civil War on moorland outside Bradford in which some 14,000 men fought, gave
	DESIGNATION:	Registered Battlefield, LB grade II	control of the north of England to the Royalists. The battlefield faces various development pressures. Historic
A complete and a second	CONDITION:	Generally satisfactory but with significant localised problems	England is advising Local Planning Authorities on managing these issues through their respective Local Plans.
	VULNERABILITY:	High	
	TREND:	Stable	
	PRIORITY CATEGORY:	D (D)	
© Battlefields Trust	OWNER TYPE:	Private	
	LIST ENTRY NUMBER:	1000000	Contact: Keith Emerick 01904 601988

CALDERDALE

	SITE NAME:	Former boiler house and attached chimney to north of Old Lane Mill, Old Lane	Boiler house and integral chimney of 1827 to 1828, built to serve Old Lane Mill which is the oldest and largest surviving example of a multi-storey, steam-powered, iron-framed
THE PARTY OF	DESIGNATION:	Listed Building grade II*	textile mill in Halifax. Not in use and in poor repair.
nin se	CONDITION:	Very bad	
	OCCUPANCY:	Vacant/not in use	
IS SA'IC'	PRIORITY CATEGORY:	C (C)	
and the second second	OWNER TYPE:	Private	
© Historic England	LIST ENTRY NUMBER:	1272533	Contact: Nicky Brown 01904 601985
STURES	SITE NAME:	Old Lane Mill, Old Lane, Rawson's Mill, Old Lane	Worsted mill of 1825 to 1828, the oldest and largest surviving example of a multi-storey, steam-powered, iron-
A BURNER	DESIGNATION:	Listed Building grade II*	framed textile mill in Halifax. Unoccupied and in poor repair. This site has been subject to heritage crime.
Numina	CONDITION:	Poor	· · ·
C Shara (OCCUPANCY:	Vacant/not in use	
And Mile A.	PRIORITY CATEGORY:	C (C)	
	OWNER TYPE:	Private	
© Historic England	LIST ENTRY NUMBER:	1244144	Contact: Nicky Brown 01904 601985
The proceeding of the	SITE NAME:	Ovenden Hall, Ovenden Road	Completed 1662 for Joseph Fourness, a wealthy agent
ALL ALL	DESIGNATION:	Listed Building grade II*	engaged in the buying and selling of cloth in London. It has an imposing south front of higher quality masonry, originally
	CONDITION:	Poor	with three gables; the west wing was added in the late C19. A service wing was added in the C18 and has recently been
	OCCUPANCY:	Vacant/not in use	converted to self-contained dwellings. The roof to the hall
P	PRIORITY CATEGORY:	C (C)	is in poor condition with attendant decay. The building has been subject to heritage crime. Historic England is working

Commercial company

1242456

© Historic England

opportunities for reuse.

Contact: Jane Jackson 01904 601880

PRIORITY CATEGORIES

- Immediate risk of further rapid deterioration or loss of fabric; no А
- Immediate risk of further rapid deterioration or loss of fabric; solution agreed but not yet В implemented.
- C Slow decay; no solution agreed.

OWNER TYPE:

LIST ENTRY NUMBER:

 D Slow decay: solution agreed but F not yet implemented.
 E Under repair or in fair to good repair, but no user identified; or under threat of vacancy with no obvious new user (applicable only to buildings capable of beneficial use) use).

Repair scheme in progress and (where applicable) end use or user identified; or functionally redundant buildings with new use agreed but not yet implemented.

NOTE Last year's priority category is shown in brackets (otherwise, New Entry is noted).

ABBREVIATIONS

with the owners to cost repairs to the building and explore

- CA LB
- LPA NP RPG SM
- Conservation Area Listed Building Local Planning Authority National Park Registered Park and Garden Scheduled Monument
- UA Unitary Authority WHS World Heritage Site
- 110

	SITE NAME:	Scout Hall, Lee Lane, Halifax	Late C17 house. The interior has been converted and is
Files	DESIGNATION:	Listed Building grade II*	occupied as a dwelling. The external stone work repairs are not yet complete.
1 7 30	CONDITION:	Fair	
	OCCUPANCY:	Occupied/in use	
Hellan	PRIORITY CATEGORY:	F (F)	
The Lat	OWNER TYPE:	Private	
	LIST ENTRY NUMBER:	1203783	Contact: Bryan Davies 01904 601867

© Historic England

A star	SITE NAME:	Former lock-up, 121, Keighley Road, Illingworth, Halifax	Dating to 1823 the lock-up is a small two-storey building with coursed sandstone walls and stone slate roof. The
	DESIGNATION:	Listed Building grade II*	roof covering and drainage is in very poor condition. North Halifax Historic Buildings Preservation Trust hopes to
	CONDITION:	Very bad	acquire the building by asset transfer from the Local Authority. A condition survey and options appraisal has
	OCCUPANCY:	Vacant/not in use	been completed with grant from the Architectural Heritage
	PRIORITY CATEGORY:	B (B)	Fund and a schedule of repair has been developed with grant from Historic England. A working party, organised by
0	OWNER TYPE:	Local authority	the Society for the Protection of Ancient Buildings, has carried out some holding repairs.
© Historic England	LIST ENTRY NUMBER:	1314017	Contact: Nicky Brown 01904 601985



© Historic England

© Historic England

OWNER TYPE:	Local authority	carried out some holding repairs.
LIST ENTRY NUMBER:	1314017	Contact: Nicky Brown 01904 601985
SITE NAME:	Double aisled barn to north west of Kirklees Priory Gatehouse, Kirklees Park, Brighouse	Aisled barn. One of the farm buildings of the former Priory, with a C15 timber frame, later stone-clad. The north east corner of stables and the north threshing porch are unstable. The roof of the stables is in poor condition,
DESIGNATION:	Listed Building grade I, RPG grade II	although some maintenance has been carried out. Repair and reuse is under discussion.
CONDITION:	Fair	
OCCUPANCY:	Part occupied/part in use	
PRIORITY CATEGORY:	C (C)	
OWNER TYPE:	Private	
LIST ENTRY NUMBER:	1133848	Contact: Giles Proctor 01904 601981
	LIST ENTRY NUMBER: SITE NAME: DESIGNATION: CONDITION: OCCUPANCY: PRIORITY CATEGORY: OWNER TYPE:	LIST ENTRY NUMBER:1314017SITE NAME:Double aisled barn to north west of Kirklees Priory Gatehouse, Kirklees Park, BrighouseDESIGNATION:Listed Building grade I, RPG grade IICONDITION:FairOCCUPANCY:Part occupied/part in usePRIORITY CATEGORY:C (C)OWNER TYPE:Private



	LIST ENTRY NUMBER:	1133848	Contact: Giles Proctor 01904 601981
	SITE NAME:	Home Farm Building No. 6, Kirklees Park, Brighouse	Early C17 cowhouse and a two cell house, possibly originally a slaughter house. The east gable wall and the
	DESIGNATION:	Listed Building grade II*, RPG grade II	roof have partially collapsed. The fallen material has been cleared and the building has been made safe.
	CONDITION:	Very bad	
	OCCUPANCY:	Vacant/not in use	
	PRIORITY CATEGORY:	C (C)	
	OWNER TYPE:	Private	
	LIST ENTRY NUMBER:	1133805	Contact: Giles Proctor 01904 601981



	SITE NAME:	L-shaped aisled barn, Kirklees Park, Brighouse	Aisled barn, early C16, encased in stone during the early to mid-C17. An area of roof is missing to the north and there
5	DESIGNATION:	Listed Building grade II*, RPG grade II	is some timber decay to the frame. Some maintenance has been undertaken.
A	CONDITION:	Fair	
	OCCUPANCY:	Vacant/not in use	
	PRIORITY CATEGORY:	C (C)	
	OWNER TYPE:	Private	
	LIST ENTRY NUMBER:	1133808	Contact: Giles Proctor 01904 601981

PRIORITY CATEGORIES

© Historic England

- Immediate risk of further rapid deterioration or loss of fabric; no А
- Immediate risk of further rapid deterioration or loss of fabric; solution agreed but not yet В implemented.
- C Slow decay; no solution agreed.

use).

D Slow decay; solution agreed but F not yet implemented.
 E Under repair or in fair to good repair, but no user identified; or under threat of vacancy with no obvious new user (applicable only to buildings capable of beneficial use)

Repair scheme in progress and (where applicable) end use or user identified; or functionally redundant buildings with new use agreed but not yet implemented.

NOTE Last year's priority category is shown in brackets (otherwise, New Entry is noted).

ABBREVIATIONS

- CA Conservation Area LB Listed Building LPA Local Planning Authon NP National Park RPG Registered Park and 0 SM Scheduled Monumen UA Unitary Authority WHS World Heritage Site
 - Conservation Area Listed Building Local Planning Authority National Park Registered Park and Garden Scheduled Monument



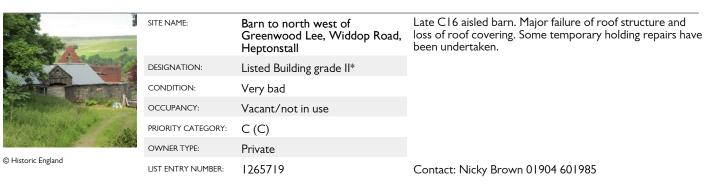
SITE NAME:	Malthouse, Kirklees Park, Brighouse	Malthouse, late C17, which forms part of a farm complex. The building is in a stable condition, but disused.
designation:	Listed Building grade I, RPG grade II	
CONDITION:	Fair	
OCCUPANCY:	Vacant/not in use	
PRIORITY CATEGORY:	C (C)	
OWNER TYPE:	Private	
LIST ENTRY NUMBER:	1133809	Contact: Giles Proctor 01904 601981

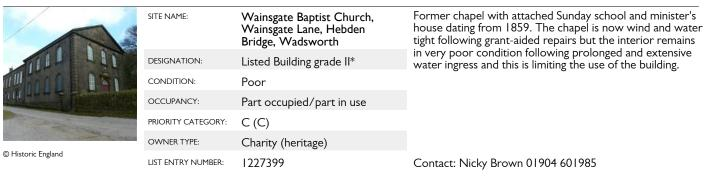
© Historic England



18	SITE NAME:	Broad Bottom Old Hall, Mytholmroyd, Hebden Royd	A rare and important example of an aisled timber-framed open hall dating to 1464 and encased in stone in late-C16.
	DESIGNATION:	Listed Building grade II*	Watertight but vacant for some years and vulnerable to decay without a sustaining use. Old Hall was probably built
	CONDITION:	Fair	for the Draper family, who were cloth merchants. The estate is typical of the post-medieval economy of the
	OCCUPANCY:	Vacant/not in use	Calder valley combining small-scale farming with textile
	PRIORITY CATEGORY:	D (D)	production. Tree ring dating and a historical and architectural survey have been completed. Historic England
1	OWNER TYPE:	Private	grant-aided project development is complete.
	LIST ENTRY NUMBER:	1279330	Contact: Nicky Brown 01904 601985

© Historic England







V	SITE NAME:	Church of St Peter, Town Gate, Halifax	Church of 1763 to 1766 in the Classical style, based on the design for the Church of the Holy Trinity, Leeds. The
	DESIGNATION:	Listed Place of Worship grade I	building incorporates a nave with massive composite columns and horseshoe gallery, north organ chamber and
	CONDITION:	Poor	vestry, apsidal sanctuary and three-stage west tower. The finely decorated interior is particularly noteworthy and
- martin	PRIORITY CATEGORY:	C (C)	includes Royal Arms dated 1766 flanked by four cartouches
	OWNER TYPE:	Religious organisation	with coats of arms by Guiseppe Cortese, the Ten Commandments and relief figures of Moses and Jesus.
ę.	LIST ENTRY NUMBER:	1313775	Water ingress is causing damage to the finishes and decorations.

© Historic England

Contact: Bryan Davies 01904 601867

PRIORITY CATEGORIES

Immediate risk of further rapid deterioration or loss of fabric; no А

- solution agreed. Immediate risk of further rapid В deterioration or loss of fabric; solution agreed but not yet implemented.
- C Slow decay; no solution agreed.
- Slow decay; solution agreed but F not yet implemented.

D

Е

Under repair or in fair to good repair, but no user identified; or under threat of vacancy with no obvious new user (applicable only to buildings capable of beneficial use)

Repair scheme in progress and (where applicable) end use or user identified; or functionally redundant buildings with new use agreed but not yet implemented.

NOTE Last year's priority category is shown in brackets (otherwise, New Entry is noted).

- Conservation Area Listed Building CA LB
- I PA
- Local Planning Authority National Park NP
- RPG Registered Park and Garden Scheduled Monument
- SM ŬA
- Unitary Authority World Heritage Site WHS

	SITE NAME:	Church of St Paul, Queen's Road, King Cross	Large parish church of 1911 to 1912 in the free- Perpendicular style by Sir Charles Nicholson. The church
	DESIGNATION:	Listed Place of Worship grade II*	comprises a three-stage west tower; nave with aisles and porches; chancel with chapel, vestries and an organ chamber with a south-west bellcote turret. Masonry is in poor condition, particularly to the tower which suffers extensive water ingress. Tower and nave roofs are also
	CONDITION:	Poor	
	PRIORITY CATEGORY:	D (D)	
	OWNER TYPE:	Religious organisation	defective. A scheme has been developed for repair and consents have been obtained.
	LIST ENTRY NUMBER:	1258113	Contact: Bryan Davies 01904 601867

© Historic England



SITE NAME: Christ Church, Church Lane, Mount Pellon Large Gothic Revival Commissioners' Church b to 1854. Roofs and rainwater goods are in poor	ult in 1853
	- condition
and structural issues are affecting the south arca Listed Place of Worship grade II National Lottery Heritage Fund Grants for Place	es of
CONDITION: Poor Worship Repair grant was accepted in 2018 and have been carried out to the south arcade and t	d repairs
PRIORITY CATEGORY: C (C) masonry and rainwater goods of the tower and	Lady
OWNER TYPE: Religious organisation Chapel. A further phase of roof repair will be re return all of the building to good condition.	quired to
LIST ENTRY NUMBER: 1313998 Contact: Bryan Davies 01904 601867	

© Historic England

and deci

ti.	SITE NAME:	Church of St James, Church Lane, Hebden Royd	Early C19 Gothic church, with additions by Richard Norman Shaw. The north slope of the roof was re-covered
1 *	DESIGNATION:	Listed Place of Worship grade II	in 2016 with the support of a National Lottery Heritage Fund Grant for Places of Worship. A further NLHF grant
A Mar 1	CONDITION:	Fair	for the re-covering of the south roof slope has been withdrawn, although some urgent repairs have been
	PRIORITY CATEGORY:	C (C)	carried out.
Heren al an and	OWNER TYPE:	Religious organisation	
	LIST ENTRY NUMBER:	1229139	Contact: Giles Proctor 01904 601981

© Historic England

ric England	SITE NAME:	Church of St Michael and All Angels, Burnley Road, Todmorden	A Gothic/Tudor Revival church dating to 1902 with embattled west tower and octagonal spire. The building is constructed from hammer-dressed stone with ashlar
	DESIGNATION:	Listed Place of Worship grade II	dressings. The vestry roof has recently been repaired. Some further work is needed to the south aisle roof and
	CONDITION:	Fair	the tower.
	PRIORITY CATEGORY:	C (C)	
	OWNER TYPE:	Religious organisation	
	LIST ENTRY NUMBER:	1133755	Contact: Giles Proctor 01904 601981

© Historic England

SITE NAME:	Castle Hill univallate defended settlement, Kirklees	s Park	
DESIGNATION:	Scheduled Monument, LB grade II, RPG grade II	LIST ENTRY NUMBER:	1005806
CONDITION:	Generally unsatisfactory with major localised problems	TREND:	Declining
PRINCIPAL VULNERABILITY:	Scrub/tree growth	NEW ENTRY?:	No
OWNER TYPE:	Private	CONTACT:	Nicky Brown 01904 601985
SITE NAME:	Mill gas plant, Shaw Lodge Mills		
SITE NAME: DESIGNATION:	Mill gas plant, Shaw Lodge Mills Scheduled Monument	LIST ENTRY NUMBER:	1005783
	0 1 1 0	LIST ENTRY NUMBER: TREND:	1005783 Declining
DESIGNATION:	Scheduled Monument Generally unsatisfactory with major localised		

PRIORITY CATEGORIES

Immediate risk of further rapid deterioration or loss of fabric; no А

Immediate risk of further rapid deterioration or loss of fabric; solution agreed but not yet В implemented.

C Slow decay; no solution agreed.

D Slow decay: solution agreed but F not yet implemented.
 E Under repair or in fair to good repair, but no user identified; or under threat of vacancy with no obvious new user (applicable only to buildings capable of beneficial use)

use).

Repair scheme in progress and (where applicable) end use or user identified; or functionally redundant buildings with new use agreed but not yet implemented.

NOTE Last year's priority category is shown in brackets (otherwise, New Entry is noted).

ABBREVIATIONS

CA LB

- LB LPA NP RPG SM
- Conservation Area Listed Building Local Planning Authority National Park Registered Park and Garden Scheduled Monument

UA Unitary Authority WHS World Heritage Site

HERITAGE AT RISK 2022 / NORTH EAST AND YORKSHIRE / CALDERDALE / KIRKLEES

HERITAGE AT RISK 2022 / NOF	RTH EAST AND FORRSHIRE / CALDERDALE / KIRKLEES		
SITE NAME:	Ventilation chimney and furnace house 260m south	n of Park Farm	
DESIGNATION:	Scheduled Monument, part in RPG grade II	LIST ENTRY NUMBER:	1017655
CONDITION:	Generally unsatisfactory with major localised problems	TREND:	Declining
PRINCIPAL VULNERABILITY:	Collapse	NEW ENTRY?:	No
OWNER TYPE:	Private	CONTACT:	Nicky Brown 01904 601985
SITE NAME:	Cairnfield on Ringstone Edge Moor, 240m south w	est of Clay House,	Ripponden
DESIGNATION:	Scheduled Monument	LIST ENTRY NUMBER:	1018560
CONDITION: Generally unsatisfactory with major localised TREND: Declining problems			Declining
PRINCIPAL VULNERABILITY:	Arable ploughing	NEW ENTRY?:	No
OWNER TYPE:	Private	CONTACT:	Nicky Brown 01904 601985
SITE NAME:	Ring cairn known as the Ring of Stones on Ringston Ripponden	ne Edge Moor, 800ı	m south of Upper Gosling Royd,
DESIGNATION:	Scheduled Monument	LIST ENTRY NUMBER:	1018559
CONDITION:	Generally satisfactory but with significant localised problems		Unknown
PRINCIPAL VULNERABILITY:	Arable clipping	NEW ENTRY?:	No
OWNER TYPE:	Private	CONTACT:	Nicky Brown 01904 601985
SITE NAME:	Akroydon		
DESIGNATION:	Conservation Area, 27 LBs	NEW ENTRY?:	No
CONDITION:	Poor	TREND:	Deteriorating
VULNERABILITY:	Medium	CONTACT:	Kate Peach (LPA) 01422 392265
SITE NAME:	Elland		
DESIGNATION:	Conservation Area, 20 LBs	NEW ENTRY?:	No
CONDITION:	Very bad	TREND:	Unknown
VULNERABILITY:	Low	CONTACT:	Kate Peach (LPA) 01422 392265
SITE NAME:	Mytholmroyd, Hebden Royd		
DESIGNATION:	Conservation Area, 23 LBs	NEW ENTRY?:	No
CONDITION:	Poor	TREND:	Deteriorating
VULNERABILITY:	Medium	CONTACT:	Kate Peach (LPA) 01422 392265

KIRKLEES

© Historic England

4	SITE NAME:	Former Huddersfield Infirmary	Huddersfield's first infirmary was opened in 1831 to designs
	DESIGNATION:	Listed Building grade II*, CA	by architect John Oates. It was built in response to concerns about industrial accidents and funded by public
	CONDITION:	Poor	donations. Originally set in landscaped gardens, it's grand entrance was modelled on a Greek temple. Through later
	OCCUPANCY:	Vacant/not in use	additions, its accommodation grew from 20 beds to 85 by
	PRIORITY CATEGORY:	C (C)	1885. It was last in use as a college. The roof is leaking significantly causing damage to the roof structure, walls and
	OWNER TYPE:	Commercial company	interior. The building has been subject to heritage crime. Its re-use forms part of a major mixed use development
A Contraction	LIST ENTRY NUMBER:	1228645	proposal, Trinity West.

Contact: Bryan Davies 01904 601867

PRIORITY CATEGORIES

- Immediate risk of further rapid deterioration or loss of fabric; no А
- Immediate risk of further rapid deterioration or loss of fabric; solution agreed but not yet В implemented.
- C Slow decay; no solution agreed.

 D Slow decay: solution agreed but F not yet implemented.
 E Under repair or in fair to good repair, but no user identified; or under threat of vacancy with no obvious new user (applicable only to buildings capable of beneficial use) use).

Repair scheme in progress and (where applicable) end use or user identified; or functionally redundant buildings with new use agreed but not yet implemented.

NOTE Last year's priority category is shown in brackets (otherwise, New Entry is noted).

ABBREVIATIONS

- CA LB
- LPA
- NP RPG SM
- Conservation Area Listed Building Local Planning Authority National Park Registered Park and Garden Scheduled Monument

- UA Unitary Authority WHS World Heritage Site

HERI

and the second s			
The second se	SITE NAME:	New House Hall, Newhouse Road	Built by Thomas Brooke in c1550, the hall range and solar wing were altered in C17 by later generations of the
	DESIGNATION:	Listed Building grade II*	Brooke family and the east wing was rebuilt in 1865 and refronted in 1903. The oldest part of the hall was
	CONDITION:	Fair	extensively damaged by a fire in April 2017. Since that time,
	OCCUPANCY:	Vacant/not in use	with the advice of Historic England, the building has been protected with a temporary roof. A new owner is
	PRIORITY CATEGORY:	F (A)	undertaking repairs to the house.
Carlos Andrews	OWNER TYPE:	Private	
© Historic England	LIST ENTRY NUMBER:	1279156	Contact: Giles Proctor 01904 601981
	SITE NAME:	Boiler house, engine house, rope race, water tower and powerhouse at Westwood Mills, Lowestwood Lane, Linthwaite, Huddersfield	Early C19 boiler and engine houses, rope race with water tower and powerhouse to former mill. Other buildings on the site include the former scribbling, carding and fulling mill, office, warehouse and workshops. An application was submitted in 2020 for conversion of the mill to residential
	DESIGNATION:	Listed Building grade II*, CA	use.
	CONDITION:	Very bad	
	OCCUPANCY:	Vacant/not in use	
© Historic England	PRIORITY CATEGORY:	B (F)	
0	OWNER TYPE:	Commercial company	
	LIST ENTRY NUMBER:	1271263	Contact: Antony Lowe 01904 601869
Later	SITE NAME:	Mill Dam at Westwood Mills, Lowestwood Lane, Linthwaite, Huddersfield	Early C19 dam to mill pond with retaining wall and sluice gates at north to water wheel and at south to overflow. Other buildings on the site include the former scribbling,
	DESIGNATION:	Listed Building grade II*, CA	carding and fulling mill, office, warehouse and workshops. An application was submitted in 2020 for conversion of the
	CONDITION:	Poor	mill to residential use with associated landscaping.
C. C. State State State State	OCCUPANCY:	Vacant/not in use	
	OCCUPANCY: PRIORITY CATEGORY:	Vacant/not in use B (F)	
© Historic England	PRIORITY CATEGORY:	B (F)	Contact: Antony Lowe 01904 601869
© Historic England	PRIORITY CATEGORY: OWNER TYPE:	B (F) Commercial company	Contact: Antony Lowe 01904 601869
© Historic England	PRIORITY CATEGORY: OWNER TYPE:	B (F) Commercial company	Warehouse and workshop range to early C19 mill complex. Buildings at the site include former scribbling, carding and fulling mill, office, warehouse, workshops,
© Historic England	PRIORITY CATEGORY: OWNER TYPE: LIST ENTRY NUMBER:	B (F) Commercial company 1271264 North Range at Westwood Mills, Lowestwood Lane,	Warehouse and workshop range to early C19 mill complex. Buildings at the site include former scribbling, carding and fulling mill, office, warehouse, workshops, boiler and engine house. The roof and internal floor structure to the north range has collapsed. An application
Filteric England	PRIORITY CATEGORY: OWNER TYPE: LIST ENTRY NUMBER: SITE NAME:	B (F) Commercial company 1271264 North Range at Westwood Mills, Lowestwood Lane, Linthwaite, Huddersfield	Warehouse and workshop range to early C19 mill complex. Buildings at the site include former scribbling, carding and fulling mill, office, warehouse, workshops, boiler and engine house. The roof and internal floor structure to the north range has collapsed. An application was submitted in 2020 for conversion of the mill complex
© Historic England	PRIORITY CATEGORY: OWNER TYPE: LIST ENTRY NUMBER: SITE NAME: DESIGNATION:	B (F) Commercial company 1271264 North Range at Westwood Mills, Lowestwood Lane, Linthwaite, Huddersfield Listed Building grade II*, CA	Warehouse and workshop range to early C19 mill complex. Buildings at the site include former scribbling, carding and fulling mill, office, warehouse, workshops, boiler and engine house. The roof and internal floor structure to the north range has collapsed. An application
Filteric England	PRIORITY CATEGORY: OWNER TYPE: LIST ENTRY NUMBER: SITE NAME: DESIGNATION: CONDITION:	B (F) Commercial company 1271264 North Range at Westwood Mills, Lowestwood Lane, Linthwaite, Huddersfield Listed Building grade II*, CA Very bad	Warehouse and workshop range to early C19 mill complex. Buildings at the site include former scribbling, carding and fulling mill, office, warehouse, workshops, boiler and engine house. The roof and internal floor structure to the north range has collapsed. An application was submitted in 2020 for conversion of the mill complex
	PRIORITY CATEGORY: OWNER TYPE: LIST ENTRY NUMBER: SITE NAME: DESIGNATION: CONDITION: OCCUPANCY:	B (F) Commercial company 1271264 North Range at Westwood Mills, Lowestwood Lane, Linthwaite, Huddersfield Listed Building grade II*, CA Very bad Vacant/not in use	Warehouse and workshop range to early C19 mill complex. Buildings at the site include former scribbling, carding and fulling mill, office, warehouse, workshops, boiler and engine house. The roof and internal floor structure to the north range has collapsed. An application was submitted in 2020 for conversion of the mill complex
Istoric England Filteric England Filteric England Filteric England Filteric England	PRIORITY CATEGORY: OWNER TYPE: LIST ENTRY NUMBER: SITE NAME: DESIGNATION: CONDITION: OCCUPANCY: PRIORITY CATEGORY:	B (F) Commercial company 1271264 North Range at Westwood Mills, Lowestwood Lane, Linthwaite, Huddersfield Listed Building grade II*, CA Very bad Vacant/not in use B (F)	Warehouse and workshop range to early C19 mill complex. Buildings at the site include former scribbling, carding and fulling mill, office, warehouse, workshops, boiler and engine house. The roof and internal floor structure to the north range has collapsed. An application was submitted in 2020 for conversion of the mill complex
	PRIORITY CATEGORY: OWNER TYPE: LIST ENTRY NUMBER: SITE NAME: DESIGNATION: CONDITION: OCCUPANCY: PRIORITY CATEGORY: OWNER TYPE:	B (F) Commercial company 1271264 North Range at Westwood Mills, Lowestwood Lane, Linthwaite, Huddersfield Listed Building grade II*, CA Very bad Vacant/not in use B (F) Commercial company	Warehouse and workshop range to early C19 mill complex. Buildings at the site include former scribbling, carding and fulling mill, office, warehouse, workshops, boiler and engine house. The roof and internal floor structure to the north range has collapsed. An application was submitted in 2020 for conversion of the mill complex to residential use.
	PRIORITY CATEGORY: OWNER TYPE: LIST ENTRY NUMBER: SITE NAME: DESIGNATION: CONDITION: OCCUPANCY: PRIORITY CATEGORY: OWNER TYPE:	B (F) Commercial company 1271264 North Range at Westwood Mills, Lowestwood Lane, Linthwaite, Huddersfield Listed Building grade II*, CA Very bad Vacant/not in use B (F) Commercial company	Warehouse and workshop range to early C19 mill complex. Buildings at the site include former scribbling, carding and fulling mill, office, warehouse, workshops, boiler and engine house. The roof and internal floor structure to the north range has collapsed. An application was submitted in 2020 for conversion of the mill complex to residential use. Contact: Antony Lowe 01904 601869 Early C19 office and workshop range to mill. Other buildings on the site include the former scribbling, carding and fulling mill, warehouse, boiler and engine houses. The
	PRIORITY CATEGORY: OWNER TYPE: LIST ENTRY NUMBER: SITE NAME: DESIGNATION: CONDITION: OCCUPANCY: PRIORITY CATEGORY: OWNER TYPE: LIST ENTRY NUMBER:	B (F) Commercial company 1271264 North Range at Westwood Mills, Lowestwood Lane, Linthwaite, Huddersfield Listed Building grade II*, CA Very bad Vacant/not in use B (F) Commercial company 1216965 Offices and workshop ranges at Westwood Mills, Lowestwood	Warehouse and workshop range to early C19 mill complex. Buildings at the site include former scribbling, carding and fulling mill, office, warehouse, workshops, boiler and engine house. The roof and internal floor structure to the north range has collapsed. An application was submitted in 2020 for conversion of the mill complex to residential use. Contact: Antony Lowe 01904 601869 Early C19 office and workshop range to mill. Other buildings on the site include the former scribbling, carding and fulling mill, warehouse, boiler and engine houses. The roof structure has collapsed, along with sections of external masonry. An application was submitted in 2020 for
	PRIORITY CATEGORY: OWNER TYPE: LIST ENTRY NUMBER: SITE NAME: DESIGNATION: CONDITION: OCCUPANCY: PRIORITY CATEGORY: OWNER TYPE: LIST ENTRY NUMBER: SITE NAME:	B (F) Commercial company 1271264 North Range at Westwood Aills, Lowestwood Lane, Linthwaite, Huddersfield Listed Building grade II*, CA Very bad Vacant/not in use B (F) Commercial company 1216965 Offices and workshop ranges at Westwood Mills, Lowestwood	Warehouse and workshop range to early C19 mill complex. Buildings at the site include former scribbling, carding and fulling mill, office, warehouse, workshops, boiler and engine house. The roof and internal floor structure to the north range has collapsed. An application was submitted in 2020 for conversion of the mill complex to residential use. Contact: Antony Lowe 01904 601869 Early C19 office and workshop range to mill. Other buildings on the site include the former scribbling, carding and fulling mill, warehouse, boiler and engine houses. The roof structure has collapsed, along with sections of external

© Historic England

PRIORITY CATEGORIES

- Immediate risk of further rapid deterioration or loss of fabric; no А
- Immediate risk of further rapid deterioration or loss of fabric; solution agreed but not yet В implemented.
- C Slow decay; no solution agreed.
- Slow decay: solution agreed but F not yet implemented. Under repair or in fair to good repair, but no user identified; or under threat of vacancy with no obvious new user (applicable only to buildings capable of beneficial use) D

PRIORITY CATEGORY:

LIST ENTRY NUMBER:

OWNER TYPE:

Е

use).

B (F)

1217132

Commercial company

Repair scheme in progress and (where applicable) end use or user identified; or functionally redundant buildings with new use agreed but not yet implemented.

NOTE Last year's priority category is shown in brackets (otherwise, New Entry is noted).

Contact: Antony Lowe 01904 601869

- CA LB LPA NP RPG SM
- Conservation Area Listed Building Local Planning Authority National Park Registered Park and Garden Scheduled Monument
- UA Unitary Authority WHS World Heritage Site



© Historic England

A ST	SITE NAME:	West Block at Westwood Mills, Lowestwood Lane, Linthwaite, Huddersfield	Early C19 scribbling, carding and fulling mill. Other buildings on the site include an office, warehouse, workshops, as well as engine and boiler houses. The roof and internal
	DESIGNATION:	Listed Building grade II*, CA	structure of the west block have collapsed, as have sections of external wall masonry. An application was submitted in
	CONDITION:	Very bad	2020 for conversion of the mill to residential use.
State of State	OCCUPANCY:	Vacant/not in use	
and the second	PRIORITY CATEGORY:	B (F)	
	OWNER TYPE:	Commercial company	
	LIST ENTRY NUMBER:	1216966	Contact: Antony Lowe 01904 601869



	SITE NAME:	Hopton Congregational Church, Calder Road, Mirfield	Former church with attached school buildings to rear, dated 1829. Largely unaltered and retaining box pews in
	DESIGNATION:	Listed Building grade II*	the body of the church and original windows throughout. Water penetration has resulted in patches of timber decay
	CONDITION:	Fair	and a failing roof truss. Planning Permission granted for enabling development subject to a Section 106 agreement
	OCCUPANCY:	Part occupied/part in use	over phasing of repair work to the church. Some repairs to
	PRIORITY CATEGORY:	F (F)	roof already carried out. New owners have carried out repairs to windows and pews.
	OWNER TYPE:	Private	
	LIST ENTRY NUMBER:	1134675	Contact: Bryan Davies 01904 601867



X	SITE NAME:	Christ Church, Church Lane, Batley and Liversedge	Church of 1812 to 1816 by Thomas Taylor of Leeds. Gothic in style with west tower. Roofs are in poor repair.
	DESIGNATION:	Listed Place of Worship grade II	Repairs to tower completed with funding from National Lottery Heritage Fund and Historic England's former Repair
	CONDITION:	Poor	Grant for Places of Worship scheme. A further phase of work to repair the north elevation is required.
	PRIORITY CATEGORY:	C (C)	work to repair the north elevation is required.
ANA.	OWNER TYPE:	Religious organisation	
CHE LO	LIST ENTRY NUMBER:	1313710	Contact: Bryan Davies 01904 601867

© Historic England

© Historic England

	SITE NAME:	Church of St Stephen, Lidget Street, Huddersfield	Church of 1829 by John Oates of Halifax in Gothic style. Tower roof, masonry, rainwater goods and drainage in
	DESIGNATION:	Listed Place of Worship grade II	poor condition. Repair works to the tower and south porch were carried out in 2015 with funding from the
	CONDITION:	Poor	National Lottery Heritage Fund's former Grants for Places of Worship scheme. A further phase of repair is required
	PRIORITY CATEGORY:	C (C)	to return the church to good condition.
	OWNER TYPE:	Religious organisation	
	LIST ENTRY NUMBER:	1134994	Contact: Bryan Davies 01904 601867

© Historic England

0A The at

	SITE NAME:	Church of St Thomas, Manchester Road, Huddersfield	Church of 1857 to 1859 by Sir George Gilbert Scott. North and south roof slopes have now been successfully
	DESIGNATION:	Listed Place of Worship grade II*	repaired with two phases of funding from the National Lottery Heritage Fund and Historic England. However, a
	CONDITION:	Fair	further phase of repair is needed to return the tower to good condition. The congregation is planning to replace
	PRIORITY CATEGORY:	C (C)	the failed heating system.
	OWNER TYPE:	Religious organisation	
	LIST ENTRY NUMBER:	1134950	Contact: Bryan Davies 01904 601867

© Historic England

PRIORITY CATEGORIES

- Immediate risk of further rapid deterioration or loss of fabric; no А
- Immediate risk of further rapid deterioration or loss of fabric; solution agreed but not yet В implemented.
- C Slow decay; no solution agreed.
- D Slow decay; solution agreed but F not yet implemented.
 E Under repair or in fair to good repair, but no user lacentified; or under threat of vacancy with no obvious new user (applicable only to buildings capable of beneficial use) use).

Repair scheme in progress and (where applicable) end use or user identified; or functionally redundant buildings with new use agreed but not yet implemented.

NOTE Last year's priority category is shown in brackets (otherwise, New Entry is noted).

- CA Conservation Area LB Listed Building LPA Local Planning Authon NP National Park RPG Registered Park and 0 SM Scheduled Monumen UA Unitary Authority WHS World Heritage Site Conservation Area Listed Building Local Planning Authority National Park Registered Park and Garden Scheduled Monument

	SITE NAME:	Church of St John, St John's Road, Huddersfield	Victorian church by William Butterfield with tower and spire. Works to stabilise and repair the east end of the
	DESIGNATION:	Listed Place of Worship grade II*, CA	church and repair the roofs were carried out with grant-aid from the National Lottery Heritage Fund and Historic England. A Heritage Stimulus Fund grant, administered by Historic England, has recently supported repairs to the
	CONDITION:	Fair	Historic England, has recently supported repairs to the tower. A further phase of work to repair the west window
All thur he	PRIORITY CATEGORY:	D (C)	is required.
	OWNER TYPE:	Religious organisation	
	LIST ENTRY NUMBER:	1217625	Contact: Bryan Davies 01904 601867
© Historic England			

No.	SITE NAME:	Church of St Mark, St Marks Road, Huddersfield	Parish church of 1877 to 1882 in the Decorated style with south-west tower added in 1914. Roofs, rainwater goods and masonry are generally in poor condition, although repairs were recently undertaken to the roof of the Lady
	DESIGNATION:	Listed Place of Worship grade II	
	CONDITION:	Poor	Chapel.
	PRIORITY CATEGORY:	C (C)	
	OWNER TYPE:	Religious organisation	
	LIST ENTRY NUMBER:	1217677	Contact: Bryan Davies 01904 601867

© Historic England

	SITE NAME:	Church of the Holy Trinity, Trinity Street, Huddersfield	Gothic style parish church of 1816 to 1819 by Leeds architect Thomas Taylor, built to serve the growing
	DESIGNATION:	Listed Place of Worship grade II*, CA	population housed in the middle class villas and terraces of the surrounding area. Roof defects are causing localised deterioration of internal finishes and decorations. Repairs
	CONDITION:	Fair	to the south nave and south aisle roofs completed in 201 with a grant from the National Lottery Heritage Fund's former Grants for Places of Worship scheme. A further
	PRIORITY CATEGORY:	C (C)	
	OWNER TYPE:	Religious organisation	phase of work is required to repair the remaining roofs. Some repairs have recently been undertaken to the tower.
	LIST ENTRY NUMBER:	1223128	Contact: Bryan Davies 01904 601867

© Historic England

	SITE NAME:	Christ Church, Woodhouse Hill, Huddersfield	Gothic Revival parish church of 1823 to 1824 by Leeds architect Thomas Taylor, built to accommodate the
	DESIGNATION:	Listed Place of Worship grade II	growing population of industrial Huddersfield. Widespread defects affecting weathering details, rainwater goods,
	CONDITION:	Poor	masonry and windows. Structural movement in evidence to organ chamber, tower and spire. Repairs to the tower and
	PRIORITY CATEGORY:	C (C)	spire and general masonry have been completed in 2018
	OWNER TYPE:	Religious organisation	with a National Lottery Heritage Fund Grant for Places of Worship. A further phase of work to repair the organ
	LIST ENTRY NUMBER:	1225622	chamber is required.
			Contact: Bryan Davies 01904 601867

© Historic England



SITE NAME:	Church of Emmanuel, Huddersfield Road, Kirkburton	Gothic Revival church dating to 1868 with arched, braced hammerbeam roof. Repair works to the nave and chancel
DESIGNATION:	Listed Place of Worship grade II	ridges were carried out in 2016 with funding from the National Lottery Heritage Fund's former Grants for Places
CONDITION:	Poor	of Worship scheme. Issues with the tower masonry have also been identified and a future phase of repair is required
PRIORITY CATEGORY:	C (C)	to return the tower to good condition.
OWNER TYPE:	Religious organisation	
LIST ENTRY NUMBER:	1135365	Contact: Bryan Davies 01904 601867

© Historic England

PRIORITY CATEGORIES

Immediate risk of further rapid deterioration or loss of fabric; no А

- Immediate risk of further rapid deterioration or loss of fabric; solution agreed but not yet В implemented.
- C Slow decay; no solution agreed.
- D Slow decay; solution agreed but F not yet implemented.
 E Under repair or in fair to good repair, but no user identified; or under threat of vacancy with no obvious new user (applicable only to buildings capable of beneficial use) use).

Repair scheme in progress and (where applicable) end use or user identified; or functionally redundant buildings with new use agreed but not yet implemented.

NOTE Last year's priority category is shown in brackets (otherwise, New Entry is noted).

ABBREVIATIONS

- CA LB LPA NP RPG SM
- Conservation Area Listed Building Local Planning Authority National Park Registered Park and Garden Scheduled Monument
- UA Unitary Authority WHS World Heritage Site

117

N X	SITE NAME:	Church of St Thomas, Marsh Hall Lane, Kirkburton	Gothic Revival church by James Mallinson and William Swinden Barber consecrated in 1870. The church
	DESIGNATION:	Listed Place of Worship grade II, CA	comprises five-bay nave and two-bay chancel with organ chamber and vestry on north side and three-stage tower with spire on south side. The east window is in poor
	CONDITION:	Poor	condition, held in place with temporary supports; roo rainwater goods and masonry also poor.
	PRIORITY CATEGORY:	C (C)	
	OWNER TYPE:	Religious organisation	
and the second s	LIST ENTRY NUMBER:	1135375	Contact: Bryan Davies 01904 601867
nd			

© Historic England



F	SITE NAME:	Church of St Mary, Church Lane, Mirfield	Large Victorian church dating from 1871, designed in the Early English style by Sir George Gilbert Scott. Repairs to
	DESIGNATION:	Listed Place of Worship grade II*	high-level tower masonry and tower roof covering were carried out in 2015 with funding from the National Lottery
	CONDITION:	Fair	Heritage Fund's former Grants for Places of Worship scheme. A further phase of work is required to repair the
	PRIORITY CATEGORY:	C (C)	vestry and rainwater goods. Temporary repairs have
	OWNER TYPE:	Religious organisation	recently been undertaken.
	LIST ENTRY NUMBER:	1134677	Contact: Bryan Davies 01904 601867

© Historic England

SITE NAME:	Emley Day Holes, 200m east of Churchill Farm, De	enby Dale	
DESIGNATION:	Scheduled Monument	LIST ENTRY NUMBER:	1017656
CONDITION:	Generally unsatisfactory with major localised problems	TREND:	Declining
PRINCIPAL VULNERABILITY:	Scrub/tree growth	NEW ENTRY?:	No
OWNER TYPE:	Private	CONTACT:	Nicky Brown 01904 601985
SITE NAME:	Medieval ironstone pits south of Bentley Grange, E	Denby Dale	
DESIGNATION:	Scheduled Monument	LIST ENTRY NUMBER:	1005786
CONDITION:	Generally satisfactory but with significant localised problems	TREND:	Declining
PRINCIPAL VULNERABILITY:	Scrub/tree growth	NEW ENTRY?:	No
OWNER TYPE:	Private	CONTACT:	Nicky Brown 01904 601985
SITE NAME:	Crosland Lower Hall moated site, Meltham		
DESIGNATION:	Scheduled Monument	LIST ENTRY NUMBER:	1013896
CONDITION:	Generally satisfactory but with significant localised problems	TREND:	Declining
PRINCIPAL VULNERABILITY:	Development requiring planning permission	NEW ENTRY?:	No
OWNER TYPE:	Private	CONTACT:	Nicky Brown 01904 601985
SITE NAME:	Birkby, Huddersfield		
DESIGNATION:	Conservation Area, 33 LBs	NEW ENTRY?:	No
CONDITION:	Poor	TREND:	Deteriorating
VULNERABILITY:	High	CONTACT:	Nick Grimshaw (LPA) 07968 794270
SITE NAME:	Dewsbury		
DESIGNATION:	Conservation Area, 42 LBs	NEW ENTRY?:	No
CONDITION:	Very bad	TREND:	Deteriorating
VULNERABILITY:	Low	CONTACT:	Nick Grimshaw (LPA) 07968 794270

PRIORITY CATEGORIES

- Immediate risk of further rapid deterioration or loss of fabric; no А
- Immediate risk of further rapid deterioration or loss of fabric; solution agreed but not yet В implemented.
- C Slow decay; no solution agreed.

 D Slow decay; solution agreed but F not yet implemented.
 E Under repair or in fair to good repair, but no user identified; or under threat of vacancy with no obvious new user (applicable only to buildings capable of beneficial use) use).

Repair scheme in progress and (where applicable) end use or user identified; or functionally redundant buildings with new use agreed but not yet implemented.

NOTE Last year's priority category is shown in brackets (otherwise, New Entry is noted).

- CA Conservation Area LB Listed Building LPA Local Planning Authon NP National Park RPG Registered Park and 0 SM Scheduled Monumen UA Unitary Authority WHS World Heritage Site Conservation Area Listed Building Local Planning Authority National Park Registered Park and Garden Scheduled Monument

OCCUPANCY:

OWNER TYPE:

PRIORITY CATEGORY:

N/A

C (C)

Local authority

SITE NAME:	Holmfirth		
DESIGNATION:	DN: Conservation Area, 38 LBs		No
CONDITION:	Very bad	TREND:	Deteriorating significantly
VULNERABILITY:	Medium	CONTACT:	Nick Grimshaw (LPA) 07968 794270
SITE NAME:	Huddersfield, Huddersfield		
DESIGNATION:	Conservation Area, 214 LBs	NEW ENTRY ?:	No
CONDITION:	Very bad	TREND:	Deteriorating
VULNERABILITY:	Medium	CONTACT:	Nick Grimshaw (LPA) 07968 794270

LEEDS



	SITE NAME:	Calverley Old Hall, 14-24, Woodhall Road	Medieval manor house with C15 Great Hall, solar wing and chapel, also later extensions and alterations. The
	DESIGNATION:	Listed Building grade I, CA	unoccupied buildings are generally in poor condition and the timber-framed solar wing was of particular concern. A
	CONDITION:	Poor	design team has worked up proposals for repair and conversion as holiday lets for the Landmark Trust. Listed
	OCCUPANCY:	Part occupied/part in use	building consent has been granted. Culture Recovery Fund
	PRIORITY CATEGORY:	F (D)	and National Lottery Heritage Fund grants have been awarded. Work has started on site with the roof being the
	OWNER TYPE:	Charity (heritage)	first item to be repaired reducing the risk of damage to the building.
	LIST ENTRY NUMBER:	1265966	Contact: Bryan Davies 01904 601867
17	SITE NAME:	Little Temple, Temple Newsam Park	A garden eye-catcher and viewpoint built in the 1760s and probably designed by Lancelot 'Capability' Brown.
	DESIGNATION:	Listed Building grade II*, RPG grade II	Sandstone and rendered brick, stone-slate roof with clay ridge tiles. A hybrid design, mixing classical temple form with gothick detailing. The temple is in poor condition. A
	CONDITION:	Poor	management plan has been commissioned for the landscape, which might help to secure the future of the

temple.

© Historic England

© Historic England



	LIST ENTRY NUMBER:	1255949	Contact: Giles Proctor 01904 601981
	SITE NAME:	Rothwell Castle, Church Street (off)	Ruined chapel to medieval manor complex. C14. Masonry needs to be consolidated. The site is part of an active Local
	DESIGNATION:	Scheduled Monument, CA	Heritage Initiative scheme to investigate its surroundings.
	CONDITION:	Poor	
A CONTRACTOR	OCCUPANCY:	N/A	
and the second	PRIORITY CATEGORY:	C (C)	
the set of	OWNER TYPE:	Private	
	LIST ENTRY NUMBER:	1005792	Contact: Nicky Brown 01904 601985

© Historic England



	SITE NAME:	Stank Hall quasi-manorial site, Dewsbury Road	Remains of a major yeoman farm of sub-manorial type, with surviving barn of C15 of eight bays. Southern-most
	DESIGNATION:	Scheduled Monument and Listed Building grade II*, part in CA	bays rebuilt in stone mid-C17. Roof slates missing. Temporary roof now put in place.
	CONDITION:	Very bad	
1114 11	OCCUPANCY:	Vacant/not in use	
	PRIORITY CATEGORY:	A (A)	
	OWNER TYPE:	Local authority	
	LIST ENTRY NUMBER:	1002985 and 1375339	Contact: Nicky Brown 01904 601985

PRIORITY CATEGORIES

- Immediate risk of further rapid deterioration or loss of fabric; no А
- solution agreed. Immediate risk of further rapid deterioration or loss of fabric; В solution agreed but not yet implemented.
- C Slow decay; no solution agreed.
- Slow decay; solution agreed but F not yet implemented. Under repair or in fair to good repair, but no user identified; or under threat of vacancy with no obvious new user (applicable only to buildings capable of beneficial use) D

Е

- use).
- Repair scheme in progress and (where applicable) end use or user identified; or functionally redundant buildings with new use agreed but not yet implemented.
- NOTE Last year's priority category is shown in brackets (otherwise, New Entry is noted).

- CA LB
- LPA NP RPG SM
- Conservation Area Listed Building Local Planning Authority National Park
 - Registered Park and Garden Scheduled Monument
- UA Unitary Authority WHS World Heritage Site

	SITE NAME:	Temple Works gate lodge, Marshall Street	Small derelict gate lodge to the flax mill of 1836 to 1840. Designed with advice from Joseph Bonomi, in the Egyptian
	DESIGNATION:	Listed Building grade II*, CA	style. The walls are stable, but it lacks a roof and the cornice has been damaged by rusting cramps. The lodge
	CONDITION:	Poor	will be repaired as part of the scheme for the British Library to occupy the site.
	OCCUPANCY:	N/A	Library to occupy the site.
	PRIORITY CATEGORY:	D (D)	
- Star	OWNER TYPE:	Commercial company	
oric England Archive	LIST ENTRY NUMBER:	1375166	Contact: Giles Proctor 01904 601981
6	SITE NAME:	Thorpe Hall, Middleton Lane	Former farmhouse, 1735. Unitary Development Plan
1971		Line per l'all, l'inceleten Lane	
The last	DESIGNATION:	Listed Building grade II*	proposes employment land use allocation (offices). Some windows broken and gutters failed. Ceiling collapsed in one
	DESIGNATION: CONDITION:		
		Listed Building grade II*	windows broken and gutters failed. Ceiling collapsed in one
	CONDITION:	Listed Building grade II* Very bad	windows broken and gutters failed. Ceiling collapsed in one
	CONDITION: OCCUPANCY:	Listed Building grade II* Very bad Vacant/not in use	windows broken and gutters failed. Ceiling collapsed in one
	CONDITION: OCCUPANCY: PRIORITY CATEGORY:	Listed Building grade II* Very bad Vacant/not in use A (A)	windows broken and gutters failed. Ceiling collapsed in one

© Historic England

© Histo



	SITE NAME:	Hunslet Mill, Goodman Street, Hunslet	derelict, the masonry and interiors are in poor repair.
3	DESIGNATION:	Listed Building grade II*	Redevelopment of the site commenced in 2018 and the grade II listed buildings closer to the main road have been
	CONDITION:	Fair	repaired and reused. Repair and conversion of the grade II* mill building is underway.
	OCCUPANCY:	Part occupied/part in use	
	PRIORITY CATEGORY:	F (F)	
Normal Design	OWNER TYPE:	Commercial company	
I	LIST ENTRY NUMBER:	1256253	Contact: Giles Proctor 01904 601981

© Historic England



	SITE NAME:	Gazebo north of Clumpcliffe Farmhouse, Methley Lane, Methley	Hunting lodge dated 1708 on rainwater heads. Total collapse of the front elevation. Temporary cover on the flanking roofs has failed. Discussions are underway with
	DESIGNATION:	Listed Building grade II*	new owners regarding future use of the buildings.
	CONDITION:	Very bad	
	OCCUPANCY:	Vacant/not in use	
	PRIORITY CATEGORY:	B (B)	
	OWNER TYPE:	Private	
	LIST ENTRY NUMBER:	1135669	Contact: Nicky Brown 01904 601985

© Historic England

PRIORITY CATEGORIES

- Immediate risk of further rapid deterioration or loss of fabric; no А
- solution agreed. Immediate risk of further rapid deterioration or loss of fabric; В solution agreed but not yet implemented.
- C Slow decay; no solution agreed.
- Slow decay; solution agreed but F not yet implemented.

D

Е

Under repair or in fair to good repair, but no user identified; or under threat of vacancy with no obvious new user (applicable only to buildings capable of beneficial use).

Repair scheme in progress and (where applicable) end use or user identified; or functionally redundant buildings with new use agreed but not yet implemented.

NOTE Last year's priority category is shown in brackets (otherwise, New Entry is noted).

- CA
- LB LPA
- Conservation Area Listed Building Local Planning Authority National Park NP RPG
 - Registered Park and Garden Scheduled Monument
- SM
- UA WHS Unitary Authority World Heritage Site

Poor

	SITE NAME:
	DESIGNATION:
	CONDITION:
	OCCUPANCY:
	PRIORITY CATEGORY:
	OWNER TYPE:
© Historic England Archive	LIST ENTRY NUMBER:

Former Roman Catholic Church, 1852, by Joseph Hansom. Chancel and transepts by EW Pugin, 1866. Gothic style. St Mary's Convent Church (Mount Saint Mary), Church Road, Richmond Hill Presbytery roof slates are partly missing, the windows are boarded and broken and the interior of the church has Listed Building grade II* been stripped. Surveyed following concern by the Council for public safety. Holding works have been undertaken. Housing development has received consent. Vacant/not in use D (D) Commercial company 1255558 Contact: Nicky Brown 01904 601985

4	SITE NAME:	Memorial to Queen Victoria, Woodhouse Lane, Woodhouse Moor	1903 by Sir George Frampton, formerly located in front of the Town Hall. Portland stone base flanked by bronzes of "Peace" and "Industry", supporting an enthroned bronze
storic England Archive	DESIGNATION:	Listed Building grade II*, CA	statue of Queen Victoria. The figure of Industry is severely damaged and now in store. The remaining bronzes are
	CONDITION:	Poor	corroding. A local group is hoping to support the first phase of repair.
	OCCUPANCY:	N/A	
	PRIORITY CATEGORY:	C (C)	
	OWNER TYPE:	Local authority	
	LIST ENTRY NUMBER:	1255642	Contact: Nicky Brown 01904 601985

11 1	SITE NAME:	Bramham Biggin, Bramham cum Oglethorpe	C17 manor house with alterations in 1750-56 by James Paine. Built of magnesian limestone ashlar under a stone
	DESIGNATION:	Listed Building grade II*	slate roof. The house has been vacant for some years and is in poor condition. Potential for reuse has been discussed.
	CONDITION:	Poor	
THE THE M	OCCUPANCY:	Vacant/not in use	
- ADDRESS -	PRIORITY CATEGORY: OWNER TYPE:	C (C)	
A CONTRACTOR OF THE OWNER		Private	
c England	LIST ENTRY NUMBER:	1135632	Contact: Giles Proctor 01904 601981

	SITE NAME:	Church of St Augustine, Hyde Park Road	Gothic Revival church completed in 1871 on a site acquired by Leeds Church Extension Society. The three-stage tower
	DESIGNATION:	Listed Place of Worship grade II, 2 CAs	with octagonal lantern and surmounted by a tall stone spire is a landmark on the Leeds skyline. The masonry of the tower and spire is in poor condition and high-level water
STATE -	CONDITION:	Poor	ingress is an issue.
	PRIORITY CATEGORY:	C (C)	
	OWNER TYPE:	Religious organisation	
	LIST ENTRY NUMBER:	1255576	Contact: Bryan Davies 01904 601867
1			

© Historic England

© Hist

© Historic



Evangelist, Leeds Road English style designed by Rickman and Hutchinson. Dan to nave and chancel roofs caused extensive internal damage to historic fabric and finishes. Aisle roofs also in poor condition. A first phase of work to repair high-lever roofs was completed in 2017 with funding from National Lottery Heritage Fund's former Grants for Places of				
DESIGNATION: Listed Place of Worship grade II*, RPG grade II, CA damage to historic fabric and finishes. Aisle roofs also in poor condition. A first phase of work to repair high-leve roofs was completed in 2017 with funding from Nation: Lottery Heritage Fund's former Grants for Places of		SITE NAME:		Landmark church of 1829 with soaring spire in the Early English style designed by Rickman and Hutchinson. Damage
CONDITION: Poor roofs was completed in 2017 with funding from National Lottery Heritage Fund's former Grants for Places of		DESIGNATION:		damage to historic fabric and finishes. Aisle roofs also in
		CONDITION:	Poor	roofs was completed in 2017 with funding from National
		PRIORITY CATEGORY:	C (C)	Worship scheme. Further phases of repair are required to
OWNER TYPE: Religious organisation return the church to good condition.		OWNER TYPE:	Religious organisation	return the church to good condition.
LIST ENTRY NUMBER: 1135676 Contact: Bryan Davies 01904 601867		LIST ENTRY NUMBER:	1135676	Contact: Bryan Davies 01904 601867

© Historic England

PRIORITY CATEGORIES

- Immediate risk of further rapid deterioration or loss of fabric; no А
- solution agreed. Immediate risk of further rapid deterioration or loss of fabric; В solution agreed but not yet implemented.
- C Slow decay; no solution agreed.
- Slow decay; solution agreed but F not yet implemented.

D

Е

Under repair or in fair to good repair, but no user identified; or under threat of vacancy with no obvious new user (applicable only to buildings capable of beneficial use).

Repair scheme in progress and (where applicable) end use or user identified; or functionally redundant buildings with new use agreed but not yet implemented.

NOTE Last year's priority category is shown in brackets (otherwise, New Entry is noted).

- CA
- LB LPA
- Conservation Area Listed Building Local Planning Authority National Park NP RPG
 - Registered Park and Garden Scheduled Monument
- SM
- UA Unitary Authority WHS World Heritage Site

SITE NAME:	Church of St Wilfrid, Selby Road	Modern 1930s Expressionist church by Randall Wells. The roofs were renewed with funding from National Lottery
DESIGNATION:	Listed Place of Worship grade II*	Heritage Fund and Historic England's former Repair Grants for Places of Worship scheme, but the timber tower and
CONDITION:	Fair	spire are in poor condition and are allowing water to penetrate the fabric of the church. There are further
PRIORITY CATEGORY:	C (C)	problems with the detailing of some of the rainwater
OWNER TYPE:	Religious organisation	outlets. Historic England has advised on repairs.
LIST ENTRY NUMBER:	1256092	Contact: Giles Proctor 01904 601981

© Historic England

	SITE NAME:	Church of St Agnes, Stoney Rock Lane	1886-7 by Kelly & Birchall. Nave and chancel under an unbroken roof, with aisles, of rock-faced sandstone with a
	DESIGNATION:	Listed Place of Worship grade II	Westmorland slate roof. The reredos is of Burmantofts Faience, as is a monument to James Holroyd, the founder
	CONDITION:	Poor	of the pottery. Both have sadly been painted over. The church is in poor condition, the slates slipping and with
	PRIORITY CATEGORY:	C (New entry)	extensive water ingress against the gable walls. As a result,
	OWNER TYPE:	Religious organisation	the interior is cold and damp and there are areas of falling plaster. The heating system has failed.
	LIST ENTRY NUMBER:	1255970	Contact: Jane Jackson 01904 601880

© Diocese of Leeds

	SITE NAME:	Church of St Andrew, Haw Lane, Yeadon and Guiseley	Church by Thomas and Francis Healey dating to 1890 to 1891 in the Arts and Crafts Perpendicular style. Distinctive
	DESIGNATION:	Listed Place of Worship grade II, CA	octagonal bell turret with wooden traceried bellcote and ogival cap. Chancel and vestry roofs, bellcote, rainwater goods and glazing repaired with grant offered under
Non manual and	CONDITION:	Poor	National Lottery Heritage Fund and Historic England's former Repair Grants for Places of Worship scheme. A
- Baker	PRIORITY CATEGORY:	C (C)	further phase of work is required to repair the nave, south
	OWNER TYPE:	Religious organisation	aisle and transept roofs.
Contraction of the Contract	LIST ENTRY NUMBER:	1313171	Contact: Bryan Davies 01904 601867
e Fuelend			

© Historic England

SITE NAME:	Cairn west of Craven Hall Hill		
DESIGNATION:	Scheduled Monument	LIST ENTRY NUMBER:	1010355
CONDITION:	Generally unsatisfactory with major localised problems		Declining
PRINCIPAL VULNERABILITY:	Digging	NEW ENTRY?:	No
OWNER TYPE: Private CC		CONTACT:	Nicky Brown 01904 601985
SITE NAME:	Medieval farmstead in Ireland Wood, 150m north e	ast of Cookridge H	Hospital
DESIGNATION:	Scheduled Monument	LIST ENTRY NUMBER:	1018553
CONDITION:	Generally unsatisfactory with major localised problems		Declining
PRINCIPAL VULNERABILITY:	Vehicle damage/erosion - extensive	NEW ENTRY?:	No
OWNER TYPE: Charity (non-heritage)		CONTACT:	Nicky Brown 01904 601985
SITE NAME:	Stone hut circle settlement in Clayton Wood on th	e south west side	of Iveson Drive
DESIGNATION:	Scheduled Monument	LIST ENTRY NUMBER:	1018814
CONDITION:	Generally unsatisfactory with major localised problems	TREND:	Declining
PRINCIPAL VULNERABILITY:	Visitor erosion - extensive	NEW ENTRY?:	No
OWNER TYPE:	Local authority	CONTACT:	Nicky Brown 01904 601985

PRIORITY CATEGORIES

Immediate risk of further rapid deterioration or loss of fabric; no А

- Immediate risk of further rapid deterioration or loss of fabric; solution agreed but not yet В
- implemented. C Slow decay; no solution agreed.

 D Slow decay; solution agreed but F not yet implemented.
 E Under repair or in fair to good repair, but no user lidentified; or under threat of vacancy with no obvious new user (applicable only to buildings capable of beneficial use) use).

Repair scheme in progress and (where applicable) end use or user identified; or functionally redundant buildings with new use agreed but not yet implemented.

NOTE Last year's priority category is shown in brackets (otherwise, New Entry is noted).

- CA Conservation Area LB Listed Building LPA Local Planning Authon NP National Park RPG Registered Park and 0 SM Scheduled Monumen UA Unitary Authority WHS World Heritage Site
 - Conservation Area Listed Building Local Planning Authority National Park Registered Park and Garden Scheduled Monument

SITE NAME:		settlement in Iveson Wood		
DESIGNATION:	Scheduled Monur		LIST ENTRY NUMBE	R: 1018815
CONDITION:	Generally unsatis problems	factory with major localised	TREND:	Declining
PRINCIPAL VULNERABILITY:	Visitor erosion - extensive		NEW ENTRY?:	No
OWNER TYPE:	Local authority		CONTACT:	Nicky Brown 01904 601985
SITE NAME:	Howley Hall: a 16th century country house and gar		rdens, Morley	
DESIGNATION:	Scheduled Monument		LIST ENTRY NUMBE	R: 1016323
CONDITION:	Generally satisfactory but with significant localised problems		TREND:	Declining
PRINCIPAL VULNERABILITY:	Scrub/tree growth		NEW ENTRY?:	No
OWNER TYPE:	Private		CONTACT:	Nicky Brown 01904 601985
	SITE NAME:	Oulton Hall		ure grounds laid out in 1809 to 1810 in p
	DESIGNATION:	Registered Park and Garden grade II, 2 LBs, part in CA	WA Nesfield.	Humphry Repton, with mid-C19 additions Chequered C20 history and now split as course. The De Vere hotel group restore
	CONDITION:	Generally satisfactory but with significant localised problems	the main buildi	ing. The garden layout survives in part but and new development predominate.
	VULNERABILITY:	Medium		
E I	TREND:	Stable		
	NEW ENTRY?:	No		
D Historic England	OWNER TYPE:	Mixed, multiple owners		
	LIST ENTRY NUMBER:	1000413	Contact: Chris	Mayes 0191 4031646
4	SITE NAME:	High Royds Hospital, Aireborough, Menston	The grounds of an echelon-style psychiatric hospital, opened in 1888, including airing courts, sports grounds woodland and parkland. The hospital is under conversi to residential use including extensive new build within t grounds. The historic landscape is now significantly	
Ma de	DESIGNATION:	Registered Park and Garden grade II, LB grade II		
	CONDITION:	Extensive significant problems	compromised	and peripheral areas neglected.
	VULNERABILITY:	High		
	TREND:	Declining		
	NEW ENTRY?:	No		
) Historic England	OWNER TYPE:	Mixed, multiple owners		
	LIST ENTRY NUMBER: 1001469		Contact: Chris Mayes 0191 4031646	
SITE NAME:	Buslingthorpe, Le	eeds		
DESIGNATION:	Conservation Are	ea, 4 LBs	NEW ENTRY?:	No
CONDITION:	Poor		TREND:	Deteriorating
VULNERABILITY:	High		CONTACT:	Phil Ward (LPA) 0113 37 87625
SITE NAME:	Headingley Hill 1	Hyde Park and Woodbouse Moor	leeds	
DESIGNATION:	Headingley Hill, Hyde Park and Woodhouse Moor		NEW ENTRY?:	No
CONDITION:	Conservation Area, 82 LBs		TREND:	Deteriorating
VULNERABILITY:	Poor Low		CONTACT:	Phil Ward (LPA) 0113 37 87625
				· · /
SITE NAME:	Holbeck, Leeds			
DESIGNATION:	Conservation Are	ea, 21 LBs	NEW ENTRY?:	No
CONDITION:	Very bad		TREND:	No significant change
VULNERABILITY:	Medium		CONTACT:	Phil Ward (LPA) 0113 37 87625

A Immediate risk of further rapid deterioration or loss of fabric; no solution agreed.
 B Immediate risk of further rapid deterioration or loss of fabric; solution agreed but not yet implemented.
 C Slow decay; no solution agreed.

Slow decay; solution agreed but not yet implemented. Under repair or in fair to good repair, but no user identified; or under threat of vacancy with no obvious new user (applicable only to buildings capable of beneficial use)

Е

use).

Repair scheme in progress and (where applicable) end use or user identified; or functionally redundant buildings with new use agreed but not yet implemented.

Last year's priority category is shown in brackets (otherwise, New Entry is noted).

- CA Conservation Area LB Listed Building LPA Local Planning Authority NP National Park RPG Registered Park and Garden SM Scheduled Monument UA Unitary Authority WHS World Heritage Site

123

SITE NAME:	Stank Hall, Leeds		
DESIGNATION:	Conservation Area, 3 LBs, part in SM	NEW ENTRY?:	No
CONDITION:	Very bad	TREND:	Deteriorating
VULNERABILITY:	Low	CONTACT:	Phil Ward (LPA) 0113 37 87625
SITE NAME:	The Grand Quarter		
DESIGNATION:	Conservation Area, 7 LBs	NEW ENTRY?:	No
CONDITION:	Poor	TREND:	No significant change
VULNERABILITY:	High	CONTACT:	Phil Ward (LPA) 0113 37 87625

WEST YORKSHIRE / NORTH YORKSHIRE

LEEDS / HARROGATE

SITE NAME:	Settlement site revealed by aerial photography near Moat House, Walton / Wighill		
DESIGNATION:	Scheduled Monument	LIST ENTRY NUMBER:	1003801
CONDITION:	Extensive significant problems	TREND:	Declining
PRINCIPAL VULNERABILITY:	Arable ploughing	NEW ENTRY?:	No
OWNER TYPE:	Private	CONTACT:	Nicky Brown 01904 601985

LEEDS / SELBY

SITE NAME:	Linear earthwork, part of the Aberford Dyke system, extending 770m east from Humphrey Dale Cottage, Aberford / Stutton with Hazlewood		
DESIGNATION:	Scheduled Monument	LIST ENTRY NUMBER:	1016953
CONDITION:	Extensive significant problems	TREND:	Declining
PRINCIPAL VULNERABILITY:	Arable ploughing	NEW ENTRY?:	No
OWNER TYPE:	Private	CONTACT:	Nicky Brown 01904 601985

WEST YORKSHIRE

WAKEFIELD

1

	SITE NAME:	Lupset Hall, Horbury Road	Small country house, built 1716. Well-composed			
DESIGNAT	DESIGNATION:	Listed Building grade II*	elevations to west, south and east, of brick with stone dressings. Modern extensions to the north. The			
n	CONDITION:	Poor	surrounding parkland became a municipal golf course in the C20, and the hall was the clubhouse until 2013. The			
TT.	OCCUPANCY: Vacant/not in use	condition of the building is poor, with many of the windows				
PRIORITY CATEGORY: C (New entry)	smashed, damage to the roofs and deteriorating interiors					
	OWNER TYPE:	Private				
	LIST ENTRY NUMBER:	1258152	Contact: Giles Proctor 01904 601981			

© Historic England

	SITE NAME:	Crown Court House, Wood Street	Built in 1810 in the neo-Greek style with extensions of 1849 to 1850. Two storeys, sandstone ashlar with banded
	DESIGNATION:	Listed Building grade II*, CA	rustication to all walls. Four columned Doric portico and one-storey side wings. The building has been bought by
	CONDITION:	Fair	Wakefield Council and repairs to the shell of the building are complete. The interior remains in poor repair. It is
	OCCUPANCY:	Vacant/not in use	proposed to use the building as a cultural hub, with a mix
	PRIORITY CATEGORY:	F (F)	of leisure, food and drink, workspace and community uses.
	OWNER TYPE:	Local authority	
@ Historic England	LIST ENTRY NUMBER:	1258996	Contact: Giles Proctor 01904 601981

© Historic England

PR		CATEGORIES	
	1 10		

- Immediate risk of further rapid deterioration or loss of fabric; no А
- solution agreed. Immediate risk of further rapid deterioration or loss of fabric; В solution agreed but not yet implemented.
- C Slow decay; no solution agreed.

 D Slow decay; solution agreed but F not yet implemented.
 E Under repair or in fair to good repair, but no user identified; or under threat of vacancy with no obvious new user (applicable only to buildings capable of beneficial use) use).

Repair scheme in progress and (where applicable) end use or user identified; or functionally redundant buildings with new use agreed but not yet implemented.

NOTE Last year's priority category is shown in brackets (otherwise, New Entry is noted).

- CA LB LPA NP RPG SM
- Conservation Area Listed Building Local Planning Authority National Park Registered Park and Garden Scheduled Monument
- UA Unitary Authority WHS World Heritage Site

	SITE NAME:	Church of All Saints, South		
	DESIGNATION:	Baileygate Listed Place of Worship grade II*, CA	and C15 century during the Civil V	church was severely damaged under siege Var. The ruined aisled nave is in very poor ans warning of the danger of falling
	CONDITION:	Very bad	masonry.	5
	OCCUPANCY:	N/A		
	PRIORITY CATEGORY:	A (A)		
	OWNER TYPE:	Religious organisation		
© Historic England	LIST ENTRY NUMBER:	1313269	Contact: Nicky B	rown 01904 601985
	SITE NAME:	The Hermitage, Southgate, Pontefract	hewn out of sand	onsists of two below ground chambers Istone. The deeper chamber dates from
	DESIGNATION:	Listed Building grade I	1386 and consists of a short corridor which leads a spiral stair which descends to a well. The second c	
	CONDITION:	Poor	known as the Ora	atory, is later and consists of a spiral stair
	OCCUPANCY:	Vacant/not in use	flooding. Following	cell with altar and fireplace. At risk due to ng completion of a Hydrological Survey a
ALA STALL	PRIORITY CATEGORY:	F (F)	solution to floodi	ng has been identified and negotiations
LINAA	OWNER TYPE:	Health authority	with the owner a	re progressing.
	LIST ENTRY NUMBER:	1135427	Contact: Nicky B	rown 01904 601985
© Historic England	LIST ENTRY NOT BER.	1133727	Contact. INICKY B	10wil 01904 601965
	SITE NAME:	Dame Mary Bolle's water tower including water wheel housing and overflow channel, Heath Common, Warmfield cum Heath	Dating to C17, this five-stage, square water tower was originally associated with the now demolished Heath C Hall. Some high-level repairs were carried out in 1980s low-level masonry and interior are in poor condition.	
	DESIGNATION:	Listed Building grade II*		
And the second second	CONDITION:	Poor		
	OCCUPANCY:	Vacant/not in use		
	PRIORITY CATEGORY:	C (C)		
© Historic England	OWNER TYPE:	Private		
	LIST ENTRY NUMBER:	1200499	Contact: Nicky B	rown 01904 601985
	SITE NAME:	Church of St John, Jackson Lane, Darrington	CI2 northern Fre	esian limestone church dating to 1878 in ench style to designs of Sir Arthur
	DESIGNATION:	Listed Place of Worship grade II, CA	Blomfield. Roofs, masonry and windows are in poc condition.	
	CONDITION:	Poor		
	PRIORITY CATEGORY:	C (C)		
	OWNER TYPE:	C (C) Religious organisation		
			Contact: Brvan D	Davies 01904 601867
© Historic England	OWNER TYPE:	Religious organisation	Contact: Bryan D	Davies 01904 601867
© Historic England SITE NAME:	OWNER TYPE: LIST ENTRY NUMBER:	Religious organisation	Contact: Bryan D	Davies 01904 601867
	OWNER TYPE: LIST ENTRY NUMBER:	Religious organisation 1135502 of Ferrybridge, Knottingley	Contact: Bryan D	Davies 01904 601867 1005789
SITE NAME:	OWNER TYPE: LIST ENTRY NUMBER: Earthwork west of	Religious organisation 1135502 of Ferrybridge, Knottingley ment		

OWNER TYPE:

PRIORITY CATEGORIES

Immediate risk of further rapid deterioration or loss of fabric; no А

- Immediate risk of further rapid deterioration or loss of fabric; solution agreed but not yet В implemented.
- C Slow decay; no solution agreed.

Private

 D Slow decay; solution agreed but F not yet implemented.
 E Under repair or in fair to good repair, but no user identified; or under threat of vacancy with no obvious new user (applicable only to buildings capable of beneficial use) use).

Repair scheme in progress and (where applicable) end use or user identified; or functionally redundant buildings with new use agreed but not yet implemented.

NOTE Last year's priority category is shown in brackets (otherwise, New Entry is noted).

CONTACT:

ABBREVIATIONS

Nicky Brown 01904 601985

- CA Conservation Area LB Listed Building LPA Local Planning Authon NP National Park RPG Registered Park and 0 SM Scheduled Monumen UA Unitary Authority WHS World Heritage Site Conservation Area Listed Building Local Planning Authority National Park Registered Park and Garden Scheduled Monument

HERITAGE AT RISK 2022 / NORTH EAST AND YORKSHIRE / WAKEFIELD / YORK (UA)

SITE NAME:	Newland Preceptory, Newland with Woodhouse I	Moor / Normanton	
DESIGNATION:	Scheduled Monument, 2 LBs	LIST ENTRY NUMBER:	1012153
CONDITION:	Extensive significant problems TREND:		Declining
PRINCIPAL VULNERABILITY:	Scrub/tree growth	NEW ENTRY ?:	No
OWNER TYPE:	Private	CONTACT: Nicky Brown 01904 60198	
SITE NAME:	Sharlston Common coal and ironstone workings, Sharlston		
DESIGNATION:	Scheduled Monument	LIST ENTRY NUMBER:	1018399
CONDITION:	Generally satisfactory but with significant localised _{TREND:} problems		Declining
PRINCIPAL VULNERABILITY:	Vehicle damage/erosion - moderate	NEW ENTRY?:	No
OWNER TYPE:	Private	CONTACT:	Nicky Brown 01904 601985
SITE NAME:	Site of post-medieval tannery, Felkirk, South Hiend	lley	
DESIGNATION:	Scheduled Monument	LIST ENTRY NUMBER:	1005775
CONDITION:	Generally unsatisfactory with major localised problems	TREND:	Declining
PRINCIPAL VULNERABILITY:	Vandalism	NEW ENTRY?:	No
OWNER TYPE:	Private	CONTACT:	Nicky Brown 01904 601985
SITE NAME:	Prehistoric enclosed settlement known as South K	irkby Camp, South	Kirkby and Moorthorpe
DESIGNATION:	Scheduled Monument	LIST ENTRY NUMBER:	1018818
CONDITION:	Generally unsatisfactory with major localised problems	TREND:	Declining
PRINCIPAL VULNERABILITY:	Plant growth	NEW ENTRY?:	No
OWNER TYPE:	Local authority	CONTACT:	Nicky Brown 01904 601985
site name:	Whitwood		
DESIGNATION:	Conservation Area, 3 LBs	NEW ENTRY?:	Yes
CONDITION:	Poor	TREND:	Deteriorating
VULNERABILITY:	Medium	CONTACT:	Helen Bower (LPA) 01924 306656

YORK (UA)



SITE NAME: Kexby Old Bridge, Old Bridge Street, Catton / Kexby DESIGNATION: Listed Building grade II*, SM CONDITION: Poor OCCUPANCY: N/A PRIORITY CATEGORY: F (D) OWNER TYPE: Local authority, multiple owners LIST ENTRY NUMBER: 1316288

Bridge, built in 1650 for Sir Roger Tresuer, with later additions and alterations. Ashlar and red brick. 3 rounded triple-chamfered arches, with pointed cutwaters with sloped tops between. The bridge was damaged by flooding in December 2015 and requires extensive structural repairs. Steel bracing has been introduced to support the damaged arch and a scheme for full repair is on site.

© Historic England

Contact: Giles Proctor 01904 601981

PRIORITY CATEGORIES

- Immediate risk of further rapid deterioration or loss of fabric; no А
- solution agreed. Immediate risk of further rapid deterioration or loss of fabric; в solution agreed but not yet implemented.
- C Slow decay; no solution agreed.
- Slow decay; solution agreed but F not yet implemented.

D

Е

Under repair or in fair to good repair, but no user identified; or under threat of vacancy with no obvious new user (applicable only to buildings capable of beneficial use).

Repair scheme in progress and (where applicable) end use or user identified; or functionally redundant buildings with new use agreed but not yet implemented.

NOTE Last year's priority category is shown in brackets (otherwise, New Entry is noted).

- CA
- LB LPA
- Conservation Area Listed Building Local Planning Authority National Park NP RPG
 - Registered Park and Garden Scheduled Monument
- SM
- UA WHS
 - Unitary Authority World Heritage Site

HERITAGE AT RISK 2022 / NORTH EAST AND YORKSHIRE / YORK (UA)

	SITE NAME:	Church of St Thomas, Lowther Street, York	Victorian church with severe erosion to the stonework of the transept gables and also at low level. Recent repairs
	DESIGNATION:	Listed Place of Worship grade II	have been carried out to the west gable and nave walls. Further repairs are planned.
	CONDITION:	Poor	
	PRIORITY CATEGORY:	D (C)	
	OWNER TYPE:	Religious organisation	
	LIST ENTRY NUMBER:	1257401	Contact: Giles Proctor 01904 601981

© Historic England

PRIORITY CATEGORIES

- Immediate risk of further rapid deterioration or loss of fabric; no А
- Immediate risk of further rapid deterioration or loss of fabric; solution agreed but not yet В
- implemented. C Slow decay; no solution agreed.
- D Slow decay; solution agreed but F not yet implemented.
 E Under repair or in fair to good repair, but no user lidentified; or under threat of vacancy with no obvious new user (applicable only to buildings capable of beneficial use) use).
 - Repair scheme in progress and (where applicable) end use or user identified; or functionally redundant buildings with new use agreed but not yet implemented.

NOTE Last year's priority category is shown in brackets (otherwise, New Entry is noted).

- CA Conservation Area LB Listed Building LPA Local Planning Authon NP National Park RPG Registered Park and 0 SM Scheduled Monumen UA Unitary Authority WHS World Heritage Site
 - Conservation Area Listed Building Local Planning Authority National Park Registered Park and Garden Scheduled Monument

This document is one in a series of regional registers produced as part of Historic England's national Heritage at Risk programme. The registers for other regions and previous Heritage at Risk publications can be found at historicengland.org.uk/advice/heritage-at-risk/ registers-and-publications/ More information about Historic England's Heritage at Risk programme can be found at historicengland.org.uk/advice/heritage-at-risk/

Heritage at Risk Published November 2022 4th Floor, Cannon Bridge House 25 Dowgate Hill London EC4R 2YA © Copyright Historic England 2022 Product code: HE0074



North East & Yorkshire Register 2022