Heritage at **Risk**



North East & Yorkshire Register 2020

Contents

The Register	III			
Content and criteria				
Key statistics	V			
Key to the Entries	VI			
Entries on the Register by local planning authority	VIII			
County Durham (UA)	I			
Northumberland (UA)	10			
Northumberland (NP)	26			
Tees Valley	32			
Darlington (UA) Hartlepool (UA) Middlesbrough (UA) North York Moors (NP) Redcar and Cleveland (UA) Stockton-on-Tees (UA)	32 33 34 34 34 34 37			
Tyne and Wear	37			
Gateshead Newcastle upon Tyne North Tyneside South Tyneside Sunderland	37 39 42 42 43			
East Riding of Yorkshire (UA)	45			
Kingston upon Hull, City of (UA)	60			
North Yorkshire	61			
Craven Hambleton Harrogate North York Moors (NP) Richmondshire Ryedale Scarborough Selby Yorkshire Dales (NP)	61 64 67 74 77 89 91 95			
South Yorkshire	98			
Barnsley Doncaster Peak District (NP) Rotherham Sheffield	98 100 104 105 107			
West Yorkshire				
Bradford Calderdale Kirklees Leeds	 5 20 24			

WakefieldI 30York (UA)I 32

THE REGISTER

The Heritage at Risk Register includes historic buildings and sites at risk of being lost through neglect, decay or deterioration.

It includes all types of designated heritage assets, including Conservation Areas, which are designated and assessed by Local Planning Authorities.

The aim of the Register is to focus attention on those places in greatest need. Historic England, in partnership with others, is able to help tackle heritage at risk. We work with owners, friends groups, developers and other stakeholders to find imaginative solutions for historic places and sites at risk across England.

More information about our role, the advice and funding available, and useful <u>publications</u> and <u>guidance</u> is available on our <u>website</u>.

Criteria for inclusion on the Register

RISK ASSESSMENTS

Heritage assets included on the Register are assessed according to the nature of the site. The risk assessment methodologies outlined below are based on factors which can threaten the different types of heritage assets and lead to them becoming at risk.

BUILDINGS AND STRUCTURES

To be considered for inclusion on the Register, buildings or structures must be:

- listed on the National Heritage List for England; and
- in secular (non-worship) use. And either:
- a grade I or II* listed building, or
- a grade II listed building in London, or
- a structural scheduled monument with upstanding remains.

Buildings or structures are assessed on the basis of condition and, where applicable, occupancy (or use) reflecting the fact that a building which is occupied is generally less vulnerable than one that is not.

Occupancy (or use) is assessed as 'vacant', 'partoccupied', 'occupied', 'not applicable', or occasionally, 'unknown'. Many structures fall into the 'not applicable' category, for example: ruins, walls, gates, headstones or boundary stones.

Condition is assessed as 'very bad', 'poor', 'fair' or 'good'. The condition of buildings or structures on the Register is typically very bad or poor, but can be fair or, very occasionally, good. This reflects the fact that some buildings or structures are vulnerable because they are empty, underused or face redundancy without a new use to secure their future. Assessing vulnerability in the case of buildings in fair condition necessarily involves judgement and discretion. A few buildings remain on the Register in good condition, having been repaired or mothballed, but still awaiting a new use or occupancy.

Buildings or structures are removed from the Register when they are fully repaired/consolidated, and their future secured either through occupation and use, or through the adoption of appropriate management.

PLACES OF WORSHIP

To be considered for inclusion on the Register, places of worship must be listed grade I, grade II* or grade II on the National Heritage List for England, and be used as a public place of worship at least six times a year.

Places of worship are assessed on the basis of condition only. If a place of worship is in very bad or poor condition, it is added to the Register. This includes places of worship which are generally in fair or good condition but have major problems with one key element, like the tower.

Once on the Register, places of worship can move through the condition categories (e.g. from very bad to poor, to fair, even good) as repairs are implemented and the condition improves, until they are fully repaired and can be removed from the Register. This means that there are some places of worship in good condition on the Register but with outstanding issues still to be resolved at the time when they were assessed.

ARCHAEOLOGY

To be considered for inclusion on the Register, archaeological sites must be listed as scheduled monuments and included on the National Heritage List for England.

Archaeology assessments cover scheduled earthworks and buried archaeology.

The risk assessment is based on their condition and vulnerability, the trend in their condition, and their likely future vulnerability. A site's condition is expressed in terms of the scale and severity of adverse effects on it, ranging from 'extensive significant problems' to 'minor localised problems'.

Archaeological entries are removed from the Register once sufficient progress has been made to address the identified issues, and a significant reduction in the level of risk has been demonstrated.

PARKS AND GARDENS

To be considered for inclusion on the Register, parks and gardens must be listed as grade I, grade II* or grade II and included on the National Heritage List for England. Parks and gardens are assessed in terms of condition and vulnerability. Steps being taken by owners to address problems are also taken into consideration.

Parks and gardens assessed as being at risk are typically affected by development and neglect. They have frequently been altered by development or are faced with major change. The original function of these landscapes has often changed and divided ownership leads to the loss of their cohesive historic design.

Park and garden entries are removed from the Register once steps have been taken to address issues and positive progress is being made.

BATTLEFIELDS

To be considered for inclusion on the Register, battlefields must be listed and included on the National Heritage List for England. Battlefields deemed to be at risk of loss of cultural significance are included on the Register.

The principal risks and threats are:

- development pressure e.g. encroachment of buildings;
- pressures of particular use within the site e.g. arable cultivation;
- damage e.g. unregulated metal detecting.

Battlefields are removed from the Register either when damaging activities cease/are managed, or when threats recede due to effective planning.

WRECK SITES

To be considered for inclusion on the Register, wrecks must be listed and included on the National Heritage List for England. Wreck sites are assessed based on their current condition, vulnerability and the way they are being managed.

Wrecks are vulnerable to both environmental and human impacts. Risks that contribute to inclusion on the Register range from unauthorised access to erosion and fishing damage. The monitoring process ensures that the significance of the site is identified and maintained. In spite of the inherent difficulties in caring for this type of site, careful management must be maintained.

Wrecks are removed from the Register once an appropriate management and monitoring regime is operational.

CONSERVATION AREAS

Once a year Historic England asks every local authority in England to consider the state of its conservation areas and fill in (and update as appropriate) risk assessment questionnaires for those that cause concern, or are believed to no longer be at risk.

Conservation areas that are deteriorating, or are in very bad or poor condition and not expected to change significantly in the next three years, are defined as being at risk.

The approach taken to assess conservation areas at risk has been refined since the first survey in 2008/2009. An overall category for condition, vulnerability and trend is included for each conservation area on the Heritage at Risk Register. Conservation areas identified as at risk in 2009, but not reassessed since using the revised methodology, are included on the Register but with limited information.

Conservation areas are removed from the Register once plans have been put in place to address the issues that led to the conservation area being at risk, and once positive progress is being made.

THE EFFECT OF COVID-19 ON THE COLLECTION AND COLLATION OF THE STATISTICS USED FOR THE 2020 REGISTERS

The collection of this year's data has been affected by Covid-19. From the onset of 'lockdown' site visits were not possible for either our staff or local authority colleagues, meaning that the usual level of on-site checking of existing or proposed entries on/for the Register was not possible for that period. However, desk-based assessments and updates were carried out.

Key statistics

BUILDINGS AND STRUCTURES

- Nationally, 766 (3.4%) out of a total of 22,485 grade I and II* listed buildings (excluding places of worship) are on the Register. In the North East & Yorkshire the percentage is 5.1% (128 listed secular buildings). The North East & Yorkshire also has two grade I or II* listed secular buildings which form part of a listed place of worship.
- In addition to these, of the 3,984 scheduled monuments in the North East & Yorkshire, 60 (1.5%) structural scheduled monuments are on the Register.
- 6 building or structure entries (including structural scheduled monuments) have been removed from the 2019 North East & Yorkshire Register for positive reasons, and one has been added.

PLACES OF WORSHIP

- Of the 14,788 listed places of worship in England, 932 (6.3%) are on the Register. In the North East & Yorkshire, 86 (4.8%) are on the Register.
- 4 places of worship have been removed from the 2019 North East & Yorkshire Register for positive reasons, and none have been added.

ARCHAEOLOGY

- Of the 19,895 scheduled monuments in England, 2,090 (10.5%) are on the Register assessed as archaeology. Of the 3,984 archaeological scheduled monuments in the North East & Yorkshire, 434 (10.9%) are on the Register.
- 13 archaeology entries have been removed from the 2019 North East & Yorkshire Register for positive reasons, and 16 have been added.

PARKS AND GARDENS

• Of the 1,670 registered parks and gardens in England 103 (6.2%) are on the Register. Of the 180 registered parks and gardens in the North East & Yorkshire, 18 (10%) are on the Register. • No park and garden entries were added to or removed from the 2019 North East & Yorkshire Register.

BATTLEFIELDS

• Of the 47 registered battlefields in England, 3 (6.4%) are on the Register. Of the 13 registered battlefields in the North East & Yorkshire, 3 (23.1%) are on the Register.

WRECK SITES

• Of the 54 protected wreck sites around England's coast, 3 (5.6%) are on the Register. The three protected wreck sites in the North East & Yorkshire region are not on the Register.

CONSERVATION AREAS

- There are currently 491 conservation areas on the Register. Of these 86 are in the North East & Yorkshire.
- No conservation areas have been added to or removed from the 2019 North East & Yorkshire Register.

HISTORIC ENGLAND FUNDING

• £1.50 million in grant was spent on 21 entries on the North East & Yorkshire Register during 2019/20.

Risk assessments of heritage assets are based on the nature of the site. Buildings and structures include structural scheduled monuments and listed buildings (excluding listed places of worship); archaeology assessments include earthworks and buried archaeology. Please note that some sites may have more than one entry under different risk assessment methodologies, for example if a site has more than one listing for its different elements or if it consists of buried and structural remains

Key to the entries

The Register includes the following risk assessment types:

- Building or structure (grade I and II* listed buildings, grade II listed buildings in London and structural scheduled monuments)
- Place of worship
 - (grade I, II* and II listed buildings)
- Archaeology
 - (scheduled monuments earthworks and buried archaeology)
- Park and garden
 (Registered parks and gardens)
- Battlefield
 - (Registered battlefields)
- Wreck site
 - (Protected wreck sites)
- Conservation area
 - (Conservation areas)

Details are given here for all risk assessment types even if entries are not present in the Regional Register.

ORDER

Entries are grouped and ordered alphabetically, first by County (dark grey bands) or Unitary Authority (light grey bands), and then by Local Planning Authority (National Park/Unitary Authority/District or Borough).

A blank band denotes the end of a county and the beginning of a unitary authority.

Sites that straddle more than one local planning authority are included under the lead authority.

Within each planning authority, entries are grouped by risk assessment type in the following order:

- Buildings or structures
- Places of worship
- Archaeology
- Parks and gardens
- Battlefields
- Wreck sites
- Conservation areas

Within each risk assessment type, entries are ordered alphabetically by parish, locality and street/site name (except for conservation areas and protected wreck sites which are ordered by site name only).

LISTING

The principal listing type is noted for each entry and includes:

- Listed Building (LB) grade I or II*
- Listed Place of Worship grade I, II* or II
- Scheduled Monument (SM)
- Registered Park and Garden (RPG) grade I, II* or II
- Registered Battlefield (RB)
- Protected Wreck Site (PWS)
- Conservation Area (CA)

Other listing types that apply to a given site, including location within a World Heritage Site (WHS), are also noted.

If an entry is a dual list entry (both listed and scheduled), 'and' rather than a comma is used (eg 'Scheduled Monument and Listed Building grade I'). If a scheduled monument entry is a dual list entry with a number of listed buildings, each is separated by a semicolon.

The National Heritage List Entry Number is included for all entries (except conservation areas). If a site has dual list entries, all relevant List Entry Numbers are noted.

CONDITION

For buildings (including places of worship), condition is graded as: 'very bad', 'poor', 'fair' and 'good'.

For sites that cover areas (scheduled monuments – archaeology assessments, parks and gardens, battlefields and wreck sites) one overall condition category is recorded. The category may relate only to the part of the site or monument that is at risk and not the whole site:

- extensive significant problems
- generally unsatisfactory with major localised problems
- generally satisfactory but with significant localised problems
- generally satisfactory but with minor localised problems
- optimal
- unknown (noted for a number of scheduled monuments that are below-ground and where their condition cannot be established)

For conservation areas, condition is categorised as: 'very bad', 'poor', 'fair' and 'optimal'.

If a site has suffered from heritage crime it is noted in the summary. Heritage crime is defined as any offence which harms the heritage asset or its setting and includes arson, graffiti, lead theft and vandalism.

OCCUPANCY/USE

For buildings (excluding places of worship) that can be occupied or have a use, the main vulnerability is vacancy or under-use. Occupancy (or use) is noted as follows:

- vacant
- part occupied
- occupied
- unknown
- not applicable

VULNERABILITY

Principal vulnerability is noted for archaeology assessments and may relate only to the part of the site that is at risk, and include:

- animal burrowing
- arable ploughing
- coastal erosion
- collapse
- deterioration in need of management
- scrub/tree growth
- visitor erosion

For parks and gardens, battlefields, wreck sites and conservation areas, vulnerability is noted as high, medium or low.

PRIORITY CATEGORY

Priority for action is assessed on a scale of A to F, where 'A' is the highest priority for a site which is deteriorating rapidly with no solution to secure its future, and 'F' is the lowest priority.

For buildings and structures and places of worship the following priority categories are used as an indication of trend and as a means of prioritising action:

- A Immediate risk of further rapid deterioration or loss of fabric; no solution agreed
- B Immediate risk of further rapid deterioration or loss of fabric; solution agreed but not yet implemented
- C Slow decay; no solution agreed
- D Slow decay; solution agreed but not yet implemented
- E Under repair or in fair to good repair, but no user identified; or under threat of vacancy with no obvious new user (applicable only to buildings capable of beneficial use)
- F Repair scheme in progress and (where applicable) end use or user identified; or functionally redundant buildings with new use agreed but not yet implemented

For battlefields and wreck sites the following priority categories are used as a means of prioritising action:

- A No action/strategy identified or agreed (where trend is declining or unknown)
- B Action/strategy agreed but not yet implemented (where trend is declining or unknown)
- C No action/strategy identified or agreed (where trend is stable or improving)
- D Action/strategy agreed but not yet implemented (where trend is stable or improving)
- E Monitoring as appropriate (any trend)
- F Action implemented/strategy underway/scheme in progress (any trend)

Previous year priority categories are given in brackets, otherwise 'New entry' is noted.

'New entry – re-assessed' indicates an existing site on the Register that has been re-assessed using a different risk assessment methodology and is included on this year's Register under the new assessment type.

TREND

Trend for archaeology entries, parks and gardens, battlefields and wreck sites may relate only to the part of the site that is at risk and is categorised as:

- declining
- stable
- improving
- unknown

For conservation areas trend is categorised as:

- deteriorating
- deteriorating significantly
- no significant change
- improving
- improving significantly
- unknown

OWNERSHIP

A principal ownership category is given for each entry, and if sites are in divided ownership, a 'multiple' ownership category is noted.

CONTACT

This is the member of the Historic England local team who acts as a first point of contact for the case, and to whom enquiries should be addressed.

For conservation areas, the contact is the conservation/planning officer at the relevant local planning authority (indicated by 'LPA').

We are not in any sense agents for the owners of the sites included, but we will endeavour to put people in touch with them where appropriate.

- CA Conservation Area
- HE Historic England
- HLF Heritage Lottery Fund
- LB Listed Building
- LPA Local Planning Authority
- NP National Park
- PWS Protected Wreck Site
- RB Registered Battlefield
- RPG Registered Park and Garden
- SM Scheduled Monument
- UA Unitary Authority
- WHS World Heritage Site

Entries on the Register by local planning authority

Local planning authority	Building and structure entries	Place of worship entries	Archaeology entries	Park and garden entries	Battlefield entries	Wreck site entries	Conservation area entries
COUNTY DURHAM (UA)				1			
County Durham (UA)	25	6	16	I	0	0	9
NORTHUMBERLAND (UA)							
Northumberland (UA)	28	4	59	2	0	0	4
NORTHUMBERLAND (NP)				1			
Northumberland (NP)		0	38	0	0	0	0
TEES VALLEY			-			-	-
Darlington (UA)	3	2	0	0	0	0	3
Hartlepool (UA)	0	2	2	0	0	0	4
Middlesbrough (UA)	0	0	0	0	0	0	2
North York Moors (NP)	0	0	I	0	0	0	0
Redcar and Cleveland (UA)	5	2	3	1	0	0	3
Stockton-on-Tees (UA)	2	0	0	0	0	0	0
TYNE AND WEAR				-	_	-	
Gateshead	4	I	2	0	0	0	
Newcastle upon Tyne	5	5	2	2	0	0	0
Northumberland (UA) / Newcastle upon Tyne ^T	0	0		0	0	0	0
Newcastle upon Tyne / Gateshead [†]	0	0	0	0	I	0	0
North Tyneside	0	0	0	0	0	0	
South Tyneside	2	I	0	0	0	0	3
Sunderland	4	3	I	0	0	0	3
Sunderland / Gateshead [†]		0	0	0	0	0	0
EAST RIDING OF YORKSHI	RE (UA)						
East Riding of Yorkshire (UA)	4	7	91	2	0	0	2
KINGSTON UPON HULL, C	ITY OF (UA)			1			
Kingston upon Hull, City of (UA)	0	0	0	0	0	0	2
NORTH YORKSHIRE							
Craven	2	I	0	0	0	0	0
Hambleton	2	2	12	0	0	0	0
Harrogate	5	I	6	3	I	0	0
North York Moors (NP)	4	0	41	0	0	0	0
Richmondshire	7	0	10	0	0	0	I
Ryedale	10	5	63	I	0	0	0
Scarborough	0	2	10	I	0	0	5
Selby	4	I	16	0	0	0	2
Yorkshire Dales (NP)	3	2	6	0	0	0	2
CUMBRIA							
Yorkshire Dales (NP)	4	0	3	0	0	0	1
SOUTH YORKSHIRE							
Barnsley	5	2	4	0	0	0	1
Doncaster	2	6	9	0	0	0	7
Peak District (NP)	0	0	3	0	0	0	0
Rotherham	5	0	7	0	0	0	3
Sheffield	7	3	6	2	0	0	4
WEST YORKSHIRE							
Bradford	5	7	2	1	0	0	11
Bradford / Kirklees / Leeds [†]	0	0	0	0	I	0	0
Calderdale	12	5	5	0	0	0	3
Kirklees	8	10	3	0	0	0	4
Leeds	15	4	5	2	0	0	5
Leeds / Harrogate [†]	0	0		0	0	0	0

Building and structure entries	Place of worship entries	Archaeology entries	Park and garden entries	Battlefield entries	Wreck site entries	Conservation area entries
0	0	1	0	0	0	0
5		5	0	0	0	0
1	1	0	0	0	0	0
190	86	434	18	3	0	86
	structure entries 0 5	structure entries worship entries 0 0 5 1 1 1	structure entries worship entries entries 0 0 1 5 1 5	structure entries worship entries entries garden entries 0 0 1 0 5 1 5 0	structure entriesworship entriesentriesgarden entriesentries0010051500	structure entriesworship entriesentriesgarden entriesentriesentries001000515000

[†] Sites that cross local planning authority boundaries

SITE NAME:

COUNTY DURHAM (UA)

COUNTI DURHAM (UA)		
	SITE NAME:	No.4, and castle wall incorporated, North Bailey	The castle walls in this section are of varying periods, from the medieval through to modern repair. The walls are in a
	DESIGNATION:	Listed Building grade II*, CA	poor condition, with open joints, eroding foundations and structural cracks. Management of the walls is impeded by
A View V	CONDITION:	Poor	difficulty of access. A Historic England grant towards project development was completed in 2019 and a detailed
	OCCUPANCY:	Occupied/in use	scheme for repair has been prepared.
	PRIORITY CATEGORY:	B (B)	
	OWNER TYPE:	Charity (non-heritage)	
© Historic England	LIST ENTRY NUMBER:	2 42	Contact: Sara Rushton 0191 269 1222
	SITE NAME:	Durham Prison Officers' Club, ('The Tithe Barn'), Hallgarth Street, Durham	C15 granary building, erroneously known as 'The Tithe Barn', forming part of an important group of medieval farm buildings. The building lies outside the secure perimeter of
	SITE NAME: DESIGNATION:	('The Tithe Barn'), Hallgarth	Barn', forming part of an important group of medieval farm buildings. The building lies outside the secure perimeter of the adjoining prison and is used as part of the Prison
		('The Tithe Barn'), Hallgarth Street, Durham	Barn', forming part of an important group of medieval farm buildings. The building lies outside the secure perimeter of the adjoining prison and is used as part of the Prison Officers' Club. The roof, stonework and close-studded upper floor require attention. Repointing of the barn has
	DESIGNATION:	('The Tithe Barn'), Hallgarth Street, Durham Listed Building grade II*, CA	Barn', forming part of an important group of medieval farm buildings. The building lies outside the secure perimeter of the adjoining prison and is used as part of the Prison Officers' Club. The roof, stonework and close-studded
	DESIGNATION: CONDITION:	('The Tithe Barn'), Hallgarth Street, Durham Listed Building grade II*, CA Fair	Barn', forming part of an important group of medieval farm buildings. The building lies outside the secure perimeter of the adjoining prison and is used as part of the Prison Officers' Club. The roof, stonework and close-studded upper floor require attention. Repointing of the barn has been completed but further works are required,
© Historic England	DESIGNATION: CONDITION: OCCUPANCY:	('The Tithe Barn'), Hallgarth Street, Durham Listed Building grade II*, CA Fair Occupied/in use	Barn', forming part of an important group of medieval farm buildings. The building lies outside the secure perimeter of the adjoining prison and is used as part of the Prison Officers' Club. The roof, stonework and close-studded upper floor require attention. Repointing of the barn has been completed but further works are required,

© Historic England

© Niven Architects



Scheduled Monument and Listed significantly in recent years; however, a programme of DESIGNATION: Building grade I, CA, WHS remedial works, part-funded by Historic England, was completed on the southern arch during 2011-12. Works CONDITION: Fair have yet to be completed on the northern arch. N/A OCCUPANCY: PRIORITY CATEGORY: C (C) OWNER TYPE: Religious organisation LIST ENTRY NUMBER: 1002337 and 1121354 Contact: Kate Wilson 0191 269 1221 SITE NAME: Castle Wall, behind 3, North C12 castle wall with base of angle tower. Consists of Bailey, Durham and coursed squared sandstone. Suffering from progressive

Prebends Bridge, Durham and

Framwellgate

collapse of wall face and the core requires urgent attention Framwellgate to avoid further substantial failure. A Historic England grant DESIGNATION: Listed Building grade I, CA towards project development was completed in 2019 and a detailed scheme for repair has been prepared. CONDITION: Very bad OCCUPANCY: N/A PRIORITY CATEGORY: B (B) OWNER TYPE: Charity (non-heritage) LIST ENTRY NUMBER: 1322845 Contact: Sara Rushton 0191 269 1222

	SITE NAME:	Lamb Bridge, Lambton Park, Bournmoor / North Lodge	Ashlar sandstone bridge over the River Wear. Built in 1819 by Ignatius Bonomi for John Lambton, first Earl of Durham.
	DESIGNATION:	Listed Building grade II*, RPG grade II	The bridge has structural distortions that are causing concern about its stability. Some works have been undertaken, including on-going structural monitoring. A
	CONDITION:	Very bad	substantive repair programme has yet to be undertaken but options are now being explored to help secure the
	OCCUPANCY:	N/A	long-term future of the various historic buildings and
	PRIORITY CATEGORY:	B (B)	structures on the estate.
That is the	OWNER TYPE:	Private	
and	LIST ENTRY NUMBER:	1120952	Contact: Rosa Teira Paz 01912691240

© Historic Englan

PRIORITY CATEGORIES

- Immediate risk of further rapid deterioration or loss of fabric; no
- solution agreed. Immediate risk of further rapid В deterioration or loss of fabric; solution agreed but not yet implemented.
- C Slow decay; no solution agreed.
- Slow decay; solution agreed but F not yet implemented.

D

Е

- Under repair or in fair to good repair, but no user identified; or under threat of vacancy with no obvious new user (applicable only to buildings capable of beneficial use).
- Repair scheme in progress and (where applicable) end use or user identified; or functionally redundant buildings with new use agreed but not yet implemented.
- NOTE Last year's priority category is shown in brackets (otherwise, New Entry is noted).

ABBREVIATIONS

Bridge over the River Wear designed in 1772-8 by George

Cathedral. The masonry of the arches has deteriorated

Nicholson for the Dean and Chapter of Durham

- Conservation Area Listed Building CA LB
- I PA
- Local Planning Authority National Park NP
- RPG
- Registered Park and Garden Scheduled Monument SM
- ŬA Unitary Authority World Heritage Site
- WHS

HERITAGE AT RISK 2020 / NORTH	H EAST AND YORKSHIP	E / COUNTY DURHAM (UA)			
	DESIGNATION: Listed Building grade I, RPG enlarged in the CI Anthony Salvin. It		Brancepeth Castle is a medieval fortress that was greatly		
			enlarged in the C19 by architects John Paterson and (late Anthony Salvin. It was occupied by the army during Worl War II and then by glassware makers, J A Joblings. Parts c		
	CONDITION:	Poor	the building are currently occupied while others are used for events and other activities. Some urgent repairs have		
	OCCUPANCY:	Part occupied/part in use	been completed in recent years, including major works in		
Contraction of the Contraction	PRIORITY CATEGORY:	D (D)	2018 with Historic England funding. Further repairs are being planned. Options for developing the site's business		
	OWNER TYPE:	Private	potential are also being explored.		
© Historic England	LIST ENTRY NUMBER:	1159012	Contact: Rosa Teira Paz 01912691240		
	500 metres south west of beer Hazlet House, Brandon and Lives		C18-C19 lines of brick-built coke ovens. Many bricks have been dislodged by livestock sheltering within the ovens. Livestock has also eroded the grassy banks between each oven and established tree growth occurs along the entire		
	DESIGNATION:	Scheduled Monument	structure.		
	CONDITION:	Very bad			
	OCCUPANCY:	N/A			
	PRIORITY CATEGORY:	A (A)			
© Historic England	OWNER TYPE:	Private			
	LIST ENTRY NUMBER:	1018230	Contact: Kate Wilson 0191 269 1221		
	SITE NAME:	Church, 50 metres north east of Croxdale Hall, Croxdale Hall, Croxdale and Hett	Medieval former church with nave dating back to late CII and chancel to late CI2. Altered in later centuries but Norman south doorway contains the original door with		
1	DESIGNATION:	Scheduled Monument and Listed Buildings - I grade I; I grade II, RPG grade II*, CA	iron hinges. On the Croxdale Estate and rarely opened There is severe damp in the building, both rising damp in the floors and walls and penetrating damp over the char arch.		
	CONDITION:	Poor			
	OCCUPANCY:	Vacant/not in use			
© Historic England	PRIORITY CATEGORY:	C (C)			
- 0	OWNER TYPE:	Private			
	LIST ENTRY NUMBER:	1019820 and 1120740; 1120741	Contact: Kate Wilson 0191 269 1221		
111	SITE NAME:	Ushaw Home Farm, main block and wall attached, Esh	Part of a planned farm, constructed 1851-2 to designs by Joseph Hansom. Of three storeys, the main range is built		
1	DESIGNATION:	Listed Building grade II*	into the bankside so that the lower two floors have ground level access. Two attached side wings and a projecting		
	CONDITION:	Poor	central bay create an E-shaped plan. Many original internal features survive. There is general deterioration to most		
11111	OCCUPANCY:	Vacant/not in use	external elements, including missing or displaced verge		
	PRIORITY CATEGORY:	A (A)	stones to some gable ends, defective rainwater goods and		

© Historic England



PRIORITY CATEGORY: OWNER TYPE:	A (A) Charity (non-heritage)	stones to some gable ends, defective rainwater goods and cracking to masonry walls. Many areas of slipped or displaced roof slates are allowing the ingress of rainwater.
LIST ENTRY NUMBER:	1185963	Contact: Kate Wilson 0191 269 1221
SITE NAME:	Former Junior Seminary Chapel of St Aloysius, Ushaw College, Ushaw, Esh	Former Roman Catholic junior seminary chapel of 1857-59 by Edward W Pugin in the Gothic Revival style. Temporary urgent repairs were undertaken at the end of 2015 to stop
DESIGNATION:	Listed Building grade II*	significant water ingress caused by heritage crime. Discussions are in progress to define an economically
CONDITION:	Poor	viable strategy for the site as a whole and to ensure the early completion of a substantive phase of permanent
OCCUPANCY:	Vacant/not in use	repairs to the chapel.
PRIORITY CATEGORY:	A (A)	

© Historic England

PRIORITY CATEGORIES

- Immediate risk of further rapid deterioration or loss of fabric; no А
- Immediate risk of further rapid deterioration or loss of fabric; solution agreed but not yet В implemented.
- C Slow decay; no solution agreed.
- Slow decay: solution agreed but F not yet implemented. Under repair or in fair to good repair, but no user identified; or under threat of vacancy with no obvious new user (applicable only to buildings capable of beneficial use)

OWNER TYPE:

D

Е

LIST ENTRY NUMBER:

- use).
- Repair scheme in progress and (where applicable) end use or user identified; or functionally redundant buildings with new use agreed but not yet implemented.

Charity (non-heritage)

1299434

NOTE Last year's priority category is shown in brackets (otherwise, New Entry is noted).

Contact: Kate Wilson 0191 269 1221

- CA LB LPA NP RPG SM
- Conservation Area Listed Building Local Planning Authority National Park Registered Park and Garden Scheduled Monument
- UA Unitary Authority WHS World Heritage Site

Contraction of the second s	SITE NAME:	Dovecote, 45 metres south of Gainford Hall, Gainford	C17 dovecote in the grounds of Gainford Hall. Vegetation removal, stone repairs and repointing are required. Plans
AND THE LOCAL	DESIGNATION:	Listed Building grade II*, CA	are now in place, and funding is being sought, to undertake repairs and scope options for reuse.
	CONDITION:	Poor	
	OCCUPANCY:	N/A	
	PRIORITY CATEGORY:	D (C)	
Sec. Sec.	OWNER TYPE:	Private	
land	LIST ENTRY NUMBER:	2 6	Contact: Martin Lowe 0191 269 1233

, miner	SITE NAME:	Gainford Hall, Low Road, Gainford	Manor house circa 1600-1603, restored in the late-C19. A condition survey was completed in 2004 with funding from
	DESIGNATION:	Listed Building grade I, CA	Historic England. Plans now in place, and funding being sought, to undertake repairs and scope options for reuse.
	CONDITION:	Poor	
	OCCUPANCY:	Vacant/not in use	
The second second	PRIORITY CATEGORY:	D (C)	
10 (194 - 1970) Aug	OWNER TYPE:	Private	
© Historic England	LIST ENTRY NUMBER:	1323010	Contact: Martin Lowe 0191 269 1233

SITE NAME:	Medieval chapel at Harbour House Farm, Plawsworth, Kimblesworth and Plawsworth	Former chapel. A rare survival of a private manorial chapel dating to the C13-C14. A buttress was built in 2008 to support the leaning southern wall; however, further			
DESIGNATION:	Scheduled Monument and Listed Building grade II	consolidation and repointing work is required.			
CONDITION:	Poor				
OCCUPANCY:	N/A				
PRIORITY CATEGORY:	C (C)				
OWNER TYPE:	Private				
LIST ENTRY NUMBER:	1002325 and 1120959	Contact: Tom Gledhill 0191 269 1203			



SITE NAME:	Iron gates and railings, Lambton Castle, Lambton Park, North Lodge	Posts, gates and railings on the north west drive to Lambton Castle, forming a large and elaborate wrought iron gateway. Certain details are missing and the gateway is
DESIGNATION:	Listed Building grade II*, RPG grade II	slowly decaying. In 2010, Historic England grant-aided a condition survey with costed priorities for repair works. Following detailed analysis and investigation, a sensitive
CONDITION:	Poor	program of repairs and consolidation is now well advanced.
OCCUPANCY:	N/A	
PRIORITY CATEGORY:	D (D)	
OWNER TYPE:	Private	
LIST ENTRY NUMBER:	3 6	Contact: Rosa Teira Paz 01912691240

© Historic England

© Historic Engla



-	SITE NAME:	Church of St Mary, Rokeby, Rokeby	Former parish church, consecrated in 1778 with the chancel added in 1877. It stands on high ground within
	DESIGNATION:	Listed Building grade II*, RPG grade II*	Rokeby Park (registered grade II*) and just 30 metres from the relentless A66. The building has been subject to multiple instances of heritage crime leading to water
	CONDITION:	Poor	ingress.
	OCCUPANCY:	Vacant/not in use	
and a	PRIORITY CATEGORY:	C (C)	
Gantin	OWNER TYPE:	Private	
	LIST ENTRY NUMBER:	2 673	Contact: Kate Wilson 0191 269 1221

© Historic England

PRIORITY CATEGORIES

- Immediate risk of further rapid deterioration or loss of fabric; no А
- Immediate risk of further rapid deterioration or loss of fabric; solution agreed but not yet В implemented.
- C Slow decay; no solution agreed.

 D Slow decay; solution agreed but F not yet implemented.
 E Under repair or in fair to good repair, but no user lacentified; or under threat of vacancy with no obvious new user (applicable only to buildings capable of beneficial use) use).

Repair scheme in progress and (where applicable) end use or user identified; or functionally redundant buildings with new use agreed but not yet implemented.

NOTE Last year's priority category is shown in brackets (otherwise, New Entry is noted).

- CA Conservation Area LB Listed Building LPA Local Planning Authon NP National Park RPG Registered Park and 0 SM Scheduled Monumen UA Unitary Authority WHS World Heritage Site Conservation Area Listed Building Local Planning Authority National Park Registered Park and Garden Scheduled Monument

© Historic England	SITE NAME:	Gateway, Mortham Tower, Rokeby	Late-medieval gateway to grade I medieval fortified manor house, set within landscaped Rokeby Park (registered
	DESIGNATION:	Listed Building grade I, RPG grade II*	grade II*). There is structural movement in the gateway. A support scaffold has been installed due to safety concerns. The flanking courtyard walls are also showing signs of
	CONDITION:	Poor	deterioration with some invasive plant growth.
	OCCUPANCY:	N/A	
	PRIORITY CATEGORY:	C (C)	
	OWNER TYPE:	Private	
	LIST ENTRY NUMBER:	1160832	Contact: Kate Wilson 0191 269 1221



	SITE NAME:	Sherburn House Bridge, Shincliffe	Mid-medieval stone bridge, dating from 1335 but upper part rebuilt at unknown later date. Tree growth and water
	DESIGNATION:	Scheduled Monument, CA	ingress has started to push out masonry, as evidenced by pronounced gaps running throughout the structure.
	CONDITION:	Very bad	Drainage channels empty adjacent to the bridge abutments and this compounds the ongoing erosion.
	OCCUPANCY:	N/A	
	PRIORITY CATEGORY:	A (A)	
	OWNER TYPE:	Private	
	LIST ENTRY NUMBER:	1002341	Contact: Kate Wilson 0191 269 1221

© Historic England Archive

© Historic England

© Historic England

SITE NAME: Brandon Walls lead mine, Stanhope Mid-C19 lead mining complex situated on the east bathe Rookhope Burn. The site was abandoned around and some elements of the complex are now in need conservation action. DESIGNATION: Scheduled Monument And Some elements of the complex are now in need conservation action. CONDITION: Poor Acant/not in use PRIORITY CATEGORY: C (C) OWNER TYPE: Private IST ENTRY NUMBER: 1015831				
Designation:Scheduled Monumentconservation action.condition:Pooroccupancy:Vacant/not in usePRIORITY CATEGORY:C (C)owner Type:Private		SITE NAME:		Mid-C19 lead mining complex situated on the east bank of the Rookhope Burn. The site was abandoned around 1903
OCCUPANCY:Vacant/not in usePRIORITY CATEGORY:C (C)OWNER TYPE:Private	For se	DESIGNATION:	Scheduled Monument	
PRIORITY CATEGORY: C (C) OWNER TYPE: Private		CONDITION:	Poor	
OWNER TYPE: Private	Sec. 1	OCCUPANCY:	Vacant/not in use	
		PRIORITY CATEGORY:	C (C)	
LIST ENTRY NUMBER: 1015831 Contact: Tom Gledhill 0191 269 1203		OWNER TYPE:	Private	
	201	LIST ENTRY NUMBER:	1015831	Contact: Tom Gledhill 0191 269 1203



C18 and C19 lead mine suffering from extensive flood SITE NAME: Middle Level lead mine, damage and erosion problems. A Conservation Greenlaws, Daddry Shield, Management Plan has been prepared. Funding to deliver Stanhope the necessary repair works has yet to be identified. Scheduled Monument and Listed DESIGNATION: Buildings - 6 grade II CONDITION: Very bad OCCUPANCY: N/A PRIORITY CATEGORY: A (A) OWNER TYPE: Private Contact: Tom Gledhill 0191 269 1203 1015828 and 1231495; 1231496; 1231634; 1231675; 1278086; 1278087 LIST ENTRY NUMBER:

F	SITE NAME:	Westgate Primitive Methodist Chapel, Westgate, Stanhope	Former Primitive Methodist chapel, with attached schoolroom, constructed in 1871 to the design of George
	DESIGNATION:	Listed Building grade II*, CA	Race Junior & Atkinson and incorporating parts of an earlier C19 chapel. Investigative works and urgent repairs,
	CONDITION:	Fair	part-funded by Historic England, were completed in 2013. While an agreed viable use for the chapel and schoolroom
	OCCUPANCY:	Vacant/not in use	has yet to be found, an updated condition assessment and
	PRIORITY CATEGORY:	E (E)	conservation statement have been prepared to help inform a management plan. Urgent roof repairs were carried out
	OWNER TYPE:	Charity (heritage)	in 2017 with funding from Historic England.
	LIST ENTRY NUMBER:	1232510	Contact: Kate Wilson 0191 269 1221

© Historic England

PRIORITY CATEGORIES

Immediate risk of further rapid deterioration or loss of fabric; no А

- solution agreed. Immediate risk of further rapid deterioration or loss of fabric; В solution agreed but not yet implemented.
- C Slow decay; no solution agreed.

Slow decay; solution agreed but F not yet implemented.

D

Е

Under repair or in fair to good repair, but no user identified; or under threat of vacancy with no obvious new user (applicable only to buildings capable of beneficial use).

Repair scheme in progress and (where applicable) end use or user identified; or functionally redundant buildings with new use agreed but not yet implemented.

NOTE Last year's priority category is shown in brackets (otherwise, New Entry is noted).

- Conservation Area Listed Building Local Planning Authority National Park CA
- LB LPA
- NP RPG
- Registered Park and Garden Scheduled Monument SM
- UA Unitary Authority WHS World Heritage Site

	SITE NAME:	Coke ovens at Inkerman Farm, Tow Law / Cornsay	Post-medieval beehive coke ovens. The management of the site was reviewed in 1998 with the involvement of Tow
	DESIGNATION:	Scheduled Monument	Law Town Council, which had a local heritage initiative. Historic England grant-aided the consolidation works,
	CONDITION:	Poor	excavation and recording of finds. The initial repair programme is complete and half of the site is now open to
	OCCUPANCY:	N/A	the public. However, consolidation of the rest of the site still required.
	PRIORITY CATEGORY:	C (C)	
Sept. Spann	OWNER TYPE:	Private	
gland	LIST ENTRY NUMBER:	1018228	Contact: Kate Wilson 0191 269 1221

© Historic Engla



© Historic England Archive

A mark	SITE NAME:	Clock Tower, Windlestone Hall, Windlestone Park, Windlestone	Early-C19 clock tower and stables gateway by Ignatius Bonomi. The cupola was repaired with a Historic England grant in 1989, but stonework repairs and general
	DESIGNATION:	Listed Building grade II*, RPG grade II, CA	maintenance are now needed. The clock faces have been removed.
	CONDITION:	Poor	
	OCCUPANCY:	N/A	
	PRIORITY CATEGORY:	C (C)	
	OWNER TYPE:	Private	
	LIST ENTRY NUMBER:	1160369	Contact: Martin Lowe 0191 269 1233

© Historic England	SITE NAME:	Windlestone Hall, Windlestone Park, Windlestone	Large house, circa 1835, by Ignatius Bonomi for Sir Robert Johnson Eden. Surrounded by gardens and parkland and a
	DESIGNATION:	Listed Building grade II*, RPG grade II, CA	cluster of estate buildings, including stables. Serious metal theft and vandalism in 2016 / 2017 has left the building in a serious condition. A temporary roof covering is in place and site secured. Awaiting a new owner to be found to progress repair.
	CONDITION:	Very bad	
	OCCUPANCY:	Vacant/not in use	
	PRIORITY CATEGORY:	A (A)	
	OWNER TYPE:	Private	
	LIST ENTRY NUMBER:	1160327	Contact: Martin Lowe 0191 269 1233

	SITE NAME:	Low Harperley Farmhouse, A689, Wolsingham	Originally known as Harperley Hall. Manor house, now farmhouse. C16 and C17, probably incorporating an earlier building; C18 alterations and additions. This farmhouse suffered extensive fire damage before Christmas 2018. Permissions are now in place to carry out the necessary repairs.
	DESIGNATION:	Listed Building grade II*	
	CONDITION:	Very bad	
	OCCUPANCY:	Occupied/in use	
	PRIORITY CATEGORY:	B (B)	
	OWNER TYPE:	Private	
© Historic England	LIST ENTRY NUMBER:	1276972	Contact: Martin Lowe 0191 269 1233



SITE NAME: DESIGNATION: CONDITION: OCCUPANCY: PRIORITY CATEGORY: OWNER TYPE:	SITE NAME:	Harperley Working Camp, World War II Prisoner of War camp at Craigside, Wolsingham	A very rare surviving example of a World War II Prisoner of War camp. Used by both German and Italian prisoners of war. 85% of original buildings are in roofed condition
	Scheduled Monument	and wall paintings and internal fittings have also survived. Following a series of investigative surveys, a programme of	
	Very bad	conservation works, funded by Historic England, commenced in 2011. A second phase of work to the	
	Part occupied/part in use	canteen and theatre was completed in 2013. Discussions	
	A (A)	are underway with the owner to agree a programme of work to maintain the site subject to securing funding from	
	Private	other sources.	
	LIST ENTRY NUMBER:	1020730	Contact: Lee McFarlane 0191 269 1239

PRIORITY CATEGORIES

© Historic England Archive

- Immediate risk of further rapid deterioration or loss of fabric; no А
- Immediate risk of further rapid deterioration or loss of fabric; solution agreed but not yet В implemented.
- C Slow decay; no solution agreed.

 D Slow decay; solution agreed but F not yet implemented.
 E Under repair or in fair to good repair, but no user identified; or under threat of vacancy with no obvious new user (applicable only to buildings capable of beneficial use) use).

Repair scheme in progress and (where applicable) end use or user identified; or functionally redundant buildings with new use agreed but not yet implemented.

NOTE Last year's priority category is shown in brackets (otherwise, New Entry is noted).

- Conservation Area Listed Building Local Planning Authority National Park Registered Park and Garden Scheduled Monument
- CA Conservation Area LB Listed Building LPA Local Planning Authon NP National Park RPG Registered Park and 0 SM Scheduled Monumen UA Unitary Authority WHS World Heritage Site

	SITE NAME:	Christ Church, Church Street, Consett	Christ Church was built in 1866 in a distinctive Neo- Norman style. It has a squat west tower and semicircular
	DESIGNATION:	Listed Place of Worship grade II	chancel. The tower is in need of a comprehensive programme of repairs due to open cracks, voids and
	CONDITION:	Poor	eroded pointing.
	PRIORITY CATEGORY:	D (D)	
	OWNER TYPE:	Religious organisation	
ALL MARCH	LIST ENTRY NUMBER:	1242728	Contact: Kate Wilson 0191 269 1221

© Historic England

	SITE NAME:	Church of St Ives, Leadgate, Consett	large stone church of 1865-8 by the architect, Charles odgson Fowler. Roofing works were completed in 2017
	DESIGNATION:	Listed Place of Worship grade II	with a Listed Places of Worship Roof Repairs Grant. There is structural movement at the east end of the building,
	CONDITION:	Poor	together with open joints and deep pockets of stone erosion to other areas of external walling. Funding options
	PRIORITY CATEGORY:	C (C)	are being explored for investigatory works and repairs.
	OWNER TYPE:	Religious organisation	
	LIST ENTRY NUMBER:	1240559	Contact: Kate Wilson 0191 269 1221
		0 0	Contact: Kate Wilson 0191 269 1221

© Historic England

	SITE NAME:	Church of St Anne, Market Place, Bishop Auckland	Church of 1846-8 by William Thompson, on the site of a medieval chapel. Tall aisled nave with clerestory windows,
	DESIGNATION:	Listed Place of Worship grade II, CA	gabled south porch and distinctive west belfry. Chancel with organ chamber and vestry. A first phase of repairs to the north roof slopes was completed in 2015 through
	CONDITION:	Poor	funding from the National Lottery Heritage Fund and Historic England Repair Grants for Places of Worship scheme. Funding to enable a second phase of repairs to south roof slopes, and to areas of high-level stonework, being pursued. The site is located in the Bishop Aucklan
	PRIORITY CATEGORY:	D (D)	
	OWNER TYPE:	Religious organisation	
	LIST ENTRY NUMBER:	1292201	Heritage Action Zone.
			Contact: Kate Wilson 0191 269 1221

© Historic England

24	SITE NAME:	Church of St Andrew, Dalton- le-Dale	A small medieval church, St Andrew's aisleless nave and continuous chancel.
	DESIGNATION:	Listed Place of Worship grade II*	north doorway. Repair works to addre the west end of the nave were comple
	CONDITION:	Poor Listed Places of Worship Ro	Listed Places of Worship Roof Repairs awarded in 2017, through the Nationa
No. of Color	PRIORITY CATEGORY:	F (F)	Fund Grants for Places of Worship sch
	OWNER TYPE:	Religious organisation	supplementary phase of works to allev to conserve the deteriorating stonewo
	LIST ENTRY NUMBER:	1231690	doorway. Those works were due to b
			Contact: Kate Wilson 0191 269 1221

all medieval church, St Andrew's consists of an ess nave and continuous chancel. It has a late-C12 h doorway. Repair works to address water ingress at vest end of the nave were completed in 2017 with a d Places of Worship Roof Repairs Grant. Funding was ded in 2017, through the National Lottery Heritage Grants for Places of Worship scheme, for a lementary phase of works to alleviate dampness and onserve the deteriorating stonework of the north way. Those works were due to be completed in 2019.

© Historic England



SITE NAME:	Church of St Helen, Church Kelloe, Kelloe	Helen's has a west tower and nave of Norman origin. he C13 chancel was substantially rebuilt in 1854 and
DESIGNATION:	Listed Place of Worship grade I	refitted in 1901. Repairs to alleviate water ingress to the chancel were completed in 2017 with a Listed Places of
CONDITION:	Poor	Worship Roof Repairs Grant. Funding was awarded in 2017, through the National Lottery Heritage Fund Grants
PRIORITY CATEGORY:	F (F)	for Places of Worship scheme, to enable the repair of
OWNER TYPE:	Religious organisation	areas of decaying and deeply eroded external stonework. Those repairs were due to be completed in 2019.
LIST ENTRY NUMBER:	1120748	Contact: Kate Wilson 0191 269 1221

© Historic England

PRIORITY CATEGORIES

Immediate risk of further rapid deterioration or loss of fabric; no А

- solution agreed. Immediate risk of further rapid deterioration or loss of fabric; в solution agreed but not yet implemented.
- C Slow decay; no solution agreed.
- Slow decay; solution agreed but F not yet implemented.

D

Е

Under repair or in fair to good repair, but no user identified; or under threat of vacancy with no obvious new user (applicable only to buildings capable of beneficial use).

Repair scheme in progress and (where applicable) end use or user identified; or functionally redundant buildings with new use agreed but not yet implemented.

NOTE Last year's priority category is shown in brackets (otherwise, New Entry is noted).

- Conservation Area Listed Building Local Planning Authority National Park CA
- LB LPA
- NP RPG
 - Registered Park and Garden Scheduled Monument
- SM
- UA Unitary Authority WHS World Heritage Site

A Ser	SITE NAME:	Church of St Mary, Town End, Middleton in Teesdale	The present church was built in 1878 on the site of an earlier building. Defective gutters and downpipes, together
2	DESIGNATION:	Listed Place of Worship grade II, CA	with leaking gable coping stones and other roof details, are causing water ingress. An unsuccessful application to the National Lottery Heritage Fund Grants for Places of
	CONDITION:	Poor	Worship scheme was made in 2017. Other funding opt are being explored.
A STATE AND AND A STATE	PRIORITY CATEGORY:	D (D)	
	OWNER TYPE:	Religious organisation	
	LIST ENTRY NUMBER:	1322768	Contact: Kate Wilson 0191 269 1221
land			

© Historic England

SITE NAME:	Derwentcote steel cementation furnace, iron finery forge and drift coal mine		
DESIGNATION:	Scheduled Monument, LB grade I	LIST ENTRY NUMBER:	1015522
CONDITION:	Generally unsatisfactory with major localised problems	TREND:	Improving
PRINCIPAL VULNERABILITY:	Plant growth	NEW ENTRY?:	No
OWNER TYPE:	English Heritage	CONTACT:	Kate Wilson 0191 269 1221
SITE NAME:	Barnard Castle: ringwork, shell keep castle, chapel a	ind dovecote, Barr	nard Castle
DESIGNATION:	Scheduled Monument, 2 LBs, CA	LIST ENTRY NUMBER:	1007505
CONDITION:	Generally satisfactory but with significant localised problems	TREND:	Declining
PRINCIPAL VULNERABILITY:	Deterioration - in need of management	NEW ENTRY?:	No
OWNER TYPE:	Private, multiple owners	CONTACT:	Kate Wilson 0191 269 1221
SITE NAME:	Ring cairn 350 metres east of Haythwaite, Barningh	am Moor, Barningł	nam
DESIGNATION:	Scheduled Monument	LIST ENTRY NUMBER:	1017424
CONDITION:	Generally unsatisfactory with major localised problems	TREND:	Declining
PRINCIPAL VULNERABILITY:	Plant growth	NEW ENTRY?:	No
OWNER TYPE:	Private	CONTACT:	Tom Gledhill 0191 269 1203
SITE NAME:	Grange and chapel, Bear Park, Bearpark		
DESIGNATION:	Scheduled Monument, LB grade II	LIST ENTRY NUMBER:	1002346
CONDITION:	Generally satisfactory but with significant localised problems	TREND:	Declining
PRINCIPAL VULNERABILITY:	Vandalism	NEW ENTRY?:	No
OWNER TYPE:	Local authority	CONTACT:	Kate Wilson 0191 269 1221
SITE NAME:	Enclosures and industrial workings on Cockfield Fel Softley	l, Cockfield / Even	wood and Barony / Lynesack and
DESIGNATION:	Scheduled Monument, 2 CAs	LIST ENTRY NUMBER:	1002314
CONDITION:	Generally satisfactory but with significant localised problems	TREND:	Declining
PRINCIPAL VULNERABILITY:	Collapse	NEW ENTRY?:	No
OWNER TYPE:	Mixed, multiple owners	CONTACT:	Lee McFarlane 0191 269 1239
SITE NAME:	Remains of the Stockton and Darlington Railway, Et	herley / Shildon / \	West Auckland
DESIGNATION	Scheduled Monument and Listed Buildings - 2 grade II, part in CA	LIST ENTRY NUMBER:	1002315 and 1159141; 1160402
DESIGNATION:	7 I		
	Extensive significant problems	TREND:	Declining
CONDITION:		TREND: NEW ENTRY?:	Declining No
DESIGNATION: CONDITION: PRINCIPAL VULNERABILITY: OWNER TYPE:	Extensive significant problems		

PRIORITY CATEGORIES

Immediate risk of further rapid deterioration or loss of fabric; no А

Immediate risk of further rapid deterioration or loss of fabric; solution agreed but not yet В

implemented. C Slow decay; no solution agreed.

D Slow decay; solution agreed but F not yet implemented.
 E Under repair or in fair to good repair, but no user lidentified; or under threat of vacancy with no obvious new user (applicable only to buildings capable of beneficial use)

use).

Repair scheme in progress and (where applicable) end use or user identified; or functionally redundant buildings with new use agreed but not yet implemented.

NOTE Last year's priority category is shown in brackets (otherwise, New Entry is noted).

- CA Conservation Area LB Listed Building LPA Local Planning Authon NP National Park RPG Registered Park and 0 SM Scheduled Monumen UA Unitary Authority WHS World Heritage Site Conservation Area Listed Building Local Planning Authority National Park Registered Park and Garden Scheduled Monument

SITE NAME: Roman period native settlement at Calf Holm, immediately west of Dine Holm Scar, Forest and Fi			ine Holm Scar, Forest and Frith
DESIGNATION:	Scheduled Monument	LIST ENTRY NUMBER:	1019162
CONDITION:	Generally satisfactory but with significant localised problems	TREND:	Declining
PRINCIPAL VULNERABILITY:	Scrub/tree growth	NEW ENTRY?:	No
OWNER TYPE:	Private	CONTACT:	Kate Wilson 0191 269 1221
SITE NAME:	Packhorse bridge, Headlam		
DESIGNATION:	Scheduled Monument, LB grade II, CA	LIST ENTRY NUMBER:	1002359
CONDITION:	Generally satisfactory but with significant localised problems	TREND:	Declining
PRINCIPAL VULNERABILITY:	Deterioration - in need of management	NEW ENTRY?:	No
OWNER TYPE:	Local authority	CONTACT:	Kate Wilson 0191 269 1221
SITE NAME:	Roman period native settlement and a bloomery 1	60 metres north w	est of Bleabeck Force, Holwick
DESIGNATION:	Scheduled Monument	LIST ENTRY NUMBER:	1017120
CONDITION:	Generally unsatisfactory with major localised problems	TREND:	Declining
PRINCIPAL VULNERABILITY:	Plant growth	NEW ENTRY?:	No
OWNER TYPE:	Private	CONTACT:	Kate Wilson 0191 269 1221
SITE NAME:	Two Romano-British hut circles and three shielings Holwick	s on Holwick Scars,	250 metres south of Hungry Hall,
DESIGNATION:	Scheduled Monument	LIST ENTRY NUMBER:	1019455
CONDITION:	Generally satisfactory but with significant localised problems	TREND:	Declining
PRINCIPAL VULNERABILITY:	Plant growth	NEW ENTRY?:	No
OWNER TYPE:	Private	CONTACT:	Kate Wilson 0191 269 1221
SITE NAME:	Lanchester Roman fort (Longovicium), Lanchester		
DESIGNATION:	Scheduled Monument	LIST ENTRY NUMBER:	1002361
CONDITION:	Generally satisfactory but with significant localised problems	TREND:	Unknown
PRINCIPAL VULNERABILITY:	Arable ploughing	NEW ENTRY?:	No
OWNER TYPE:	Mixed, multiple owners	CONTACT:	Kate Wilson 0191 269 1221
SITE NAME:	Area of carved bedrock, 120 metres south of The	Rigg, Lartington	
DESIGNATION:	Scheduled Monument	LIST ENTRY NUMBER:	1018253
CONDITION:	Generally unsatisfactory with major localised problems	TREND:	Declining
PRINCIPAL VULNERABILITY:	Natural erosion - extensive	NEW ENTRY?:	No
OWNER TYPE:	Private	CONTACT:	Kate Wilson 0191 269 1221
SITE NAME:	Carved bedrock with cups and grooves, 170 metre	es south east of The	e Rigg, Lartington
DESIGNATION:	Scheduled Monument	LIST ENTRY NUMBER:	1018251
CONDITION:	Generally unsatisfactory with major localised problems	TREND:	Declining
PRINCIPAL VULNERABILITY:	Natural erosion - extensive	NEW ENTRY?:	No
OWNER TYPE:	Private	CONTACT:	Kate Wilson 0191 269 1221

PRIORITY CATEGORIES

Immediate risk of further rapid deterioration or loss of fabric; no А

- Immediate risk of further rapid deterioration or loss of fabric; solution agreed but not yet В
- implemented. C Slow decay; no solution agreed.

 D Slow decay; solution agreed but F not yet implemented.
 E Under repair or in fair to good repair, but no user identified; or under threat of vacancy with no obvious new user (applicable only to buildings capable of beneficial use) use).

Repair scheme in progress and (where applicable) end use or user identified; or functionally redundant buildings with new use agreed but not yet implemented.

NOTE Last year's priority category is shown in brackets (otherwise, New Entry is noted).

- CA Conservation Area LB Listed Building LPA Local Planning Authon NP National Park RPG Registered Park and 0 SM Scheduled Monumen UA Unitary Authority WHS World Heritage Site
- Conservation Area Listed Building Local Planning Authority National Park Registered Park and Garden Scheduled Monument

SITE NAME:	Cup, ring and groove-marked rock 170 metres south west of West Loups's, Cotherstone Moor, Lartin			oups's, Cotherstone Moor, Lartington
DESIGNATION:	Scheduled Monur	nent	LIST ENTRY NUMBER:	1016595
CONDITION:	Generally satisfactory but with significant localised problems		TREND:	Stable
PRINCIPAL VULNERABILITY:	Natural erosion -	moderate	NEW ENTRY?:	No
OWNER TYPE:	Private		CONTACT:	Kate Wilson 0191 269 1221
SITE NAME:	Four areas of car	ving on a rock outcrop 200 metre	s south west of Th	ne Rigg, Lartington
DESIGNATION:	Scheduled Monur	ment	LIST ENTRY NUMBER:	1018250
CONDITION:	Generally unsatis problems	factory with major localised	TREND:	Declining
PRINCIPAL VULNERABILITY:	Natural erosion -	extensive	NEW ENTRY?:	No
OWNER TYPE:	Private		CONTACT:	Kate Wilson 0191 269 1221
SITE NAME:	Pike Law lead hu	shes and mines, Newbiggin / Forest	t and Frith	
DESIGNATION:	Scheduled Monur	ment	LIST ENTRY NUMBER:	1015835
CONDITION:	Generally satisfac problems	tory but with significant localised	TREND:	Declining
PRINCIPAL VULNERABILITY:	Animal burrowing	g - extensive	NEW ENTRY?:	No
OWNER TYPE:	Private		CONTACT:	Kate Wilson 0191 269 1221
	SITE NAME:	Croxdale Hall, Croxdale and Hett	A late-C18 walled garden accompanying a country ho set in parkland of early to mid-C18 origin. The walled garden and lakes are by the designer Lewis Kennedy. Croxdale Hall has been the seat of the Salvin family sir the C15. Maintenance of the gardens has fallen back in recent years and the water bodies are in poor and deteriorating condition. The notable 'cranked' walls fla the orangery are in an advanced state of decay. Histor England has carried out recent research into the significance of the walled garden.	
	designation:	Registered Park and Garden grade II*, 17 LBs, 2 SMs, part in CA		
	CONDITION:	Generally unsatisfactory with major localised problems		
	VULNERABILITY:	Medium		
) Historic England	TREND:	Declining		
-	NEW ENTRY?:	No		
	OWNER TYPE:	Private		
	LIST ENTRY NUMBER:	1001271	Contact: Chris Mayes 0191 269 1226	
SITE NAME:	Annfield Plain, St	anley		
DESIGNATION:	Conservation Are		NEW ENTRY?:	No
CONDITION:	Very bad		TREND:	No significant change
VULNERABILITY:	High		CONTACT:	David Sparkes (LPA) 03000 267125
SITE NAME:	Bishop Auckland			
DESIGNATION:	Conservation Are SMs	ea, 72 LBs, part in RPG grade II*, 2	NEW ENTRY?:	No
CONDITION:	Very bad		TREND:	Improving significantly
VULNERABILITY:	Medium		CONTACT:	David Sparkes (LPA) 03000 267125
SITE NAME:	Bowburn, Casso	p-cum-Quarrington		
DESIGNATION:	Conservation Are	ea	NEW ENTRY ?:	No
	Very bad		TREND:	Deteriorating
CONDITION:	very bad			Deteriorating

PRIORITY CATEGORIES

Immediate risk of further rapid deterioration or loss of fabric; no А

Immediate risk of further rapid deterioration or loss of fabric; solution agreed but not yet В implemented.

C Slow decay; no solution agreed.

 D Slow decay; solution agreed but F not yet implemented.
 E Under repair or in fair to good repair, but no user identified; or under threat of vacancy with no obvious new user (applicable only to buildings capable of beneficial use) use).

Repair scheme in progress and (where applicable) end use or user identified; or functionally redundant buildings with new use agreed but not yet implemented.

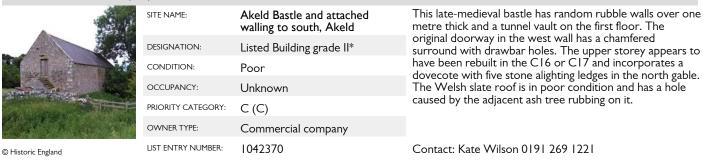
NOTE Last year's priority category is shown in brackets (otherwise, New Entry is noted).

- CA Conservation Area LB Listed Building LPA Local Planning Authon NP National Park RPG Registered Park and 0 SM Scheduled Monumen UA Unitary Authority WHS World Heritage Site
 - Conservation Area Listed Building Local Planning Authority National Park Registered Park and Garden Scheduled Monument

HERITAGE AT RISK 2020 / NORTH EAST AND YORKSHIRE / COUNTY DURHAM (UA) / NORTHUMBERLAND (UA)

SITE NAME:	Cockfield		
DESIGNATION:	Conservation Area, 10 LBs, part in SM	NEW ENTRY?:	No
CONDITION:	Poor	TREND:	No significant change
VULNERABILITY:	High	CONTACT:	David Sparkes (LPA) 03000 267125
SITE NAME:	Kirk Merrington, Spennymoor		
DESIGNATION:	Conservation Area, 12 LBs	NEW ENTRY?:	No
CONDITION:	Poor	TREND:	No significant change
VULNERABILITY:	High	CONTACT:	David Sparkes (LPA) 03000 267125
SITE NAME:	Seaham		
DESIGNATION:	Conservation Area, 9 LBs	NEW ENTRY?:	No
CONDITION:	Very bad	TREND:	Improving
VULNERABILITY:	Medium	CONTACT:	David Sparkes (LPA) 03000 267125
SITE NAME:	Shildon		
DESIGNATION:	Conservation Area, 9 LBs	NEW ENTRY?:	No
CONDITION:	Poor	TREND:	Deteriorating
VULNERABILITY:	Medium	CONTACT:	David Sparkes (LPA) 03000 267125
SITE NAME:	Trimdon Village, Trimdon		
DESIGNATION:	Conservation Area, 3 LBs	NEW ENTRY?:	No
CONDITION:	Poor	TREND:	Deteriorating
VULNERABILITY:	Medium	CONTACT:	David Sparkes (LPA) 03000 267125
SITE NAME:	Windlestone Park, Windlestone		
DESIGNATION:			
DESIGNATION:	Conservation Area, 17 LBs, part in RPG grade II	NEW ENTRY?:	No
CONDITION:	Conservation Area, 17 LBs, part in RPG grade II Very bad	NEW ENTRY?: TREND:	No Deteriorating significantly

NORTHUMBERLAND (UA)





、拔	SITE NAME:	Holmslinn lead mine, 200 metres south east of Holmes, Sinderhope, Allendale	A series of standing and buried remains of one of four mine shafts in the East Allen valley. The shaft, 70 metres deep, was dug in 1855. The tower base enclosing the shaft, the
	DESIGNATION:	Scheduled Monument and Listed Building grade II	engine bed and wheel pit (grade II listed) is being damaged by tree roots. Parts of the wheel pit collapsed in 2011. A broad repair solution has been agreed, and a Management
and the second	CONDITION:	Very bad	Plan prepared, with support from Natural England. Funding has yet to be identified for the necessary works.
and the second	OCCUPANCY:	N/A	has yet to be identified for the necessary works.
And Colored States	PRIORITY CATEGORY:	C (C)	
	OWNER TYPE:	Private	
	LIST ENTRY NUMBER:	1015848 and 1154939	Contact: Kate Wilson 0191 269 1221

© Historic England

PRIORITY CATEGORIES

- Immediate risk of further rapid deterioration or loss of fabric; no А
- solution agreed. Immediate risk of further rapid deterioration or loss of fabric; в solution agreed but not yet implemented.
- C Slow decay; no solution agreed.
- Slow decay; solution agreed but F not yet implemented. D Under repair or in fair to good repair, but no user identified; or under threat of vacancy with no Е
 - obvious new user (applicable only to buildings capable of beneficial use).

Repair scheme in progress and (where applicable) end use or user identified; or functionally redundant buildings with new use agreed but not yet implemented.

NOTE Last year's priority category is shown in brackets (otherwise, New Entry is noted).

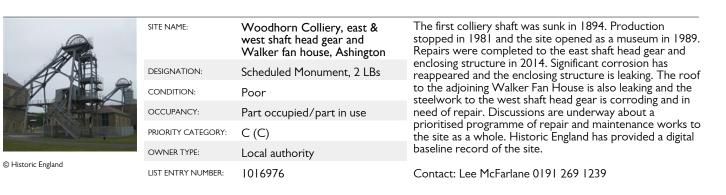
- CA LB
- LPA
- Conservation Area Listed Building Local Planning Authority National Park
- NP RPG
- Registered Park and Garden Scheduled Monument SM
- UA WHS
 - Unitary Authority World Heritage Site

M. S. A.	SITE NAME:	Bondgate Tower, Bondgate Within, Alnwick	The east gate of the former town wall, built circa 1450 by the second Earl of Northumberland. Consists of a recessed
	DESIGNATION:	Scheduled Monument and Listed Building grade I, CA	central portal between two projecting semi-octagonal towers. The main defects relate to damage from high-sided vehicles passing through the central portal. Further impact of a similar nature could cause a serious collapse.
	CONDITION:	Very bad	of a similar nature could cause a serious collapse.
T	OCCUPANCY: Vaca	Vacant/not in use	
	PRIORITY CATEGORY:	A (A)	
	OWNER TYPE:	Private	
	LIST ENTRY NUMBER:	1006597 and 1041513	Contact: Kate Wilson 0191 269 1221

	SITE NAME:	General Lambert's House, 31 and 33, Narrowgate, Alnwick	Early-C19 re-fronting of two 18th century townhouses. Much of the original interior detailing is still present The
	DESIGNATION:	Listed Building grade II*, CA	owner has consent to convert the building to a new use. Repair works are underway with a grant from Historic
	CONDITION:	Poor	England.
माताः	OCCUPANCY:	Vacant/not in use	
	PRIORITY CATEGORY:	F (B)	
	OWNER TYPE:	Private	
nd	LIST ENTRY NUMBER:	1041425	Contact: Martin Lowe 0191 269 1233

© Historic England

© Historic England



	SITE NAME:	Hydraulic silo, 70 metres east of Cragend Farmhouse, Cartington	Experimental hydraulic silo, circa 1895, by Lord Armstrong. Linear plan comprising a rectangular silage bay on each side
	DESIGNATION:	Listed Building grade II*	of a taller cross-gabled centre. The interior contains a hydraulic engine and turbine. Repairs have been completed
TRANK	CONDITION:	Poor	to the roof of the central section. A further phase of works commenced in 2019 with funding from the Historic House
	OCCUPANCY:	N/A	Foundation.
Statistics of	PRIORITY CATEGORY:	D (D)	
	OWNER TYPE:	Private	
	LIST ENTRY NUMBER:	1153196	Contact: Kate Wilson 0191 269 1221

© Historic England



SITE NAME:	Little Swinburne Tower, Little Swinburne, Chollerton	Remote C15 tower house in a poor state of repair. Part of Little Swinburne shrunken medieval village. Surrounded by
DESIGNATION: CONDITION:	Scheduled Monument and Listed Building grade II	fallen masonry and in need of urgent attention to prevent further falls. A repair scheme has been identified but has yet to be implemented.
	Very bad	, , , , , , , , , , , , , , , , , , ,
OCCUPANCY:	Vacant/not in use	
PRIORITY CATEGORY:	B (B)	
OWNER TYPE:	Private	
LIST ENTRY NUMBER:	1011412 and 1044908	Contact: Kate Wilson 0191 269 1221

© Historic England

PRIORITY CATEGORIES А

- Immediate risk of further rapid deterioration or loss of fabric; no
- solution agreed. Immediate risk of further rapid deterioration or loss of fabric; В solution agreed but not yet implemented.
- C Slow decay; no solution agreed.
- Slow decay; solution agreed but $\ \ F$ not yet implemented. Under repair or in fair to good repair, but no user identified; or under threat of vacancy with no

D

Е

obvious new user (applicable only to buildings capable of beneficial use)

Repair scheme in progress and (where applicable) end use or user identified; or functionally redundant buildings with new use agreed but not yet implemented.

NOTE Last year's priority category is shown in brackets (otherwise, New Entry is noted).

ABBREVIATIONS

ŬA

- CA LB
- I PA
- Conservation Area Listed Building Local Planning Authority National Park NP
- RPG Registered Park and Garden Scheduled Monument
- SM
- Unitary Authority World Heritage Site WHS

	SITE NAME:	Walker's Pottery, Corbridge	The site includes the standing and buried remains of a post-
	DESIGNATION:	Scheduled Monument and Listed Buildings - 2 grade II*, 2 LBs	medieval pottery. The two bottle kilns were repaired through Historic England grant-aid in 2016. The remainder of the site has suffered from a lack of long term
	CONDITION:	Poor	maintenance and several of the buildings are in a poor condition. Following a recent change in ownership, there
	OCCUPANCY:	N/A	has been positive initiatives to improve the management of
	PRIORITY CATEGORY:	A (A)	the site.
	OWNER TYPE:	Mixed, multiple owners	
ric England	LIST ENTRY NUMBER:	1006441 and 1370576; 1155212	Contact: Sara Rushton 0191 269 1222

© Historic

© Historic England



SITE NAME:	Twizel Bridge, Cornhill-on- Tweed / Duddo	Remains of a medieval single-span bridge of early-CI6 date, spanning the River Till near Twizel Castle. The bridge
DESIGNATION:	Scheduled Monument, LB grade II*, RPG grade II*	retains its medieval appearance and character and has been the subject of some repairs, probably in the C18, but no major strengthening works. It was by-passed by a modern
CONDITION:	Poor	road bridge to the south in the 1980s. The eastern abutment is leaning to south and has structural issues. In
OCCUPANCY:	N/A	2017-18 conservation re-pointing was done to the arch,
PRIORITY CATEGORY:	A (A)	parapets and abutments. Works to repair the leaning eastern abutments has not yet progressed.
OWNER TYPE:	Local authority	
LIST ENTRY NUMBER:	1020743	Contact: Lee McFarlane 0191 269 1239



© Historic England

© Histor

		1020710	
	SITE NAME:	Twizel medieval tower house and folly, Twizel, Duddo	The present building incorporates the remains of a medieval tower house which continued to be developed
	DESIGNATION:	Scheduled Monument and Listed Building grade II*, part in RPG grade II*	and added to into the C19. Much of the C19 structure was demolished and the building, which was once five storeys high, now stands to three storeys. The site has been subject to longstanding lack of regular maintenance. It
	CONDITION:	Very bad	shows signs of structural instability, including substantial vertical cracks around many of the arches and window
	OCCUPANCY:	N/A	openings. A measured survey has been completed.
	PRIORITY CATEGORY:	C (C)	
	OWNER TYPE:	Private	
	LIST ENTRY NUMBER:	1018445 and 1042168	Contact: Sara Rushton 0191 269 1222

	SITE NAME:	Ford Colliery, Ford	Monument including above and below ground remains of
	DESIGNATION:	Scheduled Monument and Listed Building grade II	Ford Colliery. The colliery worked from at least the middle of the C17 through to 1919. The site includes the engine house chimney which was repaired in 2008-9. A condition
	CONDITION:	Poor	survey has been prepared for the engine house and pit head. A programme of archaeological recording and
	OCCUPANCY:	Vacant/not in use	borehole investigations has informed the preparation of a
	PRIORITY CATEGORY:	D (D)	full repair scheme, funded by Historic England. The repair scheme now needs to be implemented to enable public
	OWNER TYPE:	Charity (non-heritage)	access to these structures.
oric England	LIST ENTRY NUMBER:	1020746 and 1154125	Contact: Kate Wilson 0191 269 1221



The site consists of the scheduled remains of four defended SITE NAME: Pair of bastles, north-west of farmhouses dating from between 1575 and 1650. Those to the Green at Chesterwood, the south and west of the Green have recently been Haydon Bridge, Haydon repaired and converted to residential use. The pair to the Scheduled Monument and Listed far north-west of the Green are not actively used and are DESIGNATION: Buildings - 3 grade II deteriorating. There are areas of loose, unstable and openjointed stone walling. CONDITION: Poor OCCUPANCY: N/A PRIORITY CATEGORY: C (C) OWNER TYPE: Private 1006432 and 1042501; Contact: Kate Wilson 0191 269 1221 LIST ENTRY NUMBER: 1154494; 1154518

PRIORITY CATEGORIES

© Historic England

- Immediate risk of further rapid deterioration or loss of fabric; no А
- solution agreed. Immediate risk of further rapid deterioration or loss of fabric; В solution agreed but not yet implemented.
- C Slow decay; no solution agreed.
- Slow decay; solution agreed but $\ \ F$ not yet implemented.

D

Е

Under repair or in fair to good repair, but no user identified; or under threat of vacancy with no obvious new user (applicable only to buildings capable of beneficial use).

Repair scheme in progress and (where applicable) end use or user identified; or functionally redundant buildings with new use agreed but not yet implemented.

NOTE Last year's priority category is shown in brackets (otherwise, New Entry is noted).

- CA LB
- LPA
- Conservation Area Listed Building Local Planning Authority National Park
- NP RPG Registered Park and Garden Scheduled Monument
- SM
- UA WHS Unitary Authority World Heritage Site

DESIGNATION:

CONDITION:

OCCUPANCY:

OWNER TYPE:

PRIORITY CATEGORY:

LIST ENTRY NUMBER:

Scheduled Monument

Poor

N/A

C (C)

Private

1011107



Stublick Colliery beam engine house, Haydon	The beam engine house is part of the Stublick Colliery site the finest group of early-C19 colliery buildings in the
Listed Building grade II*, SM	region. Although other grade II* buildings on the site are in fair condition, the engine house is in urgent need of repair.
Poor	The ground around the colliery buildings was scheduled in November 2003.
N/A	
C (C)	
Private	
1370425	Contact: Kate Wilson 0191 269 1221
	house, Haydon ' Listed Building grade II*, SM Poor N/A C (C) Private

© Historic England

	SITE NAME:	Crawley Tower (with cottage inside), Crawley, Hedgeley	Remains of an early-CI4 tower house, with a CI8 cottage built inside when the ruins were altered to form an eye-
	DESIGNATION:	Listed Building grade II*	catcher on the Shawdon Estate. Constructed of massive squared stone; the cottage with a slate roof. The interior is
	CONDITION:	Poor	squared stone; the cottage with a slate roof. The interior is now gutted and contains structural propping. The tower is vacant with no identified use, although the adjacent buildings form part of a working farm. A budget for project
	OCCUPANCY:	Vacant/not in use	
	PRIORITY CATEGORY:	C (C)	development work has been identified.
	OWNER TYPE:	Private	
d	LIST ENTRY NUMBER:	1057698	Contact: Kate Wilson 0191 269 1221

© Historic England

© Historic England

© Historic England



and the second se	SITE NAME:	Bastle, 100 metres south west of Ray Cottages, Kirkwhelpington	Ruined medieval defended farmhouse, situated in the grounds of Ray Castle, with 1.4 metres thick stone walls standing to a maximum height of 2.2 metres. Recent
	LIST ENTRY NUMBER:	1042214	Contact: Maria Carballeira 0191 269 1230
	OWNER TYPE:	Local authority	
	PRIORITY CATEGORY:	D (D)	England is continuing to offer technical advice and potential grant support as part of a cross-border partnership.
	OCCUPANCY:	N/A	comprehensive repair scheme to be carried out. Historic
A	CONDITION:	Poor	to safeguard the structure in the long-term. A National Lottery Heritage Fund grant has been awarded to enable a
	DESIGNATION:	Listed Building grade I	oldest suspension bridge in road use. Some repairs have been undertaken but further substantial works are required
	SITE NAME:	Union Suspension Bridge (that part in England), Horncliffe	Spanning the border of Scotland and England across the River Tweed, the bridge was built in 1820. It is Britain's

standing to a maximum height of 2.2 metres. Recent clearance of mature vegetation has reduced the risk of disturbance, although some areas of loose, displaced or unstable stones remain. Discussions are underway to help establish a planned maintenance and repair regime for the site.

Contact: Tom Gledhill 0191 269 1203

SITE NAME:	Capheaton tilery, Mirlaw House, Kirkwhelpington	Tilery built for the Kirkharle Estate c1800. Masonry and the brick vaults are in a poor condition due to invasive
DESIGNATION:	Scheduled Monument	vegetation and loss of fabric. Vegetation control would help secure its long-term future.
CONDITION:	Poor	
OCCUPANCY:	N/A	
PRIORITY CATEGORY:	C (C)	
OWNER TYPE:	Private	
LIST ENTRY NUMBER:	1006418	Contact: Kate Wilson 0191 269 1221

© Historic England

PRIORITY CATEGORIES

- Immediate risk of further rapid deterioration or loss of fabric; no А
- solution agreed. Immediate risk of further rapid deterioration or loss of fabric; в solution agreed but not yet implemented.
- C Slow decay; no solution agreed.
- Slow decay; solution agreed but F not yet implemented.

D

Е

use).

Under repair or in fair to good repair, but no user identified; or under threat of vacancy with no obvious new user (applicable only to buildings capable of beneficial

Repair scheme in progress and (where applicable) end use or user identified; or functionally redundant buildings with new use agreed but not yet implemented.

NOTE Last year's priority category is shown in brackets (otherwise, New Entry is noted).

- CA LB
- LPA
- Conservation Area Listed Building Local Planning Authority National Park
- NP RPG Registered Park and Garden Scheduled Monument
- SM
- UA WHS Unitary Authority World Heritage Site

SITE NAME:

DESIGNATION:

CONDITION:

OCCUPANCY:

PRIORITY CATEGORY:

		(-)	
	SITE NAME:	Barmoor Castle, Barmoor, Lowick	Country house of 1801 that incorporates earlier masonry. The building received grant-aid towards repairs in 1986 but
	DESIGNATION:	Listed Building grade II*	further deterioration has occurred. A grant was offered by Historic England in 2011 towards a package of project
	CONDITION:	Very bad	development works. That work, which included the preparation of a conservation plan and condition survey, i helping to inform discussions about the site's future.
	OCCUPANCY:	Vacant/not in use	
	PRIORITY CATEGORY:	B (B)	
	OWNER TYPE:	Private	
ic England	LIST ENTRY NUMBER:	1156023	Contact: Martin Lowe 0191 269 1233

Mitford Castle, Mitford

Buildings - 5 grade l

Poor

N/A

D (D)

Scheduled Monument and Listed



SITE NAME:	Pithead baths at Lynemouth Colliery, Lynemouth	Pithead baths of 1938 by FG Frizzell in Modern Movement style. Vacant for over twenty years and previously subject
DESIGNATION:	Listed Building grade II*	to vandalism. Site around the building now used reducing the likelihood of vandalism but no plans for the re-use of
CONDITION:	Very bad	the building at present.
OCCUPANCY:	Vacant/not in use	
PRIORITY CATEGORY:	A (A)	
OWNER TYPE:	Commercial company	
LIST ENTRY NUMBER:	1156081	Contact: Martin Lowe 0191 269 1233
	DESIGNATION: CONDITION: OCCUPANCY: PRIORITY CATEGORY: OWNER TYPE:	Colliery, LynemouthDESIGNATION:Listed Building grade II*CONDITION:Very badOCCUPANCY:Vacant/not in usePRIORITY CATEGORY:A (A)OWNER TYPE:Commercial company

© Northumberland Council

© Historic



© Historic England



OWNER TYPE:	Commercial company	
LIST ENTRY NUMBER:	1017318 and 1370755; 1042645; 1370756; 1042647; 1042646	Contact: Kate Wilson 0191 269 1221
		Former parish church with surviving pro Conquest
SITE NAME:	Church of St Mary, Woodhorn, Newbiggin by the Sea	Former parish church with surviving pre-Conquest elements. Significant rebuilding work took place throughout
DESIGNATION:	Listed Building grade I	the C12 and C13 before a major rebuild was carried out in 1843-44 by B & Green architects. The church closed as a
CONDITION:	Poor	place of worship in 1972 and was subsequently used as a museum and workspace for artists. Structural movement
OCCUPANCY:	Vacant/not in use	has been identified in some parts of the building and other
PRIORITY CATEGORY:	C (C)	repairs are required.
OWNER TYPE:	Local authority	
LIST ENTRY NUMBER:	1304471	Contact: Kate Wilson 0191 269 1221

now complete.

© Historic England



	SITE NAME:	North west pillbox, Fort House, A193 (east side off), Hartley, Seaton Sluice, Seaton Valley	Pillbox or defensible latrine, circa 1917. Rare survival as part of a World War I fort. Suffering from structural problems and lack of maintenance. A repair scheme has
	DESIGNATION:	Listed Building grade II*	been drawn up with funding from Historic England which has informed an updated structural report in April 2019.
	CONDITION:	Poor	Proposals for the repair and reuse of the pillbox are well advanced.
	OCCUPANCY:	N/A	
	PRIORITY CATEGORY:	D (C)	
	OWNER TYPE:	Private	
	LIST ENTRY NUMBER:	1041329	Contact: Rosa Teira Paz 01912691240

PRIORITY CATEGORIES

© Historic England

- Immediate risk of further rapid deterioration or loss of fabric; no А
- solution agreed. Immediate risk of further rapid deterioration or loss of fabric; В solution agreed but not yet implemented.
- C Slow decay; no solution agreed.
- Slow decay; solution agreed but F not yet implemented.

D

Е

Under repair or in fair to good repair, but no user identified; or under threat of vacancy with no obvious new user (applicable only to buildings capable of beneficial use).

Repair scheme in progress and (where applicable) end use or user identified; or functionally redundant buildings with new use agreed but not yet implemented.

NOTE Last year's priority category is shown in brackets (otherwise, New Entry is noted).

ABBREVIATIONS

Late-CII motte and bailey castle converted to a shell keep

in the CI2. The five-sided keep of the CI3 includes a CI2

curtain wall, curtain wall structures and mid-C12 chapel. It

is now a roofless ruin but capable of consolidation. Grantaided photographic recording for the castle is now complete. Historic England offered grants towards three

phases of the repair programme, the first two of which are

- CA LB
- LPA
- Conservation Area Listed Building Local Planning Authority National Park
- NP RPG
- Registered Park and Garden Scheduled Monument SM
- UA Unitary Authority WHS World Heritage Site

© Northum

©Н

		()	
-	SITE NAME:	Water tank, Fort House, A193 (east side), Hartley, Seaton Sluice, Seaton Valley	Water tank incorporating former ablutions building, built circa 1917 and a rare survival of part of a World War I fort. Suffering from structural problems and lack of
FET	DESIGNATION:	Listed Building grade II*	maintenance. A repair scheme has been drawn up with funding from Historic England which has informed an
	CONDITION:	Poor	updated structural report in April 2019. Proposals for the repair and reuse of the water tank are well advanced.
London Harris	OCCUPANCY:	Part occupied/part in use	repair and reuse of the water tank are wen advanced.
Sector Sector	PRIORITY CATEGORY:	D (C)	
	OWNER TYPE:	Private	
imberland Council	LIST ENTRY NUMBER:	1303566	Contact: Rosa Teira Paz 01912691240

	SITE NAME:	Mausoleum, east of Seaton Delaval Hall, Seaton Delaval, Seaton Valley	Mausoleum of 1766; the focal point of a walk to the east of the Hall, overlooking parkland to the south. The Hall was built 1718-29 by Vanbrugh, with early-C18 landscaping
	DESIGNATION:	Listed Building grade II*, RPG grade II*, CA	incorporating earlier and later features. The mausoleum is roofless and subject to graffiti and vandalism. Urgent works were funded by Historic England in 1994, but further works
n char A Plan	CONDITION:	Poor	are required to the building and its setting.
	OCCUPANCY:	N/A	
and the second s	PRIORITY CATEGORY:	C (C)	
storic England	OWNER TYPE:	Charity (heritage)	
	LIST ENTRY NUMBER:	54937	Contact: Chris Mayes 0191 269 1226

Jan Jan	SITE NAME:	Simonburn Castle, Castle Lane, Simonburn	C13 tower house with C18 Gothick style additions to create a folly. The basement vault has suffered some
	DESIGNATION:	Scheduled Monument and Listed Building grade II	collapse and there is damaging vegetation growth. The building is in need of urgent repair. A Management Agreement was established with the owner to clear some
	CONDITION:	Very bad	of the vegetation.
	OCCUPANCY:	Vacant/not in use	
To a set of the	PRIORITY CATEGORY:	A (A)	
	OWNER TYPE:	Private	
© Historic England	LIST ENTRY NUMBER:	1012414 and 1302543	Contact: Kate Wilson 0191 269 1221

SITE NAME:	Cocklaw Tower, East Cocklaw, Wall	C14 tower containing wall paintings of probable C16 date. The tower is roofless, with self-seeded shrubs in the wall
DESIGNATION:	Scheduled Monument and Listed Building grade I, WHS	tops and over the first floor barrel-vaulting. Areas of the wall tops are vulnerable and there has been a partial collapse of the vaulting. The wall paintings show recent loss
CONDITION:	Poor	and are highly vulnerable, but have been subject to detailed archaeological recording. On-going discussions with owner
OCCUPANCY:	Vacant/not in use	on options to secure the paintings from further loss.
PRIORITY CATEGORY:	D (D)	
OWNER TYPE:	Private	
LIST ENTRY NUMBER:	1006602 and 1156641	Contact: Mike Collins 0191 269 1212
	DESIGNATION: CONDITION: OCCUPANCY: PRIORITY CATEGORY: OWNER TYPE:	WallDESIGNATION:Scheduled Monument and Listed Building grade I, WHSCONDITION:PoorOCCUPANCY:Vacant/not in usePRIORITY CATEGORY:D (D)OWNER TYPE:Private

A MARINE A	SITE NAME:	Entrance gates to Hartford Hall, Hartford Bridge, West Bedlington	Gates made by the Coalbrookdale Company and exhibited at the Vienna Exhibition of 1873. Historic England offered grant-aid towards the repair of the gates, but that project
	DESIGNATION:	Listed Building grade II*	later stalled when the then owners of the estate went into administration. The gates are now in safe temporary
	CONDITION:	Very bad	storage. Historic England funding in 2014 completed an updated condition assessment with cataloguing of all
	OCCUPANCY:	N/A	smaller elements in 2017. The second phase of
	PRIORITY CATEGORY:	C (C)	conservation work is complete and all components of the gates are now catalogued and packaged to the highest
	OWNER TYPE:	Unknown	curatorial standards awaiting conservation repairs.
© Historic England Archive	LIST ENTRY NUMBER:	1041381	Contact: Chris Mayes 0191 269 1226

PRIORITY CATEGORIES

© Historic England

- Immediate risk of further rapid deterioration or loss of fabric; no А
- Immediate risk of further rapid deterioration or loss of fabric; solution agreed but not yet В implemented.
- C Slow decay; no solution agreed.
- D Slow decay; solution agreed but F not yet implemented.
 E Under repair or in fair to good repair, but no user lidentified; or under threat of vacancy with no obvious new user (applicable only to buildings capable of beneficial use) use).

Repair scheme in progress and (where applicable) end use or user identified; or functionally redundant buildings with new use agreed but not yet implemented.

NOTE Last year's priority category is shown in brackets (otherwise, New Entry is noted).

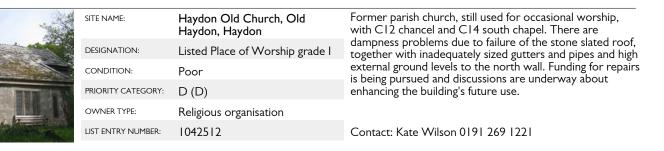
- CA Conservation Area LB Listed Building LPA Local Planning Authon NP National Park RPG Registered Park and 0 SM Scheduled Monumen UA Unitary Authority WHS World Heritage Site Conservation Area Listed Building Local Planning Authority National Park Registered Park and Garden Scheduled Monument

	SITE NAME:	Sharpe's Folly, Rothbury, Tosson, Whitton and Tosson	Folly, probably 1720s, by Archdeacon Sharpe, Rector of Rothbury. Ashlar round tower c30 feet high. Probably the
	DESIGNATION:	Listed Building grade II*, CA	earliest folly in the county, said to have been built partly to alleviate local unemployment and partly to satisfy the
	CONDITION:	Fair	Archdeacon's taste for astronomy.
THE A	OCCUPANCY:	Vacant/not in use	
	PRIORITY CATEGORY:	C (D)	
1110010-1	OWNER TYPE:	Commercial company	
	LIST ENTRY NUMBER:	1155472	Contact: Tom Gledhill 0191 269 1203

© Historic England

AN .	SITE NAME:	Church of St Cuthbert, Church Street, Haydon	The church was erected in 1796 by the Greenwich Hospital Trustees, to whom the Derwentwater estates
	DESIGNATION:	DESIGNATION:Listed Place of Worship grade II*, CAthan the nave, which is topped by a pagoda-like roof. A north transept was added in 1869 to accommodate children from the Shaftoe Trust School. The chancel was enlarged, and other alterations made, in 1898. There is	passed in the C18. It has an elegant west tower, narrower than the nave, which is topped by a pagoda-like roof. A north transept was added in 1869 to accommodate
	CONDITION:		
	PRIORITY CATEGORY:		structural movement in the transept and rainwater ingress.
A COLORED AND A	OWNER TYPE:	Religious organisation	
	LIST ENTRY NUMBER:	1154539	Contact: Kate Wilson 0191 269 1221
oric England			

© Historic Englan



© Historic England

	SITE NAME:	Church of Our Lady, Seaton Delaval, Seaton Valley	Originally the private chapel of the Delaval family, the church has a short and tall nave, lower chancel and we			
	DESIGNATION:	Listed Place of Worship grade I, RPG grade II*, CA	porch. It dates from the early-C12, but may incorporate earlier fabric. Structural movement, which is affecting two internal arches and the east wall, has been monitored since			
	CONDITION:	Poor	1998. Following a specialist report in 2011, some remedia work was completed in 2017 with funding from the			
	PRIORITY CATEGORY:	C (C)	National Lottery Heritage Fund Grants for Places of			
	OWNER TYPE:	Religious organisation	Worship scheme. Further monitoring is underway to determine the underlying cause of the movement and final			
	LIST ENTRY NUMBER:	1041317	repair solutions.			
			Contact: Kate Wilson 0191 269 1221			

© Historic England



-	SITE NAME:	Church of St Aidan, Tarset, Northumberland (UA)	Built in 1818 by HH Seward for the Commissioners of Greenwich Hospital, the church has an embattled west
	DESIGNATION:	Listed Place of Worship grade II	tower, continuous nave and chancel, and north vestry. A porch at the base of the tower provides access to a simple,
	CONDITION:	NDITION: Poor well-proportic	well-proportioned interior. High level stonework is deteriorating due to water ingress. Rainwater gutters and
eines	PRIORITY CATEGORY:	C (C)	pipes are in poor condition and some roof details and
	OWNER TYPE:	Religious organisation	junctions are in need of repair.
	LIST ENTRY NUMBER:	1302858	Contact: Kate Wilson 0191 269 1221

© Historic England

PRIORITY CATEGORIES

- Immediate risk of further rapid deterioration or loss of fabric; no А
- solution agreed. Immediate risk of further rapid deterioration or loss of fabric; В solution agreed but not yet implemented.
- C Slow decay; no solution agreed.
- Slow decay; solution agreed but F not yet implemented.

D

Е

Under repair or in fair to good repair, but no user identified; or under threat of vacancy with no obvious new user (applicable only to buildings capable of beneficial use).

Repair scheme in progress and (where applicable) end use or user identified; or functionally redundant buildings with new use agreed but not yet implemented.

NOTE Last year's priority category is shown in brackets (otherwise, New Entry is noted).

- CA
- LB LPA
- Conservation Area Listed Building Local Planning Authority National Park NP RPG
- Registered Park and Garden Scheduled Monument SM
- UA Unitary Authority WHS World Heritage Site

SITE NAME:	Defended settlement, 1.05 kilometres north west o	of North Farm, Add	Jerstone with Lucker
DESIGNATION:	Scheduled Monument	LIST ENTRY NUMBER:	1006478
CONDITION:	Generally satisfactory but with significant localised problems	TREND:	Declining
PRINCIPAL VULNERABILITY:	Plant growth	NEW ENTRY?:	No
OWNER TYPE:	Private	CONTACT:	Kate Wilson 0191 269 1221
SITE NAME:	Iron Age defended settlement and cultivation terra	ces 600 metres noi	rth east of Brown's Law Cottage, Ak
DESIGNATION:	Scheduled Monument	LIST ENTRY NUMBER:	1019139
CONDITION:	Generally unsatisfactory with major localised problems	TREND:	Unknown
PRINCIPAL VULNERABILITY:	Plant growth	NEW ENTRY?:	No
OWNER TYPE:	Private	CONTACT:	Kate Wilson 0191 269 1221
SITE NAME:	Haggerston dovecote, Ancroft		
DESIGNATION:	Scheduled Monument, LB grade II	LIST ENTRY NUMBER:	1006570
CONDITION:	Generally unsatisfactory with major localised problems	TREND:	Declining
PRINCIPAL VULNERABILITY:	Deterioration - in need of management	NEW ENTRY?:	No
OWNER TYPE:	Private	CONTACT:	Kate Wilson 0191 269 1221
SITE NAME:	Round barrow 520 metres WNW of Quarry Cotta	age, Bamburgh	
DESIGNATION:	Scheduled Monument	LIST ENTRY NUMBER:	1014503
CONDITION:	Generally unsatisfactory with major localised problems	TREND:	Unknown
PRINCIPAL VULNERABILITY:	Animal burrowing - moderate	NEW ENTRY?:	No
OWNER TYPE:	Private	CONTACT:	Kate Wilson 0191 269 1221
SITE NAME:	Defended settlement and Roman signal station 410	metres south of V	Vest Crindledikes, Bardon Mill
DESIGNATION:	Scheduled Monument, WHS	LIST ENTRY NUMBER:	1018536
CONDITION:	Generally satisfactory but with significant localised problems	TREND:	Improving
PRINCIPAL VULNERABILITY:	Bracken	NEW ENTRY?:	No
OWNER TYPE:	Private	CONTACT:	Mike Collins 0191 269 1212
SITE NAME:	Benthall round cairn, Beadnell		
DESIGNATION:	Scheduled Monument	LIST ENTRY NUMBER:	1008430
CONDITION:	Generally unsatisfactory with major localised problems	TREND:	Declining
PRINCIPAL VULNERABILITY:	Animal burrowing - moderate	NEW ENTRY?:	No
OWNER TYPE:	Private	CONTACT:	Kate Wilson 0191 269 1221
SITE NAME:	St Ebba's chapel and monastic site, Beadnell		
DESIGNATION:	Scheduled Monument	LIST ENTRY NUMBER:	1008563
CONDITION:	Generally unsatisfactory with major localised problems	TREND:	Declining
PRINCIPAL VULNERABILITY:	Coastal erosion	NEW ENTRY?:	No
OWNER TYPE:	Local authority	CONTACT:	Kate Wilson 0191 269 1221

PRIORITY CATEGORIES

Immediate risk of further rapid deterioration or loss of fabric; no А

- Immediate risk of further rapid deterioration or loss of fabric; solution agreed but not yet В
- implemented. C Slow decay; no solution agreed.

 D Slow decay; solution agreed but F not yet implemented.
 E Under repair or in fair to good repair, but no user identified; or under threat of vacancy with no obvious new user (applicable only to buildings capable of beneficial use) use).

Repair scheme in progress and (where applicable) end use or user identified; or functionally redundant buildings with new use agreed but not yet implemented.

NOTE Last year's priority category is shown in brackets (otherwise, New Entry is noted).

- CA Conservation Area LB Listed Building LPA Local Planning Authon NP National Park RPG Registered Park and 0 SM Scheduled Monumen UA Unitary Authority WHS World Heritage Site Conservation Area Listed Building Local Planning Authority National Park Registered Park and Garden Scheduled Monument

search itemsScheduled Monument, part in CAINTENDERATION(006513Conditions:GrobbersTickub.DecliningSchub Items and variabilisation y with major localisedTickub.NoMixed, multiple ownersCONTACT.Kate Wilson 0191 269 1221Mixed, multiple owners, RRExtrement, RR1003657Schub Items, RRIntervent Numers1003657Schub Items, RRCONTACT.NoSchub Items, RRCONTACT.NoSchub Items, RRCONTACT.NoSchub ItemsGenerally unstatisfactory with major localisedIntervent NumersNoSmith NumArable ploughingNoSin Rushton 0191 269 1222Smith NumArable ploughingNoNoSmith NumSchub Idel MonumentIST DITEN NUMERNoSmith NumSchub Idel MonumentNoNoSchub Idel MonumentNoNoNoSchub Idel MonumentNoNoNoSchub Idel MonumentNoNoNoSchub Idel MonumentNoNoNoSchub Idel MonumentNoNoNoSchub Idel MonumentNoNoNoSchub Idel MonumentSchub Idel MonumentIntervent NumersIntervent NumersSchub Idel MonumentSchub Idel MonumentIntervent NumersIntervent NumersSchub Idel MonumentSchub Idel MonumentIntervent NumersIntervent NumersSchub Idel MonumentSchub Idel MonumentIntervent NumersIntervent	SITE NAME:	Chester's Hill camps, Belford / Easington / Middl	eton	
problemsproblem	DESIGNATION:	Scheduled Monument, part in CA	LIST ENTRY NUMBER:	1006513
NUMERINGMixed, multiple ownersCONTAGE:Kate Wilson 0191 269 1221Arts MME:Haldon Hill settlement, Berwick-upon-Tweed1003657SCHORD VALUERABILITY:Schoduled Monument, RBUIST MATERIAL MARKESCHORD VALUERABILITY:Arable ploughingNEW XRT MP:Arable ploughingNEW XRT MP:NoSTRACEScheduled MonumentUIST MATERIAL MARKESCHORD VALUERABILITY:Arable ploughingNEW XRT MP:SCHEduled MonumentUIST MATERIAL MARKE1003655SCHEDULAREABILITY:Scheduled MonumentUIST MATERIAL MARKESCHEDULAREABILITY:Arable ploughingNEW XRT MP:SCHEDULAREABILITY:Arable ploughingNEW XRT MP:SCHEDULAREABILITY:Arable ploughingNEW XRT MP:SCHEDULAREABILITY:Arable ploughingNEW XRT MP:SCHEDULAREABILITY:Scheduled MonumentUIST MATERIAL MARKESCHEDULAREABILITY:Scheduled MonumentUIST MATERIAL MARKESCHEDULAREABILITY:Scheduled MonumentUIST MATERIAL MARKESCHEDULAREABILITY:Scheduled MonumentUIST MATERIALSCHEDULAREABILITY:Scheduled MonumentUIST MATERIALSCHEDULAREABILITY:Scheduled MonumentUIST MARKESCHEDULAREABILITY:Scheduled MonumentUIST MATERIALSCHEDULAREABILITY:Scheduled MonumentUIST MATERIALSCHEDULAREABILITY:Scheduled MonumentUIST MATERIALSCHEDULAREABILITY:Scheduled MonumentUIST MATERIALSCHEDULAREABILITY:Scheduled MonumentUIST	CONDITION:		TREND:	Declining
NAME Hadro Hill settlement, Barwick-upon-Tweed UST ENTRY NUMBER 1003657 SEGENATION Scheduled Monument, RB INTERNE Unknown SEGENATION Generally unsatisfactory with major localised problems InterNe No SERIEGAM VUMERABILITY: Arable ploughing No Sara Rushton 0191 269 1222 WILL NAME Springhill Roman camp, Berwick-upon-Tweed INTERNE 1003655 Scheduled Monument INSTRY NUMBERABILITY: Arable ploughing No Scheduled Monument INSTRY NUMBERABILITY: No No Scheduled Monument INSTRY NUMBERA No INSTRY NUMBERABILITY: No Scheduled Monument INSTRY NUMBERABILITY: No INSTRY NUMBERABILITY: INSTRY NUMBERABILITY: INSTRY NUMBERABILITY: Scheduled Monument	PRINCIPAL VULNERABILITY:	Scrub/tree growth	NEW ENTRY ?:	No
Selectival IDNAScheduled Monument, RBIST INTRAMENEER0003657CONDITIONGenerally unsatisfactory with major localised problemsISEND:UnknownRINCPAL VULNERABUTY:Arable ploughingNew ENTRY:NoDWINER TITE:PrivateCONTACT:Sara Rushton 0191 269 1222ITT MATE:Springhill Roman camp, Berwick-upon-TweedUnknownDEGRANTION:Scheduled MonumentIST ENTRY MURRER:1003655DEGRANTION:Generally unsatisfactory with major localised problemsTERO:UnknownSERVERAL VULNERABUTY:Arable ploughingNew ENTRY:NoSERVERAL VULNERABUTY:ForestryNew ENTRY:NoDEGRANTION:Scheduled MonumentUSE ENTRY: NUMERE10009576SERVERAL VULNERABUTY:ForestryNew ENTRY:NoSERVERAL VULNERABUTY:ForestryNew ENTRY:NoSERVERAL VULNERABUTY:ForestryNew ENTRY:NoSERVERAL VULNERABUTY:ForestryNew ENTRY:NoSERVERAL VULNERABUTY:ForestryNoIST ENTRY NUMERENoSERVERAL VULNERABUTY:ForestryNoIST ENTRY NUMERENo <t< td=""><td>OWNER TYPE:</td><td>Mixed, multiple owners</td><td>CONTACT:</td><td>Kate Wilson 0191 269 1221</td></t<>	OWNER TYPE:	Mixed, multiple owners	CONTACT:	Kate Wilson 0191 269 1221
ControlGenerally unsatisfactory with major localised problemsmsmUnknownRINGRAL VUENERAULTYArable ploughingNEW ENTRYNoRINGRAL VUENERAULTYArable ploughingCONTACTStar Rushton 0191 269 1222SHEARTYNScheduled MonumentUST ENTRY NUMBER1003655Scheduled MonumentUST ENTRY NUMBERMononScheduled MonumentUST ENTRY NUMBERNoScheduled MonumentUST ENTRY NUMBERNoScheduled MonumentUST ENTRY NUMBERNoScheduled MonumentUST ENTRY NUMBERNoScheduled MonumentUST ENTRY NUMBER1009676Scheduled MonumentUST ENTRY NUMBER1009676Scheduled MonumentUST ENTRY NUMBERDecliningScheduled MonumentUST ENTRY NUMBERNoScheduled MonumentUST ENTRY NUMBER100045Scheduled MonumentUST ENTRY NUMBER1010045Scheduled MonumentUST ENTRY NUMBER101005Scheduled MonumentUST ENTRY NUMBER101095Scheduled MonumentUST ENTRY NUMBER101095Scheduled MonumentUST ENTRY NUMBER101095Scheduled Monument <t< td=""><td>SITE NAME:</td><td>Halidon Hill settlement, Berwick-upon-Tweed</td><td></td><td></td></t<>	SITE NAME:	Halidon Hill settlement, Berwick-upon-Tweed		
problemsproblemsfieldfieldfieldfieldRINCIPAL VULNERAULTY:Arable ploughingNEW EXTRY:NoRINCIPAL VULNERAULTY:PrivateCONTACT:Sara Rushton 0191 269 1222TET NAME:Springhill Roman camp, Berwick-upon-TweedUST ENTRY NURSES:1003655SeconditionGenerally unsatisfactory with major localisedINEND:UnknownSeconditionGenerally unsatisfactory with major localisedINEND:NoSeconditionGenerally unsatisfactory with major localisedINEND:NoSeconditionPrivateCONTACT:Kate Wilson 0191 269 1221SeconditionGenerally unsatisfactory with major localisedINEND:NoSeconditionGenerally unsatisfactory with major localisedINEND:No </td <td>DESIGNATION:</td> <td>Scheduled Monument, RB</td> <td>LIST ENTRY NUMBER:</td> <td>1003657</td>	DESIGNATION:	Scheduled Monument, RB	LIST ENTRY NUMBER:	1003657
DWNER TYPE Private CONTACT: Sara Rushton 0191 269 1222 BEENAME: Springhill Roman camp, Berwick-upon-Tweed 1003655 SERENATION: Scheduled Monument LBT ENTRY NUMBER: 1003655 CONDITION: Generally unsatisfactory with major localised problems INEND: Unknown SERENATION: Arabie ploughing NEW ENTRY: No SWINKE TYPE: Private CONTACT: Kate Wilson 0191 269 1221 SERENATION: Scheduled Monument LBT ENTRY NUMBER: 1009676 CONDITION: Generally unsatisfactory with major localised problems TREND: Declining CON	CONDITION:		TREND:	Unknown
Springhill Roman camp, Berwick-upon-Tweed UST ENTRY NUMBER: 1003655 DEBIGNATION: Scheduled Monument UST ENTRY NUMBER: 1003655 CONDITION: Generally unsatisfactory with major localised problems No No RINKDRAL VULNERABURC: Arable ploughing NeW ENTRY: No OWNER TYPE: Private CONTACT: Kate Wilson 0191 269 1221 STEE NAME: Romano-British farmstead, 520 metres north east of Birtley Shields, Birtley 1009676 EDERIGNATION: Scheduled Monument List ENTRY NUMBER: 1009676 CONDITION: Generally unsatisfactory with major localised problems TREND: Declining STERINGENA VULNERABURTY: Forestry No Scheduled Monument List ENTRY NUMBER: DEDIGNATION: Scheduled Monument LIST ENTRY NUMBER: I010045 Scheduled Monument DEGIGNATION: Scheduled Monument LIST ENTRY NUMBER: I010045 CONTION: Generally unsatisfactory with major localised problems INENC: No CONTION: Scheduled Monument LIST ENTRY NUMBER: I010045 CONTION	PRINCIPAL VULNERABILITY:	Arable ploughing	NEW ENTRY?:	No
Alexica MittoryScheduled MonumentList INTRY NAMERARY1003655CONDITION:Generally unsatisfactory with major localised problemsTREND:UnknownRINGERIAL VLLUERABELTY:Arable ploughingNEW ENTRY:NoPrivateCONTACT:Kate Wilson 0191 269 122.1Scheduled MonumentLIST ENTRY NAMERAR1009676Scheduled MonumentLIST ENTRY NAMERAR1009676Scheduled MonumentLIST ENTRY NAMERAR1009676Scheduled MonumentGenerally unsatisfactory with major localised problemsREND:DecliningSINCIPAL VLLIERABULTY:ForestryNoSTRACERA VULNERABUTY:PrivateCONTACT:Kate Wilson 0191 269 122.1STRACERA VULNERABUTY:ForestryNew ENTRY:NoSTRACERA VULNERABUTY:ForestryNew ENTRY:NoScheduled MonumentLIST ENTRY NAMERAR1010045SCHEDURE MORENT Settlement, 300 metres north of THE Heugh, BirtleyDecliningSCHEDURE MORENT Settlement, 300 metres north of TREND:DecliningSCHEDURE TYPE:PrivateCONTACT:NoSCHEDURE TYPE:PrivateCONTACT:NoSCHEDURE TYPE:PrivateCONTACT:NoSCHEDURE MORENT MORENT HEITERY:DecliningCONTACT:NoSCHEDURE TYPE:PrivateCONTACT:NoSCHEDURE TYPE:PrivateCONTACT:NoSCHEDURE MORENT MORENT HEITERY:NoCONTACT:NoSCHEDURE TYPE:PrivateCONTACT:No </td <td>OWNER TYPE:</td> <td>Private</td> <td>CONTACT:</td> <td>Sara Rushton 0191 269 1222</td>	OWNER TYPE:	Private	CONTACT:	Sara Rushton 0191 269 1222
Generally unsatisfactory with major localised problemsTREND:UnknownRRINCIPAL VULNERABULTY:Arable ploughingNEW ENTRY:NoOWNER TYPE:PrivateCONTACT:Kate Wilson 0191 269 1221STEENAME:Romano-British farmstead, 520 metres north east of Birtley Shields, BirtleyUS09676Scheduled MonumentLET ENTRY NUMBER:1009676Scheduled MonumentLET ENTRY NUMBER:NoCONTACT:Renerally unsatisfactory with major localised problemsTREND:NoSCHEDULTY:ForestryNEW ENTRY:NoOWNER TYPE:PrivateCONTACT:Kate Wilson 0191 269 1221TITENAME:Romano-British settlement, 300 metres north of THEURY, NUMBER:1010957Scheduled MonumentLET ENTRY NUMBER:101045CONDITION:Generally unsatisfactory with major localised problemsTREND:NoCONDITION:Generally unsatisfactory with major localised problemsTREND:NoCONDITION:Generally unsatisfactory with major localised problemsTREND:NoCONDITION:Generally unsatisfactory with major localised problemsTREND:NoCONDITION:Generally unsatisfactory with major localised problemsTREND:NoCONDITION:Scheduled MonumentLET ENTRY NUMBER:101095CONDITION:Scheduled MonumentUST ENTRY NUMBER:101195CONDITION:Scheduled MonumentUST ENTRY NUMBER:NoCONTACT:Rate Wilson 0191 269 1221TREND:Declining <td>SITE NAME:</td> <td>Springhill Roman camp, Berwick-upon-Tweed</td> <td></td> <td></td>	SITE NAME:	Springhill Roman camp, Berwick-upon-Tweed		
problems problems Notes No RINCIPAL VULNERABILITY: Arable ploughing New ENTRY: No STREACPAL VULNERABILITY: Arable ploughing CONTRACT: Kate Wilson 0191 269 1221 STREACPAL VULNERABILITY: Romano-British farmstead, 520 metres north east of Birtley Shields, Birtley 1009676 Scheduled Monument UST ENTRY NUMBER 1009676 CONDITION: Generally unsatisfactory with major localised problems TREND: Declining Streace Generally unsatisfactory with major localised problems TREND: No Streace Generally unsatisfactory with major localised problems TREND: No Streace Romano-British settlement, 300 metres north of THE with NUMBER 1010045 1010045 CONDITION: Generally unsatisfactory with major localised problems TREND: Declining Scheduled Monument UST ENTRY NUMBER 1010045 1010045 CONDITION: Forestry No 1010045 CONDITION: Forestry No 1010045 CONDITION: Scheduled Monument IST ENTRY NUMBER 10	DESIGNATION:	Scheduled Monument	LIST ENTRY NUMBER:	1003655
DWNER TYPE:PrivateRomano-British farmstead, S20 metres northeastJUNTACT:Kate Wilson 0191 269 1221DESIGNATION:Scheduled MonumentUST ENTRY NUMBER:1009676CONDITION:Generally unsatisfactory with major localised problemsTREND:DecliningRINCIPAL VULNERABILITY:ForestryNEW ENTRY:NoPrivatePrivateCONTACT:Kate Wilson 0191 269 1221STEENAME:Komano-British settlement, 300 metres north of FUENg, Birty:Io10045SetsdavaTION:Scheduled MonumentUST ENTRY NUMBER:Io10045CONDITION:Generally unsatisfactory with major localised problemsINEND:Io10045CONDITION:Generally unsatisfactory with major localised problemsINEND:Io10045CONDITION:ForestryNEW ENTRY:NoCONDITION:ForestryNEW ENTRY:NoCONDITION:Scheduled MonumentUST ENTRY NUMBER:IO1095CONDITION:Scheduled MonumentUST ENTRY NUMBER:IO11835CONDITION:Scheduled MonumentUST ENTRY NUMBER:IO11835	CONDITION:		TREND:	Unknown
ATTE NAME: Romano-British farmstead, 520 metres north east of Birtley Shields, Birtle	PRINCIPAL VULNERABILITY:	Arable ploughing	NEW ENTRY?:	No
Designation: Scheduled Monument LIST ENTRY NUMBER: 1009676 CONDITION: Generally unsatisfactory with major localised problems TREND: Declining RINCIPAL VULNERABILITY: Forestry NEW ENTRY: No OWNER TYPE: Private CONTACT: Kate Wilson 0191 269 1221 WIE NAME: Romano-British settlement, 300 metres north of The Leugh, Birtley Vol0045 Scheduled Monument LIST ENTRY NUMBER: 1010045 CONDITION: Generally unsatisfactory with major localised problems TREND: Declining RINCIPAL VULNERABILITY: Forestry NEW ENTRY: No OWNER TYPE: Private CONTACT: Kate Wilson 0191 269 1221 WIE NORE: Forestry NEW ENTRY: No SCHEduled Monument LIST ENTRY NUMBER: 1011095 CONDITION: Scheduled Monument LIST ENTRY NUMBER: 1011095 CONTACT: REND: Declining Declining CONTACT: Scheduled Monument LIST ENTRY NUMBER: 1011095 CONTACT: REND: Declining	OWNER TYPE:	Private	CONTACT:	Kate Wilson 0191 269 1221
PERSENANTION:Scheduled MonumentLIST ENTRY NUMBER:1009676CONDITION:Generally unsatisfactory with major localised problemsTREND:DecliningRINCIPAL VULNERABILITY:ForestryNEW ENTRY:NoOWNER TYPE:PrivateCONTACT:Kate Wilson 0191 269 1221TIFE NAME:Romano-British settlement, 300 metres north of The Heugh, BirtleyI010045DEGIGNATION:Scheduled MonumentLIST ENTRY NUMBER:1010045CONDITION:Generally unsatisfactory with major localised problemsTREND:DecliningRINCIPAL VULNERABILITY:ForestryNEW ENTRY:NoPrivateCONTACT:Kate Wilson 0191 269 1221CONDITION:Scheduled MonumentLIST ENTRY NUMBER:1010045RINCIPAL VULNERABILITY:ForestryNEW ENTRY:NoPrivateCONTACT:Kate Wilson 0191 269 1221CONDITION:Scheduled MonumentLIST ENTRY NUMBER:1011095CONDITION:Extensive significant problemsTREND:DecliningRINCIPAL VULNERABILITY:BrackenNEW ENTRY:NoOWNER TYPE:PrivateCONTACT:Kate Wilson 0191 269 1221CONDITION:Extensive significant problemsNEW ENTRY:NoRINCIPAL VULNERABILITY:BrackenNEW ENTRY:NoOWNER TYPE:Defended settlement, 450 metres NNVV of Ferrey:Contact:Kate Wilson 0191 269 1221CONDITION:Scheduled MonumentLIST ENTRY NUMBER:1011835CONDITION:Scheduled Monument	ITE NAME:	Romano-British farmstead, 520 metres north ea	st of Birtley Shields, B	irtley
ConcernedproblemsPrivateNew ENTRY?NoRINCOPAL VULNERABILITY:ForestryForestryCONTACT:Kate Wilson 0191 269 1221WILLER AME:Romano-British settlement, 300 metres north of THE Heugh, Birtley1010045DESIGNATION:Scheduled MonumentLIST ENTRY NUMBER:1010045CONDITION:Scheduled MonumentLIST ENTRY NUMBER:1010045CONDITION:Scheduled MonumentNEW ENTRY?NoRINCOPAL VULNERABILITY:ForestryNEW ENTRY?NoPrivateForestryNEW ENTRY?NoVINER TYPE:Tinkler's Dene univallate hillfort, 400 metres north est of Dancing HallFarm, CallalyDESIGNATION:Scheduled MonumentLIST ENTRY NUMBER:1011095CONDITION:Scheduled MonumentLIST ENTRY NUMBER:1011095CONDITION:Scheduled MonumentLIST ENTRY NUMBER:1011095CONDITION:Scheduled MonumentLIST ENTRY NUMBER:1011095CONDITION:Extensive significant problemsREND:DecliningVINER TYPE:PrivateCONTACT:Kate Wilson 0191 269 1221VINER TYPE:PrivateDefended settlement, 450 metres NNW of Ferrey:NoVINER TYPE:Defended settlement, 450 metres NNW of Ferrey:Scheduled MonumentVINER TYPE:Scheduled MonumentLIST ENTRY NUMBER:1011835VINER TYPE:Defended settlement, 450 metres NNW of Ferrey:Scheduled MonumentVINER TYPE:Scheduled MonumentLIST ENTRY NUMBER:1011835	DESIGNATION:		·	•
Non-constructionNon-constructionDWNER TYPE:PrivateCONTACT:Kate Wilson 0191 269 1221ATTE NAME:Romano-British settlement, 300 metres north of The Heugh, Birtley1010045DESIGNATION:Scheduled MonumentLIST ENTRY NUMBER:1010045DONDITION:Generally Unsatisfactory with major localised problemsTREND:DecliningRINCIPAL VULNERABILITY:ForestryNEW ENTRY:NoDONTACT:Kate Wilson 0191 269 1221Scheduled MonumentCONTACT:Kate Wilson 0191 269 1221DESIGNATION:Tinkler's Dene univaliate hillfort, 400 metres northJUST ENTRY NUMBER:1011095DESIGNATION:Scheduled MonumentLIST ENTRY NUMBER:1011095DESIGNATION:Scheduled MonumentUST ENTRY NUMBER:1011095CONTACT:BrackenNEW ENTRY:NoDISTON:Extensive significant problemsTREND:DecliningDISTON:BrackenNEW ENTRY:NoDISTON:Defended settlement, 450 metres NNW of Ferney-Chesters, Capheau-DESIGNATION:Scheduled MonumentLIST ENTRY NUMBER:1011835DESIGNATION:Scheduled M	CONDITION:		TREND:	Declining
STE NAME: Romano-British settlement, 300 metres north of THeugh, Birtley DESIGNATION: Scheduled Monument ILST ENTRY NUMBER: 101045 CONDITION: Generally unsatisfactory with major localised problems TREND: Declining RRINCIPAL VULNERABILITY: Forestry No No STE NAME: Tinkler's Dene univallate hillfort, 400 metres north ext of Dancing Hall Kate Wilson 0191 2691221 STE NAME: Tinkler's Dene univallate hillfort, 400 metres north ext of Dancing Hall 1011095 CONDITION: Scheduled Monument LIST ENTRY NUMBER: 1011095 CONDITION: Extensive significant problems TREND: Declining CONDITION: Bracken NEW ENTRY: No DEVICENTION: Private CONTACT: Kate Wilson 0191 269 1221 CONDITION: Extensive significant problems REND: Declining CONDITION: Bracken NEW ENTRY: No DEVERTION: CONTACT: Kate Wilson 0191 269 1221 CONDITION: Scheduled Monument LIST ENTRY NUMBER: 1011835 DEVERTIFY: Defended settlement, 450 metres NINW of Ferrey: LIST ENTRY NUMBER: 1011835 </td <td>PRINCIPAL VULNERABILITY:</td> <td>Forestry</td> <td>NEW ENTRY ?:</td> <td>No</td>	PRINCIPAL VULNERABILITY:	Forestry	NEW ENTRY ?:	No
DESIGNATION:Scheduled MonumentLIST ENTRY NUMBER:1010045CONDITION:Generally unsatisfactory with major localised problemsTREND:DecliningRINCIPAL VULNERABILITY:ForestryNew ENTRY:NoOWNER TYPE:PrivateCONTACT:Kate Wilson 0191 269 1221SITE NAME:Tinkler's Dene univallate hillfort, 400 metres northEst ENTRY NUMBER:1011095DESIGNATION:Scheduled MonumentLIST ENTRY NUMBER:1011095CONDITION:Extensive significant problemsTREND:DecliningRRINCIPAL VULNERABILITY:BrackenNEW ENTRY:NoOWNER TYPE:PrivateCONTACT:Kate Wilson 0191 269 1221DEFINITION:Extensive significant problemsTREND:DecliningOWNER TYPE:PrivateCONTACT:Kate Wilson 0191 269 1221DEFINITION:BrackenNEW ENTRY:NoDEFINITION:Scheduled MonumentLIST ENTRY NUMBER:1011095DOWNER TYPE:PrivateCONTACT:Kate Wilson 0191 269 1221DEFINITY:PrivateCONTACT:Kate Wilson 0191 269 1221DEFINITY:Scheduled MonumentLIST ENTRY NUMBER:1011835DEFINITION:Scheduled MonumentLIST ENTRY NUMBER:1011835CONDITION:Scheduled MonumentIST ENTRY NUMBER:1011835CONDITION:Generally unsatisfactory with major localised problemsTREND:UnknownCONDITION:Plant growthNEW ENTRY:No	OWNER TYPE:	Private	CONTACT:	Kate Wilson 0191 269 1221
CONDITION:Generally unsatisfactory with major localised problemsTREND:DecliningRINCIPAL VULNERABILITY:ForestryNoDWNER TYPE:PrivateCONTACT:Kate Wilson 0191 269 1221OWNER TYPE:Tinkler's Dene univallate hillfort, 400 metres nortUST ENTRY NUMBER:1011095DESIGNATION:Scheduled MonumentUST ENTRY NUMBER:1011095CONDITION:Extensive significant problemsTREND:DecliningPRINCIPAL VULNERABILITY:BrackenNew ENTRY:NoDWNER TYPE:Defended settlement, 450 metres NNW of Ferrey:Scheduled MonumentUST ENTRY NUMBER:DESIGNATION:Scheduled MonumentUST ENTRY NUMBER:1011835DEFENDERDefended settlement, 450 metres NNW of Ferrey:Scheduled MonumentIST ENTRY NUMBER:DESIGNATION:Scheduled MonumentUST ENTRY NUMBER:1011835CONDITION:Scheduled MonumentUST ENTRY NUMBER:1011835CONDITION:Scheduled MonumentIST ENTRY NUMBER:1011835CONDITION:Scheduled MonumentUST ENTRY NUMBER:1011835CONDITION:Scheduled MonumentIST ENTRY NUMBER:1011835CONDITION:Scheduled MonumentIST ENTRY NUMBER:IONAccristical ScheduledCONDITION:Scheduled MonumentIST ENTRY NUMBER:IO11835CONDITION:Scheduled MonumentIST ENTRY NUMBER:IO11835CONDITION:Scheduled MonumentIST ENTRY NUMBER:IO11835CONDITION:Pata growthNew ENTRY: <td< td=""><td>GITE NAME:</td><td>Romano-British settlement, 300 metres north o</td><td>The Heugh, Birtley</td><td></td></td<>	GITE NAME:	Romano-British settlement, 300 metres north o	The Heugh, Birtley	
Defended settlement, 450 metres NNW of Ferney 1DefendingPRINCIPAL VULNERABILITY:ForestryNoPrivateCONTACT:Kate Wilson 0191 269 1221SITE NAME:Tinkler's Dene univallate hillfort, 400 metres northCONTACT:Kate Wilson 0191 269 1221SITE NAME:Tinkler's Dene univallate hillfort, 400 metres northLIST ENTRY NUMBER:1011095Designation:Scheduled MonumentLIST ENTRY NUMBER:1011095CONDITION:Extensive significant problemsTREND:DecliningPRINCIPAL VULNERABILITY:BrackenNEW ENTRY:NoDefended settlement, 450 metres NNW of Ferney Exters, CapheatonKate Wilson 0191 269 1221SITE NAME:Defended settlement, 450 metres NNW of Ferney Exters, Capheaton1011835Designation:Scheduled MonumentLIST ENTRY NUMBER:1011835Designation:Scheduled MonumentLIST ENTRY NUMBER:1011835ConDITION:PrivatePrivate1011835ConDITION:ProblemsNew ENTRY:No	DESIGNATION:	Scheduled Monument	LIST ENTRY NUMBER:	1010045
Devine TYPE:PrivateCONTACT:Kate Wilson 0191 269 1221STE NAME:Tinkler's Dene univaliate hilfort, 400 metres not bet of DancingImage: Ste NATON:Image: Ste NATON:DESIGNATION:Scheduled MonumentImage: Ste NATRY NUMBER101095CONDITION:Extensive significant problemsTREND:DecliningCONDITION:BrackenNEW ENTRY:NoPrivatePrivateCONTACT:Kate Wilson 0191 269 1221STE NAME:Defended settlement, 450 metres NNW of Ferre-st. CapheterTereND:DESIGNATION:Scheduled MonumentImage: Ste NTRY: NUMBER1011835CONDITION:Scheduled MonumentImage: Ste NTRY: NUMBER011835CONDITION:Generally unsatisfactory with major localised problemsTREND:UnknownRINCIPAL VULNERABILITY:Plat growthNEW ENTRY:No	CONDITION:		TREND:	Declining
Devine TYPE:PrivateCONTACT:Kate Wilson 0191 269 1221STE NAME:Tinkler's Dene univaliate hilfort, 400 metres not bet of DancingImage: Ste NATON:Image: Ste NATON:DESIGNATION:Scheduled MonumentImage: Ste NATRY NUMBER101095CONDITION:Extensive significant problemsTREND:DecliningCONDITION:BrackenNEW ENTRY:NoPrivatePrivateCONTACT:Kate Wilson 0191 269 1221STE NAME:Defended settlement, 450 metres NNW of Ferre-st. CapheterTereND:DESIGNATION:Scheduled MonumentImage: Ste NTRY: NUMBER1011835CONDITION:Scheduled MonumentImage: Ste NTRY: NUMBER011835CONDITION:Generally unsatisfactory with major localised problemsTREND:UnknownRINCIPAL VULNERABILITY:Plat growthNEW ENTRY:No	PRINCIPAL VULNERABILITY:	Forestry	NEW ENTRY?:	No
Designation:Scheduled MonumentLIST ENTRY NUMBER:1011095CONDITION:Extensive significant problemsTREND:DecliningPRINCIPAL VULNERABILITY:BrackenNEW ENTRY:NoDefended settlement, 450 metres NNW of Ferrey CapheatKate Wilson 0191 269 122 1STE NAME:Defended settlement, 450 metres NNW of Ferrey Capheat1011835Designation:Scheduled MonumentIIST ENTRY NUMBER:1011835Condition:Generally unsatisfactory with major localised problemsTREND:UnknownRINCIPAL VULNERABILITY:Plant growthNEW ENTRY:No	OWNER TYPE:	Private	CONTACT:	Kate Wilson 0191 269 1221
CONDITION:Extensive significant problemsTREND:DecliningPRINCIPAL VULNERABILITY:BrackenNEW ENTRY:NoDWNER TYPE:PrivateCONTACT:Kate Wilson 0191 2691221DEFENDERDefended settlement, 450 metres NNW of Ferrey Exters, CapherScheduled MonumentDESIGNATION:Scheduled MonumentIST ENTRY NUMBER011835CONDITION:Generally unsatisfactory with major localised problemsIREND:UnknownRINCIPAL VULNERABILITY:Plant growthNEW ENTRY:No	ITE NAME:	Tinkler's Dene univallate hillfort, 400 metres no	rth east of Dancing H	all Farm, Callaly
PRINCIPAL VULNERABILITY: Bracken NEW ENTRY?: No DWNER TYPE: Private CONTACT: Kate Wilson 0191 269 1221 SITE NAME: Defended settlement, 450 metres NNW of Ferney Chesters, Capheaton INSTENS DESIGNATION: Scheduled Monument INSTENSTRY NUMBER: 1011835 CONDITION: Generally unsatisfactory with major localised problems TREND: Unknown RINCIPAL VULNERABILITY: Plant growth NEW ENTRY?: No	DESIGNATION:	Scheduled Monument	LIST ENTRY NUMBER:	1011095
DWNER TYPE:PrivateCONTACT:Kate Wilson 0191 269 1221Differ NAME:Defended settlement, 450 metres NNW of Ferney Exters, CapheaDesignATION:Scheduled MonumentLIST ENTRY NUMBERCONDITION:Generally unsatisfactory with major localised problemsTREND:UnknownRINCIPAL VULNERABILITY:Plant growthNEW ENTRY:No	CONDITION:	Extensive significant problems	TREND:	Declining
BITE NAME: Defended settlement, 450 metres NNW of Ferney Chesters, Capheaton DESIGNATION: Scheduled Monument LIST ENTRY NUMBER: 1011835 CONDITION: Generally unsatisfactory with major localised problems TREND: Unknown RINCIPAL VULNERABILITY: Plant growth NEW ENTRY: No	PRINCIPAL VULNERABILITY:	Bracken	NEW ENTRY ?:	No
Designation: Scheduled Monument LIST ENTRY NUMBER: 1011835 CONDITION: Generally unsatisfactory with major localised problems TREND: Unknown RINCIPAL VULNERABILITY: Plant growth NEW ENTRY?: No	OWNER TYPE:	Private	CONTACT:	Kate Wilson 0191 269 1221
CONDITION: Generally unsatisfactory with major localised problems TREND: Unknown RINCIPAL VULNERABILITY: Plant growth NEW ENTRY?: No	ITE NAME:	Defended settlement, 450 metres NNW of Ferr	ey Chesters, Caphea	ton
problems New ENTRY? Plant growth New ENTRY?	DESIGNATION:	Scheduled Monument	LIST ENTRY NUMBER:	1011835
	CONDITION:		TREND:	Unknown
DWNER TYPE: Private CONTACT: Sara Rushton 0191 269 1222	PRINCIPAL VULNERABILITY:	Plant growth	NEW ENTRY?:	No
	OWNER TYPE:	Private	CONTACT:	Sara Rushton 0191 269 1222

PRIORITY CATEGORIES

Immediate risk of further rapid deterioration or loss of fabric; no А

- Immediate risk of further rapid deterioration or loss of fabric; solution agreed but not yet В
- implemented. C Slow decay; no solution agreed.

 D Slow decay; solution agreed but F not yet implemented.
 E Under repair or in fair to good repair, but no user identified; or under threat of vacancy with no obvious new user (applicable only to buildings capable of beneficial use) use).

Repair scheme in progress and (where applicable) end use or user identified; or functionally redundant buildings with new use agreed but not yet implemented.

NOTE Last year's priority category is shown in brackets (otherwise, New Entry is noted).

- CA Conservation Area LB Listed Building LPA Local Planning Authon NP National Park RPG Registered Park and 0 SM Scheduled Monumen UA Unitary Authority WHS World Heritage Site Conservation Area Listed Building Local Planning Authority National Park Registered Park and Garden Scheduled Monument

SITE NAME:	Romano-British settlement and Iron Age defended Capheaton / Wallington Demesne	settlement, 550 m	etres north east of Shaftoe Grange,
DESIGNATION:	Scheduled Monument	LIST ENTRY NUMBER:	1013757
CONDITION:	Generally unsatisfactory with major localised problems	TREND:	Unknown
PRINCIPAL VULNERABILITY:	Plant growth	NEW ENTRY?:	No
OWNER TYPE:	Private	CONTACT:	Sara Rushton 0191 269 1222
SITE NAME:	Buttony Wood camp, Horton Moor, Chatton		
DESIGNATION:	Scheduled Monument	LIST ENTRY NUMBER:	1006531
CONDITION:	Extensive significant problems	TREND:	Improving
PRINCIPAL VULNERABILITY:	Bracken	NEW ENTRY?:	Yes
OWNER TYPE:	Private	CONTACT:	Sara Rushton 0191 269 1222
SITE NAME:	Iron Age defended settlement in Fox Covert, Chat	ton	
DESIGNATION:	Scheduled Monument	LIST ENTRY NUMBER:	1016246
CONDITION:	Generally unsatisfactory with major localised problems	TREND:	Unknown
PRINCIPAL VULNERABILITY:	Forestry	NEW ENTRY?:	Yes
OWNER TYPE:	Private	CONTACT:	Kate Wilson 0191 269 1221
SITE NAME:	Simonside camp, Chatton		
DESIGNATION:	Scheduled Monument	LIST ENTRY NUMBER:	1002907
CONDITION:	Generally satisfactory but with significant localised problems	TREND:	Unknown
PRINCIPAL VULNERABILITY:	Bracken	NEW ENTRY?:	No
OWNER TYPE:	Commercial company	CONTACT:	Kate Wilson 0191 269 1221
SITE NAME:	Two cairn cemeteries west of Willie Law, Chatton	/ Chillingham	
DESIGNATION:	Scheduled Monument	LIST ENTRY NUMBER:	1006451
CONDITION:	Extensive significant problems	TREND:	Declining
PRINCIPAL VULNERABILITY:	Forestry	NEW ENTRY?:	No
OWNER TYPE:	Government or agency	CONTACT:	Kate Wilson 0191 269 1221
SITE NAME:	Hepburn Crags camp, Chillingham		
DESIGNATION:	Scheduled Monument	LIST ENTRY NUMBER:	1006547
CONDITION:	Generally unsatisfactory with major localised problems	TREND:	Unknown
PRINCIPAL VULNERABILITY:	Plant growth	NEW ENTRY?:	No
OWNER TYPE:	Private	CONTACT:	Kate Wilson 0191 269 1221
SITE NAME:	Corbridge (Corstopitum) Roman station, Corbridg		
DESIGNATION:	Scheduled Monument, LB grade II, part in CA, WHS	LIST ENTRY NUMBER:	1006611
CONDITION:	Extensive significant problems	TREND:	Declining
PRINCIPAL VULNERABILITY:	Arable ploughing	NEW ENTRY?:	No
OWNER TYPE:	Mixed, multiple owners	CONTACT:	Mike Collins 0191 269 1212

PRIORITY CATEGORIES

Immediate risk of further rapid deterioration or loss of fabric; no А

- Immediate risk of further rapid deterioration or loss of fabric; solution agreed but not yet В
- implemented. C Slow decay; no solution agreed.

 D Slow decay; solution agreed but F not yet implemented.
 E Under repair or in fair to good repair, but no user identified; or under threat of vacancy with no obvious new user (applicable only to buildings capable of beneficial use) use).

Repair scheme in progress and (where applicable) end use or user identified; or functionally redundant buildings with new use agreed but not yet implemented.

NOTE Last year's priority category is shown in brackets (otherwise, New Entry is noted).

ABBREVIATIONS

- CA Conservation Area LB Listed Building LPA Local Planning Authon NP National Park RPG Registered Park and 0 SM Scheduled Monumen UA Unitary Authority WHS World Heritage Site Conservation Area Listed Building Local Planning Authority National Park Registered Park and Garden Scheduled Monument

19

SITE NAME:	Hadrian's Wall and vallum between the track to Po in wall miles 22 and 23, Corbridge / Sandhoe / Wa	ortgate Cottage and II / Acomb	I the field boundary east of milecastle 2
DESIGNATION:	Scheduled Monument, WHS	LIST ENTRY NUMBER:	1010626
CONDITION:	Generally unsatisfactory with major localised problems	TREND:	Stable
PRINCIPAL VULNERABILITY:	Plant growth	NEW ENTRY ?:	No
OWNER TYPE:	Private, multiple owners	CONTACT:	Mike Collins 0191 269 1212
SITE NAME:	Hadrian's Wall and vallum between the Fence Bur Corbridge / Whittington	n and the track to F	Portgate Cottage in wall miles 21 and 2
DESIGNATION:	Scheduled Monument, LB grade II, WHS	LIST ENTRY NUMBER:	1010625
CONDITION:	Generally unsatisfactory with major localised problems	TREND:	Stable
PRINCIPAL VULNERABILITY:	Arable ploughing	NEW ENTRY?:	No
OWNER TYPE:	Private, multiple owners	CONTACT:	Mike Collins 0191 269 1212
SITE NAME:	Cornhill Castle, Cornhill-on-Tweed		
DESIGNATION:	Scheduled Monument	LIST ENTRY NUMBER:	1006508
CONDITION:	Generally unsatisfactory with major localised problems	TREND:	Declining
PRINCIPAL VULNERABILITY:	Scrub/tree growth	NEW ENTRY ?:	No
OWNER TYPE:	Private	CONTACT:	Kate Wilson 0191 269 1221
SITE NAME:	Enclosed settlement, 620 metres south east of Cornhill Castle, Cornhill-on-Tweed		
DESIGNATION:	Scheduled Monument	LIST ENTRY NUMBER:	1006409
CONDITION:	Extensive significant problems	TREND:	Unknown
PRINCIPAL VULNERABILITY:	Arable ploughing	NEW ENTRY?:	No
OWNER TYPE:	Private	CONTACT:	Kate Wilson 0191 269 1221
SITE NAME:	Cresswell tower house, Cresswell		
DESIGNATION:	Scheduled Monument, LB grade II*	LIST ENTRY NUMBER:	1014509
CONDITION:	Generally unsatisfactory with major localised problems	TREND:	Stable
PRINCIPAL VULNERABILITY:	Vandalism	NEW ENTRY ?:	No
OWNER TYPE:	Commercial company	CONTACT:	Tom Gledhill 0191 269 1203
SITE NAME:	Heiferlaw defended settlement, 100 metres north	of Holywell, Denwi	ick
DESIGNATION:	Scheduled Monument	LIST ENTRY NUMBER:	1014080
CONDITION:	Generally unsatisfactory with major localised problems	TREND:	Declining
PRINCIPAL VULNERABILITY:	Forestry	NEW ENTRY?:	No
OWNER TYPE:	Private	CONTACT:	Sara Rushton 0191 269 1222
SITE NAME:	Incised rocks, 500 metres north west of Doddingt	on Dean Wood, Do	oddington
DESIGNATION:	Scheduled Monument	LIST ENTRY NUMBER:	1006555
CONDITION:	Generally satisfactory but with significant localised problems	TREND:	Declining
PRINCIPAL VULNERABILITY:	Natural erosion - extensive	NEW ENTRY?:	No
OWNER TYPE:	Private, multiple owners	CONTACT:	Kate Wilson 0191 269 1221

PRIORITY CATEGORIES

Immediate risk of further rapid deterioration or loss of fabric; no А

- Immediate risk of further rapid deterioration or loss of fabric; solution agreed but not yet В
- implemented. C Slow decay; no solution agreed.

 D Slow decay; solution agreed but F not yet implemented.
 E Under repair or in fair to good repair, but no user identified; or under threat of vacancy with no obvious new user (applicable only to buildings capable of beneficial use) use).

Repair scheme in progress and (where applicable) end use or user identified; or functionally redundant buildings with new use agreed but not yet implemented.

NOTE Last year's priority category is shown in brackets (otherwise, New Entry is noted).

- CA Conservation Area LB Listed Building LPA Local Planning Authon NP National Park RPG Registered Park and 0 SM Scheduled Monumen UA Unitary Authority WHS World Heritage Site Conservation Area Listed Building Local Planning Authority National Park Registered Park and Garden Scheduled Monument

SITE NAME:	Roughting Linn camp, Doddington		
DESIGNATION:	Scheduled Monument	LIST ENTRY NUMBER:	1006601
CONDITION:	Generally unsatisfactory with major localised problems	TREND:	Declining
PRINCIPAL VULNERABILITY:	Scrub/tree growth	NEW ENTRY?:	No
OWNER TYPE:	Private	CONTACT:	Kate Wilson 0191 269 1221
SITE NAME:	Two camps and cup and ring marked rocks on Do	d Law, Doddington	
DESIGNATION:	Scheduled Monument	LIST ENTRY NUMBER:	1002946
CONDITION:	Generally unsatisfactory with major localised problems	TREND:	Unknown
PRINCIPAL VULNERABILITY:	Plant growth	NEW ENTRY?:	No
OWNER TYPE:	Private	CONTACT:	Kate Wilson 0191 269 1221
SITE NAME:	Enclosure on Fadden Hill, Duddo		
DESIGNATION:	Scheduled Monument	LIST ENTRY NUMBER:	1006437
CONDITION:	Generally satisfactory but with significant localised problems	TREND:	Unknown
PRINCIPAL VULNERABILITY:	Arable ploughing	NEW ENTRY?:	No
OWNER TYPE:	Private	CONTACT:	Sara Rushton 0191 269 1222
SITE NAME:	Iron Age defended settlement in Camp Plantation,	350 metres north v	west of North Charlton Mill, Eglingha
DESIGNATION:	Scheduled Monument	LIST ENTRY NUMBER:	1017955
CONDITION:	Generally unsatisfactory with major localised problems	TREND:	Unknown
PRINCIPAL VULNERABILITY:	Plant growth	NEW ENTRY?:	No
OWNER TYPE:	Private	CONTACT:	Kate Wilson 0191 269 1221
SITE NAME:	Circular enclosure west of Second Linthaugh, Ford	l	
DESIGNATION:	Scheduled Monument	LIST ENTRY NUMBER:	1006430
CONDITION:	Generally unsatisfactory with major localised problems	TREND:	Unknown
PRINCIPAL VULNERABILITY:	Arable ploughing	NEW ENTRY?:	No
OWNER TYPE:	Private	CONTACT:	Kate Wilson 0191 269 1221
SITE NAME:	Flodden camp, Ford		
DESIGNATION:	Scheduled Monument	LIST ENTRY NUMBER:	1006481
CONDITION:	Generally unsatisfactory with major localised problems	TREND:	Declining
PRINCIPAL VULNERABILITY:	Arable ploughing	NEW ENTRY?:	No
OWNER TYPE:	Private	CONTACT:	Kate Wilson 0191 269 1221
SITE NAME:	Two incised rocks on Broom Ridge, Hunter's Moo	r, Ford	
DESIGNATION:	Scheduled Monument	LIST ENTRY NUMBER:	1006554
CONDITION:	Generally unsatisfactory with major localised problems	TREND:	Declining
PRINCIPAL VULNERABILITY:	Natural erosion - extensive	NEW ENTRY?:	No
OWNER TYPE:	Private	CONTACT:	Kate Wilson 0191 269 1221

PRIORITY CATEGORIES

Immediate risk of further rapid deterioration or loss of fabric; no А

- Immediate risk of further rapid deterioration or loss of fabric; solution agreed but not yet В
- implemented. C Slow decay; no solution agreed.

 D Slow decay; solution agreed but F not yet implemented.
 E Under repair or in fair to good repair, but no user identified; or under threat of vacancy with no obvious new user (applicable only to buildings capable of beneficial use) use).

Repair scheme in progress and (where applicable) end use or user identified; or functionally redundant buildings with new use agreed but not yet implemented.

NOTE Last year's priority category is shown in brackets (otherwise, New Entry is noted).

- CA Conservation Area LB Listed Building LPA Local Planning Authon NP National Park RPG Registered Park and 0 SM Scheduled Monumen UA Unitary Authority WHS World Heritage Site Conservation Area Listed Building Local Planning Authority National Park Registered Park and Garden Scheduled Monument

SITE NAME:	Round cairn, 220m north of Tom's Crags, Greyste	ad		
DESIGNATION:	Scheduled Monument	LIST ENTRY NUMBER:	1010040	
ONDITION:	Generally unsatisfactory with major localised problems	TREND:	Unknown	
RINCIPAL VULNERABILITY:	Forestry	NEW ENTRY ?:	Yes	
OWNER TYPE:	Government or agency	CONTACT:	Kate Wilson 0191 269 1221	
SITE NAME:	Langley Barony lead mines, Haydon Bridge, Haydor	n		
DESIGNATION:	Scheduled Monument	LIST ENTRY NUMBER:	1006413	
CONDITION:	Extensive significant problems	TREND:	Declining	
PRINCIPAL VULNERABILITY:	Deterioration - in need of management	NEW ENTRY?:	No	
DWNER TYPE:	Mixed, multiple owners	CONTACT:	Kate Wilson 0191 269 1221	
ITE NAME:	Defended settlement, Romano-British settlement a Lantern, Hedgeley	and field system, 10	0 metres south and east of Jenny's	
DESIGNATION:	Scheduled Monument	LIST ENTRY NUMBER:	1008839	
CONDITION:	Generally unsatisfactory with major localised problems	TREND:	Stable	
PRINCIPAL VULNERABILITY:	Bracken	NEW ENTRY?:	No	
OWNER TYPE:	Private	CONTACT:	Kate Wilson 0191 269 1221	
ITE NAME:	Multivallate defended settlement, 350m north-east of Wood House, Hedgeley			
DESIGNATION:	Scheduled Monument	LIST ENTRY NUMBER:	1007453	
CONDITION:	Extensive significant problems	TREND:	Declining	
RINCIPAL VULNERABILITY:	Bracken	NEW ENTRY?:	Yes	
OWNER TYPE:	Private	CONTACT:	Sara Rushton 0191 269 1222	
SITE NAME:	Romano-British enclosed settlement, 800 metres r	orth west of East E	Bolton, Hedgeley	
DESIGNATION:	Scheduled Monument	LIST ENTRY NUMBER:	1007446	
CONDITION:	Generally satisfactory but with significant localised problems	TREND:	Unknown	
PRINCIPAL VULNERABILITY:	Plant growth	NEW ENTRY?:	No	
OWNER TYPE:	Private	CONTACT:	Kate Wilson 0191 269 1221	
ITE NAME:	Nafferton castle and tower house, 750 metres eas	t of Nafferton Farm	n, Horsley	
DESIGNATION:	Scheduled Monument	LIST ENTRY NUMBER:	1018369	
CONDITION:	Generally satisfactory but with significant localised problems	TREND:	Declining	
PRINCIPAL VULNERABILITY:	Deterioration - in need of management	NEW ENTRY ?:	No	
OWNER TYPE:	Private	CONTACT:	Kate Wilson 0191 269 1221	
SITE NAME:	Remains of medieval bridge, Chollerford, Humshau	ıgh		
DESIGNATION:	Scheduled Monument	LIST ENTRY NUMBER:	1006567	
CONDITION:	Extensive significant problems	TREND:	Unknown	
PRINCIPAL VULNERABILITY:	Other	NEW ENTRY?:	No	
OWNER TYPE:	Private	CONTACT:	Kate Wilson 0191 269 1221	

PRIORITY CATEGORIES

Immediate risk of further rapid deterioration or loss of fabric; no А

- Immediate risk of further rapid deterioration or loss of fabric; solution agreed but not yet В
- implemented. C Slow decay; no solution agreed.

 D Slow decay; solution agreed but F not yet implemented.
 E Under repair or in fair to good repair, but no user identified; or under threat of vacancy with no obvious new user (applicable only to buildings capable of beneficial use) use).

Repair scheme in progress and (where applicable) end use or user identified; or functionally redundant buildings with new use agreed but not yet implemented.

NOTE Last year's priority category is shown in brackets (otherwise, New Entry is noted).

- CA Conservation Area LB Listed Building LPA Local Planning Authon NP National Park RPG Registered Park and 0 SM Scheduled Monumen UA Unitary Authority WHS World Heritage Site Conservation Area Listed Building Local Planning Authority National Park Registered Park and Garden Scheduled Monument

SITE NAME:	Round cairn 790 metres west of Smithy Strip, Ilder	ton	
DESIGNATION:	Scheduled Monument	LIST ENTRY NUMBER:	1016248
CONDITION:	Generally unsatisfactory with major localised problems	TREND:	Unknown
PRINCIPAL VULNERABILITY:	Forestry	NEW ENTRY?:	No
OWNER TYPE:	Private	CONTACT:	Kate Wilson 0191 269 1221
SITE NAME:	Bran's Walls Romano-British enclosed settlements, 400m SSE of Kielder Head, Kielder		
DESIGNATION:	Scheduled Monument	LIST ENTRY NUMBER:	1009670
CONDITION:	Extensive significant problems	TREND:	Declining
PRINCIPAL VULNERABILITY:	Bracken	NEW ENTRY ?:	Yes
OWNER TYPE:	Government or agency	CONTACT:	Kate Wilson 0191 269 1221
SITE NAME:	Kershope Castle, Kielder		
DESIGNATION:	Scheduled Monument	LIST ENTRY NUMBER:	1018956
CONDITION:	Extensive significant problems	TREND:	Improving
PRINCIPAL VULNERABILITY:	Forestry	NEW ENTRY?:	No
OWNER TYPE:	Government or agency	CONTACT:	Sara Rushton 0191 269 1222
SITE NAME:	Romano-British enclosed settlement, 720m north e	east of Catcleugh, K	Kielder
DESIGNATION:	Scheduled Monument	LIST ENTRY NUMBER:	1009669
CONDITION:	Generally unsatisfactory with major localised problems	TREND:	Declining
PRINCIPAL VULNERABILITY:	Bracken	NEW ENTRY ?:	Yes
OWNER TYPE:	Government or agency	CONTACT:	Sara Rushton 0191 269 1222
SITE NAME:	Kyloe camp, Kyloe		
DESIGNATION:	Scheduled Monument	LIST ENTRY NUMBER:	1006479
CONDITION:	Generally satisfactory but with significant localised problems	TREND:	Stable
PRINCIPAL VULNERABILITY:	Bracken	NEW ENTRY ?:	Yes
OWNER TYPE:	Private	CONTACT:	Kate Wilson 0191 269 1221
SITE NAME:	Earthwork 370 yards (340 metres) east of Low Ste	ad, Lowick	
DESIGNATION:	Scheduled Monument	LIST ENTRY NUMBER:	1006529
CONDITION:	Generally unsatisfactory with major localised problems	TREND:	Declining
PRINCIPAL VULNERABILITY:	Scrub/tree growth	NEW ENTRY?:	No
OWNER TYPE:	Private	CONTACT:	Kate Wilson 0191 269 1221
SITE NAME:	Newminster Abbey, Mitford Road, Morpeth		
DESIGNATION:	Scheduled Monument and Listed Building grade II	LIST ENTRY NUMBER:	1006563 and 1155952
CONDITION:	Generally unsatisfactory with major localised problems	TREND:	Declining
PRINCIPAL VULNERABILITY:	Scrub/tree growth	NEW ENTRY?:	No
OWNER TYPE:	Private	CONTACT:	Sara Rushton 0191 269 1222

PRIORITY CATEGORIES

Immediate risk of further rapid deterioration or loss of fabric; no А

- Immediate risk of further rapid deterioration or loss of fabric; solution agreed but not yet В
- implemented. C Slow decay; no solution agreed.

 D Slow decay; solution agreed but F not yet implemented.
 E Under repair or in fair to good repair, but no user identified; or under threat of vacancy with no obvious new user (applicable only to buildings capable of beneficial use) use).

Repair scheme in progress and (where applicable) end use or user identified; or functionally redundant buildings with new use agreed but not yet implemented.

NOTE Last year's priority category is shown in brackets (otherwise, New Entry is noted).

- CA Conservation Area LB Listed Building LPA Local Planning Authon NP National Park RPG Registered Park and 0 SM Scheduled Monumen UA Unitary Authority WHS World Heritage Site Conservation Area Listed Building Local Planning Authority National Park Registered Park and Garden Scheduled Monument

Constraint Product Generally unsatisfactory with major localised problems New York YM Deckining MIRECARL VURREAUTY Schuld Chrie growth New York YM No MIRECARL VURREAUTY Schuld Monument UST ENTRY MUMERA Didd Schuld Schuld Monument UST ENTRY MUMERA Didd Schuld Management CORRACTION Schuld Monument UST ENTRY MUMERA Didd Schuld CORRACTION Schuld Monument UST ENTRY MUMERA No CORRACTION Generally statisfactory but with significant localised problems newsis Outlact: Kate Wilson 0191 269 1221 Statisfactory With major localised problems newsis Outlact: Kate Wilson 0191 269 1221 Statisfactory With major localised problems newsis Outlact: Kate Wilson 0191 269 1221 Statisfactory With major localised problems newsis Outlact: Kate Wilson 0191 269 1221 Statisfactory With major localised problems newsis Outlact: Kate Wilson 0191 269 1221 Statisfactory With major localised problems newsis No No COMMAR TWE. Cairrn	SITE NAME:	Camp in Oakwood, south east of Plenmeller village	e, Plenmeller with V	Whitfield	
problems problems problems problems problems President VULEXABLITE Scrub/tree growth No Desident VULEXABLITES Scrub/tree growth CONTACT. Tom Cledhill 0191 269 1203 STET MARS Elisnook round barrow, 175 metres north east of Heiferlaw Bridge, Remulation 1006564 Desident VULEXABLITES Scheduled Monument List DATER MURSKE 1006564 CONTACT Forestry No 1006564 CONTACT Forestry No 1006564 CONTACT Forestry No 101286 CONTACT Forestry No 101286 CONTACT Scheduled Monument List DATER MURSKE 1011286 CONTACT Generally unsatificatory with major localised problems Declining Declining Scheduled Monument List MURS MURSKE Kate Vilson 0191 269 1221 10180000000000000000000000000000000000	DESIGNATION:	Scheduled Monument	LIST ENTRY NUMBER:	1006484	
Conversion Private Conversion Conversion Conversion NUMENAME Elsnock round barrow, I75 metres north east of Heiferlaw Bridge, Reminiter 1006564 DEBIGNATION: Scheduled Monument Ist ENTRY NUMBER 1006564 DEBIGNATION: Generally statisfactory but with significant localised previous reevo Stable MIRICARY VULNEMARTITY: Forestry No No DEMINITY: Forestry No No State Wilson 0191 269 1221 State Wilson 0191 269 1221 State Wilson 0191 269 1221 State Addued Monument Ist ENTRY NUMBER Declining Declining State Addued Monument Ist ENTRY NUMBER Declining Declining State Addued Monument Ist ENTRY NUMBER 1008757 Declining State Addued Monument Ist ENTRY NUMBER 1008757 Declining State Generally statisfactory with major localised problems Indenovertics: Kate Wilson 0191 269 1221 State Generally unsatisfactory with major localised problems Indenovertics: No State Generally statisfactory with major localised problems Indenovertics:	CONDITION:		TREND:	Declining	
Constrained Elsnook round barrow, 175 metres north east of Heirraw Bridge, Remington Descavation Scheduled Monument Ist ENTER NUMBER D06554 Consonnon Generally satisfactory but with significant localised problems New Dattwin No Sensed Consonnon Forestry New Dattwin No OWNERT THE Forestry New Dattwin No Sensed Consonnon Cain 210m north-east of Weschills Farm, Rothbury Kate Wilson 0191 269 1221 Statt Marke Cain 210m north-east of Weschills Farm, Rothbury Declining Descavation Scheduled Monument Ist ENTER NUMBER 1011286 Connon Generally unsatisfactory with major localised mero. Declining Reackern Multipatie Now Dattwin Scheduled Monument ust ENTER NUMBER 1008757 Connonon Generally unsatisfactory with major localised mero Carr. Kate Wilson 0191 269 1221 Status Markan Scheduled Monument ust ENTER NUMBER 1008757 Connonon Generally unsatisfactory with major localised mero Water No Scheduled Monument ust	PRINCIPAL VULNERABILITY:	Scrub/tree growth	NEW ENTRY?:	No	
Designation:Scheduled MonumentUST ENTRY NUMBER:1006564concurrion:Generally statisfactory but with significant localised problemsTREND:StableREND:ForestryNoconcurrion:PrivateCONTACT:Kate Wilson 0191 269 1221concurrion:Cain 210m north-east of Westhills Farm, RothburyUSTENTRY NUMBER:1011286concurrion:Cenerally unsatisfactory with major localised problemsTREND:Decliningconcurrion:Generally unsatisfactory with major localised problemsTREND:Yesconcurrion:Generally unsatisfactory with major localised problemsTREND:Vesconcurrion:Generally unsatisfactory with major localised problemsTREND:Vesconcurrion:Generally unsatisfactory with major localised problemsTREND:Vesconcurrion:Cainr. 900 metres north east of Old Rothbury hill/ret NUMBER:1008757concurrion:Generally unsatisfactory with major localised problemsTREND:Noconcurrion:Generally unsatisfactory with major localised problemsTREND:Noconcurrion:Concurrion:Concurrion:Noconcurrion:Generally unsatisfactory with major localised problemsTREND:Noconcurrion:Concurrion:Concurrion:Noconcurrion:Concurrion:Stabelele MonumentUSI: ENTRY NUMBER:Noconcurrion:Concurrion:Stabelele MonumentUSI: ENTRY NUMBER:Noconcurrion:Concurrion:<	OWNER TYPE:	Private	CONTACT:	Tom Gledhill 0191 269 1203	
ControllineGenerally satisfactory but with significant localised problemsTartic:StableRENORTAL VILNERABLITYForestryNoCOWNECT TYCKate Wilson 0191 269 1221STEINAMECairr 210m north-east of Westhills Farm, RothouryInternational Cairr 200CONTACTScheduled MonumentISTE INTRY NUMBER[01286CONTACTScheduled MonumentISTE INTRY NUMBER[01286CONTACTBrackenNew ENTRYYesCONTACTBrackenNew ENTRYYesCONTACTBrackenISTE INTRY NUMBER[008757CONTACTScheduled MonumentISTE INTRY NUMBER[008757CONTACTGenerally unsatisfactory with major localised problemsRENONoCONTACTGenerally unsatisfactory with major localised problemsRENONoCONTACTForestry NUMBER[008757NoCONTACTProteContactNoCONTACTProteProteNoCONTACTProteProteNoCONTACTProteProteNoCONTACTProteNoCONTACTNoCONTACTProteNoCONTACTProteNoCONTACTProteNoCONTACTProteNoCONTACTProteNoCONTACTProteNoCONTACTProteNoCONTACTProteNoCONTACTProteNoCONTACT <td< td=""><td>SITE NAME:</td><td colspan="4">Ellsnook round barrow, 175 metres north east of Heiferlaw Bridge, Rennington</td></td<>	SITE NAME:	Ellsnook round barrow, 175 metres north east of Heiferlaw Bridge, Rennington			
Decidencial problems Function Statute PRINCIPAL VULNER/ABUTY: Forestry Note Note Note PRINCIPAL VULNER/ABUTY: Private CONTACT: Kate Wilson 0191 269 1221 STET NAME: Cairn 210m north-east of Westhills Farm, Rothbury Declining STET NAME: Cairn 210m north-east of Westhills Farm, Rothbury Declining OWNERD VULNER/ABUTY: Bracken Note Declining PRINCIPAL VULNER/ABUTY: Bracken Note Declining PRINCIPAL VULNER/ABUTY: Bracken Note TERNO: Kate Wilson 0191 269 1221 STET NAME: Cairn, 900 metres north east of Old Rothbury hillfort, Rothbury Version 0191 269 1221 Steto 008757 STET NAME: Cairn, 900 metres north east of Old Rothbury hillfort, Rothbury No No STET NAME: Cairn, 900 metres north east of Old Rothbury hillfort, Rothbury No No STET NAME: Cairn, 900 metres north east of Old Rothbury hillfort, Rothbury No No STET NAME: Old Rothbury multivallate hillfort and cairnfield, Rothbury No No STET N	DESIGNATION:	Scheduled Monument	LIST ENTRY NUMBER:	1006564	
OWNER TYPEPrivateCONTACT:Kate Wilson 0191 269 1221DESIGNATION:Caim 210m north-east of Weshills Farm, Rothburg1011266DESIGNATION:Scheduled MonumentUS1 ENTRY NUMBER:1011266CONDITION:Generally unsatisfactory with major localised problemsmeNo:DecliningRENCIPAL VULNERABULTY:BrackenNEW ENTRY:YesPrivateCoNTACT:Kate Wilson 0191 269 1221CONTACT:Caim, 900 metres north east of Old Rothbury hilfort:Kate Wilson 0191 269 1221DESIGNATION:Scheduled MonumentLET ENTRY NUMBER:1008757CONDITION:Generally unsatisfactory with major localised problemsmeNo:WorknownCONDITION:Generally unsatisfactory with major localised problemsmeNo:NovCONDITION:Generally unsatisfactory with major localised 	CONDITION:		TREND:	Stable	
Still NAME: Cairn 210m north-east of Westhills Farm, Rothbury Ust ENTRY NUMBER 1011286 DEBIGNATION: Scheduled Monument LIST ENTRY NUMBER 1011286 Decilining DEBIGNATION: Generally unsatisfactory with major localised problems REND. Mex ENTRY: Pecilining REINCRAL VULNERABUTY: Bracken New ENTRY: Yes OWNER TYPE: Oritikation 2000 metres north east of OId Rothbury hill/struct. REINCRAL: No STRENAME: Cairn, 900 metres north east of OId Rothbury hill/struct. No No CONDITION: Scheduled Monument LIST ENTRY NUMBER: 1008757 DEGISMATION: Scheduled Monument No No CONDITION: Private CONTACT: No OWNER TYPE: Private CONTACT: No OWNER TYPE: OId Rothbury multivallate hillfort and cairnfield, RUTRY NUMBER: ID11616 CONTACT: Scheduled Monument, WEIS ID11269 1221 ID11616 CONTACT: Private CONTACT: No ID11269 1221 DEGISMATION: Scheduled Monument, WHS	PRINCIPAL VULNERABILITY:	Forestry	NEW ENTRY?:	No	
Descrivation Scheduled Monument UST ENTRY NUMBER [011286 CONDITION: Generally unsatisfactory with major localised problems TREND: Declining BRINDIALULINERABILITY: Bracken NEW ENTRY: Yes OWNER TYPE: Private CONTACT: Kate Wilson 0191 269 1221 STE NAME: Cairn, 900 metres north east of Old Rothbury hillfort. Kate Wilson 0191 269 1221 DESIGNATION: Scheduled Monument UST ENTRY NUMBER: 1008757 CONTRON: Scheduled Monument UST ENTRY NUMBER: 1008757 CONTRON: Scheduled Monument UST ENTRY NUMBER: 1008757 CONDITION: Generally unsatisfactory with major localised problems TREND: Unknown STE NAME: Old Rothbury multivallate hillfort and cairnfield, Rothury: No STE NAME: Old Rothbury multivallate hillfort and cairnfield, Rothury: No Ste Budled Monument UST ENTRY NUMBERE 1011616 CONDITION: Extensive significant problems TREND: Improving Ste Budled Monument, WHS UST ENTRY NUMBER: 101621 Sconthodult	OWNER TYPE:	Private	CONTACT:	Kate Wilson 0191 269 1221	
CONDITION:Generally unsatisfactory with major localised problemsTREND:DecliningRRINCRAL VULNERABUTY:BrackenNEW BYTRY:YesOWNER TYPE:PrivateCONTACT:Kate Wilson 0191 269 1221STETMATE:Cairn, 900 metres north east of OId Rothbury hillfort:Kothwares1008757DESIGNATION:Scheduled MonumentLIST ENTRY NUMERS:1008757CONTOTION:Generally unsatisfactory with major localised problemsTREND:UnknownRRINCPAL VULNERABUTY:Plant growthNEW ENTRY:NoOWNER TYPE:Old Rothbury multivallate hillfort and cairnfield, ROTT:Kate Wilson 0191 269 1221STETMATE:Old Rothbury multivallate hillfort and cairnfield, ROTT:Kate Wilson 0191 269 1221STETMATE:Old Rothbury multivallate hillfort and cairnfield, ROTT:ImprovingRINCPAL VULNERABUTY:PrivateCONTACT:Kate Wilson 0191 269 1221STETMATE:Old Rothbury multivallate hillfort and cairnfield, ROTT:ImprovingRINCPAL VULNERABUTY:PrivateCONTACT:Kate Wilson 0191 269 1221STETMATE:Descinstry in growthNEW ENTRY:NoOWNER TYPE:PrivateCONTACT:Kate Wilson 0191 269 1221STETMATE:PrivateCONTACT:Kate Wilson 0191 269 1221STETMATE:PrivateCONTACT:Kate Wilson 0191 269 1221STETMATE:PrivateCONTACT:Kate Wilson 0191 269 1221STETMATE:PrivateCONTACT:Kate Wilson 0191 269 1221STETMATE:PrivateCONT	SITE NAME:	Cairn 210m north-east of Westhills Farm, Rothbur	гу –		
problemsproblemsDetuningPRINCIPAL VOLUMERABILITY:BrackenNEW ENTRY:YesOWNER TYPE:PrivateCONTACT:Kate Wilson 0191 269 1221STE NAME:Cairn, 900 metres north east of Old Rothbury hillfort.RothuryI008757DESIGNATION:Scheduled MonumentUST ENTRY NUMBER:1008757CONDITION:Generally unsatisfactory with major localised problemsTREND:UnknownPRINCIPAL VOLNERABILITY:Plant growthNEW ENTRY:NoOWNER TYPE:PrivateCONTACT:Kate Wilson 0191 269 1221STE NAME:Old Rothbury multivallate hillfort and cairnfield, Rothbury:NoOWNER TYPE:PrivateCONTACT:Kate Wilson 0191 269 1221STE NAME:Old Rothbury multivallate hillfort and cairnfield, Rothbury:NoOWNER TYPE:PrivateCONTACT:Kate Wilson 0191 269 1221Stetensive significant problemsTREND:ImprovingPRINCIPAL VULNIRABILITY:Plant growthNEW ENTRY:NoOWNER TYPE:PrivateConTACT:Kate Wilson 0191 269 1221Stetensive significant problemsTREND:ImprovingStetensive significant problemsStetensive significant problemsISTENTER' NUMBER:TE NAME:The vallum between Oatens Bank, Harlow Hill, and Whitte Dene Watter ourse in wall mile 16, StamfordhanDESIGNATION:Scheduled Monument, WHSUSTENTRY: NUMBER:OONTACT:REND:UnknownRIENDARIE:PrivateCONTACT:RIENDARIE:Private<	DESIGNATION:	Scheduled Monument	LIST ENTRY NUMBER:	1011286	
OWNER TYPEPrivateCONTACT:Kate Wilson 0191 269 1221STE NAME:Caim, 900 metres north east of Old Rothbury hillfort: Rothbury1008757DEBIGNATION:Scheduled MonumentUSE ENTRY NUMBER:1008757CONDITION:Generally unsatisfactory with major localised problemsTREND:UnknownRRINCIPAL VULNERABILITY:Plant growthNEW ENTRY:NoOWNER TYPE:Old Rothbury multivallate hillfort and caimfield, ROTTACT:Kate Wilson 0191 269 1221DESIGNATION:Scheduled MonumentUST ENTRY NUMBER:1011616CONDITION:Extensive significant problemsINEW ENTRY:NoOWNER TYPE:PrivateCONTACT:Kate Wilson 0191 269 1221CONDITION:Extensive significant problemsINEW ENTRY:NoOWNER TYPE:PrivateCONTACT:Kate Wilson 0191 269 1221CONDITION:Extensive significant problemsINEW ENTRY:NoOWNER TYPE:PrivateCONTACT:Kate Wilson 0191 269 1221DESIGNATION:Scheduled Monument, WHSUST ENTRY NUMBER:101621CONDITION:Extensive significant problemsINEND:UnknownDESIGNATION:Scheduled Monument, WHSUST ENTRY NUMBER:101621CONDITION:Extensive significant problemsINEND:NoDESIGNATION:Cond 27, WallNEW ENTRY:NoCONDITION:Extensive significant problemsINEND:INEND:DESIGNATION:Scheduled Monument, WHSUST ENTRY NUMBER:101621CONDITION	CONDITION:		TREND:	Declining	
STRE NAME: Cainn, 900 metres north east of Old Rothbury hillfort. Nothing DESIGNATION: Scheduled Monument UST ENTRY NUMBER 1008757 CONDITION: Generally unsatisfactory with major localised problems REND: Unknown RINCIPAL VULNERABILITY: Plant growth NEW ENTRY: No OWNER TYPE: Old Rothbury multivallate hillfort and cainfield, SULFERTRY NUMBER: 1011616 CONDITION: Scheduled Monument UST ENTRY NUMBER: 1011616 CONDITION: Scheduled Monument UST ENTRY NUMBER: 1011616 CONDITION: Scheduled Monument UST ENTRY NUMBER: 1011616 CONDITION: Extensive significant problems INEW ENTRY: No OWNER TYPE: Private CONTACT: Kate Wilson 0191 269 1221 STE NAME: The vallum between Oatens Bank, Harlow Hill, and Wittee Dene Wettreursurse in wall mile 16, Stamfordhan DESIGNATION: Scheduled Monument, WHS UST ENTRY NUMBER: 1010621 CONDITION: Extensive significant problems TREND: Unknown No DESIGNATION: Scheduled Monument, WHS UST ENTRY NUMBER: 101062	PRINCIPAL VULNERABILITY:	Bracken	NEW ENTRY?:	Yes	
Descenation Scheduled Monument List ENTRY NUMBER 1008757 CONDITION: Generally unsatisfactory with major localised problems TREND: Unknown RRINCIPAL VULNERABILITY: Plant growth NEW ENTRY: No OWNER TYPE: Old Rothbury multivallate hillfort and caimfield, Rothury Kate Wilson 0191 269 1221 STEE NAME: Old Rothbury multivallate hillfort and caimfield, Rothury NUMBER Inproving DESIGNATION: Scheduled Monument LIST ENTRY NUMBER 101616 CONDITION: Extensive significant problems TREND: Improving RRINCIPAL VULNERABILITY: Plant growth NEW ENTRY: No OWNER TYPE: Private CONTACT: Kate Wilson 0191 269 1221 STEE NAME: The vallum between Oatens Bank, Harlow Hill, ad WITY: NUMBER: 1010621 DESIGNATION: Scheduled Monument, WHS LIST ENTRY: NUMBER: 1010621 CONDITION: Extensive significant problems TREND: Unknown RRINCIPAL VULNERABILITY: Arable ploughing No No OWNER TYPE: Private CONTACT: Mike Collins 0191	OWNER TYPE:	Private	CONTACT:	Kate Wilson 0191 269 1221	
CONDITION:Generally unsatisfactory with major localised problemsTREND:UnknownREINCIPAL VULNERABILITY:Plant growthNEW ENTRY:NoOWNER TYPE:PrivateCONTACT:Kate Wilson 0191 269 1221DESIGNATION:Old Rothbury multivallate hillfort and cairnfield, RothardUST ENTRY NUMBER1011616CONDITION:Scheduled MonumentUST ENTRY NUMBER1011616CONDITION:Extensive significant problemsTREND:ImprovingPRINCIPAL VULNERABILITY:Plant growthNew ENTRY:NoOWNER TYPE:PrivateCONTACT:Kate Wilson 0191 269 1221STE NAME:The vallum between Oatens Bank, Harlow Hill, and Whittle Dene Wetzerourse in wall mile 16, StamfordhanDESIGNATION:Scheduled Monument, WHSUST ENTRY NUMBER1010621CONDITION:Extensive significant problemsTREND:UnknownRRINCIPAL VULNERABILITY:Arable ploughingNEW ENTRY:NoOWNER TYPE:PrivateCONTACT:Mike Collins 0191 269 1221CONDITION:Extensive significant problemsTREND:UnknownRRINCIPAL VULNERABILITY:Arable ploughingNEW ENTRY:NoOWNER TYPE:PrivateCONTACT:Mike Collins 0191 269 1212STE NAME:Scheduled Monument, WHSUST ENTRY NUMBER:101621CONDITION:Scheduled Monument, WHSUST ENTRY NUMBER:101621STE NAME:Scheduled Monument, WHSUST ENTRY NUMBER:1018581DESIGNATION:Scheduled Monument, WHSUST ENTRY NU	SITE NAME:	Cairn, 900 metres north east of Old Rothbury hillf	ort, Rothbury		
ContentionproblemsNetworkChindownPRINCIPAL VULNERABILITY:Plant growthNew ENTRY:NoOWNER TYPE:PrivateCONTACT:Kate Wilson 0191 269 1221STE NAME:Old Rothbury multivallate hillfort and cainfield, RothuryKate Wilson 0191 269 1221DESIGNATION:Scheduled MonumentLIST ENTRY NUMBER:1011616CONDITION:Extensive significant problemsTREND:ImprovingPRINCIPAL VULNERABILITY:Plant growthNew ENTRY:NoOWNER TYPE:PrivateCONTACT:Kate Wilson 0191 269 1221STE NAME:The vallum between Oatens Bank, Harlow Hill, and Whittle Dene Wattrourse in wall mile 16, StamfordhanDESIGNATION:Scheduled Monument, WHSLIST ENTRY NUMBER:1010621CONDITION:Extensive significant problemsTREND:UnknownRINCIPAL VULNERABILITY:Arable ploughingNEW ENTRY:NoOWNER TYPE:PrivateCONTACT:Wilsc Collins 0191 269 1212CONDITION:Extensive significant problemsTREND:UnknownRINCIPAL VULNERABILITY:Arable ploughingNEW ENTRY:NoOWNER TYPE:PrivateCONTACT:Wilsc Collins 0191 269 1212STE NAME:Scheduled Monument, WHSLIST ENTRY NUMBER:NoOWNER TYPE:PrivateCONTACT:NoSTE NAME:Scheduled Monument, WHSLIST ENTRY NUMBER:NoSTE NAME:Scheduled Monument, WHSLIST ENTRY NUMBER:NoSTE NAME:Scheduled Monument, WHSLIST EN	DESIGNATION:	Scheduled Monument	LIST ENTRY NUMBER:	1008757	
OWNER TYPE:PrivateCONTACT:Kate Wilson 0191 269 1221SITE NAME:Old Rothbury multivallate hillfort and cairnfield, ROUTInprovingDESIGNATION:Scheduled MonumentUIST ENTRY NUMBER:1011616CONDITION:Extensive significant problemsTREND:ImprovingRINCIPAL VULNERABILITY:Plant growthNEW ENTRY:NoOWNER TYPE:PrivateCONTACT:Kate Wilson 0191 269 1221SITE NAME:The vallum between Oatens Bank, Harlow Hill, and Wittle Dene	CONDITION:		TREND:	Unknown	
STEE NAME: Old Rothbury multivallate hillfort and cairnfield, Rothury DESIGNATION: Scheduled Monument UST ENTRY NUMBER: [0]1616 CONDITION: Extensive significant problems TREND: Improving PRINCIPAL VULNERABILITY: Plant growth NEW ENTRY: No OWNER TYPE: Private CONTACT: Kate Wilson 0191 269 1221 STEE NAME: The vallum between Oatens Bank, Harlow Hill, and V-hittle Dene V-trecourse in wall mile 16, Stamfordhan DESIGNATION: Scheduled Monument, WHS UST ENTRY NUMBER: [0]10621 CONDITION: Extensive significant problems ISTE ENTRY NUMBER: [0]10621 CONDITION: Scheduled Monument, WHS UST ENTRY NUMBER: [0]10621 CONDITION: Extensive significant problems NEW ENTRY: No STEE NAME: Hadrian's Wall and vallum between St Oswald's Contact: Nike Collins 0191 269 1212 STEE NAME: Hadrian's Wall and vallum between St Oswald's Contact: [0]10858] DESIGNATION: Scheduled Monument, WHS LST ENTRY NUMBER: [0]10858] STEE NAME: Hadrian's Wall and vallum between St Oswald's Contact: [0]10858] Streame: Scheduled Monument,	PRINCIPAL VULNERABILITY:	Plant growth	NEW ENTRY?:	No	
DESIGNATION: Scheduled Monument LIST ENTRY NUMBER: 1011616 CONDITION: Extensive significant problems TREND: Improving PRINCIPAL VULNERABILITY: Plant growth NEW ENTRY: No OWNER TYPE: Private CONTACT: Kate Wilson 0191 269 1221 STE NAME: The vallum between Oatens Bank, Harlow Hill, and Whittle Dene Wetourse in wall mile 16, Stamfordhar DESIGNATION: Scheduled Monument, WHS LIST ENTRY NUMBER: 1010621 CONDITION: Extensive significant problems TREND: Unknown PRINCIPAL VULNERABILITY: Arable ploughing NEW ENTRY: No OWNER TYPE: Private CONTACT: Mike Collins 0191 269 1212 STE NAME: Hadrian's Wall and vallum between St Oswald's CONTACT: Mike Collins 0191 269 1212 STE NAME: Scheduled Monument, WHS LIST ENTRY NUMBER: 1018581 DESIGNATION: Scheduled Monument, WHS LIST ENTRY NUMBER: 1018581 CONDITION: Scheduled Monument, WHS LIST ENTRY NUMBER: 1018581 CONDITION: Scheduled Monument, WHS LIST ENTRY NUMBER: 1018581 CONDITION: Genenrally satisfac	OWNER TYPE:	Private	CONTACT:	Kate Wilson 0191 269 1221	
CONDITION:Extensive significant problemsTREND:ImprovingPRINCIPAL VULNERABILITY:Plant growthNeW ENTRY?:NoOWNER TYPE:PrivateCONTACT:Kate Wilson 0191 269 1221STTE NAME:The vallum between Oatens Bank, Harlow Hill, and Whittle Dene Www.ImprovingDESIGNATION:Scheduled Monument, WHSLIST ENTRY NUMBER:1010621CONDITION:Extensive significant problemsTREND:UnknownPRINCIPAL VULNERABILITY:Arable ploughingNEW ENTRY?:NoOWNER TYPE:PrivateCONTACT:Mike Collins 0191 269 1212STTE NAME:Hadrian's Wall and vallum between St Oswald's Cww.Stensive significant problemsNew ENTRY?:STE NAME:Scheduled Monument, WHSLIST ENTRY NUMBER:1018581OWNER TYPE:PrivateContact:918581DESIGNATION:Scheduled Monument, WHSLIST ENTRY NUMBER:1018581CONDITION:Scheduled Monument, WHSLIST ENTRY NUMBER:1018581DESIGNATION:Scheduled Monument, WHSLIST ENTRY NUMBER:1018581CONDITION:Scheduled Monument, WHSLIST ENTRY NUMBER:1018581CONDITION:Scheduled Monument, WHSLIST ENTRY NUMBER:1018581CONDITION:Scheduled Monument, WHSLIST ENTRY NUMBER:1018581CONDITION:Scheduled Monument, WHSLIST ENTRY NUMBER:1018581CONDITION:Metal detecting - unlicensedNEW ENTRY?:No	SITE NAME:	Old Rothbury multivallate hillfort and cairnfield, Ro	othbury		
PRINCIPAL VULNERABILITY: Plant growth NEW ENTRY?: No OWNER TYPE: Private CONTACT: Kate Wilson 0191 269 1221 SITE NAME: The vallum between Oatens Bank, Harlow Hill, and Whittle Dene Watercourse in wall mile 16, Stamfordhar DESIGNATION: Scheduled Monument, WHS LIST ENTRY NUMBER: 1010621 CONDITION: Extensive significant problems TREND: Unknown PRINCIPAL VULNERABILITY: Arable ploughing NEW ENTRY?: No OWNER TYPE: Private CONTACT: Wike Collins 0191 269 1212 SITE NAME: Hadrian's Wall and vallum between St Oswald's Cottages, east of Brunt Gate and the North Tyne in wall SITE NAME: Scheduled Monument, WHS LIST ENTRY NUMBER: 1018581 SITE NAME: Hadrian's Wall and vallum between St Oswald's Cottages, east of Brunt Gate and the North Tyne in wall DESIGNATION: Scheduled Monument, WHS LIST ENTRY NUMBER: 1018581 CONDITION: Scheduled Monument, WHS LIST ENTRY NUMBER: 1018581 Improving CONDITION: Generally satisfactory but with significant localised problems TREND: Improving CONDITION: Generally satisfactory but with significant localised problems No	DESIGNATION:	Scheduled Monument	LIST ENTRY NUMBER:	1011616	
OWNER TYPE:PrivateCONTACT:Kate Wilson 0191 269 1221STE NAME:The vallum between Oatens Bank, Harlow Hill, and Whittle Dene Wetterse in wall mile 16, StamfordhanDESIGNATION:Scheduled Monument, WHSIIST ENTRY NUMBER:1010621CONDITION:Extensive significant problemsTREND:UnknownPRINCIPAL VULNERABILITY:Arable ploughingNEW ENTRY?:NoOWNER TYPE:PrivateCONTACT:Mike Collins 0191 269 1212SITE NAME:Hadrian's Wall and vallum between St Oswald's Contact:Generally satisfactory but with significant localised problemsIIST ENTRY NUMBER:1018581DESIGNATION:Scheduled Monument, WHSIIST ENTRY NUMBER:1018581ImprovingCONDITION:Generally satisfactory but with significant localised problemsTREND:ImprovingRINCIPAL VULNERABILITY:Metal detecting - unlicensedNEW ENTRY?:No	CONDITION:	Extensive significant problems	TREND:	Improving	
STEE NAME: The value between Oatens Bank, Harlow Hill, and Whitle Dene Watter Durse in wall mile 16, Stamford Marlo DESIGNATION: Scheduled Monument, WHS LIST ENTRY NUMBER 1010621 CONDITION: Extensive significant problems TREND: Unknown PRINCIPAL VULNERABILITY: Arable ploughing NEW ENTRY?: No OWNER TYPE: Private CONTACT: Mike Collins 0191 269 1212 SITE NAME: Scheduled Monument, WHS LIST ENTRY NUMBER 1018581 DESIGNATION: Scheduled Monument, WHS LIST ENTRY NUMBER Mike Collins 0191 269 1212 SITE NAME: Scheduled Monument, WHS LIST ENTRY NUMBER 1018581 DESIGNATION: Scheduled Monument, WHS LIST ENTRY NUMBER 1018581 CONDITION: Metal detecting - unlicensed NEW ENTRY: No	PRINCIPAL VULNERABILITY:	Plant growth	NEW ENTRY?:	No	
DESIGNATION:Scheduled Monument, WHSLIST ENTRY NUMBER:1010621CONDITION:Extensive significant problemsTREND:UnknownPRINCIPAL VULNERABILITY:Arable ploughingNEW ENTRY?:NoOWNER TYPE:PrivateCONTACT:Mike Collins 0191 269 1212SITE NAME:Hadrian's Wall and vallum between St Oswald's Contact:Generally satisfactory but with significant localised problemsINST ENTRY NUMBER:1018581CONDITION:Generally satisfactory but with significant localised problemsINEND:ImprovingPRINCIPAL VULNERABILITY:Metal detecting - unlicensedNEW ENTRY?:No	OWNER TYPE:	Private	CONTACT:	Kate Wilson 0191 269 1221	
CONDITION:Extensive significant problemsTREND:UnknownPRINCIPAL VULNERABILITY:Arable ploughingNEW ENTRY?:NoOWNER TYPE:PrivateCONTACT:Mike Collins 0191 269 1212stre NAME:Hadrian's Wall and vallum between St Oswald's C-sest of Bru-sest of Bru-se	SITE NAME:	The vallum between Oatens Bank, Harlow Hill, and	d Whittle Dene Wa	atercourse in wall mile 16, Stamfordhan	
PRINCIPAL VULNERABILITY: Arable ploughing NEW ENTRY?: No OWNER TYPE: Private CONTACT: Mike Collins 0191 269 1212 SITE NAME: Hadrian's Wall and vallum between St Oswald's Cottages, east of Brutor Gate and the North Tyne in wall DESIGNATION: Scheduled Monument, WHS LIST ENTRY NUMBER: 1018581 CONDITION: Generally satisfactory but with significant localised problems TREND: Improving PRINCIPAL VULNERABILITY: Metal detecting - unlicensed NEW ENTRY?: No	DESIGNATION:	Scheduled Monument, WHS	LIST ENTRY NUMBER:	1010621	
OWNER TYPE:PrivateCONTACT:Mike Collins 0191 269 1212SITE NAME:Hadrian's Wall and vallum between St Oswald's Contractive sease of Brutter Stress east of Brutter	CONDITION:	Extensive significant problems	TREND:	Unknown	
SITE NAME: Hadrian's Wall and vallum between St Oswald's Cottages, east of Brutor Gate and the North Tyne in wall DESIGNATION: Scheduled Monument, WHS LIST ENTRY NUMBER: 1018581 CONDITION: Generally satisfactory but with significant localised problems TREND: Improving PRINCIPAL VULNERABILITY: Metal detecting - unlicensed NEW ENTRY?: No	PRINCIPAL VULNERABILITY:	Arable ploughing	NEW ENTRY?:	No	
Initiation and states an	OWNER TYPE:	Private	CONTACT:	Mike Collins 0191 269 1212	
CONDITION:Generally satisfactory but with significant localised problemsTREND:ImprovingPRINCIPAL VULNERABILITY:Metal detecting - unlicensedNEW ENTRY?:No	SITE NAME:		ottages, east of Bru	nton Gate and the North Tyne in wall	
problems Includition Improving PRINCIPAL VULNERABILITY: Metal detecting - unlicensed NEW ENTRY?: No	DESIGNATION:	Scheduled Monument, WHS	LIST ENTRY NUMBER:	1018581	
	CONDITION:		TREND:	Improving	
OWNER TYPE: Other CONTACT: Mike Collins 0191 269 1212	PRINCIPAL VULNERABILITY:	Metal detecting - unlicensed	NEW ENTRY ?:	No	
	OWNER TYPE:	Other	CONTACT:	Mike Collins 0191 269 1212	

PRIORITY CATEGORIES

Immediate risk of further rapid deterioration or loss of fabric; no А

- Immediate risk of further rapid deterioration or loss of fabric; solution agreed but not yet В
- implemented. C Slow decay; no solution agreed.

 D Slow decay; solution agreed but F not yet implemented.
 E Under repair or in fair to good repair, but no user identified; or under threat of vacancy with no obvious new user (applicable only to buildings capable of beneficial use) use).

Repair scheme in progress and (where applicable) end use or user identified; or functionally redundant buildings with new use agreed but not yet implemented.

NOTE Last year's priority category is shown in brackets (otherwise, New Entry is noted).

- CA Conservation Area LB Listed Building LPA Local Planning Authon NP National Park RPG Registered Park and 0 SM Scheduled Monumen UA Unitary Authority WHS World Heritage Site
 - Conservation Area Listed Building Local Planning Authority National Park Registered Park and Garden Scheduled Monument

SITE NAME:	Medieval monastic sheep farm (bercaria), 550 metres north east of Whittondean Farm, Whitton and Toss			hittondean Farm, Whitton and Tosson
DESIGNATION:	Scheduled Monu	ment	LIST ENTRY NUMBER:	1011292
CONDITION:	Extensive significant problems		TREND:	Declining
PRINCIPAL VULNERABILITY:	Bracken		NEW ENTRY?:	No
OWNER TYPE:	Mixed, multiple c	owners	CONTACT:	Kate Wilson 0191 269 1221
SITE NAME:	Two round cairn	s, 590 metres and 610 metres east	of Burn Brae, Wh	itton and Tosson
DESIGNATION:	Scheduled Monu	ment	LIST ENTRY NUMBER:	1017197
CONDITION:	Generally satisfac problems	tory but with significant localised	TREND:	Unknown
PRINCIPAL VULNERABILITY:	Plant growth		NEW ENTRY?:	No
OWNER TYPE:	Private, multiple o	owners	CONTACT:	Kate Wilson 0191 269 1221
SITE NAME:	Low Chibburn m	nedieval preceptory, C16 house and	d World War II pill	box, Widdrington Village
DESIGNATION:	Scheduled Monu	ment	LIST ENTRY NUMBER:	1014679
CONDITION:	Generally unsatis problems	factory with major localised	TREND:	Declining
PRINCIPAL VULNERABILITY:	Metal detecting -	unlicensed	NEW ENTRY?:	No
OWNER TYPE:	Private		CONTACT:	Kate Wilson 0191 269 1221
	SITE NAME: DESIGNATION:	Tillmouth Park, Cornhill-on- Tweed / Duddo Registered Park and Garden	Early and late-C19 picturesque pleasure grounds and formal gardens. The picturesque walks alongside the Till, along The Dean and to the 'eye-catcher', Twizel Castle, are masked by natural woodland regeneratio	
	CONDITION:	grade II*, 11 LBs, 2 SMs Generally unsatisfactory with major localised problems	garden are in poo	ritage assets situated within the park and or condition, including ha-ha walls, garde Gothick bridge and the Henlaw Tunnel.
CIDE OF SAN	VULNERABILITY:	High		
and the second	TREND:	Declining		
) Historic England	NEW ENTRY?:	No		
	OWNER TYPE:	Local authority, multiple owners		
	LIST ENTRY NUMBER:	1001053	Contact: Chris M	layes 0191 269 1226
	SITE NAME:	Seaton Delaval, Seaton Valley		rly-C18 park and garden, partially
	DESIGNATION:	Registered Park and Garden grade II*, 20 LBs, part in CA	restored in the 1950s-60s. The house and lands designs are attributed to Sir John Vanbrugh in 1 approach avenue is deteriorating and woodland	
No.	CONDITION:	Generally satisfactory but with significant localised problems	regeneration is contraction earthworks and t	oncealing key landscape features, includ the mausoleum. Ha-ha walls and corner g damaged by scrub and tree growth, w
The second	VULNERABILITY:	Medium	areas of partial co	ollapse. A Conservation Management Pl
	TREND:	Improving	Lottery Heritage	ed. The site was awarded a National Fund grant in 2016 and major
Historic England	NEW ENTRY?:	No	conservation and	repair works are now in progress.
) Historic England	OWNER TYPE:	Charity (heritage)		
	LIST ENTRY NUMBER:	1001052	Contact: Chris M	layes 0191 269 1226

SITE NAME:	Berwick-upon-Tweed		
DESIGNATION:	Conservation Area, 264 LBs, 4 SMs	NEW ENTRY?:	No
CONDITION:	Very bad	TREND:	Improving significantly
VULNERABILITY:	Low	CONTACT:	Liz Williams (LPA) 01670 620305

PRIORITY CATEGORIES

Immediate risk of further rapid deterioration or loss of fabric; no А

- Immediate risk of further rapid deterioration or loss of fabric; solution agreed but not yet В
- implemented. C Slow decay; no solution agreed.

use).

D Slow decay; solution agreed but F not yet implemented.
 E Under repair or in fair to good repair, but no user identified; or under threat of vacancy with no obvious new user (applicable only to buildings capable of beneficial use)

Repair scheme in progress and (where applicable) end use or user identified; or functionally redundant buildings with new use agreed but not yet implemented.

NOTE Last year's priority category is shown in brackets (otherwise, New Entry is noted).

- CA Conservation Area LB Listed Building LPA Local Planning Authon NP National Park RPG Registered Park and 0 SM Scheduled Monumen UA Unitary Authority WHS World Heritage Site
 - Conservation Area Listed Building Local Planning Authority National Park Registered Park and Garden Scheduled Monument

HERITAGE AT RISK 2020 / NORTH EAST AND YORKSHIRE / NORTHUMBERLAND (UA) / NORTHUMBERLAND (NP)

SITE NAME:	Blyth Central, Blyth, Blyth		
DESIGNATION:	Conservation Area, LB grade II	NEW ENTRY?:	No
CONDITION:	Poor	TREND:	Deteriorating
VULNERABILITY:	Medium	CONTACT:	Sara Rushton 01670 620305
SITE NAME:	Hexham		
DESIGNATION:	Conservation Area, 182 LBs, RPG grade I, 2 SMs	NEW ENTRY?:	No
CONDITION:	Poor	TREND:	Deteriorating
VULNERABILITY:	Medium	CONTACT:	Sara Rushton 01670 620305
SITE NAME:	Tweedmouth, Berwick-upon-Tweed		
DESIGNATION:	Conservation Area, 18 LBs, part in SM	NEW ENTRY?:	No
CONDITION:	Very bad	TREND:	Deteriorating
VULNERABILITY:	Low	CONTACT:	Liz Williams (LPA) 01670 620305

NORTHUMBERLAND (NP)

© Historic England	SITE NAME:	Hadrian's Wall from Cockmount Hill to Walltown, Greenhead, Northumberland (UA)	Sections of unconsolidated Hadrian's Wall in Wall Miles 43, 44 and 45. Issues lie with a short section of the Wall above Walltown quarry and the remains of Wall turret 44b. Initial inspections suggest limited consolidation and capping
	DESIGNATION:	Scheduled Monument and Listed Building grade I, WHS	works would address the management issues, and initial discussions have taken place with Newcastle University about undertaking these using volunteers as part of a
	CONDITION:	Poor	Lottery-funded community project.
	OCCUPANCY:	N/A	
	PRIORITY CATEGORY:	D (D)	
	OWNER TYPE:	Private	
	LIST ENTRY NUMBER:	1017535 and 1155916	Contact: Mike Collins 0191 269 1212

SITE NAME:	Romano-British farmstead 900 metres north eas Northumberland (UA)	t of triangulation poir	nt on Gains Law, Akeld,
DESIGNATION:	Scheduled Monument, RB	LIST ENTRY NUMBER:	1017381
CONDITION:	Generally unsatisfactory with major localised problems	TREND:	Stable
PRINCIPAL VULNERABILITY:	Bracken	NEW ENTRY?:	No
OWNER TYPE:	Private	CONTACT:	Kate Wilson 0191 269 1221
SITE NAME:	Two medieval shielings on Akeld Hill, 680m WN	IW of Gleadscleugh, A	Akeld, Northumberland (UA)
DESIGNATION:	Scheduled Monument	LIST ENTRY NUMBER:	1018349
CONDITION:	Generally unsatisfactory with major localised problems	TREND:	Unknown
PRINCIPAL VULNERABILITY:	Bracken	NEW ENTRY?:	No
OWNER TYPE:	Private	CONTACT:	Tom Gledhill 0191 269 1203
SITE NAME:	Unenclosed scooped settlement on the east slop Cottages, Akeld, Northumberland (UA)	be of Harehope Hill, 7	750 metres south east of High Akeld
DESIGNATION:	Scheduled Monument, RB	LIST ENTRY NUMBER:	1014932
CONDITION:	Generally unsatisfactory with major localised problems	TREND:	Improving
PRINCIPAL VULNERABILITY:	Plant growth	NEW ENTRY?:	No
OWNER TYPE:	Private	CONTACT:	Kate Wilson 0191 269 1221

PRIORITY CATEGORIES

Immediate risk of further rapid deterioration or loss of fabric; no А

Immediate risk of further rapid deterioration or loss of fabric; solution agreed but not yet В implemented.

C Slow decay; no solution agreed.

 D Slow decay; solution agreed but F not yet implemented.
 E Under repair or in fair to good repair, but no user identified; or under threat of vacancy with no obvious new user (applicable only to buildings capable of beneficial use) use).

Repair scheme in progress and (where applicable) end use or user identified; or functionally redundant buildings with new use agreed but not yet implemented.

NOTE Last year's priority category is shown in brackets (otherwise, New Entry is noted).

ABBREVIATIONS

- CA LB LPA NP RPG SM
- Conservation Area Listed Building Local Planning Authority National Park Registered Park and Garden Scheduled Monument

UA Unitary Authority WHS World Heritage Site

SITE NAME:	Settlement 500 yards (460 metres) south west of V	White Law, Akeld /	Kirknewton, Northumberland (UA)
DESIGNATION:	Scheduled Monument	LIST ENTRY NUMBER:	1006455
CONDITION:	Generally satisfactory but with significant localised problems	TREND:	Declining
PRINCIPAL VULNERABILITY:	Bracken	NEW ENTRY?:	No
OWNER TYPE:	Private	CONTACT:	Kate Wilson 0191 269 1221
SITE NAME:	Enclosures on Meggrim's Knowe, Alnham, Northu	mberland (UA)	
DESIGNATION:	Scheduled Monument	LIST ENTRY NUMBER:	1006589
CONDITION:	Generally unsatisfactory with major localised problems	TREND:	Declining
PRINCIPAL VULNERABILITY:	Bracken	NEW ENTRY?:	No
OWNER TYPE:	Private	CONTACT:	Kate Wilson 0191 269 1221
SITE NAME:	Three cross dykes on Middle Hill, Alwinton, North	umberland (UA)	
DESIGNATION:	Scheduled Monument	LIST ENTRY NUMBER:	1007525
CONDITION:	Generally unsatisfactory with major localised problems	TREND:	Stable
PRINCIPAL VULNERABILITY:	Forestry	NEW ENTRY?:	No
OWNER TYPE:	Mixed, multiple owners	CONTACT:	Sara Rushton 0191 269 1222
SITE NAME:	Prehistoric field system and unenclosed hut circle s south west of Earlehillhead, Earle, Northumberland		ern slopes of Hart Heugh, 550 metres
DESIGNATION:	Scheduled Monument	LIST ENTRY NUMBER:	1018441
CONDITION:	Generally unsatisfactory with major localised problems	TREND:	Improving
PRINCIPAL VULNERABILITY:	Bracken	NEW ENTRY?:	No
OWNER TYPE:	Private	CONTACT:	Kate Wilson 0191 269 1221
SITE NAME:	Haltwhistle Burn Roman temporary camps 2 and 3 Northumberland (UA)	and area of cord r	ig cultivation, Haltwhistle,
DESIGNATION:	Scheduled Monument, WHS	LIST ENTRY NUMBER:	1010946
CONDITION:	Generally satisfactory but with significant localised problems	TREND:	Stable
PRINCIPAL VULNERABILITY:	Stock erosion - moderate	NEW ENTRY?:	No
OWNER TYPE:	Charity (heritage)	CONTACT:	Mike Collins 0191 269 1212
SITE NAME:	Cross dyke, south of Campville, Harbottle, Northu	ımberland (UA)	
DESIGNATION:	Scheduled Monument	LIST ENTRY NUMBER:	1011396
CONDITION:	Generally unsatisfactory with major localised problems	TREND:	Declining
PRINCIPAL VULNERABILITY:	Plant growth	NEW ENTRY?:	No
OWNER TYPE:	Government or agency	CONTACT:	Kate Wilson 0191 269 1221
SITE NAME:	Hadrian's Wall and associated features between th of milecastle 36 in wall miles 34, 35 and 36, Haydo	e boundary east of n / Simonburn / Bar	turret 34a and the field boundary we don Mill, Northumberland (UA)
DESIGNATION:	Scheduled Monument, WHS	LIST ENTRY NUMBER:	1010964
CONDITION:	Generally satisfactory but with significant localised problems	TREND:	Stable
PRINCIPAL VULNERABILITY:	Animal burrowing - moderate	NEW ENTRY?:	No
OWNER TYPE:	Mixed, multiple owners	CONTACT:	Mike Collins 0191 269 1212

PRIORITY CATEGORIES

Immediate risk of further rapid deterioration or loss of fabric; no А

Immediate risk of further rapid deterioration or loss of fabric; solution agreed but not yet В

implemented. C Slow decay; no solution agreed.

 D Slow decay; solution agreed but F not yet implemented.
 E Under repair or in fair to good repair, but no user identified; or under threat of vacancy with no obvious new user (applicable only to buildings capable of beneficial use) use).

Repair scheme in progress and (where applicable) end use or user identified; or functionally redundant buildings with new use agreed but not yet implemented.

NOTE Last year's priority category is shown in brackets (otherwise, New Entry is noted).

- CA Conservation Area LB Listed Building LPA Local Planning Authon NP National Park RPG Registered Park and 0 SM Scheduled Monumen UA Unitary Authority WHS World Heritage Site Conservation Area Listed Building Local Planning Authority National Park Registered Park and Garden Scheduled Monument

Rigg car part in wall miles 37, 38 and 39, Henshaw / Bardon Mill, Northumberland (UA) Conventionel Cenerally statisfactory but with minor localised problems Stable Io10966 Conventionel Generally statisfactory but with minor localised problems No No Mixed, multiple owners CONVACL: Mike Collins 0191 269 1212 Mixed, multiple owners CONVACL: Mike Collins 0191 269 1212 Mixed, multiple owners CONVACL: Mike Collins 0191 269 1212 Mixed, multiple owners CONVACL: Mike Collins 0191 269 1212 Mixed, multiple owners CONVACL: Mike Collins 0191 269 1212 Mixed, multiple owners Stable Stable CONVACL: Stable Stable CONVACL: Mike Collins 0191 269 1212 Mixed, multiple owners No Convactor CONVACL: Mike Collins 0191 269 1212 Stable CONVACL: Mike Collins 0191 269 1212 St	SITE NAME:	Shieling, 500 metres south west of Spy Crags, Henshaw, Northumberland (UA)			
Constraint problems Final of the final	DESIGNATION:	Scheduled Monument	LIST ENTRY NUMBER:	1011839	
OWNERTYPE:PrivateCONTACT:Kate Wilson 0191 269 1221ATE NAME:Hadrian's Wall and associated features between the featom Mill. Northumberland (UA)DEGRAMITIONScheduled Monument, WHSMETOTIVE NAMERADEGRAMITIONScheduled Monument, WHSNoOWNERTYPE:NoNoOWNERTYPE:Mike collins 0191 269 1212DEGRAMITIONWater meson - Imited/localisedNoOWNERTYPE:Seasides 1 Roman temporary camp and section of the Stangeste RomanHike Collins 0191 269 1212DEGRAMITION:Scheduled Monument, WHSMETOTIVE NAMERA1010940DEGRAMITION:Scheduled Monument, WHSMETOTIVE NAMERANoDEGRAMITION:Scheduled Monument, WHSMetoritive:NoDEGRAMITION:Scheduled Monument, WHSMetoritive:NoDEGRAMITION:Stock erosion - moderateNoStableOWNERTYPE:CONTACT:NoNoDEGRAMITION:Stock erosion - moderateMetoritive:NoOWNERTYPE:Classet ISD metres south west of Morrelhist:Metoritive:NoDEGRAMITION:Nater mill at Grassless, Hepple, NorthumberlandNoNoDEGRAMITION:Nater mill at Grassless (Metoritive: NAMERA:NoNoDEGRAMITION:Nater mills at Grassless (Metoritive: NAMERA:NoNoDEGRAMITION:Nater mills for only the major localised problemsREAD:NoDEGRAMITION:Nater millight conversCONTACT:NoDEGRAMITION:Nater and maintip localised prob	CONDITION:		Declining		
Start Addres Hadrian's Wall and associated fastures between the field boundary west of turnet 37, and the road to Steel Rigg car park in wall miles 37, 38 and 39, Hendaw' (Bardon Hill, Northumberland (UA) DEGIGNATION: Scheduled Monument, WHS UT DATA INVERSE [010966 REARCOM, MURISABALTY: Visitor erosion - limited/localised No No OWNER TITE: Mixed, multiple owners No No Start Addres Scale and the west side of the south side of the Bó318, Henshaw / Melkrity: Hale Collins 0191 269 1212 DEGIGNAL MURISABALTY: Visitor erosion - limited/localised test inverse Mike Collins 0191 269 1201 Start NME Generally satisfactory but with significant localised TENNE Male Collins 0191 269 1212 DEGIGNAL MURISABUTY: Stock erosion - moderate No Stable DEGIGNAL MURISABUTY: Stock erosion - moderate No Stable OWNER TITE: Scheduled Monument: ISI MURISABUTY: No DEGIGNAL MURISABUTY: Stock erosion - moderate No Stable OWNER TITE: CIB water mill at Grassless, Hepple, Northumberland (UA) Declining OWNER TITE: Natural erosion - moderate	PRINCIPAL VULNERABILITY:	Plant growth	NEW ENTRY?:	No	
Network Rigg car park in wall miles 37, 38 and 39, Henshaw / Bardon Mill, Northumberland (UA) DEBIGNATION: Scheduled Monument, WHS USTENTRY NUMBER IO10966 DEBIGNATION: Generally satisfactory but with minor localised problems No No DEMINISTING: Wistor encoion - limited/ localised No No Status Value Maxam Mike dominant emporary camp and section of the Stanegate Bornan read from the west side of the not from Once Brewed to the south side of the B6318. Henshaw / Melkridge / Haltwhistle, Northumberland (UA) Stable DEDIGNATION: Scheduled Monument, WHS USTENTRY NUMBER IO10940 DEDIGNATION: Scheduled Monument, WHS USTENTRY NUMBER IO10940 DEDIGNATION: Generally satisfactory but with significant localised problems mews: Stable DEDIGNATION: Generally satisfactory with major localised problems mews: Mode040 Statisfactory with major localised problems Mew Collins 0191 269 1212 Stable Statisfactory with major localised problems mews: Mode040 Statisfactory with major localised problems mews: Mode040 Statisfactory with major localised problems Statisfactory with ma	OWNER TYPE:	Private	CONTACT:	Kate Wilson 0191 269 1221	
CONDUCTON Generally satisfactory but with minor localised TEND: Stable RERACIDEM. MUNIPARABILITY: Viscer erosion - limited/localised No OWNER HYP: Mike of multiple owners CONHACT: Mike Collins 0191 269 1212 Statumer: Seastides I Roman temporary camp and section of the B6318, Hershaw/ Melkurster, Northumberland OX, Ox Mike Collins 0191 269 1212 BERGUARI KUM, EXAMPLE: Scable 100940 Stable CONTROL Scheduled Monument, WHS LST ENTRY NUMBER: Mole Collins 0191 269 1212 CONTROL Generally satisfactory but with significant localised TREND: No CONTROL Scock erosion - moderate No No OWNER HYP: Natural erosion - moderate INNE: No CONDEND: Cenerally unsatisfactory with major localised TRND: No CONDEND: Cenerally unsatisfactory with major localised TRND: No CONDEND: Cenerally unsatisfactory with major localised TRND: No CONDEND: Scheduled Monument Sci ENIEW NUMER: IUN CONDEND: Scheduled Monument <t< td=""><td>SITE NAME:</td><td>Hadrian's Wall and associated features between th Rigg car park in wall miles 37, 38 and 39, Henshaw</td><td>ne field boundary we v / Bardon Mill, Nor</td><td>est of turret 37a and the road to Steel thumberland (UA)</td></t<>	SITE NAME:	Hadrian's Wall and associated features between th Rigg car park in wall miles 37, 38 and 39, Henshaw	ne field boundary we v / Bardon Mill, Nor	est of turret 37a and the road to Steel thumberland (UA)	
Determined problems Problems Problems Determined PRINCENAL VULNEMARUTY: Visitor erosion - limited/localised No No CONTRAT: Miked, multiple owners CONTRAT: Mike Collins 0191 269 1212 Sestisides I Roman temporary camp and section of the Stanegate Roman road from the west side of the rock (UA) Sestiside of the sould side of the Boots II. Hensitav / Metkinger / HalkWhistel, Northumberland (UA) DEDERMATION: Sestisides I Roman temporary camp and section of the Stanegate Roman road from the west side of the rock (UA) Stable DEDERMATION: Sestisides I Roman temporary camp and section of the Stanegate Roman road from the west side of the rock (UA) No DEDERMATION: Stable Interview No CONTRAT: Mike Collins 0191 269 1212 No State RENOTA: Stable Interview Private CONTRAT: Mike Collins 0191 269 1212 State RENOTA: State I Gastes Resple, Northumberland (UA) Declining DERINGTAN VULNERABILITY: State I Gastes Routh major localised problems TRENO Declining State I SD metres south west of Morrellinst, Hollingtrui Multiple owners CONTRAT: Stara Rushton 0191 269 1222	DESIGNATION:	Scheduled Monument, WHS	LIST ENTRY NUMBER:	1010966	
DWNERTTR: Niked, multiple owners CONTACT: Nike Collins 0191 269 1212 STRT NMER: Satsides I Roman temporary camp and section of the B6318, Henshaw / Melkerike, Northumberland of the B6018, Henshaw / Melkerike, Northumberland (DCONDITION) Scheduled Monument, WHS List First NUMER. No State/PRAVEULINE, Stock erosion - moderate New ENTRY: No No State/PRAVEULINE, Scheduled Monument LEST ENTRY: NUMER. 106404 Declining State/PRAVEULINE, Natural erosion - moderate New ENTRY: No No State/PRAVEULINE, Natural erosion - moderate New ENTRY: No No State/PRAVEULINE, Natural erosion - moderate New ENTRY: No No State/Praveuline, Natural erosion - moderate NEW ENTRY: No No State/Praveuline, Natural erosion - moderate NEW ENTRY: No No <t< td=""><td>CONDITION:</td><td></td><td>TREND:</td><td>Stable</td></t<>	CONDITION:		TREND:	Stable	
Index matrix Seatsides I Roman temporary camp and section of the Stangate Roman, road from the west side of the road (UA) Seatsides I Roman temporary camp and section of the Stangate Roman, road from the west side of the road (UA) Stream Seatsides I Roman temporary camp and section of the Stangate Roman, road from the west side of the road (UA) Intervention Designation Scheduled Monument, WHS List INTRY NUMBER Intervention BERICIPAL VULNERABUTY: Stock erosion - moderate New ENTRY: No OWNER TYPE: Private CONTACT: Mike Collins 0191 269 1212 Stream CIB water mill at Grasslees, Hepple, Northumberland (UA) USTENTRY: NUMBER 1006404 DESIGNATION: Scheduled Monument UST ENTRY: NUMBER No DESIGNATION: Scheduled Monument UST ENTRY: NUMBER No CONTACT: Mixed, multiple owners ConTACT: Sara Rushton 0191 269 1222 Stream Mixed, multiple owners ConTACT: Sara Rushton 0191 269 1222 Stream Scheduled Monument UA UA DESIGNATION: Scheduled Monument US ENTRY: NUMBER IO18994 DESIGNATION: Scheduled Monument </td <td>PRINCIPAL VULNERABILITY:</td> <td>Visitor erosion - limited/localised</td> <td>NEW ENTRY?:</td> <td>No</td>	PRINCIPAL VULNERABILITY:	Visitor erosion - limited/localised	NEW ENTRY?:	No	
STET NAME:from Once Brewed to the south side of the B6318, Henshaw' / Melkriety- / Haltwhistle, Northumberland (UA)DESIGNATION:Scheduled Monument, WHSList ENTERY NUMBER:1010940CONDITION:Generally satisfactory but with significant localised problemsTREND:StableRERNCHALWALMERABULTY:Stock erosion - moderateNEW ENTERY:NoOWNER TYPE:C18 water mill at Grasslees, Hepple, Northumberland (UA)Witke Collins 0191 269 1212DESIGNATION:Scheduled MonumentLIST ENTERY NUMBER:1006404CONDITION:Generally unsatisfactory with major localised problemsINEND:DecliningREINCIPAL WUNERABULTY:Natural erosion - moderateWEW ENTERY:NoCONDITION:Generally unsatisfactory with major localised problemsNoStar Rushton 0191 269 1222STET MAME:Bastle 150 metres south west of Morrelhirst, Holling-Hill, Northumbertal(UA)DESIGNATION:Scheduled MonumentLIST ENTERY NUMBER:1018994CONDITION:Generally unsatisfactory with major localised problemsREND:DecliningRENCIPAL WUNERABULTY:Natural erosion - moderateNoStar Rushton 0191 269 1222CONDITION:Generally unsatisfactory with major localised problemsREND:NoRENCIPAL WUNERABULTY:Natural erosion - moderateNoStar Rushton 0191 269 1222CONDITION:Generally unsatisfactory with major localised problemsREND:NoRENCIPAL WUNERABULTY:Natural erosion - moderateNoCONTACT:Sche	OWNER TYPE:	Mixed, multiple owners	CONTACT:	Mike Collins 0191 269 1212	
CONDITION:Generally satisfactory but with significant localised problemsTREND:StablePRINCIPAL VLINERABULTY:Stock erosion - moderateNEW ENTRY:NoOWNER TYPE:PrivateCONTACT:Mike Collins 0191 269 1212STE NAME:CI 8 water mill at Grasslees, Hepple, NorthumberLWUADUADDESIGNATION:Scheduled MonumentUST ENTRY NUMERE1006404CONTIGN:Scheduled MonumentUST ENTRY NUMERE1006404CONTIGN:Scheduled MonumentNoNoCONTIGN:Scheduled MonumentNoNoCONTIGN:Natural erosion - moderateNEW ENTRY:NoOWNER TYPE:Mixed, multiple ownersCONTACT:Sara Rushton 0191 269 1222STE NAME:Bastle 150 metres south west of Morrelhirst, Holling1018994CONTIGN:Scheduled MonumentUST ENTRY NUMERE1018994CONTIGN:Scheduled MonumentUST ENTRY NUMERENoCONTIGN:Scheduled MonumentUST ENTRY NUMERENoCONTIGN:Scheduled MonumentUST ENTRY NUMERE1018994CONTIGN:Scheduled MonumentUST ENTRY NUMERE101924CONTIGN:Scheduled MonumentUST ENTRY NUMERENoCONTIGN:Scheduled MonumentUST ENTRY NUMERE101924CONTIGN:Scheduled MonumentUST ENTRY NUMERE101924CONTIGN:Scheduled MonumentUST ENTRY NUMERE101924CONTIGN:Scheduled MonumentUST ENTRY NUMERENoCONTIGN:Scheduled Mon	SITE NAME:	from Once Brewed to the south side of the B6318	f the Stanegate Rom 3, Henshaw / Melkri	nan road from the west side of the roa dge / Haltwhistle, Northumberland	
ConclusionproblemsFinal of a localNotesStableRRINCIPAL VULNERABILITY:Stock erosion - moderateNEW ENTRY:NoOWNER TYPE:PrivateCONTACT:Mike Collins 0191 269 1212STEE NAME:C18 water mill at Grasslees, Hepple, Northumberlau(UA)DEBIGNATION:Scheduled MonumentUST ENTRY NUMBER:1006404CONTINC:Generally unsatisfactory with major localised problemsTNIND:DecliningRRINCIPAL VULNERABILITY:Natural erosion - moderateNEW ENTRY:NoOWNER TYPE:Bastle 150 metres south west of Morrelhirst, HollingINTRY NUMBER:1018994CONDITION:Generally unsatisfactory with major localised problemsTREND:DecliningCONDITION:Generally unsatisfactory with major localised problemsTREND:DecliningCONDITION:Generally unsatisfactory with major localised problemsTREND:NoCONDITION:Generally unsatisfactory with major localised problemsTREND:NoCONDITION:PrivateNatural erosion - moderateNEW ENTRY:NoCONDITION:Scheduled MonumentUST ENTRY NUMBER:1018994CONDITION:PrivateConTACT:Sara Rushton 0191 269 1222STEE NAME:Hut circle 320 metres west of Threestoneburn House:IndersonNoCONTACT:Scheduled MonumentUST ENTRY NUMBER:1019924CONTACT:Scheduled MonumentUST ENTRY NUMBER:NoCONDITION:Scheduled MonumentUST ENTRY NUMBER:	DESIGNATION:	Scheduled Monument, WHS	LIST ENTRY NUMBER:	1010940	
Marker TYPE: Private CONTACT: Mike Collins 0191 269 1212 STE NAME: C18 water mill at Grasslees, Hepple, Northumberlaw (UA) ISTE NAME: 1006404 DESIGNATION: Scheduled Monument UST ENTRY NUMBER: 1006404 CONTACT: Generally unsatisfactory with major localised problems TREND: Declining PRINCIPAL VULNERABILITY: Natural erosion - moderate NEW ENTRY: No OWNER TYPE: Mixed, multiple owners CONTACT: Sara Rushton 0191 269 1222 STE NAME: Bastle 150 metres south west of Morrelhirst, Holling- bill, Northumbert (UA) DESIGNATION: Scheduled Monument UST ENTRY NUMBER [018994 CONDITION: Generally unsatisfactory with major localised problems NEW ENTRY: No CONDITION: Generally unsatisfactory with major localised problems NEW ENTRY: No CONTACT: Sara Rushton 0191 269 1222 Sara Rushton 0191 269 1222 STE NAME: Hut circle 320 metres west of Threestoneburn Hous- tentary in the circle 320 metres west of Threestoneburn Hous- problems Infenovin STE NAME: Generally unsatisfactory with major localised problems TREN	CONDITION:		TREND:	Stable	
NTE NAME: C18 water mill at Grasslees, Hepple, Northumber/attick UST ENTRY NUMBER 006404 DEBIGNATION: Scheduled Monument UST ENTRY NUMBER 1006404 CONDITION: Generally unsatisfactory with major localised problems REND. Declining RINCIPAL VULNERABULTY: Natural erosion - moderate NEW ENTRY: No OWNER TYPE Mixed, multiple owners CONTACT: Sara Rushton 0191 269 1222 STRE NAME: Bastle 150 metres south west of Morelhirst, Holliw/LIN Northumber/J UAN CONDITION: Scheduled Monument UST ENTRY NUMBER 1018994 CONDITION: Scheduled Monument No Declining CONDITION: Natural erosion - moderate NEW ENTRY: No OWNER TYPE Natural erosion - moderate NEW ENTRY: No OWNER TYPE Frivate CONTACT: Sara Rushton 0191 269 1222 STE NAME: Hut circle 320 metres west of Threestoneburn Hutters No CONDITION: Scheduled Monument UST ENTRY NUMBER 1019924 ConDITION: Scheduled Monument UST ENTRY NUMBER No CONDITION: Scheduled Monument UST EN	PRINCIPAL VULNERABILITY:	Stock erosion - moderate	NEW ENTRY?:	No	
DESIGNATION: Scheduled Monument LIST ENTRY NUMBER 1006404 CONDITION: Generally unsatisfactory with major localised problems TREND: Declining RRINCIPAL VULNERABILITY: Natural erosion - moderate NEW ENTRY: No OWNER TYPE: Mixed, multiple owners CONTACT: Sara Rushton 0191 269 1222 STRE NAME: Bastle 150 metres south west of Morrelhirst, Holling-HIL, Northumber-Lat (UA) Declining DEGIONATION: Scheduled Monument LIST ENTRY NUMBER: 1018994 CONDITION: Generally unsatisfactory with major localised problems TREND: Declining RRINCIPAL VULNERABILITY: Natural erosion - moderate NEW ENTRY: No OWNER TYPE: Private CONTACT: Sara Rushton 0191 269 1222 STRE NAME: Hut circle 320 metres west of Threestoneburn HUST: No DEGIONATION: Scheduled Monument LIST ENTRY NUMBER: 1019924 CONDITION: Generally unsatisfactory with major localised problems TREND: No RRINCIPAL VULNERABILITY: Bracken NEW ENTRY: No CONDITION: Government	OWNER TYPE:	Private	CONTACT:	Mike Collins 0191 269 1212	
CONDITION:Generally unsatisfactory with major localisedTREND:DecliningREINCIPAL VULNERABILITY:Natural erosion - moderateNEW ENTRY:NoOWNER TYPE:Mixed, multiple ownersCONTACT:Sara Rushton 0191 269 1222STE NAME:Bastle 150 metres south west of Morrelhirst, Holling-HI, Northumberland (UA)DESIGNATION:Scheduled MonumentLIST ENTRY NUMBER:1018994CONDITION:Generally unsatisfactory with major localisedTREND:DecliningRRINCIPAL VULNERABILITY:Natural erosion - moderateNEW ENTRY:NoOWNER TYPE:PrivateCONTACT:Sara Rushton 0191 269 1222STE NAME:Hut circle 320 metres west of Threestoneburn Herve:NoOWNER TYPE:PrivateCONTACT:Sara Rushton 0191 269 1222STE NAME:Hut circle 320 metres west of Threestoneburn Herve:NoDESIGNATION:Scheduled MonumentLIST ENTRY NUMBER:1019924CONTACT:Generally unsatisfactory with major localisedTREND:UnknownDESIGNATION:Scheduled MonumentLIST ENTRY NUMBER:1019924CONTACT:BrackenNEW ENTRY:NoOWNER TYPE:Government or agencyCONTACT:Sara Rushton 0191 269 1222STE NAME:Greaves Ash camp, Ingram, Northumberland (UA)Sara Rushton 0191 269 1222STE NAME:Greaves Ash camp, Ingram, Northumberland (UA)Sara Rushton 0191 269 1222DESIGNATION:Scheduled MonumentLIST ENTRY NUMBER:1005588CONDITION:Scheduled MonumentL	SITE NAME:	C18 water mill at Grasslees, Hepple, Northumber	land (UA)		
Condition of the field of th	DESIGNATION:	Scheduled Monument	LIST ENTRY NUMBER:	1006404	
WINER TYPE:Mixed, multiple ownersCONTACT:Sara Rushton 0191 269 1222SITE NAME:Bastle 150 metres south west of Morrelhirst, Hollis-HUNOrthumber-IU (UA)DESIGNATION:Scheduled MonumentUST ENTRY NUMBER:1018994CONDITION:Generally Unsatisfactory with major localised problemsTREND:DeciningRRINCIPAL VULNERABILITY:Natural erosion - moderateNEW ENTRY:NoOWNER TYPE:PrivateCONTACT:Sara Rushton 0191 269 1222SITE NAME:Hut circle 320 metres west of Threestoneburn Hous:	CONDITION:		TREND:	Declining	
SITE NAME: Bastle 150 metres south west of Morrelhirst, Hollis, II, Northumber-II (UA) DESIGNATION: Scheduled Monument LIST ENTRY NUMBER: 1018994 CONDITION: Generally unsatisfactory with major localised problems TREND: Declining PRINCIPAL VULNERABILITY: Natural erosion - moderate NEW ENTRY? No OWNER TYPE: Private CONTACT: Sara Rushton 0191 269 1222 SITE NAME: Hut circle 320 metres west of Threestoneburn Hous- International (UA) Sara Rushton 0191 269 1222 DESIGNATION: Scheduled Monument LIST ENTRY NUMBER: 1019924 CONDITION: Generally unsatisfactory with major localised problems No Inknown REINCIPAL VULNERABILITY: Bracken NEW ENTRY?: No OWNER TYPE: Government or agency CONTACT: Sara Rushton 0191 269 1222 SITE NAME: Greaves Ash camp, Ingram, Northumberland (UA) No Sara Rushton 0191 269 1222 SITE NAME: Greaves Ash camp, Ingram, Northumberland UA) Sara Rushton 0191 269 1222 Sara Rushton 0191 269 1222 SITE NAME: Generally satisfactory but with significant localised problems INTEND No Sara Rushton 0191 269 1222 <t< td=""><td>PRINCIPAL VULNERABILITY:</td><td>Natural erosion - moderate</td><td>NEW ENTRY?:</td><td>No</td></t<>	PRINCIPAL VULNERABILITY:	Natural erosion - moderate	NEW ENTRY?:	No	
DESIGNATION:Scheduled MonumentLIST ENTRY NUMBER1018994CONDITION:Generally unsatisfactory with major localised problemsTREND:DecliningPRINCIPAL VULNERABILITY:Natural erosion - moderateNEW ENTRY?:NoOWNER TYPE:PrivateCONTACT:Sara Rushton 0191 269 1222SITE NAME:Hut circle 320 metres west of Threestoneburn Hous:Internet (UA)DESIGNATION:Scheduled MonumentLIST ENTRY NUMBER:1019924CONDITION:Generally unsatisfactory with major localised problemsTREND:UnknownCONDITION:Generally unsatisfactory with major localised problemsTREND:NoCONDITION:Generally unsatisfactory with major localised problemsTREND:NoOWNER TYPE:Government or agencyCONTACT:Sara Rushton 0191 269 1222SITE NAME:Greaves Ash camp, Ingram, Northumberland (UA)NoOWNER TYPE:Scheduled MonumentLIST ENTRY NUMBER:1006588CONDITION:Generally satisfactory but with significant localised problemsTREND:1006588CONDITION:Generally satisfactory but with significant localised problemsTREND:UnknownDESIGNATION:Generally satisfactory but with significant localised problemsTREND:NoCONDITION:Generally satisfactory but with significant localised problemsTREND:NoCONDITION:Generally satisfactory but with significant localised problemsTREND:NoCONDITION:Generally satisfactory but with significant	OWNER TYPE:	Mixed, multiple owners	CONTACT:	Sara Rushton 0191 269 1222	
CONDITION:Generally unsatisfactory with major localised problemsTREND:DecliningPRINCIPAL VULNERABILITY:Natural erosion - moderateNEW ENTRY:NoOWNER TYPE:PrivateCONTACT:Sara Rushton 0191 269 1222STE NAME:Hut circle 320 metres west of Threestoneburn HusserInternet With PrivateInternet With PrivateDESIGNATION:Scheduled MonumentUST ENTRY NUMBER:1019924CONDITION:Generally unsatisfactory with major localised problemsNEW ENTRY:NoPRINCIPAL VULNERABILITY:BrackenNEW ENTRY:NoOWNER TYPE:Government or agencyCONTACT:Sara Rushton 0191 269 1222STE NAME:Greaves Ash camp, Ingram, Northumberland (UA)Sara Rushton 0191 269 1222STE NAME:Scheduled MonumentUST ENTRY NUMBER:106588ONDITION:Scheduled MonumentUST ENTRY NUMBER:1006588STE NAME:Generally satisfactory but with significant localised problemsTREND:108588CONDITION:Generally satisfactory but with significant localised problemsTREND:108588CONDITION:Generally satisfactory but with significant localised problemsTREND:NokonomCONDITION:Animal burrowing - moderateNEW ENTRY:No	SITE NAME:	Bastle 150 metres south west of Morrelhirst, Holl	inghill, Northumber	land (UA)	
PRINCIPAL VULNERABILITY:Natural erosion - moderateNEW ENTRY?:NoPRINCIPAL VULNERABILITY:Natural erosion - moderateCONTACT:Sara Rushton 0191 269 1222SITE NAME:Hut circle 320 metres west of Threestoneburn House, Ilderton, Northumberland (UA)DESIGNATION:Scheduled MonumentLIST ENTRY NUMBER:[019924]CONDITION:Generally unsatisfactory with major localised problemsTREND:UnknownPRINCIPAL VULNERABILITY:BrackenNEW ENTRY?:NoOWNER TYPE:Greaves Ash camp, Ingram, Northumberland (UA)Sara Rushton 0191 269 1222SITE NAME:Greaves Ash camp, Ingram, Northumberland (UA)Sara Rushton 0191 269 1222SITE NAME:Greaves Ash camp, Ingram, Northumberland (UA)Sara Rushton 0191 269 1222SITE NAME:Greaves Ash camp, Ingram, Northumberland (UA)Sara Rushton 0191 269 1222SITE NAME:Generally satisfactory but with significant localised problemsINE ENTRY NUMBER:1006588CONDITION:Generally satisfactory but with significant localised problemsTREND:UnknownCONDITION:Generally satisfactory but with significant localised problemsTREND:UnknownCONDITION:Animal burrowing - moderateNEW ENTRY:No	DESIGNATION:	Scheduled Monument	LIST ENTRY NUMBER:	1018994	
OWNER TYPE:PrivatePrivateCONTACT:Sara Rushton 0191 269 1222SITE NAME:Hut circle 320 metres west of Threestoneburn HowIJET ENTRY NUMBERIO19924DESIGNATION:Scheduled MonumentIJET ENTRY NUMBER:IO19924CONDITION:Generally unsatisfactory with major localised problemsIREND:VinknownPRINCIPAL VULNERABILITY:BrackenNEW ENTRY?:NoOWNER TYPE:Government or agencyCONTACT:Sara Rushton 0191 269 1222SITE NAME:Greaves Ash camp, Ingram, Northumberland (UA)IST ENTRY NUMBER:IO06588DESIGNATION:Scheduled MonumentIST ENTRY NUMBER:IO06588CONDITION:Generally satisfactory but with significant localised problemsIREND:UnknownRINCIPAL VULNERABILITY:Animal burrowing - moderateNEW ENTRY:No	CONDITION:		TREND:	Declining	
STE NAME: Hut circle 320 metres west of Threestoneburn HUE Iderton, NOU DESIGNATION: Scheduled Monument IJST ENTRY NUMBER: 1019924 CONDITION: Generally unsatisfactory with major localised problems TREND: Unknown PRINCIPAL VULNERABILITY: Bracken NEW ENTRY: No OWNER TYPE: Government or agency CONTACT: Sara Rushton 0191 269 1222 STE NAME: Scheduled Monument IJST ENTRY NUMBER: 1006588 DESIGNATION: Scheduled Monument IJST ENTRY NUMBER: 1006588 CONDITION: Generally satisfactory but with significant localised problems INEND: INKnown	PRINCIPAL VULNERABILITY:	Natural erosion - moderate	NEW ENTRY?:	No	
DESIGNATION:Scheduled MonumentLIST ENTRY NUMBER:1019924CONDITION:Generally unsatisfactory with major localised problemsTREND:UnknownPRINCIPAL VULNERABILITY:BrackenNEW ENTRY?:NoOWNER TYPE:Government or agencyCONTACT:Sara Rushton 0191 269 1222SITE NAME:Greaves Ash camp, Ingram, Northumberland (UA)UST ENTRY NUMBER:1006588DESIGNATION:Scheduled MonumentUST ENTRY NUMBER:1006588CONDITION:Generally satisfactory but with significant localised problemsTREND:UnknownPRINCIPAL VULNERABILITY:Animal burrowing - moderateNEW ENTRY?:No	OWNER TYPE:	Private	CONTACT:	Sara Rushton 0191 269 1222	
CONDITION:Generally unsatisfactory with major localised problemsTREND:UnknownPRINCIPAL VULNERABILITY:BrackenNEW ENTRY?:NoOWNER TYPE:Government or agencyCONTACT:Sara Rushton 0191 269 1222SITE NAME:Greaves Ash camp, Ingram, Northumberland (UA)VDESIGNATION:Scheduled MonumentLIST ENTRY NUMBER:1006588CONDITION:Generally satisfactory but with significant localised problemsTREND:UnknownPRINCIPAL VULNERABILITY:Animal burrowing - moderateNEW ENTRY:No	SITE NAME:	Hut circle 320 metres west of Threestoneburn Ho	ouse, Ilderton, Nort	humberland (UA)	
PRINCIPAL VULNERABILITY:BrackenNEW ENTRY?:NoOWNER TYPE:Government or agencyCONTACT:Sara Rushton 0191 269 1222SITE NAME:Greaves Ash camp, Ingram, Northumberland (UA)VULNERABILITY:1006588DESIGNATION:Scheduled MonumentLIST ENTRY NUMBER:1006588CONDITION:Generally satisfactory but with significant localised problemsTREND:UnknownPRINCIPAL VULNERABILITY:Animal burrowing - moderateNEW ENTRY?:No	DESIGNATION:	Scheduled Monument	LIST ENTRY NUMBER:	1019924	
OWNER TYPE:Government or agencyCONTACT:Sara Rushton 0191 269 1222SITE NAME:Greaves Ash camp, Ingram, Northumberland (UA)DESIGNATION:Scheduled MonumentLIST ENTRY NUMBER:1006588CONDITION:Generally satisfactory but with significant localised problemsIREND:UnknownPRINCIPAL VULNERABILITY:Animal burrowing - moderateNEW ENTRY:No	CONDITION:		TREND:	Unknown	
SITE NAME: Greaves Ash camp, Ingram, Northumberland (UA) DESIGNATION: Scheduled Monument LIST ENTRY NUMBER: 1006588 CONDITION: Generally satisfactory but with significant localised problems TREND: Unknown PRINCIPAL VULNERABILITY: Animal burrowing - moderate NEW ENTRY: No	PRINCIPAL VULNERABILITY:	Bracken	NEW ENTRY ?:	No	
DESIGNATION:Scheduled MonumentLIST ENTRY NUMBER:1006588CONDITION:Generally satisfactory but with significant localised problemsTREND:UnknownPRINCIPAL VULNERABILITY:Animal burrowing - moderateNEW ENTRY?:No	OWNER TYPE:	Government or agency	CONTACT:	Sara Rushton 0191 269 1222	
CONDITION:Generally satisfactory but with significant localised problemsTREND:UnknownPRINCIPAL VULNERABILITY:Animal burrowing - moderateNEW ENTRY?:No	SITE NAME:	Greaves Ash camp, Ingram, Northumberland (UA)			
problems problems Principal vulnerability: Animal burrowing - moderate NEW ENTRY?: No	DESIGNATION:	Scheduled Monument	LIST ENTRY NUMBER:	1006588	
5	CONDITION:		TREND:	Unknown	
OWNER TYPE: Private CONTACT: Kate Wilson 0191 269 1221	PRINCIPAL VULNERABILITY:	Animal burrowing - moderate	NEW ENTRY?:	No	
	OWNER TYPE:	Private	CONTACT:	Kate Wilson 0191 269 1221	

PRIORITY CATEGORIES

Immediate risk of further rapid deterioration or loss of fabric; no А

Immediate risk of further rapid deterioration or loss of fabric; solution agreed but not yet В

implemented. C Slow decay; no solution agreed.

 D Slow decay; solution agreed but F not yet implemented.
 E Under repair or in fair to good repair, but no user identified; or under threat of vacancy with no obvious new user (applicable only to buildings capable of beneficial use) use).

Repair scheme in progress and (where applicable) end use or user identified; or functionally redundant buildings with new use agreed but not yet implemented.

NOTE Last year's priority category is shown in brackets (otherwise, New Entry is noted).

ABBREVIATIONS

CA Conservation Area LB Listed Building LPA Local Planning Authon NP National Park RPG Registered Park and 0 SM Scheduled Monumen UA Unitary Authority WHS World Heritage Site

- Conservation Area Listed Building Local Planning Authority National Park Registered Park and Garden Scheduled Monument

SITE NAME:	Settlement on south east slope of Ewe Hill, Ingram, Northumberland (UA)			
DESIGNATION:	Scheduled Monument	LIST ENTRY NUMBER:	1002916	
CONDITION:	Extensive significant problems	TREND:	Declining	
PRINCIPAL VULNERABILITY:	Forestry	NEW ENTRY?:	No	
OWNER TYPE:	Private	CONTACT:	Kate Wilson 0191 269 1221	
SITE NAME:	Unenclosed hut circle settlement, field system, cair Linhope Spout, Ingram, Northumberland (UA)	nfield and cord rig	cultivation immediately north west o	
DESIGNATION:	Scheduled Monument	LIST ENTRY NUMBER:	1020247	
CONDITION:	Generally unsatisfactory with major localised problems	TREND:	Declining	
PRINCIPAL VULNERABILITY:	Plant growth	NEW ENTRY?:	No	
OWNER TYPE:	Private	CONTACT:	Kate Wilson 0191 269 1221	
SITE NAME:	Ingram Farm: prehistoric to post-medieval settleme Northumberland (UA)	ent, agricultural and	l funerary remains, Ingram / Alnham,	
DESIGNATION:	Scheduled Monument	LIST ENTRY NUMBER:	1021382	
CONDITION:	Extensive significant problems	TREND:	Improving	
PRINCIPAL VULNERABILITY:	Plant growth	NEW ENTRY?:	No	
OWNER TYPE:	Private	CONTACT:	Tom Gledhill 0191 269 1203	
SITE NAME:	Northern ring cairn on Coldsmouth Hill, Kilham, N	lorthumberland (U	A)	
DESIGNATION:	Scheduled Monument	LIST ENTRY NUMBER:	1009531	
CONDITION:	Generally satisfactory but with significant localised problems	TREND:	Unknown	
PRINCIPAL VULNERABILITY:	Vandalism	NEW ENTRY?:	No	
OWNER TYPE:	Private	CONTACT:	Sara Rushton 0191 269 1222	
SITE NAME:	Southern ring cairn on Coldsmouth Hill, Kilham, N	orthumberland (U/	A)	
DESIGNATION:	Scheduled Monument	LIST ENTRY NUMBER:	1009530	
CONDITION:	Generally satisfactory but with significant localised problems	TREND:	Unknown	
PRINCIPAL VULNERABILITY:	Vandalism	NEW ENTRY?:	No	
OWNER TYPE:	Private	CONTACT:	Sara Rushton 0191 269 1222	
SITE NAME:	Roman period native enclosed farmstead 320 metr Northumberland (UA)	es north west of So	outhernknowe, Kirknewton,	
DESIGNATION:	Scheduled Monument	LIST ENTRY NUMBER:	1014488	
CONDITION:	Generally satisfactory but with minor localised problems	TREND:	Stable	
PRINCIPAL VULNERABILITY:	Bracken	NEW ENTRY?:	No	
OWNER TYPE:	Private	CONTACT:	Tom Gledhill 0191 269 1203	
SITE NAME:	Roman period native enclosed farmstead 370 metr Northumberland (UA)	es WNW of South	ernknowe, Kirknewton,	
DESIGNATION:	Scheduled Monument	LIST ENTRY NUMBER:	1014491	
CONDITION:	Extensive significant problems	TREND:	Declining	
PRINCIPAL VULNERABILITY:	Bracken	NEW ENTRY?:	No	
OWNER TYPE:	Private	CONTACT:	Tom Gledhill 0191 269 1203	

PRIORITY CATEGORIES

Immediate risk of further rapid deterioration or loss of fabric; no А

- Immediate risk of further rapid deterioration or loss of fabric; solution agreed but not yet В
- implemented. C Slow decay; no solution agreed.

 D Slow decay; solution agreed but F not yet implemented.
 E Under repair or in fair to good repair, but no user identified; or under threat of vacancy with no obvious new user (applicable only to buildings capable of beneficial use) use).

Repair scheme in progress and (where applicable) end use or user identified; or functionally redundant buildings with new use agreed but not yet implemented.

NOTE Last year's priority category is shown in brackets (otherwise, New Entry is noted).

- CA Conservation Area LB Listed Building LPA Local Planning Authon NP National Park RPG Registered Park and 0 SM Scheduled Monumen UA Unitary Authority WHS World Heritage Site Conservation Area Listed Building Local Planning Authority National Park Registered Park and Garden Scheduled Monument

SITE NAME:	Roman period native enclosed settlement 270 metres ESE of Fleehope, Kirknewton, Northumberland (
DESIGNATION:	Scheduled Monument	1014501			
CONDITION:	Generally unsatisfactory with major localised problems	y with major localised TREND: Declining			
PRINCIPAL VULNERABILITY:	Forestry	NEW ENTRY ?:	No		
OWNER TYPE:	Private	CONTACT:	Tom Gledhill 0191 269 1203		
SITE NAME:	Roman period native enclosed settlement and med Kirknewton, Northumberland (UA)	lieval sheiling 165 m	netres north east of Dunsdale,		
DESIGNATION:	Scheduled Monument	LIST ENTRY NUMBER:	1014680		
CONDITION:	Generally satisfactory but with significant localised problems	TREND:	Declining		
PRINCIPAL VULNERABILITY:	Natural erosion - moderate	NEW ENTRY?:	No		
OWNER TYPE:	Private	CONTACT:	Tom Gledhill 0191 269 1203		
SITE NAME:	Roman period native settlement 340m east of Het	hpool Linn, Kirknev	vton, Northumberland (UA)		
DESIGNATION:	Scheduled Monument	LIST ENTRY NUMBER:	1016143		
CONDITION:	Extensive significant problems	TREND:	Declining		
PRINCIPAL VULNERABILITY:	Scrub/tree growth	NEW ENTRY?:	No		
OWNER TYPE:	Private	CONTACT:	Sara Rushton 0191 269 1222		
SITE NAME:	Romano-British settlements east of Yeavering Bell containing the Old Sheepfold settlement and settlements to the west and south of it, Kirknewton, Northumberland (UA)				
DESIGNATION:	Scheduled Monument	LIST ENTRY NUMBER:	1006427		
CONDITION:	Extensive significant problems	TREND:	Declining		
PRINCIPAL VULNERABILITY:	Bracken	NEW ENTRY?:	No		
OWNER TYPE:	Private	CONTACT:	Kate Wilson 0191 269 1221		
SITE NAME:	Settlement north of White Law, Kirknewton, North	humberland (UA)			
DESIGNATION:	Scheduled Monument	LIST ENTRY NUMBER:	1006456		
CONDITION:	Generally satisfactory but with significant localised problems	TREND:	Unknown		
PRINCIPAL VULNERABILITY:	Bracken	NEW ENTRY?:	No		
OWNER TYPE:	Private	CONTACT:	Tom Gledhill 0191 269 1203		
SITE NAME:	Settlement on north east slope of Yeavering Bell, k	Kirknewton, Northu	umberland (UA)		
DESIGNATION:	Scheduled Monument	LIST ENTRY NUMBER:	1006459		
CONDITION:	Generally unsatisfactory with major localised problems	TREND:	Declining		
PRINCIPAL VULNERABILITY:	Bracken	NEW ENTRY?:	No		
OWNER TYPE:	Private	CONTACT:	Kate Wilson 0191 269 1221		
SITE NAME:	Settlement on north slope of Yeavering Bell, Kirkn	ewton, Northumbe	erland (UA)		
DESIGNATION:	Scheduled Monument	LIST ENTRY NUMBER:	1006466		
CONDITION:	Generally satisfactory but with significant localised problems	TREND:	Declining		
PRINCIPAL VULNERABILITY:	Bracken	NEW ENTRY?:	No		
OWNER TYPE:	Private	CONTACT:	Tom Gledhill 0191 269 1203		

PRIORITY CATEGORIES

Immediate risk of further rapid deterioration or loss of fabric; no А

- Immediate risk of further rapid deterioration or loss of fabric; solution agreed but not yet В
- implemented. C Slow decay; no solution agreed.

 D Slow decay; solution agreed but F not yet implemented.
 E Under repair or in fair to good repair, but no user identified; or under threat of vacancy with no obvious new user (applicable only to buildings capable of beneficial use) use).

Repair scheme in progress and (where applicable) end use or user identified; or functionally redundant buildings with new use agreed but not yet implemented.

NOTE Last year's priority category is shown in brackets (otherwise, New Entry is noted).

- CA Conservation Area LB Listed Building LPA Local Planning Authon NP National Park RPG Registered Park and 0 SM Scheduled Monumen UA Unitary Authority WHS World Heritage Site Conservation Area Listed Building Local Planning Authority National Park Registered Park and Garden Scheduled Monument

SITE NAME:	Settlement on the east slope of The Bell, Kirknewton, Northumberland (UA)				
DESIGNATION:	Scheduled Monument	LIST ENTRY NUMBER:	1006465		
CONDITION:	Generally satisfactory but with significant localised problems	Declining			
PRINCIPAL VULNERABILITY:	Plant growth	NEW ENTRY?:	No		
OWNER TYPE:	Private	CONTACT:	Kate Wilson 0191 269 1221		
DITE NAME:	Settlement, field systems and terraces on the south Northumberland (UA)	n east slope of Yeav	rering Bell, Kirknewton,		
DESIGNATION:	Scheduled Monument	LIST ENTRY NUMBER:	1006460		
CONDITION:	Extensive significant problems	TREND:	Declining		
RINCIPAL VULNERABILITY:	Bracken	NEW ENTRY?:	No		
OWNER TYPE:	Private	CONTACT:	Kate Wilson 0191 269 1221		
ITE NAME:	Three Roman period native settlements and later on Northumberland (UA)	droveway 750m sou	uth west of Torleehouse, Kirknewton		
DESIGNATION:	Scheduled Monument	LIST ENTRY NUMBER:	1016138		
CONDITION:	Generally satisfactory but with minor localised problems	TREND:	Declining		
RINCIPAL VULNERABILITY:	Bracken	NEW ENTRY?:	No		
OWNER TYPE:	Private	CONTACT:	Tom Gledhill 0191 269 1203		
ITE NAME:	Romano-British farmstead 850 metres south of Troughend, Otterburn, Northumberland (UA)				
DESIGNATION:	Scheduled Monument	LIST ENTRY NUMBER:	1009380		
CONDITION:	Generally satisfactory but with significant localised problems	TREND:	Unknown		
RINCIPAL VULNERABILITY:	Bracken	NEW ENTRY?:	No		
OWNER TYPE:	Mixed, multiple owners	CONTACT:	Sara Rushton 0191 269 1222		
ITE NAME:	Fishponds, 450 metres north east of Sewingshields, Simonburn, Northumberland (UA)				
DESIGNATION:	Scheduled Monument	LIST ENTRY NUMBER:	1011081		
CONDITION:	Generally unsatisfactory with major localised problems	TREND:	Stable		
RINCIPAL VULNERABILITY:	Stock erosion - moderate	NEW ENTRY?:	No		
OWNER TYPE:	Private	CONTACT:	Mike Collins 0191 269 1212		
ITE NAME:	Walwick Fell Roman temporary camp, Warden, N	orthumberland (UA	N)		
DESIGNATION:	Scheduled Monument, WHS	LIST ENTRY NUMBER:	1010935		
CONDITION:	Extensive significant problems	TREND:	Stable		
PRINCIPAL VULNERABILITY:	Scrub/tree growth	NEW ENTRY?:	No		
OWNER TYPE:	Private	CONTACT:	Mike Collins 0191 269 1212		
ITE NAME:	Romano-British farmstead, 175 metres south of Co	ockpit Well, Whitto	on and Tosson, Northumberland (UA		
DESIGNATION:	Scheduled Monument	LIST ENTRY NUMBER:	1009582		
CONDITION:	Extensive significant problems	TREND:	Declining		
PRINCIPAL VULNERABILITY:	Bracken	NEW ENTRY?:	No		
OWNER TYPE:	Commercial company	CONTACT:	Kate Wilson 0191 269 1221		

PRIORITY CATEGORIES

Immediate risk of further rapid deterioration or loss of fabric; no А

- Immediate risk of further rapid deterioration or loss of fabric; solution agreed but not yet В
- implemented. C Slow decay; no solution agreed.

 D Slow decay; solution agreed but F not yet implemented.
 E Under repair or in fair to good repair, but no user identified; or under threat of vacancy with no obvious new user (applicable only to buildings capable of beneficial use) use).

Repair scheme in progress and (where applicable) end use or user identified; or functionally redundant buildings with new use agreed but not yet implemented.

NOTE Last year's priority category is shown in brackets (otherwise, New Entry is noted).

- CA Conservation Area LB Listed Building LPA Local Planning Authon NP National Park RPG Registered Park and 0 SM Scheduled Monumen UA Unitary Authority WHS World Heritage Site

 - Conservation Area Listed Building Local Planning Authority National Park Registered Park and Garden Scheduled Monument

TEES VALLEY

DARLINGTON (UA)			
	SITE NAME:	Goods Shed at North Road Station, Darlington	Built in 1833, the goods shed is an early component of the Stockton & Darlington Railway, the world's first modern milway. Extended in 1829, 40, the building was the main
Colo-	DESIGNATION:	Listed Building grade II*, CA	railway. Extended in 1839-40, the building was the main goods handling facility for the railway. Single storey, it
	CONDITION:	Poor	consists of two parallel ranges with external sandstone walls with classical detailing. There is evidence of structural
	OCCUPANCY:	Occupied/in use	movement, particularly to the clock tower, and the building
	PRIORITY CATEGORY:	D (C)	is vulnerable to heritage crime. Work is underway to help secure the future of the building and its wider setting as
	OWNER TYPE:	Local authority	part of the Stockton & Darlington Railway Heritage Action Zone.
© Historic England	LIST ENTRY NUMBER:	1121262	Contact: Giles Proctor 01904 601981
	SITE NAME:	Dovecote, 45 metres east of Manor House, Houghton Bank Lane, Houghton Le Side	Dovecote, probably medieval. Disused and requires roof repairs, repointing and removal of vegetation from walls. These works, alongside internal clearance of debris and
1 ements	DESIGNATION:	Listed Building grade II*	lime washing of the external stonework, were granted Listed Building Consent in May 2019, as part of a wider
	CONDITION:	Poor	scheme for the residential conversion of the farmstead.
	OCCUPANCY:	N/A	
	PRIORITY CATEGORY:	D (D)	
	OWNER TYPE:	Commercial company	
© Historic England	LIST ENTRY NUMBER:	1121194	Contact: Rosa Teira Paz 01912691240
	SITE NAME:	Church of All Saints, Sockburn Lane, Sockburn	An important site containing the ruined remains of a pre- Conquest church. Repair works were completed in 2006,
	DESIGNATION:	Scheduled Monument and Listed Building grade I	and again in 2010, with Historic England funding. Discussions are underway about the site's future, with interest from a potential new owner.
	CONDITION:	Fair	
	OCCUPANCY:	Vacant/not in use	
	PRIORITY CATEGORY:	E (E)	
	OWNER TYPE:	Religious organisation	
© Historic England	LIST ENTRY NUMBER:	1002340 and 1185947	Contact: Kate Wilson 0191 269 1221
4	SITE NAME:	Church of St Cuthbert, Market Place, Darlington	St Cuthbert's is one of the most important churches in the Early English style of Gothic architecture in the north of
	DESIGNATION:	Listed Place of Worship grade I, CA	England. The nave, transepts and chancel are housed beneath steeply pitched roofs whose covering is affected by significant problems. The building is becoming
	CONDITION:	Poor	increasingly difficult to maintain in a weathertight condition.
	PRIORITY CATEGORY:	D (D)	A first phase of roof repairs was undertaken in 2016, followed by a second phase in 2018. Both phases were
	OWNER TYPE:	Religious organisation	made possible with funding from the National Lottery Heritage Fund Grants for Places of Worship scheme.
	LIST ENTRY NUMBER:	1121280	Further works are being planned.
© Historic England			Contact: Kate Wilson 0191 269 1221
	SITE NAME:	Church of St Hilda, Park Gate, Darlington	Built (1887-88) in red brick in the Early English style by eminent C19 church architect JL Pearson. The stained glass
A TOTAL A TOTAL	DESIGNATION:	Listed Place of Worship grade II	and interior fittings were removed soon after closure in 1986. The church then suffered a fire before being acquired
	CONDITION:	Poor	and re-used for worship by the Life and Light Mission. Roof coverings are reaching the end of their life and low level
	PRIORITY CATEGORY:	C (C)	brickwork is in need of repair.
	OWNER TYPE:	Religious organisation	
	LIST ENTRY NUMBER:	1322955	Contact: Kate Wilson 0191 269 1221
© Historic England			

PRIORITY CATEGORIES

- А
- В
- implemented. C Slow decay; no solution agreed.
- Immediate risk of further rapid deterioration or loss of fabric; no solution agreed. Immediate risk of further rapid deterioration or loss of fabric; solution agreed but not yet implemented. Slow decay; solution agreed but F Under repair or in fair to good repair, but no user identified; or under threat of vacancy with no obvious new user (applicable only to buildings capable of beneficial user. use).
 - Repair scheme in progress and (where applicable) end use or user identified; or functionally redundant buildings with new use agreed but not yet implemented.

NOTE Last year's priority category is shown in brackets (otherwise, New Entry is noted).

- CA Conservation Area LB Listed Building LPA Local Planning Authon NP National Park RPG Registered Park and 0 SM Scheduled Monumen UA Unitary Authority WHS World Heritage Site
- Conservation Area Listed Building Local Planning Authority National Park Registered Park and Garden Scheduled Monument

HERITAGE AT RISK 2020 / NORTH EAST AND YORKSHIRE / DARLINGTON (UA) / HARTLEPOOL (UA)

SITE NAME:	Northgate		
DESIGNATION:	Conservation Area, 14 LBs, part in SM	NEW ENTRY?:	No
CONDITION:	Very bad	TREND:	Deteriorating
VULNERABILITY:	Low	CONTACT:	Sebastian Pickles 01325 406326
SITE NAME:	Victoria Embankment		
DESIGNATION:	Conservation Area, LB grade II, part in RPG grade II	NEW ENTRY?:	No
CONDITION:	Poor	TREND:	Deteriorating
VULNERABILITY:	Low	CONTACT:	Sebastian Pickles 01325 406326
SITE NAME:	West End		
DESIGNATION:	Conservation Area, 39 LBs, part in RPG grade II	NEW ENTRY?:	No
CONDITION:	Poor	TREND:	Deteriorating
VULNERABILITY:	Low	CONTACT:	Sebastian Pickles 01325 406326

HARTLEPOOL (UA)



S	SITE NAME:	Church of St Mary, Durham Street, Hartlepool, Headland	Designed in 1850 by the architect JA Hansom, St Mary's church has a west tower (from which a spire was removed
	DESIGNATION:	Listed Place of Worship grade II, CA	c1945) and a bowed apsidal chancel. The external limestone walls are displaying numerous problems, including multiple vertical fractures at the west end of the
C	CONDITION:	Poor	building, some pockets of deep erosion, open joints, internal powdering and inappropriate cement repairs which
P	PRIORITY CATEGORY:	C (C)	are failing. Funding is being pursued as part of a site-wide
C	OWNER TYPE:	Religious organisation	strategy that includes the repair of the adjoining Presbytery and a neighbouring property.
L	LIST ENTRY NUMBER:	1250263	Contact: Kate Wilson 0191 269 1221

© Historic England

Å 1	SITE NAME:	Church of St Hilda, High Street, Hartlepool Headland, Headland	Built around 1200 on the site of a C7 monastery, incorporating the remains of an early-C12 church. The
	DESIGNATION:	Listed Place of Worship grade I, CA	church includes many Saxon and medieval architectural fragments and has undergone several re-designs, being fully restored between 1925 and 1932. It is on an exposed site
	CONDITION: Poor	near the sea. The tower has structural issues that are un investigation and many windows require repair. The	
ow	PRIORITY CATEGORY:	C (C)	building has been the subject of heritage crime. Funding for
	OWNER TYPE:	Religious organisation	repairs is being explored following an unsuccessful bid in 2017 to the National Lottery Heritage Fund Grants for
	LIST ENTRY NUMBER:	1263355	Places of Worship scheme.
			Contact: Kate Wilson 0191 269 1221

© Historic England

SITE NAME:	Low Throston deserted medieval village				
DESIGNATION:	Scheduled Monument	LIST ENTRY NUMBER:	1006765		
CONDITION:	Generally satisfactory but with significant localised problems	TREND:	Stable		
PRINCIPAL VULNERABILITY:	Deterioration - in need of management	NEW ENTRY?:	No		
OWNER TYPE:	Private	CONTACT:	Kate Wilson 0191 269 1221		
SITE NAME:	Medieval farmstead and irregular open field system	at High Burntoft F	arm, Elwick		
DESIGNATION:	Scheduled Monument	LIST ENTRY NUMBER:	1015207		
CONDITION:	Generally unsatisfactory with major localised problems	TREND:	Declining		
PRINCIPAL VULNERABILITY:	Vehicle damage/erosion - extensive	NEW ENTRY?:	No		
	Venicle damage/ erosion extensive				

PRIORITY CATEGORIES

Immediate risk of further rapid deterioration or loss of fabric; no А

- solution agreed. Immediate risk of further rapid deterioration or loss of fabric; solution agreed but not yet В implemented.
- C Slow decay; no solution agreed.

 D Slow decay; solution agreed but F not yet implemented.
 E Under repair or in fair to good repair, but no user identified; or under threat of vacancy with no obvious new user (applicable only to buildings capable of beneficial use) use).

Repair scheme in progress and (where applicable) end use or user identified; or functionally redundant buildings with new use agreed but not yet implemented.

NOTE Last year's priority category is shown in brackets (otherwise, New Entry is noted).

- CA LB
- LPA NP RPG SM
- Conservation Area Listed Building Local Planning Authority National Park Registered Park and Garden Scheduled Monument
- UA Unitary Authority WHS World Heritage Site

HERITAGE AT RISK 2020 / NORTH EAST AND YORKSHIRE / HARTLEPOOL (UA) / MIDDLESBROUGH (UA) / NORTH YORK MOORS (NP) / REDCAR AND CLEVELAND (UA)

SITE NAME:	Church Street, Hartlepool		
DESIGNATION:	Conservation Area, 18 LBs	NEW ENTRY?:	No
CONDITION:	Very bad	TREND:	Improving
VULNERABILITY:	Medium	CONTACT:	Sarah Scarr (LPA) 01429 523275
SITE NAME:	Headland, Hartlepool, Headland		
DESIGNATION:	Conservation Area, 35 LBs, 2 SMs	NEW ENTRY ?:	No
CONDITION:	Very bad	TREND:	Deteriorating
VULNERABILITY:	High	CONTACT:	Sarah Scarr (LPA) 01429 523275
SITE NAME:	Park, Hartlepool		
DESIGNATION:	Conservation Area, 10 LBs, RPG grade II	NEW ENTRY ?:	No
CONDITION:	Fair	TREND:	Deteriorating significantly
VULNERABILITY:	High	CONTACT:	Sarah Scarr (LPA) 01429 523275
SITE NAME:	Seaton Carew, Hartlepool		
DESIGNATION:	Conservation Area, 17 LBs	NEW ENTRY?:	No
CONDITION:	Very bad	TREND:	Deteriorating
VULNERABILITY:	High	CONTACT:	Sarah Scarr (LPA) 01429 523275
MIDDLESBROUGH	(UA)		
site name:	Acklam Hall, Acklam		
DESIGNATION:	Conservation Area, LB grade I	NEW ENTRY ?:	No
CONDITION:	Fair	TREND:	Deteriorating
VULNERABILITY:	Medium	CONTACT:	Heather Nelson (LPA) 01642 729116
SITE NAME:	Middlesbrough Historic Quarter		
DESIGNATION:	Conservation Area, 20 LBs	NEW ENTRY?:	No
CONDITION:	Very bad	TREND:	Improving
VULNERABILITY:	Low	CONTACT:	Heather Nelson (LPA) 01642 72911

NORTH YORK MOORS (NP)

SITE NAME:	Pinchinthorpe Hall moated site and post medieval gardens, Guisborough, Redcar and Cleveland (UA)			
DESIGNATION:	Scheduled Monument, 2 LBs LIST ENTRY NUMBER: 1013215			
CONDITION:	Generally unsatisfactory with major localised problems	TREND:	Stable	
PRINCIPAL VULNERABILITY:	Gardening	NEW ENTRY?:	No	
OWNER TYPE:	Private	CONTACT:	Kate Wilson 0191 269 1221	

REDCAR AND CLEVELAND (UA)

	(<i>'</i>		
	SITE NAME:	Red Barns House and Red Barns Hotel, Kirkleatham Street	Red Barns was commissioned and built in the mid nineteenth century as the family home of the Bell's (Sir
	DESIGNATION:	Listed Building grade II*, CA	Hugh Bell). It was designed by Philip Webb - a member of William Morris and Partners. A blue plaque on the wall of
	CONDITION:	Poor	Red Barns honours Gertrude Bell (daughter of Sir Hugh) the archaeologist, writer and traveller. The building is
	OCCUPANCY:	Vacant/not in use	vacant and deteriorating due to a lack of regular
	PRIORITY CATEGORY:	C (C)	maintenance. Planning permission has been granted for the conversion and reuse of part of the building.
	OWNER TYPE:	Private	
© Historic England	LIST ENTRY NUMBER:	1139613	Contact: Kate Wilson 0191 269 1221

© Historic England

PRIORITY CATEGORIES

- А
- В
- C Slow decay; no solution agreed.
- Immediate risk of further rapid deterioration or loss of fabric; no solution agreed. Immediate risk of further rapid deterioration or loss of fabric; solution agreed but not yet implemented. Slow decay; solution agreed but F Under repair or in fair to good repair, but no user identified; or obvious new user (applicable only to buildings capable of beneficial use use).
 - Repair scheme in progress and (where applicable) end use or user identified; or functionally redundant buildings with new use agreed but not yet implemented.
- NOTE Last year's priority category is shown in brackets (otherwise, New Entry is noted).

- CA LB
- LB LPA NP RPG SM
- Conservation Area Listed Building Local Planning Authority National Park Registered Park and Garden Scheduled Monument
- UA Unitary Authority WHS World Heritage Site

HERITAGE AT RISK 2020 / NORTH EAST AND YORKSHIRE / REDCAR AND CLEVELAND (UA)

Very bad

Local authority

Kirkleatham Hall Stables,

Listed Building grade II*, CA

Remains of Kilton Castle, Kilton

Thorpe Lane, Kilton, Lockwood

Scheduled Monument and Listed

Kirkleatham, Redcar

Vacant/not in use

Local authority

Building grade I

Vacant/not in use

Very bad

A(A)

1160085

Good

E (E)

N/A

A (A)

SITE NAME:

DESIGNATION:

CONDITION:

OCCUPANCY:

OWNER TYPE:

SITE NAME:

DESIGNATION:

CONDITION:

OCCUPANCY:

OWNER TYPE:

SITE NAME:

DESIGNATION:

CONDITION:

OCCUPANCY:

PRIORITY CATEGORY:

PRIORITY CATEGORY:

LIST ENTRY NUMBER:

PRIORITY CATEGORY:

			Sine	1000
5		Mak		North N
	1		-	7
				and a

Early to mid-C18 bastion and adjoining ha-ha. The bastion Bastion and ha-ha wall, north of is badly vandalised and robbed of much stonework. A Kirkleatham Hall Stables, Kirkleatham, Redcar conservation plan for structures on the Kirkleatham Hall estate was completed in 2008. Some consolidation work, Listed Building grade II*, CA part-funded by Historic England, was carried out on the bastion during 2011-12 but further repairs are required and the ha-ha remains in a very poor condition.

> Early-C18 stable block. A conservation plan for structures on the Kirkleatham Hall estate was completed in 2008. The

stable block was repaired, part-funded by Historic England

grant-aid, during 2011-12 and is now in good condition. The Local Planning Authority has recently commissioned a

detailed feasibility study which will look at potential new

C12-C13 castle ruin occupying a rocky outcrop. The

building is in a very bad condition, with vertical cracks in its

walls and there is some regeneration of vegetation. There

Contact: Martin Lowe 0191 269 1233

is only limited management by the Estate.


© Historic England

Council



LIST ENTRY NUMBER: 1329608 Contact: Martin Lowe 0191 269 1233 SITE NAME: Bastion, north west of Mid-C18 bastion. Badly vandalised and robbed of much stonework. A conservation plan for structures on the Kirkleatham Hall Stables, Kirkleatham Hall estate was completed in 2008. Some Kirkleatham, Redcar urgent repairs, part-funded by Historic England, were DESIGNATION: Listed Building grade II*, CA carried out during 2011-12 but further works are required to complete the consolidation of the structure. CONDITION: Poor OCCUPANCY: N/A PRIORITY CATEGORY: C (C) OWNER TYPE-Local authority © Redcar and Cleveland Borough LIST ENTRY NUMBER: 1160124 Contact: Martin Lowe 0191 269 1233

uses.



© Historic England Archive



© Historic England



100 CA		,,,,,,	
ALL .	OWNER TYPE:	Private	
	LIST ENTRY NUMBER:	1018946 and 1136489	Contact: Kate Wilson 0191 269 1221
	SITE NAME:	Church of St Cuthbert, Church Lane, Ormesby, Redcar	Built in 1875 on an Anglo-Saxon foundation, the church comprises a nave with north aisle and chancel. The north
	DESIGNATION:	Listed Place of Worship grade II, CA	porch, vestry, organ chamber and oak-shingled spire are later additions. The rainwater management system needs repair along with the roof coverings and there are deep
1882-	CONDITION:	Poor	pockets of erosion affecting the external stonework. The building has also been subject to heritage crime.
and the second	PRIORITY CATEGORY:	C (C)	building has also been subject to heritage chime.
102	OWNER TYPE:	Religious organisation	
A LEEP	LIST ENTRY NUMBER:	1139628	Contact: Kate Wilson 0191 269 1221

© Historic England

PRIORITY CATEGORIES

Immediate risk of further rapid deterioration or loss of fabric; no

- solution agreed. Immediate risk of further rapid В deterioration or loss of fabric: solution agreed but not yet implemented.
- Slow decay; no solution agreed. С
- Slow decay; solution agreed but F not yet implemented. Under repair or in fair to good

D

Е

repair, but no user identified; or under threat of vacancy with no obvious new user (applicable only to buildings capable of beneficial use)

Repair scheme in progress and (where applicable) end use or user identified; or functionally redundant buildings with new use agreed but not yet implemented.

NOTE Last year's priority category is shown in brackets (otherwise. New Entry is noted).

- Conservation Area Listed Building
- LB I PA
- Local Planning Authority National Park NP
- RPG
- Registered Park and Garden Scheduled Monument SM ΪA
- Unitary Authority World Heritage Site WHS

HERITAGE AT RISK 2020 / NORTH EAST AND YORKSHIRE / REDCAR AND CLEVELAND (UA)



Christ Church was built in 1854 and its soaring spire of sandstone with limestone dressings is a local landmark. The external stonework is subject to advanced weathering and decay; this is particularly pronounced to the spire and tower. The slated roof coverings are also reaching the end of their serviceable life. Funding was awarded in 2017, through the National Lottery Heritage Fund Grants for Places of Worship scheme, for essential repairs to the tower and spire. Those works were due to be completed in 2019.

Contact: Kate Wilson 0191 269 1221

© Historic England

SITE NAME:	Bowl barrow, I kilometre north west of High Court Green, Guisborough			
DESIGNATION:	Scheduled Monument	LIST ENTRY NUMBER:	1011285	
CONDITION:	Generally unsatisfactory with major localised problems	TREND:	Improving	
PRINCIPAL VULNERABILITY:	Stock erosion - extensive	NEW ENTRY?:	No	
OWNER TYPE:	Private	CONTACT:	Kate Wilson 0191 269 1221	
SITE NAME:	Eston Nab hill fort, palisaded settlement and beaco	n, Guisborough		
DESIGNATION:	Scheduled Monument	LIST ENTRY NUMBER:	1011273	
CONDITION:	Generally satisfactory but with significant localised problems	TREND:	Declining	
PRINCIPAL VULNERABILITY:	Vandalism	NEW ENTRY?:	No	
OWNER TYPE:	Local authority	CONTACT:	Lee McFarlane 0191 269 1239	
SITE NAME:	Manorial settlement, dovecote and fragment of field Marske and New Marske	d system, immediat	ely north of Marske Inn Farm, Saltburn,	
DESIGNATION:	Scheduled Monument	LIST ENTRY NUMBER:	1018948	
CONDITION:	Generally satisfactory but with significant localised problems	TREND:	Stable	
PRINCIPAL VULNERABILITY:	Stock erosion - moderate	NEW ENTRY?:	No	

Christ Church, Coatham Road,

Listed Place of Worship grade II,

Redcar

Very bad

1159776

Religious organisation

CA

B (B)

OWNER TYPE:



Local authority Kate Wilson 0191 269 1221 SITE NAME: Valley Gardens, Saltburn, Public pleasure grounds developed from 1861 to designs Saltburn, Marske and New principally by Joseph Newton. Paths and steps have Marske / Skelton and Brotton subsided and tree and shrub growth has been allowed to develop unchecked, mainly due to the steeply sloping Registered Park and Garden nature of the site. The Albert Memorial and other DESIGNATION: grade II, 2 LBs, CA structures around the site have suffered from vandalism and unplanned management. Development of a private Generally satisfactory but with CONDITION: residence has divided the ownership of the site. An active significant localised problems 'friends group' has been established and a conservation management plan has been produced. Coastal VULNERABILITY: Medium Communities Revival Fund money has been awarded for TREND: Declining further works. NEW ENTRY ?: No OWNER TYPE: Local authority, multiple owners LIST ENTRY NUMBER: 1001429 Contact: Chris Mayes 0191 269 1226

CONTACT:

SITE NAME:	Coatham (formerly Redcar)		
DESIGNATION:	Conservation Area, 5 LBs	NEW ENTRY?:	No
CONDITION:	Very bad	TREND:	No significant change
VULNERABILITY:	Medium	CONTACT:	Tim Brown (LPA) 01287 612616

PRIORITY CATEGORIES

Immediate risk of further rapid deterioration or loss of fabric; no

D

Е

- solution agreed. Immediate risk of further rapid В deterioration or loss of fabric; solution agreed but not yet implemented.
- С Slow decay; no solution agreed.

Slow decay; solution agreed but F not yet implemented.

Under repair or in fair to good repair, but no user identified; or under threat of vacancy with no obvious new user (applicable only to buildings capable of beneficial use)

Repair scheme in progress and (where applicable) end use or user identified; or functionally redundant buildings with new use agreed but not yet implemented.

NOTE Last year's priority category is shown in brackets (otherwise, New Entry is noted).

ABBREVIATIONS

ÍΙΑ

- Conservation Area Listed Building
- LB I PA
- Local Planning Authority National Park NP
- RPG
- Registered Park and Garden Scheduled Monument SM
- WHS

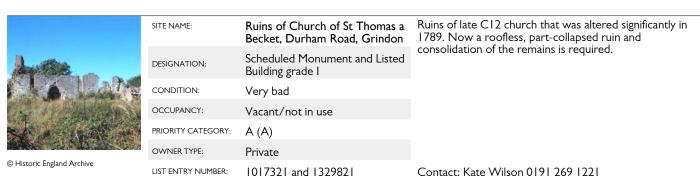
Unitary Authority World Heritage Site

HERITAGE AT RISK 2020 / NORTH EAST AND YORKSHIRE / REDCAR AND CLEVELAND (UA) / STOCKTON-ON-TEES (UA) / GATESHEAD

SITE NAME:	Guisborough		
DESIGNATION:	Conservation Area, 105 LBs, SM	NEW ENTRY?:	No
CONDITION:	Poor	TREND:	Deteriorating
VULNERABILITY:	Medium	CONTACT:	Tim Brown (LPA) 01287 612616
SITE NAME:	Loftus		
SITE NAME: DESIGNATION:	Loftus Conservation Area, 31 LBs	NEW ENTRY?:	No
		NEW ENTRY?: TREND:	No Deteriorating

STOCKTON-ON-TEES (UA)

1	SITE NAME:	Phosphate rock silo (No. 15), Haverton Hill, Former ICI., Billingham	Reinforced concrete silo of 1928-29. Parabolic cross- section with reinforced concrete arches, with ribs at the ends. Designed by Monnoyer British Construction Ltd, for
	DESIGNATION:	Listed Building grade II*	the storage of phosphate rock imported for the production of fertilizer. This is the earliest surviving example of this
	CONDITION:	Poor	type of silo in England. The owner is considering options for repair and re-use.
	OCCUPANCY: Vac	Vacant/not in use	
	PRIORITY CATEGORY:	C (C)	
Oldintaria Factoral Anality	OWNER TYPE:	Commercial company	
© Historic England Archive	LIST ENTRY NUMBER:	1115821	Contact: Kate Wilson 0191 269 1221



TYNE AND WEAR

GATESHEAD

© Hi

The State	SITE NAME:	Dunston Staiths	Built by North Eastern Railway Company and opened in
NA YA	DESIGNATION:	Scheduled Monument and Listed Building grade II	1893. Closed in the 1970s after being the last working staiths on the Tyne. Fire damage in 2003 saw 8% of the monument being lost; further fires in 2010 and 2020. A
	CONDITION:	Poor	conservation plan, condition survey and feasibility study have been produced. First phase of repair completed in
	OCCUPANCY:	N/A	2016 funded by the National Lottery Heritage Fund and
	PRIORITY CATEGORY:	D (F)	Historic England. Project development for further repair was funded by Historic England in 2018. Historic England is
	OWNER TYPE:	Charity (heritage)	working with Gateshead Council and the owners to find a long term solution for the site.
Historic England	LIST ENTRY NUMBER:	1005898 and 1248994	Contact: Sara Rushton 0191 269 1222

PRIORITY CATEGORIES

Immediate risk of further rapid deterioration or loss of fabric; no А

- solution agreed. Immediate risk of further rapid deterioration or loss of fabric; в solution agreed but not yet implemented.
- C Slow decay; no solution agreed.
- Slow decay; solution agreed but F not yet implemented.

D

Е

Under repair or in fair to good repair, but no user identified; or under threat of vacancy with no obvious new user (applicable only to buildings capable of beneficial use).

Repair scheme in progress and (where applicable) end use or user identified; or functionally redundant buildings with new use agreed but not yet implemented.

NOTE Last year's priority category is shown in brackets (otherwise, New Entry is noted).

- CA
- LB LPA
- Conservation Area Listed Building Local Planning Authority National Park NP RPG
- Registered Park and Garden Scheduled Monument
- SM
- UA Unitary Authority WHS World Heritage Site
- 37

HERITAGE AT RISK 2020 / NORTH	h east and yorkshif	RE / GATESHEAD		
A	SITE NAME:	Gibside Hall, B6314, Gibside Estate, Rowlands Gill, Whickham	altered early in the and now a roofle	l of 1603-20, enlarged in the C18 and he C19. Fell into disrepair early in the C20 ess shell in poor condition. Set in an early
	DESIGNATION:	Scheduled Monument and Listed Building grade II*, RPG grade I, CA	to mid-C18 park. The house requires stabilisation major consolidation works. Natural England has preparation of a management plan and prioritise of repair works.	ion works. Natural England has funded the
	CONDITION:	Very bad	I I	
	OCCUPANCY:	Vacant/not in use		
© Historic England	PRIORITY CATEGORY:	B (B)		
	OWNER TYPE:	Charity (heritage)		
	LIST ENTRY NUMBER:	1017224 and 1299730	Contact: Martin	Lowe 0191 269 1233
	SITE NAME:	Ravensworth Castle (Nash House), Lamesley	Nash house of 1 1846 but now a	808 for Sir Thomas Liddell, completed by ruin following extensive demolition in the
	DESIGNATION:	Listed Building grade II*, CA	1950s. Urgent r	epairs were completed by the owners in
1 1	CONDITION:	Very bad	Local Authority	condition survey commissioned by the using Historic England grant-aid. An outline
	OCCUPANCY:	N/A	scope of works a	and costings for repair have also been inciple agreement with the owner to repair
	PRIORITY CATEGORY:	В (В)	all of the designa	ted heritage assets within the castle
	OWNER TYPE:	Private	scheduled medie	on a phased basis, beginning with the val remains.
	LIST ENTRY NUMBER:	1025151	Contact: Mike C	ollins 0191 269 1212
© Historic England		1023131	Contact. The C	
	SITE NAME:	Ravensworth Castle, Cross Lane, Lamesley	of its curtain wall	of which two CI4 corner towers and part I survive in poor condition, as well as
	DESIGNATION:	Scheduled Monument and Listed Building grade II*, LB grade II, CA	associated archaeological deposits. A detailed repair scheme for the medieval castle remains has been pre and contractors appointed by the owners to implem this. Current plans are for this work to be phased or years, and this began in 2018	
	CONDITION:	Very bad		
	OCCUPANCY:	N/A		
	PRIORITY CATEGORY:	E (E)		
© Historic England	OWNER TYPE:	Private		
	LIST ENTRY NUMBER:	1016975 and 1025190	Contact: Mike C	ollins 0191 269 1212
	SITE NAME:	Church of St Chad, Rawling Road, Gateshead	St Chad's is cruciform in plan with a large octagona at its centre. Designed by the architect William Sea	
	DESIGNATION:	Listed Place of Worship grade II*		secrated in 1903. The slated roof proaching the end of their serviceable life
	CONDITION:	Poor		e water ingress internally. The roofs of the were replaced in 2016 through funding
A DU ABY	PRIORITY CATEGORY:	D (D)	from a Listed Pla	ces of Worship Roof Repairs Grant.
	OWNER TYPE:	Religious organisation		are currently being explored for the repair of the roofs following two unsuccessful
	LIST ENTRY NUMBER:	1277841		onal Lottery Heritage Fund Grants for
© Historic England				/ilson 0191 269 1221
SITE NAME:	Coal mining rema	ains at Dunston Hill		
DESIGNATION:	Scheduled Monur		LIST ENTRY NUMBER:	1018227
CONDITION:		tory but with significant localised	TREND:	Declining
PRINCIPAL VULNERABILITY:	Road constructio	n	NEW ENTRY?:	No
OWNER TYPE:	Private		CONTACT:	Kate Wilson 0191 269 1221

PRIORITY CATEGORIES

Immediate risk of further rapid deterioration or loss of fabric; no А

- B Immediate risk of further rapid deterioration or loss of fabric; solution agreed.
 C Slow decay; no solution agreed.

 D Slow decay; solution agreed but F not yet implemented.
 E Under repair or in fair to good repair, but no user identified; or under threat of vacancy with no obvious new user (applicable only to buildings capable of beneficial use) use).

Repair scheme in progress and (where applicable) end use or user identified; or functionally redundant buildings with new use agreed but not yet implemented.

NOTE Last year's priority category is shown in brackets (otherwise, New Entry is noted).

- CA Conservation Area LB Listed Building LPA Local Planning Authon NP National Park RPG Registered Park and 0 SM Scheduled Monumen UA Unitary Authority WHS World Heritage Site

 - Conservation Area Listed Building Local Planning Authority National Park Registered Park and Garden Scheduled Monument

HERITAGE AT RISK 2020 / NORTH EAST AND YORKSHIRE / GATESHEAD / NEWCASTLE UPON TYNE

SITE NAME:	Site of Ravensworth coalmill, 600 metres north east of Ravensworth Castle, Lamesley				
DESIGNATION:	Scheduled Monument, part in CA	LIST ENTRY NUMBER:	1015922		
CONDITION:	Generally satisfactory but with significant localised problems	TREND:	Unknown		
PRINCIPAL VULNERABILITY:	Scrub/tree growth	NEW ENTRY?:	No		
OWNER TYPE:	Private	CONTACT:	Kate Wilson 0191 269 1221		
SITE NAME:	Ravensworth, Lamesley				
DESIGNATION:	Conservation Area, 11 LBs, 2 SMs	NEW ENTRY?:	No		
CONDITION:	Poor	TREND:	Deteriorating		
VULNERABILITY:	Low	CONTACT:	Clare Richardson (LPA) 0191 433 3510		

NEWCASTLE UPON TYNE

SITE NAME:	32, Close (The Cooperage)	One of a group of late-medieval buildings on the
DESIGNATION:	Listed Building grade II*, CA	Newcastle-upon-Tyne water front. Sandstone ground floor, supporting timber-framed upper floors. Gabled front
CONDITION:	Poor	of one bay and three storeys, with jettied first and second floors. Originally a merchant house and more recently a
OCCUPANCY:	Vacant/not in use	public house and restaurant. The building is vacant and
PRIORITY CATEGORY:	C (C)	deteriorating due to a lack of maintenance.
OWNER TYPE:	Commercial company	
LIST ENTRY NUMBER:	1024916	Contact: Kate Wilson 0191 269 1221

© Historic England



Almshouses constructed in 1701 for keelmen and SITE NAME: The Keelmen's Hospital, City Road, Newcastle upon Tyne keelmen's widows. The building was last used as student accommodation but is now vacant and disused. It was a DESIGNATION: Listed Building grade II* target for vandalism but the owner has improved security. Options for re-use are being actively explored. CONDITION: Fair OCCUPANCY: Vacant/not in use PRIORITY CATEGORY: C (C) OWNER TYPE: Local authority LIST ENTRY NUMBER: 1024902 Contact: Kate Wilson 0191 269 1221

© Historic England



	SITE NAME:	5-13, Grey Street, Newcastle upon Tyne	Four-storey shops and houses built circa 1835, probably by John Wardle for Richard Grainger. The property is now
	DESIGNATION:	Listed Building grade II*, CA	largely vacant and roof and rainwater goods in a poor condition with spalling and delamination shown on
	CONDITION:	Poor	elevations. Treatment for dry rot currently being considered and proposals for re-use are being discussed.
	OCCUPANCY:	Part occupied/part in use	considered and proposals for reliase are being discussed.
	PRIORITY CATEGORY:	C (C)	
	OWNER TYPE:	Private	
	LIST ENTRY NUMBER:	1139021	Contact: Martin Lowe 0191 269 1233

© Historic England



	SITE NAME:	Presbytery attached to St Michael's church, Westmorland Road, Newcastle upon Tyne	A three-storey presbytery, attached to the south-east corner of St Michael's church, with a gabled front, stone walls and slated roofs. The building has not been actively
	DESIGNATION:	Listed Place of Worship grade II*	used for some time. Gutters are choked with vegetation, there is some water ingress, and internal cracks adjacent to
	CONDITION:	Poor	the end gable wall could indicate structural movement. Many of the external building elements are deteriorating
	OCCUPANCY:	Vacant/not in use	and in need of a comprehensive programme of repairs.
-	PRIORITY CATEGORY:	C (C)	
71	OWNER TYPE:	Religious organisation	
	LIST ENTRY NUMBER:	1024743	Contact: Kate Wilson 0191 269 1221

PRIORITY CATEGORIES

© Historic England

- Immediate risk of further rapid deterioration or loss of fabric; no А
- solution agreed. Immediate risk of further rapid deterioration or loss of fabric; В solution agreed but not yet implemented.
- C Slow decay; no solution agreed.
- Slow decay; solution agreed but F not yet implemented. D Under repair or in fair to good repair, but no user identified; or under threat of vacancy with no

Е

obvious new user (applicable only to buildings capable of beneficial use).

Repair scheme in progress and (where applicable) end use or user identified; or functionally redundant buildings with new use agreed but not yet implemented.

NOTE Last year's priority category is shown in brackets (otherwise, New Entry is noted).

- CA LB
- LPA
- Conservation Area Listed Building Local Planning Authority National Park
- NP RPG
- Registered Park and Garden Scheduled Monument
- SM
- UA WHS Unitary Authority World Heritage Site

HERITAGE AT RISK 2020 / NORTH EAST AND YORKSHIRE / NEWCASTLE UPON TYNE

SITE NAME:

DESIGNATION:

CONDITION:

OCCUPANCY:

1 th	
and the second	

	T	M

	PRIORITY CATEGORY:	F (F)			
104	OWNER TYPE:	Commercial company			
	LIST ENTRY NUMBER:	1123737	Contact: Martin Lowe 0191 269 1233		
	SITE NAME:	Christ Church (and hall attached), Shieldfield Green, Newcastle upon Tyne	Parish church of 1859-61, by AB Higham, constructed of squared sandstone with ashlar dressings and Welsh slate roofs. The roofs are coming to the end of their life and		
	DESIGNATION:	Listed Place of Worship grade II*	water ingress is damaging internal plaster work. Funding, through the National Lottery Heritage Fund and Historic		
	CONDITION:	Poor	England Repair Grants for Places of Worship scheme, allowed a first phase of roof repairs to be completed in		
	PRIORITY CATEGORY:	D (D)	2015. Discussions are underway about a second phase.		
	OWNER TYPE:	Religious organisation			
	LIST ENTRY NUMBER:	1024748	Contact: Kate Wilson 0191 269 1221		

A compact late-CI7 country house, with later additions. It

has service buildings, all set in fine gardens and parkland. A

2015. The Hall was gutted by a fire in December 2015 and

planning application to convert the building to a five-star hotel and spa was approved by the Local Authority in

the owners are now carrying out stabilisation and repair

works to make the structure wind and weather tight.

Woolsington Hall, Woolsington

Listed Building grade II*, RPG

grade II

Very bad

Vacant/not in use

© Historic England

© Historic England



A NAME	SITE NAME:	Church of St Michael with St Lawrence, Avondale Road, Byker	Parish church built in 1862-63 to the design of WL Moffat. A north aisle and vestry were added in 1936. The building has suffered from roof leaks, general dampness and
	DESIGNATION:	Listed Place of Worship grade II	heritage crime. Urgent repairs were completed in 2013. Further funding was awarded in 2017, through the National
	CONDITION: Poor PRIORITY CATEGORY: D (D)	Lottery Heritage Fund Grants for Places of Worship scheme, for a supplementary phase of repairs to enable	
		building to dry out. Those repairs were due to be	
	OWNER TYPE:	Religious organisation	completed in 2019 and form part of a project to develop the building's use as a multi-functional community hub.
5	LIST ENTRY NUMBER: 1024948		Contact: Kate Wilson 0191 269 1221

© Historic England



SITE NAME:	Life Transformation Church (former Church of St Paul), Havelock Place, High Elswick	Former parish church of 1856-9 designed by John Dobson. Closed in 2006, the church lay vacant and subject to heritage crime. It was taken over by the Life
DESIGNATION:	Listed Place of Worship grade II	Transformation Ministry in 2009. Funding through the National Lottery Heritage Fund and Historic England
CONDITION:	Poor	Repair Grants for Places of Worship scheme enabled a first phase of urgent repairs to be completed in 2014. Further
PRIORITY CATEGORY:	D (D)	funding from the National Lottery Heritage Fund Grants for
OWNER TYPE:	Religious organisation	Places of Worship scheme facilitated a second phase of urgent repairs, completed in 2017. Further works are
LIST ENTRY NUMBER:	1024846	required to secure the site's long-term use.
		Contact: Kate Wilson 0191 269 1221

© Historic England



	SITE NAME:	Church of St Luke, Claremont Road, Newcastle upon Tyne	Completed in 1890 to designs by Oliver & Leeson, St Luke's has a short nave with south porch, paired transepts
	DESIGNATION:	Listed Place of Worship grade II, CA	and a chancel with north vestry and south chapel. It is constructed of red brick with steeply pitched roofs of Welsh slate, stone window surrounds and a west belfry. A
	CONDITION:	Fair	scheme of external repairs was completed in 2014. Proposals for the repair of the interior are being developed
	PRIORITY CATEGORY:	D (D)	to enable the main body of the church to be brought back
	OWNER TYPE:	Religious organisation	into use for worship. Whilst these proposals develop, the adjoining parish hall is temporarily being used for worship.
	LIST ENTRY NUMBER:	1355224	Contact: Kate Wilson 0191 269 1221

© Historic England

PRIORITY CATEGORIES

- Immediate risk of further rapid deterioration or loss of fabric; no А
- solution agreed. Immediate risk of further rapid deterioration or loss of fabric; В solution agreed but not yet implemented.
- C Slow decay; no solution agreed.
- Slow decay; solution agreed but F not yet implemented.

D

Е

Under repair or in fair to good repair, but no user identified; or under threat of vacancy with no obvious new user (applicable only to buildings capable of beneficial use).

Repair scheme in progress and (where applicable) end use or user identified; or functionally redundant buildings with new use agreed but not yet implemented.

NOTE Last year's priority category is shown in brackets (otherwise, New Entry is noted).

ABBREVIATIONS

- CA
- LB LPA
- Conservation Area Listed Building Local Planning Authority National Park NP RPG
- Registered Park and Garden Scheduled Monument
- SM
- UA Unitary Authority WHS World Heritage Site

40

HERITAGE AT RISK 2020 / NORTH EAST AND YORKSHIRE / NEWCASTLE UPON TYNE

SITE NAME:

DESIGNATION:

CONDITION

VULNERABILITY:

NEW ENTRY ?:

OWNER TYPE:

OWNER TYPE:

D

Е

LIST ENTRY NUMBER:

TREND:

	SITE NAME:	Church of St Matthew, Summerhill Street, Newcastle upon Tyne	Built in 1877 by the local architect RJ Johnson, with a striking west tower added in 1895 by Hicks & Charlewood. The church has sandstone walls and a roof of plain clay
	DESIGNATION:	Listed Place of Worship grade II*, CA	tiles. The interior is tall and spacious with double aisles on either side of the nave. Funding, through the National Lottery Heritage Fund and Historic England Repair Grants
A HERE &	CONDITION:	Fair	for Places of Worship scheme, enabled the completion of repairs to the nave and chancel roofs, and rainwater pipes,
	PRIORITY CATEGORY:	D (D)	in 2014. A phased programme of work is being developed
	OWNER TYPE:	Religious organisation	to address issues affecting the external stonework.
© Historic England	LIST ENTRY NUMBER:	1024757	Contact: Kate Wilson 0191 269 1221

SITE NAME:	Dewley Hill round barrow and associated features, 350 metres north west of Dewley Farm			
DESIGNATION:	Scheduled Monument	LIST ENTRY NUMBER:	1018678	
CONDITION:	Extensive significant problems	TREND:	Declining	
PRINCIPAL VULNERABILITY:	Animal burrowing - extensive	NEW ENTRY?:	No	
OWNER TYPE:	Private	CONTACT:	Kate Wilson 0191 269 1221	
SITE NAME:	Hadrian's Wall and vallum in wall mile 9, Blucher to	Dene House		
DESIGNATION:	Scheduled Monument, WHS	LIST ENTRY NUMBER:	1003790	
CONDITION:	Generally unsatisfactory with major localised problems	TREND:	Declining	
PRINCIPAL VULNERABILITY:	Arable ploughing	NEW ENTRY?:	No	
OWNER TYPE:	Private, multiple owners	CONTACT:	Mike Collins 0191 269 1212	

St John's Cemetery, Newcastle

Registered Park and Garden

Generally satisfactory but with

significant localised problems

upon Tyne

Medium

Declining

Local authority

Local authority

1001680

No

grade II, 4 LBs



© Historic England



© Historic England

	LIST ENTRY NUMBER:	1000761	Contact: Chris Mayes 0191 269 1226		
	SITE NAME:	Westgate Hill Cemetery, Newcastle upon Tyne	One of the earliest garden cemeteries in England (1829) and the earliest in the North East. Despite having lost its		
	DESIGNATION:	Registered Park and Garden grade II, 4 LBs, part in CA, WHS	chapel, and the original layout being obscured by vegetation, the character of the site remains legible. The remaining monuments are of a style particular to early		
	CONDITION:	Generally unsatisfactory with major localised problems	cemeteries and many have been damaged through weathering, vandalism and ivy growth. Invasive weeds and scrub, along with vandalism, anti-social behaviour and		
	VULNERABILITY:	Medium	minimal management, risks the loss of further legibility and		
	TREND:	Declining	fabric. A conservation management plan is now in place for the site.		
	NEW ENTRY ?:	No			

Contact: Chris Mayes 0191 269 1226

A burial board cemetery of 1857 where the twinned

northern entrance lodges and ornate joining arch (all listed

grade II) are derelict and subsiding, the latter permanently

propped. The chapels (grade II) are unused and fenced off

Mather Tomb (grade II), which is also fenced-off to prevent

although in fair condition. Boundary walls are subsiding. Many monuments are in poor condition, including the

further damage. Terraces and steps on Miser Hill are in

poor condition and overgrown.

PRIORITY CATEGORIES

- Immediate risk of further rapid deterioration or loss of fabric; no А
- solution agreed. Immediate risk of further rapid deterioration or loss of fabric; В solution agreed but not yet implemented.
- C Slow decay; no solution agreed.
- Slow decay; solution agreed but $\ \ F$ not yet implemented.

Under repair or in fair to good repair, but no user identified; or under threat of vacancy with no obvious new user (applicable only to buildings capable of beneficial use).

Repair scheme in progress and (where applicable) end use or user identified; or functionally redundant buildings with new use agreed but not yet implemented.

NOTE Last year's priority category is shown in brackets (otherwise, New Entry is noted).

- CA
- LB LPA
- Conservation Area Listed Building Local Planning Authority National Park NP
- RPG Registered Park and Garden Scheduled Monument
- SM
- UA Unitary Authority WHS World Heritage Site

NORTHUMBERLAND (UA) / NEWCASTLE UPON TYNE

SITE NAME:	Hadrian's Wall and vallum from Throckley to East Town House, Heddon-on-the-Wall in wall mile 11, Heddon-on-the-Wall		
DESIGNATION:	Scheduled Monument, WHS	LIST ENTRY NUMBER:	1010616
CONDITION:	Generally satisfactory but with significant localised problems	TREND:	Improving
PRINCIPAL VULNERABILITY:	Arable ploughing	NEW ENTRY?:	No
OWNER TYPE:	Mixed, multiple owners	CONTACT:	Mike Collins 0191 269 1212

NEWCASTLE UPON TYNE / GATESHEAD

Historic England	SITE NAME:	Battle of Newburn Ford	The Battle of Newburn Ford (1640) was the only battle of
	DESIGNATION:	Registered Battlefield, 6 LBs, 2 CAs	the Second Bishops' War. The Scottish Army took Newcastle by defeating the English at this river crossing. The Scottish campaign forced Charles I to raise an army
	CONDITION:	Generally satisfactory but with significant localised problems	against them and, after the loss of Newcastle, to pay them off. This expense meant Charles had to recall Parliament, which proved to be a critical step towards the English Civil
	VULNERABILITY:	High	War. The battlefield has been subject to piecemeal,
	TREND:	Stable	peripheral development. A report on the significance of the battlefield is now being used to inform planning decisions.
	PRIORITY CATEGORY:	B (B)	The impact is being monitored.
	OWNER TYPE:	Private, multiple owners	
	LIST ENTRY NUMBER:	1000025	Contact: Tom Gledhill 0191 269 1203

NORTH TYNESIDE

語のななが

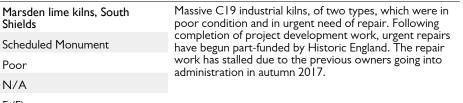
14

©

SITE NAME:	St Peter's, Wallsend		
DESIGNATION:	Conservation Area, 3 LBs	NEW ENTRY ?:	No
CONDITION:	Very bad	TREND:	No significant change
VULNERABILITY:	High	CONTACT:	Planning Policy (LPA) 0191 6432310

SOUTH TYNESIDE

© Historic England	SITE NAME: DESIGNATION: CONDITION:	Detached chimney at Cleadon Pumping Station, off Sunniside Lane Listed Building grade II*, CA Poor	Large square chimney, detached from boiler house. Built in 1860-62 in Italianate style by Thomas Hawksley. A prominent local landmark and one of a series of pumping stations along the north east coast. A condition survey and schedule of repairs have been prepared with funding from Historic England. Discussions are underway about a first phase of work.
	OCCUPANCY:	N/A	
	PRIORITY CATEGORY:	C (C)	
	OWNER TYPE:	Commercial company	
	LIST ENTRY NUMBER:	1416041	Contact: Kate Wilson 0191 269 1221



Contact: Tom Gledhill 0191 269 1203

© Historic England Archive

PRIORITY CATEGORIES

- Immediate risk of further rapid deterioration or loss of fabric; no А
- solution agreed. Immediate risk of further rapid deterioration or loss of fabric; в solution agreed but not yet implemented.
- C Slow decay; no solution agreed.
- Slow decay; solution agreed but F not yet implemented.

SITE NAME:

DESIGNATION:

CONDITION:

OCCUPANCY:

OWNER TYPE:

D

Е

PRIORITY CATEGORY:

LIST ENTRY NUMBER:

Under repair or in fair to good repair, but no user identified; or under threat of vacancy with no obvious new user (applicable only to buildings capable of beneficial use).

Shields

Poor

N/A

F (F)

1005911

Commercial company

Repair scheme in progress and (where applicable) end use or user identified; or functionally redundant buildings with new use agreed but not yet implemented.

NOTE Last year's priority category is shown in brackets (otherwise, New Entry is noted).

- CA
- LB LPA
- NP RPG
- Conservation Area Listed Building Local Planning Authority National Park
- Registered Park and Garden Scheduled Monument SM
- UA Unitary Authority WHS World Heritage Site

HERITAGE AT RISK 2020 / NORTH EAST AND YORKSHIRE / SOUTH TYNESIDE / SUNDERLAND



E NAME:	Christ Church, Grange Road West, Jarrow
signation:	Listed Place of Worship grade II
NDITION:	Poor
ORITY CATEGORY:	C (C)
VNER TYPE:	Religious organisation
T ENTRY NUMBER:	1025199

Parish church of 1868 by Johnson and Hicks in the Early English style. It has an aisled nave with steeply pitched slated roofs, a south porch and tall spire. Remedial works have been completed to the tip of the spire: however concerns remain about the deteriorating condition of the tower stonework. Discussions have taken place to identify potential sources of funding for repairs.

Contact: Kate Wilson 0191 269 1221

© Historic England

SITE NAME:	Cleadon, South Tyneside		
DESIGNATION:	Conservation Area, 15 LBs	NEW ENTRY?:	No
CONDITION:	Poor	TREND:	Deteriorating
VULNERABILITY:	Low	CONTACT:	Lucy Routledge (LPA) 0191 424 7592
SITE NAME:	East Boldon, South Tyneside		
DESIGNATION:	Conservation Area, 8 LBs	NEW ENTRY ?:	No
CONDITION:	Poor	TREND:	Deteriorating
VULNERABILITY:	Low	CONTACT:	Lucy Routledge (LPA) 0191 424 7592
SITE NAME:	Whitburn, South Tyneside		
DESIGNATION:	Conservation Area, 23 LBs	NEW ENTRY ?:	No
CONDITION:	Poor	TREND:	Deteriorating
VULNERABILITY:	Low	CONTACT:	Lucy Routledge (LPA) 0191 424 7592

SUNDERLAND

© Historic England	SITE NAME:	'F' Pit Museum - colliery engine house, Albany Way (East side)	'F' Pit was sunk in 1777 but the engine house wasn't built until 1926. The pit closed in 1968 and the site was cleared,
	DESIGNATION:	Scheduled Monument and Listed Building grade II	apart from the engine house. Representing a fine example of the winding technology used in the north east coalfield, the building re-opened as a museum in 1976. The museum
	CONDITION:	Poor	continues to open to limited, seasonal, hours. Historic England is in discussion with the owners about a short and
	OCCUPANCY:	Part occupied/part in use	longer term repair and conservation strategy.
	PRIORITY CATEGORY:	C (C)	
	OWNER TYPE:	Local authority	
	LIST ENTRY NUMBER:	1018224 and 1025422	Contact: Kate Wilson 0191 269 1221



© Churches Conservation Trust

	LIST ENTRY NOTIBER.		Contact. Nate Wilson 0171 267 1221
	SITE NAME:	Church of Holy Trinity, Church Street East, Sunderland	Former parish church, in the care of the Churches Conservation Trust since 1988. Built 1718-19, with a
	DESIGNATION:	Listed Building grade I, CA	rounded eastern apse added in 1735. The fabric of the building is deteriorating and there is structural movement,
	CONDITION:	Poor	particularly at the east end. A substantial grant was awarded by the National Lottery Heritage Fund in 2018 to
-	OCCUPANCY:	Vacant/not in use	repair the building and establish it as a new cultural venue
-	PRIORITY CATEGORY:	F (F)	('1719'). Urgent temporary repairs were completed with Historic England funding in March 2016. Substantive repairs
	OWNER TYPE:	Charity (heritage)	have commenced on site.
	LIST ENTRY NUMBER:	1208056	Contact: Maria Carballeira 0191 269 1230

PRIORITY CATEGORIES

Immediate risk of further rapid deterioration or loss of fabric; no А

D

Е

- solution agreed. Immediate risk of further rapid deterioration or loss of fabric; В solution agreed but not yet implemented.
- C Slow decay; no solution agreed.
- Slow decay; solution agreed but F not yet implemented.

Under repair or in fair to good repair, but no user identified; or under threat of vacancy with no obvious new user (applicable only to buildings capable of beneficial use).

Repair scheme in progress and (where applicable) end use or user identified; or functionally redundant buildings with new use agreed but not yet implemented.

NOTE Last year's priority category is shown in brackets (otherwise, New Entry is noted).

- CA
- LB LPA
- Conservation Area Listed Building Local Planning Authority National Park
- NP RPG
- Registered Park and Garden Scheduled Monument SM
- UA Unitary Authority WHS World Heritage Site

HERITAGE AT RISK 2020 / NORTH EAST AND YORKSHIRE / SUNDERLAND

	Lane, Silksworth formerly used as a students' hall of res early-C19 but with some earlier feature	Large house (previously known as Silksworth House), formerly used as a students' hall of residence. Mostly of the	
	DESIGNATION:	Listed Building grade II*, CA	early-C19 but with some earlier features. The property is vacant but has recently been acquired by a new owner
	CONDITION:	Poor	who has made the building weathertight and secure. Work has started to implement the approved planning consent
ALL IN	OCCUPANCY: Vacant/not in use scheme which will see the buildir	scheme which will see the building returned to a single	
	PRIORITY CATEGORY:	F (F)	residence.
	OWNER TYPE:	Private	
	LIST ENTRY NUMBER:	1279879	Contact: Martin Lowe 0191 269 1233

© Historic England

© Historic England

În	SITE NAME:	Monkwearmouth Station Museum, with screen walls, footbridge and waiting room, Sunderland	Former railway station, built in 1848 with additions of 1879, now a football museum. The site includes the main station building with pedimented portico and screen walls, an attached cast iron footbridge to the rear, and a waiting
	DESIGNATION:	Listed Building grade II*	room and long screen wall to the west platform. There is a maintenance backlog, resulting in decay and some water
	CONDITION:	Fair	ingress. A package of urgent repairs has recently been completed, and initial discussions have taken place to try
T	OCCUPANCY:	Part occupied/part in use	and establish a maintenance regime for the site as a whole.
T/	PRIORITY CATEGORY:	C (C)	
	OWNER TYPE:	Mixed, multiple owners	
	LIST ENTRY NUMBER:	1209029	Contact: Kate Wilson 0191 269 1221

	SITE NAME:	Chapel of Light, the former Church of St Columba, Cornhill Road, Sunderland	A large red brick church of 1888-90 by the prolific ecclesiastical architect Charles Hodgson Fowler. Italianate in style, it contains a complete scheme of interior
	DESIGNATION:	Listed Place of Worship grade II	decoration by the artist James Eadie-Reid, including a series of wall paintings. The paintings are starting to deteriorate
	CONDITION:	Poor	due to water penetration and dampness caused, in part, by defective rainwater gutters and pipes and by the absence of
	PRIORITY CATEGORY:	D (D)	an efficient internal heating system. A strategy for the
	OWNER TYPE:	Religious organisation	building's future is being developed.
	LIST ENTRY NUMBER:	1208179	Contact: Kate Wilson 0191 269 1221
storic England			

	SITE NAME:	Church of Holy Trinity, Usworth	Designed by John and Benjamin Green of Newcastle, Holy Trinity church was built in 1831-2. It consists of a wide
	DESIGNATION:	Listed Place of Worship grade II	aisleless nave with a bellcote over the west gable and a chancel with a south lean-to vestry. The slated roof
	CONDITION:	Poor	coverings over the nave are showing significant signs that they are reaching the end of their serviceable life, with
	PRIORITY CATEGORY:	D (D)	many areas of slipped and patched slating. There has be some water leakage internally. An unsuccessful funding for repairs was submitted in 2017 through the Nationa
	OWNER TYPE:	Religious organisation	
	LIST ENTRY NUMBER:	1025382	Lottery Heritage Fund Grants for Places of Worship scheme.
			Scheme.

© Historic England

© Historic England

© Hist



Contact: Kate Wilson 0191 269 1221 Formerly a parish church, built in 1862-64 by James Murray SITE NAME: Guru Gobind Singh Gurdwara of Coventry. Closed by the Church of England, the building Sikh Centre (Formerly Christ has been acquired by the Sikh community and continues as Church), Ryhope Road, Sunderland a place of worship. It contains high quality stained glass. A first phase of urgent repairs, including works to rainwater pipes and gutters, was completed in 2014 with funding Listed Place of Worship grade II, DESIGNATION: CA from the National Lottery Heritage Fund and Historic England Repair Grants for Places of Worship scheme. The CONDITION: Poor spire is in need of urgent repair. PRIORITY CATEGORY: C (C) OWNER TYPE: Religious organisation LIST ENTRY NUMBER: 1209657

Contact: Kate Wilson 0191 269 1221

PRIORITY CATEGORIES

- Immediate risk of further rapid deterioration or loss of fabric; no А
- solution agreed. Immediate risk of further rapid deterioration or loss of fabric; В solution agreed but not yet implemented.
- C Slow decay; no solution agreed.
- Slow decay; solution agreed but F not yet implemented.

D

Е

Under repair or in fair to good repair, but no user identified; or under threat of vacancy with no obvious new user (applicable only to buildings capable of beneficial use).

Repair scheme in progress and (where applicable) end use or user identified; or functionally redundant buildings with new use agreed but not yet implemented.

NOTE Last year's priority category is shown in brackets (otherwise, New Entry is noted).

- CA LB
- LPA
- Conservation Area Listed Building Local Planning Authority National Park NP
- RPG
- Registered Park and Garden Scheduled Monument SM
- UA Unitary Authority WHS World Heritage Site

SITE NAME:	Hasting Hill cursus and causewayed enclosure, 60	Hasting Hill cursus and causewayed enclosure, 600m south of Hasting Hill Farm			
DESIGNATION:	Scheduled Monument	LIST ENTRY NUMBER:	1016977		
CONDITION:	Extensive significant problems	TREND:	Unknown		
PRINCIPAL VULNERABILITY:	Arable ploughing	NEW ENTRY?:	No		
OWNER TYPE:	Private	CONTACT:	Sara Rushton 0191 269 1222		
SITE NAME:	Old Sunderland				
DESIGNATION:	Conservation Area, 10 LBs	NEW ENTRY?:	No		
CONDITION:	Very bad	TREND:	Improving		
VULNERABILITY:	Medium	CONTACT:	Mark Taylor (LPA) 0191 5611515		
SITE NAME:	Old Sunderland Riverside				
DESIGNATION:	Conservation Area, 11 LBs	NEW ENTRY?:	No		
CONDITION:	Very bad	TREND:	Improving		
VULNERABILITY:	Low	CONTACT:	Mark Taylor (LPA) 0191 5611515		
SITE NAME:	Sunniside				
DESIGNATION:	Conservation Area, 45 LBs, part in RPG grade II	NEW ENTRY?:	No		
CONDITION:	Very bad	TREND:	Improving		
VULNERABILITY:	Low	CONTACT:	Mark Taylor (LPA) 0191 5611515		

SUNDERLAND / GATESHEAD

	DE
	CC
// 1 N	00

© Gateshead Metropolitan Borough Council

SITE NAME:	Bowes Railway, track, wagon shop, hauler houses and associated sheds, structures and incline, Bowes Railway, Lamesley	Track and inclined track bed, sheds, hauler houses and associated workshops comprising part of the Bowes Railway, one of the earliest and best preserved examples of a rope haulage system. The site is vulnerable to vandalism. Since 2003, several repair schemes have been undertaken,
DESIGNATION:	Scheduled Monument	all part-funded by Historic England. These include repairs to the stone walling of the engineering shop at Springwell,
CONDITION:	Very bad	completed in 2017. A condition survey of the track bed and related structures between Blackfell and Blackham Hill
OCCUPANCY:	Part occupied/part in use	hauler houses has been prepared with Historic England
PRIORITY CATEGORY:	B (B)	funding.
OWNER TYPE:	Charity (heritage)	
LIST ENTRY NUMBER:	1003723	Contact: Sara Rushton 0191 269 1222

EAST RIDING OF YORKSHIRE (UA)



© Historic England

SITE NAME:	Boat hoist on south side of south dock, Bridge Street, Goole	Boat hois transfer o 'Tom Puo
DESIGNATION:	Listed Building grade II*, CA	boats we contents
CONDITION:	Poor	vessel. Tl were peo
OCCUPANCY:	Vacant/not in use	Structura
PRIORITY CATEGORY:	C (C)	with func Further p
OWNER TYPE:	Commercial company	steelwor
LIST ENTRY NUMBER:	1083214	Contact:

ist of c1862 invented by WH Bartholomew to coal from canal compartment boats, known as iddings', into seagoing vessels. The compartment ere raised hydraulically and tipped to empty their down a chute and into the hold of the waiting here were originally five of these hoists, which eculiar to Goole; this is the last remaining example. al timber and cladding repairs were carried out ding from Historic England and the owner in 2016. phases of work are required to put all timbers and rk into good repair.

Contact: John-Paul Walker 01904 601943

PRIORITY CATEGORIES

Immediate risk of further rapid deterioration or loss of fabric; no А

- solution agreed. Immediate risk of further rapid В deterioration or loss of fabric; solution agreed but not yet implemented.
- C Slow decay; no solution agreed.
- Slow decay; solution agreed but F not yet implemented.

D

Е

Under repair or in fair to good repair, but no user identified; or under threat of vacancy with no obvious new user (applicable only to buildings capable of beneficial use).

Repair scheme in progress and (where applicable) end use or user identified; or functionally redundant buildings with new use agreed but not yet implemented.

NOTE Last year's priority category is shown in brackets (otherwise, New Entry is noted).

ABBREVIATIONS

ŬA

- CA
- LB LPA
- Conservation Area Listed Building Local Planning Authority National Park NP
- RPG Registered Park and Garden Scheduled Monument
- SM
- Unitary Authority World Heritage Site WHS

HERITAGE AT RISK 2020 / NORTH EAST AND YORKSHIRE / EAST	
THEIRINGE AT RISK 2020 / HORTTLEAST AND TORRSHIRE / EAST	

HERITAGE AT RISK 2020 / NORTH	H EAST AND YORKSHIF	RE / EAST RIDING OF YORKSHIRE (UA)			
	SITE NAME:	Paull Point Battery, coastal artillery battery and Submarine Mining Establishment, Paull	A gun battery was established in 1542 and rebuilt in 1807 The present large complex was built in 1861-4 and remodelled in 1894. It was designed to defend Hull and the Humber Earthon back opdoes a vact irregular		
	DESIGNATION:	Scheduled Monument, LB grade II, part in CA	the Humber. Earthen banks enclose a vast irregular pentagon parallel with the Humber with long brick-built single-storey barrack blocks on the north side. The		
	CONDITION:	Very bad	buildings are deteriorating, with significant water ingress through the flat roofs and the earthen ramparts are		
	OCCUPANCY:	Vacant/not in use	overgrown.		
	PRIORITY CATEGORY:	A (A)			
D Historic England	OWNER TYPE:	Private			
	LIST ENTRY NUMBER:	1020425	Contact: Giles Proctor 01904 601981		
	SITE NAME:	Paull Holme Tower, Thorngumbald Road, Paull	Mid C15 three storey brick tower house in a scheduled moated site, originally part of a larger manorial complex. A		
10 11	DESIGNATION:	Scheduled Monument and Listed Building grade I	unique survival for this region. Restored and re-roofed in 1871, but it subsequently became ruinous again. Historic England Grant has supported the reinstatement of the roo and the rebuilding of the crenellations. Some further		
0	CONDITION:	Fair			
	OCCUPANCY:	Vacant/not in use	repairs are required to low-level brickwork and the ground floor vault.		
	PRIORITY CATEGORY:	D (D)			
	OWNER TYPE:	Private			
© Historic England	LIST ENTRY NUMBER:	1007875 and 1366242	Contact: Giles Proctor 01904 601981		
	SITE NAME:	Haltemprice Priory Farmhouse, Abbey Lane, Willerby	Fragmentary remains of a farmhouse dating largely from th CI7 to CI9, incorporating sections of reused medieval and		
	DESIGNATION:	Scheduled Monument and Listed Building grade II*	C16 fabric. In a very advanced state of decay. The site h recently been sold with planning permission for reconstruction to form new dwelling.		
	CONDITION:	Very bad			
A.M. and	OCCUPANCY:	Vacant/not in use			
A State State	PRIORITY CATEGORY:	B (B)			
	OWNER TYPE:	Private			
© Historic England	LIST ENTRY NUMBER:	1019825 and 1103364	Contact: Nicola Brown 01904 601985		
La A	SITE NAME:	Church of St Mary, Cowlam Lane, Cowlam, Cottam	A small church, incorporating medieval fabric, but restored and rebuilt in 1853, apparently by Miss Sykes of Sledmere		
914	DESIGNATION:	Listed Place of Worship grade II	House. It has an outstanding Norman font. The church is unusually located in a farmyard. The roofs are in poor		
-	CONDITION:	Poor	condition and the stonework is deteriorating.		
	PRIORITY CATEGORY:	C (C)			
	OWNER TYPE:	Religious organisation			
	LIST ENTRY NUMBER:	1083789	Contact: Giles Proctor 01904 601981		
© Historic England					
	SITE NAME:	Church of All Saints, Main Street, Aughton, Ellerton	Medieval village church, associated with the Pilgrimage of Grace (1536). Generally in good condition, but with some		
111	DESIGNATION:	Listed Place of Worship grade I	structural movement to the top of the tower.		
D	CONDITION:	Poor			
	PRIORITY CATEGORY:	C (C)			
	OWNER TYPE:	Religious organisation			
	LIST ENTRY NUMBER:	1346742	Contact: Giles Proctor 01904 601981		

© Historic England

PRIORITY CATEGORIES

- Immediate risk of further rapid deterioration or loss of fabric; no А
- B Immediate risk of further rapid deterioration or loss of fabric; solution agreed.
 C Slow decay; no solution agreed.

 D Slow decay; solution agreed but F not yet implemented.
 E Under repair or in fair to good repair, but no user identified; or under threat of vacancy with no obvious new user (applicable only to buildings capable of beneficial use) use).

Repair scheme in progress and (where applicable) end use or user identified; or functionally redundant buildings with new use agreed but not yet implemented.

NOTE Last year's priority category is shown in brackets (otherwise, New Entry is noted).

- CA Conservation Area LB Listed Building LPA Local Planning Authon NP National Park RPG Registered Park and 0 SM Scheduled Monumen UA Unitary Authority WHS World Heritage Site Conservation Area Listed Building Local Planning Authority National Park Registered Park and Garden Scheduled Monument

	SITE NAME:	Church of St Mary, The Green, Full Sutton	A small medieval church, extensively rebuilt in 1845 by GT Andrews. The calcareous sandstone of the walls is eroding
(Market	DESIGNATION:	Listed Place of Worship grade II	and the roof is in poor condition.
- 1.	CONDITION:	Poor	
SIL	PRIORITY CATEGORY:	C (C)	
- Link	OWNER TYPE:	Religious organisation	
	LIST ENTRY NUMBER:	1083836	Contact: Giles Proctor 01904 601981

© Historic England

SITE NAME:	Church of St John, Church Street, Goole	An early Victorian church, dominating the skyline of Goole. The stonework to the upper part of the central tower is
DESIGNATION:	Listed Place of Worship grade II, CA	eroding and the roofs are in poor condition.
CONDITION:	Poor	
PRIORITY CATEGORY:	C (C)	
OWNER TYPE:	Religious organisation	
LIST ENTRY NUMBER:	1083215	Contact: Giles Proctor 01904 601981

© Historic England



	SITE NAME:	Church of St Augustine, Church Lane, Hedon	Large and important medieval church, CI3 to CI5. The central tower dominates the town. A programme of
1	DESIGNATION:	Listed Place of Worship grade I, CA	repairs over the years has addressed many issues, but parts of the building are still in poor repair, including the north transept and nave aisles.
1	CONDITION:	Poor	
	PRIORITY CATEGORY:	C (C)	
	OWNER TYPE:	Religious organisation	
- Same	LIST ENTRY NUMBER:	1346568	Contact: Giles Proctor 01904 601981

© Historic England

	SITE NAME:	Church of St Mary, Church Lane, Hook	Small medieval church. The roof coverings are in poor condition and there is some deterioration of the
	DESIGNATION:	Listed Place of Worship grade II*	stonework.
2 m *	CONDITION:	Poor	
·	PRIORITY CATEGORY:	C (C)	
	OWNER TYPE:	Religious organisation	
Li	LIST ENTRY NUMBER:	1160360	Contact: Giles Proctor 01904 601981

© Historic England



SITE NAME:	Church of St Lawrence, High Street, Snaith and Cowick	Large parish church incorporating fabric dating to C12 and a C13 tower. A National Lottery Heritage Fund Grants for
DESIGNATION:	Listed Place of Worship grade I, CA	Places of Worship Repair grant was accepted in 2018 and repair works to the roofs and high level masonry have been completed. A further phase of work to repair low level
CONDITION:	Fair	masonry is still required.
PRIORITY CATEGORY:	C (F)	
OWNER TYPE:	Religious organisation	
LIST ENTRY NUMBER:	1161899	Contact: Giles Proctor 01904 601981

© Historic England

PR	TΥ	CAT	EC	GOR	IES	

- А
- Immediate risk of further rapid deterioration or loss of fabric; no solution agreed. Immediate risk of further rapid deterioration or loss of fabric; solution agreed but not yet implemented В implemented.
- C Slow decay; no solution agreed.

D Е

Slow decay; solution agreed but F not yet implemented. Under repair or in fair to good repair, but no user identified; or under threat of vacancy with no obvious new user (applicable only to buildings capable of beneficial use) use).

Repair scheme in progress and (where applicable) end use or user identified; or functionally redundant buildings with new use agreed but not yet implemented.

NOTE Last year's priority category is shown in brackets (otherwise, New Entry is noted).

- CA Conservation Area LB Listed Building LPA Local Planning Authon NP National Park RPG Registered Park and 0 SM Scheduled Monumen UA Unitary Authority WHS World Heritage Site
 - Conservation Area Listed Building Local Planning Authority National Park Registered Park and Garden Scheduled Monument

SITE NAME:	Bewick Hall moated site, Aldbrough			
DESIGNATION:	Scheduled Monument	LIST ENTRY NUMBER:	1007848	
CONDITION:	Generally satisfactory but with significant localised problems	TREND:	Declining	
PRINCIPAL VULNERABILITY:	Scrub/tree growth	NEW ENTRY?:	No	
OWNER TYPE:	Private	CONTACT:	Nicola Brown 01904 601985	
SITE NAME:	Four round barrows 780m north east of Littlewoo	d Lodge, Bishop Bu	irton	
DESIGNATION:	Scheduled Monument	LIST ENTRY NUMBER:	1007563	
CONDITION:	Extensive significant problems	TREND:	Declining	
PRINCIPAL VULNERABILITY:	Arable ploughing	NEW ENTRY?:	No	
OWNER TYPE:	Private	CONTACT:	Jenny Lee 01904 601933	
SITE NAME:	Round barrow 900m north east of Littlewood Lod	ge, Bishop Burton		
DESIGNATION:	Scheduled Monument	LIST ENTRY NUMBER:	1007440	
CONDITION:	Extensive significant problems	TREND:	Declining	
PRINCIPAL VULNERABILITY:	Arable ploughing	NEW ENTRY?:	No	
OWNER TYPE:	Private	CONTACT:	Jenny Lee 01904 601933	
SITE NAME:	Three round barrows 800m north east of Littlewo	od Lodge, Bishop B	Burton	
DESIGNATION:	Scheduled Monument	LIST ENTRY NUMBER:	1007573	
CONDITION:	Extensive significant problems	TREND:	Declining	
PRINCIPAL VULNERABILITY:	Arable ploughing	NEW ENTRY ?:	No	
OWNER TYPE:	Private	CONTACT:	Jenny Lee 01904 601933	
SITE NAME:	Five round barrows 700m north east of Littlewood	l Lodge, Bishop Bur	rton / Newbald	
DESIGNATION:	Scheduled Monument	LIST ENTRY NUMBER:	1007401	
CONDITION:	Extensive significant problems	TREND:	Declining	
PRINCIPAL VULNERABILITY:	Arable ploughing	NEW ENTRY?:	No	
OWNER TYPE:	Private	CONTACT:	Jenny Lee 01904 601933	
SITE NAME:	Round barrow south east of Cot Nab Farm, Bishop	o Wilton		
DESIGNATION:	Scheduled Monument	LIST ENTRY NUMBER:	1009386	
CONDITION:	Extensive significant problems	TREND:	Declining	
PRINCIPAL VULNERABILITY:	Arable ploughing	NEW ENTRY?:	No	
OWNER TYPE:	Private	CONTACT:	Jenny Lee 01904 601933	
SITE NAME:	Site of Archbishop's moated palace and fishponds,	Hall Garth, Bishop	Wilton	
DESIGNATION:	Scheduled Monument, part in CA	LIST ENTRY NUMBER:	1009383	
CONDITION:	Generally satisfactory but with significant localised problems	TREND:	Declining	
PRINCIPAL VULNERABILITY:	Drainage/dewatering	NEW ENTRY?:	No	
OWNER TYPE:	Private	CONTACT:	Nicola Brown 01904 601985	
SITE NAME:	Romano-British villa at Cockle Pits, near Brantingh	am, Brantingham		
DESIGNATION:	Scheduled Monument	LIST ENTRY NUMBER:	1014736	
CONDITION:	Extensive significant problems	TREND:	Declining	
PRINCIPAL VULNERABILITY:	Arable ploughing	NEW ENTRY?:	No	
	Private	CONTACT:	Jenny Lee 01904 601933	

PRIORITY CATEGORIES

Immediate risk of further rapid deterioration or loss of fabric; no А

Immediate risk of further rapid deterioration or loss of fabric; solution agreed but not yet В

implemented. C Slow decay; no solution agreed.

 D Slow decay; solution agreed but F not yet implemented.
 E Under repair or in fair to good repair, but no user identified; or under threat of vacancy with no obvious new user (applicable only to buildings capable of beneficial use) use).

Repair scheme in progress and (where applicable) end use or user identified; or functionally redundant buildings with new use agreed but not yet implemented.

NOTE Last year's priority category is shown in brackets (otherwise, New Entry is noted).

- CA Conservation Area LB Listed Building LPA Local Planning Authon NP National Park RPG Registered Park and 0 SM Scheduled Monumen UA Unitary Authority WHS World Heritage Site Conservation Area Listed Building Local Planning Authority National Park Registered Park and Garden Scheduled Monument

SITE NAME:	Bowl barrow, 500m south of Buckton Barn, Bridlin	igton		
DESIGNATION:	Scheduled Monument	LIST ENTRY NUMBER:	1013624	
CONDITION:	Extensive significant problems	TREND:	Declining	
PRINCIPAL VULNERABILITY:	Arable ploughing	NEW ENTRY?:	No	
OWNER TYPE:	Private	CONTACT:	Jenny Lee 01904 601933	
SITE NAME:	Bowl barrow, 500m SSW of Buckton Barn, Bridlington			
DESIGNATION:	Scheduled Monument	LIST ENTRY NUMBER:	1013623	
CONDITION:	Generally unsatisfactory with major localised problems	TREND:	Declining	
PRINCIPAL VULNERABILITY:	Arable ploughing	NEW ENTRY?:	No	
OWNER TYPE:	Private	CONTACT:	Nicola Brown 01904 601985	
SITE NAME:	Moated site at North Park Farm, Burstwick			
DESIGNATION:	Scheduled Monument	LIST ENTRY NUMBER:	1008047	
CONDITION:	Generally satisfactory but with significant localised _{TREND:}		Declining	
PRINCIPAL VULNERABILITY:	Scrub/tree growth	NEW ENTRY?:	No	
OWNER TYPE:	Private CONTACT: Nic		Nicola Brown 01904 601985	
SITE NAME:	Site south of Maiden's Grave Farm, Burton Fleming, Burton Fleming			
DESIGNATION:	Scheduled Monument	LIST ENTRY NUMBER:	1005514	
CONDITION:	Generally unsatisfactory with major localised problems	TREND:	Unknown	
PRINCIPAL VULNERABILITY:	Arable ploughing NEW ENTRY: No		No	
OWNER TYPE:	Private	CONTACT:	Jenny Lee 01904 601933	
SITE NAME:	Site revealed by aerial photography north west of a	Argam Cottages, Bi	urton Fleming / Grindale	
DESIGNATION:	Scheduled Monument	LIST ENTRY NUMBER:	1005211	
CONDITION:	Extensive significant problems	TREND:	Declining	
PRINCIPAL VULNERABILITY:	Arable ploughing	NEW ENTRY?:	No	
OWNER TYPE:	Private	CONTACT:	Jenny Lee 01904 601933	
SITE NAME:	Bowl barrow 200m west of Crest Cottages, Carna	by		
DESIGNATION:	Scheduled Monument	LIST ENTRY NUMBER:	1007733	
CONDITION:	Extensive significant problems	TREND:	Declining	
PRINCIPAL VULNERABILITY:	Arable ploughing	NEW ENTRY?:	No	
OWNER TYPE:	Private	CONTACT:	Nicola Brown 01904 601985	
SITE NAME:	Moated site and two fishponds 80m south west of	Parkhouse Farm, C	herry Burton	
DESIGNATION:	Scheduled Monument	LIST ENTRY NUMBER:	1007842	
CONDITION:	Generally satisfactory but with significant localised problems	TREND:	Declining	
PRINCIPAL VULNERABILITY:	Scrub/tree growth	NEW ENTRY?:	No	
OWNER TYPE:	Private	CONTACT:	Nicola Brown 01904 601985	

PRIORITY CATEGORIES

Immediate risk of further rapid deterioration or loss of fabric; no А

- Immediate risk of further rapid deterioration or loss of fabric; solution agreed but not yet В
- implemented. C Slow decay; no solution agreed.

 D Slow decay; solution agreed but F not yet implemented.
 E Under repair or in fair to good repair, but no user identified; or under threat of vacancy with no obvious new user (applicable only to buildings capable of beneficial use) use).

Repair scheme in progress and (where applicable) end use or user identified; or functionally redundant buildings with new use agreed but not yet implemented.

NOTE Last year's priority category is shown in brackets (otherwise, New Entry is noted).

- CA Conservation Area LB Listed Building LPA Local Planning Authon NP National Park RPG Registered Park and 0 SM Scheduled Monumen UA Unitary Authority WHS World Heritage Site
 - Conservation Area Listed Building Local Planning Authority National Park Registered Park and Garden Scheduled Monument

SITE NAME:	Round barrow 700m north east of Collingwood Fa	ırm, Cottam	
DESIGNATION:	Scheduled Monument	LIST ENTRY NUMBER:	1007861
CONDITION:	Extensive significant problems	TREND:	Declining
PRINCIPAL VULNERABILITY:	Arable ploughing	NEW ENTRY?:	No
OWNER TYPE:	Private	CONTACT:	Jenny Lee 01904 601933
SITE NAME:	Baynard Castle, Cottingham		
DESIGNATION:	Scheduled Monument, LB grade II, CA	LIST ENTRY NUMBER:	1019823
CONDITION:	Generally satisfactory but with significant localised problems	TREND:	Declining
PRINCIPAL VULNERABILITY:	Drainage/dewatering	NEW ENTRY?:	No
OWNER TYPE:	Private	CONTACT:	Jenny Lee 01904 601933
ITE NAME:	Money Hill round barrow, Dalton Holme		
DESIGNATION:	Scheduled Monument	LIST ENTRY NUMBER:	1007923
CONDITION:	Generally satisfactory but with significant localised problems	TREND:	Declining
PRINCIPAL VULNERABILITY:	Arable ploughing	NEW ENTRY?:	No
OWNER TYPE:	Private	Jenny Lee 01904 601933	
ITE NAME:	Site of deserted village of Grimston, East Garton		
DESIGNATION:	Scheduled Monument	LIST ENTRY NUMBER:	1021241
CONDITION:	Generally unsatisfactory with major localised TREND: problems		Declining
PRINCIPAL VULNERABILITY:	Coastal erosion NEW ENTRY?: No		No
OWNER TYPE:	Utility	CONTACT:	Jenny Lee 01904 601933
SITE NAME:	Motte and bailey castle, fishpond and moated site r	north and east of A	ughton church, Ellerton
DESIGNATION:	Scheduled Monument	LIST ENTRY NUMBER:	1007973
CONDITION:	Generally satisfactory but with minor localised problems	TREND:	Improving
PRINCIPAL VULNERABILITY:	Scrub/tree growth	NEW ENTRY?:	No
OWNER TYPE:	Private	CONTACT:	Jenny Lee 01904 601933
ITE NAME:	Bowl barrow 150m NNE of Towthorpe High Barn	, Fimber	
DESIGNATION:	Scheduled Monument	LIST ENTRY NUMBER:	1013702
CONDITION:	Extensive significant problems	TREND:	Declining
PRINCIPAL VULNERABILITY:	Arable ploughing	NEW ENTRY?:	No
OWNER TYPE:	Private	CONTACT:	Jenny Lee 01904 601933
SITE NAME:	Settlement at Blealands Nook, Fimber / Sledmere /	Wetwang	
DESIGNATION:	Scheduled Monument	LIST ENTRY NUMBER:	1005205
CONDITION:	Extensive significant problems	TREND:	Declining
PRINCIPAL VULNERABILITY:	Arable ploughing	NEW ENTRY?:	No
OWNER TYPE:	Private	CONTACT:	Jenny Lee 01904 601933

PRIORITY CATEGORIES

Immediate risk of further rapid deterioration or loss of fabric; no А

- Immediate risk of further rapid deterioration or loss of fabric; solution agreed but not yet В implemented.
- C Slow decay; no solution agreed.

 D Slow decay; solution agreed but F not yet implemented.
 E Under repair or in fair to good repair, but no user lidentified; or under threat of vacancy with no obvious new user (applicable only to buildings capable of beneficial use) use).

Repair scheme in progress and (where applicable) end use or user identified; or functionally redundant buildings with new use agreed but not yet implemented.

NOTE Last year's priority category is shown in brackets (otherwise, New Entry is noted).

- CA Conservation Area LB Listed Building LPA Local Planning Authon NP National Park RPG Registered Park and 0 SM Scheduled Monumen UA Unitary Authority WHS World Heritage Site Conservation Area Listed Building Local Planning Authority National Park Registered Park and Garden Scheduled Monument

Scheduled Monument Extensive significant problems	LIST ENTRY NUMBER:	1007852	
Extensive significant problems			
v 1	TREND:	Declining	
Arable ploughing	NEW ENTRY?:	No	
Private	CONTACT:	Jenny Lee 01904 601933	
Round barrow 400m south west of Low Farm,	Garton		
Scheduled Monument	LIST ENTRY NUMBER:	1007856	
Extensive significant problems	TREND:	Declining	
Arable ploughing	NEW ENTRY?:	No	
Private	CONTACT:	Jenny Lee 01904 601933	
Round barrow 420m south west of Low Farm,	Garton		
Scheduled Monument	LIST ENTRY NUMBER:	1007857	
Extensive significant problems	TREND:	Declining	
Arable ploughing	NEW ENTRY?:	No	
Private	CONTACT:	Jenny Lee 01904 601933	
Round barrow 440m south west of Low Farm,	Garton		
Scheduled Monument	LIST ENTRY NUMBER:	1007854	
Extensive significant problems	TREND:	Declining	
Arable ploughing	NEW ENTRY?:	No	
Private	CONTACT:	Jenny Lee 01904 601933	
Round barrow 450m south west of Low Farm, Garton			
Scheduled Monument	LIST ENTRY NUMBER:	1007853	
Extensive significant problems	TREND:	Declining	
Arable ploughing	NEW ENTRY?:	No	
Private	CONTACT:	Jenny Lee 01904 601933	
Round barrow 500m south east of Low Farm,	Garton		
Scheduled Monument	LIST ENTRY NUMBER:	1008810	
Extensive significant problems	TREND:	Declining	
Arable ploughing	NEW ENTRY?:	No	
Private	CONTACT:	Jenny Lee 01904 601933	
Round barrow 500m south of Low Farm, Gart	on		
Scheduled Monument	LIST ENTRY NUMBER:	1009394	
Extensive significant problems	TREND:	Declining	
Arable ploughing	NEW ENTRY?:	No	
Private	CONTACT:	Jenny Lee 01904 601933	
Round barrow 700m south of Low Farm, Gart	on		
Scheduled Monument	LIST ENTRY NUMBER:	1007850	
Extensive significant problems	TREND:	Declining	
	Round barrow 400m south west of Low Farm, Scheduled Monument Extensive significant problems Arable ploughing Private Round barrow 420m south west of Low Farm, Scheduled Monument Extensive significant problems Arable ploughing Private Round barrow 440m south west of Low Farm, Scheduled Monument Extensive significant problems Arable ploughing Private Round barrow 440m south west of Low Farm, Scheduled Monument Extensive significant problems Arable ploughing Private Round barrow 450m south west of Low Farm, Scheduled Monument Extensive significant problems Arable ploughing Private Round barrow 500m south east of Low Farm, Gart Scheduled Monument Extensive significant problems Arable ploughing Private Round barrow 500m south east of Low Farm, Gart Scheduled Monument Extensive significant problems Arable ploughing Private	Round barrow 400m south west of Low Farm, Garton Scheduled Monument LIST ENTRY NUMBER: Extensive significant problems TREND: Arable ploughing NEW ENTRY?: Private CONTACT: Scheduled Monument LIST ENTRY NUMBER: Extensive significant problems TREND: Arable ploughing NEW ENTRY: Private CONTACT: Round barrow 440m south west of Low Farm, Garton: CONTACT: Round barrow 440m south west of Low Farm, Garton: LIST ENTRY NUMBER: Scheduled Monument LIST ENTRY NUMBER: Extensive significant problems TREND: Arable ploughing NEW ENTRY: Private CONTACT: Scheduled Monument LIST ENTRY NUMBER: Extensive significant problems TREND: Arable ploughing NEW ENTRY: Scheduled Monument LIST ENTRY NUMBER: Extensive significant problems TREND: Arable ploughing NEW ENTRY: Private CONTACT: Scheduled Monument LIST ENTRY NUMBER: Extensive significant problems TREND: Arable plou	

PRIORITY CATEGORIES

Immediate risk of further rapid deterioration or loss of fabric; no А

Immediate risk of further rapid deterioration or loss of fabric; solution agreed but not yet В

implemented. C Slow decay; no solution agreed.

 D Slow decay; solution agreed but F not yet implemented.
 E Under repair or in fair to good repair, but no user identified; or under threat of vacancy with no obvious new user (applicable only to buildings capable of beneficial use) use).

Repair scheme in progress and (where applicable) end use or user identified; or functionally redundant buildings with new use agreed but not yet implemented.

NOTE Last year's priority category is shown in brackets (otherwise, New Entry is noted).

- CA Conservation Area LB Listed Building LPA Local Planning Authon NP National Park RPG Registered Park and 0 SM Scheduled Monumen UA Unitary Authority WHS World Heritage Site
- Conservation Area Listed Building Local Planning Authority National Park Registered Park and Garden Scheduled Monument

SITE NAME:	Round barrow 700m south of Low Farm, Ga	rton	
DESIGNATION:	Scheduled Monument	LIST ENTRY NUMBER:	1007855
CONDITION:	Extensive significant problems	TREND:	Declining
PRINCIPAL VULNERABILITY:	Arable ploughing	No	
OWNER TYPE:	Private	CONTACT:	Jenny Lee 01904 601933
SITE NAME:	Round barrow 750m south of Low Farm, Gai	rton	
DESIGNATION:	Scheduled Monument	LIST ENTRY NUMBER:	1007851
CONDITION:	Extensive significant problems	TREND:	Declining
PRINCIPAL VULNERABILITY:	Arable ploughing	NEW ENTRY?:	No
OWNER TYPE:	Private	CONTACT:	Jenny Lee 01904 601933
SITE NAME:	Linear earthwork running from the head of V settlement site, Garton / Sledmere / Wetwan	Varren Dale towards Sle g	dmere Field Farm and associated
DESIGNATION:	Scheduled Monument	LIST ENTRY NUMBER:	1007736
CONDITION:	Extensive significant problems	TREND:	Declining
PRINCIPAL VULNERABILITY:	Arable ploughing	NEW ENTRY?:	No
OWNER TYPE:	Private, multiple owners	CONTACT:	Jenny Lee 01904 601933
SITE NAME:	Bowl barrow 550m north east of Goodmanh	am Wold Farm, Goodma	inham
DESIGNATION:	Scheduled Monument	LIST ENTRY NUMBER:	1008933
CONDITION:	Generally unsatisfactory with major localised problems	TREND:	Unknown
PRINCIPAL VULNERABILITY:	Arable ploughing	NEW ENTRY ?:	No
OWNER TYPE:	Private	CONTACT:	Nicola Brown 01904 601985
SITE NAME:	Bowl barrow 550m south west of Enthorpe H	House, Goodmanham	
DESIGNATION:	Scheduled Monument	LIST ENTRY NUMBER:	1008923
CONDITION:	Extensive significant problems	TREND:	Declining
PRINCIPAL VULNERABILITY:	Arable ploughing	NEW ENTRY?:	No
OWNER TYPE:	Private	CONTACT:	Nicola Brown 01904 601985
SITE NAME:	Bowl barrow 1000m north east of Goodman	ham Wold Farm, Goodm	nanham
DESIGNATION:	Scheduled Monument	LIST ENTRY NUMBER:	1008934
CONDITION:	Extensive significant problems	TREND:	Declining
PRINCIPAL VULNERABILITY:	Arable ploughing	NEW ENTRY?:	No
OWNER TYPE:	Private	CONTACT:	Nicola Brown 01904 601985
SITE NAME:	Twelve bowl barrows 800m north of Goodm	anham Wold Farm, Goo	dmanham
DESIGNATION:	Scheduled Monument	LIST ENTRY NUMBER:	1007642
CONDITION:	Extensive significant problems	TREND:	Declining
PRINCIPAL VULNERABILITY:	Arable ploughing	NEW ENTRY?:	No
OWNER TYPE:	Private	CONTACT:	Nicola Brown 01904 601985
SITE NAME:	Bowl barrow 400m NNW of East Greenwick	k Farm, Huggate	
DESIGNATION:	Scheduled Monument	LIST ENTRY NUMBER:	1014727
CONDITION:	Extensive significant problems	TREND:	Stable
PRINCIPAL VULNERABILITY:	Arable ploughing	NEW ENTRY?:	No

PRIORITY CATEGORIES

Immediate risk of further rapid deterioration or loss of fabric; no А

Immediate risk of further rapid deterioration or loss of fabric; solution agreed but not yet В

implemented. C Slow decay; no solution agreed.

D Slow decay; solution agreed but F not yet implemented.
 E Under repair or in fair to good repair, but no user identified; or under threat of vacancy with no obvious new user (applicable only to buildings capable of beneficial use)

use).

Repair scheme in progress and (where applicable) end use or user identified; or functionally redundant buildings with new use agreed but not yet implemented.

NOTE Last year's priority category is shown in brackets (otherwise, New Entry is noted).

- CA Conservation Area LB Listed Building LPA Local Planning Authon NP National Park RPG Registered Park and 0 SM Scheduled Monumen UA Unitary Authority WHS World Heritage Site
 - Conservation Area Listed Building Local Planning Authority National Park Registered Park and Garden Scheduled Monument

SITE NAME:	Bowl barrow on Huggate Wold, 840m ENE of Wa	termanhole Reserv	oir, Huggate		
DESIGNATION:	Scheduled Monument	LIST ENTRY NUMBER:	1013860		
CONDITION:	Extensive significant problems	TREND:	Declining		
PRINCIPAL VULNERABILITY:	Arable ploughing	NEW ENTRY?:	No		
OWNER TYPE:	Private	CONTACT:	Jenny Lee 01904 601933		
SITE NAME:	Round barrow 320m south west of High Barn Farm, Huggate				
DESIGNATION:	Scheduled Monument	LIST ENTRY NUMBER:	1012479		
CONDITION:	Extensive significant problems	TREND:	Declining		
PRINCIPAL VULNERABILITY:	Arable ploughing	NEW ENTRY?:	No		
OWNER TYPE:	Private	CONTACT:	Nicola Brown 01904 601985		
SITE NAME:	Round barrow 390m south west of High Barn Farn	n, Huggate			
DESIGNATION:	Scheduled Monument	LIST ENTRY NUMBER:	1012489		
CONDITION:	Extensive significant problems	TREND:	Declining		
PRINCIPAL VULNERABILITY:	Arable ploughing	NEW ENTRY?:	No		
OWNER TYPE:	Private	CONTACT:	Nicola Brown 01904 601985		
SITE NAME:	Sections of linear boundary dyke in Cow Dale Plan	tation, Rabbit Dale	and Oxland Plantation, Huggate		
DESIGNATION:	Scheduled Monument	LIST ENTRY NUMBER:	1015570		
CONDITION:	Extensive significant problems	TREND:	Declining		
PRINCIPAL VULNERABILITY:	Arable ploughing	NEW ENTRY?:	No		
OWNER TYPE:	Private	CONTACT:	Jenny Lee 01904 601933		
SITE NAME:	Two bowl barrows on Huggate Wold, 600m north west of Horsedale Plantation, Huggate				
DESIGNATION:	Scheduled Monument	LIST ENTRY NUMBER:	1013855		
CONDITION:	Extensive significant problems	TREND:	Declining		
PRINCIPAL VULNERABILITY:	Arable ploughing	NEW ENTRY?:	No		
OWNER TYPE:	Private	CONTACT:	Jenny Lee 01904 601933		
SITE NAME:	Shaw Fosse moated site, Humbleton				
DESIGNATION:	Scheduled Monument	LIST ENTRY NUMBER:	1007847		
CONDITION:	Generally satisfactory but with significant localised problems	TREND:	Stable		
PRINCIPAL VULNERABILITY:	Scrub/tree growth	NEW ENTRY?:	No		
OWNER TYPE:	Private	CONTACT:	Nicola Brown 01904 601985		
SITE NAME:	Nunnery Hill and adjacent earthworks, Little Kelk,	Kelk			
DESIGNATION:	Scheduled Monument	LIST ENTRY NUMBER:	1005202		
CONDITION:	Extensive significant problems	TREND:	Declining		
PRINCIPAL VULNERABILITY:	Arable ploughing	NEW ENTRY?:	No		
OWNER TYPE:	Private	CONTACT:	Nicola Brown 01904 601985		
SITE NAME:	Gallows Hill round barrow, Kilham				
DESIGNATION:	Scheduled Monument	LIST ENTRY NUMBER:	1016737		
CONDITION:	Extensive significant problems	TREND:	Declining		
PRINCIPAL VULNERABILITY:	Arable ploughing	NEW ENTRY?:	No		

PRIORITY CATEGORIES

Immediate risk of further rapid deterioration or loss of fabric; no А

Immediate risk of further rapid deterioration or loss of fabric; solution agreed but not yet В

implemented. C Slow decay; no solution agreed.

 D Slow decay; solution agreed but F not yet implemented.
 E Under repair or in fair to good repair, but no user identified; or under threat of vacancy with no obvious new user (applicable only to buildings capable of beneficial use) use).

Repair scheme in progress and (where applicable) end use or user identified; or functionally redundant buildings with new use agreed but not yet implemented.

NOTE Last year's priority category is shown in brackets (otherwise, New Entry is noted).

- CA Conservation Area LB Listed Building LPA Local Planning Authon NP National Park RPG Registered Park and 0 SM Scheduled Monumen UA Unitary Authority WHS World Heritage Site
 - Conservation Area Listed Building Local Planning Authority National Park Registered Park and Garden Scheduled Monument

SITE NAME:	Round barrow 350m south east of Fordham Farm,	Kirby Underdale		
DESIGNATION:	Scheduled Monument	LIST ENTRY NUMBER:	1013165	
CONDITION:	Extensive significant problems	TREND:	Stable	
PRINCIPAL VULNERABILITY:	Arable ploughing	NEW ENTRY?:	No	
OWNER TYPE:	Private	CONTACT:	Jenny Lee 01904 601933	
SITE NAME:	Round barrow 850m north east of Wayrham Farm	, Kirby Underdale		
DESIGNATION:	Scheduled Monument	LIST ENTRY NUMBER:	1008351	
CONDITION:	Extensive significant problems	TREND:	Declining	
PRINCIPAL VULNERABILITY:	Arable ploughing	NEW ENTRY?:	No	
OWNER TYPE:	Private	CONTACT:	Jenny Lee 01904 601933	
SITE NAME:	Round barrow 900m north east of Wayrham Farm	, Kirby Underdale		
DESIGNATION:	Scheduled Monument	LIST ENTRY NUMBER:	1008362	
CONDITION:	Extensive significant problems	TREND:	Declining	
PRINCIPAL VULNERABILITY:	Arable ploughing	NEW ENTRY?:	No	
OWNER TYPE:	Private	Jenny Lee 01904 601933		
SITE NAME:	Round barrow south east of South Wold Farm, Kirby Underdale			
DESIGNATION:	Scheduled Monument LIST ENTRY NUMBER:		1009384	
CONDITION:	Generally satisfactory but with significant localised TREND: Dec		Declining	
PRINCIPAL VULNERABILITY:	Arable clipping NEW ENTRY		No	
OWNER TYPE:	Private CONTACT: Jenny Lee 01		Jenny Lee 01904 601933	
SITE NAME:	Section of linear boundary dyke 390m west of South Wold Farm, Kirby Underdale			
DESIGNATION:	Scheduled Monument	LIST ENTRY NUMBER:	1015610	
CONDITION:	Generally unsatisfactory with major localised problems	TREND:	Declining	
PRINCIPAL VULNERABILITY:	Arable ploughing	NEW ENTRY?:	No	
OWNER TYPE:	Private	CONTACT:	Jenny Lee 01904 601933	
SITE NAME:	Moated site at Metham Hall Farm, Laxton			
DESIGNATION:	Scheduled Monument	LIST ENTRY NUMBER:	1007972	
CONDITION:	Generally unsatisfactory with major localised problems	TREND:	Declining	
PRINCIPAL VULNERABILITY:	Scrub/tree growth	NEW ENTRY?:	No	
			Nicola Brown 01904 601985	
OWNER TYPE:	Moated site 100m north of Parkhouse Farm, Leconfield			
	Moated site 100m north of Parkhouse Farm, Lecor	nfield		
OWNER TYPE: SITE NAME: DESIGNATION:	Moated site 100m north of Parkhouse Farm, Lecor Scheduled Monument	IIST ENTRY NUMBER:	1008292	
SITE NAME:			1008292 Declining	
SITE NAME: DESIGNATION:	Scheduled Monument Generally satisfactory but with significant localised	LIST ENTRY NUMBER:		
SITE NAME: DESIGNATION: CONDITION:	Scheduled Monument Generally satisfactory but with significant localised problems	LIST ENTRY NUMBER:	Declining	

PRIORITY CATEGORIES

Immediate risk of further rapid deterioration or loss of fabric; no А

- Immediate risk of further rapid deterioration or loss of fabric; solution agreed but not yet В
- implemented. C Slow decay; no solution agreed.

 D Slow decay; solution agreed but F not yet implemented.
 E Under repair or in fair to good repair, but no user lidentified; or under threat of vacancy with no obvious new user (applicable only to buildings capable of beneficial use) use).

Repair scheme in progress and (where applicable) end use or user identified; or functionally redundant buildings with new use agreed but not yet implemented.

NOTE Last year's priority category is shown in brackets (otherwise, New Entry is noted).

- CA Conservation Area LB Listed Building LPA Local Planning Authon NP National Park RPG Registered Park and 0 SM Scheduled Monumen UA Unitary Authority WHS World Heritage Site Conservation Area Listed Building Local Planning Authority National Park Registered Park and Garden Scheduled Monument

SITE NAME:	Moated site 550m south east of Scorborough Hall,	Leconfield	
DESIGNATION:	Scheduled Monument	LIST ENTRY NUMBER:	1016250
CONDITION:	Generally unsatisfactory with major localised problems	TREND:	Unknown
PRINCIPAL VULNERABILITY:	Scrub/tree growth	No	
OWNER TYPE:	Private	CONTACT:	Nicola Brown 01904 601985
SITE NAME:	Moated site of Leconfield Castle, Leconfield		
DESIGNATION:	Scheduled Monument	LIST ENTRY NUMBER:	1007949
CONDITION:	Generally satisfactory but with significant localised problems	TREND:	Declining
PRINCIPAL VULNERABILITY:	Drainage/dewatering	NEW ENTRY?:	No
OWNER TYPE:	Private	CONTACT:	Nicola Brown 01904 601985
SITE NAME:	Hayholme moated site, Leven		
DESIGNATION:	Scheduled Monument	LIST ENTRY NUMBER:	1008043
CONDITION:	Generally unsatisfactory with major localised problems	TREND:	Declining
PRINCIPAL VULNERABILITY:	Scrub/tree growth NEW ENTRY?: No		No
OWNER TYPE:	Private	Nicola Brown 01904 601985	
SITE NAME:	Hall Garth motte and bailey, Lockington		
DESIGNATION:	Scheduled Monument, part in CA LIST ENTRY NUMBER: 1021289		1021289
CONDITION:	Generally satisfactory but with significant localised problems	TREND:	Unknown
PRINCIPAL VULNERABILITY:	Dewatering	NEW ENTRY?:	No
OWNER TYPE:	Private	CONTACT:	Jenny Lee 01904 601933
SITE NAME:	Cleaving Hall moated site, Londesborough		
DESIGNATION:	Scheduled Monument	LIST ENTRY NUMBER:	1007817
CONDITION:	Extensive significant problems	TREND:	Declining
PRINCIPAL VULNERABILITY:	Arable ploughing	NEW ENTRY?:	No
OWNER TYPE:	Private	CONTACT:	Nicola Brown 01904 601985
SITE NAME:	Bowl barrow 100m north east of High Wold Farm	, Market Weighton	
DESIGNATION:	Scheduled Monument	LIST ENTRY NUMBER:	1013672
CONDITION:	Extensive significant problems	TREND:	Declining
PRINCIPAL VULNERABILITY:	Arable ploughing	NEW ENTRY?:	No
OWNER TYPE:	Private	CONTACT:	Jenny Lee 01904 601933
SITE NAME:	Bowl barrow 110m east of High Wold Farm, Mark	et Weighton	
DESIGNATION:	Scheduled Monument	LIST ENTRY NUMBER:	1012091
CONDITION:	Extensive significant problems	TREND:	Declining
PRINCIPAL VULNERABILITY:	Arable ploughing	NEW ENTRY?:	No
OWNER TYPE:	Private	CONTACT:	Jenny Lee 01904 601933

PRIORITY CATEGORIES

Immediate risk of further rapid deterioration or loss of fabric; no А

- Immediate risk of further rapid deterioration or loss of fabric; solution agreed but not yet В implemented. C Slow decay; no solution agreed.

 D Slow decay; solution agreed but F not yet implemented.
 E Under repair or in fair to good repair, but no user identified; or under threat of vacancy with no obvious new user (applicable only to buildings capable of beneficial use) use).

Repair scheme in progress and (where applicable) end use or user identified; or functionally redundant buildings with new use agreed but not yet implemented.

NOTE Last year's priority category is shown in brackets (otherwise, New Entry is noted).

- CA Conservation Area LB Listed Building LPA Local Planning Authon NP National Park RPG Registered Park and 0 SM Scheduled Monumen UA Unitary Authority WHS World Heritage Site Conservation Area Listed Building Local Planning Authority National Park Registered Park and Garden Scheduled Monument
- 55

Scheduled Monument Extensive significant problems Arable ploughing Private Bowl barrow 320m north east of High Wold Scheduled Monument	LIST ENTRY NUMBER: TREND: NEW ENTRY?: CONTACT:	1012092 Declining No		
Arable ploughing Private Bowl barrow 320m north east of High Wold	NEW ENTRY?:	-		
Private Bowl barrow 320m north east of High Wold		No		
Bowl barrow 320m north east of High Wold	CONTACT:			
		Jenny Lee 01904 601933		
Scheduled Monument	Farm, Market Weighton			
Scheduled Fiondifient	LIST ENTRY NUMBER:	1012090		
Extensive significant problems	TREND:	Declining		
Arable ploughing	NEW ENTRY ?:	No		
Private CONTACT: Jenny Lee 01904				
Bowl barrow 400m south of High Wold Farn	n, Market Weighton			
Scheduled Monument	LIST ENTRY NUMBER:	1012100		
Extensive significant problems	TREND:	Declining		
Arable ploughing	NEW ENTRY?:	No		
Private	CONTACT:	Jenny Lee 01904 601933		
Bowl barrow 450m north east of High Wold	Farm, Market Weighton			
Scheduled Monument	LIST ENTRY NUMBER:	1014256		
Extensive significant problems	TREND:	Declining		
Arable ploughing	NEW ENTRY?:	No		
Private	CONTACT:	Jenny Lee 01904 601933		
Bowl barrow 450m north of High Wold Farn	n, Market Weighton			
Scheduled Monument	LIST ENTRY NUMBER:	1012089		
Extensive significant problems	TREND:	Declining		
Arable ploughing	NEW ENTRY?:	No		
Private	CONTACT:	Jenny Lee 01904 601933		
Bowl barrow 550m north of High Wold Farn	n, Market Weighton			
Scheduled Monument	LIST ENTRY NUMBER:	1012088		
Extensive significant problems	TREND:	Declining		
Arable ploughing	NEW ENTRY?:	No		
Private	CONTACT:	Jenny Lee 01904 601933		
Six bowl barrows 300m north east of High V	Vold Farm, Market Weigł	nton		
Scheduled Monument	LIST ENTRY NUMBER:	1007501		
Extensive significant problems	TREND:	Declining		
Arable ploughing	NEW ENTRY?:	No		
Private	CONTACT:	Jenny Lee 01904 601933		
Four bowl barrows 450m south east of High	Wold Farm, Market Wei	ghton / Sancton		
Scheduled Monument	LIST ENTRY NUMBER:	1012103		
Extensive significant problems	TREND:	Declining		
Arable ploughing	NEW ENTRY?:	No		
	Bowl barrow 400m south of High Wold Fame Scheduled Monument Extensive significant problems Arable ploughing Private Bowl barrow 450m north east of High Wold Scheduled Monument Extensive significant problems Arable ploughing Private Bowl barrow 450m north of High Wold Fame Scheduled Monument Extensive significant problems Arable ploughing Private Bowl barrow 450m north of High Wold Fame Scheduled Monument Extensive significant problems Arable ploughing Private Bowl barrow 550m north of High Wold Fame Scheduled Monument Extensive significant problems Arable ploughing Private Six bowl barrows 300m north east of High V Scheduled Monument Extensive significant problems Arable ploughing Private Six bowl barrows 300m north east of High V Scheduled Monument Extensive significant problems Arable ploughing Private Four bowl	Bowl barrow 400m south of High Wold Farm, Market Weighton Scheduled Monument UIST ENTRY NUMBER: Extensive significant problems TREND: Arable ploughing NEW ENTRY? Private CONTACT: Bowl barrow 450m north east of High Wold Farm, Market Weighton Scheduled Monument UIST ENTRY NUMBER: Extensive significant problems TREND: Arable ploughing NEW ENTRY? Private CONTACT: Bowl barrow 450m north of High Wold Farm, Market Weighton Scheduled Monument UIST ENTRY NUMBER: Extensive significant problems TREND: Arable ploughing NEW ENTRY? Private CONTACT: Bowl barrow 450m north of High Wold Farm, Market Weighton Scheduled Monument UIST ENTRY NUMBER: Extensive significant problems TREND: Arable ploughing NEW ENTRY? Private CONTACT: Bowl barrow 550m north of High Wold Farm, Market Weighton Scheduled Monument UIST ENTRY NUMBER: Extensive significant problems TREND: Arable ploughing NEW ENTRY? Private CONTACT: Scheduled Monument UIST ENTRY NUMBER: Extensive significant problems TREND: Arable ploughing NEW ENTRY? Private CONTACT: Six bowl barrows 300m north east of High Wold Farm, Market Weigft Scheduled Monument UIST ENTRY NUMBER: Extensive significant problems TREND: Arable ploughing NEW ENTRY? Private CONTACT: Four bowl barrows 450m south east of High Wold Farm, Market Weigft Scheduled Monument UIST ENTRY NUMBER: Extensive significant problems TREND: Arable ploughing NEW ENTRY? Private CONTACT: Four bowl barrows 450m south east of High Wold Farm, Market Weigft Scheduled Monument UIST ENTRY NUMBER: Extensive significant problems TREND: Arable ploughing NEW ENTRY? Private CONTACT: Four bowl barrows 450m south east of High Wold Farm, Market Weigft Scheduled Monument UIST ENTRY NUMBER: Extensive significant problems TREND: Arable ploughing NEW ENTRY? Private CONTACT: Four bowl barrows 450m south east of High Wold Farm, Market Weigft Scheduled Monument UIST ENTRY NUMBER: Extensive significant problems TREND:		

PRIORITY CATEGORIES

Immediate risk of further rapid deterioration or loss of fabric; no А

Immediate risk of further rapid deterioration or loss of fabric; solution agreed but not yet В

implemented. C Slow decay; no solution agreed.

 D Slow decay; solution agreed but F not yet implemented.
 E Under repair or in fair to good repair, but no user identified; or under threat of vacancy with no obvious new user (applicable only to buildings capable of beneficial use) use).

Repair scheme in progress and (where applicable) end use or user identified; or functionally redundant buildings with new use agreed but not yet implemented.

NOTE Last year's priority category is shown in brackets (otherwise, New Entry is noted).

- CA Conservation Area LB Listed Building LPA Local Planning Authon NP National Park RPG Registered Park and 0 SM Scheduled Monumen UA Unitary Authority WHS World Heritage Site Conservation Area Listed Building Local Planning Authority National Park Registered Park and Garden Scheduled Monument
- 56

SITE NAME:	Bowl barrow 340m south east of Watermanhol	e Reservoir, Millingtor	1	
DESIGNATION:	Scheduled Monument	LIST ENTRY NUMBER:	1013865	
CONDITION:	Extensive significant problems	TREND:	Declining	
PRINCIPAL VULNERABILITY:	Arable ploughing NEW ENTRY?: No			
OWNER TYPE:	Private	CONTACT:	Nicola Brown 01904 60198	
SITE NAME:	Dane's Graves, Nafferton / Kilham			
DESIGNATION:	Scheduled Monument	LIST ENTRY NUMBER:	1005230	
CONDITION:	Generally unsatisfactory with major localised problems	TREND:	Declining	
PRINCIPAL VULNERABILITY:	Dumping	NEW ENTRY?:	No	
OWNER TYPE:	Private	CONTACT:	Jenny Lee 01904 601933	
SITE NAME:	Five round barrows 750m south east of Newba	d Lodge, Newbald		
DESIGNATION:	Scheduled Monument	LIST ENTRY NUMBER:	1007325	
CONDITION:	Extensive significant problems	TREND:	Declining	
PRINCIPAL VULNERABILITY:	Arable ploughing	NEW ENTRY ?:	No	
OWNER TYPE:	Private	CONTACT:	Jenny Lee 01904 601933	
SITE NAME:	Round barrow 400m south west of Newbald Lo	odge, Newbald		
DESIGNATION:	Scheduled Monument	LIST ENTRY NUMBER:	1011654	
CONDITION:	Extensive significant problems	TREND:	Declining	
PRINCIPAL VULNERABILITY:	Arable ploughing NEW ENTRY?: No			
OWNER TYPE:	Private CONTACT: Jenny Lee 01			
SITE NAME:	Round barrow 620m south east of Newbald Lo	dge, Newbald		
DESIGNATION:	Scheduled Monument	LIST ENTRY NUMBER:	1007323	
CONDITION:	Extensive significant problems	TREND:	Declining	
PRINCIPAL VULNERABILITY:	Arable ploughing	NEW ENTRY?:	No	
OWNER TYPE:	Private	CONTACT:	Jenny Lee 01904 601933	
SITE NAME:	Round barrow 700m north east of Littlewood L	odge, Newbald		
DESIGNATION:	Scheduled Monument	LIST ENTRY NUMBER:	1007353	
CONDITION:	Extensive significant problems	TREND:	Declining	
PRINCIPAL VULNERABILITY:	Arable ploughing	NEW ENTRY ?:	No	
OWNER TYPE:	Private	CONTACT:	Jenny Lee 01904 601933	
SITE NAME:	Paull Point Battery, coastal artillery battery and	Submarine Mining Esta	blishment, Paull	
DESIGNATION:	Scheduled Monument, LB grade II, part in CA	LIST ENTRY NUMBER:	1020425	
CONDITION:	Generally unsatisfactory with major localised problems	TREND:	Declining	
PRINCIPAL VULNERABILITY:	Coastal erosion	NEW ENTRY?:	No	
OWNER TYPE:	Private	CONTACT:	Giles Proctor 01904 601981	
SITE NAME:	Roman villa site, Rudston			
DESIGNATION:	Scheduled Monument	LIST ENTRY NUMBER:	1005222	
CONDITION:	Extensive significant problems	TREND:	Declining	
PRINCIPAL VULNERABILITY:	Arable ploughing	NEW ENTRY ?:	No	
	Private	CONTACT:	Jenny Lee 01904 601933	

PRIORITY CATEGORIES

Immediate risk of further rapid deterioration or loss of fabric; no А

Immediate risk of further rapid deterioration or loss of fabric; solution agreed but not yet В

implemented. C Slow decay; no solution agreed.

D Slow decay; solution agreed but F not yet implemented.
 E Under repair or in fair to good repair, but no user identified; or under threat of vacancy with no obvious new user (applicable only to buildings capable of beneficial use)

use).

Repair scheme in progress and (where applicable) end use or user identified; or functionally redundant buildings with new use agreed but not yet implemented.

NOTE Last year's priority category is shown in brackets (otherwise, New Entry is noted).

ABBREVIATIONS

CA Conservation Area LB Listed Building LPA Local Planning Authon NP National Park RPG Registered Park and 0 SM Scheduled Monumen UA Unitary Authority WHS World Heritage Site

Conservation Area Listed Building Local Planning Authority National Park Registered Park and Garden Scheduled Monument

SITE NAME:	Rudston Beacon and round barrows to east, Rudst	ton		
DESIGNATION:	Scheduled Monument	LIST ENTRY NUMBER:	1005231	
CONDITION:	Extensive significant problems	TREND:	Declining	
PRINCIPAL VULNERABILITY:	Arable ploughing	NEW ENTRY?:	No	
OWNER TYPE:	Private	CONTACT:	Jenny Lee 01904 601933	
SITE NAME:	Round barrow 550m south west of Hessleskew, Sa	ancton		
DESIGNATION:	Scheduled Monument	LIST ENTRY NUMBER:	1007725	
CONDITION:	Extensive significant problems	TREND:	Declining	
PRINCIPAL VULNERABILITY:	Arable ploughing	NEW ENTRY?:	No	
OWNER TYPE:	Private	CONTACT:	Jenny Lee 01904 601933	
SITE NAME:	Skipsea Castle: 11th century motte and bailey cast	le and inland harbou	ur, Skipsea	
DESIGNATION:	Scheduled Monument	LIST ENTRY NUMBER:	1011212	
CONDITION:	Generally satisfactory but with significant localised problems	TREND:	Declining	
PRINCIPAL VULNERABILITY:	Drainage/dewatering	NEW ENTRY?:	No	
OWNER TYPE:	Private	CONTACT:	Nicola Brown 01904 601985	
SITE NAME:	Moated site, fishponds and associated earthworks	at Manor House, Sk	kirpenbeck	
DESIGNATION:	Scheduled Monument	LIST ENTRY NUMBER:	1015614	
CONDITION:	Generally satisfactory but with significant localised problems	TREND:	Declining	
PRINCIPAL VULNERABILITY:	Drainage/dewatering	NEW ENTRY?:	No	
OWNER TYPE:	Private	CONTACT:	NTACT: Nicola Brown 01904 601985	
SITE NAME:	Round barrow 1300m east of Life Hill, Sledmere			
DESIGNATION:	Scheduled Monument	LIST ENTRY NUMBER:	1007858	
CONDITION:	Extensive significant problems	TREND:	Declining	
PRINCIPAL VULNERABILITY:	Arable ploughing	NEW ENTRY?:	No	
OWNER TYPE:	Private	CONTACT:	Jenny Lee 01904 601933	
SITE NAME:	Round barrow 1400m east of Life Hill, Sledmere			
DESIGNATION:	Scheduled Monument	LIST ENTRY NUMBER:	1007859	
CONDITION:	Extensive significant problems	TREND:	Declining	
PRINCIPAL VULNERABILITY:	Arable ploughing	NEW ENTRY?:	No	
OWNER TYPE:	Private	CONTACT:	Jenny Lee 01904 601933	
SITE NAME:	Round barrow 1650m east of Life Hill, Sledmere			
DESIGNATION:	Scheduled Monument	LIST ENTRY NUMBER:	1007860	
CONDITION:	Extensive significant problems	TREND:	Declining	
PRINCIPAL VULNERABILITY:	Arable ploughing	NEW ENTRY?:	No	
OWNER TYPE:	Private	CONTACT:	Jenny Lee 01904 601933	
ITE NAME:	Moated site at St Lois Farm, Sutton upon Derwent	t		
DESIGNATION:	Scheduled Monument	LIST ENTRY NUMBER:	1007818	
CONDITION:	Generally satisfactory but with significant localised problems	TREND:	Declining	
PRINCIPAL VULNERABILITY:	Drainage/dewatering	NEW ENTRY?:	No	
OWNER TYPE:	Private	CONTACT:	Nicola Brown 01904 601985	
 RIORITY CATEGORIES Immediate risk of further rapid deterioration or loss of fabric; r solution agreed. Immediate risk of further rapid deterioration or loss of fabric; solution agreed but not yet implemented. Slow decay; no solution agreed. 	E Under repair or in fair to good repair, but no user identified; or under threat of vacancy with no obvious new user (applicable only to buildings capable of beneficial	e or Last year's prie ally shown in brack ew use New Entry is r	ority category is kets (otherwise, noted).	

SITE NAME:	Heavy Anti-aircraft gunsite, 350m west of Butt Far	m, Walkington	
DESIGNATION:	Scheduled Monument	LIST ENTRY NUMBER:	1019186
CONDITION:	Generally satisfactory but with significant localised problems	TREND:	Improving
RINCIPAL VULNERABILITY:	Deterioration - in need of management	NEW ENTRY?:	No
DWNER TYPE:	Private	CONTACT:	Jenny Lee 01904 601933
ITE NAME:	Bowl barrow 210m south east of Blanch Farm, Wa	rter	
DESIGNATION:	Scheduled Monument	LIST ENTRY NUMBER:	1013456
CONDITION:	Extensive significant problems	TREND:	Declining
PRINCIPAL VULNERABILITY:	Arable ploughing	NEW ENTRY ?:	No
OWNER TYPE:	Private	CONTACT:	Nicola Brown 01904 601985
ITE NAME:	Section of linear boundary dyke between Sylvan Da Warter	ale and Warren Far	m, north west of Coldwold Farm,
DESIGNATION:	Scheduled Monument	LIST ENTRY NUMBER:	1016191
CONDITION:	Generally satisfactory but with significant localised problems	TREND:	Declining
PRINCIPAL VULNERABILITY:	Arable clipping	NEW ENTRY?:	No
OWNER TYPE:	Private	CONTACT:	Nicola Brown 01904 601985
SITE NAME:	Two bowl barrows 300m south east of Blanch Farr	n, Warter	
DESIGNATION:	Scheduled Monument	LIST ENTRY NUMBER:	1013458
CONDITION:	Extensive significant problems	TREND:	Declining
PRINCIPAL VULNERABILITY:	Arable ploughing	NEW ENTRY?:	No
OWNER TYPE:	Private	CONTACT:	Nicola Brown 01904 601985
SITE NAME:	Haltemprice Augustinian priory, Willerby		
DESIGNATION:	Scheduled Monument and Listed Building grade II*	LIST ENTRY NUMBER:	1019825 and 1103364
CONDITION:	Generally unsatisfactory with major localised problems	TREND:	Declining
PRINCIPAL VULNERABILITY:	Arable ploughing	NEW ENTRY?:	No
OWNER TYPE:	Private	CONTACT:	Nicola Brown 01904 601985
SITE NAME:	Bowl barrow 580m west of High Fordon Farm, We	old Newton	
DESIGNATION:	Scheduled Monument	LIST ENTRY NUMBER:	1007743
CONDITION:	Extensive significant problems	TREND:	Declining
PRINCIPAL VULNERABILITY:	Arable ploughing	NEW ENTRY?:	No
OWNER TYPE:	Private	CONTACT:	Jenny Lee 01904 601933
SITE NAME:	Bowl barrow 600m west of High Fordon Farm, We	old Newton	
DESIGNATION:	Scheduled Monument	LIST ENTRY NUMBER:	1007742
CONDITION:	Extensive significant problems	TREND:	Declining
PRINCIPAL VULNERABILITY:	Arable ploughing	NEW ENTRY?:	No
OWNER TYPE:	Private	CONTACT:	Jenny Lee 01904 601933

PRIORITY CATEGORIES

Immediate risk of further rapid deterioration or loss of fabric; no А

- Immediate risk of further rapid deterioration or loss of fabric; solution agreed but not yet В
- implemented. C Slow decay; no solution agreed.

 D Slow decay; solution agreed but F not yet implemented.
 E Under repair or in fair to good repair, but no user lidentified; or under threat of vacancy with no obvious new user (applicable only to buildings capable of beneficial use) use).

Repair scheme in progress and (where applicable) end use or user identified; or functionally redundant buildings with new use agreed but not yet implemented.

NOTE Last year's priority category is shown in brackets (otherwise, New Entry is noted).

- CA Conservation Area LB Listed Building LPA Local Planning Authon NP National Park RPG Registered Park and 0 SM Scheduled Monumen UA Unitary Authority WHS World Heritage Site Conservation Area Listed Building Local Planning Authority National Park Registered Park and Garden Scheduled Monument

HERITAGE AT RISK 2020 / NORTH EAST AND YORKSHIRE / EAST RIDING OF YORKSHIRE (UA) / KINGSTON UPON HULL, CITY OF (UA)

	SITE NAME:	Thwaite Hall, Cottingham	Grounds of a villa developed mainly in the 1870s/80s, but
	DESIGNATION:	Registered Park and Garden grade II, CA	modified in the mid-C20 to provide accommodation for the University College of Hull. Grounds partly developed as a botanical garden. Problems with flood damage in 2007
	CONDITION:	Generally satisfactory but with significant localised problems	and drainage problems are affecting mature planting and lawns around the lake. Buildings on site are currently unused and development proposals for conversion and
	VULNERABILITY:	High	additional housing have been submitted to the local
the are	TREND:	Declining	planning authority.
© Historic England	NEW ENTRY ?:	No	
	OWNER TYPE:	Private	
	LIST ENTRY NUMBER:	1000137	Contact: Chris Mayes 0191 269 1226

D Historic England	SITE NAME:	Londesborough Park, Londesborough	Gardens laid out in the late C17 wholly or partly by Ro Hooke for the first Lord Burlington, with alterations an
	DESIGNATION:	Registered Park and Garden grade II*, 5 LBs, part in CA	additions by the third Lord Burlington in the early to mid- C18. Park with avenues of early C18 date, park has earlier origins. Kitchen garden of 1730-5 with cascades and
	CONDITION:	Generally satisfactory but with significant localised problems	entrances aligned with parkland avenues. Extensive parkland requiring more detailed study of historic development of the planting design, key avenues and vistas.
	VULNERABILITY:	High	Structures in walled garden in state of deterioration. The
	TREND:	Improving	west gates have been repaired and some management of the avenue has been carried out.
	NEW ENTRY?:	No	
	OWNER TYPE:	Private, multiple owners	
	LIST ENTRY NUMBER:	1000924	Contact: Chris Mayes 0191 269 1226

SITE NAME:	Bridlington Quay, Bridlington, Bridlington		
DESIGNATION:	Conservation Area, 19 LBs	NEW ENTRY ?:	No
CONDITION:	Very bad	TREND:	Improving
VULNERABILITY:	Low	CONTACT:	Stephen Walker 01482 393724
SITE NAME:	Goole, East Riding of Yorkshire		
DESIGNATION:	Conservation Area, 12 LBs	NEW ENTRY?:	No
CONDITION:	Very bad	TREND:	Deteriorating significantly
VULNERABILITY:	Low	CONTACT:	Stephen Walker 01482 393724
KINGSTON UPON H	ULL, CITY OF (UA)		
SITE NAME:	Beverley Road, Hull		

SITE NAME:	Beverley Road, Hull		
DESIGNATION:	Conservation Area, 12 LBs	NEW ENTRY?:	No
CONDITION:	Very bad	TREND:	Improving
VULNERABILITY:	Low	CONTACT:	Philip Hampel (LPA) 01482 612343
SITE NAME:	Col Andreador Distala I I all		
SHE NAME.	St Andrew's Dock, Hull		
DESIGNATION:	Conservation Area, LB grade II	NEW ENTRY?:	No
	•	NEW ENTRY?: TREND:	No No significant change
DESIGNATION:	Conservation Area, LB grade II		

PRIORITY CATEGORIES

Immediate risk of further rapid deterioration or loss of fabric; no А

- Immediate risk of further rapid deterioration or loss of fabric; solution agreed but not yet В implemented.
- C Slow decay; no solution agreed.

 D Slow decay; solution agreed but F not yet implemented.
 E Under repair or in fair to good repair, but no user identified; or under threat of vacancy with no obvious new user (applicable only to buildings capable of beneficial use) use).

Repair scheme in progress and (where applicable) end use or user identified; or functionally redundant buildings with new use agreed but not yet implemented.

NOTE Last year's priority category is shown in brackets (otherwise, New Entry is noted).

- CA Conservation Area LB Listed Building LPA Local Planning Authon NP National Park RPG Registered Park and 0 SM Scheduled Monumen UA Unitary Authority WHS World Heritage Site Conservation Area Listed Building Local Planning Authority National Park Registered Park and Garden Scheduled Monument

NORTH YORKSHIRE

CRAVEN

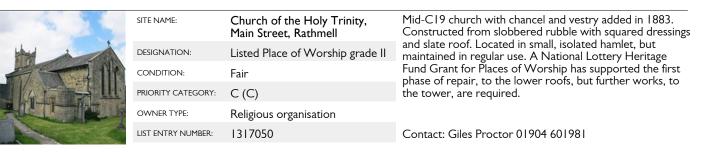


SITE NAME:	Dale End Mill, Lothersdale	Mill dating from 1795 with later extensions and alterations.
DESIGNATION:	Listed Building grade II*, part in CA	The waterwheel of 1861, which is in very poor condition, is considered to be the largest internal wheel in England. The roofs of the mill are deteriorating and the base of the mill
CONDITION:	Poor	chimney is in poor condition. Discussions are underway with the owner to find a solution for the whole complex
OCCUPANCY:	Part occupied/part in use	and an application for grant aid has been received.
PRIORITY CATEGORY:	C (C)	
OWNER TYPE:	Private	
LIST ENTRY NUMBER:	1132272	Contact: Bryan Davies 01904 601867

© Historic England Archive

	SITE NAME:	Cappleside Barn, Rathmell	A high status barn dated 1714 exhibiting high quality design
DESIGNATION: Listed Building grade II* masonry construction a	and craftmanship with an early example of watershot masonry construction and ornamented oak roof structure.		
-8-97	CONDITION:	Poor	Slates are missing from the roof and high level masonry is in poor condition. Listed building consent for repairs to the
	OCCUPANCY:	Vacant/not in use	envelope of the building has recently been granted.
- Aller	PRIORITY CATEGORY:	D (D)	
	OWNER TYPE:	Private	
	LIST ENTRY NUMBER:	1449248	Contact: Nicola Brown 01904 601985

© Historic England



© Historic England

HAMBLETON

	SITE NAME:	West Lodge, Thornton Stud, Newsham Road, Newsham with Breckenbrough	Late C18 lodge and entrance gateway. Some roof repairs were undertaken in spring 2014. Further work is needed in order to return the lodge to use.
	DESIGNATION:	Listed Building grade II*	
	CONDITION:	Poor	
	OCCUPANCY:	Vacant/not in use	
	PRIORITY CATEGORY:	C (C)	
	OWNER TYPE:	Private	
© Historic England	LIST ENTRY NUMBER:	1150821	Contact: Giles Proctor 01904 601981

h	SITE NAME:	Snape Castle, Snape with Thorp
	DESIGNATION:	Scheduled Monument and Listed Building grade I, RPG grade II, part in CA
	CONDITION:	Very bad
	OCCUPANCY:	Part occupied/part in use
	PRIORITY CATEGORY:	A (A)
	OWNER TYPE:	Private
© Historic England	LIST ENTRY NUMBER:	1004908 and 1190147

Е

in a poor condition. The upper parts of the towers are particularly unstable. Much repointing is required elsewhere. The front range is divided into two dwellings.

Castle dated to c1430, with additions and alterations in the

C16 and C18. It is comprised of extensive ruins, including

some vaulted rooms and two towers. The rear ranges are

Contact: Nicola Brown 01904 601985

PRIORITY CATEGORIES

- Immediate risk of further rapid deterioration or loss of fabric; no А
- solution agreed. Immediate risk of further rapid deterioration or loss of fabric; В solution agreed but not yet implemented.
- C Slow decay; no solution agreed.
- Slow decay; solution agreed but F not yet implemented. D Under repair or in fair to good repair, but no user identified; or under threat of vacancy with no
 - obvious new user (applicable only to buildings capable of beneficial use).
- Repair scheme in progress and (where applicable) end use or user identified; or functionally redundant buildings with new use agreed but not yet implemented.
- NOTE Last year's priority category is shown in brackets (otherwise, New Entry is noted).

ABB	REVIAT	IONS
~ .	~	

- Conservation Area Listed Building CA LB
- LPA
 - Local Planning Authority National Park
- NP RPG
- Registered Park and Garden Scheduled Monument SM ŬA
- Unitary Authority World Heritage Site WHS

HERITAGE AT RISK 2020 / NORTH EAST AND YORKSHIRE / HAMBLETON

-	SITE NAME:	Church of St John the Evangelist, Main Street, Dalton	Church by William Butterfield, 1868. Exterior of stone and slate, but elaborate interior of coloured brick and tile.
DESIGNATION: Listed Place of Worship grade II*	Morris glass. The rainwater goods are in poor repair and some of the stonework is in need of repointing.		
and the second	CONDITION:	Poor	
	PRIORITY CATEGORY: C (C)		
and the state of the state	OWNER TYPE:	Religious organisation	
	LIST ENTRY NUMBER:	1150818	Contact: Giles Proctor 01904 601981

© Historic England

1

	SITE NAME:	Church of St Wilfrid, Great Langton	slate roof. The roof is in poor condition and the roughcast is deteriorating.
	DESIGNATION:	Listed Place of Worship grade II	is deteriorating.
	CONDITION:	Very bad	
ATT	PRIORITY CATEGORY:	C (C)	
	OWNER TYPE:	Religious organisation	
	LIST ENTRY NUMBER:	1315473	Contact: Giles Proctor 01904 601981

© Historic England

SITE NAME:	Medieval moated grange 160m south east of The Grange, Balk			
DESIGNATION:	Scheduled Monument	LIST ENTRY NUMBER:	1015920	
CONDITION:	Generally satisfactory but with significant localised problems	TREND:	Declining	
PRINCIPAL VULNERABILITY:	Drainage/dewatering	NEW ENTRY?:	No	
OWNER TYPE:	Private	CONTACT:	Nicola Brown 01904 601985	
SITE NAME:	Round barrow 300m west of Quarry House, Brand	lsby-cum-Stearsby		
DESIGNATION:	Scheduled Monument	LIST ENTRY NUMBER:	1013602	
CONDITION:	Extensive significant problems	TREND:	Improving	
PRINCIPAL VULNERABILITY:	Bracken	NEW ENTRY?:	No	
OWNER TYPE:	Private	CONTACT:	Jenny Lee 01904 601933	
SITE NAME:	Moated site immediately south of Danby Wiske ch	urch, Danby Wiske	with Lazenby	
SITE NAME: DESIGNATION:	Moated site immediately south of Danby Wiske ch Scheduled Monument	urch, Danby Wiske	with Lazenby 1020346	
	, ,		,	
DESIGNATION:	Scheduled Monument Generally satisfactory but with minor localised	LIST ENTRY NUMBER:	1020346	
DESIGNATION: CONDITION:	Scheduled Monument Generally satisfactory but with minor localised problems	LIST ENTRY NUMBER:	1020346 Stable	
DESIGNATION: CONDITION: PRINCIPAL VULNERABILITY:	Scheduled Monument Generally satisfactory but with minor localised problems Gardening	LIST ENTRY NUMBER: TREND: NEW ENTRY?:	1020346 Stable No	
DESIGNATION: CONDITION: PRINCIPAL VULNERABILITY: OWNER TYPE:	Scheduled Monument Generally satisfactory but with minor localised problems Gardening Private	LIST ENTRY NUMBER: TREND: NEW ENTRY?:	1020346 Stable No	
DESIGNATION: CONDITION: PRINCIPAL VULNERABILITY: OWNER TYPE: SITE NAME:	Scheduled Monument Generally satisfactory but with minor localised problems Gardening Private Deighton moated site, Deighton	LIST ENTRY NUMBER: TREND: NEW ENTRY?: CONTACT:	1020346 Stable No Jenny Lee 01904 601933	
DESIGNATION: CONDITION: PRINCIPAL VULNERABILITY: OWNER TYPE: SITE NAME: DESIGNATION:	Scheduled Monument Generally satisfactory but with minor localised problems Gardening Private Deighton moated site, Deighton Scheduled Monument Generally satisfactory but with minor localised	LIST ENTRY NUMBER: TREND: NEW ENTRY?: CONTACT: LIST ENTRY NUMBER:	1020346 Stable No Jenny Lee 01904 601933	

PRIORITY CATEGORIES

Immediate risk of further rapid deterioration or loss of fabric; no А

- Immediate risk of further rapid deterioration or loss of fabric; solution agreed but not yet В
- implemented. C Slow decay; no solution agreed.

 D Slow decay; solution agreed but F not yet implemented.
 E Under repair or in fair to good repair, but no user lidentified; or under threat of vacancy with no obvious new user (applicable only to buildings capable of beneficial use) use).

Repair scheme in progress and (where applicable) end use or user identified; or functionally redundant buildings with new use agreed but not yet implemented.

NOTE Last year's priority category is shown in brackets (otherwise, New Entry is noted).

- CA Conservation Area LB Listed Building LPA Local Planning Authon NP National Park RPG Registered Park and 0 SM Scheduled Monumen UA Unitary Authority WHS World Heritage Site

 - Conservation Area Listed Building Local Planning Authority National Park Registered Park and Garden Scheduled Monument
- 62

HERITAGE AT RISK 2020 / NORTH EAST AND YORKSHIRE / HAMBLETON

SITE NAME:	Lime kilns 400m south west of Furlands, Kepwick /	Lime kilns 400m south west of Furlands, Kepwick / Borrowby			
DESIGNATION:	Scheduled Monument	LIST ENTRY NUMBER:	1021190		
CONDITION:	Generally satisfactory but with significant localised problems	TREND:	Improving		
PRINCIPAL VULNERABILITY:	Deterioration - in need of management	NEW ENTRY?:	No		
OWNER TYPE:	Private	CONTACT:	Jenny Lee 01904 601933		
SITE NAME:	Section of cross ridge dyke and earthworks in Rom	nan Plantation, Ouls	ston Moor, Oulston		
DESIGNATION:	Scheduled Monument, part in RPG grade II	LIST ENTRY NUMBER:	1013438		
CONDITION:	Generally unsatisfactory with major localised problems	TREND:	Improving		
PRINCIPAL VULNERABILITY:	Bracken	NEW ENTRY?:	No		
OWNER TYPE:	Private	CONTACT:	Jenny Lee 01904 601933		
SITE NAME:	A moated site 100m east of St Mary Magdalene's C	hurch, Thirsk			
DESIGNATION:	Scheduled Monument, CA	LIST ENTRY NUMBER:	1008179		
CONDITION:	Generally unsatisfactory with major localised problems	TREND:	Declining		
PRINCIPAL VULNERABILITY:	Drainage/dewatering	NEW ENTRY?:	No		
OWNER TYPE:	Private	CONTACT:	Nicola Brown 01904 601985		
SITE NAME:	Round barrow known as Gospel Hill, 80m south w	est of Pasture Hou	se, Thornton Watlass		
DESIGNATION:	Scheduled Monument	LIST ENTRY NUMBER:	1018922		
CONDITION:	Generally satisfactory but with significant localised problems	TREND:	Unknown		
PRINCIPAL VULNERABILITY:	Arable clipping	NEW ENTRY?:	No		
OWNER TYPE:	Private	CONTACT:	Jenny Lee 01904 601933		
SITE NAME:	Maiden Bower and Cock Lodge: a motte and bailey outwork, Topcliffe	castle, moated site	e, windmill mound and associated linea		
DESIGNATION:	Scheduled Monument	LIST ENTRY NUMBER:	1011612		
CONDITION:	Generally satisfactory but with minor localised problems	TREND:	Stable		
PRINCIPAL VULNERABILITY:	Vehicle damage/erosion - moderate	NEW ENTRY?:	No		
OWNER TYPE:	Private	CONTACT:	Jenny Lee 01904 601933		
SITE NAME:	Earth circles, cursus, pit alignments and burial sites round barrow, West Tanfield / East Tanfield	near Nosterfield a	nd Thornborough, including Centre Hi		
DESIGNATION:	Scheduled Monument	LIST ENTRY NUMBER:	1004912		
CONDITION:	Generally satisfactory but with significant localised problems	TREND:	Improving		
PRINCIPAL VULNERABILITY:	Animal burrowing - extensive	NEW ENTRY?:	No		
OWNER TYPE:	Private	CONTACT:	Nicola Brown 01904 601985		
GITE NAME:	Round barrow on Rabbit Hill, 120m north of High	Park House, Winto	on, Stank and Hallikeld		
DESIGNATION:	Scheduled Monument	LIST ENTRY NUMBER:	1020353		
CONDITION:	Unknown	TREND:	Unknown		
PRINCIPAL VULNERABILITY:	Arable clipping	NEW ENTRY?:	No		
OWNER TYPE:	Private	CONTACT:	Jenny Lee 01904 601933		

PRIORITY CATEGORIES

Immediate risk of further rapid deterioration or loss of fabric; no А

- Immediate risk of further rapid deterioration or loss of fabric; solution agreed but not yet В
- implemented. C Slow decay; no solution agreed.

 D Slow decay; solution agreed but F not yet implemented.
 E Under repair or in fair to good repair, but no user identified; or under threat of vacancy with no obvious new user (applicable only to buildings capable of beneficial use) use).

Repair scheme in progress and (where applicable) end use or user identified; or functionally redundant buildings with new use agreed but not yet implemented.

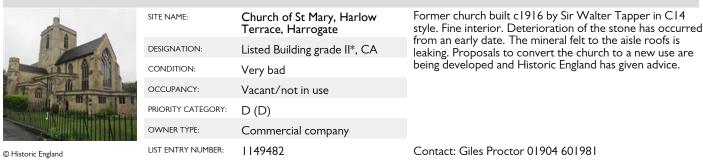
NOTE Last year's priority category is shown in brackets (otherwise, New Entry is noted).

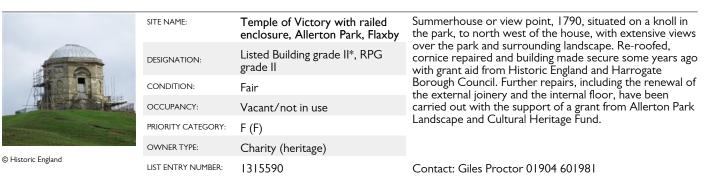
- CA Conservation Area LB Listed Building LPA Local Planning Authon NP National Park RPG Registered Park and 0 SM Scheduled Monumen UA Unitary Authority WHS World Heritage Site
 - Conservation Area Listed Building Local Planning Authority National Park Registered Park and Garden Scheduled Monument

HERITAGE AT RISK 2020 / NORTH EAST AND YORKSHIRE / HAMBLETON / HARROGATE

SITE NAME:	Two round barrows on Yearsley Moor 550m south west of High Lions' Lodge, Yearsley			
DESIGNATION:	Scheduled Monument, RPG grade II	LIST ENTRY NUMBER:	1013449	
CONDITION:	Generally satisfactory but with significant localised problems	TREND:	Stable	
PRINCIPAL VULNERABILITY:	Forestry	NEW ENTRY ?:	No	
OWNER TYPE:	Private	CONTACT:	Jenny Lee 01904 601933	

HARROGATE





	SITE NAME:	Orangery with flanking walls, bothies and pavilion (Ripley Castle), Ripley	Classical Orangery in walled garden with flanking pavilions, circa 1785 by William Belwood. The one surviving glasshouse, circa 1840, and the East Pavilion have been
FAAAA	DESIGNATION:	Listed Building grade II*, RPG grade II, CA	repaired. Bothies to rear, some recently repaired and converted to new uses, others in poor condition. The Orangery remains in use, but the balustrade has been
	CONDITION:	Poor	dismantled and the cornice has been temporarily supported at one end.
	OCCUPANCY:	Part occupied/part in use	
	PRIORITY CATEGORY: C (C)		
© Harrogate Borough Council	OWNER TYPE:	Private	
	LIST ENTRY NUMBER:	1315394	Contact: Giles Proctor 01904 601981



Medieval bridge, now crossed by a public footpath. The Butterton Bridge, Sawley / SITE NAME: structure is overgrown and decaying and there is danger of Warsill structural collapse. The bridge is now under new DESIGNATION: Scheduled Monument ownership and tenders have been obtained for repair, which is hoped to commence in 2020. CONDITION: Poor OCCUPANCY: N/A PRIORITY CATEGORY: F (D) OWNER TYPE-Commercial company LIST ENTRY NUMBER: 1004202 Contact: Giles Proctor 01904 601981

PRIORITY CATEGORIES

- Immediate risk of further rapid deterioration or loss of fabric; no
- solution agreed. Immediate risk of further rapid В deterioration or loss of fabric; solution agreed but not yet implemented.
- C Slow decay; no solution agreed.
- Slow decay; solution agreed but F not yet implemented.

D

Е

Under repair or in fair to good repair, but no user identified; or under threat of vacancy with no obvious new user (applicable only to buildings capable of beneficial use)

Repair scheme in progress and (where applicable) end use or user identified; or functionally redundant buildings with new use agreed but not yet implemented.

NOTE Last year's priority category is shown in brackets (otherwise, New Entry is noted).

ABBREVIATIONS

ΪA

- Conservation Area Listed Building
- LB I PA
- Local Planning Authority National Park NP
- RPG
- Registered Park and Garden Scheduled Monument SM
- Unitary Authority World Heritage Site WHS

-	SITE NAME:	Dob Park Lodge, Dob Park Lane, Weston	Ruins of a C17 park lodge, now roofless structure three storeys high. Historic England has grant-aided emergency
	DESIGNATION: Scheduled Monument were approved by Harrogate Borough Council or January 2019. The scheme will consolidate the exit	works. Proposals to restore and convert it into a dwelling were approved by Harrogate Borough Council on 8th	
THE MAN		January 2019. The scheme will consolidate the existing fabric and new additions will partially reconstruct the	
	OCCUPANCY:	Vacant/not in use	original design. A new access track to the Lodge will be
	PRIORITY CATEGORY:	D (D)	created from Dob Park Lane, along the edge of the existing woodland. A small utility / garage building is also to be
I THE REAL PROPERTY OF	OWNER TYPE: Private constructed to the north of the Lodge.	constructed to the north of the Lodge.	
D Historic England	LIST ENTRY NUMBER:	1015630	Contact: Giles Proctor 01904 601981

	SITE NAME:	Church of St James, Wide Howe Lane, Baldersby Church of 1856 designed in a High Victorian style by William Butterfield for Viscount Downe of Baldersby Park Constructed from snecked stone with ashlar dressings and	
	DESIGNATION: Listed Place of Worship grade I, CA a roof of mixed materials. Internally Butterf remains intact. The nave and chancel roofs	Constructed from snecked stone with ashlar dressings and a roof of mixed materials. Internally Butterfield's interior remains intact. The nave and chancel roofs have been re-	
		covered and the east window has been repaired, but the	
PRI	PRIORITY CATEGORY:	D (D)	
	OWNER TYPE:	Religious organisation	
	LIST ENTRY NUMBER:	1296495	Contact: Giles Proctor 01904 601981
vric England			

© Historic England

©

SITE NAME:	Cairnfield, enclosures, boulder walling, hollow way and carved rocks towards edge of Snowden Carr centred at 370m south east of Crag House, Askwith			
DESIGNATION:	Scheduled Monument	LIST ENTRY NUMBER:	1014304	
CONDITION:	Generally satisfactory but with significant localised problems	TREND:	Declining	
PRINCIPAL VULNERABILITY:	Bracken	NEW ENTRY?:	No	
OWNER TYPE:	Private	CONTACT:	Jenny Lee 01904 601933	
SITE NAME:	Henge monument 300m north of Nunwick, Huttor	n Conyers		
DESIGNATION:	Scheduled Monument	LIST ENTRY NUMBER:	1012724	
CONDITION:	Extensive significant problems	TREND:	Declining	
PRINCIPAL VULNERABILITY:	Arable ploughing	NEW ENTRY?:	No	
OWNER TYPE:	Private	CONTACT:	Nicola Brown 01904 601985	
SITE NAME:	Hutton Hall (site of), Hutton Conyers			
DESIGNATION:	Scheduled Monument	LIST ENTRY NUMBER:	1004074	
CONDITION:	Generally satisfactory but with significant localised problems	TREND:	Stable	
PRINCIPAL VULNERABILITY:	Drainage/dewatering	NEW ENTRY?:	No	
OWNER TYPE:	Private	CONTACT:	Nicola Brown 01904 601985	
SITE NAME:	Round barrow in Harland's Plantation, Hutton Cor	iyers		
DESIGNATION:	Scheduled Monument	LIST ENTRY NUMBER:	1009785	
CONDITION:	Generally unsatisfactory with major localised problems	TREND:	Declining	
PRINCIPAL VULNERABILITY:	Forestry	NEW ENTRY?:	No	
OWNER TYPE:	Private	CONTACT:	Nicola Brown 01904 601985	

PRIORITY CATEGORIES

Immediate risk of further rapid deterioration or loss of fabric; no А

- Immediate risk of further rapid deterioration or loss of fabric; solution agreed but not yet В implemented.
- C Slow decay; no solution agreed.

 D Slow decay; solution agreed but F not yet implemented.
 E Under repair or in fair to good repair, but no user identified; or under threat of vacancy with no obvious new user (applicable only to buildings capable of beneficial use) use).

Repair scheme in progress and (where applicable) end use or user identified; or functionally redundant buildings with new use agreed but not yet implemented.

NOTE Last year's priority category is shown in brackets (otherwise, New Entry is noted).

- CA Conservation Area LB Listed Building LPA Local Planning Authon NP National Park RPG Registered Park and 0 SM Scheduled Monumen UA Unitary Authority WHS World Heritage Site Conservation Area Listed Building Local Planning Authority National Park Registered Park and Garden Scheduled Monument

SITE NAME:	Medieval monasti	ic fishponds immediately east of Pa	rk House, Marking	gton with Wallerthwaite	
DESIGNATION:	Scheduled Monur	nent, WHS	LIST ENTRY NUMBER:	1018691	
CONDITION:	Generally unsatisfactory with major localised problems		TREND:	Declining	
PRINCIPAL VULNERABILITY:	Vehicle damage/e	erosion - extensive	NEW ENTRY ?:	No	
OWNER TYPE:	Private	Private		Nicola Brown 01904 601985	
SITE NAME:	Howe Hill motte	and bailey castle, North Deighton			
DESIGNATION:	Scheduled Monur	nent	LIST ENTRY NUMBER:	1015541	
CONDITION:	Generally unsatisf problems	factory with major localised	TREND:	Declining	
PRINCIPAL VULNERABILITY:	Animal burrowing	g - Badger - extensive	NEW ENTRY?:	No	
OWNER TYPE:	Private		CONTACT:	Nicola Brown 01904 601985	
	SITE NAME:	Allerton Park, Allerton Mauleverer with Hopperton / Flaxby	Mid-C19 terraced gardens which provide the setting for country house, surrounded by parkland which was enlarged in the 1720s and reworked in the 1770s. C20 woodland planting has significantly changed the charace the historic landscape. The parkland buildings and foll have recently been repaired and management of the planting has improved. Work to the lakes is planned.		
ALAN	DESIGNATION:	Registered Park and Garden grade II, 19 LBs			
	CONDITION:	Generally satisfactory but with significant localised problems			
	VULNERABILITY:	Medium			
) Historic England	TREND:	Improving			
	NEW ENTRY?:	No			
	OWNER TYPE:	Mixed, multiple owners			
	LIST ENTRY NUMBER:	1000402	Contact: Chris N	1ayes 0191 269 1226	
NO:	SITE NAME:	Plumpton Rocks, Plompton		re grounds laid out with advice from John	
18 - Jaile	DESIGNATION:	Registered Park and Garden grade II*, 13 LBs, part in CA	existing park of (nds for a country house built within a pre C16 origin. Painted by JMW Turner in designed around an artificial lake	
	CONDITION:	Generally satisfactory but with minor localised problems	1798. Landscape designed around an artificial lake contained by dam, probably designed by John Carr. L surrounded by picturesque sandstone outcrops, ofte		
A PARTY PROPERTY PROVIDE	VULNERABILITY:	Medium	dam has been re	rees. The lake has been de-silted and the paired. Historic England grant has been	
	TREND:	Improving	offered towards	further works which are required to me to and are expected to be complete in	
	NEW ENTRY?:	No	2020.		
) Historic England	OWNER TYPE:	Private			
	LIST ENTRY NUMBER:	1000535	Contact: Giles P	roctor 01904 601981	
	SITE NAME:	Swinton Castle, Swinton with Warthermarske	Gardens and extensive pleasure grounds with grott rustic bridges and rockwork laid out between 1796 c1820 under the direction of Adam Mickle the seco others for Sir William Danby, incorporating lakes a landscaping of c1760. The park probably has C17 c		
	DESIGNATION:	Registered Park and Garden grade II*, 6 LBs			
	CONDITION:	Generally satisfactory but with significant localised problems	origins. A signific reached maturity	ant proportion of the tree cover has and beyond. Some structures are in poo	
a liter to a state of the state	VULNERABILITY:	Medium	condition and water bodies in Quarry Gill woods a heavily silted. Some notable structures within the l		
	TREND:	Stable	are in need of m	aintenance and repair.	

© Historic England

Contact	: Chris May	ac 0191 269	1226
Contact	: Chris Maye	es UI91 269	' 1 2 2

PRIORITY CATEGORIES

- Immediate risk of further rapid deterioration or loss of fabric; no А
- Immediate risk of further rapid deterioration or loss of fabric; solution agreed but not yet В
- implemented. C Slow decay; no solution agreed.
- D Slow decay: solution agreed but F not yet implemented.
 E Under repair or in fair to good repair, but no user identified; or under threat of vacancy with no obvious new user (applicable only to buildings capable of beneficial use)

No

1001074

Private, multiple owners

NEW ENTRY ?:

OWNER TYPE:

LIST ENTRY NUMBER:

use).

Repair scheme in progress and (where applicable) end use or user identified; or functionally redundant buildings with new use agreed but not yet implemented.

NOTE Last year's priority category is shown in brackets (otherwise, New Entry is noted).

- CA Conservation Area LB Listed Building LPA Local Planning Authon NP National Park RPG Registered Park and 0 SM Scheduled Monumen UA Unitary Authority WHS World Heritage Site Conservation Area Listed Building Local Planning Authority National Park Registered Park and Garden Scheduled Monument

SITE NAME:



SITE NAME:	Battle of Boroughbridge, Boroughbridge / Langthorpe / Milby	Thomas Earl of Lancaster's 1322 revolt ended with defeat as his army attempte and cross the River Ure. Much of the ba
DESIGNATION:	Registered Battlefield, LB grade II, part in CA	modern Boroughbridge and there is fur expansion north of the river.
CONDITION:	Generally satisfactory but with significant localised problems	
VULNERABILITY:	Medium	
TREND:	Stable	
PRIORITY CATEGORY:	D (D)	
OWNER TYPE:	Private	
LIST ENTRY NUMBER:	1000003	Contact: Keith Emerick 01904 601988

Ruins of Whorlton Castle

ancaster's 1322 revolt against Edward II at as his army attempted to retreat north er Ure. Much of the battlefield lies under bridge and there is further pressure for of the river.

C14 castle. Parts of two vaulted chambers remain. Repair

© Battlefields Trust

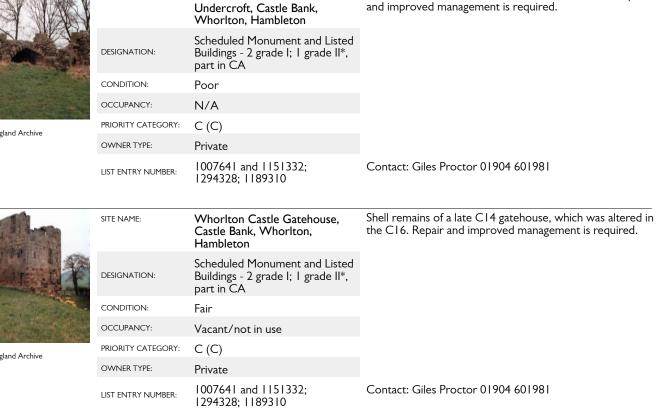
NORTH YORK MOORS (NP)



© Historic England Archive



© Historic England Archive





	SITE NAME:	Arden Mill, Nr. Main Lane, Hawnby, Ryedale	Early C18 water-powered corn mill, containing mainly timber original machinery, with some C19 cast iron
CON	DESIGNATION:	Listed Building grade II*	replacements. Damaged in floods in 2007; holding repairs undertaken, timber machinery now in need of stabilisation.
	CONDITION:	Poor	
	OCCUPANCY:	Vacant/not in use	
	PRIORITY CATEGORY:	C (C)	
	OWNER TYPE:	Private	
	LIST ENTRY NUMBER:	1391800	Contact: Jenny Lee 01904 601933

© Historic England

PRIORITY CATEGORIES

Immediate risk of further rapid deterioration or loss of fabric; no А

D

Е

- solution agreed. Immediate risk of further rapid В deterioration or loss of fabric; solution agreed but not yet implemented.
- С Slow decay; no solution agreed.
- Slow decay; solution agreed but $\ \ F$ not yet implemented.

Under repair or in fair to good repair, but no user identified; or under threat of vacancy with no obvious new user (applicable only to buildings capable of beneficial use)

Repair scheme in progress and (where applicable) end use or user identified; or functionally redundant buildings with new use agreed but not yet implemented.

NOTE Last year's priority category is shown in brackets (otherwise, New Entry is noted).

ABBREVIATIONS

- Conservation Area Listed Building CA
- LB I PA

ÍΙΑ

- Local Planning Authority National Park NP RPG
- Registered Park and Garden Scheduled Monument SM
- Unitary Authority World Heritage Site WHS

	SITE NAME:	Rosedale East Mines: South 'Stone' kilns and North 'Iron' kilns, Rosedale East Side, Ryedale	South 'Stone' kilns; massive rectangular stone structure 90 metres long part of the C19 iron mining complex at Rosedale East. Recent major collapse in several places. North 'Iron' kilns; also a rectangular stone structure 90
	DESIGNATION:	Scheduled Monument	metres long, partly constructed with wrought iron plates which were removed following abandonment. Recent
	CONDITION Poor collapse. Now inclu	collapse. Now included in a major project to preserve and promote the story of ironstone mining and associated	
	OCCUPANCY:	Vacant/not in use	railways. Called This Exploited Land, it is an initiative of the
All and and	PRIORITY CATEGORY:	F (B)	North York Moors National Park and supported by the National Lottery Heritage Fund.
© Historic England	OWNER TYPE:	Private	, C
	LIST ENTRY NUMBER:	1018981	Contact: Jenny Lee 01904 601933

SITE NAME:	Round barrow 550m east of Cam House, Bilsdale	e Midcable, Hambletc	on	
DESIGNATION:	Scheduled Monument	LIST ENTRY NUMBER:	1012488	
CONDITION:	Generally unsatisfactory with major localised problems	TREND:	Declining	
PRINCIPAL VULNERABILITY:	Other	NEW ENTRY?:	No	
OWNER TYPE:	Private	CONTACT:	Jenny Lee 01904 601933	
SITE NAME:	Pit alignment forming part of the Cleave Dyke sys Hambleton	stem 1000m north w	vest of Dialstone Farm, Boltby,	
DESIGNATION:	Scheduled Monument	LIST ENTRY NUMBER:	1010345	
CONDITION:	Extensive significant problems	TREND:	Declining	
PRINCIPAL VULNERABILITY:	Arable ploughing	NEW ENTRY?:	No	
OWNER TYPE:	Private	CONTACT:	Jenny Lee 01904 601933	
SITE NAME:	Pit alignment, part of the Cleave Dyke prehistoric boundary system and round barrow 450m south east of High Paradise, Boltby, Hambleton			
DESIGNATION:	Scheduled Monument	LIST ENTRY NUMBER:	1015576	
CONDITION:	Extensive significant problems	TREND:	Declining	
PRINCIPAL VULNERABILITY:	Arable ploughing	NEW ENTRY?:	No	
OWNER TYPE:	Private	CONTACT:	Jenny Lee 01904 601933	
SITE NAME:	Round barrow 650m east of South Woods, Bolt	y, Hambleton		
DESIGNATION:	Scheduled Monument	LIST ENTRY NUMBER:	1010343	
CONDITION:	Extensive significant problems	TREND:	Declining	
PRINCIPAL VULNERABILITY:	Arable ploughing	NEW ENTRY?:	No	
OWNER TYPE:	Private	CONTACT:	Jenny Lee 01904 601933	
site name:	Great Ayton Moor cairn cemetery and earthwor	ks, Great Ayton, Hai	mbleton	
DESIGNATION:	Scheduled Monument	LIST ENTRY NUMBER:	1004102	
CONDITION:	Generally satisfactory but with significant localised problems	TREND:	Unknown	
PRINCIPAL VULNERABILITY:	Visitor erosion - moderate	NEW ENTRY?:	No	
OWNER TYPE:	Private	CONTACT:	Jenny Lee 01904 601933	

PRIORITY CATEGORIES

Immediate risk of further rapid deterioration or loss of fabric; no А

- Immediate risk of further rapid deterioration or loss of fabric; solution agreed but not yet В implemented.
- C Slow decay; no solution agreed.

 D Slow decay; solution agreed but F not yet implemented.
 E Under repair or in fair to good repair, but no user identified; or under threat of vacancy with no obvious new user (applicable only to buildings capable of beneficial use) use).

Repair scheme in progress and (where applicable) end use or user identified; or functionally redundant buildings with new use agreed but not yet implemented.

NOTE Last year's priority category is shown in brackets (otherwise, New Entry is noted).

- CA Conservation Area LB Listed Building LPA Local Planning Authon NP National Park RPG Registered Park and 0 SM Scheduled Monumen UA Unitary Authority WHS World Heritage Site
 - Conservation Area Listed Building Local Planning Authority National Park Registered Park and Garden Scheduled Monument

SITE NAME:	Section of the Cleave Dyke system known as Hesk Byland and Scawton / Boltby, Hambleton	eth Dike and Silve	r Hill round barrow, Hawnby / Old
DESIGNATION:	Scheduled Monument	LIST ENTRY NUMBER:	1015575
CONDITION:	Generally satisfactory but with significant localised problems	TREND:	Declining
PRINCIPAL VULNERABILITY:	Arable clipping	NEW ENTRY?:	No
OWNER TYPE:	Private	CONTACT:	Jenny Lee 01904 601933
SITE NAME:	Round barrow 480m east of Yorkshire Gliding Clu	b, Kilburn High and	d Low, Hambleton
DESIGNATION:	Scheduled Monument	LIST ENTRY NUMBER:	1014564
CONDITION:	Generally satisfactory but with significant localised problems	TREND:	Unknown
PRINCIPAL VULNERABILITY:	Arable ploughing	NEW ENTRY?:	No
OWNER TYPE:	Private	CONTACT:	Jenny Lee 01904 601933
SITE NAME:	Section of the Cleave Dyke system 200m south eas Hambleton	st of Yorkshire Gli	ding Club, Kilburn High and Low,
DESIGNATION:	Scheduled Monument	LIST ENTRY NUMBER:	1012993
CONDITION:	Generally unsatisfactory with major localised problems	TREND:	Improving
PRINCIPAL VULNERABILITY:	Bracken	NEW ENTRY?:	No
OWNER TYPE:	Government or agency	CONTACT:	Jenny Lee 01904 601933
SITE NAME:	Two round barrows on Low Common, Appleton-I	e-Moors, Ryedale	
DESIGNATION:	Scheduled Monument	LIST ENTRY NUMBER:	1003660
CONDITION:	Generally unsatisfactory with major localised problems	TREND:	Declining
PRINCIPAL VULNERABILITY:	Arable clipping	NEW ENTRY?:	No
OWNER TYPE:	Private	CONTACT:	Jenny Lee 01904 601933
SITE NAME:	Cockan Cross wayside cross 600m west of Fox Ho	ole Crag, Bransdale	e, Ryedale
DESIGNATION:	Scheduled Monument	LIST ENTRY NUMBER:	1011747
CONDITION:	Generally unsatisfactory with major localised problems	TREND:	Declining
PRINCIPAL VULNERABILITY:	Natural erosion - extensive	NEW ENTRY?:	No
OWNER TYPE:	Private	CONTACT:	Jenny Lee 01904 601933
SITE NAME:	Byland Moor round cairns, Byland with Wass, Ryed	dale	
DESIGNATION:	Scheduled Monument	LIST ENTRY NUMBER:	1003144
CONDITION:	Extensive significant problems	TREND:	Declining
PRINCIPAL VULNERABILITY:	Arable ploughing	NEW ENTRY?:	No
OWNER TYPE:	Private	CONTACT:	Jenny Lee 01904 601933
SITE NAME:	Blackpark medieval farmstead 140m south of Black	park Lodge, Cropt	on, Ryedale
DESIGNATION:	Scheduled Monument	LIST ENTRY NUMBER:	1018595
CONDITION:	Generally satisfactory but with significant localised problems	TREND:	Declining
PRINCIPAL VULNERABILITY:	Bracken	NEW ENTRY?:	No
OWNER TYPE:	Private, multiple owners	CONTACT:	Jenny Lee 01904 601933

PRIORITY CATEGORIES

Immediate risk of further rapid deterioration or loss of fabric; no А

- Immediate risk of further rapid deterioration or loss of fabric; solution agreed but not yet В
- implemented. C Slow decay; no solution agreed.

 D Slow decay; solution agreed but F not yet implemented.
 E Under repair or in fair to good repair, but no user identified; or under threat of vacancy with no obvious new user (applicable only to buildings capable of beneficial use) use).

Repair scheme in progress and (where applicable) end use or user identified; or functionally redundant buildings with new use agreed but not yet implemented.

NOTE Last year's priority category is shown in brackets (otherwise, New Entry is noted).

- CA Conservation Area LB Listed Building LPA Local Planning Authon NP National Park RPG Registered Park and 0 SM Scheduled Monumen UA Unitary Authority WHS World Heritage Site Conservation Area Listed Building Local Planning Authority National Park Registered Park and Garden Scheduled Monument

SITE NAME:	Horn Ridge cross dyke, cairnfield, round cairn and	prehistoric hut circ	cles, Farndale West, Ryedale			
DESIGNATION:	Scheduled Monument	LIST ENTRY NUMBER:	1019969			
CONDITION:	Generally satisfactory but with significant localised TREND: Declining problems					
PRINCIPAL VULNERABILITY:	Bracken NEW ENTRY?: No					
OWNER TYPE:	Private CONTACT: Jenny Lee 01904					
SITE NAME:	Round barrow 150m north east of Silver Hill Farm, Hawnby, Ryedale					
DESIGNATION:	Scheduled Monument	ent LIST ENTRY NUMBER: 1016052				
CONDITION:	Generally unsatisfactory with major localised problems	jor localised TREND: Declining				
PRINCIPAL VULNERABILITY:	Arable clipping	Yes				
OWNER TYPE:	Private	Jenny Lee 01904 601933				
SITE NAME:	Round barrow 500m east of Silver Hill Farm, Haw	nby, Ryedale				
DESIGNATION:	Scheduled Monument	LIST ENTRY NUMBER:	1016066			
CONDITION:	Generally unsatisfactory with major localised problems	TREND:	Declining			
PRINCIPAL VULNERABILITY:	Arable clipping	NEW ENTRY?:	Yes			
OWNER TYPE:	Private	CONTACT:	Jenny Lee 01904 601933			
SITE NAME:	Two round barrows east of Wild Middle Gill, Hawnby, Ryedale					
DESIGNATION:	Scheduled Monument	LIST ENTRY NUMBER:	1008514			
CONDITION:	Generally satisfactory but with significant localised TREND: Declining		Declining			
PRINCIPAL VULNERABILITY:	Bracken NEW ENTRY?: Yes		Yes			
OWNER TYPE:	Private CONTACT: Jenny		Jenny Lee 01904 601933			
SITE NAME:	Roppa South Cross on Carr Cote Ridge 1100m W	'SW of Piethorn, H	elmsley, Ryedale			
DESIGNATION:	Scheduled Monument	LIST ENTRY NUMBER:	1011746			
CONDITION:	Generally satisfactory but with significant localised problems	TREND:	Declining			
PRINCIPAL VULNERABILITY:	Collapse	NEW ENTRY?:	Yes			
OWNER TYPE:	Private	CONTACT:	Jenny Lee 01904 601933			
SITE NAME:	Cross dyke on Saltergate Brow, 750m south east c	of Barr Farm, Lockt	on, Ryedale			
DESIGNATION:	Scheduled Monument	LIST ENTRY NUMBER:	1021166			
CONDITION:	Generally satisfactory but with significant localised problems	TREND:	Declining			
PRINCIPAL VULNERABILITY:	Stock erosion - moderate	NEW ENTRY?:	No			
OWNER TYPE:	Private	CONTACT:	Jenny Lee 01904 601933			
SITE NAME:	Cross dyke centred 480m south of Fox and Rabbit	Farm, Lockton / T	hornton-le-Dale, Ryedale			
DESIGNATION:	Scheduled Monument	LIST ENTRY NUMBER:	1021170			
CONDITION:	Generally unsatisfactory with major localised problems	TREND:	Declining			
PRINCIPAL VULNERABILITY:	Bracken	NEW ENTRY?:	No			
OWNER TYPE:	Mixed, multiple owners	CONTACT:	Jenny Lee 01904 601933			

PRIORITY CATEGORIES

Immediate risk of further rapid deterioration or loss of fabric; no А

- Immediate risk of further rapid deterioration or loss of fabric; solution agreed but not yet В
- implemented. C Slow decay; no solution agreed.

 D Slow decay; solution agreed but F not yet implemented.
 E Under repair or in fair to good repair, but no user identified; or under threat of vacancy with no obvious new user (applicable only to buildings capable of beneficial use) use).

Repair scheme in progress and (where applicable) end use or user identified; or functionally redundant buildings with new use agreed but not yet implemented.

NOTE Last year's priority category is shown in brackets (otherwise, New Entry is noted).

- CA Conservation Area LB Listed Building LPA Local Planning Authon NP National Park RPG Registered Park and 0 SM Scheduled Monumen UA Unitary Authority WHS World Heritage Site Conservation Area Listed Building Local Planning Authority National Park Registered Park and Garden Scheduled Monument

DESIGNATION: CONDITION: PRINCIPAL VULNERABILITY: OWNER TYPE: SITE NAME: DESIGNATION: CONDITION: PRINCIPAL VULNERABILITY: OWNER TYPE: SITE NAME: DESIGNATION:	Scheduled Monument Generally satisfactory but with significant localised problems Other Private Four round barrows 875m north west of High Blan Scheduled Monument Generally satisfactory but with significant localised problems Arable clipping Crown Linear boundary earthwork 370m east of Oscar Pa Scheduled Monument	LIST ENTRY NUMBER: TREND: NEW ENTRY?: CONTACT:	I 10203 I 3 Declining No Jenny Lee 01904 601933 dale I 0208 I 8 Declining No Jenny Lee 01904 601933	
PRINCIPAL VULNERABILITY: DWNER TYPE: SITE NAME: DESIGNATION: CONDITION: PRINCIPAL VULNERABILITY: DWNER TYPE: SITE NAME:	problems Other Private Four round barrows 875m north west of High Blan Scheduled Monument Generally satisfactory but with significant localised problems Arable clipping Crown Linear boundary earthwork 370m east of Oscar Parent	NEW ENTRY?: CONTACT: sby, Pickering, Rye LIST ENTRY NUMBER: TREND: NEW ENTRY?: CONTACT:	No Jenny Lee 01904 601933 dale 1020818 Declining No	
DWNER TYPE:	Private Four round barrows 875m north west of High Blan Scheduled Monument Generally satisfactory but with significant localised problems Arable clipping Crown Linear boundary earthwork 370m east of Oscar Pare	CONTACT: sby, Pickering, Rye LIST ENTRY NUMBER: TREND: NEW ENTRY?: CONTACT:	Jenny Lee 01904 601933 dale 1020818 Declining No	
SITE NAME: DESIGNATION: CONDITION: PRINCIPAL VULNERABILITY: OWNER TYPE: SITE NAME:	Four round barrows 875m north west of High Blan Scheduled Monument Generally satisfactory but with significant localised problems Arable clipping Crown Linear boundary earthwork 370m east of Oscar Pare	sby, Pickering, Rye LIST ENTRY NUMBER: TREND: NEW ENTRY?: CONTACT:	dale 1020818 Declining No	
DESIGNATION: CONDITION: PRINCIPAL VULNERABILITY: DWNER TYPE: SITE NAME:	Scheduled Monument Generally satisfactory but with significant localised problems Arable clipping Crown Linear boundary earthwork 370m east of Oscar Paral	LIST ENTRY NUMBER: TREND: NEW ENTRY?: CONTACT:	1020818 Declining No	
CONDITION: PRINCIPAL VULNERABILITY: DWNER TYPE: SITE NAME:	Generally satisfactory but with significant localised problems Arable clipping Crown Linear boundary earthwork 370m east of Oscar Pa	TREND: NEW ENTRY?: CONTACT:	Declining No	
PRINCIPAL VULNERABILITY: DWNER TYPE: SITE NAME:	problems Arable clipping Crown Linear boundary earthwork 370m east of Oscar Pa	NEW ENTRY?: CONTACT:	No	
OWNER TYPE:	Crown Linear boundary earthwork 370m east of Oscar Pa	CONTACT:		
SITE NAME:	Linear boundary earthwork 370m east of Oscar Pa		Jenny Lee 01904 601933	
		rk Farm, Rievaulx.		
DESIGNATION:	Scheduled Monument	,	Ryedale	
		LIST ENTRY NUMBER:	1019340	
CONDITION:	Generally satisfactory but with significant localised problems	TREND:	Declining	
PRINCIPAL VULNERABILITY:	Plant growth	NEW ENTRY?:	No	
OWNER TYPE:	Private	CONTACT:	Jenny Lee 01904 601933	
ITE NAME:	Pry Rigg round barrows, Sproxton, Ryedale			
DESIGNATION:	Scheduled Monument	LIST ENTRY NUMBER:	1004086	
CONDITION:	Extensive significant problems	TREND:	Declining	
PRINCIPAL VULNERABILITY:	Arable ploughing NEW ENTRY?:		No	
OWNER TYPE:	Private	CONTACT:	Jenny Lee 01904 601933	
SITE NAME:	Regular aggregate field system on Troutsdale Moor, 470m north west of Rock House Farm, Broxa-cum Troutsdale, Scarborough			
DESIGNATION:	Scheduled Monument	LIST ENTRY NUMBER:	1020839	
CONDITION:	Generally unsatisfactory with major localised problems	TREND:	Declining	
PRINCIPAL VULNERABILITY:	Scrub/tree growth	NEW ENTRY?:	No	
DWNER TYPE:	Private	CONTACT:	Jenny Lee 01904 601933	
ITE NAME:	Two round barrows 600m NNE of the north east of Scarborough	corner of North In	gs Plantation, Commondale,	
DESIGNATION:	Scheduled Monument	LIST ENTRY NUMBER:	1015406	
CONDITION:	Generally unsatisfactory with major localised problems	TREND:	Declining	
PRINCIPAL VULNERABILITY:	Vehicle damage/erosion - moderate	NEW ENTRY?:	No	
OWNER TYPE:	Private	CONTACT:	Jenny Lee 01904 601933	
ITE NAME:	One of four round barrows known as Robin Hood north east of Black Beck Swang, Danby, Scarboroug		nt enclosed Bronze Age urnfield, 530n	
DESIGNATION:	Scheduled Monument	LIST ENTRY NUMBER:	1020349	
CONDITION:	Generally unsatisfactory with major localised problems	TREND:	Declining	
PRINCIPAL VULNERABILITY:	Bracken	NEW ENTRY?:	No	
OWNER TYPE:	Private	CONTACT:	Jenny Lee 01904 601933	

PRIORITY CATEGORIES

Immediate risk of further rapid deterioration or loss of fabric; no А

- Immediate risk of further rapid deterioration or loss of fabric; solution agreed but not yet В
- implemented. C Slow decay; no solution agreed.

 D Slow decay; solution agreed but F not yet implemented.
 E Under repair or in fair to good repair, but no user identified; or under threat of vacancy with no obvious new user (applicable only to buildings capable of beneficial use) use).

Repair scheme in progress and (where applicable) end use or user identified; or functionally redundant buildings with new use agreed but not yet implemented.

NOTE Last year's priority category is shown in brackets (otherwise, New Entry is noted).

- CA Conservation Area LB Listed Building LPA Local Planning Authon NP National Park RPG Registered Park and 0 SM Scheduled Monumen UA Unitary Authority WHS World Heritage Site Conservation Area Listed Building Local Planning Authority National Park Registered Park and Garden Scheduled Monument

SITE NAME:	Round barrow on Wheeldale Moor, 1150m west of Wheeldale Lodge, Egton, Scarborough				
esignation:	Scheduled Monument	LIST ENTRY NUMBER:	1021256		
CONDITION:	Generally unsatisfactory with major localised TREND: Declining problems		Declining		
PRINCIPAL VULNERABILITY:	Vandalism	No			
OWNER TYPE:	Crown CONTACT: Jenny		Jenny Lee 01904 601933		
ITE NAME:	Round cairn on Skivick Crag, 380m south west of	Wheeldale Lodge, E	gton, Scarborough		
DESIGNATION:	Scheduled Monument LIST ENTRY NUMBER: 1021258		1021258		
CONDITION:	Generally unsatisfactory with major localised problems	Declining			
RINCIPAL VULNERABILITY:	Bracken NEW ENTRY?: No		No		
OWNER TYPE:	Other	CONTACT:	Jenny Lee 01904 601933		
ITE NAME:	Fyling medieval deer park wall section, Fylingdales,	Scarborough			
DESIGNATION:	Scheduled Monument	LIST ENTRY NUMBER:	1015542		
CONDITION:	Generally satisfactory but with significant localised problems	TREND:	Improving		
RINCIPAL VULNERABILITY:	Collapse	NEW ENTRY?:	No		
OWNER TYPE:	Private	CONTACT:	Jenny Lee 01904 601933		
ITE NAME:	Round barrow in Springwood Heights Plantation, 220m north west of Springwood Cottage, Hackness, Scarborough				
DESIGNATION:	Scheduled Monument LIST ENTRY NUMBER: 1019		1019620		
CONDITION:	Generally satisfactory but with significant localised TREND: Declinit problems		Declining		
RINCIPAL VULNERABILITY:	Animal burrowing - moderate	NEW ENTRY?:	No		
OWNER TYPE:	Private	CONTACT:	Jenny Lee 01904 601933		
ITE NAME:	Moated site at Low Laithes Farm, Whitby Laithes,	Hawsker-cum-Stain	sacre, Scarborough		
esignation:	Scheduled Monument	LIST ENTRY NUMBER:	1020402		
CONDITION:	Generally satisfactory but with minor localised problems	TREND:	Unknown		
RINCIPAL VULNERABILITY:	Dewatering	NEW ENTRY?:	No		
OWNER TYPE:	Private	CONTACT:	Jenny Lee 01904 601933		
ITE NAME:	Saltwick Nab alum quarries, Hawsker-cum-Stainsac	cre, Scarborough			
DESIGNATION:	Scheduled Monument	LIST ENTRY NUMBER:	1017779		
CONDITION:	Generally satisfactory but with significant localised problems	TREND:	Declining		
RINCIPAL VULNERABILITY:	Coastal erosion	NEW ENTRY?:	No		
OWNER TYPE:	Charity (heritage)	CONTACT:	Jenny Lee 01904 601933		
ITE NAME:	Round barrow in School Belt, 1050m north west c	of Jenny Spring, Hut	ton Buscel, Scarborough		
DESIGNATION:	Scheduled Monument	LIST ENTRY NUMBER:	1017167		
CONDITION:	Extensive significant problems	TREND:	Declining		
RINCIPAL VULNERABILITY:	Arable ploughing	NEW ENTRY?:	No		
OWNER TYPE:	Private	CONTACT:	Jenny Lee 01904 601933		

PRIORITY CATEGORIES

Immediate risk of further rapid deterioration or loss of fabric; no А

- B Immediate risk of further rapid deterioration or loss of fabric; solution agreed.
 C Slow decay; no solution agreed.

 D Slow decay; solution agreed but F not yet implemented.
 E Under repair or in fair to good repair, but no user identified; or under threat of vacancy with no obvious new user (applicable only to buildings capable of beneficial use) use).

Repair scheme in progress and (where applicable) end use or user identified; or functionally redundant buildings with new use agreed but not yet implemented.

NOTE Last year's priority category is shown in brackets (otherwise, New Entry is noted).

- CA Conservation Area LB Listed Building LPA Local Planning Authon NP National Park RPG Registered Park and 0 SM Scheduled Monumen UA Unitary Authority WHS World Heritage Site Conservation Area Listed Building Local Planning Authority National Park Registered Park and Garden Scheduled Monument

backwitzer.Scheduled MonumentUSI ENERTRANEALImprovingCENALIDAExtensive significant problemsIMMA:ImprovingMIRCOM VUERNEAUTYCoastal erosionKOM MINICAImmy Lee 01904 601933STELMATCAlum works at Kettleness, Lythe, ScarboroughImma:018144THE MARCEScheduled MonumentINTERNET MARKENDecliningConstantionGenerally satisfactory but with significant localisedImma:0elliningREACHER VUERNEAUTYCoastal erosionMAW PERMINNoConstantionGenerally satisfactory but with significant localisedImma:0elliningREACHER VUERNEAUTYCoastal erosionMAW PERMINNoOWNER TWACoastal erosionMAW PERMINNoOWNER TWAScheduled MonumentUSE STOMEDecliningCONTACTProlitoric linear boundary and associated features including a medicariImma:10020836OWNER TWAArable ploughingNoNoNoContactScheduled MonumentUSE DIVERTMINNoContactScheduled MonumentUSE DIVERTMINNoContactAnimal burrowing - Other - extensiveWAW PERMINNoContactAnimal burrowing - Other - extensiveUSE DIVERTMINNoContactAnimal burrowing - Other - extensiveImmu:1020836ContactAnimal burrowing - Other - extensiveImmu:102018ContactAnimal burrowing - Other - extensiveImmu:102018ContactAnimal burrowing -	SITE NAME:	Alum quarries and works 800m north of Sandsend Bridge, Lythe, Scarborough			
NEW DRTPS No XMMENT TYP- Private CONTRACT Jenny Lee 01904 601933 XMMENT TYP- Alum works at Kettleness, Lythe, Scarborough USET MERTAURES 1018144 SERVERTION Scheduled Monument USET MERTAURES 1018144 SERVERTION Scheduled Monument USET MERTAURES 1018144 SERVERTION Coastal erosion No No SERVERTION Coastal erosion NEW DRTPS No SERVERTION Coastal erosion No No SERVERTION Coastal erosion and prockrigg, 400m east of Brockrigg Farm, Lythe, Scarborough No SERVERTION Scheduled Monument LET MERTAURES 1016539 SERVERTION Arabie ploughing No No SERVERTION Private Contract Jenny Lee 01904 601933 SERVERTION Private Contract Jenny Lee 01904 601933 SERVERTION Private Contract Jenny Lee 01904 601933 SERVERTION Scheduled Monument LET MERTAURES No SERVERTION Sched	DESIGNATION:	Scheduled Monument	LIST ENTRY NUMBER:	1018139	
DWNRE TYPE:PrivateCONTRCT:Jenny Lee 01904 601933BILLINAME:Scheduled MonumentLIST DATAY NUMBER:1018144CONDRCINEScheduled MonumentData TASTAY NUMBER:IDecliningCONDRCINEGenerally satisfactory but with significant localised problemsTREND:DecliningRENDERLY VULBERATUTY:Coastal erosionNONOCONDRCINEPrivateCONTRCT:NoCONDRCINEScheduled MonumentUT ONTRYNUMER:1016539RENDERLY VULBERATUTY:Scheduled MonumentNODecliningCONDRCINEScheduled MonumentNONOCONDRCINEScheduled MonumentNONOCONDRCINEPrivateCONTRCT:Jenny Lee 01904 601933CONDRCINEPrivateCONTRCT:Jenny Lee 01904 601933CONDRCINEPrivateCONTRCT:Jenny Lee 01904 601933CONDRCINEScheduled MonumentUT ONTRYNUMER:1020836CONDRCINEScheduled MonumentUT ONTRYNUMER:1020836CONDRCINEScheduled MonumentUT ONTRYNUMER:1020836CONDRCINEScheduled MonumentUT ONTRYNUMER:1020836CONDRCINEScheduled MonumentUT ONTRYNUMER:1020836CONDRCINEScheduled MonumentUT ONTRYNUMER:1020836CONDRCINEScheduled MonumentUT ONTRYNUMER:1020118CONDRCINEScheduled MonumentUT ONTRYNUMER:1020118CONDRCINEScheduled MonumentUT ONTRYNUMER:101627 <t< td=""><td>CONDITION:</td><td>Extensive significant problems</td><td>TREND:</td><td>Improving</td></t<>	CONDITION:	Extensive significant problems	TREND:	Improving	
Alum works at Kettleness, Lythe, Scarborough UNITY MURREN 1018 144 Declining Generally statisfactory but with significant localised problems TRUE. Declining Conditions Generally statisfactory but with significant localised problems TRUE. Declining Conditions Conditions Conditions No Conditions Private Contract: Jenny Lee 01904 601933 Statis Martine Scheduled Monument ULT ENTRY MURREN ID16539 Conditions Scheduled Monument ULT ENTRY MURREN ID20836 Conditions Scheduled Monument ULT ENTRY MURREN ID20118	PRINCIPAL VULNERABILITY:	Coastal erosion	No		
Seasonation: Scheduled Monument List INTER NUMBER: ID18144 Scheduled Monument Generally satisfactory but with significant localised march: Declining SMIGUNA VULNEMABUTE: Coastal erosion NEW ENTRY: No SMIGUNA VULNEMABUTE: Arable ploughing NEW ENTRY: No SMIGUNA VULNEMABUTE: Arable ploughing NEW ENTRY: No SMIGUNA VULNEMABUTE: Arable of Moorsome Farm, Snainton / Brompton, Scarborough Interval: 1020836 SCIENDING: Scheduled Monument INTRY: No Interval: SCIENDING: Scheduled Monument INTRY: No Interval: SCIENDING: Scheduled Monument INTERY: No	OWNER TYPE:	Private	CONTACT:	Jenny Lee 01904 601933	
ConstraintGenerally satisfactory but with significant localised problemsTHEND.DecliningRENCERNI VULNERARITY:Costal erosionNEW FRITR:NoDAVINEETTY::PrivateCONTACT:Jenny Lee 01904 601933DECINITY:Rund barrow on Brockrigg 400m east of Brockrigg Farm, Lythe, Scattorough1016539DECINITY:Scheduled MonumentLIST ENTRY NUMBER1016539DECINITY:Acable ploughingNew DRITR:NoDECINITY:Arable ploughingNew DRITR:NoDECINITY:PrivateCONTACT:Jenny Lee 01904 601933DERIGNAL VULNERARITY:Arable ploughingNew DRITR:NoDERIGNAL VULNERARITY:Arable ploughingNew DRITR:NoDERIGNAL VULNERARITY:Arable ploughingNew DRITR:NoDERIGNAL VULNERARITY:Arable ploughingNew DRITR:NoDERIGNAL VULNERARITY:Arimal burrowing - Other - extensiveNoNoDERIGNAL VULNERARITY:Ariade MonumentUST ENTER NURBERIo20118DERIGNAL VULNERARITY:Arabele of MonumentUST ENTER NURBERIo20133DERIGNAL VULNERARITY:BrackenNoIo2013DERIGNAL VULNERARITY:Arab	SITE NAME:	Alum works at Kettleness, Lythe, Scarborough			
problems	JESIGNATION:	Scheduled Monument	LIST ENTRY NUMBER:	1018144	
Devine NME: Private CONTACT: Jenny Lee 01904 601933 SERIENTIME: Round barrow on Brockrigg 400m east of Brockrig SERIENTIME: LIST INTER NUMBER: 1016539 SERIENTIME: Scheduled Monument LIST INTER NUMBER: 1016539 CONTACT: Beckning No SERIENTIME: Private CONTACT: Jenny Lee 01904 601933 SWINGERL WULKERABULTY: Arable ploughing No CONTACT: Jenny Lee 01904 601933 SWINGERL WULKERABULTY: Arable ploughing CONTACT: Jenny Lee 01904 601933 SWINGERL WULKERABULTY: Arable ploughing CONTACT: Jenny Lee 01904 601933 SWINGERL WULKERABULTY: Scheduled Monument LIST ENTRY NUMBER: 1020836 CONTACT: Private CONTACT: Jenny Lee 01904 601933 SWINGERLIYE: Arable Und Monument LIST ENTRY NUMBER: No CONTACT: Generally unsatifactory with major localised TEND: Jenny Lee 01904 601933 SWINGERLIYE: Scheduled Monument LIST ENTRY NUMBER: Ves SWINGERLIYE: Scheduled Monument LIST ENTRY NUM	CONDITION:		ificant localised TREND: Declining		
Round barrow on Brockrigg 400m east of Brockrigg Farm, Lythe, Scarborough DESIGNATION: Scheduled Monument LST ENTRY NUMBER: 1016539 CONDITION: Extensive significant problems TRND: Declining RENCERNAL VULNERABILITY: Arable ploughing New ENTRY: No DYNNERTTY:: Private CONTACT: Jenny Lee 01904 601933 DYNNERTTY:: Scheduled Monument LST ENTRY NUMBER: 1020836 SCONDITION: Scheduled Monument LST ENTRY NUMBER: 1020836 SCONDITION: Scheduled Monument LST ENTRY NUMBER: 1020836 SCONDITION: Generally statifactory but with significant localised TRND: No SCONDITION: Scheduled Monument LST ENTRY NUMBER: 1020118 SCONDITION: Scheduled Monument LST ENTRY NUMBER: 1020118 SCONDITION: Generally unsatisfactory with major localised TRND: Declining <t< td=""><td>PRINCIPAL VULNERABILITY:</td><td>Coastal erosion</td><td>No</td></t<>	PRINCIPAL VULNERABILITY:	Coastal erosion	No		
XXXXXANTION: Scheduled Monument UST ENTRY NUMBER: [016539] XXXXANTION: Extensive significant problems TRIND: Declining XXXXANTION: Arable ploughing New ENTRY: No XXXXANTION: Private CONTACT: Jenny Lee 01904 601933 XXXXANTION: Scheduled Monument UST ENTRY: Mode XXXXANTION: Scheduled Monument UST ENTRY: No XXXXANTION: Generally satisfactory but with significant localised problems TREND: Declining XXXXANTION: Generally unsatisfactory with major localised problems TREND: No XXXXANTION: Generally unsatisfactory with major localised problems TREND: Declining XXXXANTION: Scheduled Monument UST ENTRY: Mode XXXXANTION: Scheduled Monument UST ENTRY: No XXXXANTION: Scheduled Monument UST ENTRY: No XXXXANTION: Scheduled Monument UST ENTRY: No XXXXANTION: Scheduled Monument UST ENTRY:	DWNER TYPE:	Private	CONTACT:	Jenny Lee 01904 601933	
Conduction Extensive significant problems TREND: Declining RINCIPAL VULNERABILITY: Arable ploughing NEW ENTRY: No WINER TYPE: Private CONTACT: Jenny Lee 01904 601933 BESIGNATION: Scheduled Monument LIST ENTRY NUMBER: 1020836 CONDITION: Generally satisfactory but with significant localised problems TREND: Declining RINCIPAL VULNERABUTY: Animal burrowing - Other - extensive NEW ENTRY: No WINER TYPE: Private CONTACT: Jenny Lee 01904 601933 RINCIPAL VULNERABUTY: Animal burrowing - Other - extensive NEW ENTRY: No WINER TYPE: Private CONTACT: Jenny Lee 01904 601933 RINCIPAL VULNERABUTY: Bracken NEW ENTRY: Yes WINER TYPE: Private CONTACT: Jenny Lee 01904 601933 <tr< td=""><td>ITE NAME:</td><td>Round barrow on Brockrigg, 400m east of Brockrig</td><td>gg Farm, Lythe, Sca</td><td>rborough</td></tr<>	ITE NAME:	Round barrow on Brockrigg, 400m east of Brockrig	gg Farm, Lythe, Sca	rborough	
NERROPAL VULNERABUTY: Arable ploughing NEW ENTRY: No DWINER TYPE: Private CONTACT: Jenny Lee 01904 601933 DWINER TYPE: Private CONTACT: Jenny Lee 01904 601933 DWINER TYPE: Private CONTACT: Jenny Lee 01904 601933 DESIGNATION: Scheduled Monument UST ENTRY NUMBER: 1020836 CONDITION: Generally satisfactory but with significant localised problems TRIND: Declining RINCERAL VULNERABUTY: Animal burrowing - Other - extensive NEW ENTRY: No DWINER TYPE: Private CONTACT: Jenny Lee 01904 601933 DESIGNATION: Scheduled Monument UST ENTRY NUMBER: 1020118 DESIGNATION: Scheduled Monument UST ENTRY NUMBER: 1020118 CONDITION: Generally unsatisfactory with major localised TREND: Declining DEVINITOR: Bracken NEW ENTRY: Yes DEVINITOR: Scheduled Monument UST ENTRY NUMBER: 1019627 DEVINITOR: Scheduled Monument UST ENTRY NUMBER: 1019627	DESIGNATION:	Scheduled Monument	LIST ENTRY NUMBER:	1016539	
DWINER TYPE: Private CONTACT: Jenny Lee 01904 601933 HTE NAME: Prehistoric linear boundary and associated features including a medicest grange, north, east and south east of Moorsome Farm, Snainton / Brompton, Scarborough ID20836 XERENAME: Scheduled Monument LIST ENTRY NUMBER: 1020836 CONTACT: Declining Declining CONTACT: Jenny Lee 01904 601933 Declining CONTACT: Jenny Lee 01904 601933 Declining CONTACT: Jenny Lee 01904 601933 Declining WILLERABILITY: Animal burrowing - Other - extensive NEW ENTRY: No WILLERABILITY: Animal burrowing - Other - extensive CONTACT: Jenny Lee 01904 601933 WILLERABILITY: Animal burrowing - Other - extensive CONTACT: Jenny Lee 01904 601933 WILLERABILITY: Medieval dyke known as War Dike, Stainton Dale, Scarborough Declining WILLERABILITY: Medieval dyke known as War Dike, Stainton Dale, Scarborough Declining WILLERABILITY: Generally unsatisfactory with major localised TREND. Declining WILLERABILITY: Scheduled Monument LIST ENTRY NUMBER <td>CONDITION:</td> <td>Extensive significant problems</td> <td>TREND:</td> <td>Declining</td>	CONDITION:	Extensive significant problems	TREND:	Declining	
ATTENAME: Prehistoric linear boundary and associated features including a monastic grange, north, east and south east of Moorsome Farm, Snainton / Brompton, Scarborough Io20836 DEBIGNATION: Scheduled Monument UST ENTRY NUMBER: Io20836 CONDITION: Generally satisfactory but with significant localised problems TREND: Declining SCHEDULEAL VULNERABILITY: Animal burrowing - Other - extensive New ENTRY: No OWNER TYPE: Private CONTACT: Jenny Lee 01904 601933 ATE NAME: Medieval dyke known as War Dike, Stainton Dale, Scarborough Jenny Lee 01904 601933 SCHEDULEN Scheduled Monument UST ENTRY NUMBER: 1020118 CONDITION: Generally unsatisfactory with major localised problems TREND: Declining CONDITION: Generally unsatisfactory with major localised problems TREND: Declining CONDITION: Generally unsatisfactory with major localised problems TREND: Jenny Lee 01904 601933 SCHEQUEAL VULNERABILITY: Bracken NEW ENTRY: Yes DOWNER TYPE: Private CONTACT: Jenny Lee 01904 601933 SCHEQUEAL VULNERABILITY: Arable clipping NEW ENTRY: No <	'RINCIPAL VULNERABILITY:	Arable ploughing	NEW ENTRY?:	No	
NUMBER TYPE: South east of Moorsome Farm, Snainton / Brompton, Scarbörough End Construction Descing Scheduled Monument List ENTRY NUMBER: 1020836 CONDITION: Generally satisfactory but with significant localised problems TREND: Declining RINCIPAL WULNERABILITY: Animal burrowing - Other - extensive No No SUMMER TYPE: Private CONTACT: Jenny Lee 01904 601933 STEE NAME: Medieval dyke known as War Dike, Stainton Dale, Scarborough 1020118 SCHOULDIN: Scheduled Monument List ENTRY NUMBER: 1020118 CONDITION: Generally unsatisfactory with major localised problems TREND: Declining SINCIRAL VULNERABILITY: Bracken NEW ENTRY: Yes SUMMER TYPE: Private CONTACT: Jenny Lee 01904 601933 STER NAME: Scheduled Monument List ENTRY NUMBER: 1019627 SCHOUTION: Generally unsatisfactory with major localised problems TREND: Declining SCHOUTION: Generally unsatisfactory with major localised problems TREND: Declining SCHOUTION: Generally unsatisfactory with major localised problems TREND: D	OWNER TYPE:	Private	CONTACT:	Jenny Lee 01904 601933	
CONDITION: Generally satisfactory but with significant localised problems TREND: Declining RINCIPAL VULNERABILITY: Animal burrowing - Other - extensive NEW ENTRY!: No WENTER TYPE: Private CONTACT: Jenny Lee 01904 601933 TITE NAME: Medieval dyke known as War Dike, Stainton Dale, Scarborough 1020118 Designation: Scheduled Monument LST ENTRY NUMBER: 1020118 CONDITION: Generally unsatisfactory with major localised TREND: Declining RINCIPAL VULNERABILITY: Bracken NEW ENTRY!: Yes Sowner TYPE: Private CONTACT: Jenny Lee 01904 601933 TITE NAME: Scheduled Monument LST ENTRY NUMBER: 1019627 TITE NAME: Scheduled Monument LST ENTRY NUMBER: 1019627 TITE NAME: Scheduled Monument LST ENTRY NUMBER: 1019627 CONTACT: Jenny Lee 01904 601933 TREND: Declining CONTACT: Jenny Lee 01904 601933 TREND: Declining CONTACT: Jenny Lee 01904 601933 TREND: Declining CONTACT: Generally unsatisfactory with major localised	ITE NAME:				
Concention problems Final Concention Declining RRINCIPAL VULNERABILITY: Animal burrowing - Other - extensive No WRINCIPAL VULNERABILITY: Private CONTACT: Jenny Lee 01904 601933 WRINCIPAL VULNERABILITY: Medieval dyke known as War Dike, Stainton Dale, Scarborough Jecuning JESIGNATION: Scheduled Monument LIST ENTRY NUMBER: 1020118 ConDITION: Generally unsatisfactory with major localised TREND: Declining WINER TYPE: Private CONTACT: Jenny Lee 01904 601933 STRINCIPAL VULNERABILITY: Bracken NEW ENTRY: Yes DOWNER TYPE: Private CONTACT: Jenny Lee 01904 601933 WINER TYPE: Private CONTACT: Jenny Lee 01904 601933 WINER TYPE: Private CONTACT: Jenny Lee 01904 601933 WINER TYPE: Scheduled Monument LIST ENTRY NUMBER: 1019627 WINER TYPE: Scheduled Monument LIST ENTRY NUMBER: 1019627 CONDITION: Generally unsatisfactory with major localised TREND: Declining WINER TYPE: Mixed, multiple owners CONTACT: Jenny Lee 01904 601933 WINER TYPE: Mixed, multiple owners CONTACT: Jenny Lee 01904 601933 <	DESIGNATION:			1020836	
WNER TYPE:PrivateCONTACT:Jenny Lee 01904 601933ITE NAME:Medieval dyke known as War Dike, Stainton Dale, Scarborough1020118DESIGNATION:Scheduled MonumentLIST ENTRY NUMBER:1020118CONDITION:Generally unsatisfactory with major localised problemsTREND:DecliningCONTACT:BrackenNEW ENTRY:YesWILER TYPE:PrivateCONTACT:Jenny Lee 01904 601933TE NAME:Scheduled MonumentLIST ENTRY NUMBER:Jenny Lee 01904 601933TE NAME:Scheduled MonumentLIST ENTRY NUMBER:1019627DESIGNATION:Scheduled MonumentLIST ENTRY NUMBER:1019627DONDITION:Generally unsatisfactory with major localised problemsTREND:DecliningDONDITION:Scheduled MonumentLIST ENTRY NUMBER:NoDONDITION:Generally unsatisfactory with major localised problemsTREND:NoDONDITION:Mixed, multiple ownersCONTACT:DecliningDWIRE TYPE:Mixed, multiple ownersCONTACT:Jenny Lee 01904 601933TE NAME:Scheduled MonumentLIST ENTRY NUMBER:NoDWIRE TYPE:Mixed, multiple ownersCONTACT:Jenny Lee 01904 601933TE NAME:Scheduled MonumentLIST ENTRY NUMBER:101969DWIRE TYPE:Scheduled MonumentLIST ENTRY NUMBER:101969DEGINDITION:Scheduled MonumentLIST ENTRY NUMBER:101969DONDITION:Scheduled MonumentLIST ENTRY NUMBER:101969 <t< td=""><td>CONDITION:</td><td colspan="2"></td><td>Declining</td></t<>	CONDITION:			Declining	
ITTE NAME: Medieval dyke known as War Dike, Stainton Dale, Scarborough DESIGNATION: Scheduled Monument LIST ENTRY NUMBER: 1020118 CONDITION: Generally unsatisfactory with major localised problems TREND: Declining RINCIPAL VULNERABILITY: Bracken NEW ENTRY: Yes DWINE TYPE: Private CONTACT: Jenny Lee 01904 601933 ITE NAME: Scheduled Monument LIST ENTRY NUMBER: 101627 DESIGNATION: Scheduled Monument LIST ENTRY NUMBER: 1019627 DESIGNATION: Scheduled Monument LIST ENTRY NUMBER: 1019627 DONDITION: Generally unsatisfactory with major localised problems TREND: 109627 DONDITION: Generally unsatisfactory with major localised problems No Intername: DONDITION: Generally unsatisfactory with major localised problems New ENTRY: No TITE NAME: Northern of two round barrows known as Row HUENTRY: No DONDITION: Scheduled Monument LIST ENTRY NUMBER: 1019369 TITE NAME: Northern of two round barrows known as Row HUENTRY: No DESIGNATION: Scheduled Monument	PRINCIPAL VULNERABILITY:	Animal burrowing - Other - extensive NEW ENTRY?: No		No	
DESIGNATION:Scheduled MonumentLIST ENTRY NUMBER:1020118CONDITION:Generally unsatisfactory with major localised problemsTREND:DecliningRRINCIPAL VULNERABILITY:BrackenNEW ENTRY:YesDOWNER TYPE:PrivateCONTACT:Jenny Lee 01904 601933GRITE NAME:Scheduled MonumentLIST ENTRY NUMBER:1019627DEGINATION:Scheduled MonumentLIST ENTRY NUMBER:1019627CONDITION:Generally unsatisfactory with major localised problemsTREND:DecliningDEGINATION:Scheduled MonumentLIST ENTRY NUMBER:1019627CONDITION:Generally unsatisfactory with major localised problemsTREND:DecliningRRINCIPAL VULNERABILITY:Arable clippingNEW ENTRY:NoDOWNER TYPE:Mixed, multiple ownersCONTACT:Jenny Lee 01904 601933DESIGNATION:Scheduled MonumentLIST ENTRY NUMBER:1019369DOWNER TYPE:Mixed, multiple ownersCONTACT:Jenny Lee 01904 601933DESIGNATION:Scheduled MonumentLIST ENTRY NUMBER:1019369DESIGNATION:Scheduled MonumentLIST ENTRY NUMBER:1019369DESIGNATION:Scheduled MonumentLIST ENTRY NUMBER:1019369DESIGNATION:Scheduled MonumentLIST ENTRY NUMBER:DecliningDESIGNATION:Scheduled MonumentLIST ENTRY NUMBER:1019369DESIGNATION:Scheduled MonumentLIST ENTRY NUMBER:DecliningDESIGNATION:Scheduled Monument	OWNER TYPE:	Private	CONTACT:	Jenny Lee 01904 601933	
CONDITION:Generally unsatisfactory with major localised problemsTREND:DecliningRINCIPAL VULNERABILITY:BrackenNEW ENTRY Y:YesDYNER TYPE:PrivateCONTACT:Jenny Lee 01904 601933DYNER TYPE:The Thieves' Dikes: prehistoric linear boundaries arsociated featuresSuffield-cum-Everley / SilphonDESIGNATION:Scheduled MonumentLIST ENTRY NUMBER:1019627DONDITION:Generally unsatisfactory with major localised problemsNew ENTRY NUMBER:DecliningDYNER TYPE:Arabe clippingNew ENTRY NUMBER:NoDYNER TYPE:Mixed, multiple ownersCONTACT:Jenny Lee 01904 601933DYNER TYPE:Northern of two round barrows known as Row How:Scheduled MonumentLIST ENTRY NUMBER:DYNER TYPE:Scheduled MonumentLIST ENTRY NUMBER:1019369DYNER TY	SITE NAME:	Medieval dyke known as War Dike, Stainton Dale, Scarborough			
CONDITION:problemsFile of the file of the fileDecliningRRINCIPAL VULNERABILITY:BrackenNEW ENTRY?:YesPrivateCONTACT:Jenny Lee 01904 601933SITE NAME:The Thieves' Dikes: prehistoric linear boundaries and associated features. Suffield-cum-Everley / Silpho, ScarboroughDESIGNATION:Scheduled MonumentLIST ENTRY NUMBER:CONDITION:Generally unsatisfactory with major localised problemsTREND:CONDITION:Arable clippingNEW ENTRY?:NoMixed, multiple ownersCONTACT:DUMER TYPE:Northern of two round barrows known as Row Hows, 640m south east of East Moor Farm, Wykeham ScarboroughDESIGNATION:Scheduled MonumentLIST ENTRY NUMBER:DISTE NAME:Northern of two round barrows known as Row Hows, 640m south east of East Moor Farm, Wykeham ScarboroughDESIGNATION:Scheduled MonumentLIST ENTRY NUMBER:DISTE NAME:Generally unsatisfactory with major localised problemsTREND:DESIGNATION:Scheduled MonumentLIST ENTRY NUMBER:DISTE NAME:Scheduled MonumentLIST ENTRY NUMBER:CONDITION:Generally unsatisfactory with major localised problemsTREND:CONDITION:Generally unsatisfactory with major localised problemsTREND:CONDITION:Generally unsatisfactory with major localised problemsTREND:CONDITION:Generally unsatisfactory with major localised problemsTREND:CONDITION:Generally unsatisfactory with major localised problemsTREND: </td <td>DESIGNATION:</td> <td>Scheduled Monument</td> <td>LIST ENTRY NUMBER:</td> <td>1020118</td>	DESIGNATION:	Scheduled Monument	LIST ENTRY NUMBER:	1020118	
Dracted in Dracted in Dresident in the intervent intervent in the intervent i	CONDITION:		TREND:	Declining	
Interview The Thieves' Dikes: prehistoric linear boundaries and associated features. Suffield-cum-Everley / Silpho, Scarborough DESIGNATION: Scheduled Monument LIST ENTRY NUMBER: 1019627 CONDITION: Generally unsatisfactory with major localised problems TREND: Declining DRINCIPAL VULNERABILITY: Arable clipping NEW ENTRY?: No DWNER TYPE: Mixed, multiple owners CONTACT: Jenny Lee 01904 601933 ITE NAME: Scheduled Monument LIST ENTRY NUMBER: 1019369 ITE NAME: Northern of two round barrows known as Row Houses, 640m south east of East Moor Farm, Wykeham Scarborough Scheduled Monument LIST ENTRY NUMBER: 1019369 CONDITION: Generally unsatisfactory with major localised problems ITE NAME: 1019369 Declining MIXED ALVULNERABILITY: Arable clipping MEW ENTRY NUMBER: 1019369 CONDITION: Generally unsatisfactory with major localised problems TREND: Declining CONDITION: Arable clipping NEW ENTRY: Yes	PRINCIPAL VULNERABILITY:	Bracken	NEW ENTRY?:	Yes	
Scarborough Scarborough DESIGNATION: Scheduled Monument LIST ENTRY NUMBER: 1019627 CONDITION: Generally unsatisfactory with major localised problems TREND: Declining PRINCIPAL VULNERABILITY: Arable clipping NEW ENTRY: No OWNER TYPE: Mixed, multiple owners CONTACT: Jenny Lee 01904 601933 SITE NAME: Scheduled Monument LIST ENTRY NUMBER: 1019369 DESIGNATION: Scheduled Monument LIST ENTRY NUMBER: 1019369 CONDITION: Generally unsatisfactory with major localised problems INST ENTRY NUMBER: 1019369 DESIGNATION: Scheduled Monument LIST ENTRY NUMBER: 1019369 CONDITION: Generally unsatisfactory with major localised problems TREND: Declining	OWNER TYPE:	Private	CONTACT:	Jenny Lee 01904 601933	
CONDITION:Generally unsatisfactory with major localised problemsTREND:DecliningRINCIPAL VULNERABILITY:Arable clippingNEW ENTRY?:NoDWNER TYPE:Mixed, multiple ownersCONTACT:Jenny Lee 01904 601933DESIGNATION:Scheduled MonumentLIST ENTRY NUMBER:1019369DESIGNATION:Scheduled MonumentINFEND:DecliningCONDITION:Generally unsatisfactory with major localised problemsTREND:DecliningRINCIPAL VULNERABILITY:Arable clippingNEW ENTRY?:Yes	DITE NAME:		nd associated featu	res, Suffield-cum-Everley / Silpho,	
CONDITION: problems Declining PRINCIPAL VULNERABILITY: Arable clipping NEW ENTRY: No DWNER TYPE: Mixed, multiple owners CONTACT: Jenny Lee 01904 601933 SITE NAME: Northern of two round barrows known as Row Howes, 640m south east of East Moor Farm, Wykeham DESIGNATION: Scheduled Monument LIST ENTRY NUMBER: 1019369 CONDITION: Generally unsatisfactory with major localised problems TREND: Declining	DESIGNATION:	Scheduled Monument	LIST ENTRY NUMBER:	1019627	
DWNER TYPE:Mixed, multiple ownersCONTACT:Jenny Lee 01904 601933MITE NAME:Northern of two round barrows known as Row Howes, 640m south least of East Moor Farm, Wykeham ScarboroughDESIGNATION:Scheduled MonumentLIST ENTRY NUMBER:1019369CONDITION:Generally unsatisfactory with major localised problemsTREND:DecliningRINCIPAL VULNERABILITY:Arable clippingNEW ENTRY?:Yes	CONDITION:		TREND:	Declining	
Northern of two round barrows known as Row Howes, 640m south east of East Moor Farm, Wykeham Scarborough DESIGNATION: Scheduled Monument LIST ENTRY NUMBER: 1019369 CONDITION: Generally unsatisfactory with major localised problems TREND: Declining RINCIPAL VULNERABILITY: Arable clipping NEW ENTRY: Yes	RINCIPAL VULNERABILITY:	Arable clipping	NEW ENTRY?:	No	
Instrume Scarborough DESIGNATION: Scheduled Monument CONDITION: Generally unsatisfactory with major localised problems RINCIPAL VULNERABILITY: Arable clipping	OWNER TYPE:	Mixed, multiple owners	CONTACT:	Jenny Lee 01904 601933	
CONDITION: Generally unsatisfactory with major localised problems TREND: Declining VRINCIPAL VULNERABILITY: Arable clipping NEW ENTRY?: Yes	ITE NAME:		owes, 640m south	east of East Moor Farm, Wykeham,	
problems new entry: Yes	DESIGNATION:	Scheduled Monument	LIST ENTRY NUMBER:	1019369	
11 6	CONDITION:		TREND:	Declining	
DWNER TYPE: Private CONTACT: Jenny Lee 01904 601933		problems			
	PRINCIPAL VULNERABILITY:	Arable clipping	INEVV EINTKI!:	res	

PRIORITY CATEGORIES

Immediate risk of further rapid deterioration or loss of fabric; no А

- Immediate risk of further rapid deterioration or loss of fabric; solution agreed but not yet В
- implemented. C Slow decay; no solution agreed.

 D Slow decay; solution agreed but F not yet implemented.
 E Under repair or in fair to good repair, but no user identified; or under threat of vacancy with no obvious new user (applicable only to buildings capable of beneficial use) use).

Repair scheme in progress and (where applicable) end use or user identified; or functionally redundant buildings with new use agreed but not yet implemented.

NOTE Last year's priority category is shown in brackets (otherwise, New Entry is noted).

- CA Conservation Area LB Listed Building LPA Local Planning Authon NP National Park RPG Registered Park and 0 SM Scheduled Monumen UA Unitary Authority WHS World Heritage Site Conservation Area Listed Building Local Planning Authority National Park Registered Park and Garden Scheduled Monument

HERITAGE AT RISK 2020 / NORTH EAST AND YORKSHIRE / NORTH YORK MOORS (NP) / RICHMONDSHIRE

SITE NAME:	Southern of two round barrows known as Row Howes, 680m south east of East Moor Farm, Wykeham, Scarborough			
DESIGNATION:	Scheduled Monument	LIST ENTRY NUMBER:	1019370	
CONDITION:	Generally unsatisfactory with major localised problems	TREND:	Declining	
PRINCIPAL VULNERABILITY:	Arable clipping	NEW ENTRY?:	Yes	
OWNER TYPE:	Private	CONTACT:	Jenny Lee 01904 601933	

RICHMONDSHIRE



© Historic England Archive

© Historic England Archive

			, , , , , , , , , , , , , , , , , , ,
Ξ			
	SITE NAME:	The Old Gatehouse (occupied part), Jervaulx Park, East Witton	The house, known as the Old Gatehouse, was probably constructed from re-used medieval masonry in the C19, on medieval foundations. Part of the building is occupied and
	DESIGNATION:	Listed Building grade I, SM	being repaired but the western end is ruinous and in need of repair. This entry relates to the occupied part of the
A STATE	CONDITION:	Very bad	Gatehouse.
	OCCUPANCY:	Part occupied/part in use	
	PRIORITY CATEGORY:	C (C)	
	OWNER TYPE:	Private	
	LIST ENTRY NUMBER:	1318555	Contact: Nicola Brown 01904 601985
	SITE NAME:	The Old Gatehouse (unoccupied part), Jervaulx Park, East Witton	The house, known as the Old Gatehouse, was probably constructed from re-used medieval masonry in the C19, on medieval foundations and it is occupied and in fair repair.
	DESIGNATION:	Scheduled Monument and Listed Buildings - I grade I; I grade II, LB grade I	The western end of the house is built into in situ medieval fabric, which is ruinous and in need of repair. This entry relates to the non-occupied ruins of the Gatehouse.
	CONDITION:	Very bad	
	OCCUPANCY:	Part occupied/part in use	
	PRIORITY CATEGORY:	C (C)	
	OWNER TYPE:	Private	
	LIST ENTRY NUMBER:	1020493 and 1130961; 1130962	Contact: Nicola Brown 01904 601985
	SITE NAME:	Grotto and Icehouse, Forcett and Carkin	A late C18 Grotto and Icehouse, constructed of cyclopean dry-stone masonry forming three roundish arches. It stands
	DESIGNATION:	Listed Building grade II*, RPG grade II	at the head of the lake in Forcett Park. The stonework is eroding and stones are becoming loose. The estate is currently on the market.
the i	CONDITION:	Poor	
	OCCUPANCY:	N/A	
A REAL	PRIORITY CATEGORY:	C (C)	
	OWNER TYPE:	Private	
	LIST ENTRY NUMBER:	1157748	Contact: Giles Proctor 01904 601981
	SITE NAME:	Keld Heads lead smeltmill and mine complex, Preston-under- Scar, Preston-under-Scar / Wensley	The mine complex displays a wide range of features associated with lead exploitation and processing. The site has been mined since the C12 but the present complex dates from C18 and C19. Invasive vegetation has been
	DESIGNATION:	Scheduled Monument and Listed Buildings - 2 grade II	removed by the owners, but repairs to some of the structures are planned.
	CONDITION:	Very bad	
	OCCUPANCY:	N/A	

© Historic England

А

В

PRIORITY CATEGORIES

implemented.

Immediate risk of further rapid deterioration or loss of fabric; no

Immediate risk of further rapid deterioration or loss of fabric; solution agreed but not yet

C Slow decay; no solution agreed.

© Historic England

OWNER TYPE:
LIST ENTRY NUMBER:

D (D)

Private

PRIORITY CATEGORY:

 D Slow decay: solution agreed but F not yet implemented.
 E Under repair or in fair to good repair, but no user identified; or under threat of vacancy with no obvious new user (applicable only to buildings capable of beneficial use) use).

Repair scheme in progress and (where applicable) end use or user identified; or functionally redundant buildings with new use agreed but not yet implemented.

NOTE Last year's priority category is shown in brackets (otherwise, New Entry is noted).

ABBREVIATIONS

- CA LB
- LPA NP RPG
- Conservation Area Listed Building Local Planning Authority National Park Registered Park and Garden Scheduled Monument
- SM
- UA Unitary Authority WHS World Heritage Site

1014763 and 1179229; 1130869 Contact: Giles Proctor 01904 601981

HERITAGE AT RISK 2020 / NORTH EAST AND YORKSHIRE / RICHMONDSHIRE

	SITE NAME:	Ravensworth Castle and park wall, The Green, Ravensworth	ancillary building	roofless keep/gate tower and ruins of s, together with impressive water defence form water gardens. Much repointing anc	
	DESIGNATION:	Scheduled Monument and Listed Building grade I, part in CA	consolidation is r Significant parts of	needed to all parts of the building. of the standing remains, including the gate	
	CONDITION:	Poor	tower, are now a fabric has been c	at risk. A detailed record of the standing	
	OCCUPANCY:	N/A	labrie has been e	ompleted.	
WE I IN	PRIORITY CATEGORY:	A (A)			
) Historic England Archive	OWNER TYPE: Private				
	LIST ENTRY NUMBER: 1013087 and 1166522		Contact: Nicola Brown 01904 601985		
	SITE NAME:	Old Grandstand, Richmond	A rare example of a C18 racecourse grandstand. The		
	DESIGNATION:			closed in the late C19 and the Grandstar t. It was partially demolished c1960. Ruins	
There In	CONDITION:	Poor	cleared and stonework sorted c1995. A conservation pla		
人们打印 1月月	OCCUPANCY:	N/A		as been completed with the support of The Racecourse is now a conservation	
	PRIORITY CATEGORY:	C (C)	area.		
States and the states	OWNER TYPE:	Commercial company			
an test in	LIST ENTRY NUMBER:	1131277	Contact: John-Pa	ul Walker 01904 601943	
	SITE NAME:	St Martins Priory Ruins, A6136, St. Martin's	The ruins of a small medieval monastic house, of CI (possibly earlier) and C15. Part of a church, small ga tower and the ruined walls of other buildings also re Extensive consolidation and repointing work is requ		
	DESIGNATION:	Scheduled Monument and Listed Building grade I, CA			
	CONDITION:	Poor			
	OCCUPANCY:	N/A			
	PRIORITY CATEGORY:	A (A)			
	OWNER TYPE:	Private	Contact: Nicola Brown 01904 601985		
) Historic England		1012995 and 1131548			
	LIST ENTRY NUMBER:		Contacti Pileola		
		Dyke linear boundary 150m ENE o			
		Dyke linear boundary 150m ENE o		1013780	
DESIGNATION:	Section of Scots Scheduled Monur	Dyke linear boundary 150m ENE o	f Olliver, Aske		
DESIGNATION: CONDITION:	Section of Scots Scheduled Monur Generally unsatisf	Dyke linear boundary 150m ENE o nent	f Olliver, Aske List entry number:	1013780	
DESIGNATION: CONDITION: PRINCIPAL VULNERABILITY:	Section of Scots Scheduled Monur Generally unsatist problems	Dyke linear boundary 150m ENE o nent	f Olliver, Aske List entry number: Trend:	1013780 Declining	
DESIGNATION: CONDITION: PRINCIPAL VULNERABILITY: DWNER TYPE:	Section of Scots Scheduled Monur Generally unsatisf problems Arable clipping Private	Dyke linear boundary 150m ENE o nent factory with major localised hospital, post-medieval farmstead	CONTACT:	1013780 Declining No	
DESIGNATION: CONDITION: PRINCIPAL VULNERABILITY: DWNER TYPE: SITE NAME:	Section of Scots Scheduled Monur Generally unsatist problems Arable clipping Private St Giles medieval	Dyke linear boundary 150m ENE or nent factory with major localised hospital, post-medieval farmstead gh with St. Giles	CONTACT:	1013780 Declining No Nicola Brown 01904 601985	
DESIGNATION: CONDITION: PRINCIPAL VULNERABILITY: OWNER TYPE: SITE NAME: DESIGNATION:	Section of Scots I Scheduled Monur Generally unsatisf problems Arable clipping Private St Giles medieval Giles Farm, Brou Scheduled Monur	Dyke linear boundary 150m ENE or nent factory with major localised hospital, post-medieval farmstead gh with St. Giles	f Olliver, Aske LIST ENTRY NUMBER: TREND: NEW ENTRY?: CONTACT: and Iron Age occu	1013780 Declining No Nicola Brown 01904 601985 upation site immediately north of St	
DESIGNATION: CONDITION: PRINCIPAL VULNERABILITY: DWNER TYPE: SITE NAME: DESIGNATION: CONDITION:	Section of Scots I Scheduled Monur Generally unsatisf problems Arable clipping Private St Giles medieval Giles Farm, Brou Scheduled Monur Generally satisfac	Dyke linear boundary 150m ENE or nent factory with major localised hospital, post-medieval farmstead gh with St. Giles nent tory but with significant localised	f Olliver, Aske LIST ENTRY NUMBER: TREND: NEW ENTRY?: CONTACT: and Iron Age occu	1013780 Declining No Nicola Brown 01904 601985 upation site immediately north of St 1021210	
DESIGNATION: CONDITION: PRINCIPAL VULNERABILITY: DWNER TYPE: DESIGNATION: CONDITION: PRINCIPAL VULNERABILITY:	Section of Scots I Scheduled Monur Generally unsatisf problems Arable clipping Private St Giles medieval Giles Farm, Brou Scheduled Monur Generally satisfac problems	Dyke linear boundary 150m ENE or nent factory with major localised hospital, post-medieval farmstead gh with St. Giles nent tory but with significant localised	f Olliver, Aske LIST ENTRY NUMBER: TREND: NEW ENTRY?: CONTACT: and Iron Age occu LIST ENTRY NUMBER: TREND:	1013780 Declining No Nicola Brown 01904 601985 upation site immediately north of St 1021210 Declining	
DESIGNATION: CONDITION: PRINCIPAL VULNERABILITY: OWNER TYPE: SITE NAME: DESIGNATION: CONDITION: PRINCIPAL VULNERABILITY: OWNER TYPE: SITE NAME:	Section of Scots I Scheduled Monur Generally unsatisf problems Arable clipping Private St Giles medieval Giles Farm, Brou Scheduled Monur Generally satisfac problems Natural erosion - Private Cataractonium R	Dyke linear boundary 150m ENE or nent factory with major localised hospital, post-medieval farmstead gh with St. Giles nent tory but with significant localised extensive oman forts and town, Brough with	f Olliver, Aske LIST ENTRY NUMBER: TREND: NEW ENTRY?: CONTACT: CONTACT: LIST ENTRY NUMBER: TREND: NEW ENTRY?: CONTACT: St. Giles / Catteri	I 013780 Declining No Nicola Brown 01904 601985 Ipation site immediately north of St 1021210 Declining No Jenny Lee 01904 601933 Iony Lee 01904 601933	
DESIGNATION: CONDITION: PRINCIPAL VULNERABILITY: DWNER TYPE: SITE NAME: DESIGNATION: CONDITION: PRINCIPAL VULNERABILITY: DWNER TYPE: SITE NAME:	Section of Scots I Scheduled Monur Generally unsatisf problems Arable clipping Private St Giles medieval Giles Farm, Brou Scheduled Monur Generally satisfac problems Natural erosion - Private Cataractonium R Scheduled Monur	Dyke linear boundary 150m ENE or nent factory with major localised hospital, post-medieval farmstead gh with St. Giles nent tory but with significant localised extensive oman forts and town, Brough with nent, LB grade II	f Olliver, Aske LIST ENTRY NUMBER: TREND: NEW ENTRY?: CONTACT: AND IRON Age OCCU ILIST ENTRY NUMBER: TREND: NEW ENTRY?: CONTACT:	I 013780 Declining No Nicola Brown 01904 601985 Upation site immediately north of St 1021210 Declining No Jenny Lee 01904 601933	
SITE NAME: DESIGNATION: CONDITION: PRINCIPAL VULNERABILITY: OWNER TYPE: SITE NAME: DESIGNATION: CONDITION: PRINCIPAL VULNERABILITY: OWNER TYPE: SITE NAME: DESIGNATION: CONDITION:	Section of Scots I Scheduled Monur Generally unsatisf problems Arable clipping Private St Giles medieval Giles Farm, Brou Scheduled Monur Generally satisfac problems Natural erosion - Private Cataractonium R Scheduled Monur	Dyke linear boundary 150m ENE or nent factory with major localised hospital, post-medieval farmstead gh with St. Giles nent tory but with significant localised extensive oman forts and town, Brough with	f Olliver, Aske LIST ENTRY NUMBER: TREND: NEW ENTRY?: CONTACT: CONTACT: LIST ENTRY NUMBER: TREND: NEW ENTRY?: CONTACT: St. Giles / Catteri	I 013780 Declining No Nicola Brown 01904 601985 Ipation site immediately north of St 1021210 Declining No Jenny Lee 01904 601933 Iony Lee 01904 601933	
DESIGNATION: CONDITION: PRINCIPAL VULNERABILITY: OWNER TYPE: SITE NAME: CONDITION: PRINCIPAL VULNERABILITY: OWNER TYPE: SITE NAME: DESIGNATION:	Section of Scots I Scheduled Monur Generally unsatisf problems Arable clipping Private St Giles medieval Giles Farm, Brou Scheduled Monur Generally satisfac problems Natural erosion - Private Cataractonium R Scheduled Monur Generally satisfac problems	Dyke linear boundary 150m ENE or nent factory with major localised hospital, post-medieval farmstead gh with St. Giles nent tory but with significant localised extensive oman forts and town, Brough with nent, LB grade II	f Olliver, Aske LIST ENTRY NUMBER: TREND: NEW ENTRY?: CONTACT: CONTACT: ILIST ENTRY NUMBER: TREND: NEW ENTRY?: CONTACT: St. Giles / Catteri LIST ENTRY NUMBER:	I 013780 Declining No Nicola Brown 01904 601985 Ipation site immediately north of St 1021210 Declining No Jenny Lee 01904 601933 ck / Brompton-on-Swale 1021181	

A Immediate risk of further rapid deterioration or loss of fabric; no solution agreed.
B Immediate risk of further rapid deterioration or loss of fabric; solution agreed but not yet implemented.
C Slow decay; no solution agreed.

D Slow decay; solution agreed but F not yet implemented.
 E Under repair or in fair to good repair, but no user identified; or under threat of vacancy with no obvious new user (applicable only to buildings capable of beneficial use)

use).

Repair scheme in progress and (where applicable) end use or user identified; or functionally redundant buildings with new use agreed but not yet implemented.

NOTE Last year's priority category is shown in brackets (otherwise, New Entry is noted).

CA Conservation Area LB Listed Building LPA Local Planning Authon NP National Park RPG Registered Park and 0 SM Scheduled Monumen UA Unitary Authority WHS World Heritage Site

- Conservation Area Listed Building Local Planning Authority National Park Registered Park and Garden Scheduled Monument

HERITAGE AT RISK 2020 / NORTH EAST AND YORKSHIRE / RICHMONDSHIRE

SITE NAME:	Medieval settlement of Dalton upon Tees and asso	ciated field system,	Dalton-on-Tees		
DESIGNATION:	Scheduled Monument	LIST ENTRY NUMBER:	1019724		
CONDITION:	Generally satisfactory but with significant localised TREND: Sta		Stable		
PRINCIPAL VULNERABILITY:	Permitted development	NEW ENTRY?:	No		
OWNER TYPE:	Private	CONTACT:	Jenny Lee 01904 601933		
SITE NAME:	Two moated sites, the site of a dovecote and further associated features 120m north west and 180m n of The Old Hall, East Layton / Forcett and Carkin				
DESIGNATION:	Scheduled Monument, part in CA	LIST ENTRY NUMBER:	1021039		
CONDITION:	Generally satisfactory but with significant localised problems				
PRINCIPAL VULNERABILITY:	Drainage/dewatering	NEW ENTRY?:	No		
OWNER TYPE:	Private	CONTACT:	Nicola Brown 01904 601985		
SITE NAME:	Medieval village of Hunton and field system, Hunto	n			
DESIGNATION:	Scheduled Monument	LIST ENTRY NUMBER:	1018380		
CONDITION:	Generally satisfactory but with significant localised problems	TREND:	Declining		
PRINCIPAL VULNERABILITY:	Permitted development	NEW ENTRY?:	No		
OWNER TYPE:	Private	CONTACT:	Jenny Lee 01904 601933		
SITE NAME:	Section of Scots Dyke linear boundary east of Langdale Rush, Melsonby				
DESIGNATION:	Scheduled Monument	LIST ENTRY NUMBER:	1014240		
CONDITION:	Generally satisfactory but with significant localised problems				
PRINCIPAL VULNERABILITY:	Scrub/tree growth	NEW ENTRY ?:	No		
OWNER TYPE:	Private	Private CONTACT: Jenny Lee 0190			
SITE NAME:	William's Hill, Middleham				
DESIGNATION:	Scheduled Monument, part in CA	LIST ENTRY NUMBER:	1004907		
CONDITION:	Generally satisfactory but with significant localised problems	TREND:	Declining		
PRINCIPAL VULNERABILITY:	Stock erosion - extensive	NEW ENTRY?:	No		
OWNER TYPE:	Private	CONTACT:	Jenny Lee 01904 601933		
SITE NAME:	Section of Scots Dyke linear boundary and portion / Easby	of field system 100	Om east of Whitefields Farm, Richmond		
DESIGNATION:	Scheduled Monument	LIST ENTRY NUMBER:	1013777		
CONDITION:	Generally satisfactory but with significant localised problems	TREND:	Declining		
PRINCIPAL VULNERABILITY:	Permitted development	NEW ENTRY?:	No		
OWNER TYPE:	Private	CONTACT:	Jenny Lee 01904 601933		
SITE NAME:	Section of the Scots Dyke linear boundary 225m so	outh of St Martin's	Priory, St. Martin's		
DESIGNATION:	Scheduled Monument	LIST ENTRY NUMBER:	1018143		
CONDITION:	Generally satisfactory but with significant localised problems	TREND:	Declining		
PRINCIPAL VULNERABILITY:	Dumping	NEW ENTRY?:	No		
OWNER TYPE:	Local authority	CONTACT:	Jenny Lee 01904 601933		

PRIORITY CATEGORIES

Immediate risk of further rapid deterioration or loss of fabric; no А

- B Immediate risk of further rapid deterioration or loss of fabric; solution agreed.
 C Slow decay; no solution agreed.

 D Slow decay; solution agreed but F not yet implemented.
 E Under repair or in fair to good repair, but no user identified; or under threat of vacancy with no obvious new user (applicable only to buildings capable of beneficial use) use).

Repair scheme in progress and (where applicable) end use or user identified; or functionally redundant buildings with new use agreed but not yet implemented.

NOTE Last year's priority category is shown in brackets (otherwise, New Entry is noted).

- CA Conservation Area LB Listed Building LPA Local Planning Authon NP National Park RPG Registered Park and 0 SM Scheduled Monumen UA Unitary Authority WHS World Heritage Site
 - Conservation Area Listed Building Local Planning Authority National Park Registered Park and Garden Scheduled Monument

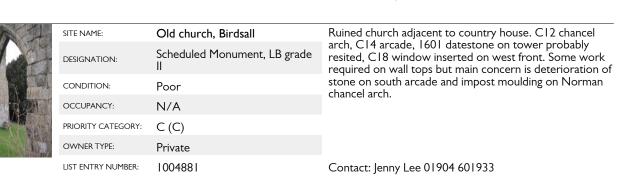
HERITAGE AT RISK 2020 / NORTH EAST AND YORKSHIRE / RICHMONDSHIRE / RYEDALE

SITE NAME:	Newsham		
DESIGNATION:	Conservation Area, 11 LBs	NEW ENTRY?:	No
CONDITION:	Poor	TREND:	Deteriorating
VULNERABILITY:	High	CONTACT:	Ann Smith (LPA) 01748 901130

RYEDALE

A DEAL AND	SITE NAME:	Lime Kilns, A170, Allerston	Bank of four lime kilns circa 1800. For Sir George
	DESIGNATION:	Scheduled Monument and Listed Building grade II	Osbaldeston. Situated in woodland. These are in a poor state of repair. Some parts are starting to collapse. Section 17 Management Agreement works to remove damaging
	CONDITION:	Fair	trees completed.
	OCCUPANCY:	N/A	
	PRIORITY CATEGORY:	C (C)	
A BA	OWNER TYPE:	Private	
: England	LIST ENTRY NUMBER:	1021084 and 1206153	Contact: Jenny Lee 01904 601933

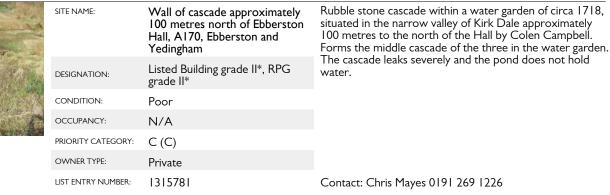
© Historic E



© Historic England



© Historic England





© Historic England

	SITE NAME:	Wall of cascade approximately 50 metres north of Ebberston Hall, A170, Ebberston and Yedingham	Stepped cascade within a water garden of circa 1718, situated in the narrow valley of Kirk Dale circa 50 metres to the north of the Hall by Colen Campbell. Forms the lower cascade of the three in the water garden. Although
	DESIGNATION:	Listed Building grade II*, RPG grade II*	the pond holds water, the cascade is very mossy, concealing its condition.
	CONDITION:	Fair	
	OCCUPANCY:	N/A	
	PRIORITY CATEGORY:	C (C)	
	OWNER TYPE:	Private	
	LIST ENTRY NUMBER:	1206196	Contact: Chris Mayes 0191 269 1226

PRIORITY CATEGORIES

Immediate risk of further rapid deterioration or loss of fabric; no А

D

Е

- solution agreed. Immediate risk of further rapid В deterioration or loss of fabric; solution agreed but not yet implemented.
- С Slow decay; no solution agreed.
- Slow decay; solution agreed but $\ \ F$ not yet implemented.
- Under repair or in fair to good repair, but no user identified; or under threat of vacancy with no obvious new user (applicable only to buildings capable of beneficial use)

Repair scheme in progress and (where applicable) end use or user identified; or functionally redundant buildings with new use agreed but not yet implemented.

NOTE Last year's priority category is shown in brackets (otherwise, New Entry is noted).

- Conservation Area Listed Building CA LB
- I PA
- Local Planning Authority National Park NP
- RPG Registered Park and Garden Scheduled Monument
- SM ŬA
- Unitary Authority World Heritage Site WHS

PRIORITY CATEGORY:

LIST ENTRY NUMBER:

OWNER TYPE:

SITE NAME:

DESIGNATION:

CONDITION:

OCCUPANCY:

OWNER TYPE:

PRIORITY CATEGORY:

LIST ENTRY NUMBER:

C (C)

Private

grade l

Poor

N/A

D (D)

Private

1296425

1149010

Walls to walled garden with gates and corner piers, Castle Howard Estate, Henderskelfe

Listed Building grade I, RPG

IERITAGE AT RISK 2020 / NORTH	I EAST AND YORKSHIR	E / RYEDALE	
	SITE NAME:	Walled garden gate piers to Central north-south Lane, Henderskelfe	Pairs of monumental gate piers crossing the walled garden at Castle Howard, probably by Vanbrugh. The stonework is suffering from the effects of rusting iron cramps and frost
	DESIGNATION:	Listed Building grade II*, RPG grade I	damage. A strategy for the estate's buildings is under development.
	CONDITION:	Poor	
	OCCUPANCY:	N/A	
ALL A LE	PRIORITY CATEGORY:	D (D)	
) Historic England	OWNER TYPE:	Private	
	LIST ENTRY NUMBER:	1173032	Contact: Giles Proctor 01904 601981
	SITE NAME:	The Mausoleum and bastion wall with gates and railings, Kirk Hill, Castle Howard Estate, Henderskelfe	Mausoleum by Hawksmoor, from 1729 to 1742, modelled on the tomb of Metella. Situated on a bluff circa 1.2 kilometres east of the mansion and visible from the Temple Terrace and the Temple of the Four Winds, both south
	DESIGNATION:	Listed Building grade I, RPG grade I	east of the mansion. The columns were repaired with a grant in the 1980s. The entablature and bastions continue to decay; much of the damage is due to rusting cramps.
A CONTRACTOR	CONDITION:	Poor	The staircase balustrade is collapsing. A condition survey has been completed and the repair of the Mausoleum is
	OCCUPANCY:	N/A	under discussion.

© Historic England Archive

ωł



© Historic England



SITE NAME:	Screen wall, north west of Malton Lodge, Old Maltongate, Malton	Courtyard wall c1604, part of the screen wall to the outer forecourt of the former Eure mansion, the remains of which are now known as Malton Lodge. Very heavily
DESIGNATION:	Listed Building grade II*, SM, CA	decayed and potentially unstable.
CONDITION:	Very bad	
OCCUPANCY:	N/A	
PRIORITY CATEGORY:	A (A)	
OWNER TYPE:	Private	
LIST ENTRY NUMBER:	1219922	Contact: John-Paul Walker 01904 601943

development.

© Historic England Archive

PRIORITY CATEGORIES

Immediate risk of further rapid deterioration or loss of fabric; no А

D

Е

- solution agreed. Immediate risk of further rapid deterioration or loss of fabric; в solution agreed but not yet implemented.
- C Slow decay; no solution agreed.
- Slow decay; solution agreed but F not yet implemented.
- Under repair or in fair to good repair, but no user identified; or under threat of vacancy with no obvious new user (applicable only to buildings capable of beneficial use).

Repair scheme in progress and (where applicable) end use or user identified; or functionally redundant buildings with new use agreed but not yet implemented.

NOTE Last year's priority category is shown in brackets (otherwise, New Entry is noted).

Contact: Giles Proctor 01904 601981

Contact: Giles Proctor 01904 601981

Walls to the walled garden, early C18 by Sir John

repair. A strategy for the estate's buildings is under

Vanbrugh. The brick walls are in fair condition but the calcareous sandstone piers are decaying, largely due to corrosion of iron cramps. They are in need of extensive

- CA LB
- LPA
- Conservation Area Listed Building Local Planning Authority National Park
- NP RPG Registered Park and Garden Scheduled Monument
- SM UA WHS
 - Unitary Authority World Heritage Site

in the second	SITE NAME:	Sheriff Hutton Castle, Main Street, Sheriff Hutton	
	DESIGNATION:	Scheduled Monument and Listed Building grade II*, part in CA	condition survey was funded by Historic England and Phase I repairs, also funded by Historic England, are complete. Emergency works to south west tower are complete. The
	CONDITION:	Poor	castle is in a relatively stable condition.
C. S. Martin Martin Martin	OCCUPANCY:	N/A	
0.5	PRIORITY CATEGORY:	C (C)	
	OWNER TYPE:	Other not for profit group	
ric England	LIST ENTRY NUMBER:	1019593 and 1149592	Contact: John-Paul Walker 01904 601943

No.	SITE NAME:	Slingsby Castle, Slingsby	CI6 Great House built on the site of a medieval castle.
1	DESIGNATION:	Scheduled Monument and Listed Building grade II, part in CA	Ruinous, but surviving up to the eaves in height. In need of urgent consolidation; the site is deteriorating as a result of natural erosion and some vandalism.
	CONDITION:	Very bad	
- Castring	OCCUPANCY:	N/A	
A. Constant	PRIORITY CATEGORY:	C (C)	
E CONTRACTOR	OWNER TYPE:	Private	
© Historic England	LIST ENTRY NUMBER:	1004178 and 1149761	Contact: Nicola Brown 01904 601985

SITE NAME:	Church of St Helen, Church Lane, Amotherby	Partly medieval church, extensively restored by George Fowler Jones between 1870 and 1872. Decay to medieval
DESIGNATION:	Listed Place of Worship grade II	west tower and Victorian north aisle. Some loose roof slates.
CONDITION:	Poor	
PRIORITY CATEGORY:	C (C)	
OWNER TYPE:	Religious organisation	
LIST ENTRY NUMBER:	1149153	Contact: Giles Proctor 01904 601981

© Historic England

© Histori

	SITE NAME:	Church of St Michael, Main Street, Barton-le-Street	Church dating to 1871, but incorporating C12 fabric. Constructed from sandstone ashlar with a slate roof. The
DE	DESIGNATION:	Listed Place of Worship grade I, CA	church is well maintained and in a good condition internally. However, externally the roof ridges are loose, a number of slates are missing and some of the stonework is severely
All and a state of the state of	CONDITION:	Poor	eroded.
A A A A	PRIORITY CATEGORY:	C (C)	
	OWNER TYPE:	Religious organisation	
E	LIST ENTRY NUMBER:	48993	Contact: Giles Proctor 01904 601981

© Historic England



	SITE NAME:	Church of St Martin, Town Street, Scampston	Small village church from 1845 to 1846 by GT Andrews, with fittings from 1906 to 1914 by Temple Moore. The
	DESIGNATION:	Listed Place of Worship grade II	slating to the south roof slopes is deteriorating and the bellcote has been split by rusting ironwork.
	CONDITION:	Poor	
	PRIORITY CATEGORY:	C (C)	
	OWNER TYPE:	Religious organisation	
and and	LIST ENTRY NUMBER:	1315719	Contact: Giles Proctor 01904 601981

© Historic England

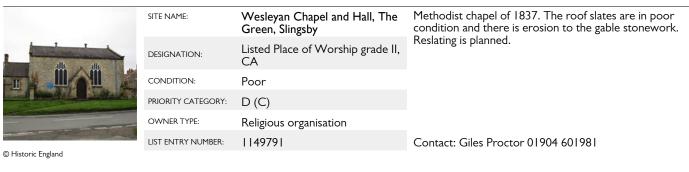
PRIORITY CATEGORIES

- Immediate risk of further rapid deterioration or loss of fabric; no А
- Immediate risk of further rapid deterioration or loss of fabric; solution agreed but not yet В implemented.
- C Slow decay; no solution agreed.
- D Slow decay; solution agreed but F not yet implemented.
 E Under repair or in fair to good repair, but no user lidentified; or under threat of vacancy with no obvious new user (applicable only to buildings capable of beneficial use) use).

Repair scheme in progress and (where applicable) end use or user identified; or functionally redundant buildings with new use agreed but not yet implemented.

NOTE Last year's priority category is shown in brackets (otherwise, New Entry is noted).

- CA Conservation Area LB Listed Building LPA Local Planning Authon NP National Park RPG Registered Park and 0 SM Scheduled Monumen UA Unitary Authority WHS World Heritage Site Conservation Area Listed Building Local Planning Authority National Park Registered Park and Garden Scheduled Monument



CY CY	SITE NAME:	Church of St Giles, Village Street, Lockton, Ryedale	Medieval church at the centre of a moorland village. Generally well maintained, but significant repair needed to
	Listed Place of Worship grade unsuccessful	the tower. The drainage needs to be overhauled. An unsuccessful application to the National Lottery Heritage Fund Grants for Places of Worship Scheme was made in	
	CONDITION:	Poor	2017.
# FIAL	PRIORITY CATEGORY:	C (C)	
	OWNER TYPE:	Religious organisation	
	LIST ENTRY NUMBER:	1260741	Contact: Giles Proctor 01904 601981

© Historic England

SITE NAME:	Round barrow 250m NNE of Easthorpe Cottages, Amotherby		
DESIGNATION:	Scheduled Monument	LIST ENTRY NUMBER:	1014566
CONDITION:	Extensive significant problems	TREND:	Declining
PRINCIPAL VULNERABILITY:	Arable ploughing	NEW ENTRY?:	No
OWNER TYPE:	Private	CONTACT:	Jenny Lee 01904 601933
SITE NAME:	Round barrow 310m NNE of Easthorpe Lodge, Am	otherby	
DESIGNATION:	Scheduled Monument	LIST ENTRY NUMBER:	1014565
CONDITION:	Extensive significant problems	TREND:	Declining
PRINCIPAL VULNERABILITY:	Arable ploughing	NEW ENTRY?:	No
OWNER TYPE:	Private	CONTACT:	Jenny Lee 01904 601933
SITE NAME:	Cross dyke 600m north west of Easthorpe Farm, A	ppleton-le-Street v	vith Easthorpe
DESIGNATION:	Scheduled Monument	LIST ENTRY NUMBER:	1016261
CONDITION:	Generally satisfactory but with significant localised problems	TREND:	Declining
PRINCIPAL VULNERABILITY:	Scrub/tree growth	NEW ENTRY?:	No
OWNER TYPE:	Private	CONTACT:	Jenny Lee 01904 601933
SITE NAME:	Iron Age settlement, Barton-le-Street		
DESIGNATION:	Scheduled Monument	LIST ENTRY NUMBER:	1003666
CONDITION:	Extensive significant problems	TREND:	Declining
PRINCIPAL VULNERABILITY:	Arable ploughing	NEW ENTRY?:	No
OWNER TYPE:	Private	CONTACT:	Nicola Brown 01904 601985
SITE NAME:	Round barrow in the west of Scarrish Wood, Barto	on-le-Street	
DESIGNATION:	Scheduled Monument	LIST ENTRY NUMBER:	1014677
CONDITION:	Generally satisfactory but with significant localised problems	TREND:	Improving
PRINCIPAL VULNERABILITY:	Scrub/tree growth	NEW ENTRY?:	No
OWNER TYPE:	Private	CONTACT:	Jenny Lee 01904 601933

PRIORITY CATEGORIES

Immediate risk of further rapid deterioration or loss of fabric; no А

D

Е

Immediate risk of further rapid deterioration or loss of fabric; solution agreed but not yet В implemented.

C Slow decay; no solution agreed.

Slow decay; solution agreed but F not yet implemented.

Under repair or in fair to good repair, but no user identified; or under threat of vacancy with no obvious new user (applicable only to buildings capable of beneficial use).

Repair scheme in progress and (where applicable) end use or user identified; or functionally redundant buildings with new use agreed but not yet implemented.

NOTE Last year's priority category is shown in brackets (otherwise, New Entry is noted).

ABBREVIATIONS

CA LB

LPA

- Conservation Area Listed Building Local Planning Authority National Park NP RPG SM
 - Registered Park and Garden Scheduled Monument

UA Unitary Authority WHS World Heritage Site

SITE NAME:	Pockley Gates round barrow 600m west of Beadla	m Grange, Beadlam	
DESIGNATION:	Scheduled Monument	LIST ENTRY NUMBER:	1019341
CONDITION:	Extensive significant problems	TREND:	Declining
PRINCIPAL VULNERABILITY:	Arable ploughing	NEW ENTRY?:	No
OWNER TYPE:	Private	CONTACT:	Jenny Lee 01904 601933
SITE NAME:	Hedon Howe tumulus, Burythorpe		
DESIGNATION:	Scheduled Monument	LIST ENTRY NUMBER:	1005487
CONDITION:	Generally unsatisfactory with major localised problems	TREND:	Declining
PRINCIPAL VULNERABILITY:	Arable ploughing	NEW ENTRY?:	No
OWNER TYPE:	Private	CONTACT:	Jenny Lee 01904 601933
SITE NAME:	Bossall Hall: a quadrangular castle, Buttercrambe w	vith Bossall	
DESIGNATION:	Scheduled Monument, LB grade II	LIST ENTRY NUMBER:	1008016
CONDITION:	Generally satisfactory but with minor localised problems	TREND:	Declining
PRINCIPAL VULNERABILITY:	Drainage/dewatering	NEW ENTRY?:	No
OWNER TYPE:	Private	CONTACT:	Nicola Brown 01904 601985
SITE NAME:	Cawthorne medieval settlement remains 150m no	rth east of West Ca	awthorne, Cropton
DESIGNATION:	Scheduled Monument	LIST ENTRY NUMBER:	1018951
CONDITION:	Generally satisfactory but with minor localised problems	TREND:	Stable
PRINCIPAL VULNERABILITY:	Stock erosion - localised/limited	NEW ENTRY?:	No
OWNER TYPE:	Private	CONTACT:	Nicola Brown 01904 601985
SITE NAME:	Round barrow 350m north west of Hen Flatts, Cro	opton	
DESIGNATION:	Scheduled Monument	LIST ENTRY NUMBER:	1018408
CONDITION:	Extensive significant problems	TREND:	Declining
PRINCIPAL VULNERABILITY:	Arable ploughing	NEW ENTRY?:	No
OWNER TYPE:	Private	CONTACT:	Jenny Lee 01904 601933
SITE NAME:	Round barrow 550m north of High Nova Farm, Cu	ropton	
DESIGNATION:	Scheduled Monument	LIST ENTRY NUMBER:	1015440
CONDITION:	Extensive significant problems	TREND:	Stable
PRINCIPAL VULNERABILITY:	Arable ploughing	NEW ENTRY?:	No
OWNER TYPE:	Private	CONTACT:	Jenny Lee 01904 601933
SITE NAME:	Long barrow 630m north west of Scamridge Farm	, Ebberston and Yeo	dingham / Allerston
DESIGNATION:	Scheduled Monument	LIST ENTRY NUMBER:	1020832
CONDITION:	Generally satisfactory but with significant localised problems	TREND:	Declining
PRINCIPAL VULNERABILITY:	Arable clipping	NEW ENTRY?:	No
	B :	CONTACT	
OWNER TYPE:	Private	CONTACT:	Nicola Brown 01904 601985

PRIORITY CATEGORIES

Immediate risk of further rapid deterioration or loss of fabric; no А

- Immediate risk of further rapid deterioration or loss of fabric; solution agreed but not yet В
- implemented. C Slow decay; no solution agreed.

 D Slow decay; solution agreed but F not yet implemented.
 E Under repair or in fair to good repair, but no user identified; or under threat of vacancy with no obvious new user (applicable only to buildings capable of beneficial use) use).

Repair scheme in progress and (where applicable) end use or user identified; or functionally redundant buildings with new use agreed but not yet implemented.

NOTE Last year's priority category is shown in brackets (otherwise, New Entry is noted).

- CA Conservation Area LB Listed Building LPA Local Planning Authon NP National Park RPG Registered Park and 0 SM Scheduled Monumen UA Unitary Authority WHS World Heritage Site
 - Conservation Area Listed Building Local Planning Authority National Park Registered Park and Garden Scheduled Monument

SITE NAME:	Boythorpe settlement site, Foxholes		
DESIGNATION:	Scheduled Monument	LIST ENTRY NUMBER:	1004059
CONDITION:	Extensive significant problems	TREND:	Declining
PRINCIPAL VULNERABILITY:	Arable ploughing	NEW ENTRY ?:	No
OWNER TYPE:	Private	CONTACT:	Nicola Brown 01904 601985
SITE NAME:	Settlement site at Butterwick, Foxholes		
DESIGNATION:	Scheduled Monument	LIST ENTRY NUMBER:	1004047
CONDITION:	Extensive significant problems	TREND:	Declining
PRINCIPAL VULNERABILITY:	Arable ploughing	NEW ENTRY?:	No
OWNER TYPE:	Private	CONTACT:	Nicola Brown 01904 601985
SITE NAME:	Round barrow 350m NNE of High Baxtonhowe, Fi	ryton	
DESIGNATION:	Scheduled Monument	LIST ENTRY NUMBER:	1013681
CONDITION:	Extensive significant problems	TREND:	Declining
PRINCIPAL VULNERABILITY:	Arable ploughing	NEW ENTRY?:	No
OWNER TYPE:	Private	CONTACT:	Jenny Lee 01904 601933
SITE NAME:	Round barrow 350m north east of Hollin Hill, Fryt	on	
DESIGNATION:	Scheduled Monument	LIST ENTRY NUMBER:	1013690
CONDITION:	Generally satisfactory but with significant localised problems	TREND:	Improving
PRINCIPAL VULNERABILITY:	Forestry	NEW ENTRY?:	No
OWNER TYPE:	Private	CONTACT:	Jenny Lee 01904 601933
SITE NAME:	Round barrow 400m north east of Hollin Hill, Fryt	on	
DESIGNATION:	Scheduled Monument	LIST ENTRY NUMBER:	1013691
CONDITION:	Generally unsatisfactory with major localised problems	TREND:	Improving
PRINCIPAL VULNERABILITY:	Forestry	NEW ENTRY?:	No
OWNER TYPE:	Private	CONTACT:	Jenny Lee 01904 601933
SITE NAME:	Round barrow 800m north east of High Baxtonhov	we, Fryton	
DESIGNATION:	Scheduled Monument	LIST ENTRY NUMBER:	1013688
CONDITION:	Generally unsatisfactory with major localised problems	TREND:	Improving
PRINCIPAL VULNERABILITY:	Forestry	NEW ENTRY?:	No
OWNER TYPE:	Private	CONTACT:	Jenny Lee 01904 601933
SITE NAME:	Round barrow 250m ENE of High Baxtonhowe, Fr	yton / Hovingham	
DESIGNATION:	Scheduled Monument	LIST ENTRY NUMBER:	1013682
	Generally satisfactory but with significant localised	TREND:	Improving
CONDITION:	problems		
	Animal burrowing - Rabbit - localised/limited	NEW ENTRY?:	No
CONDITION: PRINCIPAL VULNERABILITY: OWNER TYPE:	•	NEW ENTRY?: CONTACT:	No Jenny Lee 01904 601933

PRIORITY CATEGORIES

Immediate risk of further rapid deterioration or loss of fabric; no А

- Immediate risk of further rapid deterioration or loss of fabric; solution agreed but not yet В
- implemented. C Slow decay; no solution agreed.

 D Slow decay; solution agreed but F not yet implemented.
 E Under repair or in fair to good repair, but no user identified; or under threat of vacancy with no obvious new user (applicable only to buildings capable of beneficial use) use).

Repair scheme in progress and (where applicable) end use or user identified; or functionally redundant buildings with new use agreed but not yet implemented.

NOTE Last year's priority category is shown in brackets (otherwise, New Entry is noted).

- CA Conservation Area LB Listed Building LPA Local Planning Authon NP National Park RPG Registered Park and 0 SM Scheduled Monumen UA Unitary Authority WHS World Heritage Site Conservation Area Listed Building Local Planning Authority National Park Registered Park and Garden Scheduled Monument
- 82

SITE NAME:	Round barrow 450m south west of Coney Hill F	arm, Gilling East	
DESIGNATION:	Scheduled Monument	LIST ENTRY NUMBER:	1014082
CONDITION:	Extensive significant problems	TREND:	Declining
PRINCIPAL VULNERABILITY:	Arable ploughing	NEW ENTRY?:	No
OWNER TYPE:	Private	CONTACT:	Jenny Lee 01904 601933
ITE NAME:	Round barrow 500m SSW of Coney Hill Farm, G	Gilling East	
DESIGNATION:	Scheduled Monument	LIST ENTRY NUMBER:	1014083
CONDITION:	Extensive significant problems	TREND:	Unknown
PRINCIPAL VULNERABILITY:	Arable clipping	NEW ENTRY?:	No
OWNER TYPE:	Private	CONTACT:	Jenny Lee 01904 601933
SITE NAME:	Round barrow 530m NNW of Maidensworth Fa	rm, Grimstone	
DESIGNATION:	Scheduled Monument	LIST ENTRY NUMBER:	1013599
CONDITION:	Generally unsatisfactory with major localised problems	TREND:	Declining
PRINCIPAL VULNERABILITY:	Bracken	NEW ENTRY?:	No
OWNER TYPE:	Private	CONTACT:	Jenny Lee 01904 601933
ITE NAME:	Round barrow 400m SSW of Low Gaterley Cot	ages, Henderskelfe	
DESIGNATION:	Scheduled Monument, RPG grade I	LIST ENTRY NUMBER:	1013694
CONDITION:	Generally unsatisfactory with major localised problems	TREND:	Improving
PRINCIPAL VULNERABILITY:	Forestry	NEW ENTRY ?:	No
OWNER TYPE:	Private	CONTACT:	Jenny Lee 01904 601933
SITE NAME:	East Heslerton Brow barrow group: a bowl barr	ow 1,300m east of Ma	anor Wold Farm, Heslerton
DESIGNATION:	Scheduled Monument	LIST ENTRY NUMBER:	1011579
CONDITION:	Extensive significant problems	TREND:	Declining
PRINCIPAL VULNERABILITY:	Arable ploughing	NEW ENTRY?:	No
OWNER TYPE:	Private	CONTACT:	Jenny Lee 01904 601933
SITE NAME:	New Bield round barrow and ringwork, Heslert	on	
DESIGNATION:	Scheduled Monument	LIST ENTRY NUMBER:	1004105
CONDITION:	Extensive significant problems	TREND:	Declining
PRINCIPAL VULNERABILITY:	Arable ploughing	NEW ENTRY?:	No
OWNER TYPE:	Private	CONTACT:	Nicola Brown 01904 601985
SITE NAME:	Round barrow 170m north of Wool Knoll, Hovi	ngham	
DESIGNATION:	Scheduled Monument	LIST ENTRY NUMBER:	1013548
CONDITION:	Generally unsatisfactory with major localised problems	TREND:	Declining
PRINCIPAL VULNERABILITY:	Scrub/tree growth	NEW ENTRY?:	No
OWNER TYPE:	Private	CONTACT:	Jenny Lee 01904 601933
SITE NAME:	Round barrow 350m south west of Moor House	Farm, Hovingham	
DESIGNATION:	Scheduled Monument	LIST ENTRY NUMBER:	1013545
CONDITION:	Extensive significant problems	TREND:	Declining
PRINCIPAL VULNERABILITY:	Arable ploughing	NEW ENTRY?:	No
OWNER TYPE:	Private	CONTACT:	Jenny Lee 01904 601933
RIORITY CATEGORIES			ABBREVIATIONS

A Immediate risk of further rapid deterioration or loss of fabric; no solution agreed.
B Immediate risk of further rapid deterioration or loss of fabric; no solution agreed but not yet implemented.
C Slow decay; no solution agreed.
D Slow decay; solution agreed but F not yet implemented.
C Slow decay; no solution agreed.
D Slow decay; solution agreed but F not yet implemented.
D Slow decay; solution agreed but ot yet implemented.
D Slow decay; solution agreed but F not yet implemented.
D Slow decay; solution agreed but ot yet implemented.
D Slow decay; solution agreed but ot yet implemented.
D Slow decay; solution agreed but ot yet implemented.
D Slow decay; solution agreed but ot yet implemented.
D Slow decay; solution agreed but ot yet implemented.
D Slow decay; solution agreed but ot yet implemented.
D Slow decay; solution agreed but ot yet implemented.
D Slow decay; solution agreed but ot yet implemented.

Repair scheme in progress and (where applicable) end use or user identified; or functionally redundant buildings with new use agreed but not yet implemented.

NOTE Last year's priority category is shown in brackets (otherwise, New Entry is noted).

- CA Conservation Area LB Listed Building LPA Local Planning Authon NP National Park RPG Registered Park and 0 SM Scheduled Monumen UA Unitary Authority WHS World Heritage Site Conservation Area Listed Building Local Planning Authority National Park Registered Park and Garden Scheduled Monument

SITE NAME:	Round barrow 545m NNW of Wool Knoll, Hoving	SudIII	
DESIGNATION:	Scheduled Monument	LIST ENTRY NUMBER:	1013549
CONDITION:	Generally satisfactory but with significant localised problems	TREND:	Improving
PRINCIPAL VULNERABILITY:	Forestry	NEW ENTRY?:	No
OWNER TYPE:	Private	CONTACT:	Jenny Lee 01904 601933
SITE NAME:	Moated site known as Vivers Hill Castle, 300m nor	th east of the paris	h church, Kirkbymoorside
DESIGNATION:	Scheduled Monument	LIST ENTRY NUMBER:	1015811
CONDITION:	Generally satisfactory but with significant localised problems	TREND:	Declining
PRINCIPAL VULNERABILITY:	Scrub/tree growth	NEW ENTRY?:	No
OWNER TYPE:	Private	CONTACT:	Jenny Lee 01904 601933
ITE NAME:	Starfits round barrow, 450m north east of Starfits I	House, Kirkbymooi	rside
DESIGNATION:	Scheduled Monument	LIST ENTRY NUMBER:	1015810
CONDITION:	Extensive significant problems	TREND:	Declining
PRINCIPAL VULNERABILITY:	Arable ploughing	NEW ENTRY?:	No
OWNER TYPE:	Private	CONTACT:	Nicola Brown 01904 601985
SITE NAME:	Three bowl barrows 200m west of Belle Vue Farm	, Luttons	
DESIGNATION:	Scheduled Monument	LIST ENTRY NUMBER:	1011514
CONDITION:	Extensive significant problems	TREND:	Declining
PRINCIPAL VULNERABILITY:	Arable ploughing	NEW ENTRY?:	No
OWNER TYPE:	Private	CONTACT:	Jenny Lee 01904 601933
SITE NAME:	Middleton Heights round barrow, Middleton		
DESIGNATION:	Scheduled Monument	LIST ENTRY NUMBER:	1003258
CONDITION:	Extensive significant problems	TREND:	Declining
PRINCIPAL VULNERABILITY:	Arable ploughing	NEW ENTRY?:	No
OWNER TYPE:	Private	CONTACT:	Nicola Brown 01904 601985
SITE NAME:	Black Howe round barrow, Newton		
DESIGNATION:	Scheduled Monument	LIST ENTRY NUMBER:	1019777
CONDITION:	Generally satisfactory but with significant localised problems	TREND:	Improving
	Bracken	NEW ENTRY?:	No
PRINCIPAL VULNERABILITY:			Langue La a 01004 (01022
	Private	CONTACT:	Jenny Lee 01904 601933
OWNER TYPE:	Private Round barrow 400m north east of Haugh Rigg, Picl		Jenny Lee 01904 601933
			1019778
OWNER TYPE: SITE NAME: DESIGNATION:	Round barrow 400m north east of Haugh Rigg, Picl	kering	
OWNER TYPE: SITE NAME: DESIGNATION: CONDITION:	Round barrow 400m north east of Haugh Rigg, Pick Scheduled Monument	kering LIST ENTRY NUMBER:	1019778
DWNER TYPE: SITE NAME: DESIGNATION: CONDITION: PRINCIPAL VULNERABILITY:	Round barrow 400m north east of Haugh Rigg, Pick Scheduled Monument Extensive significant problems	kering LIST ENTRY NUMBER: TREND:	1019778 Declining
OWNER TYPE: SITE NAME: DESIGNATION: CONDITION: PRINCIPAL VULNERABILITY: OWNER TYPE:	Round barrow 400m north east of Haugh Rigg, Pick Scheduled Monument Extensive significant problems Arable ploughing	Itst Entry NUMBER: TREND: NEW ENTRY?: CONTACT:	1019778 Declining No
OWNER TYPE: SITE NAME: DESIGNATION: CONDITION: PRINCIPAL VULNERABILITY: OWNER TYPE: SITE NAME:	Round barrow 400m north east of Haugh Rigg, Pick Scheduled Monument Extensive significant problems Arable ploughing Private	Itst Entry NUMBER: TREND: NEW ENTRY?: CONTACT:	1019778 Declining No
PRINCIPAL VULNERABILITY: OWNER TYPE: SITE NAME: DESIGNATION: CONDITION: PRINCIPAL VULNERABILITY: OWNER TYPE: SITE NAME: DESIGNATION: CONDITION:	Round barrow 400m north east of Haugh Rigg, Pick Scheduled Monument Extensive significant problems Arable ploughing Private Round barrow 570m south of Saintoft Grange, Pick	kering LIST ENTRY NUMBER: TREND: NEW ENTRY?: CONTACT:	1019778 Declining No Jenny Lee 01904 601933
OWNER TYPE: SITE NAME: DESIGNATION: CONDITION: PRINCIPAL VULNERABILITY: OWNER TYPE: SITE NAME: DESIGNATION:	Round barrow 400m north east of Haugh Rigg, Pick Scheduled Monument Extensive significant problems Arable ploughing Private Round barrow 570m south of Saintoft Grange, Pick Scheduled Monument	kering LIST ENTRY NUMBER: TREND: CONTACT: CONTACT: LIST ENTRY NUMBER: LIST ENTRY NUMBER:	1019778 Declining No Jenny Lee 01904 601933 1020115

A Immediate risk of further rapid deterioration or loss of fabric; no solution agreed.
B Immediate risk of further rapid deterioration or loss of fabric; no solution agreed but not yet implemented.
C Slow decay; no solution agreed.
D Slow decay; solution agreed but F not yet implemented.
C Slow decay; no solution agreed.
D Slow decay; solution agreed but F not yet implemented.
D Slow decay; solution agreed but ot yet implemented.
D Slow decay; solution agreed but F not yet implemented.
D Slow decay; solution agreed but ot yet implemented.
D Slow decay; solution agreed but ot yet implemented.
D Slow decay; solution agreed but ot yet implemented.
D Slow decay; solution agreed but ot yet implemented.
D Slow decay; solution agreed but ot yet implemented.
D Slow decay; solution agreed but ot yet implemented.
D Slow decay; solution agreed but ot yet implemented.
D Slow decay; solution agreed but ot yet implemented.

Repair scheme in progress and (where applicable) end use or user identified; or functionally redundant buildings with new use agreed but not yet implemented.

NOTE Last year's priority category is shown in brackets (otherwise, New Entry is noted).

- CA Conservation Area LB Listed Building LPA Local Planning Authon NP National Park RPG Registered Park and 0 SM Scheduled Monumen UA Unitary Authority WHS World Heritage Site Conservation Area Listed Building Local Planning Authority National Park Registered Park and Garden Scheduled Monument

SITE NAME:	Round barrow 600m SSW of Saintoft Grange, Pick	ering	
DESIGNATION:	Scheduled Monument	LIST ENTRY NUMBER:	1020114
CONDITION:	Extensive significant problems	TREND:	Stable
PRINCIPAL VULNERABILITY:	Arable ploughing	NEW ENTRY?:	No
OWNER TYPE:	Private	CONTACT:	Jenny Lee 01904 601933
SITE NAME:	Iron Age barrow cemetery, East Field, Rillington		
DESIGNATION:	Scheduled Monument	LIST ENTRY NUMBER:	1004072
CONDITION:	Generally unsatisfactory with major localised problems	TREND:	Declining
PRINCIPAL VULNERABILITY:	Metal detecting - unlicensed	NEW ENTRY?:	No
OWNER TYPE:	Private	CONTACT:	Nicola Brown 01904 601985
SITE NAME:	Moated site and ridge and furrow cultivation 230m	south east of Man	or Farm, Scackleton
DESIGNATION:	Scheduled Monument	LIST ENTRY NUMBER:	1015491
CONDITION:	Generally satisfactory but with significant localised problems	TREND:	Declining
PRINCIPAL VULNERABILITY:	Animal burrowing - extensive	NEW ENTRY?:	No
OWNER TYPE:	Private	CONTACT:	Nicola Brown 01904 601985
SITE NAME:	Round barrow on Knapton Brow, Scampston		
DESIGNATION:	Scheduled Monument	LIST ENTRY NUMBER:	1004109
CONDITION:	Extensive significant problems	TREND:	Declining
PRINCIPAL VULNERABILITY:	Arable ploughing	NEW ENTRY?:	No
OWNER TYPE:	Private	CONTACT:	Nicola Brown 01904 601985
SITE NAME:	Part of Leppington medieval village, a moated site a Scrayingham	and site of the form	er parish church of St Helen,
DESIGNATION:	Scheduled Monument	LIST ENTRY NUMBER:	1011515
CONDITION:	Generally satisfactory but with significant localised problems	TREND:	Unknown
PRINCIPAL VULNERABILITY:	Vehicle damage/erosion - moderate	NEW ENTRY?:	No
OWNER TYPE:	Private	CONTACT:	Nicola Brown 01904 601985
SITE NAME:	Round barrow north east of Lawson's Wold Barn,	Sherburn	
DESIGNATION:	Scheduled Monument	LIST ENTRY NUMBER:	1003140
CONDITION:	Extensive significant problems	TREND:	Declining
PRINCIPAL VULNERABILITY:	Arable ploughing	NEW ENTRY?:	No
OWNER TYPE:	Private	CONTACT:	Nicola Brown 01904 601985
SITE NAME:	Iron Age barrow cemetery, Slingsby		
DESIGNATION:	Scheduled Monument	LIST ENTRY NUMBER:	1004067
CONDITION:	Extensive significant problems	TREND:	Unknown
PRINCIPAL VULNERABILITY:	Arable ploughing	NEW ENTRY?:	No
OWNER TYPE:	Private	CONTACT:	Jenny Lee 01904 601933

PRIORITY CATEGORIES

Immediate risk of further rapid deterioration or loss of fabric; no А

- Immediate risk of further rapid deterioration or loss of fabric; solution agreed but not yet В
- implemented. C Slow decay; no solution agreed.

 D Slow decay; solution agreed but F not yet implemented.
 E Under repair or in fair to good repair, but no user identified; or under threat of vacancy with no obvious new user (applicable only to buildings capable of beneficial use) use).

Repair scheme in progress and (where applicable) end use or user identified; or functionally redundant buildings with new use agreed but not yet implemented.

NOTE Last year's priority category is shown in brackets (otherwise, New Entry is noted).

- CA Conservation Area LB Listed Building LPA Local Planning Authon NP National Park RPG Registered Park and 0 SM Scheduled Monumen UA Unitary Authority WHS World Heritage Site Conservation Area Listed Building Local Planning Authority National Park Registered Park and Garden Scheduled Monument

SITE NAME:	Barrow west of Bradeham Farm, Thixendale		
DESIGNATION:	Scheduled Monument	LIST ENTRY NUMBER:	1004170
CONDITION:	Extensive significant problems	TREND:	Improving
RINCIPAL VULNERABILITY:	Arable ploughing	NEW ENTRY ?:	No
DWNER TYPE:	Private	CONTACT:	Nicola Brown 01904 601985
ITE NAME:	Hanging Grimston barrow group: a bowl barrow	v 300m east of Stone	Sleights Farm, Thixendale
DESIGNATION:	Scheduled Monument	LIST ENTRY NUMBER:	1007906
CONDITION:	Extensive significant problems	TREND:	Declining
RINCIPAL VULNERABILITY:	Arable ploughing	NEW ENTRY?:	No
DWNER TYPE:	Private	CONTACT:	Jenny Lee 01904 601933
ITE NAME:	Hanging Grimston barrow group: a bowl barrow	v 650m south west of	Thixendale Grange, Thixendale
DESIGNATION:	Scheduled Monument	LIST ENTRY NUMBER:	1008481
CONDITION:	Extensive significant problems	TREND:	Declining
RINCIPAL VULNERABILITY:	Arable ploughing	NEW ENTRY ?:	No
DWNER TYPE:	Private	CONTACT:	Jenny Lee 01904 601933
ITE NAME:	Hanging Grimston barrow group: a long barrow linear boundary, Thixendale	400m east of Wold F	arm, incorporating part of a prehistor
DESIGNATION:	Scheduled Monument	LIST ENTRY NUMBER:	1007922
CONDITION:	Extensive significant problems	TREND:	Declining
RINCIPAL VULNERABILITY:	Arable ploughing	NEW ENTRY?:	No
DWNER TYPE:	Private	CONTACT:	Jenny Lee 01904 601933
ITE NAME:	Hanging Grimston barrow group: four bowl bar Grange, Thixendale	rows and part of a cro	oss dyke 600m SSW of Thixendale
DESIGNATION:	Scheduled Monument	LIST ENTRY NUMBER:	1008484
CONDITION:	Extensive significant problems	TREND:	Declining
RINCIPAL VULNERABILITY:	Arable ploughing	NEW ENTRY?:	No
DWNER TYPE:	Private	CONTACT:	Jenny Lee 01904 601933
ITE NAME:	Hanging Grimston barrow group: four bowl bar	rows on Uncleby Stoc	op, Thixendale
DESIGNATION:	Scheduled Monument	LIST ENTRY NUMBER:	1008474
CONDITION:	Generally unsatisfactory with major localised problems	TREND:	Declining
RINCIPAL VULNERABILITY:	Arable ploughing	NEW ENTRY?:	No
OWNER TYPE:	Private	CONTACT:	lenny Lee 01904 601933
DESIGNATION:	Hanging Grimston barrow group: three bowl ba Scheduled Monument	LIST ENTRY NUMBER:	-
			1008483
	Extensive significant problems	TREND:	Declining
RINCIPAL VULNERABILITY:	Arable ploughing Private	NEW ENTRY?: CONTACT:	No Jenny Lee 01904 601933
	Round barrow north of manor house, Thixenda		
DESIGNATION:	Scheduled Monument	LIST ENTRY NUMBER:	1004128
	Extensive significant problems	TREND:	Declining
RINCIPAL VULNERABILITY:	Arable ploughing	NEW ENTRY?:	No
DWNER TYPE:	Private	CONTACT:	Jenny Lee 01904 601933
RIORITY CATEGORIES			ABBREVIATIONS
 Immediate risk of further rapid deterioration or loss of fabric; no solution agreed. Immediate risk of further rapid deterioration or loss of fabric; solution agreed but not yet implemented. 	 D Slow decay; solution agreed but not yet implemented. F Repair scheme in progr (where applicable) end user identified; or under threat of vacancy with no obvious new user (applicable only to buildings capable of beneficial 	use or Last year's prior ionally shown in brack h new use New Entry is r	CA Conservation Area ority category is LB Listed Building kets (otherwise, LPA Local Planning Authority

A Immediate risk of further rapid deterioration or loss of fabric; no solution agreed.
 B Immediate risk of further rapid deterioration or loss of fabric; solution agreed but not yet implemented.
 C Slow decay; no solution agreed.

use).

- CA Conservation Area LB Listed Building LPA Local Planning Autho NP National Park RPG Registered Park and (SM Scheduled Monumen UA Unitary Authority WHS World Heritage Site

SITE NAME:	Round barrow south east of Gill's Farm, Thixendal	e	
DESIGNATION:	Scheduled Monument	LIST ENTRY NUMBER:	1004537
CONDITION:	Extensive significant problems	TREND:	Declining
PRINCIPAL VULNERABILITY:	Arable ploughing	NEW ENTRY?:	No
OWNER TYPE:	Private	CONTACT:	Jenny Lee 01904 601933
SITE NAME:	Round barrows south of Gill's Farm, Thixendale		
DESIGNATION:	Scheduled Monument	LIST ENTRY NUMBER:	1004149
CONDITION:	Extensive significant problems	TREND:	Declining
PRINCIPAL VULNERABILITY:	Arable ploughing	NEW ENTRY?:	No
OWNER TYPE:	Private	CONTACT:	Jenny Lee 01904 601933
SITE NAME:	Round barrows south west of Riggs Farm, Thixend	lale	
DESIGNATION:	Scheduled Monument	LIST ENTRY NUMBER:	1004554
CONDITION:	Extensive significant problems	TREND:	Declining
PRINCIPAL VULNERABILITY:	Arable ploughing	NEW ENTRY?:	No
OWNER TYPE:	Private	CONTACT:	Jenny Lee 01904 601933
SITE NAME:	Round barrow east of Weaverthorpe Ling, Weave	rthorpe	
DESIGNATION:	Scheduled Monument	LIST ENTRY NUMBER:	1004098
CONDITION:	Extensive significant problems	TREND:	Declining
PRINCIPAL VULNERABILITY:	Arable ploughing	NEW ENTRY?:	No
OWNER TYPE:	Private	CONTACT:	Nicola Brown 01904 601985
SITE NAME:	Section of linear earthwork in Pasture Plantation, V	Weaverthorpe	
DESIGNATION:	Scheduled Monument	LIST ENTRY NUMBER:	1007864
CONDITION:	Generally unsatisfactory with major localised problems	TREND:	Declining
PRINCIPAL VULNERABILITY:	Dumping	NEW ENTRY?:	No
OWNER TYPE:	Private	CONTACT:	Jenny Lee 01904 601933
SITE NAME:	Round barrows on Wharram Percy Wold, Wharra	ım	
DESIGNATION:	Scheduled Monument	LIST ENTRY NUMBER:	1004127
CONDITION:	Generally satisfactory but with significant localised problems	TREND:	Declining
PRINCIPAL VULNERABILITY:	Arable ploughing	NEW ENTRY?:	No
OWNER TYPE:	Private	CONTACT:	Jenny Lee 01904 601933
SITE NAME:	Bowl barrow 800m west of High Fordon Farm, W	illerby	
DESIGNATION:	Scheduled Monument	LIST ENTRY NUMBER:	1007744
CONDITION:	Extensive significant problems	TREND:	Declining
PRINCIPAL VULNERABILITY:	Arable ploughing	NEW ENTRY?:	No
OWNER TYPE:	Private	CONTACT:	Nicola Brown 01904 601985
SITE NAME:	Bowl barrow 1100m west of High Fordon Farm, V	Villerby	
DESIGNATION:	Scheduled Monument	LIST ENTRY NUMBER:	1007745
CONDITION:	Extensive significant problems	TREND:	Declining
		NEW ENTRY?:	No
PRINCIPAL VULNERABILITY:	Arable ploughing		

PRIORITY CATEGORIES

Immediate risk of further rapid deterioration or loss of fabric; no А

Immediate risk of further rapid deterioration or loss of fabric; solution agreed but not yet В implemented.

C Slow decay; no solution agreed.

 D Slow decay; solution agreed but F not yet implemented.
 E Under repair or in fair to good repair, but no user identified; or under threat of vacancy with no obvious new user (applicable only to buildings capable of beneficial use) use).

Repair scheme in progress and (where applicable) end use or user identified; or functionally redundant buildings with new use agreed but not yet implemented.

NOTE Last year's priority category is shown in brackets (otherwise, New Entry is noted).

- CA Conservation Area LB Listed Building LPA Local Planning Authon NP National Park RPG Registered Park and 0 SM Scheduled Monumen UA Unitary Authority WHS World Heritage Site Conservation Area Listed Building Local Planning Authority National Park Registered Park and Garden Scheduled Monument

SITE NAME:	Prior Moor round barrow, Willerby		
DESIGNATION:	Scheduled Monument	LIST ENTRY NUMBER:	1004106
CONDITION:	Extensive significant problems	TREND:	Declining
PRINCIPAL VULNERABILITY:	Arable ploughing	NEW ENTRY ?:	No
OWNER TYPE:	Private	CONTACT:	Nicola Brown 01904 601985
SITE NAME:	Round barrow south east of Willerby Wold Hou	se, Willerby	
DESIGNATION:	Scheduled Monument	LIST ENTRY NUMBER:	1004112
CONDITION:	Extensive significant problems	TREND:	Declining
PRINCIPAL VULNERABILITY:	Arable ploughing	NEW ENTRY ?:	No
OWNER TYPE:	Private	CONTACT:	Nicola Brown 01904 601985
SITE NAME:	Round barrow west of Willerby Wold House, W	illerby	
DESIGNATION:	Scheduled Monument	LIST ENTRY NUMBER:	1004107
CONDITION:	Extensive significant problems	TREND:	Declining
PRINCIPAL VULNERABILITY:	Arable ploughing	NEW ENTRY ?:	No
OWNER TYPE:	Private	CONTACT:	Nicola Brown 01904 601985
SITE NAME:	Wilton Hall moated site 250m south of Manor Fa	rm, Wilton	
DESIGNATION:	Scheduled Monument	LIST ENTRY NUMBER:	1021269
CONDITION:	Generally satisfactory but with minor localised problems	TREND:	Stable
PRINCIPAL VULNERABILITY:	Drainage/dewatering	NEW ENTRY ?:	No
OWNER TYPE:	Private	CONTACT:	Nicola Brown 01904 601985
SITE NAME:	Round barrow 330yds (300m) NNW of Ladyhills,	Wintringham	
DESIGNATION:	Scheduled Monument	LIST ENTRY NUMBER:	1003135
CONDITION:	Extensive significant problems	TREND:	Declining
PRINCIPAL VULNERABILITY:	Arable ploughing	NEW ENTRY ?:	No
OWNER TYPE:	Private	CONTACT:	Nicola Brown 01904 601985
The second	SITE NAME: Ebberston Hall, Ebberston and Yedingham	Gardens with wa Ebberston Hall a	ater features c1718 integral to the design nd views of the wider landscape from it



© Historic England

	SITE NAME:	Ebberston Hall, Ebberston and Yedingham	Gardens with water features c1718 integral to the design Ebberston Hall and views of the wider landscape from it
	DESIGNATION:	Registered Park and Garden grade II*, 5 LBs, 2 SMs	Stepped cascade water features (listed grade II*) are in need of consolidation and repair.
	CONDITION:	Generally satisfactory but with significant localised problems	
	VULNERABILITY:	Medium	
	TREND:	Declining	
	NEW ENTRY?:	No	
	OWNER TYPE:	Private	
	LIST ENTRY NUMBER:	1001062	Contact: Chris Mayes 0191 269 1226

PRIORITY CATEGORIES

- Immediate risk of further rapid deterioration or loss of fabric; no А
- B Immediate risk of further rapid deterioration or loss of fabric; solution agreed.
 C Slow decay; no solution agreed.

 D Slow decay; solution agreed but F not yet implemented.
 E Under repair or in fair to good repair, but no user lidentified; or under threat of vacancy with no obvious new user (applicable only to buildings capable of beneficial use) use).

Repair scheme in progress and (where applicable) end use or user identified; or functionally redundant buildings with new use agreed but not yet implemented.

NOTE Last year's priority category is shown in brackets (otherwise, New Entry is noted).

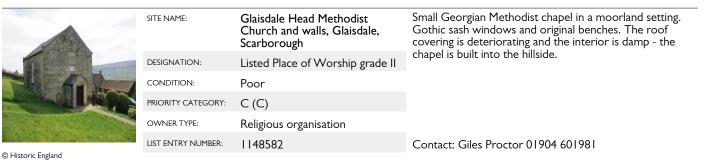
- CA Conservation Area LB Listed Building LPA Local Planning Authon NP National Park RPG Registered Park and 0 SM Scheduled Monumen UA Unitary Authority WHS World Heritage Site Conservation Area Listed Building Local Planning Authority National Park Registered Park and Garden Scheduled Monument

HERITAGE AT RISK 2020 / NORTH EAST AND YORKSHIRE / SCARBOROUGH

SCARBOROUGH

	SITE NAME:	Church of St Martin, Main Street, Seamer	Substantial C12 church with later medieval alterations. Nave roof re-covered and nave south wall repaired with a
A state	DESIGNATION:	Listed Place of Worship grade I, CA	National Lottery Heritage Fund and Historic England Repair Grant for Places of Worship in 2011. Repairs are needed to the chancel roof and the chancel stonework is
	CONDITION:	Fair	decaying.
	PRIORITY CATEGORY:	C (C)	
	OWNER TYPE:	Religious organisation	
	LIST ENTRY NUMBER:	1316472	Contact: Giles Proctor 01904 601981

© Historic England



SITE NAME: Round barrow 460m south of Oliver's Mount Farm DESIGNATION: Scheduled Monument LIST ENTRY NUMBER: 1021233 CONDITION: TREND: Extensive significant problems Declining PRINCIPAL VULNERABILITY: Arable ploughing NEW ENTRY ?: No OWNER TYPE: CONTACT: Jenny Lee 01904 601933 Private SITE NAME: Three barrows at Seamer Beacon and the ruins of Baron Albert's Tower DESIGNATION: LIST ENTRY NUMBER: 1008486 Scheduled Monument Generally satisfactory but with significant localised CONDITION: TREND: Declining problems PRINCIPAL VULNERABILITY: NEW ENTRY? Plant growth No OWNER TYPE: Local authority CONTACT: Jenny Lee 01904 601933 SITE NAME: Bowl barrow 920m north of Betton Farm, East Ayton DESIGNATION: Scheduled Monument LIST ENTRY NUMBER: 1008129 CONDITION: TREND: Extensive significant problems Declining PRINCIPAL VULNERABILITY NEW ENTRY? Arable ploughing No OWNER TYPE: CONTACT: Private Jenny Lee 01904 601933 SITE NAME Roman signal station, Carr Naze, Filey DESIGNATION: Scheduled Monument LIST ENTRY NUMBER 1004187 CONDITION: TREND: Extensive significant problems Declining PRINCIPAL VULNERABILITY NEW ENTRY?: Coastal erosion No OWNER TYPE: CONTACT: Nicola Brown 01904 601985 Local authority SITE NAME: Round barrow on Flixton Wold, Folkton DESIGNATION Scheduled Monument LIST ENTRY NUMBER: 1004113 CONDITION: Extensive significant problems TREND: Declining PRINCIPAL VULNERABILITY: NEW ENTRY? Arable ploughing No OWNER TYPE: CONTACT: Nicola Brown 01904 601985 Private

PRIORITY CATEGORIES

Immediate risk of further rapid deterioration or loss of fabric; no

solution agreed. Immediate risk of further rapid deterioration or loss of fabric; solution agreed but not yet implemented.

С Slow decay; no solution agreed.

Slow decay; solution agreed but not yet implemented. D Under repair or in fair to good repair, but no user identified; or under threat of vacancy with no obvious new user (applicable only to buildings capable of beneficial

Е

use)

Repair scheme in progress and (where applicable) end use or F user identified; or functionally redundant buildings with new use agreed but not yet implemented.

NOTE Last year's priority category is shown in brackets (otherwise. New Entry is noted).

ABBREVIATIONS

Conservation Area Listed Building CA

- LB I PA
- Local Planning Authority National Park NP
- RPG
- Registered Park and Garden Scheduled Monument SM ΪA
- Unitary Authority World Heritage Site WHS

HERITAGE AT RISK 2020 / NORTH EAST AND YORKSHIRE / SCARBOROUGH

SITE NAME:	Round barrow o	on Flotmanby Brow, Folkton		
DESIGNATION:	Scheduled Monu	· · · · · · · · · · · · · · · · · · ·	LIST ENTRY NUMBER:	1004096
CONDITION:	Unknown		TREND:	Unknown
PRINCIPAL VULNERABILITY:	Arable ploughing	2	NEW ENTRY?:	No
OWNER TYPE:	Private		CONTACT:	Nicola Brown 01904 601985
SITE NAME:	Round barrow s	outh of Long Plantation, Folkton		
DESIGNATION:	Scheduled Monu	iment	LIST ENTRY NUMBER:	1004539
CONDITION:	Extensive signific	ant problems	TREND:	Declining
PRINCIPAL VULNERABILITY:	Arable ploughing	5	NEW ENTRY?:	No
OWNER TYPE:	Private		CONTACT:	Nicola Brown 01904 601985
SITE NAME:	Round barrow s	outh of Grange Farm, Hunmanby		
DESIGNATION:	Scheduled Monu	iment	LIST ENTRY NUMBER:	1004093
CONDITION:	Extensive signific	ant problems	TREND:	Declining
PRINCIPAL VULNERABILITY:	Arable ploughing	5	NEW ENTRY?:	No
OWNER TYPE:	Private		CONTACT:	Nicola Brown 01904 601985
SITE NAME:	Section of linear	earthwork on Seamer Moor Hill, S	Seamer	
DESIGNATION:	Scheduled Monu	Iment	LIST ENTRY NUMBER:	1008135
CONDITION:	Generally satisfactory but with significant localised problems		TREND:	Stable
PRINCIPAL VULNERABILITY:	Bracken		NEW ENTRY?:	No
OWNER TYPE:	Government or	agency	CONTACT:	Jenny Lee 01904 601933
SITE NAME:	Star Carr Early	Mesolithic settlement site, 960m N	NW of Woodhous	e Farm, Seamer
DESIGNATION:	Scheduled Monu	Iment	LIST ENTRY NUMBER:	1401425
CONDITION:	Extensive signific	ant problems	TREND:	Declining
PRINCIPAL VULNERABILITY:	Drainage/dewat	ering	NEW ENTRY?:	No
OWNER TYPE:	Private		CONTACT:	Nicola Brown 01904 601985
	SITE NAME:	Valley Gardens and South Cliff Gardens	gardens with feat	omprising a series of seaside walks and tures from the mid-C19 to the 1930s
	DESIGNATION:	Registered Park and Garden grade II, 6 LBs, part in CA	Skipsey, Sir Josep Shuttleworth. De	utions from George Knowles, William h Paxton, HW Smith and Alfred aterioration of the wider park combined
	CONDITION:	Generally satisfactory but with significant localised problems	path systems and	is resulting in the loss of sections of the park integrity. Scarborough Borough wavarded National Lottery Heritage
	VULNERABILITY:	Medium	Funding to develo	op and implement proposals for major
and the second	TREND:	Improving		e park. Restoration and cliff stabilisation ntly being implemented.
© Historic England	NEW ENTRY?:	No		
	OWNER TYPE:	Mixed, multiple owners		

Contact: Chris Mayes 0191 269 1226

SITE NAME:	Cayton		
DESIGNATION:	Conservation Area, 2 LBs	NEW ENTRY ?:	No
CONDITION:	Poor	TREND:	Deteriorating
VULNERABILITY:	High	CONTACT:	Stephen Gandolfi (LPA) 01723 383685

PRIORITY CATEGORIES

- Immediate risk of further rapid deterioration or loss of fabric; no А
- Immediate risk of further rapid deterioration or loss of fabric; solution agreed but not yet В
- implemented. C Slow decay; no solution agreed.

LIST ENTRY NUMBER:

1001528

 D Slow decay; solution agreed but F not yet implemented.
 E Under repair or in fair to good repair, but no user identified; or under threat of vacancy with no obvious new user (applicable only to buildings capable of beneficial use) use).

Repair scheme in progress and (where applicable) end use or user identified; or functionally redundant buildings with new use agreed but not yet implemented.

NOTE Last year's priority category is shown in brackets (otherwise, New Entry is noted).

- CA Conservation Area LB Listed Building LPA Local Planning Authon NP National Park RPG Registered Park and 0 SM Scheduled Monumen UA Unitary Authority WHS World Heritage Site Conservation Area Listed Building Local Planning Authority National Park Registered Park and Garden Scheduled Monument

HERITAGE AT RISK 2020 / NORTH EAST AND YORKSHIRE / SCARBOROUGH / SELBY

SITE NAME:	Dean Road / Manor Road Cemetery				
DESIGNATION:	Conservation Area, part in RPG grade II	NEW ENTRY ?:	No		
CONDITION:	Very bad	TREND:	Improving		
VULNERABILITY:	Medium	CONTACT:	Stephen Gandolfi (LPA) 01723 383685		
SITE NAME:	Falsgrave				
DESIGNATION:	Conservation Area, 22 LBs	NEW ENTRY ?:	No		
CONDITION:	Fair	TREND:	Deteriorating		
VULNERABILITY:	Medium	CONTACT:	Stephen Gandolfi (LPA) 01723 383685		
SITE NAME:	Flixton				
DESIGNATION:	Conservation Area, 5 LBs	NEW ENTRY ?:	No		
CONDITION:	Poor	TREND:	Deteriorating		
VULNERABILITY:	High	CONTACT:	Stephen Gandolfi (LPA) 01723 383685		
SITE NAME:	Scarborough				
DESIGNATION:	Conservation Area, 271 LBs, 2 RPGs, 2 SMs	NEW ENTRY ?:	No		
CONDITION:	Poor	TREND:	Deteriorating		
VULNERABILITY:	High	CONTACT:	Stephen Gandolfi (LPA) 01723 383685		

SELBY



Former chapel with C15 origins, with C16 rebuilding to the SITE NAME: Chapel to Huddleston Hall (now barn), west of house, east and later alterations. The building is disused and the roof coverings are in need of repair, resulting in water Laith Staid Lane, Huddleston ingress to the interior. with Newthorpe DESIGNATION: Listed Building grade II* CONDITION: Fair OCCUPANCY: Vacant/not in use PRIORITY CATEGORY: C (C) OWNER TYPE: Private LIST ENTRY NUMBER: 1167970 Contact: Giles Proctor 01904 601981



	SITE NAME:	Huddleston Hall, Laith Staid Lane, Huddleston with Newthorpe	Late C16 manor house, now used as a farmhouse. The roofs are in poor condition resulting in water ingress to the interior, and there is some decaying stonework. Some
	DESIGNATION:	Listed Building grade II*	urgently required repairs have been carried out to the roofs.
	CONDITION:	Poor	
	OCCUPANCY:	Part occupied/part in use	
	PRIORITY CATEGORY:	C (C)	
6	OWNER TYPE:	Private	
	LIST ENTRY NUMBER:	1167923	Contact: Giles Proctor 01904 601981

© Historic England

© Historic England

PRIORITY CATEGORIES

Immediate risk of further rapid deterioration or loss of fabric; no А

D

Е

- solution agreed. Immediate risk of further rapid deterioration or loss of fabric; В solution agreed but not yet implemented.
- C Slow decay; no solution agreed.

Slow decay; solution agreed but F not yet implemented.

Under repair or in fair to good repair, but no user identified; or under threat of vacancy with no obvious new user (applicable only to buildings capable of beneficial use).

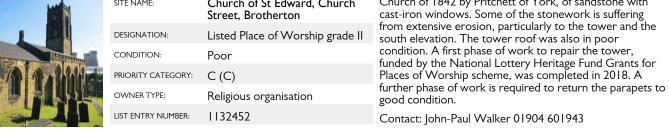
Repair scheme in progress and (where applicable) end use or user identified; or functionally redundant buildings with new use agreed but not yet implemented.

NOTE Last year's priority category is shown in brackets (otherwise, New Entry is noted).

- Conservation Area Listed Building Local Planning Authority National Park CA
- LB LPA
- NP RPG
- Registered Park and Garden Scheduled Monument
- SM
- UA Unitary Authority WHS World Heritage Site

	SITE NAME:	Stables to Huddleston Hall, south east of house, Laith Staid Lane, Huddleston with Newthorpe	Stables of the late CI6 with CI9 additions and alterations. The roof coverings have some missing tiles.
	DESIGNATION:	Listed Building grade II*	
	CONDITION:	Fair	
	OCCUPANCY:	Part occupied/part in use	
	PRIORITY CATEGORY:	C (C)	
Historic England	OWNER TYPE:	Private	
	LIST ENTRY NUMBER:	1167953	Contact: Giles Proctor 01904 601981
and the second se			

Land N	SITE NAME:	Church of St Edward, Church	Church of 1842 by Pritchett of York, of sandstone with
riet Council	LIST ENTRY NUMBER:	1004181 and 1167663	Contact: Nicola Brown 01904 601985
	OWNER TYPE:	Private	
	PRIORITY CATEGORY:	C (C)	
	OCCUPANCY:	Part occupied/part in use	the building.
	CONDITION:	Fair	the owner, a local community group and Selby District Council are on-going regarding the longer term future of
	DESIGNATION:	Scheduled Monument and Listed Building grade II*, CA	with some brick, under a modern roof. The building is in poor condition, but Historic England has supported the cost of some repairs to the roof in 2019. Discussions with
	SITE NAME:	Abbot's Staith Buildings, Water Lane, Selby	C15 or early-C16, two storey 'H' shaped plan warehouse built for Selby Abbey. Mainly of magnesian limestone ashlar



[©] Historic England

© Selby Distric

1

©⊦

SITE NAME:	St Andrew's College and moat, 440m north east o	f College Farm, Aca	aster Selby
DESIGNATION:	Scheduled Monument	LIST ENTRY NUMBER:	1017457
CONDITION:	Generally satisfactory but with minor localised problems	TREND:	Stable
PRINCIPAL VULNERABILITY:	Animal burrowing - moderate	NEW ENTRY?:	No
OWNER TYPE:	Private	CONTACT:	Nicola Brown 01904 601985
SITE NAME:	Mote Hill: a moated site, two fishponds and part o Appleton Roebuck	f an adjacent field s	ystem 500m west of Nun Appleton Hall
DESIGNATION:	Scheduled Monument	LIST ENTRY NUMBER:	1008229
CONDITION:	Generally satisfactory but with significant localised problems	TREND:	Unknown
PRINCIPAL VULNERABILITY:	Drainage/dewatering	NEW ENTRY?:	No
OWNER TYPE:	Private	CONTACT:	Nicola Brown 01904 601985
SITE NAME:	Catterton Hall moated site and adjacent building p	latform, Catterton	
DESIGNATION:	Scheduled Monument	LIST ENTRY NUMBER:	1017456
CONDITION:	Generally satisfactory but with significant localised problems	TREND:	Declining
PRINCIPAL VULNERABILITY:	Drainage/dewatering	NEW ENTRY ?:	No
OWNER TYPE:	Private	CONTACT:	Nicola Brown 01904 601985
PRIORITY CATEGORIES			ABBREVIATIONS

PRIORITY CATEGORIES

Immediate risk of further rapid deterioration or loss of fabric; no А

solution agreed. Immediate risk of further rapid deterioration or loss of fabric; В solution agreed but not yet implemented.

C Slow decay; no solution agreed.

Slow decay; solution agreed but F not yet implemented.

D

Е

Under repair or in fair to good repair, but no user identified; or under threat of vacancy with no obvious new user (applicable only to buildings capable of beneficial use).

Repair scheme in progress and (where applicable) end use or user identified; or functionally redundant buildings with new use agreed but not yet implemented.

NOTE Last year's priority category is shown in brackets (otherwise, New Entry is noted). ABBREVIATIONS

- CA
- LB LPA
- Conservation Area Listed Building Local Planning Authority National Park NP RPG
- Registered Park and Garden Scheduled Monument SM

UA Unitary Authority WHS World Heritage Site

SITE NAME:	Castle Hill moated site, 350m south of St Peter and	d St Paul's Church,	Drax	
DESIGNATION:	Scheduled Monument	LIST ENTRY NUMBER:	1017455	
CONDITION:	Generally satisfactory but with significant localised problems	TREND:	Stable	
PRINCIPAL VULNERABILITY:	Drainage/dewatering	NEW ENTRY?:	No	
OWNER TYPE:	Private	CONTACT:	Nicola Brown 01904 601985	
SITE NAME:	Scurff Hall moated site, Newland			
DESIGNATION:	Scheduled Monument	LIST ENTRY NUMBER:	1017485	
CONDITION:	Generally satisfactory but with significant localised problems	TREND:	Unknown	
PRINCIPAL VULNERABILITY:	Drainage/dewatering	NEW ENTRY?:	No	
OWNER TYPE:	Private	CONTACT:	Nicola Brown 01904 601985	
SITE NAME:	Toulston medieval village, manor house site and ea	rly garden earthwo	orks, Newton Kyme cum Toulston	
DESIGNATION:	Scheduled Monument	LIST ENTRY NUMBER:	1017922	
CONDITION:	Generally satisfactory but with minor localised problems	TREND:	Stable	
PRINCIPAL VULNERABILITY:	Permitted development	NEW ENTRY?:	No	
OWNER TYPE:	Private	CONTACT:	Nicola Brown 01904 601985	
SITE NAME:	Two Roman forts, two Roman camps, vicus, Iron Age enclosure, Bronze Age barrows and Neolithic henge monument west of Newton Kyme, Newton Kyme cum Toulston			
DESIGNATION:	Scheduled Monument	LIST ENTRY NUMBER:	1017693	
CONDITION:	Extensive significant problems TREND: De		Declining	
PRINCIPAL VULNERABILITY: Arable ploughing NEW ENTRY?:		NEW ENTRY?:	No	
OWNER TYPE: Private		CONTACT:	Nicola Brown 01904 601985	
SITE NAME:	Paradise Lodge moated site and grange of the Prior	⁻ of Bolton, Ryther	cum Ossendyke	
DESIGNATION:	Scheduled Monument	LIST ENTRY NUMBER:	1008225	
CONDITION:	Generally satisfactory but with significant localised problems	TREND:	Declining	
PRINCIPAL VULNERABILITY:	Drainage/dewatering	NEW ENTRY?:	No	
OWNER TYPE:	Local authority	CONTACT:	Nicola Brown 01904 601985	
SITE NAME:	Thorpe Hall moated monastic grange, Selby			
DESIGNATION:	Scheduled Monument, LB grade II	LIST ENTRY NUMBER:	1017460	
CONDITION:	Generally satisfactory but with minor localised problems	TREND:	Unknown	
PRINCIPAL VULNERABILITY:	Y: Drainage/dewatering NEW ENTRY?: No		No	
OWNER TYPE:	Private	CONTACT:	Nicola Brown 01904 601985	
SITE NAME:	Danes Hills square barrow cemetery on Crook Mc	oor, Skipwith		
DESIGNATION:	Scheduled Monument	LIST ENTRY NUMBER:	1016619	
CONDITION:	Generally satisfactory but with significant localised problems	TREND:	Declining	
PRINCIPAL VULNERABILITY:	Plant growth	NEW ENTRY?:	No	
OWNER TYPE:	Private	CONTACT:	Nicola Brown 01904 601985	

PRIORITY CATEGORIES

Immediate risk of further rapid deterioration or loss of fabric; no А

- B Immediate risk of further rapid deterioration or loss of fabric; solution agreed.
 C Slow decay; no solution agreed.

 D Slow decay; solution agreed but F not yet implemented.
 E Under repair or in fair to good repair, but no user identified; or under threat of vacancy with no obvious new user (applicable only to buildings capable of beneficial use) use).

Repair scheme in progress and (where applicable) end use or user identified; or functionally redundant buildings with new use agreed but not yet implemented.

NOTE Last year's priority category is shown in brackets (otherwise, New Entry is noted).

- CA Conservation Area LB Listed Building LPA Local Planning Authon NP National Park RPG Registered Park and 0 SM Scheduled Monumen UA Unitary Authority WHS World Heritage Site Conservation Area Listed Building Local Planning Authority National Park Registered Park and Garden Scheduled Monument

SITE NAME:	Moated site and fishpond 140m south of St Helen's	Church, Skipwith	
DESIGNATION:	Scheduled Monument	LIST ENTRY NUMBER:	1015543
CONDITION:	Generally satisfactory but with significant localised problems	TREND:	Improving
PRINCIPAL VULNERABILITY:	Drainage/dewatering	NEW ENTRY?:	No
DWNER TYPE:	Private	CONTACT:	Nicola Brown 01904 601985
SITE NAME:	Round barrow on Skipwith Common, 800m south	east of Adamson F	arm, Skipwith
DESIGNATION:	Scheduled Monument	LIST ENTRY NUMBER:	1018604
CONDITION:	Generally unsatisfactory with major localised problems	TREND:	Declining
PRINCIPAL VULNERABILITY:	Plant growth	NEW ENTRY?:	No
OWNER TYPE:	Private	CONTACT:	Nicola Brown 01904 601985
ITE NAME:	Round barrow on Skipwith Common, 810m south	of Skipwith Church	n, Skipwith
DESIGNATION:	Scheduled Monument	LIST ENTRY NUMBER:	1018601
CONDITION:	Generally unsatisfactory with major localised problems	TREND:	Declining
PRINCIPAL VULNERABILITY:	Plant growth	NEW ENTRY?:	No
OWNER TYPE:	Private	CONTACT:	Nicola Brown 01904 601985
ITE NAME:	Round barrow on Skipwith Common, 830m south	east of Adamson F	arm, Skipwith
DESIGNATION:	Scheduled Monument	LIST ENTRY NUMBER:	1018605
CONDITION:	Generally unsatisfactory with major localised problems	TREND:	Declining
PRINCIPAL VULNERABILITY:	NERABILITY: Plant growth		No
OWNER TYPE:	Private	CONTACT:	Nicola Brown 01904 601985
SITE NAME:	Danes Hills square barrow cemetery, 300m south	of Adamson Farm,	Skipwith / Riccall
DESIGNATION:	Scheduled Monument	LIST ENTRY NUMBER:	1018603
CONDITION:	Generally unsatisfactory with major localised problems	TREND:	Stable
PRINCIPAL VULNERABILITY:	Plant growth	NEW ENTRY?:	No
OWNER TYPE: Private		CONTACT:	Nicola Brown 01904 601985
ITE NAME:	Steeton Hall medieval magnate's residence and man	norial centre, South	n Milford
DESIGNATION:	Scheduled Monument, 3 LBs	LIST ENTRY NUMBER:	1015504
CONDITION:	Generally satisfactory but with significant localised problems	TREND:	Declining
PRINCIPAL VULNERABILITY:	Permitted development	NEW ENTRY?:	No
OWNER TYPE:	Private	CONTACT:	Nicola Brown 01904 601985
SITE NAME:	Selby, Armoury Road and Brook Street, Selby		
DESIGNATION:	Conservation Area, LB grade II	NEW ENTRY?:	No
CONDITION:	Very bad	TREND:	No significant change
VULNERABILITY:	High	CONTACT:	Diane Wilson (LPA) 01757 292069
SITE NAME:	Selby, Millgate, Selby		
DESIGNATION:	Conservation Area, 11 LBs	NEW ENTRY?:	No
CONDITION:	Poor	TREND:	No significant change
VULNERABILITY:	High	CONTACT:	Diane Wilson (LPA) 01757 292069

PRIORITY CATEGORIES

Immediate risk of further rapid deterioration or loss of fabric; no А

Immediate risk of further rapid deterioration or loss of fabric; solution agreed but not yet В

implemented. C Slow decay; no solution agreed.

 D Slow decay; solution agreed but F not yet implemented.
 E Under repair or in fair to good repair, but no user identified; or under threat of vacancy with no obvious new user (applicable only to buildings capable of beneficial use) use).

Repair scheme in progress and (where applicable) end use or user identified; or functionally redundant buildings with new use agreed but not yet implemented.

NOTE Last year's priority category is shown in brackets (otherwise, New Entry is noted).

ABBREVIATIONS

CA Conservation Area LB Listed Building LPA Local Planning Authon NP National Park RPG Registered Park and 0 SM Scheduled Monumen UA Unitary Authority WHS World Heritage Site

- Conservation Area Listed Building Local Planning Authority National Park Registered Park and Garden Scheduled Monument

HERITAGE AT RISK 2020 / NORTH EAST AND YORKSHIRE / YORKSHIRE DALES (NP)

YORKSHIRE DALES (NP)

	SITE NAME:	Henry Simpson's Barn, Appletreewick, Craven	Barn built in 1737 for Lord Burlington. Of a high level of embellishment and craftsmanship, unusual for the date. The
	DESIGNATION:	Listed Building grade II*	roof was partly stripped in 1995 and the roof timbers are consequently in very bad condition. Repair is planned.
	CONDITION:	Very bad	
	OCCUPANCY:	Vacant/not in use	
	PRIORITY CATEGORY:	B (B)	
	OWNER TYPE:	Charity (non-heritage)	
oric England	LIST ENTRY NUMBER:	1249282	Contact: Giles Proctor 01904 601981

0	Historia	 Engla 	and

© Historic England



-	SITE NAME:	Lodge Hall, Ingman Lodge Road, Selside, Horton in Ribblesdale, Craven	, Farmhouse dated 1687. Structural cracks to main (east) front and bulge on north side. Roof leaks, with attendant decay. Integral part of a working farm.
In a	DESIGNATION:	Listed Building grade II*	
1	CONDITION:	Poor	
F	OCCUPANCY:	Part occupied/part in use	
	PRIORITY CATEGORY:	C (C)	
1	OWNER TYPE:	Private	
	LIST ENTRY NUMBER:	1289489	Contact: Giles Proctor 01904 601981



DESIGNATION: CONDITION: OCCUPANCY: PRIORITY CATEGORY: OWNER TYPE: LIST ENTRY NUMBER:

SITE NAME:

Nappa Hall, Askrigg, Richmondshire

Listed Building grade I

Vacant/not in use

Poor

D (D)

Private

1157398

© Historic England



Small church of 1884 in rock-faced sandstone with SITE NAME: Church of St Michael and All Westmorland slate roofs. Roofs poor, leading to significant Angels, Hudswell, water ingress to the interior. The church is likely to be Richmondshire closed for worship. DESIGNATION: Listed Place of Worship grade II CONDITION: Poor PRIORITY CATEGORY: D (D) OWNER TYPE: Religious organisation LIST ENTRY NUMBER: 1130830 Contact: Giles Proctor 01904 601981

© Historic England



Contraction of the	SITE NAME:	Church of Holy Trinity, Melbecks, Richmondshire	A small early CI9 church, set in Swaledale. Grant-aided repairs to the windows, under the National Lottery
	DESIGNATION:	Listed Place of Worship grade II	Heritage Fund Grants for Places of Worship scheme, were completed in 2016. The west wall continues to suffer from
	condition: Fair	Fair	severe water penetration - an unsuccessful application to the National Lottery Heritage Fund Grants for Places of
	PRIORITY CATEGORY:	C (C)	Worship was made in 2017. The parish is now considering
	OWNER TYPE:	Religious organisation	how it might cover the cost of work through fundraising and applications to grant-giving trusts.
	LIST ENTRY NUMBER:	1318631	Contact: Giles Proctor 01904 601981

© Historic England

PRIORITY CATEGORIES

- Immediate risk of further rapid deterioration or loss of fabric; no А
- solution agreed. Immediate risk of further rapid В deterioration or loss of fabric; solution agreed but not yet implemented.
- C Slow decay; no solution agreed.
- Slow decay; solution agreed but F not yet implemented.

D

Е

Under repair or in fair to good repair, but no user identified; or under threat of vacancy with no obvious new user (applicable only to buildings capable of beneficial use)

Repair scheme in progress and (where applicable) end use or user identified; or functionally redundant buildings with new use agreed but not yet implemented.

NOTE Last year's priority category is shown in brackets (otherwise, New Entry is noted).

ABBREVIATIONS

A fortified manor house built in 1459 for James Metcalf. A

wing was added in C17. Most of the medieval portion has not been occupied for some years. The roof of the west

tower has leaked and the floor is in a rotten and dangerous state. The roof coverings over the great hall and the south

east wing are in poor condition, although the owner has carried out urgent works. Proposals for the repair and

reuse of the hall have received Listed Building Consent.

Contact: Giles Proctor 01904 601981

- Conservation Area Listed Building CA
- LB I PA
- Local Planning Authority National Park NP
- RPG Registered Park and Garden Scheduled Monument
- SM

ŬA WHS

Unitary Authority World Heritage Site

HERITAGE AT RISK 2020 / NORTH EAST AND YORKSHIRE / YORKSHIRE DALES (NP)

SITE NAME:	Kinsey Cave, Giggleswick Scar, Giggleswick, Crave	n	
DESIGNATION:	Scheduled Monument	LIST ENTRY NUMBER:	1010295
CONDITION:	Extensive significant problems	TREND:	Declining
PRINCIPAL VULNERABILITY:	Animal burrowing - Badger - extensive	NEW ENTRY?:	No
OWNER TYPE:	Private	CONTACT:	Nicola Brown 01904 601985
SITE NAME:	Unenclosed prehistoric hut circle settlement and a Hebden, Craven	ssociated field syste	em and cremation cemetery at Blea Gi
DESIGNATION:	Scheduled Monument	LIST ENTRY NUMBER:	1018689
CONDITION:	Generally unsatisfactory with major localised problems	TREND:	Declining
PRINCIPAL VULNERABILITY:	Bracken	NEW ENTRY?:	No
OWNER TYPE:	Commercial company, multiple owners	CONTACT:	Nicola Brown 01904 601985
SITE NAME:	Meal Bank Quarry Hoffmann kiln, quarry and lime	works, Ingleton, Cr	aven
DESIGNATION:	Scheduled Monument	LIST ENTRY NUMBER:	1020889
CONDITION:	Generally unsatisfactory with major localised problems	TREND:	Declining
PRINCIPAL VULNERABILITY:	Collapse	NEW ENTRY?:	No
OWNER TYPE:	Local authority	CONTACT:	Jenny Lee 01904 601933
SITE NAME:	Large univallate hillfort on Ingleborough Hill, Ingleton / Clapham cum Newby, Craven		
DESIGNATION:	Scheduled Monument	LIST ENTRY NUMBER:	1008876
CONDITION:	Generally unsatisfactory with major localised problems	TREND:	Declining
PRINCIPAL VULNERABILITY:	Visitor erosion - extensive	NEW ENTRY?:	No
OWNER TYPE:	Private	CONTACT:	Nicola Brown 01904 601985
ITE NAME:	Grinton ore hearth lead smelt mill, flue, fuel store	and associated eart	hworks, Grinton, Richmondshire
DESIGNATION:	Scheduled Monument, 3 LBs	LIST ENTRY NUMBER:	1016203
CONDITION:	Generally unsatisfactory with major localised problems	TREND:	Declining
PRINCIPAL VULNERABILITY:	Collapse	NEW ENTRY?:	Yes
OWNER TYPE:	Private	CONTACT:	Jenny Lee 01904 601933
SITE NAME:	Marrick ore hearth lead smeltmill, Marrick / Marsk	e, Richmondshire	
DESIGNATION:	Scheduled Monument, 2 LBs	LIST ENTRY NUMBER:	1015824
CONDITION:	Generally satisfactory but with significant localised problems	TREND:	Improving
PRINCIPAL VULNERABILITY:	Dumping	NEW ENTRY?:	No
OWNER TYPE:	Private	CONTACT:	Nicola Brown 01904 601985
SITE NAME:	Littondale barns and walls, Halton Gill / Hawkswich	< / Litton / Arncliffe	/ Conistone with Kilnsey, Craven
DESIGNATION:	Conservation Area, 58 LBs, 3 SMs	NEW ENTRY?:	No
CONDITION:	Poor	TREND:	Deteriorating

PRIORITY CATEGORIES

Immediate risk of further rapid deterioration or loss of fabric; no А

- Immediate risk of further rapid deterioration or loss of fabric; solution agreed but not yet В
- implemented. C Slow decay; no solution agreed.

 D Slow decay; solution agreed but F not yet implemented.
 E Under repair or in fair to good repair, but no user identified; or under threat of vacancy with no obvious new user (applicable only to buildings capable of beneficial use) use).

Repair scheme in progress and (where applicable) end use or user identified; or functionally redundant buildings with new use agreed but not yet implemented.

NOTE Last year's priority category is shown in brackets (otherwise, New Entry is noted).

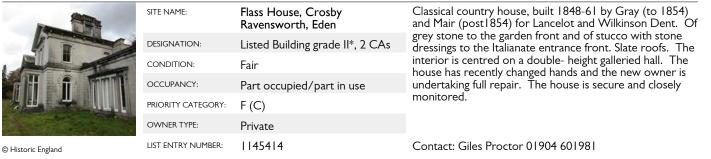
- CA Conservation Area LB Listed Building LPA Local Planning Authon NP National Park RPG Registered Park and 0 SM Scheduled Monumen UA Unitary Authority WHS World Heritage Site Conservation Area Listed Building Local Planning Authority National Park Registered Park and Garden Scheduled Monument

HERITAGE AT RISK 2020 / NORTH EAST AND YORKSHIRE / YORKSHIRE DALES (NP)

SITE NAME:	Swaledale and Arkengarthdale barns and walls, Muker / Reeth, Fremington and Healaugh / Arkengarthdale / Grinton / Marrick / Melbecks, Richmondshire		
DESIGNATION:	Conservation Area, 136 LBs, 9 SMs	NEW ENTRY?:	No
CONDITION:	Very bad	TREND:	Deteriorating
VULNERABILITY:	Low	CONTACT:	Miles Johnson (LPA) 01969 652361

CUMBRIA

	SITE NAME:	Smardale Gill Lime Kilns, Smardale, Crosby Garrett, Eden	Remains of a major mid-C19 lime production centre, with two kilns and related engine house and railway structures.
	DESIGNATION:	Scheduled Monument and Listed Building grade II	The right hand wall of the furnace is bulging and there are problems with the stability of the retaining walls of the railway embankments. The site is included in a National
	CONDITION:	Very bad	Lottery Heritage Funded landscape partnership project within the Yorkshire Dales National Park extension area
	OCCUPANCY:	N/A	with funds set aside for consolidation work.
	PRIORITY CATEGORY:	D (D)	
	OWNER TYPE:	Charity (heritage)	
	LIST ENTRY NUMBER:	1021107 and 1145018	Contact: Nicola Brown 01904 601985





SITE NAME:	Lammerside Castle, Wharton, Eden	C14 ruined castle of two storeys and with vaulted cellars. Collapse of facing stone and rubble core has been caused
DESIGNATION:	Scheduled Monument and Listed Building grade II	by frost action, root action and stock. Mature trees are growing out of the walls. Deterioration has accelerated during the past couple of years. Requires major
CONDITION:	Very bad	consolidation works. Historic England are in discussions with the Yorkshire Dales National Park Authority to look
OCCUPANCY:	N/A	into funding opportunities to undertake recording and
PRIORITY CATEGORY:	A (A)	consolidation.
OWNER TYPE:	Private	
LIST ENTRY NUMBER:	1019580 and 1145017	Contact: Nicola Brown 01904 601985

© Historic England



D

Е

use).

© Historic England

	SITE NAME:	High Hall Farmhouse including cartshed, Dent, South Lakeland	C17 farmhouse once owned by Richard Trotter who led the Dent "statesmen" to purchase the manor of Dent from
	DESIGNATION:	Listed Building grade II*	the crown in 1670. Part occupied, partially derelict and collapsing.
	CONDITION:	Very bad	
	OCCUPANCY:	Part occupied/part in use	
	PRIORITY CATEGORY:	A (A)	
	OWNER TYPE:	Private	
	LIST ENTRY NUMBER:	1383893	Contact: Giles Proctor 01904 601981

PRIORITY CATEGORIES

- Immediate risk of further rapid deterioration or loss of fabric; no А
- solution agreed. Immediate risk of further rapid deterioration or loss of fabric; В solution agreed but not yet implemented.
- C Slow decay; no solution agreed.
- Slow decay; solution agreed but F not yet implemented.

Under repair or in fair to good repair, but no user identified; or under threat of vacancy with no obvious new user (applicable only to buildings capable of beneficial

Repair scheme in progress and (where applicable) end use or user identified; or functionally redundant buildings with new use agreed but not yet implemented.

NOTE Last year's priority category is shown in brackets (otherwise, New Entry is noted).

ABBREVIATIONS

- CA
- LB LPA
- Conservation Area Listed Building Local Planning Authority National Park NP
- RPG
- Registered Park and Garden Scheduled Monument SM
- UA Unitary Authority WHS World Heritage Site

HERITAGE AT RISK 2020 / NORTH EAST AND YORKSHIRE / YORKSHIRE DALES (NP) / BARNSLEY

SITE NAME:	Bowl barrow 20 metres east of Ravens' Gill, Crosby Ravensworth, Eden		
DESIGNATION:	Scheduled Monument	LIST ENTRY NUMBER:	1007603
CONDITION:	Generally unsatisfactory with major localised problems	TREND:	Declining
PRINCIPAL VULNERABILITY:	Stock erosion - extensive	NEW ENTRY?:	No
OWNER TYPE:	Private	CONTACT:	Jane Jackson 01904 601880
SITE NAME:	Medieval shieling south of Cow Green, Crosby Rav	vensworth, Eden	
DESIGNATION:	Scheduled Monument	LIST ENTRY NUMBER:	1007596
CONDITION:	Generally unsatisfactory with major localised problems	TREND:	Declining
PRINCIPAL VULNERABILITY:	Vehicle damage/erosion - extensive	NEW ENTRY?:	No
OWNER TYPE:	Private	CONTACT:	Jane Jackson 01904 601880
SITE NAME:	Lammerside Castle medieval tower house, Wharto	on, Eden	
DESIGNATION:	Scheduled Monument and Listed Building grade II	LIST ENTRY NUMBER:	1019580 and 1145017
CONDITION:	Extensive significant problems	TREND:	Declining
PRINCIPAL VULNERABILITY:	Collapse	NEW ENTRY ?:	No
OWNER TYPE:	Private	CONTACT:	Nicola Brown 01904 601985
SITE NAME:	Farfield Mill (Sedbergh), Sedbergh, South Lakeland		
DESIGNATION:	Conservation Area, 2 LBs	NEW ENTRY?:	No
CONDITION:	Very bad	TREND:	Deteriorating
VULNERABILITY:	Low	CONTACT:	Miles Johnson (LPA) 01969 652361

SOUTH YORKSHIRE

BARNSLEY

See 24	SITE NAME:	Low Mill furnace	A small, rural, ironworks. The remains of the conical blast	
utr'i	DESIGNATION:	Scheduled Monument	furnace are attached to a single-storey building with arched cart entrances to each side. The blast furnace supports a	
	CONDITION:	Poor	heavy growth of self-set trees and brambles. The stone- slated roof of the attached building is deteriorating. Plans	
	OCCUPANCY:	Vacant/not in use	for reuse have been discussed with the owner.	
	PRIORITY CATEGORY:	C (New entry)		
	OWNER TYPE:	Private		
	LIST ENTRY NUMBER:	1004793	Contact: Giles Proctor 01904 601981	

© Historic England

	SITE NAME:	Grimethorpe Hall, Brierley Road, Brierley	House, circa 1670, altered in C18, C19 and C20, which requires extensive repairs, the setting of which has been
A HA	DESIGNATION:	Listed Building grade II*	eroded by the construction of housing to the west. Consent was granted for conversion to a restaurant in 2005, but the scheme failed. Following the dissolution of the company that owned the property, it has become
	CONDITION:	Very bad	
	OCCUPANCY: PRIORITY CATEGORY:	Vacant/not in use	the company that owned the property, it has become subject to escheat to the Crown. The building has been
		A (A)	subject to heritage crime.
	OWNER TYPE:	Crown	
ric England	LIST ENTRY NUMBER:	1151202	Contact: John-Paul Walker 01904 601943

© Historic

PRIORITY	CATEGORIES	

- Immediate risk of further rapid deterioration or loss of fabric; no А
- Immediate risk of further rapid deterioration or loss of fabric; solution agreed but not yet В implemented.
- C Slow decay; no solution agreed.

 D Slow decay; solution agreed but F not yet implemented.
 E Under repair or in fair to good repair, but no user identified; or under threat of vacancy with no obvious new user (applicable only to buildings capable of beneficial use) use).

Repair scheme in progress and (where applicable) end use or user identified; or functionally redundant buildings with new use agreed but not yet implemented.

NOTE Last year's priority category is shown in brackets (otherwise, New Entry is noted).

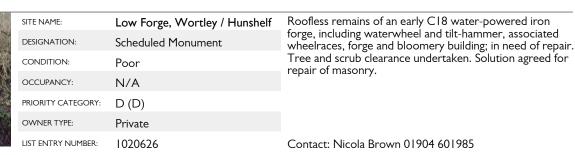
- CA Conservation Area LB Listed Building LPA Local Planning Authon NP National Park RPG Registered Park and 0 SM Scheduled Monumen UA Unitary Authority WHS World Heritage Site Conservation Area Listed Building Local Planning Authority National Park Registered Park and Garden Scheduled Monument

	SITE NAME:	Knabbe's Hall, Nabs Lane, Silkstone	Large CI7 farmhouse which retains many original features. The existing building probably incorporates elements of an
	DESIGNATION:	Listed Building grade II*	earlier house and was rebuilt for William Wood, an ironmaster at nearby Wortley Forge, and his wife Elizabeth.
	CONDITION:	Poor	It is now in need of repair and maintenance to address issues of water ingress and structural movement affecting the historic fabric.
	OCCUPANCY:	Part occupied/part in use	
	PRIORITY CATEGORY:	C (C)	
	OWNER TYPE:	Private	
	LIST ENTRY NUMBER:	1314749	Contact: John-Paul Walker 01904 601943

© Historic England

	SITE NAME:	Gun Room, Wentworth Castle, Stainborough	Probably built as a banqueting house or a bath-house, the interior has exceptionally fine plasterwork. It was used as a gun room in the C19. Repairs to the walls and temporary repairs to the roof were completed in 2007, but a further phase of conservation is required to the interior which is in very poor condition. The management of the site has been taken over by the National Trust and it reopened to the public on 8th June 2019. The repair of the Gun Room has been discussed with the Trust.
	DESIGNATION:	Listed Building grade II*, RPG grade I, CA	
	CONDITION:	Fair	
	OCCUPANCY:	Vacant/not in use	
	PRIORITY CATEGORY:	E (E)	
	OWNER TYPE:	Local authority	
© Stephen Elliott, Purcell Miller Tritton	LIST ENTRY NUMBER:	1151066	Contact: Giles Proctor 01904 601981





© Historic England



	SITE NAME:	Church of St Peter including attached wall and gateway to south west, Brinckman Street	Church and attached wall and gateway, 1893 to 1910 by Temple Moore. In generally good order; nave appears to have been reslated. Slates to chancel roof appear to be in
	DESIGNATION:	Listed Place of Worship grade II*	poor condition and there is salting brickwork to the Lady Chapel.
	CONDITION:	Poor	
	PRIORITY CATEGORY:	C (C)	
	OWNER TYPE:	Religious organisation	
	LIST ENTRY NUMBER:	1314984	Contact: John-Paul Walker 01904 601943

© Historic England



SITE NAME:	Church of St Helen, High Street, Thurnscoe	Victorian church with Georgian tower, the rest rebuilt in 1887. Clay tiled roofs to nave and south east corner are
DESIGNATION:	Listed Place of Worship grade II	failing and need to be regularly overhauled. Eroded stonework to porch.
CONDITION:	Poor	
PRIORITY CATEGORY:	C (C)	
OWNER TYPE:	Religious organisation	
LIST ENTRY NUMBER:	1151168	Contact: Giles Proctor 01904 601981
	DESIGNATION: CONDITION: PRIORITY CATEGORY: OWNER TYPE:	Street, Thurnscoe DESIGNATION: Listed Place of Worship grade II CONDITION: Poor PRIORITY CATEGORY: C (C) OWNER TYPE: Religious organisation

© Historic England

PRIORITY CATEGORIES

- Immediate risk of further rapid deterioration or loss of fabric; no А
- solution agreed. Immediate risk of further rapid deterioration or loss of fabric; В solution agreed but not yet implemented.
- C Slow decay; no solution agreed.
- Slow decay; solution agreed but F not yet implemented.

D

Е

Under repair or in fair to good repair, but no user identified; or under threat of vacancy with no obvious new user (applicable only to buildings capable of beneficial use).

Repair scheme in progress and (where applicable) end use or user identified; or functionally redundant buildings with new use agreed but not yet implemented.

NOTE Last year's priority category is shown in brackets (otherwise, New Entry is noted).

ABBREVIATIONS

- Conservation Area Listed Building Local Planning Authority National Park CA
- LB LPA
- NP RPG
- Registered Park and Garden Scheduled Monument
- SM
- UA WHS Unitary Authority World Heritage Site

99

HERITAGE AT RISK 2020 / NORTH EAST AND YORKSHIRE / BARNSLEY / DONCASTER

SITE NAME:	East Gawber Hall colliery fanhouse, 800m north	east of Croft Farm	
DESIGNATION:	Scheduled Monument	LIST ENTRY NUMBER:	1017748
CONDITION: Extensive significant problems		TREND:	Declining
PRINCIPAL VULNERABILITY:	Collapse	NEW ENTRY?:	No
OWNER TYPE:	Private	CONTACT:	Nicola Brown 01904 601985
site name:	Heavy anti-aircraft gunsite 330m south east of L	owfield Farm	
DESIGNATION:	Scheduled Monument	LIST ENTRY NUMBER:	1019872
CONDITION:	Generally unsatisfactory with major localised problems	TREND:	Declining
PRINCIPAL VULNERABILITY:	Scrub/tree growth	NEW ENTRY?:	No
OWNER TYPE:	Private	CONTACT:	Nicola Brown 01904 601985
SITE NAME:	Romano-British settlements at Finkle Street, Wo	ortley	
DESIGNATION:	Scheduled Monument	LIST ENTRY NUMBER:	1004801
CONDITION:	Generally unsatisfactory with major localised problems	TREND:	Declining
PRINCIPAL VULNERABILITY:	Plant growth	NEW ENTRY?:	No
OWNER TYPE:	Private	CONTACT:	Nicola Brown 01904 601985
SITE NAME:	Water powered bloomery, iron forge and rolling	g mill at Low Forge, V	Vortley / Hunshelf
DESIGNATION:	Scheduled Monument	LIST ENTRY NUMBER:	1020626
CONDITION:	Extensive significant problems	TREND:	Stable
PRINCIPAL VULNERABILITY:	Collapse	NEW ENTRY?:	No
OWNER TYPE:	Private	CONTACT:	Nicola Brown 01904 601985
site name:	Worsbrough		
DESIGNATION:	Conservation Area, 9 LBs	NEW ENTRY?:	No
CONDITION:	Very bad	TREND:	Deteriorating
VULNERABILITY:	Low	CONTACT:	Tony Wiles (LPA) 01226 772576

DONCASTER



R	SITE NAME:	Moat Hall ruins, Braithwell	Ruins of medieval monastic grange and post-medieval
	DESIGNATION:	Scheduled Monument, LB grade II	dwelling, consisting of arched doorway and low walls, in bad repair. Programme of works agreed with the owner.
	CONDITION:	Very bad	
Harris and	OCCUPANCY:	N/A	
	PRIORITY CATEGORY:	B (B)	
	OWNER TYPE:	Private	
	LIST ENTRY NUMBER:	1012461	Contact: Nicola Brown 01904 601985

© Historic England

PRIORITY CATEGORIES

- Immediate risk of further rapid deterioration or loss of fabric; no А
- Immediate risk of further rapid deterioration or loss of fabric; solution agreed but not yet В implemented.
- C Slow decay; no solution agreed.
- D Slow decay; solution agreed but F not yet implemented.
 E Under repair or in fair to good repair, but no user identified; or under threat of vacancy with no obvious new user (applicable only to buildings capable of beneficial use) use).

Repair scheme in progress and (where applicable) end use or user identified; or functionally redundant buildings with new use agreed but not yet implemented.

NOTE Last year's priority category is shown in brackets (otherwise, New Entry is noted).

- CA Conservation Area LB Listed Building LPA Local Planning Authon NP National Park RPG Registered Park and 0 SM Scheduled Monumen UA Unitary Authority WHS World Heritage Site

 - Conservation Area Listed Building Local Planning Authority National Park Registered Park and Garden Scheduled Monument

HERITAGE AT RISK 2020 / NORT	h east and yorkshif	RE / DONCASTER	
	SITE NAME:	Stable to Hickleton Hall including the Stable Cottage and attached walls and gate piers, Hickleton Hall, Hickleton	Mid-C18 stable block, now store and house with attached walls and gate piers. Possibly by James Paine, who designed Hickleton Hall, between 1745 and 1748, for Godfrey Wentworth. The stable block stands to the north of the
	DESIGNATION:	Listed Building grade II*, RPG grade II, CA	Hall, which occupies an elevated position towards the north end of the registered site. Repairs had previously been carried out to the roofs but the building fell into
	CONDITION:	Poor	disuse and its condition declined. A planning application for conversion to residential units was agreed and the building
A CAREER CONTRACTOR	OCCUPANCY:	Vacant/not in use	has now been acquired by a new owner who has
D Llistenia England	PRIORITY CATEGORY:	F (F)	commenced a scheme of repair.
) Historic England	OWNER TYPE:	Private	
	LIST ENTRY NUMBER:	1151659	Contact: John-Paul Walker 01904 601943
	SITE NAME:	Church of St Peter, Warmsworth Road	Known as 'The White Church'. Consecrated in 1942 and mentioned in a wartime broadcast from Berlin by the
	DESIGNATION:	Listed Place of Worship grade II	notorious 'Lord Haw Haw'. Designed by Brundell & Faran of Doncaster, built by PP Taylor. Painted and rendered
	CONDITION:	Fair	brick with brick dressings and blue/green glazed pantile
	PRIORITY CATEGORY:	C (C)	roofs. Broad nave with porch to west and domed chancel to east with flanking Lady Chapel to the north east and
	OWNER TYPE:	Religious organisation	vestry to the south east. All windows have metal casements with brick cills. Steel-framed windows in poor
	LIST ENTRY NUMBER:	1096038	condition and some deterioration to the concrete floor structure.
D Historic England			Contact: Giles Proctor 01904 601981
-	SITE NAME:	Church of St George, Church Lane, Doncaster	Major Victorian church by Sir George Gilbert Scott, replacing the medieval parish church which was destroyed
	DESIGNATION:	Listed Place of Worship grade I, CA	by fire. Several phases of repair undertaken, but further work required to stonework, including to the central tower.
	CONDITION:	Poor	
	PRIORITY CATEGORY:	C (C)	
and the second second	OWNER TYPE:	Religious organisation	
THE REAL PROPERTY OF THE REAL	LIST ENTRY NUMBER:	1151447	Contact: Giles Proctor 01904 601981
) Historic England			
135 17	SITE NAME:	Church of All Saints, Central Avenue, Adwick Le Street	Early C20 brick church, designed in the Romanesque style by WH Wood for Charles Thellusson of Brodsworth Hall,
	DESIGNATION:	Listed Place of Worship grade II, CA	who gifted the church to the parish upon its consecration in 1913. The church forms a key focal point in the Woodlands colliery model village. Roofs and rainwater
A AND	CONDITION:	Poor	goods are in poor condition. Repairs to the south elevation have been completed in 2018 with funding from the
	PRIORITY CATEGORY:	C (C)	National Lottery Heritage Fund Grants for Places of
	OWNER TYPE:	Religious organisation	Worship scheme. A further phase of work to repair the north elevation is still required.
The second se			

© Historic England

	SITE NAME:	Church of St Lawrence, Station Road, Hatfield	Norman church of C12 origin with C13 arcades, the rest mostly C15. Altered in 1872 by Thomas Jackson and
	DESIGNATION:	Listed Place of Worship grade I, CA	restoration in 1882 by Edwin Dolby. The tower is in poor condition.
	CONDITION:	Poor	
	PRIORITY CATEGORY:	C (C)	
	OWNER TYPE:	Religious organisation	
	LIST ENTRY NUMBER:	1192628	Contact: John-Paul Walker 01904 601943

© St Lawrence PCC

PRIORITY CATEGORIES

- Immediate risk of further rapid deterioration or loss of fabric; no А
- Immediate risk of further rapid deterioration or loss of fabric; solution agreed but not yet В
- implemented. C Slow decay; no solution agreed.

use).

LIST ENTRY NUMBER:

1151514

D Slow decay: solution agreed but F not yet implemented.
 E Under repair or in fair to good repair, but no user identified; or under threat of vacancy with no obvious new user (applicable only to buildings capable of beneficial use)

Repair scheme in progress and (where applicable) end use or user identified; or functionally redundant buildings with new use agreed but not yet implemented.

NOTE Last year's priority category is shown in brackets (otherwise, New Entry is noted).

Contact: John-Paul Walker 01904 601943

- CA LB LPA NP RPG SM
- Conservation Area Listed Building Local Planning Authority National Park Registered Park and Garden Scheduled Monument

- UA Unitary Authority WHS World Heritage Site

	SITE NAME:	Church of St Helen, Church Lane, Marr	Church of C12 origin. West tower added and rest remodelled C13 to early C14. South porch, tower parapet
	DESIGNATION:	Listed Place of Worship grade I, CA	and spire added in C15. The church is constructed from rubble limestone with stone slate roofs. Roof coverings, rainwater goods, window tracery and masonry are in poor
	CONDITION:	Poor	condition with failing temporary repairs.
	PRIORITY CATEGORY:	C (C)	
	OWNER TYPE:	Religious organisation	
and	LIST ENTRY NUMBER:	1192644	Contact: John-Paul Walker 01904 601943

© Historic Eng	gland
----------------	-------

	SITE NAME:	Church of St Mary Magdalene, High Street, Norton	Large Perpendicular church of cruciform plan with embattled west tower and nave parapets. Elements of the
	DESIGNATION:	Listed Place of Worship grade I, CA	structure date to the C12, with C13, C14 and C15 additions. The restored C12 west door has shafts to a four-order round arch, scalloped capitals and zig-zag
	CONDITION:	Poor	ornament. Roofs, rainwater goods and masonry are in poor condition.
	PRIORITY CATEGORY:	C (C)	
	OWNER TYPE:	Religious organisation	
	LIST ENTRY NUMBER:	1151464	Contact: John-Paul Walker 01904 601943

© Historic England

SITE NAME:			
SITE NATIE.	Castle Hills motte and bailey castle, Langthwaite, Adwick le Street		
DESIGNATION:	Scheduled Monument	LIST ENTRY NUMBER:	1013654
CONDITION:	Generally unsatisfactory with major localised problems	TREND:	Declining
PRINCIPAL VULNERABILITY:	Vehicle damage/erosion - extensive	NEW ENTRY?:	No
OWNER TYPE:	Private	CONTACT:	Nicola Brown 01904 601985
SITE NAME:	Moat Hills moated site, Bentley		
DESIGNATION:	Scheduled Monument	LIST ENTRY NUMBER:	1013655
CONDITION:	Generally unsatisfactory with major localised problems	TREND:	Declining
PRINCIPAL VULNERABILITY:	Scrub/tree growth	NEW ENTRY?:	No
OWNER TYPE:	Private	CONTACT:	Nicola Brown 01904 601985
SITE NAME:	Moat Hall moated site and site of external ancillary	buildings, Braithwe	211
SITE NAME: DESIGNATION:	Moat Hall moated site and site of external ancillary Scheduled Monument, LB grade II	buildings, Braithwe	ell 1012461
	·	-	
DESIGNATION:	Scheduled Monument, LB grade II Generally satisfactory but with significant localised	LIST ENTRY NUMBER:	1012461
DESIGNATION: CONDITION:	Scheduled Monument, LB grade II Generally satisfactory but with significant localised problems	LIST ENTRY NUMBER:	1012461 Improving
DESIGNATION: CONDITION: PRINCIPAL VULNERABILITY:	Scheduled Monument, LB grade II Generally satisfactory but with significant localised problems Collapse	LIST ENTRY NUMBER: TREND: NEW ENTRY?: CONTACT:	1012461 Improving No Nicola Brown 01904 601985
DESIGNATION: CONDITION: PRINCIPAL VULNERABILITY: OWNER TYPE:	Scheduled Monument, LB grade II Generally satisfactory but with significant localised problems Collapse Private	LIST ENTRY NUMBER: TREND: NEW ENTRY?: CONTACT:	1012461 Improving No Nicola Brown 01904 601985
DESIGNATION: CONDITION: PRINCIPAL VULNERABILITY: OWNER TYPE: SITE NAME:	Scheduled Monument, LB grade II Generally satisfactory but with significant localised problems Collapse Private Roman potteries 300yds (270m) north east of Ross	LIST ENTRY NUMBER: TREND: NEW ENTRY?: CONTACT: sington Bridge, Can	1012461 Improving No Nicola Brown 01904 601985 tley / Rossington
DESIGNATION: CONDITION: PRINCIPAL VULNERABILITY: OWNER TYPE: SITE NAME: DESIGNATION:	Scheduled Monument, LB grade II Generally satisfactory but with significant localised problems Collapse Private Roman potteries 300yds (270m) north east of Ross Scheduled Monument Generally satisfactory but with significant localised	LIST ENTRY NUMBER: TREND: NEW ENTRY?: CONTACT: Sington Bridge, Can LIST ENTRY NUMBER:	1012461 Improving No Nicola Brown 01904 601985 tley / Rossington 1004787

PRIORITY CATEGORIES

Immediate risk of further rapid deterioration or loss of fabric; no А

- Immediate risk of further rapid deterioration or loss of fabric; solution agreed but not yet В
- implemented. C Slow decay; no solution agreed.

 D Slow decay; solution agreed but F not yet implemented.
 E Under repair or in fair to good repair, but no user identified; or under threat of vacancy with no obvious new user (applicable only to buildings capable of beneficial use) use).

Repair scheme in progress and (where applicable) end use or user identified; or functionally redundant buildings with new use agreed but not yet implemented.

NOTE Last year's priority category is shown in brackets (otherwise, New Entry is noted).

- CA Conservation Area LB Listed Building LPA Local Planning Authon NP National Park RPG Registered Park and 0 SM Scheduled Monumen UA Unitary Authority WHS World Heritage Site

 - Conservation Area Listed Building Local Planning Authority National Park Registered Park and Garden Scheduled Monument

SITE NAME:	Lindholme Neolithic Timber Trackway And Platfor	m, Hatfield	
DESIGNATION:	Scheduled Monument	LIST ENTRY NUMBER:	1443481
CONDITION:	Extensive significant problems	TREND:	Declining
PRINCIPAL VULNERABILITY:	Dewatering	NEW ENTRY?:	No
OWNER TYPE:	Government or agency	CONTACT:	Nicola Brown 01904 601985
SITE NAME:	Earthworks on Sutton Common, Norton		
DESIGNATION:	Scheduled Monument	LIST ENTRY NUMBER:	1004816
CONDITION:	Generally satisfactory but with significant localised problems	TREND:	Declining
PRINCIPAL VULNERABILITY:	Drainage/dewatering	NEW ENTRY?:	No
OWNER TYPE:	Private	CONTACT:	Nicola Brown 01904 601985
SITE NAME:	Thorpe in Balne moated site, chapel and fishpond,	Thorpe in Balne	
DESIGNATION:	Scheduled Monument, LB grade II*	LIST ENTRY NUMBER:	1012111
CONDITION:	Generally satisfactory but with significant localised problems	TREND:	Declining
PRINCIPAL VULNERABILITY:	Drainage/dewatering	NEW ENTRY?:	No
OWNER TYPE:	Private	CONTACT:	Nicola Brown 01904 601985
SITE NAME:	Site of the Saxon church of Dadesley, 670m south	west of Dadsley W	ells Farm, Tickhill
DESIGNATION:	Scheduled Monument	LIST ENTRY NUMBER:	1016947
CONDITION:	Generally satisfactory but with significant localised problems	TREND:	Unknown
PRINCIPAL VULNERABILITY:	Animal burrowing - Badger - extensive	NEW ENTRY?:	No
OWNER TYPE:	Private	CONTACT:	Nicola Brown 01904 601985
SITE NAME:	Tickhill Castle, Tickhill		
DESIGNATION:	Scheduled Monument, CA	LIST ENTRY NUMBER:	1004828
CONDITION:	Extensive significant problems	TREND:	Declining
PRINCIPAL VULNERABILITY:	Collapse	NEW ENTRY?:	No
OWNER TYPE:	Crown	CONTACT:	Nicola Brown 01904 601985
SITE NAME:	Hatfield High Street, Hatfield		
DESIGNATION:	Conservation Area, 12 LBs	NEW ENTRY?:	No
CONDITION:	Very bad	TREND:	No significant change
VULNERABILITY:	Medium	CONTACT:	Malcolm Thomas (LPA) 01302 73519
SITE NAME:	Marr		
DESIGNATION:	Conservation Area, 6 LBs	NEW ENTRY?:	No
CONDITION:	Poor	TREND:	Deteriorating
VULNERABILITY:	Medium	CONTACT:	Malcolm Thomas (LPA) 01302 73519
SITE NAME:	Mexborough, Mexborough		
DESIGNATION:	Conservation Area	NEW ENTRY?:	No
CONDITION:	Poor	TREND:	Deteriorating
VULNERABILITY:	High	CONTACT:	Malcolm Thomas (LPA) 01302 73519

PRIORITY CATEGORIES

Immediate risk of further rapid deterioration or loss of fabric; no А

Immediate risk of further rapid deterioration or loss of fabric; solution agreed but not yet В

implemented. C Slow decay; no solution agreed.

 D Slow decay; solution agreed but F not yet implemented.
 E Under repair or in fair to good repair, but no user lidentified; or under threat of vacancy with no obvious new user (applicable only to buildings capable of beneficial use) use).

Repair scheme in progress and (where applicable) end use or user identified; or functionally redundant buildings with new use agreed but not yet implemented.

NOTE Last year's priority category is shown in brackets (otherwise, New Entry is noted).

- CA Conservation Area LB Listed Building LPA Local Planning Authon NP National Park RPG Registered Park and 0 SM Scheduled Monumen UA Unitary Authority WHS World Heritage Site Conservation Area Listed Building Local Planning Authority National Park Registered Park and Garden Scheduled Monument

HERITAGE AT RISK 2020 / NORTH EAST AND YORKSHIRE / DONCASTER / PEAK DISTRICT (NP)

SITE NAME:	St George's, Doncaster		
DESIGNATION:	Conservation Area, 2 LBs, SM	NEW ENTRY?:	No
CONDITION:	Very bad	TREND:	No significant change
VULNERABILITY:	Medium	CONTACT:	Malcolm Thomas (LPA) 01302 735199
SITE NAME:	Thorne Central, Thorne, Thorne		
DESIGNATION:	Conservation Area, 14 LBs, SM	NEW ENTRY?:	No
CONDITION:	Very bad	TREND:	Improving
VULNERABILITY:	Low	CONTACT:	Malcolm Thomas (LPA) 01302 735199
SITE NAME:	Thorne Road, Doncaster		
DESIGNATION:	Conservation Area, LB grade II	NEW ENTRY?:	No
CONDITION:	Poor	TREND:	Deteriorating
VULNERABILITY:	Low	CONTACT:	Malcolm Thomas (LPA) 01302 735199
SITE NAME:	Woodlands		
DESIGNATION:	Conservation Area, 26 LBs	NEW ENTRY?:	No
CONDITION:	Very bad	TREND:	Deteriorating
VULNERABILITY:	Medium	CONTACT:	Malcolm Thomas (LPA) 01302 735199
PEAK DISTRICT (NP)			
SITE NAME:	Bailey Hill motte and bailey castle, High Bradfield, B	Bradfield, Sheffield	
DESIGNATION:	Scheduled Monument, part in CA	LIST ENTRY NUMBER:	1013217
CONDITION:	Generally satisfactory but with significant localised problems	TREND:	Improving
PRINCIPAL VULNERABILITY:	Plant growth	NEW ENTRY?:	No
OWNER TYPE:	Private	CONTACT:	Nicola Brown 01904 601985
SITE NAME:	Castle Hill motte and bailey castle, High Bradfield,	Bradfield, Sheffield	
DESIGNATION:	Scheduled Monument	LIST ENTRY NUMBER:	1017612
CONDITION:	Generally satisfactory but with significant localised problems	TREND:	Declining
PRINCIPAL VULNERABILITY:	Animal burrowing - moderate	NEW ENTRY?:	No
OWNER TYPE:	Local authority	CONTACT:	Nicola Brown 01904 601985
SITE NAME:	Cowell Flat prehistoric field system, 350m south ea	ast of Mortimer Ho	ouse, Bradfield, Sheffield
DESIGNATION:	Scheduled Monument	LIST ENTRY NUMBER:	1017833
CONDITION:	Generally unsatisfactory with major localised problems	TREND:	Declining
PRINCIPAL VULNERABILITY:	Plant growth	NEW ENTRY?:	No
OWNER TYPE:	Local authority	CONTACT:	Nicola Brown 01904 601985

PRIORITY CATEGORIES

Immediate risk of further rapid deterioration or loss of fabric; no А

- Immediate risk of further rapid deterioration or loss of fabric; solution agreed but not yet В implemented. C Slow decay; no solution agreed.

use).

D Slow decay; solution agreed but F not yet implemented.
 E Under repair or in fair to good repair, but no user identified; or under threat of vacancy with no obvious new user (applicable only to buildings capable of beneficial use)

Repair scheme in progress and (where applicable) end use or user identified; or functionally redundant buildings with new use agreed but not yet implemented.

NOTE Last year's priority category is shown in brackets (otherwise, New Entry is noted).

- CA Conservation Area LB Listed Building LPA Local Planning Authon NP National Park RPG Registered Park and 0 SM Scheduled Monumen UA Unitary Authority WHS World Heritage Site Conservation Area Listed Building Local Planning Authority National Park Registered Park and Garden Scheduled Monument

LIST ENTRY NUMBER:

SITE NAME:

DESIGNATION:

CONDITION:

OCCUPANCY:

PRIORITY CATEGORY:

1314632

ROTHERHAM



Keppels Column, Admirals Crest, Thorpe Common Listed Building grade II*, RPG DESIGNATION: grade II*, CA CONDITION: Poor OCCUPANCY: N/A PRIORITY CATEGORY: D (D) OWNER TYPE: Local authority

> Camellia House, Wentworth Woodhouse, Wentworth

Listed Building grade II*, RPG

grade II*

Very bad

D (D)

Vacant/not in use

Monumental column built 1773 to 1780 to the design of John Carr of York. Now on the edge of Wentworth Woodhouse Estate and a landmark on the approach to Rotherham. Emergency repairs have been carried out to the viewing platform and stairwell, but there are significant structural cracks and stonework erosion. Historic England grant has supported project development and funding for repair has been identified.

Early C19 conservatory incorporating mid-C18 section to

rear, south-west of the house in the CI8 and CI9 gardens to Wentworth Woodhouse, which were remodelled by

Humphry Repton in the early 1790s. Now the property of

due to vandalism, and the roof and glazing are in very bad

the Wentworth Woodhouse Preservation Trust. The condition of the Camellia House has deteriorated, in part

condition. Urgent works have been carried out with

DCMS grant, managed by Historic England. Historic

England and National Lottery Heritage Fund grants are

Contact: Giles Proctor 01904 601981

© Historic England

© Historic England



SITE NAME:	Thorpe Salvin Old Hall (ruins of), Ladyfield Road, Thorpe Salvin	Gatehouse and imposing three-storey south facade of mid C16 stone-built mansion built by Henry Sanford (died 1582) standing in an open courtyard. The masonry is in		
DESIGNATION:	Scheduled Monument and Listed Buildings - 2 grade II*, CA	need of consolidation and some vegetation growth is present which needs to be managed.		
CONDITION:	Poor			
OCCUPANCY:	N/A			
PRIORITY CATEGORY:	C (C)			
OWNER TYPE:	Private			
LIST ENTRY NUMBER:	1004788 and 1286372; 1314668	Contact: John-Paul Walker 01904 601943		

IIIAUN	
A	2000

© Historic England



	OWNER TYPE: LIST ENTRY NUMBER:	Charity (heritage) 1286162	supporting project development, leading to repair and reuse. Contact: Giles Proctor 01904 601981
	SITE NAME:	Stable block and riding school, Wentworth Woodhouse, Wentworth	Monumental stable block and riding school, built in 1768 to the design of John Carr of York, to the north-west of the house. Now the property of the Wentworth Woodhouse
Dilling of	DESIGNATION:	Listed Building grade I, RPG grade II*	Preservation Trust. The roof coverings are deteriorating and there is erosion to the stonework, particularly inside the courtyard. The Riding School has been reroofed with
	CONDITION:	Poor	DCMS grant, managed by Historic England. Urgent works to the rest have been supported by Historic England grant.
	OCCUPANCY:	Part occupied/part in use	Project development leading to reuse, supported by
5	PRIORITY CATEGORY:	D (F)	Historic England and National Lottery Heritage Fund, is under way.
	OWNER TYPE:	Charity (heritage)	
	LIST ENTRY NUMBER:	1203779	Contact: Giles Proctor 01904 601981

© Historic England

PRIORITY CATEGORIES

Immediate risk of further rapid deterioration or loss of fabric; no

D

Е

- solution agreed. Immediate risk of further rapid В deterioration or loss of fabric; solution agreed but not yet implemented.
- C Slow decay; no solution agreed.
- Slow decay; solution agreed but F not yet implemented.
- Under repair or in fair to good repair, but no user identified; or under threat of vacancy with no obvious new user (applicable only to buildings capable of beneficial use)

Repair scheme in progress and (where applicable) end use or user identified; or functionally redundant buildings with new use agreed but not yet implemented.

NOTE Last year's priority category is shown in brackets (otherwise, New Entry is noted).

ABBREVIATIONS

WHS

- Conservation Area Listed Building CA
- LB I PA
- Local Planning Authority National Park NP
- RPG Registered Park and Garden Scheduled Monument
- SM ÍΙΑ
 - Unitary Authority World Heritage Site

HERITAGE AT RISK 2020 / NORTH EAST AND YORKSHIRE / ROTHERHAM

	SITE NAME:	Wentworth Woodhouse, Wentworth	One of the largest historic houses in England. Built for the 1st Marquess of Rockingham, the Baroque West Front in
	DESIGNATION:	Listed Building grade I, RPG grade II*	1725 -35 and the 606 foot wide Palladian East Front in 1734 - 50, the latter designed by Henry Flitcroft. The house was further enlarged by John Carr in 1782 - 84. The house
	CONDITION:	Poor	now belongs to the Wentworth Woodhouse Preservation Trust. North Wing in very bad condition and West Front
	OCCUPANCY:	Part occupied/part in use	in poor repair. The south wing has been reroofed, funded
	PRIORITY CATEGORY:	F (F)	by a DCMS grant managed by Historic England. Work is well advanced on the reroofing of the East Front, Central
	OWNER TYPE:	Charity (heritage)	Block, also DCMS funded.
© Historic England	LIST ENTRY NUMBER:	1132769	Contact: Giles Proctor 01904 601981

SITE NAME:	Kimberworth motte and bailey castle		
DESIGNATION:	Scheduled Monument	LIST ENTRY NUMBER:	1013469
CONDITION:	Generally unsatisfactory with major localised problems	TREND:	Declining
PRINCIPAL VULNERABILITY:	Dumping	NEW ENTRY?:	No
OWNER TYPE:	Private	CONTACT:	Nicola Brown 01904 601985
SITE NAME:	Roman Ridge: section 110yds (100m) long, 450yds	(410m) NNE of Kii	nberworth Park Farm
DESIGNATION:	Scheduled Monument	LIST ENTRY NUMBER:	1004835
CONDITION:	Generally satisfactory but with minor localised problems	TREND:	Declining
PRINCIPAL VULNERABILITY:	Scrub/tree growth	NEW ENTRY?:	No
OWNER TYPE:	Private	CONTACT:	Nicola Brown 01904 601985
SITE NAME:	Roman Ridge: section 400yds (370m) long from Hi	ll Top Lane to Little	e Common Lane
DESIGNATION:	Scheduled Monument	LIST ENTRY NUMBER:	1004808
CONDITION:	Generally satisfactory but with significant localised problems	TREND:	Declining
PRINCIPAL VULNERABILITY:	Visitor erosion - moderate	NEW ENTRY?:	No
OWNER TYPE:	Local authority	CONTACT:	Nicola Brown 01904 601985
SITE NAME:	Roman Ridge: section 400yds (370m) long in Wath	Wood	
DESIGNATION:	Scheduled Monument	LIST ENTRY NUMBER:	1004811
CONDITION:	Generally satisfactory but with significant localised problems	TREND:	Declining
PRINCIPAL VULNERABILITY:	Vehicle damage/erosion - moderate	NEW ENTRY?:	No
OWNER TYPE:	Local authority	CONTACT:	Nicola Brown 01904 601985
SITE NAME:	Roman Ridge: south east of Hill Top (section 700y	ds (660m) long, Me	adowhall Road to Hill Top)
DESIGNATION:	Scheduled Monument	LIST ENTRY NUMBER:	1004807
CONDITION:	Generally satisfactory but with significant localised problems	TREND:	Declining
PRINCIPAL VULNERABILITY:	Deterioration - in need of management	NEW ENTRY?:	No
OWNER TYPE:	Local authority	CONTACT:	Nicola Brown 01904 601985
SITE NAME:	Roman Ridge: section 400yds (370m) long south of	Abdy Farm, Bram	oton Bierlow
DESIGNATION:	Scheduled Monument	LIST ENTRY NUMBER:	1004810
CONDITION:	Generally unsatisfactory with major localised problems	TREND:	Declining
PRINCIPAL VULNERABILITY:	Arable clipping	NEW ENTRY?:	No

А

Immediate risk of further rapid deterioration or loss of fabric; no

Immediate risk of further rapid deterioration or loss of fabric; solution agreed but not yet В

implemented. C Slow decay; no solution agreed.

D Slow decay; solution agreed but F not yet implemented.
 E Under repair or in fair to good repair, but no user lidentified; or under threat of vacancy with no obvious new user (applicable only to buildings capable of beneficial use)

use).

Repair scheme in progress and (where applicable) end use or user identified; or functionally redundant buildings with new use agreed but not yet implemented.

NOTE Last year's priority category is shown in brackets (otherwise, New Entry is noted).

- CA Conservation Area LB Listed Building LPA Local Planning Authon NP National Park RPG Registered Park and 0 SM Scheduled Monumen UA Unitary Authority WHS World Heritage Site
 - Conservation Area Listed Building Local Planning Authority National Park Registered Park and Garden Scheduled Monument

HERITAGE AT RISK 2020 / NORTH EAST AND YORKSHIRE / ROTHERHAM / SHEFFIELD

SITE NAME:	Roman Ridge: section 500yds (460m) long, north	n of Dog Kennel Pond	l, Wentworth Park, Wentworth
DESIGNATION:	Scheduled Monument, RPG grade II*	LIST ENTRY NUMBER:	1004832
CONDITION:	Generally unsatisfactory with major localised problems	TREND:	Declining
PRINCIPAL VULNERABILITY:	Stock erosion - extensive	NEW ENTRY?:	No
OWNER TYPE:	Private	CONTACT:	Nicola Brown 01904 601985
SITE NAME:	Doncaster Road, Rotherham Town Centre		
DESIGNATION:	Conservation Area, 2 LBs	NEW ENTRY?:	No
CONDITION:	Very bad	TREND:	Deteriorating significantly
VULNERABILITY:	Low	CONTACT:	Jonathan Bell (LPA) 01709 823811
SITE NAME:	Rotherham Town Centre		
DESIGNATION:	Conservation Area, 19 LBs, part in SM	NEW ENTRY?:	No
CONDITION:	Very bad	TREND:	Improving significantly
VULNERABILITY:	Low	CONTACT:	Jonathan Bell (LPA) 01709 823811
SITE NAME:	Wales, Rotherham South		
DESIGNATION:	Conservation Area, 6 LBs	NEW ENTRY?:	No
CONDITION:	Poor	TREND:	Deteriorating
VULNERABILITY:	Low	CONTACT:	Jonathan Bell (LPA) 01709 823811

SHEFFIELD

	SITE NAME:	Beehive Works, Milton Street	Purpose-built cutlery works, constructed in phases
THE FARM	DESIGNATION:	Listed Building grade II*	between the late 1850s, or early 1860s, and c1890. Much of the site has been repaired and is now in use as offices,
THE REAL	CONDITION:	Poor	workshops and other commercial operations. The four- storey workshop range to the rear of the second courtyard
	OCCUPANCY:	Part occupied/part in use	is only partially occupied and its vacant upper floors are in
	PRIORITY CATEGORY:	D (D)	poor condition having suffered structural movement and water ingress over a prolonged period of time. A Project
田	OWNER TYPE:	Commercial company	Development Grant for Heritage at Risk was awarded by Historic England and accepted in 2018.
	LIST ENTRY NUMBER:	1271239	Contact: Giles Proctor 01904 601981
ngland			

Globe Works, Penistone Road

© Historic England



SITE NAME:

DESIGNATION:

CONDITION:

OCCUPANCY:

OWNER TYPE:

D

Е

PRIORITY CATEGORY:

LIST ENTRY NUMBER:

Listed Building grade II*, CA built cutlery and edge tool works retaining both its front display range and workshop ranges. It incorporates four Fair hand forges and the only known remaining example of urban back-to-back grinding hulls. The front range of this Part occupied/part in use complex is occupied and in good condition. Some of the D (C) rear ranges have recently been repaired and reoccupied. One range is still derelict and in poor condition, but a Private scheme of repair and conversion has been approved and is 1271128 about to be implemented.

© Historic England

· · · /	1
(These areas	

SITE NAME:	Park Hill, Talbot Street, Park Hill, Duke Street, Park Hill, south Street	1957-60 innovative flats development by the City Architect's Department under J L Womersley, designed by Jack Lynn and Ivor Smith, part of post-war slum clearance.
DESIGNATION:	Listed Building grade II*	Exposed concrete frame grid to elevations with brick infill panels. Combines I and 2 storey units with 'streets in the
CONDITION:	Poor	sky' deck access. Laid out in 4 cranked ranges to take advantage of the sunlight and views. Condition is poor and
OCCUPANCY:	Part occupied/part in use	at risk, with extensive concrete surface spalling and current
PRIORITY CATEGORY:	F (F)	vacancy of parts awaiting redevelopment. I of 5 phases completed, Phase 2 and 3 on site, Phase 4 current planning
OWNER TYPE:	Commercial company	application.
LIST ENTRY NUMBER:	1246881	Contact: John-Paul Walker 01904 601943

PRIORITY CATEGORIES

© Historic England

- Immediate risk of further rapid deterioration or loss of fabric; no А
- solution agreed. Immediate risk of further rapid deterioration or loss of fabric; В solution agreed but not yet implemented.
- C Slow decay; no solution agreed.
- Slow decay; solution agreed but F not yet implemented.
- Under repair or in fair to good repair, but no user identified; or under threat of vacancy with no obvious new user (applicable only to buildings capable of beneficial use).
- Repair scheme in progress and (where applicable) end use or user identified; or functionally redundant buildings with new use agreed but not yet implemented.
- NOTE Last year's priority category is shown in brackets (otherwise, New Entry is noted).

Contact: Giles Proctor 01904 601981

ABBREVIATIONS

Dating to 1825, with later C19 workshop ranges, this is

Sheffield's earliest known surviving example of a purpose-

- CA
- LB I PA
- Conservation Area Listed Building Local Planning Authority National Park NP

- RPG
- Registered Park and Garden Scheduled Monument SM
- UA Unitary Authority WHS World Heritage Site

HERITAGE AT RISK 2020 / NORTH	h east and yorkship	RE / SHEFFIELD	
	SITE NAME:	Bower Spring Cementation Furnace	Remains of two early C19 brick-built cementation furnaces, with parts of the cone-shaped superstructures
A REAL	DESIGNATION:	Scheduled Monument, CA	incorporated in a boundary wall. Very rare survivals of once common furnaces used for early methods of mass
	CONDITION:	Poor	producing steel.
	OCCUPANCY:	N/A	
	PRIORITY CATEGORY:	A (A)	
An observe and the	OWNER TYPE:	Charity (heritage)	
© Elden Minns and Co. Ltd	LIST ENTRY NUMBER:	1004795	Contact: Nicola Brown 01904 601985
	SITE NAME:	Leah's Yard, 20-22, Cambridge Street, Sheffield	Mid-C19 cutlery/silversmithing works, with late-C19 alterations. General decay, some fire damage. Use for
	DESIGNATION:	Listed Building grade II*, CA	shops and food/drink outlets proposed as part of a new retail quarter. The front elevation has been propped and
	CONDITION:	Poor	urgent works have been carried out. A scheme for full repair has been developed.
No. of Concession, Name	OCCUPANCY:	Vacant/not in use	
	PRIORITY CATEGORY:	D (D)	
	OWNER TYPE:	Local authority	
© Historic England	LIST ENTRY NUMBER:	1247012	Contact: Giles Proctor 01904 601981
- 199	SITE NAME:	Old Hall Farmhouse, Brightholmlee Lane, Bradfield	C15 yeoman house with cruck frame dating to 1484. The original timber framed dwelling was encased in local
	DESIGNATION:	Listed Building grade II*, CA	gritstone in C17 and a two-storey stone extension was added to the west of the original house. In late-C17 a stone
	CONDITION:	Very bad	parlour block was added to the east. The farmhouse is in very poor condition but has received Planning Permission
	OCCUPANCY:	Vacant/not in use	and Listed Building Consent for a scheme of repair and
Contraction of the	PRIORITY CATEGORY:	B (B)	conversion.
	OWNER TYPE:	Private	
© Historic England	LIST ENTRY NUMBER:	1132870	Contact: John-Paul Walker 01904 601943
	SITE NAME:	Loxley United Reformed Church, Loxley Road, Bradfield	Former United Reformed church of 1787, closed in 1994. The building was gutted by fire in August 2016 and is now a
	DESIGNATION:	Listed Building grade II*	shell. Works have been undertaken to stabilise the walls and to restrict access. Restoration and reuse is under
The state of the s	CONDITION:	Very bad	discussion.
	OCCUPANCY:	Vacant/not in use	
	PRIORITY CATEGORY:	A (A)	
	OWNER TYPE:	Private	
© Historic England	LIST ENTRY NUMBER:	1314565	Contact: Giles Proctor 01904 601981
	SITE NAME:	Seventh Day Adventist Church adjoining school and boundary wall, Andover Street	Gothic Revival Victorian chapel, now Seventh Day Adventist Church, dating to 1865 by William Hill of Leeds for the Methodist New Connexion and school dated 1862.
	DESIGNATION:	Listed Place of Worship grade II	Rock-faced stone with ashlar dressings and steep pitched gabled and hipped slate roofs with coped gables. Roofs and
	CONDITION:	Poor	rainwater goods in poor condition.
	PRIORITY CATEGORY:	C (C)	
	OWNER TYPE:	Religious organisation	
	LIST ENTRY NUMBER:	1246453	Contact: John-Paul Walker 01904 601943

© Historic England

PRIORITY CATEGORIES

- Immediate risk of further rapid deterioration or loss of fabric; no А
- Immediate risk of further rapid deterioration or loss of fabric; solution agreed but not yet В
- implemented. C Slow decay; no solution agreed.

 D Slow decay; solution agreed but F not yet implemented.
 E Under repair or in fair to good repair, but no user identified; or under threat of vacancy with no obvious new user (applicable only to buildings capable of beneficial use) use).

Repair scheme in progress and (where applicable) end use or user identified; or functionally redundant buildings with new use agreed but not yet implemented.

NOTE Last year's priority category is shown in brackets (otherwise, New Entry is noted).

- CA Conservation Area LB Listed Building LPA Local Planning Authon NP National Park RPG Registered Park and 0 SM Scheduled Monumen UA Unitary Authority WHS World Heritage Site Conservation Area Listed Building Local Planning Authority National Park Registered Park and Garden Scheduled Monument

	SITE NAME:	Church of St Mary, Howard Road, Sheffield	Parish church in the Gothic Revival style dating to 1869, with vestry added in 1928. High-level roof coverings and
	DESIGNATION:	Listed Place of Worship grade II	rainwater goods were repaired with grant offered under National Lottery Heritage Fund and Historic England's
LOIG	CONDITION:	Poor	former Repair Grants for Places of Worship scheme. North and south aisle roofs remain in poor condition. An
A - A -	PRIORITY CATEGORY:	C (C)	unsuccessful application to National Lottery Heritage
	OWNER TYPE:	Religious organisation	Fund's former Grants for Places of Worship scheme was made in 2017.
	LIST ENTRY NUMBER:	1270449	Contact: John-Paul Walker 01904 601943

© Historic England

Ne 1	SITE NAME:	Church of St Paul, Wordsworth Avenue, Sheffield	1960s church by Sir Basil Spence. Repairs carried out to body of church, but further extensive repair needed to the
	DESIGNATION:	Listed Place of Worship grade II*	concrete cloisters which extend from the front of the church. Some repairs, grant-aided under the National
	CONDITION:	Poor	Lottery Heritage Fund and Historic England's former Repair Grants for Places of Worship scheme, have been
THE	PRIORITY CATEGORY:	A (A)	completed, but more work is required.
	OWNER TYPE:	Religious organisation	
	LIST ENTRY NUMBER:	1376605	Contact: John-Paul Walker 01904 601943

© Historic England

SITE NAME:	Roman Ridge: section 600yds (550m) long betweer	i Jenkin Lane (now	Road) and Tylers Street
DESIGNATION:	Scheduled Monument	LIST ENTRY NUMBER:	1004806
CONDITION:	Generally unsatisfactory with major localised problems	TREND:	Declining
PRINCIPAL VULNERABILITY:	Visitor erosion - moderate	NEW ENTRY?:	No
OWNER TYPE:	Local authority	CONTACT:	Nicola Brown 01904 601985
SITE NAME:	Bower Spring cementation furnace		
DESIGNATION:	Scheduled Monument, CA	LIST ENTRY NUMBER:	1004795
CONDITION:	Generally unsatisfactory with major localised problems	TREND:	Declining
PRINCIPAL VULNERABILITY:	Deterioration - in need of management	NEW ENTRY?:	No
OWNER TYPE:	Charity (heritage)	CONTACT:	Nicola Brown 01904 601985
SITE NAME:	Little Matlock rolling mill immediately south and ea	st of Olive Terrace	e, Bradfield
DESIGNATION:	Scheduled Monument, LB grade II*	LIST ENTRY NUMBER:	1019857
CONDITION:	Generally unsatisfactory with major localised problems	TREND:	Declining
PRINCIPAL VULNERABILITY:	Other	NEW ENTRY?:	No
OWNER TYPE:	Private	CONTACT:	Nicola Brown 01904 601985
SITE NAME:	Handlands Romano-British settlement, 460m south	west of Woodsea	ts Farm, Ecclesfield
DESIGNATION:	Scheduled Monument	LIST ENTRY NUMBER:	1017835
CONDITION:	Generally satisfactory but with significant localised problems	TREND:	Declining
PRINCIPAL VULNERABILITY:	Visitor erosion - extensive	NEW ENTRY?:	No

PRIORITY CATEGORIES

Immediate risk of further rapid deterioration or loss of fabric; no А

- Immediate risk of further rapid deterioration or loss of fabric; solution agreed but not yet В
- implemented. C Slow decay; no solution agreed.

 D Slow decay; solution agreed but F not yet implemented.
 E Under repair or in fair to good repair, but no user identified; or under threat of vacancy with no obvious new user (applicable only to buildings capable of beneficial use) use).

Repair scheme in progress and (where applicable) end use or user identified; or functionally redundant buildings with new use agreed but not yet implemented.

NOTE Last year's priority category is shown in brackets (otherwise, New Entry is noted).

- CA Conservation Area LB Listed Building LPA Local Planning Authon NP National Park RPG Registered Park and 0 SM Scheduled Monumen UA Unitary Authority WHS World Heritage Site

 - Conservation Area Listed Building Local Planning Authority National Park Registered Park and Garden Scheduled Monument

SITE NAME:	Willow Garth m	oated site and fishpond, Ecclesfield		
DESIGNATION:	Scheduled Monu	ment, CA	LIST ENTRY NUMBER:	1012477
CONDITION:	Generally satisfac problems	tory but with significant localised	TREND:	Declining
PRINCIPAL VULNERABILITY:	Scrub/tree grow	th	NEW ENTRY ?:	No
OWNER TYPE:	Private		CONTACT:	Nicola Brown 01904 601985
SITE NAME:	Iron Age and Ro	man quern workings on Wharnclift	fe Rocks, Stocksbri	dge
DESIGNATION:	Scheduled Monu	ment	LIST ENTRY NUMBER:	1004802
CONDITION:	Generally unsatis problems	factory with major localised	TREND:	Declining
PRINCIPAL VULNERABILITY:	Bracken		NEW ENTRY?:	No
OWNER TYPE:	Government or a	igency	CONTACT:	Nicola Brown 01904 601985
	SITE NAME:	Oakes Park, Sheffield		asure grounds with early to mid-C18
	DESIGNATION:	Registered Park and Garden grade II, 9 LBs	from the early C	C19 terrace and parkland probably datin 19. Park and gardens compromised by ndition of park is poor and listed
	CONDITION:	Extensive significant problems	structures in very	poor condition.
The search of the second	VULNERABILITY:	High		
	TREND:	Declining		
	NEW ENTRY ?:	No		
) Historic England	OWNER TYPE:	Mixed, multiple owners		
-	LIST ENTRY NUMBER:	1001160	Contact: Chris M	1ayes 0191 269 1226
	SITE NAME:	Sheffield General Cemetery	Cemetery of 183	6 for Nonconformist burials designed by
	DESIGNATION:	Registered Park and Garden grade II*, 9 LBs, 2 CAs	Sheffield architect Samuel Worth with a chapel, catacol a cemetery office and a layout which makes dramatic us a quarried hillside site. Extended in 1846 for Anglican burials, laid out by Robert Marnock. Essential repairs to Anglican Chapel have been made. The Nonconformist Chapel is now in use as an events venue. Sheffield City	
I III	CONDITION:	Generally unsatisfactory with major localised problems		
	VULNERABILITY:	High	Council has been	awarded National Lottery Heritage
	TREND:	Improving	Funding for a ma	jor restoration of the cemetery.
	NEW ENTRY?:	No		
) Historic England	OWNER TYPE:	Local authority, multiple owners		
	LIST ENTRY NUMBER:	1001391	Contact: Chris M	1ayes 0191 269 1226
SITE NAME:	Furnace Hill. She	ffield		
	Furnace Hill, She Conservation Are		NEW ENTRY?:	Νο
DESIGNATION:	Conservation Are		NEW ENTRY?: TREND:	
DESIGNATION: CONDITION:				No Deteriorating significantly John Stonard (LPA) 0114 273 6202
DESIGNATION: CONDITION: VULNERABILITY:	Conservation Are Very bad	ea, 7 LBs, 2 SMs	TREND:	Deteriorating significantly
DESIGNATION: CONDITION: VULNERABILITY: SITE NAME:	Conservation Are Very bad Low	ea, 7 LBs, 2 SMs k	TREND:	Deteriorating significantly
SITE NAME: DESIGNATION: CONDITION: VULNERABILITY: SITE NAME: DESIGNATION: CONDITION:	Conservation Are Very bad Low Hillsborough Par	ea, 7 LBs, 2 SMs k	TREND: CONTACT:	Deteriorating significantly John Stonard (LPA) 0114 273 6202
DESIGNATION: CONDITION: VULNERABILITY: SITE NAME: DESIGNATION: CONDITION:	Conservation Are Very bad Low Hillsborough Par Conservation Are	ea, 7 LBs, 2 SMs k	TREND: CONTACT: NEW ENTRY?:	Deteriorating significantly John Stonard (LPA) 0114 273 6202 No
DESIGNATION: CONDITION: VULNERABILITY: SITE NAME: DESIGNATION:	Conservation Are Very bad Low Hillsborough Par Conservation Are Poor	ea, 7 LBs, 2 SMs k ea, 9 LBs	TREND: CONTACT: NEW ENTRY?: TREND:	Deteriorating significantly John Stonard (LPA) 0114 273 6202 No Deteriorating
DESIGNATION: CONDITION: VULNERABILITY: SITE NAME: DESIGNATION: CONDITION: VULNERABILITY:	Conservation Are Very bad Low Hillsborough Par Conservation Are Poor Low Sheffield General	ea, 7 LBs, 2 SMs k ea, 9 LBs	TREND: CONTACT: NEW ENTRY?: TREND:	Deteriorating significantly John Stonard (LPA) 0114 273 6202 No Deteriorating
DESIGNATION: CONDITION: VULNERABILITY: SITE NAME: DESIGNATION: CONDITION: VULNERABILITY: SITE NAME:	Conservation Are Very bad Low Hillsborough Par Conservation Are Poor Low Sheffield General	ea, 7 LBs, 2 SMs k ea, 9 LBs Cemetery	TREND: CONTACT: NEW ENTRY?: TREND: CONTACT:	Deteriorating significantly John Stonard (LPA) 0114 273 6202 No Deteriorating John Stonard (LPA) 0114 273 6202

PRIORITY CATEGORIES

Immediate risk of further rapid deterioration or loss of fabric; no А

Immediate risk of further rapid deterioration or loss of fabric; solution agreed but not yet В

implemented. C Slow decay; no solution agreed.

use).

D Slow decay; solution agreed but F not yet implemented.
 E Under repair or in fair to good repair, but no user lidentified; or under threat of vacancy with no obvious new user (applicable only to buildings capable of beneficial use)

Repair scheme in progress and (where applicable) end use or user identified; or functionally redundant buildings with new use agreed but not yet implemented.

NOTE Last year's priority category is shown in brackets (otherwise, New Entry is noted).

- CA Conservation Area LB Listed Building LPA Local Planning Authon NP National Park RPG Registered Park and 0 SM Scheduled Monumen UA Unitary Authority WHS World Heritage Site
- Conservation Area Listed Building Local Planning Authority National Park Registered Park and Garden Scheduled Monument

HERITAGE AT RISK 2020 / NORTH EAST AND YORKSHIRE / SHEFFIELD / BRADFORD

SITE NAME:	Well Meadow		
DESIGNATION:	Conservation Area, 7 LBs	NEW ENTRY?:	No
CONDITION:	Very bad	TREND:	Improving
VULNERABILITY:	Low	CONTACT:	John Stonard (LPA) 0114 273 6202

WEST YORKSHIRE

BRADFORD

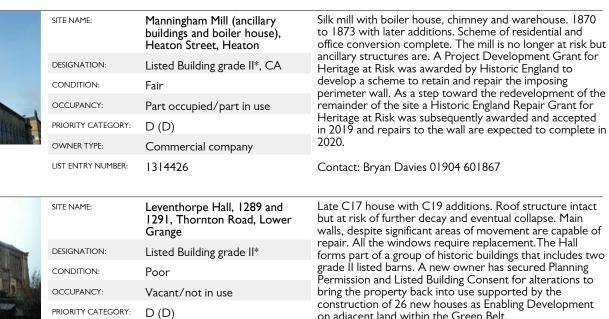


SITE NAME:	Feversham Street First School, Feversham Street	Gothic Revival style school of 1873 commissioned by the Bradford School Board in response to the 1870 Elementary
DESIGNATION:	Listed Building grade II*	Education Act and designed by Lockwood and Mawson. This school later became the first mixed Higher Elementary
CONDITION:	Poor	Board School in England. It closed as a school in 1993 and its condition has subsequently deteriorated. Roofs are in
OCCUPANCY:	Part occupied/part in use	very poor condition.
PRIORITY CATEGORY:	C (C)	
OWNER TYPE:	Private	
LIST ENTRY NUMBER:	1133162	Contact: John-Paul Walker 01904 601943
	DESIGNATION: CONDITION: OCCUPANCY: PRIORITY CATEGORY: OWNER TYPE:	Feversham StreetDESIGNATION:Listed Building grade II*CONDITION:PoorOCCUPANCY:Part occupied/part in usePRIORITY CATEGORY:C (C)OWNER TYPE:Private

© Historic England



© Historic England



© Historic England



	LIST ENTRY NUMBER:	1133692	Contact: John-Paul Walker 01904 601943
545	SITE NAME: Dalton Mills, all attached buildings and yard surface, Dalton Lane, Keighley		Worsted mill built between 1866 and 1877 for J&J Craven. The site comprises three multi-storey mills: Tower Mill (not at risk), Genappe Mill and New Mill. There are also
	DESIGNATION:	Listed Building grade II*	several ancillary buildings, an elaborate chimney and intact surviving machinery. The site was acquired by a new owner
1	CONDITION:	Poor	early in 2014 who began a programme of phased repair and refurbishment to create a mixed commercial
	OCCUPANCY:	Part occupied/part in use	development.
and a	PRIORITY CATEGORY:	C (C)	
	OWNER TYPE:	Private	
	LIST ENTRY NUMBER:	1134129	Contact: John-Paul Walker 01904 601943

© Historic England

PRIORITY CATEGORIES

- Immediate risk of further rapid deterioration or loss of fabric; no
- solution agreed. Immediate risk of further rapid В deterioration or loss of fabric; solution agreed but not yet implemented.
- С Slow decay; no solution agreed.
- Slow decay; solution agreed but $\ \ F$ not yet implemented.

D

Е

OWNER TYPE:

Commercial company

Under repair or in fair to good repair, but no user identified; or under threat of vacancy with no obvious new user (applicable only to buildings capable of beneficial use)

Repair scheme in progress and (where applicable) end use or user identified; or functionally redundant buildings with new use agreed but not yet implemented.

NOTE Last year's priority category is shown in brackets (otherwise, New Entry is noted).

on adjacent land within the Green Belt.

ABBREVIATIONS

- Conservation Area Listed Building
- LB I PA
- Local Planning Authority National Park NP
- Registered Park and Garden Scheduled Monument RPG
- SM ΪA

Unitary Authority World Heritage Site WHS

OWNER TYPE:

LIST ENTRY NUMBER:

		E / BIO (BI OND	
minin	SITE NAME:	Mill Building at Low Mills, Low Mill Lane, Keighley	Late C18. Early cotton mill, adjacent to supermarket and car park. Discussions underway with new owner regarding
	DESIGNATION:	Listed Building grade II*	potential reuse and development.
	CONDITION:	Very bad	
	OCCUPANCY:	Vacant/not in use	
State Production	PRIORITY CATEGORY:	A (A)	
	OWNER TYPE:	Commercial company	
Historic England	LIST ENTRY NUMBER:	1200162	Contact: Nicola Brown 01904 601985
-			
	SITE NAME:	Bradford Synagogue (Reform), Bowland Street	Synagogue of 1880 to 1881 in the Moorish revival style by Francis and Thomas Healey. The principal elevation is of
	DESIGNATION:	Listed Place of Worship grade II*	gold and red banded ashlar with bracketed eaves and an ornate pierced parapet. It has a central raised panel with a
	CONDITION:	Fair	Hebrew inscription beneath the cresting incorporating the Star of David. Repair works to the roofs and rainwater
	PRIORITY CATEGORY:	F (F)	goods were carried out in 2015 with funding from the
	OWNER TYPE:	Religious organisation	National Lottery Heritage Fund's former Grants for Place of Worship scheme. An outbreak of dry rot has been
	LIST ENTRY NUMBER:	1227613	treated and the building is being monitored to ensure that it does not recur.
Historic England			Contact: John-Paul Walker 01904 601943
Karta	SITE NAME:	Church of St Paul, Kirkgate	Commissioners' Church of 1823 to 1825 designed in the
	DESIGNATION:	Listed Place of Worship grade II	Perpendicular style by John Oates of Halifax. Roofs, rainwater goods, high-level masonry and glazing are all in
	CONDITION:	Fair	poor condition. Repair works to the south slope of the nave were carried out in 2015 with funding from the
55A	PRIORITY CATEGORY:	C (C)	National Lottery Heritage Fund's former Grants for Place
	OWNER TYPE:	Religious organisation	of Worship scheme. A second National Lottery Heritage

Religious organisation

1133546

© Historic England

SITE NAME: Church of St John, Wakefield Dating to 1842, this church was built at the expense of the Bowling Iron Company. The architects, RH and S Sharpe of Road York, were assisted by Fred Stott, works engineer at the DESIGNATION: Listed Place of Worship grade II Bowling Foundry, as its construction made extensive use of iron. Roof coverings, rainwater goods and cast iron CONDITION: Poor windows are in poor condition. PRIORITY CATEGORY: C (C) OWNER TYPE: Religious organisation LIST ENTRY NUMBER: Contact: John-Paul Walker 01904 601943 1314137

© Historic England



SITE NAME:	Church of St Saviour, Ings Way, Fairweather Green	Church of 1966 with attached hall of 1971, both designed by architect George Pace. Characterised by asymmetric
DESIGNATION:	Listed Place of Worship grade II	arrangement of roofs, exposed structure and juxtaposition of materials, this is a complete and largely unaltered
CONDITION:	Poor	example of Pace's work. The asphalt roof and windows are in very poor condition. Repair works to the roof were
PRIORITY CATEGORY:	C (C)	carried out in 2016 with funding from the National Lottery
OWNER TYPE:	Religious organisation	Heritage Fund's former Grants for Places of Worship scheme. A further phase of work is required to repair the
LIST ENTRY NUMBER:	1392312	windows.
		Contact: John-Paul Walker 01904 601943

© Historic England

PRIORITY CATEGORIES

- Immediate risk of further rapid deterioration or loss of fabric; no А
- solution agreed. Immediate risk of further rapid В deterioration or loss of fabric; solution agreed but not yet implemented.
- C Slow decay; no solution agreed.
- Slow decay; solution agreed but F not yet implemented.

D

Е

Under repair or in fair to good repair, but no user identified; or under threat of vacancy with no obvious new user (applicable only to buildings capable of beneficial use).

Repair scheme in progress and (where applicable) end use or user identified; or functionally redundant buildings with new use agreed but not yet implemented.

NOTE Last year's priority category is shown in brackets (otherwise, New Entry is noted).

ABBREVIATIONS

Fund grant was accepted in 2017 and repairs to the north slope of the nave were completed in 2018. A final phase of

work to repair the chancel is still required. Contact: Giles Proctor 01904 601981

- CA
- LB LPA
- Conservation Area Listed Building Local Planning Authority National Park NP
- RPG
- Registered Park and Garden Scheduled Monument SM
- UA Unitary Authority WHS World Heritage Site

TACE AT DICK 2020 (NODTH FACT AND YODKCHIDE (DDADEODD

HERITAGE AT RISK 2020 / NORTH	HEAST AND YORKSHIR	E / BRADFORD	
	SITE NAME:	Church of St Paul and St Jude, Church Street	Large church with prominent spire and crossing tower dating from 1847 to 1848 by architects Mallinson and
	DESIGNATION:	Listed Place of Worship grade II, CA	Healy. Roofs are in poor condition. Repairs were carried out in 2016 to the tower and spire and the chancel and north transept roofs with funding from the National
	CONDITION:	Poor	Lottery Heritage Fund's former Grants for Places of Worship scheme. Further phases of repair are required to
	PRIORITY CATEGORY:	C (C)	put the roofs of the nave, south transept, choir vestry and
	OWNER TYPE:	Religious organisation	aisles into good condition. Unsuccessful applications to the National Lottery Heritage Fund have been made for the
	LIST ENTRY NUMBER:	1133216	outstanding repairs.
© Historic England			Contact: John-Paul Walker 01904 601943
	SITE NAME:	Church of St James, Haworth Road Crossroads, Haworth, Cross Roads and Stanbury	Parish church of 1909 to 1910 designed by JB Bailey & Son of Keighley. The building comprises nave with north and south aisles; chancel with organ chamber, vestry and
	DESIGNATION:	Listed Place of Worship grade II	sacristy and a north west porch which was to have formed the lowest stage of a tower that was never built. Aisle
	CONDITION:	Poor	windows incorporate modern stained glass. Aisle roofs, rainwater goods and clerestory windows were repaired in
	PRIORITY CATEGORY:	C (C)	2016 with funding from the National Lottery Heritage
A CONTRACTOR OF THE OWNER OWNER OF THE OWNER OWNE OWNER OWNE	OWNER TYPE:	Religious organisation	Fund's former Grants for Places of Worship scheme. High- level roofs have subsequently deteriorated and require a
	LIST ENTRY NUMBER:	1266785	further phase of repair.
© Historic England			Contact: John-Paul Walker 01904 601943
Sec.	SITE NAME:	Church of St Stephen, Donisthorpe Street, Trident	Victorian city church. All roofs were in poor condition leading to extensive water penetration and timber decay
a second a second	DESIGNATION:	Listed Place of Worship grade II	throughout the church. Grant-aided repair works to the north, east and south elevations have now been completed
	CONDITION:	Fair	with funding from both the National Lottery Heritage Fund and Historic England's former Repair Grants for Places of
- Martin -	PRIORITY CATEGORY:	C (C)	Worship scheme and National Lottery Heritage Fund's
	OWNER TYPE:	Religious organisation	former Grants for Places of Worship scheme. Internal repairs including the installation of a new heating system
	LIST ENTRY NUMBER:	33 74	have recently been undertaken. Repairs to the west elevation and tower are still required.
© Historic England			Contact: John-Paul Walker 01904 601943

SITE NAME:	Twelve Apostles stone circle, Burley Moor, Burley		
DESIGNATION:	Scheduled Monument	LIST ENTRY NUMBER:	1011763
CONDITION:	Generally unsatisfactory with major localised problems	TREND:	Declining
PRINCIPAL VULNERABILITY:	Visitor erosion - extensive	NEW ENTRY?:	No
OWNER TYPE:	Private	CONTACT:	Nicola Brown 01904 601985
SITE NAME:	Late prehistoric enclosed settlement known as Cat	stones Ring on Cat	stones Hill, Cullingworth
SITE NAME: DESIGNATION:	Late prehistoric enclosed settlement known as Cat Scheduled Monument	stones Ring on Cat LIST ENTRY NUMBER:	stones Hill, Cullingworth
		Ŭ	
DESIGNATION:	Scheduled Monument Generally unsatisfactory with major localised	LIST ENTRY NUMBER:	1018240

PRIORITY CATEGORIES

Immediate risk of further rapid deterioration or loss of fabric; no А

- B Immediate risk of further rapid deterioration or loss of fabric; solution agreed.
 C Slow decay; no solution agreed.

 D Slow decay; solution agreed but F not yet implemented.
 E Under repair or in fair to good repair, but no user identified; or under threat of vacancy with no obvious new user (applicable only to buildings capable of beneficial use) use).

Repair scheme in progress and (where applicable) end use or user identified; or functionally redundant buildings with new use agreed but not yet implemented.

NOTE Last year's priority category is shown in brackets (otherwise, New Entry is noted).

- CA Conservation Area LB Listed Building LPA Local Planning Authon NP National Park RPG Registered Park and 0 SM Scheduled Monumen UA Unitary Authority WHS World Heritage Site
 - Conservation Area Listed Building Local Planning Authority National Park Registered Park and Garden Scheduled Monument

© Historic England	SITE NAME:	Whinburn, Keighley	Gardens and pleasure grounds belonging to Whinburn
	DESIGNATION:	Registered Park and Garden grade II, 3 LBs	Lodge partly laid out c1897 with additional formal landscaping and features dating from 1912 to 1938, with some design work in the latter period by TH Mawson and
	CONDITION:	Generally unsatisfactory with major localised problems	Son. The gardens are overgrown and its buildings and structures are in need of repair. The house has fine Edwardian interiors. The property is currently for sale.
	VULNERABILITY:	High	Edwardiaminteriors. The property is currently for sale.
	TREND:	Declining	
	NEW ENTRY?:	No	
	OWNER TYPE:	Private	
	LIST ENTRY NUMBER:	1001643	Contact: Chris Mayes 0191 269 1226

Base Name Conservation Area, 15 LBs New ENTRY: No CONDITION: Poor INEND: Deteriorating CONDITION: Poor INEND: Jon Ackroyd (LPA) 01274 433952 THE NAME Devonshire Park and Cliffe Castle, Keighley, Keighley, Mo DEVIDENTION: Conservation Area, 10 LBs New ENTRY: No DEVIDENTION: Poor TREND: Deteriorating CONDITION: Poor TREND: Deteriorating CONDITION: Poor TREND: Deteriorating CONDITION: Poor CONTACT: Jon Ackroyd (LPA) 01274 433952 THE NAME: Great Horton CONTACT: Jon Ackroyd (LPA) 01274 433952 CONDITION: Very bad TREND: Deteriorating AULIERABILITY: Low CONTACT: Jon Ackroyd (LPA) 01274 433952 THE NAME: Heaton Estates NEW ENTRY: No CONDITION: Poor REND: Deteriorating CONDITION: Poor REND: Deteriorating CONTACT: Jon A				
CONDITION:PoorTREND:DeterioratingAULTREARDELTY:LowCONTACT:Jon Ackroyd (LPA) 01274 433952TREAME:Devonshire Park and Cliffe Castle, Keighley, KeightNew ENTRY:NoSEGENATION:Conservation Area, 10 LBsNEW ENTRY:NoSCONDITION.PoorTREND:DeterioratingAULTREARDELTY:LowCONTACT:Jon Ackroyd (LPA) 01274 433952TRENDE:Gract HortonCONTACT:Jon Ackroyd (LPA) 01274 433952TRENDE:Conservation Area, 43 LBs, part in RPG grade IINEW ENTRY:NoCONDITION:Conservation Area, 43 LBs, part in RPG grade IINEW ENTRY:NoCONDITION:Conservation Area, 43 LBs, part in RPG grade IINEW ENTRY:NoCONDITION:Conservation Area, 8 LBsNEW ENTRY:NoCONDITION:LowCONTACT:Jon Ackroyd (LPA) 01274 433952TRENDE:Conservation Area, 8 LBsNEW ENTRY:NoCONDITION:LowCONTACT:Jon Ackroyd (LPA) 01274 433952TRENDE:LowCONTACT:Jon Ackroyd (LPA) 01274 433952TR	SITE NAME:	Apsley Crescent, Manningham, Bradford		
Number and the second of the second	DESIGNATION:	Conservation Area, 15 LBs	NEW ENTRY?:	No
ITTE NAME: Devonshire Park and Cliffe Castle, Keighley, Keighley	CONDITION:	Poor	TREND:	Deteriorating
DesignationConservation Area, 10 LBsNew ENTRY:NoCONDITION:PoorTREND:DeterioratingAULNERABILITY:LowCONTACT:Jon Ackroyd (LPA) 01274 433952HTE NAME:Great HortonConservation Area, 43 LBs, part in RPG grade IINEW ENTRY:NoDESIGNATION:Conservation Area, 43 LBs, part in RPG grade IINEW ENTRY:NoCONTACT:Jon Ackroyd (LPA) 01274 433952AULNERABILITY:LowCONTACT:Jon Ackroyd (LPA) 01274 433952CONTACT:Jon Ackroyd (LPA) 01274 433952AULNERABILITY:LowCONTACT:Jon Ackroyd (LPA) 01274 433952CONTACT:Jon Ackroyd (LPA) 01274 433952DeterioratingAULNERABILITY:LowCONTACT:Jon Ackroyd (LPA) 01274 433952AULNERABILITY:LowCONTACT:Jon Ackroyd (LPA) 01274 433952	VULNERABILITY:	Low	CONTACT:	Jon Ackroyd (LPA) 01274 433952
CONDITION:PoorTREND:DeterioratingNUMBAGEUTY:LowCONTACT:Jon Ackroyd (LPA) 01274 433952ATTE NAME:Great HortonNEW ENTRY:NoDESIGNATION:Conservation Area, 43 LBS, part in RPG grade IINEW ENTRY:NoDESIGNATION:Conservation Area, 43 LBS, part in RPG grade IINEW ENTRY:NoCONDITION:LowCONTACT:Jon Ackroyd (LPA) 01274 433952THE NAME:Heaton EstatesSetSignationNEW ENTRY:NoCONDITION:Conservation Area, 8 LBSNEW ENTRY:NoCONDITION:PoorTREND:DeterioratingCONDITION:PoorCoNTACT:Jon Ackroyd (LPA) 01274 433952CONDITION:Conservation Area, 8 LBSNEW ENTRY:NoCONDITION:PoorCoNTACT:Jon Ackroyd (LPA) 01274 433952CONDITION:Conservation Area, 35 LBSNEW ENTRY:NoCONDITION:Conservation Area, 35 LBSNEW ENTRY:NoCONDITION:Conservation Area, 35 LBSNEW ENTRY:NoCONDITION:Conservation Area, 60 LBSNEW ENTRY:NoCONDITION:Conservation Area, 60 LBSNEW ENTRY:NoCONDITION:LowContact:Jon Ackroyd (LPA) 01274 433952CONDITION:Conservation Area, 60 LBSNEW ENTRY:NoCONDITION:LowContact:Jon Ackroyd (LPA) 01274 433952CONDITION:Conservation Area, 12 LBS, part in RPG grade IINEW ENTRY:NoCONDITION:Conservation Are	SITE NAME:	Devonshire Park and Cliffe Castle, Keighley, Keigh	nley	
NUMERABILITY: Low CONTACT: Jon Ackroyd (LPA) 01274 433952 ITE NAME: Great Horton NEW ENTRY: No Designation: Conservation Area, 43 LBs, part in RPG grade II NEW ENTRY: No DESIGNATION: Conservation Area, 43 LBs, part in RPG grade II NEW ENTRY: No DOUDTION: Very bad TEEND: Deteriorating JUIN RABILITY: Low CONTACT: Jon Ackroyd (LPA) 01274 433952 ITE NAME: Heaton Estates CONTACT: Jon Ackroyd (LPA) 01274 433952 ITE NAME: Conservation Area, 8 LBs NEW ENTRY: No DODOTION: Poor TEEND: Deteriorating DODITION: Low CONTACT: Jon Ackroyd (LPA) 01274 433952 ITE NAME: Low CONTACT: No CONDITION: Conservation Area, 35 LBs NEW ENTRY: No CONDITION: Very bad TEEND: Deteriorating CONDITION: Conservation Area, 60 LBs NEW ENTRY: No CONTACT: Jon Ackroyd (LPA) 01274 433952 Deteriorating<	DESIGNATION:	Conservation Area, 10 LBs	NEW ENTRY?:	No
ITTE NAME: Great Horton DESIGNATION: Conservation Area, 43 LBs, part in RPG grade II New ENTRY: No CONDITION: Very bad TREND: Deteriorating VULNERABILITY: Low CONTACT: Jon Ackroyd (LPA) 01274 433952 ITTE NAME: Heaton Estates Sonservation Area, 8 LBs NEW ENTRY: No DESIGNATION: Conservation Area, 8 LBs NEW ENTRY: No CONDITION: Poor TREND: Deteriorating CONDITION: Poor TREND: Deteriorating CONDITION: Poor CONTACT: Jon Ackroyd (LPA) 01274 433952 ITTE NAME: Idle and The Green Sonservation Area, 35 LBs NEW ENTRY: No DEDITION: Very bad TREND: Deteriorating OUNTRABILITY: Low CONTACT: Jon Ackroyd (LPA) 01274 433952 UNERABILITY: Low CONTACT: Jon Ackroyd (LPA) 01274 433952 UNINERABILITY: Low CONTACT: Jon Ackroyd (LPA) 01274 433952 UNINERABILITY: Low CONTACT:	CONDITION:	Poor	TREND:	Deteriorating
Designation: Conservation Area, 43 LBs, part in RPG grade II NEW ENTRY?: No Deteriorating Very bad TREND: Deteriorating JULINERABILITY: Low CONTACT: Jon Ackroyd (LPA) 01274 433952 VIET NAME: Heaton Estates Very ENTRY?: No DESIGNATION: Conservation Area, 8 LBs NEW ENTRY?: No 20000TION: Poor TREND: Deteriorating 20100TION: Poor TREND: Deteriorating 20100TION: Poor CONTACT: Jon Ackroyd (LPA) 01274 433952 20100TION: Conservation Area, 8 LBs NEW ENTRY?: No 20100TION: Poor CONTACT: Jon Ackroyd (LPA) 01274 433952 20100TION: Conservation Area, 35 LBs NEW ENTRY?: No 20100TION: Conservation Area, 35 LBs NEW ENTRY?: Jon Ackroyd (LPA) 01274 433952 20100TION: Very bad TREND: Deteriorating 20100TION: Conservation Area, 60 LBs NEW ENTRY?: No 20100TION: Poor TREND: Deteriorating 20100TION: Conservation Area, 60 LBs	VULNERABILITY:	Low	CONTACT:	Jon Ackroyd (LPA) 01274 433952
CONDITION:Very badTREND:DeterioratingAULREARBILITY:LowCONTACT:Jon Ackroyd (LPA) 01274 433952HITE NAME:Heaton EstatesNoCONDITION:Conservation Area, 8 LBsNEW ENTRY:NoCONDITION:PoorTREND:DeterioratingCONDITION:PoorCONTACT:Jon Ackroyd (LPA) 01274 433952MUNERABILITY:LowCONTACT:Jon Ackroyd (LPA) 01274 433952CONDITION:Conservation Area, 35 LBsNEW ENTRY:NoCONDITION:Conservation Area, 35 LBsNEW ENTRY:NoCONDITION:Very badTREND:DeterioratingCONTACT:Uservation Area, 60 LBsNEW ENTRY:NoCONDITION:PoorREND:DeterioratingCONTACT:PoorREND:DeterioratingCONTACT:PoorREND:DeterioratingCONDITION:PoorREND:DeterioratingCONTACT:PoorREND:DeterioratingCONTACT:PoorREND:DeterioratingCONTACT:PoorREND:DeterioratingCONTACT:PoorREND:DeterioratingCONTACT:PoorREND:NoCONTACT:PoorREND:NoCONTACT:PoorREND:NoCONTACT:PoorREND:NoCONTACT:PoorREND:NoCONTACT:PoorREND:NoCONTACT:PoorREND:NoCONTACT: <t< td=""><td>SITE NAME:</td><td>Great Horton</td><td></td><td></td></t<>	SITE NAME:	Great Horton		
Low CONTACT: Jon Ackroyd (LPA) 01274 433952 INTE NAME: Heaton Estates New ENTRY: No DESIGNATION: Conservation Area, 8 LBs NEW ENTRY: No CONDITION: Poor TREND: Deteriorating CONTACT: Jon Ackroyd (LPA) 01274 433952 CONDITION: Poor TREND: Deteriorating CONTACT: Jon Ackroyd (LPA) 01274 433952 C	DESIGNATION:	Conservation Area, 43 LBs, part in RPG grade II	NEW ENTRY?:	No
Intername: Heaton Estates New ENTRY: No Conservation Area, 8 LBs New ENTRY: No Contrition: Poor TREND: Deteriorating AULNERABILITY: Low Conservation Area, 35 LBs Conservation Area, 35 LBs New ENTRY: No Constraints Very bad TREND: Deteriorating VUNERABILITY: Very bad TREND: Deteriorating Contract: Jon Ackroyd (LPA) 01274 433952 Constraints Very bad TREND: Deteriorating Contract: Jon Ackroyd (LPA) 01274 433952 Conservation Area, 35 LBs New ENTRY: No Deteriorating Contract: Jon Ackroyd (LPA) 01274 433952 Conservation Area, 60 LBs New ENTRY: No Conservation Area, 60 LBs New ENTRY: No Constract: Jon Ackroyd (LPA) 01274 433952 Conservation Area, 60 LBs New ENTRY: No Constract: Jon Ackroyd (LPA) 01274 433952 Conservation Area, 60 LBs New ENTRY: No Conservation Area, 12 LBs, part in RPG grade II New ENTRY: No Conservation Area, 12 LBs, part in RPG grade II New ENTRY: No Conservation Area, 12 LBs, part in RPG grade II New ENTRY: No Conservation Area, 12 LBs, part in RPG grade II New ENTRY: No Conservation Area, 12 LBs, part in RPG grade II New ENTRY: No Conservation Area, 12 LBs, part in RPG grade II New ENTRY: No Conservation Area, 12 LBs, part in RPG grade II New ENTRY: No Conservation Area, 12 LBs, part in RPG grade II New ENTRY: No Conservation Area, 12 LBs, part in RPG grade II New ENTRY: No Conservation Area, 12 LBs, part in RPG grade II New ENTRY: No Conservation Area, 12 LBs, part in RPG grade II New ENTRY: No Conservation Area, 12 LBs, part in RPG grade II New ENTRY: No Conservation Area, 12 LBs, part in RPG grade II New ENTRY: No Conservation Area, 12 LBs, part in RPG grade II New ENTRY: No Conservation Area, 12 LBs,	CONDITION:	Very bad	TREND:	Deteriorating
Designation Conservation Area, 8 LBs NEW ENTRY: No Designation: Poor TREND: Deteriorating ZONDITION: Poor CONTACT: Jon Ackroyd (LPA) 01274 433952 ZULNERABILITY: Low CONTACT: Jon Ackroyd (LPA) 01274 433952 ZULNERABILITY: Idle and The Green Very bad NEW ENTRY: No ZONDITION: Conservation Area, 35 LBs NEW ENTRY: No Deteriorating ZONDITION: Very bad TREND: Deteriorating ZONDITION: Low CONTACT: Jon Ackroyd (LPA) 01274 433952 ZULNERABILITY: Low CONTACT: No ZONDITION: Very bad TREND: Deteriorating ZULNERABILITY: Little Horton Lane, Bradford, Trident Very Entry?: No ZONDITION: Conservation Area, 60 LBs NEW ENTRY?: No ZONDITION: Poor Contact: Jon Ackroyd (LPA) 01274 433952 ZULNERABILITY: Low Contact: Jon Ackroyd (LPA) 01274 433952 ZULNERABILITY: Low	VULNERABILITY:	Low	CONTACT:	Jon Ackroyd (LPA) 01274 433952
CONDITION: Poor TREND: Deteriorating AULINERABILITY: Low CONTACT: Jon Ackroyd (LPA) 01274 433952 ATTE NAME: Idle and The Green Very bad NEW ENTRY: No CONDITION: Conservation Area, 35 LBs NEW ENTRY: Deteriorating CONDITION: Very bad TREND: Deteriorating CONTACT: Low CONTACT: Jon Ackroyd (LPA) 01274 433952 CONDITION: Very bad TREND: Deteriorating VULNERABILITY: Low CONTACT: Jon Ackroyd (LPA) 01274 433952 CONTACT: Conservation Area, 60 LBs NEW ENTRY: No CONDITION: Poor TREND: Deteriorating CONDITION: Poor TREND: Deteriorating CONDITION: Poor TREND: Deteriorating CONDITION: Poor TREND: Deteriorating CONTACT: UP Poor TREND: Deteriorating CONTACT: Poor TREND: Deteriorating CONTACT: Poor TREND: Poor CONTACT: Poor	SITE NAME:	Heaton Estates		
Index Description Description VULNERABILITY: Low CONTACT: Jon Ackroyd (LPA) 01274 433952 ATE NAME: Idle and The Green NEW ENTRY?: No DESIGNATION: Conservation Area, 35 LBs NEW ENTRY?: No CONDITION: Very bad TREND: Deteriorating VULNERABILITY: Low CONTACT: Jon Ackroyd (LPA) 01274 433952 VILNERABILITY: Little Horton Lane, Bradford, Trident No CONDITION: Poor TREND: Deteriorating CONDITION: Poor TREND: Deteriorating VULNERABILITY: Low CONTACT: Jon Ackroyd (LPA) 01274 433952 CONDITION: Poor TREND: Deteriorating VULNERABILITY: Low CONTACT: Jon Ackroyd (LPA) 01274 433952 CONDITION: North Park Road TREND: No	DESIGNATION:	Conservation Area, 8 LBs	NEW ENTRY?:	No
ATTE NAME: Idle and The Green DESIGNATION: Conservation Area, 35 LBs NEW ENTRY?: No CONDITION: Very bad TREND: Deteriorating VULNERABILITY: Low CONTACT: Jon Ackroyd (LPA) 01274 433952 ATTE NAME: Little Horton Lane, Bradford, Trident Conservation Area, 60 LBs New ENTRY?: No CONDITION: Poor TREND: Deteriorating VULNERABILITY: Low Conservation Area, 60 LBs NEW ENTRY?: No CONDITION: Poor TREND: Deteriorating CONTACT: Jon Ackroyd (LPA) 01274 433952 CONTACT: Jon Ackroyd (LPA) 01274 433952 CONDITION: Poor TREND: Deteriorating AULNERABILITY: Low CONTACT: Jon Ackroyd (LPA) 01274 433952 AULNERABILITY: Low CONTACT: Jon Ackroyd (LPA) 01274 433952 AULNERABILITY: North Park Road TREND: No DESIGNATION: Conservation Area, 12 LBs, part in RPG grade II NEW ENTRY?: No CONDITION: Very bad TREND: Deteriorating	CONDITION:	Poor	TREND:	Deteriorating
Design attion Conservation Area, 35 LBs NEW ENTRY: No CONDITION: Very bad TREND: Deteriorating VULNERABILITY: Low CONTACT: Jon Ackroyd (LPA) 01274 433952 ATE NAME: Little Horton Lane, Bradford, Trident Conservation Area, 60 LBs NEW ENTRY: No CONDITION: Conservation Area, 60 LBs NEW ENTRY: No CONDITION: Poor TREND: Deteriorating CONDITION: Poor CONTACT: Jon Ackroyd (LPA) 01274 433952 CONDITION: Conservation Area, 60 LBs NEW ENTRY: No CONDITION: Poor CONTACT: Deteriorating CONDITION: North Park Road CONTACT: Jon Ackroyd (LPA) 01274 433952 CONDITION: North Park Road CONTACT: Jon Ackroyd (LPA) 01274 433952 CONDITION: Conservation Area, 12 LBs, part in RPG grade II NEW ENTRY: No CONDITION: Very bad TREND: Deteriorating	VULNERABILITY:	Low	CONTACT:	Jon Ackroyd (LPA) 01274 433952
CONDITION: Very bad TREND: Deteriorating AULNERABILITY: Low CONTACT: Jon Ackroyd (LPA) 01274 433952 AULNERABILITY: Little Horton Lane, Bradford, Trident Very bad New ENTRY?: No AULNERABILITY: Conservation Area, 60 LBs NEW ENTRY?: No CONDITION: Poor TREND: Deteriorating AULNERABILITY: Low CONTACT: Jon Ackroyd (LPA) 01274 433952 AULNERABILITY: Conservation Area, 60 LBs NEW ENTRY?: No AULNERABILITY: Low CONTACT: Jon Ackroyd (LPA) 01274 433952 AULNERABILITY: North Park Road Very bad New ENTRY? No AULNERABILITY: Conservation Area, 12 LBs, part in RPG grade II NEW ENTRY? No CONDITION: Very bad TREND: Deteriorating	SITE NAME:	Idle and The Green		
AULINERABILITY: Low CONTACT: Jon Ackroyd (LPA) 01274 433952 ATTE NAME: Little Horton Lane, Bradford, Trident	DESIGNATION:	Conservation Area, 35 LBs	NEW ENTRY?:	No
Little Horton Lane, Bradford, Trident No Designation: Conservation Area, 60 LBs NEW ENTRY?: No CONDITION: Poor TREND: Deteriorating AULINERABILITY: Low CONTACT: Jon Ackroyd (LPA) 01274 433952 ITE NAME: North Park Road VEW ENTRY?: No Designation: Conservation Area, 12 LBs, part in RPG grade II NEW ENTRY?: No CONDITION: Very bad TREND: Deteriorating	CONDITION:	Very bad	TREND:	Deteriorating
Designation: Conservation Area, 60 LBs NEW ENTRY?: No CONDITION: Poor TREND: Deteriorating VULNERABILITY: Low CONTACT: Jon Ackroyd (LPA) 01274 433952 Intename: North Park Road Very bad New ENTRY?: No	VULNERABILITY:	Low	CONTACT:	Jon Ackroyd (LPA) 01274 433952
CONDITION: Poor TREND: Deteriorating //ULNERABILITY: Low CONTACT: Jon Ackroyd (LPA) 01274 433952 //ULNERABILITY: North Park Road CONTACT: No //ULNERABILITY: Conservation Area, 12 LBs, part in RPG grade II NEW ENTRY?: No //ULNERABILITY: Very bad TREND: Deteriorating	SITE NAME:	Little Horton Lane, Bradford, Trident		
VULNERABILITY: Low CONTACT: Jon Ackroyd (LPA) 01274 433952 WITE NAME: North Park Road Voltating Designation: Conservation Area, 12 LBs, part in RPG grade II NEW ENTRY?: No CONDITION: Very bad TREND: Deteriorating	DESIGNATION:	Conservation Area, 60 LBs	NEW ENTRY?:	No
North Park Road Designation: Conservation Area, 12 LBs, part in RPG grade II NEW ENTRY?: No Condition: Very bad TREND: Deteriorating	CONDITION:	Poor	TREND:	Deteriorating
DESIGNATION: Conservation Area, 12 LBs, part in RPG grade II NEW ENTRY?: No CONDITION: Very bad TREND: Deteriorating	VULNERABILITY:	Low	CONTACT:	Jon Ackroyd (LPA) 01274 433952
CONDITION: Very bad TREND: Deteriorating	SITE NAME:	North Park Road		
	DESIGNATION:	Conservation Area, 12 LBs, part in RPG grade II	NEW ENTRY ?:	No
/ULNERABILITY: Low CONTACT: Jon Ackroyd (LPA) 01274 433952	CONDITION:	Very bad	TREND:	Deteriorating
	/ULNERABILITY:	Low	CONTACT:	Jon Ackroyd (LPA) 01274 433952

PRIORITY CATEGORIES

Immediate risk of further rapid deterioration or loss of fabric; no А

- Immediate risk of further rapid deterioration or loss of fabric; solution agreed but not yet В
- implemented. C Slow decay; no solution agreed.

 D Slow decay; solution agreed but F not yet implemented.
 E Under repair or in fair to good repair, but no user identified; or under threat of vacancy with no obvious new user (applicable only to buildings capable of beneficial use) use).

Repair scheme in progress and (where applicable) end use or user identified; or functionally redundant buildings with new use agreed but not yet implemented.

NOTE Last year's priority category is shown in brackets (otherwise, New Entry is noted).

- CA Conservation Area LB Listed Building LPA Local Planning Authon NP National Park RPG Registered Park and 0 SM Scheduled Monumen UA Unitary Authority WHS World Heritage Site
 - Conservation Area Listed Building Local Planning Authority National Park Registered Park and Garden Scheduled Monument

SITE NAME:	Southfield Square, Manningham, Bradford		
DESIGNATION:	Conservation Area, 6 LBs	NEW ENTRY?:	No
CONDITION:	Poor	TREND:	Deteriorating
VULNERABILITY:	Low	CONTACT:	Jon Ackroyd (LPA) 01274 433952
SITE NAME:	St Paul		
DESIGNATION:	Conservation Area, 18 LBs, part in RPG grade II	NEW ENTRY ?:	No
CONDITION:	Very bad	TREND:	Deteriorating
VULNERABILITY:	Low	CONTACT:	Jon Ackroyd (LPA) 01274 433952
SITE NAME:	The Goitside, Bradford		
DESIGNATION:	Conservation Area, 5 LBs	NEW ENTRY?:	No
CONDITION:	Very bad	TREND:	Deteriorating
VULNERABILITY:	Low	CONTACT:	Jon Ackroyd (LPA) 01274 433952
SITE NAME:	Thornton		
DESIGNATION:	Conservation Area, 52 LBs	NEW ENTRY?:	No
CONDITION:	Very bad	TREND:	Deteriorating
VULNERABILITY:	Low	CONTACT:	Jon Ackroyd (LPA) 01274 433952

BRADFORD / KIRKLEES / LEEDS



SITE NAME:	Battle of Adwalton Moor, Drighlington
DESIGNATION:	Registered Battlefield, LB grade II
CONDITION:	Generally satisfactory but with significant localised problems
VULNERABILITY:	High
TREND:	Stable
PRIORITY CATEGORY:	D (D)
OWNER TYPE:	Private
LIST ENTRY NUMBER:	1000000

The 1643 battle during the English Civil War on moorland outside Bradford in which some 14,000 men fought, gave control of the north of England to the Royalists. The battlefield faces various development pressures. Historic England is advising Local Planning Authorities on managing these issues through their respective Local Plans.

Contact: Keith Emerick 01904 601988

© Battlefields Trust

CALDERDALE



© Historic England

	SITE NAME:	Former boiler house and attached chimney to north of Old Lane Mill, Old Lane	Boiler house and integral chimney of 1827 to 1828, built to serve Old Lane Mill which is the oldest and largest surviving example of a multi-storey, steam-powered, iron-framed
	DESIGNATION:	Listed Building grade II*	textile mill in Halifax. Not in use and in poor repair.
	CONDITION:	Very bad	
	OCCUPANCY:	Vacant/not in use	
	PRIORITY CATEGORY:	C (C)	
	OWNER TYPE:	Private	
	LIST ENTRY NUMBER:	1272533	Contact: Nicola Brown 01904 601985

PRIORITY CATEGORIES

- Immediate risk of further rapid deterioration or loss of fabric; no А
- solution agreed. Immediate risk of further rapid deterioration or loss of fabric; В solution agreed but not yet implemented.
- C Slow decay; no solution agreed.
- D Slow decay; solution agreed but F not yet implemented.

Е

Under repair or in fair to good repair, but no user identified; or under threat of vacancy with no obvious new user (applicable only to buildings capable of beneficial use).

Repair scheme in progress and (where applicable) end use or user identified; or functionally redundant buildings with new use agreed but not yet implemented.

NOTE Last year's priority category is shown in brackets (otherwise, New Entry is noted).

- CA
- LB LPA
- Conservation Area Listed Building Local Planning Authority National Park
- NP RPG
 - Registered Park and Garden Scheduled Monument
- SM
- UA Unitary Authority WHS World Heritage Site
- 115

	SITE NAME:	Old Lane Mill, Old Lane, Rawson's Mill, Old Lane	Worsted mill of 1825 to 1828, the oldest and largest surviving example of a multi-storey, steam-powered, iron-
MAN	DESIGNATION:	Listed Building grade II*	framed textile mill in Halifax. Unoccupied and in poor repair. This site has been subject to heritage crime.
HI MONT	CONDITION:	Poor	
Water Ar	OCCUPANCY:	Vacant/not in use	
A A	PRIORITY CATEGORY:	C (C)	
KANS	OWNER TYPE:	Private	
	LIST ENTRY NUMBER:	1244144	Contact: Nicola Brown 01904 601985

	SITE NAME:	Ovenden Hall, Ovenden Road	Completed 1662 for Joseph Fourness, a wealthy agent
	DESIGNATION:	Listed Building grade II*	engaged in the buying and selling of cloth in London. It has an imposing south front of higher quality masonry, originally
	CONDITION:	Poor	with three gables; the west wing was added in the late CIS A service wing was added in the CI8 and has recently bee converted to self-contained dwellings. The roof to the hall is in poor condition with attendant decay. The building has been subject to heritage crime. Historic England is working
	OCCUPANCY:	Vacant/not in use	
	PRIORITY CATEGORY:	C (C)	
	OWNER TYPE:	Commercial company	with the owners to cost repairs to the building and explore opportunities for reuse.
	LIST ENTRY NUMBER:	1242456	Contact: Jane Jackson 01904 601880

© Historic England

© Historic England

-	SITE NAME:	Scout Hall, Lee Lane, Halifax	Late C17 house. The interior has been converted and is
EF FE SHARE	DESIGNATION:	Listed Building grade II*	occupied as a dwelling. The external stone work repairs are not yet complete.
	CONDITION:	Fair	<i>,</i> , ,
	OCCUPANCY:	Occupied/in use	
	PRIORITY CATEGORY:	F (F)	
A COLOR	OWNER TYPE:	Private	
	LIST ENTRY NUMBER:	1203783	Contact: John-Paul Walker 01904 601943

© Historic England

	SITE NAME:	Former lock-up, 121, Keighley Road, Illingworth, Halifax	Dating to 1823 the lock-up is a small two-storey building with coursed sandstone walls and stone slate roof. The
	DESIGNATION:	Listed Building grade II*	roof covering and drainage is in very poor condition. North Halifax Historic Buildings Preservation Trust hopes to
	CONDITION:	Very bad	acquire the building by asset transfer from the Local Authority. A condition survey and options appraisal has been completed with grant from the Architectural Herita Fund and a schedule of repair has been developed with grant from Historic England. A working party, organised
	OCCUPANCY:	Vacant/not in use	
	PRIORITY CATEGORY:	B (B)	
	OWNER TYPE:	Local authority	the Society for the Protection of Ancient Buildings, has carried out some holding repairs.
	LIST ENTRY NUMBER:	1314017	Contact: John-Paul Walker 01904 601943

© Historic England



© Historic England

			Contact: John-Faul Walker 01904 601945
	SITE NAME:	Double aisled barn to north west of Kirklees Priory Gatehouse, Kirklees Park, Brighouse	Aisled barn. One of the farm buildings of the former Priory, with a C15 timber frame, later stone-clad. The north east corner of stables and the north threshing porch are unstable. The roof of the stables is in poor condition,
	DESIGNATION:	Listed Building grade I, RPG grade II	although some maintenance has been carried out. Repair and reuse is under discussion.
	CONDITION:	Fair	
	OCCUPANCY:	Part occupied/part in use	
	PRIORITY CATEGORY:	C (C)	
	OWNER TYPE:	Private	
	LIST ENTRY NUMBER:	1133848	Contact: Giles Proctor 01904 601981

PRIORITY CATEGORIES

- Immediate risk of further rapid deterioration or loss of fabric; no А
- Immediate risk of further rapid deterioration or loss of fabric; solution agreed but not yet В implemented.
- C Slow decay; no solution agreed.

 D Slow decay; solution agreed but F not yet implemented.
 E Under repair or in fair to good repair, but no user identified; or under threat of vacancy with no obvious new user (applicable only to buildings capable of beneficial use) use).

Repair scheme in progress and (where applicable) end use or user identified; or functionally redundant buildings with new use agreed but not yet implemented.

NOTE Last year's priority category is shown in brackets (otherwise, New Entry is noted).

- CA LB LPA NP RPG SM
- Conservation Area Listed Building Local Planning Authority National Park Registered Park and Garden Scheduled Monument
- UA Unitary Authority WHS World Heritage Site



SITE NAME:	Home Farm Building No. 6, Kirklees Park, Brighouse	Early C17 cowhouse and a two cell house, possibly originally slaughter house. The east gable wall and the roof
DESIGNATION:	Listed Building grade II*, RPG grade II	have partially collapsed. The fallen material has been cleared and the building has been made safe.
CONDITION:	Very bad	
OCCUPANCY:	Vacant/not in use	
PRIORITY CATEGORY:	C (C)	
OWNER TYPE:	Private	
LIST ENTRY NUMBER:	1133805	Contact: Giles Proctor 01904 601981

© Historic England

© Historic England

© Historic England



	SITE NAME:	L-shaped aisled barn, Kirklees Park, Brighouse	Aisled barn, early C16, encased in stone during the early to mid-C17. An area of roof is missing to the north and there
	DESIGNATION:	Listed Building grade II*, RPG grade II	is some timber decay to the frame. Some maintenance has been undertaken.
	CONDITION:	Fair	
	OCCUPANCY:	Vacant/not in use	
	PRIORITY CATEGORY:	C (C)	
	OWNER TYPE:	Private	
	LIST ENTRY NUMBER:	1133808	Contact: Giles Proctor 01904 601981



	SITE NAME:	Malthouse, Kirklees Park, Brighouse	Malthouse, late CI7, which forms part of a farm complex. The building is in a stable condition, but disused.
	DESIGNATION:	Listed Building grade I, RPG grade II	
	CONDITION:	Fair	
	OCCUPANCY:	Vacant/not in use	
	PRIORITY CATEGORY:	C (C)	
	OWNER TYPE:	Private	
	LIST ENTRY NUMBER:	1133809	Contact: Giles Proctor 01904 601981

	SITE NAME:	Broad Bottom Old Hall, Mytholmroyd, Hebden Royd	A rare and important example of an aisled timber-framed open hall dating to 1464 and encased in stone in late-C16.
A to a local de la companya de la co	DESIGNATION:	Listed Building grade II*	Watertight but vacant for some years and vulnerable to decay without a sustaining use. Old Hall was probably built
	CONDITION:	Fair	for the Draper family, who were cloth merchants. The estate is typical of the post-medieval economy of the
	OCCUPANCY:	Vacant/not in use	Calder valley combining small-scale farming with textile
	PRIORITY CATEGORY:	category: D (D) ar	production. Tree ring dating and a historical and architectural survey have been completed. Grant-aided
24.04.011.0223	OWNER TYPE:	Private	project development is in progress.
şland	LIST ENTRY NUMBER:	1279330	Contact: Nicola Brown 01904 601985

© Historic Engla



	SITE NAME:	Barn to north west of Greenwood Lee, Widdop Road, Heptonstall	Late CI6 aisled barn. Major failure of roof structure and loss of roof covering. Some temporary holding repairs have been undertaken.
	DESIGNATION:	Listed Building grade II*	
	CONDITION:	Very bad	
	OCCUPANCY:	Vacant/not in use	
	PRIORITY CATEGORY:	C (C)	
	OWNER TYPE:	Private	
	LIST ENTRY NUMBER:	1265719	Contact: Nicola Brown 01904 601985

PRIORITY CATEGORIES

© Historic England

- Immediate risk of further rapid deterioration or loss of fabric; no А
- Immediate risk of further rapid deterioration or loss of fabric; solution agreed but not yet В implemented.
- C Slow decay; no solution agreed.

 D Slow decay; solution agreed but F not yet implemented.
 E Under repair or in fair to good repair, but no user identified; or under threat of vacancy with no obvious new user (applicable only to buildings capable of beneficial use) use).

Repair scheme in progress and (where applicable) end use or user identified; or functionally redundant buildings with new use agreed but not yet implemented.

NOTE Last year's priority category is shown in brackets (otherwise, New Entry is noted).

- CA Conservation Area LB Listed Building LPA Local Planning Authon NP National Park RPG Registered Park and 0 SM Scheduled Monumen UA Unitary Authority WHS World Heritage Site

 - Conservation Area Listed Building Local Planning Authority National Park Registered Park and Garden Scheduled Monument

SITE NAME:



house dating from 1859. The chapel is now wind and water Wainsgate Lane, Hebden Bridge, Wadsworth tight following grant-aided repairs but the interior remains in very poor condition following prolonged and extensive DESIGNATION: Listed Building grade II* water ingress and this is limiting the use of the building. CONDITION: Poor OCCUPANCY: Part occupied/part in use PRIORITY CATEGORY: C (C) OWNER TYPE: Charity (heritage) 1227399 LIST ENTRY NUMBER: Contact: Nicola Brown 01904 601985

Wainsgate Baptist Church,



SITE NAME:	Church of St Peter, Town Gate, Halifax	Church of 1763 to 1766 in the Classical style, based on the design for the Church of the Holy Trinity, Leeds. The
DESIGNATION:	Listed Place of Worship grade I	building incorporates a nave with massive composite columns and horseshoe gallery, north organ chamber and
CONDITION:	Poor	vestry, apsidal sanctuary and three-stage west tower. finely decorated interior is particularly noteworthy an
PRIORITY CATEGORY:	C (C)	includes Royal Arms dated 1766 flanked by four cartouches
OWNER TYPE:	Religious organisation	with coats of arms by Guiseppe Cortese, the Ten Commandments and relief figures of Moses and Jesus.
LIST ENTRY NUMBER:	1313775	Water ingress is causing damage to the finishes and decorations.

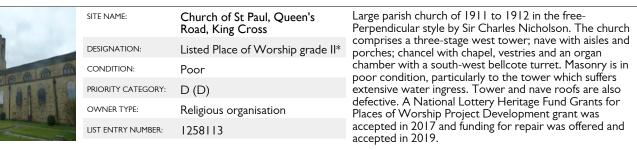
Former chapel with attached Sunday school and minister's

Contact: John-Paul Walker 01904 601943

Contact: John-Paul Walker 01904 601943

© Historic England

© Historic England



© Historic England

	SITE NAME:	Christ Church, Church Lane, Mount Pellon	Large Gothic Revival Commissioners' Church built in 1853 to 1854. Roofs and rainwater goods are in poor condition
	DESIGNATION:	Listed Place of Worship grade II	and structural issues are affecting the south arcade. A National Lottery Heritage Fund Grants for Places of
A	CONDITION:	Poor	Worship Repair grant was accepted in 2018 and repairs have been carried out to the south arcade and the roofs,
	PRIORITY CATEGORY:	C (C)	masonry and rainwater goods of the tower and Lady Chapel. A further phase of roof repair will be required to
	OWNER TYPE:	Religious organisation	chapel. A further phase of roof repair will be required to return all of the building to good condition.
	LIST ENTRY NUMBER:	3 3998	Contact: John-Paul Walker 01904 601943

© Historic England

	SITE NAME:	Church of St James, Church Lane, Hebden Royd	Early C19 Gothic church, with additions by Richard Norman Shaw. The north slope of the roof was re-covered
	DESIGNATION:	Listed Place of Worship grade II	in 2016 with the support of a National Lottery Heritage Fund Grant for Places of Worship. A further NLHF grant for the recovering of the south roof slope has been withdrawn.
	CONDITION:	Fair	
	PRIORITY CATEGORY:		
	OWNER TYPE:	Religious organisation	
	LIST ENTRY NUMBER:	1229139	Contact: Giles Proctor 01904 601981

© Historic England

- Immediate risk of further rapid deterioration or loss of fabric; no
- solution agreed. Immediate risk of further rapid В deterioration or loss of fabric; solution agreed but not yet implemented.
- C Slow decay; no solution agreed.
- Slow decay; solution agreed but $\ \ F$ not yet implemented.

D

Е

Under repair or in fair to good repair, but no user identified; or under threat of vacancy with no obvious new user (applicable only to buildings capable of beneficial use)

Repair scheme in progress and (where applicable) end use or user identified; or functionally redundant buildings with new use agreed but not yet implemented.

NOTE Last year's priority category is shown in brackets (otherwise, New Entry is noted).

ABBREVIATIONS

ŬA

- Conservation Area Listed Building CA
- LB LPA
- Local Planning Authority National Park NP
- RPG
- Registered Park and Garden Scheduled Monument SM
- Unitary Authority World Heritage Site WHS

	SITE NAME:	Church of St Michael and All Angels, Burnley Road, Todmorden	A Gothic/Tudor Revival church dating to 1902 with embattled west tower and octagonal spire. The building is constructed from hammer-dressed stone with ashlar
	DESIGNATION:	Listed Place of Worship grade II	dressings. A phase of work supported by a National Lottery Heritage Fund Grant for Places of Worship has
The state	CONDITION:	Poor	been completed, but further work is required to the ve and south aisle roofs and the tower.
	PRIORITY CATEGORY:	C (C)	
	OWNER TYPE:	Religious organisation	
	LIST ENTRY NUMBER:	1133755	Contact: Giles Proctor 01904 601981

© Historic England

SITE NAME:	Castle Hill univallate defended settlement, Kirklee	s Park	
DESIGNATION:	Scheduled Monument, LB grade II, RPG grade II	1005806	
CONDITION:	Generally unsatisfactory with major localised problems	TREND:	Declining
PRINCIPAL VULNERABILITY:	Scrub/tree growth	NEW ENTRY?:	No
OWNER TYPE:	Private	CONTACT:	Nicola Brown 01904 601985
site name:	Mill gas plant, Shaw Lodge Mills		
DESIGNATION:	Scheduled Monument	LIST ENTRY NUMBER:	1005783
CONDITION:	Generally unsatisfactory with major localised problems	TREND:	Declining
PRINCIPAL VULNERABILITY:	Collapse	NEW ENTRY?:	No
OWNER TYPE:	Private	CONTACT:	Nicola Brown 01904 601985
SITE NAME:	Ventilation chimney and furnace house 260m sout	h of Park Farm	
DESIGNATION:	Scheduled Monument, part in RPG grade II	LIST ENTRY NUMBER:	1017655
CONDITION:	Generally unsatisfactory with major localised problems	TREND:	Declining
PRINCIPAL VULNERABILITY:	Collapse	NEW ENTRY?:	No
OWNER TYPE:	Private	CONTACT:	Nicola Brown 01904 601985
SITE NAME:	Cairnfield on Ringstone Edge Moor, 240m south v	vest of Clay House,	Ripponden
DESIGNATION:	Scheduled Monument LIST ENTRY NUMBER: 101856		1018560
CONDITION:	Generally unsatisfactory with major localised TREND: Declining problems		Declining
PRINCIPAL VULNERABILITY:	Arable ploughing NEW ENTRY?: No		No
OWNER TYPE:	Private	CONTACT:	Nicola Brown 01904 601985
SITE NAME:	Ring cairn known as the Ring of Stones on Ringsto Ripponden	one Edge Moor, 800	m south of Upper Gosling Royd,
DESIGNATION:	Scheduled Monument	LIST ENTRY NUMBER:	1018559
CONDITION:	Generally satisfactory but with significant localised problems	TREND:	Unknown
PRINCIPAL VULNERABILITY:	Arable clipping	NEW ENTRY?:	No
OWNER TYPE:	Private	CONTACT:	Nicola Brown 01904 601985
SITE NAME:	Akroydon		
DESIGNATION:	Conservation Area, 27 LBs	NEW ENTRY?:	No
CONDITION:	Poor	TREND:	Deteriorating
VULNERABILITY:	Medium	Kate Peach (LPA) 01422 392265	

PRIORITY CATEGORIES

Immediate risk of further rapid deterioration or loss of fabric; no А

Immediate risk of further rapid deterioration or loss of fabric; solution agreed but not yet В

implemented. C Slow decay; no solution agreed.

 D Slow decay; solution agreed but F not yet implemented.
 E Under repair or in fair to good repair, but no user identified; or under threat of vacancy with no obvious new user (applicable only to buildings capable of beneficial use) use).

Repair scheme in progress and (where applicable) end use or user identified; or functionally redundant buildings with new use agreed but not yet implemented.

NOTE Last year's priority category is shown in brackets (otherwise, New Entry is noted).

- CA Conservation Area LB Listed Building LPA Local Planning Authon NP National Park RPG Registered Park and 0 SM Scheduled Monumen UA Unitary Authority WHS World Heritage Site Conservation Area Listed Building Local Planning Authority National Park Registered Park and Garden Scheduled Monument

SITE NAME:

DESIGNATION:

SITE NAME:	Elland		
DESIGNATION:	Conservation Area, 20 LBs	NEW ENTRY?:	No
CONDITION:	Very bad	TREND:	Unknown
VULNERABILITY:	Low	CONTACT:	Kate Peach (LPA) 01422 392265
SITE NAME:	Mytholmroyd, Hebden Royd		
DESIGNATION:	Conservation Area, 23 LBs	NEW ENTRY?:	No
CONDITION:	Poor	TREND:	Deteriorating

New House Hall, Newhouse

Road

KIRKLEES



SITE NAME:	Former Huddersfield Infirmary	Huddersfield's first infirmary was opened in 1831 to designs
DESIGNATION:	Listed Building grade II*, CA	by architect John Oates. It was built in response to concerns about industrial accidents and funded by public
CONDITION:	Poor	donations. Originally set in landscaped gardens, its grand entrance was modelled on a Greek temple. Through later
OCCUPANCY:	Vacant/not in use	additions, its accommodation grew from 20 beds to 85 by
PRIORITY CATEGORY:	C (C)	1885. It was last in use as a college. The roof is leaking significantly causing damage to the roof structure, walls and
OWNER TYPE:	Commercial company	interior. The building has been subject to heritage crime. Its re-use forms part of a major mixed use development
LIST ENTRY NUMBER:	1228645	proposal, Trinity West.

Contact: John-Paul Walker 01904 601943

Built by Thomas Brooke in c1550, the hall range and solar

Brooke family and the east wing was rebuilt in 1865 and

wing were altered in C17 by later generations of the

© Historic England

© Historic England



© Historic England



Listed Building grade II* refronted in 1903. The oldest part of the hall was extensively damaged by a fire in April 2017. Since that CONDITION: Very bad time, with the advice of Historic England, the building has OCCUPANCY: been protected with a temporary roof. The owners Vacant/not in use continue to live on site. PRIORITY CATEGORY: B (F) OWNER TYPE: Private LIST ENTRY NUMBER: 1279156 Contact: Giles Proctor 01904 601981 An early C19 mill complex, with some later C19 SITE NAME: Boiler house, engine house, alterations. Buildings include former scribbling, carding and rope race, water tower and fulling mill, office, warehouse, workshops, boiler and engine powerhouse at Westwood Mills, Lowestwood Lane, house. Interiors and roofs stripped for refurbishment. Part lacks roof covering. Linthwaite, Huddersfield DESIGNATION: Listed Building grade II*, CA CONDITION: Very bad OCCUPANCY: Vacant/not in use PRIORITY CATEGORY: A (A) OWNER TYPE: Commercial company LIST ENTRY NUMBER: 1271263 Contact: John-Paul Walker 01904 601943 An early C19 mill complex, with some later C19 SITE NAME Mill Dam at Westwood Mills, alterations. Buildings include former scribbling, carding and Lowestwood Lane, Linthwaite, fulling mill, office, warehouse, workshops, boiler and engine Huddersfield house. Interiors and roofs stripped for refurbishment. Part DESIGNATION: Listed Building grade II*, CA lacks roof covering. CONDITION: Poor OCCUPANCY: Vacant/not in use PRIORITY CATEGORY: A (A) OWNER TYPE: Commercial company LIST ENTRY NUMBER: 1271264 Contact: John-Paul Walker 01904 601943

PRIORITY CATEGORIES

© Historic England

- Immediate risk of further rapid deterioration or loss of fabric; no
- solution agreed. Immediate risk of further rapid В deterioration or loss of fabric; solution agreed but not yet implemented.
- C Slow decay; no solution agreed.
- Slow decay; solution agreed but not yet implemented. Under repair or in fair to good repair, but no user identified; or under threat of vacancy with no obvious new user (applicable only to buildings capable of beneficial

D

Е

use)

Repair scheme in progress and (where applicable) end use or user identified; or functionally redundant buildings with new use agreed but not yet implemented.

NOTE Last year's priority category is shown in brackets (otherwise. New Entry is noted).

- Conservation Area Listed Building CA LB
- I PA
- Local Planning Authority National Park NP
- RPG
- Registered Park and Garden Scheduled Monument SM
- ΪA Unitary Authority World Heritage Site ŴĤS

lade	SITE NAME:	North Range at Westwood Mills, Lowestwood Lane, Linthwaite, Huddersfield	An early C19 mill complex with some later C19 alterations. Buildings include former scribbling, carding, and fulling mill, office, warehouse workshops, boiler and engine house.
	DESIGNATION:	Listed Building grade II*, CA	Interiors and roofs stripped for refurbishment. Partial loss of roof covering and localised collapse.
	CONDITION:	Very bad	
	OCCUPANCY:	Vacant/not in use	
	PRIORITY CATEGORY:	A (A)	
	OWNER TYPE:	Commercial company	
© Historic England	LIST ENTRY NUMBER:	1216965	Contact: John-Paul Walker 01904 601943

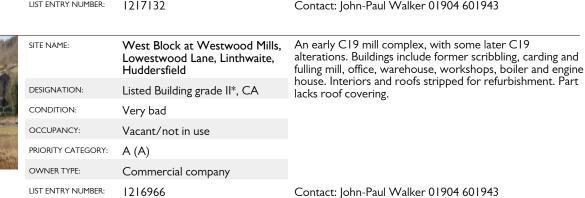


	SITE NAME:	Offices and workshop ranges at Westwood Mills, Lowestwood Lane, Linthwaite, Huddersfield	An early C19 mill complex, with some later C19 alterations. Buildings include former scribbling, carding and fulling mill, office, warehouse, workshops, boiler and engine
	DESIGNATION:	Listed Building grade II*, CA	house. Interiors and roofs stripped for refurbishment. Part lacks roof covering.
	CONDITION:	Very bad	
	OCCUPANCY:	Vacant/not in use	
	PRIORITY CATEGORY:	A (A)	
	OWNER TYPE:	Commercial company	
	LIST ENTRY NUMBER:	1217132	Contact: John-Paul Walker 01904 601943



© Historic England

© Historic England



	SITE NAME:	Hopton Congregational Church, Calder Road, Mirfield	Former church with attached school buildings to rear dated 1829. Largely unaltered and retaining box pews in the body
	DESIGNATION:	Listed Building grade II*	of the church and original windows throughout. Water penetration has resulted in patches of timber decay and a
	CONDITION:	Fair	failing roof truss. Planning Permission granted for enabling development subject to a Section 106 agreement over
	OCCUPANCY:	Part occupied/part in use	phasing of repair work to the church. Some repairs to roc already carried out. New owners have carried out repairs
	PRIORITY CATEGORY:	F (F)	aiready carried out. New owners have carried out repairs to windows and pews.
Charles and the	OWNER TYPE:	Private	
© Historic England	LIST ENTRY NUMBER:	1134675	Contact: John-Paul Walker 01904 601943



SITE NAME:	Christ Church, Church Lane, Batley and Liversedge	1812 to 1816 by Thomas Taylor of Leeds. Gothic in style with west tower. Roofs are in poor repair. Repairs to
DESIGNATION:	Listed Place of Worship grade II	tower completed with funding from National Lottery Heritage Fund and Historic England's former Repair Grant
CONDITION:	Poor	for Places of Worship scheme. A further phase of work to repair the north elevation is required.
PRIORITY CATEGORY:	C (C)	repair the north elevation is required.
OWNER TYPE:	Religious organisation	
LIST ENTRY NUMBER:	1313710	Contact: John-Paul Walker 01904 601943
	DESIGNATION: CONDITION: PRIORITY CATEGORY: OWNER TYPE:	DESIGNATION: Listed Place of Worship grade II CONDITION: Poor PRIORITY CATEGORY: C (C) OWNER TYPE: Religious organisation

© Historic England

PRIORITY CATEGORIES

- Immediate risk of further rapid deterioration or loss of fabric; no А
- solution agreed. Immediate risk of further rapid deterioration or loss of fabric; В solution agreed but not yet implemented.
- C Slow decay; no solution agreed.
- Slow decay; solution agreed but F not yet implemented.

D

Е

Under repair or in fair to good repair, but no user identified; or under threat of vacancy with no obvious new user (applicable only to buildings capable of beneficial use).

Repair scheme in progress and (where applicable) end use or user identified; or functionally redundant buildings with new use agreed but not yet implemented.

NOTE Last year's priority category is shown in brackets (otherwise, New Entry is noted).

- CA LB
- LPA
- Conservation Area Listed Building Local Planning Authority National Park NP RPG
 - Registered Park and Garden Scheduled Monument
- SM
- UA Unitary Authority WHS World Heritage Site

ANN COL	SITE NAME:	Church of St Stephen, Lidget Street, Huddersfield	Building of 1829 by John Oates of Halifax in Gothic style. Tower roof, masonry, rainwater goods and drainage in
SEL	DESIGNATION:	Listed Place of Worship grade II	poor condition. Repair works to the tower and south porch were carried out in 2015 with funding from the
	CONDITION:	Poor	National Lottery Heritage Fund's former Grants for Places of Worship scheme. A further phase of repair is required
	PRIORITY CATEGORY:	C (C)	to return the church to good condition. An unsuccessful application to National Lottery Heritage Fund was made in
	OWNER TYPE:	Religious organisation	application to National Lottery Heritage Fund was made in 2017.
TEN CAR	LIST ENTRY NUMBER:	1134994	Contact: John-Paul Walker 01904 601943

© Historic England

0.ki 10.8

	SITE NAME:	Church of St Thomas, Manchester Road, Huddersfield	Church of 1857 to 1859 by Sir George Gilbert Scott. Roofs and tower masonry in poor condition. North and south
	DESIGNATION:	Listed Place of Worship grade II*	roof slopes have now been successfully repaired with two phases of funding from the National Lottery Heritage Fund
	CONDITION:	Poor	and Historic England's former Repair Grant's for Places of Worship scheme and the National Lottery Heritage Fund's
	PRIORITY CATEGORY:	C (C)	former Grants for Places of Worship scheme. However,
	OWNER TYPE:	Religious organisation	further phase of repair is needed to return the tower to good condition.
	LIST ENTRY NUMBER:	1134950	Contact: John-Paul Walker 01904 601943

© Historic England

	SITE NAME:	Church of St John, St John's Road, Huddersfield	Victorian church by William Butterfield with tower and spire. Works to stabilise and repair the east end of the
	DESIGNATION:	Listed Place of Worship grade II*, CA	church and to repair the roofs on the north side of the church were carried out with grant-aid under the former National Lottery Heritage Fund and Historic England
	CONDITION:	Poor	National Lottery Heritage Fund and Historic England Repair Grant for Places of Worship scheme. A National Lottery Heritage Fund Grants for Places of Worship Repair
	PRIORITY CATEGORY:	C (C)	grant was accepted in 2018 and repairs to the south sid
	OWNER TYPE:	Religious organisation	the church have been completed. A further phase of work to repair the west window is required.
	LIST ENTRY NUMBER:	1217625	Contact: John-Paul Walker 01904 601943

© Historic England

H.	SITE NAME:	Church of St Mark, St Marks Road, Huddersfield	Parish church of 1877 to 1882 in the Decorated style with south-west tower added in 1914. Roofs, rainwater goods
	DESIGNATION:	Listed Place of Worship grade II	and masonry are in poor condition.
	CONDITION:	Poor	
1	PRIORITY CATEGORY:	C (C)	
AD	OWNER TYPE:	Religious organisation	
	LIST ENTRY NUMBER:	1217677	Contact: John-Paul Walker 01904 601943
7.0	EIST EINTRY NORBER.	121/0//	Contact: John-Faul Walker 01904 601945

© Historic England



	Church of the Holy Trinity, Trinity Street, Huddersfield	Gothic style parish church of 1816 to 1819 by Leeds architect Thomas Taylor, built to serve the growing
N:	Listed Place of Worship grade II*, CA	population housed in the middle class villas and terraces of the surrounding area. Roof defects are causing localised deterioration of internal finishes and decorations. Repairs
:	Poor	to the south nave and south aisle roofs completed in 2017 with a grant from the National Lottery Heritage Fund's
TEGORY:	C (C)	former Grants for Places of Worship scheme. A further
E:	Religious organisation	phase of work is required to repair the remaining roofs. An unsuccessful application to National Lottery Heritage Fund
NUMBER:	1223128	was made in 2017.

© Historic England

Contact: John-Paul Walker 01904 601943

PRIORITY CATEGORIES

- Immediate risk of further rapid deterioration or loss of fabric; no А
- Immediate risk of further rapid deterioration or loss of fabric; solution agreed but not yet В implemented.
- C Slow decay; no solution agreed.

use).

D Slow decay; solution agreed but F not yet implemented.
 E Under repair or in fair to good repair, but no user identified; or under threat of vacancy with no obvious new user (applicable only to buildings capable of beneficial use)

Repair scheme in progress and (where applicable) end use or user identified; or functionally redundant buildings with new use agreed but not yet implemented.

NOTE Last year's priority category is shown in brackets (otherwise, New Entry is noted).

- CA LB
- LB LPA NP RPG SM
- Conservation Area Listed Building Local Planning Authority National Park Registered Park and Garden Scheduled Monument
- UA Unitary Authority WHS World Heritage Site

	SITE NAME:	Christ Church, Woodhouse Hill, Huddersfield	Gothic Revival parish church of 1823 to 1824 by Leeds architect Thomas Taylor, built to accommodate the
	DESIGNATION:	Listed Place of Worship grade II	growing population of industrial Huddersfield. Widespreadefects affecting weathering details, rainwater goods,
	CONDITION:	Poor	masonry and windows. Structural movement in evidence to organ chamber, tower and spire. Repairs to the tower and
	PRIORITY CATEGORY:	C (C)	spire and general masonry have been completed in 2018
	OWNER TYPE:	Religious organisation	with a National Lottery Heritage Fund Grant for Places of Worship. A further phase of work to repair the organ
	LIST ENTRY NUMBER:	1225622	chamber is required.
4			Contact: John-Paul Walker 01904 601943

© Historic England

	SITE NAME:	Church of Emmanuel, Huddersfield Road, Kirkburton	Gothic Revival church dating to 1868 with arched, braced hammerbeam roof. Repair works to the nave and chancel
	DESIGNATION:	Listed Place of Worship grade II	ridges were carried out in 2016 with funding from the National Lottery Heritage Fund's former Grants for Places
-0	CONDITION:	Poor	of Worship scheme. Issues with the tower masonry have also been identified and a future phase of repair is required
	PRIORITY CATEGORY:	C (C)	to return the tower to good condition.
Non-Real Pro-	OWNER TYPE:	Religious organisation	
11-	LIST ENTRY NUMBER:	1135365	Contact: John-Paul Walker 01904 601943

© Historic England

K	SITE NAME:	Church of St Thomas, Marsh Hall Lane, Kirkburton	Gothic Revival church by James Mallinson and William Swinden Barber consecrated in 1870. The church
X 2	DESIGNATION:	Listed Place of Worship grade II, CA	comprises five-bay nave and two-bay chancel with organ chamber and vestry on north side and three-stage tower with spire on south side. The east window is in poor
	CONDITION:	Poor	condition, held in place with temporary supports; roofs, rainwater goods and masonry also poor. An unsuccessful
A Main	PRIORITY CATEGORY:	C (C)	application to National Lottery Heritage Fund's former
	OWNER TYPE:	Religious organisation	Grants for Places of Worship scheme was made in 2017.
the first of the	LIST ENTRY NUMBER:	1135375	Contact: John-Paul Walker 01904 601943

© Historic England

1	SITE NAME:	Church of St Mary, Church Lane, Mirfield	Large Victorian church dating from 1871, designed in the Early English style by Sir George Gilbert Scott. Repairs to
	DESIGNATION:	Listed Place of Worship grade II*	high-level tower masonry and tower roof covering were carried out in 2015 with funding from the National Lottery
1 1	CONDITION:	Poor	Heritage Fund's former Grants for Places of Worship scheme. A further phase of work is required to repair the
	PRIORITY CATEGORY:	C (C)	vestry and rainwater goods. An unsuccessful application to
- III	OWNER TYPE:	Religious organisation	National Lottery Heritage Fund was made in 2017.
	LIST ENTRY NUMBER:	1134677	Contact: John-Paul Walker 01904 601943

© Historic England

SITE NAME:	Emley Day Holes, 200m east of Churchill Farm, De	nby Dale	
DESIGNATION:	Scheduled Monument	LIST ENTRY NUMBER:	1017656
CONDITION:	Generally unsatisfactory with major localised problems	TREND:	Declining
PRINCIPAL VULNERABILITY:	Scrub/tree growth	NEW ENTRY?:	No
OWNER TYPE:	Private	CONTACT:	Nicola Brown 01904 601985
SITE NAME:	Medieval ironstone pits south of Bentley Grange, D	enby Dale	
SITE NAME: DESIGNATION:	Medieval ironstone pits south of Bentley Grange, D Scheduled Monument	Denby Dale	1005786
	. , ,		1005786 Declining
DESIGNATION:	Scheduled Monument Generally satisfactory but with significant localised	LIST ENTRY NUMBER:	

PRIORITY CATEGORIES

Immediate risk of further rapid deterioration or loss of fabric; no А

Immediate risk of further rapid deterioration or loss of fabric; solution agreed but not yet В implemented.

C Slow decay; no solution agreed.

use).

D Slow decay; solution agreed but F not yet implemented.
 E Under repair or in fair to good repair, but no user identified; or under threat of vacancy with no obvious new user (applicable only to buildings capable of beneficial use)

Repair scheme in progress and (where applicable) end use or user identified; or functionally redundant buildings with new use agreed but not yet implemented.

NOTE Last year's priority category is shown in brackets (otherwise, New Entry is noted).

ABBREVIATIONS

CA LB LPA NP RPG SM

Conservation Area Listed Building Local Planning Authority National Park Registered Park and Garden Scheduled Monument

UA Unitary Authority WHS World Heritage Site

SITE NAME:	Crosland Lower Hall moated site, Meltham		
DESIGNATION:	Scheduled Monument	LIST ENTRY NUMBER:	1013896
CONDITION:	Generally satisfactory but with significant localised problems	TREND:	Declining
PRINCIPAL VULNERABILITY:	Development requiring planning permission	NEW ENTRY?:	No
OWNER TYPE:	Private	CONTACT:	Nicola Brown 01904 601985
SITE NAME:	Birkby, Huddersfield		
DESIGNATION:	Conservation Area, 33 LBs	NEW ENTRY?:	No
CONDITION:	Poor	TREND:	Deteriorating
VULNERABILITY:	High	CONTACT:	Nigel Hunston (LPA) 01484 221000
SITE NAME:	Dewsbury		
DESIGNATION:	Conservation Area, 41 LBs	NEW ENTRY?:	No
CONDITION:	Very bad	TREND:	Deteriorating
VULNERABILITY:	Low	CONTACT:	Nigel Hunston (LPA) 01484 221000
SITE NAME:	Holmfirth		
DESIGNATION:	Conservation Area, 38 LBs	NEW ENTRY?:	No
CONDITION:	Very bad	TREND:	Deteriorating significantly
VULNERABILITY:	Medium	CONTACT:	Nigel Hunston (LPA) 01484 221000
SITE NAME:	Huddersfield, Huddersfield		
DESIGNATION:	Conservation Area, 213 LBs	NEW ENTRY?:	No
		TREND:	
CONDITION:	Very bad	TREND:	Deteriorating

LEEDS



SITE NAME:	Calverley Old Hall, 14-24, Woodhall Road
DESIGNATION:	Listed Building grade I, CA
CONDITION:	Poor
OCCUPANCY:	Part occupied/part in use
PRIORITY CATEGORY:	D (C)
OWNER TYPE:	Charity (heritage)
LIST ENTRY NUMBER:	1265966

Medieval manor house with C15 Great Hall, solar wing and chapel, also later extensions and alterations. The site was purchased by a charitable trust in 1981 to ensure that it remained in single ownership. Phased repairs have been carried out and part of the site is now in good condition and used as holiday accommodation. The unoccupied buildings are generally in poor condition and the timberframed solar wing is of particular concern. A design team has been appointed to work up proposals for repair and conversion, largely as holiday accommodation, although with some community use.

© Historic England

© Historic England



SITE NAME:	Little Temple, Temple Newsam Park	A garden eye-catcher and viewpoint built in the 1760s and probably designed by Lancelot 'Capability' Brown.
DESIGNATION:	Listed Building grade II*, RPG grade II	Sandstone and rendered brick, stone-slate roof with clay ridge tiles. A hybrid design, mixing classical temple form with gothick detailing. The temple is in poor condition.
CONDITION:	Poor	
OCCUPANCY:	N/A	
PRIORITY CATEGORY:	C (C)	
OWNER TYPE:	Local authority	
LIST ENTRY NUMBER:	1255949	Contact: Giles Proctor 01904 601981

Contact: Bryan Davies 01904 601867

PRIORITY CATEGORIES

- Immediate risk of further rapid deterioration or loss of fabric; no А
- solution agreed. Immediate risk of further rapid deterioration or loss of fabric; В solution agreed but not yet implemented.
- C Slow decay; no solution agreed.
- Slow decay; solution agreed but F not yet implemented.

D

Е

use).

Under repair or in fair to good repair, but no user identified; or under threat of vacancy with no obvious new user (applicable only to buildings capable of beneficial

Repair scheme in progress and (where applicable) end use or user identified; or functionally redundant buildings with new use agreed but not yet implemented.

NOTE Last year's priority category is shown in brackets (otherwise, New Entry is noted).

- CA
- LB LPA
- Conservation Area Listed Building Local Planning Authority National Park NP
- RPG Registered Park and Garden Scheduled Monument
- SM
- UA Unitary Authority WHS World Heritage Site

	SITE NAME:	Rothwell Castle, Church Street (off)	Ruined chapel to medieval manor complex. C14. Masor needs to be consolidated. The site is part of an active Lo
	DESIGNATION:	Scheduled Monument, CA	Heritage Initiative scheme to investigate its surroundings.
	CONDITION:	Poor	
	OCCUPANCY:	N/A	
	PRIORITY CATEGORY:	C (C)	
	OWNER TYPE:	Private	
ngland	LIST ENTRY NUMBER:	1005792	Contact: Nicola Brown 01904 601985

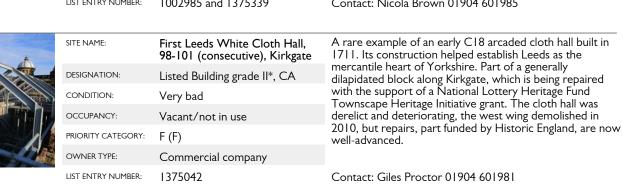
© Historic Engl



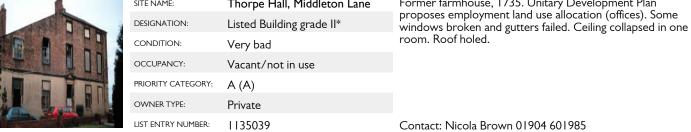
SITE NAME:	Stank Hall quasi-manorial site, Dewsbury Road	Remains of a major yeoman farm of sub-manorial type, with surviving barn of C15 of eight bays. Southern-most
DESIGNATION:	Scheduled Monument and Listed Building grade II*, part in CA	bays rebuilt in stone mid C17. Roof slates missing. Temporary roof now put in place.
CONDITION:	Very bad	
OCCUPANCY:	Vacant/not in use	
PRIORITY CATEGORY:	A (A)	
OWNER TYPE:	Local authority	
LIST ENTRY NUMBER:	1002985 and 1375339	Contact: Nicola Brown 01904 601985



© Historic England



Temple Works gate lodge, Small derelict gate lodge to the flax mill of 1836 to 1840. SITE NAME: Designed with advice from Bonomi, in the Egyptian style. Marshall Street The walls are stable, but it lacks a roof and the cornice has DESIGNATION: Listed Building grade II*, CA been damaged by rusting cramps. Leeds City Council, Historic England and the owners are discussing the future CONDITION: Poor of the site. OCCUPANCY: N/A PRIORITY CATEGORY: D (C) OWNER TYPE: Commercial company LIST ENTRY NUMBER: 1375166 Contact: Giles Proctor 01904 601981 © Historic England Archive Former farmhouse, 1735. Unitary Development Plan SITE NAME Thorpe Hall, Middleton Lane



© Historic England

PRIORITY CATEGORIES

- Immediate risk of further rapid deterioration or loss of fabric; no
- solution agreed. Immediate risk of further rapid В deterioration or loss of fabric; solution agreed but not yet implemented.
- C Slow decay; no solution agreed.
- Slow decay; solution agreed but F not yet implemented. Under repair or in fair to good

D

Е

repair, but no user identified; or under threat of vacancy with no obvious new user (applicable only to buildings capable of beneficial use)

Repair scheme in progress and (where applicable) end use or user identified; or functionally redundant buildings with new use agreed but not yet implemented.

NOTE Last year's priority category is shown in brackets (otherwise, New Entry is noted).

ABBREVIATIONS

WHS

- Conservation Area Listed Building
- LB I PA
- Local Planning Authority National Park NP
- RPG
- Registered Park and Garden Scheduled Monument SM
- ΪA
 - Unitary Authority World Heritage Site

	SITE NAME:	Temple Mill, Marshall Street, Holbeck	One of the great monuments of the Industrial Revolution, built for James Garth Marshall. Designed by James
	DESIGNATION:	Listed Building grade I, CA	Coombe and built 1836-40, Joseph Bonomi advised on the design of the Egyptian facade. It fronts a brick-vaulted
	CONDITION:	Very bad	spinning mill with circular roof lights. Failure of a tie bar has caused collapse of two front bays. Other bays are
	OCCUPANCY:	Part occupied/part in use	vulnerable to similar failure. The Counting House is in a
	PRIORITY CATEGORY:	B (A)	condition. Proposals for structural repair and reuse of the buildings are in development, leading to potential use by a
	OWNER TYPE:	Commercial company	national institution.
ic England	LIST ENTRY NUMBER:	1375162	Contact: Giles Proctor 01904 601981

© Historic



SITE NAME:	Hunslet Mill, Goodman Street, Hunslet	Flax mill of 1838 with later infill in south block. Currently vacant. The multi-storey mill has a new steel roof and the
DESIGNATION:	Listed Building grade II*	lower block has been re-covered with corrugated metal. The masonry remains in poor repair. Redevelopment of
CONDITION:	Poor	the site commenced in 2018 and the grade II listed buildings closer to the main road been repaired and
OCCUPANCY:	Vacant/not in use	reused. Repair and conversion of the grade II* mill building
PRIORITY CATEGORY:	D (D)	is planned in the near future.
OWNER TYPE:	Commercial company	
LIST ENTRY NUMBER:	1256253	Contact: John-Paul Walker 01904 601943

© Historic England



Hunting lodge dated 1708 on rainwater heads. Total SITE NAME: Gazebo north of Clumpcliffe collapse of the front elevation. Temporary cover on the Farmhouse, Methley Lane, Methley flanking roofs has failed. Residential conversion has been agreed with consents issued in March 2014. The building is DESIGNATION: Listed Building grade II* now being actively marketed. CONDITION Very bad OCCUPANCY: Vacant/not in use PRIORITY CATEGORY: B (B) OWNER TYPE: Private LIST ENTRY NUMBER: 1135669 Contact: Nicola Brown 01904 601985

SITE NAME: Former Roman Catholic Church, 1852, by Joseph Hansom. St Mary's Convent Church Chancel and transepts by EW Pugin, 1866. Gothic style. (Mount Saint Mary), Church Presbytery roof slates are partly missing, the windows are Road, Richmond Hill boarded and broken and the interior of the church has DESIGNATION: Listed Building grade II* been stripped. Surveyed following concern of the Council for public safety. Holding works have been undertaken. CONDITION: Poor Housing development has received consent. OCCUPANCY: Vacant/not in use PRIORITY CATEGORY: D (D) OWNER TYPE: Commercial company © Historic England Archive LIST ENTRY NUMBER: 1255558 Contact: Nicola Brown 01904 601985



	SITE NAME:	Memorial to Queen Victoria, Woodhouse Lane, Woodhouse Moor	1903 by Sir George Frampton, formerly located in front of the Town Hall. Portland stone base flanked by bronzes of "Peace" and "Industry", supporting an enthroned bronze
and A	DESIGNATION:	Listed Building grade II*, CA	statue of Queen Victoria. The figure of Industry is severely damaged and now in store. The remaining bronzes are
	CONDITION:	Poor	corroding. A local group is hoping to support the first phase of repair.
	OCCUPANCY:	N/A	
a constant	PRIORITY CATEGORY:	C (C)	
	OWNER TYPE:	Local authority	
	LIST ENTRY NUMBER:	1255642	Contact: Nicola Brown 01904 601985

PRIORITY CATEGORIES

© Historic England Archive

- Immediate risk of further rapid deterioration or loss of fabric; no А
- solution agreed. Immediate risk of further rapid В deterioration or loss of fabric; solution agreed but not yet implemented.
- C Slow decay; no solution agreed.
- Slow decay; solution agreed but F not yet implemented. Under repair or in fair to good

D

Е

repair, but no user identified; or under threat of vacancy with no obvious new user (applicable only to buildings capable of beneficial use)

Repair scheme in progress and (where applicable) end use or user identified; or functionally redundant buildings with new use agreed but not yet implemented.

NOTE Last year's priority category is shown in brackets (otherwise, New Entry is noted).

- Conservation Area Listed Building CA
- LB I PA
- Local Planning Authority National Park NP
- RPG
- Registered Park and Garden Scheduled Monument SM ŬA
- Unitary Authority World Heritage Site WHS

	SITE NAME:	Bramham Biggin, Bramham cum Oglethorpe	C17 manor house with alterations in 1750 to 1756 by James Paine. Built of magnesian limestone ashlar under a
	DESIGNATION:	Listed Building grade II*	stone slate roof. The house has been vacant for some years and is in poor condition. Potential for reuse is under
	CONDITION:	Poor	discussion.
	OCCUPANCY:	Vacant/not in use	
	PRIORITY CATEGORY:	C (C)	
	OWNER TYPE:	Private	
	LIST ENTRY NUMBER:	1135632	Contact: Giles Proctor 01904 601981



© Historic England

© Historic England

SITE NAME:	Gate Piers on Former Drive Approximately 150 metres north of Ledston Hall, Hall Lane, Ledston	Mid C18 gate piers constructed from sandstone and magnesian limestone which comprise a pair of large inner piers with scrolled consoles and short screen walls which ramp down to a pair of lower outer piers. Masonry is in
DESIGNATION:	Listed Building grade II*, RPG grade II*	poor condition with areas of extensive erosion, displacement and partial collapse. Repair is being carried out as part of a wider scheme for the repair and
CONDITION:	Poor	conversion of Ledston Hall.
OCCUPANCY:	N/A	
PRIORITY CATEGORY:	F (D)	
OWNER TYPE:	Private	
LIST ENTRY NUMBER:	1264016	Contact: Giles Proctor 01904 601981

	SITE NAME:	Ledston Hall, Hall Lane, Ledston	Country house, now partly subdivided into flats, situated in
J PAR	DESIGNATION:	Listed Building grade I, RPG grade II*	late C17 to C18 walled gardens with terraces to south and west, grass terraces to the east and an early C18 park to the north. Five periods of building starting in c1200 with
THE REAL	CONDITION:	Poor	chapel and kitchen. Landscape condition is generally fair to good, but the house is deteriorating. A conservation plan
工業用作	OCCUPANCY:	N/A	and strategic plan have been completed for the estate. A
La TITL	PRIORITY CATEGORY:	F (D)	programme of priority repairs has been identified and consents have been obtained for a conversion scheme.
	OWNER TYPE:	Private	Work has recently commenced.
© Historic England	LIST ENTRY NUMBER:	1237569	Contact: Giles Proctor 01904 601981

Gothic Revival church completed in 1871 on a site acquired SITE NAME: Church of St Augustine, Hyde by Leeds Church Extension Society. The three-stage tower Park Road with octagonal lantern and surmounted by a tall stone spire Listed Place of Worship grade II, is a landmark on the Leeds skyline. The masonry of the DESIGNATION: 2 CAs tower and spire is in poor condition and high-level water ingress is an issue. An unsuccessful application to National CONDITION: Poor Lottery Heritage Fund's former Grants for Places of Worship scheme was made in 2017. PRIORITY CATEGORY: C (C) OWNER TYPE: Religious organisation LIST ENTRY NUMBER: 1255576 Contact: John-Paul Walker 01904 601943

© Historic England



SITE NAME:	Church of St John the Evangelist, Leeds Road	Landmark church of 1829 with soaring spire in the Early English style designed by Rickman and Hutchinson. Damage
DESIGNATION:	Listed Place of Worship grade II*, RPG grade II, CA	to nave and chancel roofs caused extensive internal damage to historic fabric and finishes. Aisle roofs also in poor condition. A first phase of work to repair high-level
CONDITION:	Very bad	roofs was completed in 2017 with funding from National Lottery Heritage Fund's former Grants for Places of
PRIORITY CATEGORY:	C (C)	Worship scheme. Further phases of repair are required to
OWNER TYPE:	Religious organisation	return the church to good condition. An unsuccessful application to National Lottery Heritage Fund was made in
LIST ENTRY NUMBER:	1135676	2017.
		Contact: John Paul Walker 01904 601943

Contact: John-Paul Walker 01904 601943

PRIORITY CATEGORIES

© Historic England

- Immediate risk of further rapid deterioration or loss of fabric; no А
- solution agreed. Immediate risk of further rapid deterioration or loss of fabric; В solution agreed but not yet implemented.
- C Slow decay; no solution agreed.
- Slow decay; solution agreed but F not yet implemented.

D

Е

Under repair or in fair to good repair, but no user identified; or under threat of vacancy with no obvious new user (applicable only to buildings capable of beneficial use).

Repair scheme in progress and (where applicable) end use or user identified; or functionally redundant buildings with new use agreed but not yet implemented.

NOTE Last year's priority category is shown in brackets (otherwise, New Entry is noted).

- CA LB
- LPA
- Conservation Area Listed Building Local Planning Authority National Park NP RPG
 - Registered Park and Garden Scheduled Monument
- SM
- UA Unitary Authority WHS World Heritage Site

	SITE NAME:	Church of St Wilfrid, Selby Road	Modern 1930s Expressionist church by Randall Wells. Th roofs were renewed with funding from National Lottery Heritage Fund and Historic England's former Repair Gran for Places of Worship scheme but the timber tower and spire are in poor condition and are allowing water to penetrate the fabric of the church. A National Lottery Heritage Fund Grants for Places of Worship Project Development grant was accepted in 2017 but issues relating to the telecommunications equipment in the spire
	DESIGNATION:	Listed Place of Worship grade II*	
	CONDITION:	Poor	
	PRIORITY CATEGORY:	C (D)	
	OWNER TYPE:	Religious organisation	
	LIST ENTRY NUMBER:	1256092	have meant that repairs could not be safely carried out. A reduced scheme of repair is being investigated.
			reduced scheme of repair is being investigated.

© Historic England

	SITE NAME:	Church of St Andrew, Haw Lane, Yeadon and Guiseley	Church by Thomas and Francis Healey dating to 1890 to 1891 in the Arts and Crafts Perpendicular style. Distinctive
	DESIGNATION:	Listed Place of Worship grade II, CA	octagonal bell turret with wooden traceried bellcote and ogival cap. Chancel and vestry roofs, bellcote, rainwater goods and glazing repaired with grant offered under
	CONDITION:	Poor	National Lottery Heritage Fund and Historic England's former Repair Grants for Places of Worship scheme. A
	PRIORITY CATEGORY:	C (C)	further phase of work is required to repair the nave, south
	OWNER TYPE:	Religious organisation	aisle and transept roofs.
Section Section	LIST ENTRY NUMBER:	1313171	Contact: John-Paul Walker 01904 601943

Contact: Giles Proctor 01904 601981

© Historic England

SITE NAME:	Cairn west of Craven Hall Hill			
DESIGNATION:	Scheduled Monument	LIST ENTRY NUMBER:	1010355	
CONDITION:	Generally unsatisfactory with major localised problems	TREND:	Declining	
PRINCIPAL VULNERABILITY:	Plant growth	NEW ENTRY?:	No	
OWNER TYPE:	Private	CONTACT:	Nicola Brown 01904 601985	
SITE NAME:	Medieval farmstead in Ireland Wood, 150m nort	h east of Cookridge I	Hospital	
DESIGNATION:	Scheduled Monument	LIST ENTRY NUMBER:	1018553	
CONDITION:	Generally unsatisfactory with major localised problems	TREND:	Declining	
PRINCIPAL VULNERABILITY:	Vehicle damage/erosion - extensive	NEW ENTRY?:	No	
OWNER TYPE:	Charity (non-heritage)	CONTACT:	Nicola Brown 01904 601985	
SITE NAME:	Stone hut circle settlement in Clayton Wood on the south west side of Iveson Drive			
DESIGNATION:	Scheduled Monument	LIST ENTRY NUMBER:	1018814	
CONDITION:	Generally unsatisfactory with major localised problems	TREND:	Declining	
PRINCIPAL VULNERABILITY:	Visitor erosion - extensive	NEW ENTRY?:	No	
OWNER TYPE:	Local authority	CONTACT:	Nicola Brown 01904 601985	
SITE NAME:	Stone hut circle settlement in Iveson Wood			
DESIGNATION:	Scheduled Monument	LIST ENTRY NUMBER:	1018815	
CONDITION:	Generally unsatisfactory with major localised problems	TREND:	Declining	
PRINCIPAL VULNERABILITY:	Visitor erosion - extensive	NEW ENTRY?:	No	
OWNER TYPE:	Local authority	CONTACT:	Nicola Brown 01904 601985	

PRIORITY CATEGORIES

Immediate risk of further rapid deterioration or loss of fabric; no А

- solution agreed. Immediate risk of further rapid deterioration or loss of fabric; solution agreed but not yet В implemented.
- C Slow decay; no solution agreed.

 D Slow decay; solution agreed but F not yet implemented.
 E Under repair or in fair to good repair, but no user identified; or under threat of vacancy with no obvious new user (applicable only to buildings capable of beneficial use) use).

Repair scheme in progress and (where applicable) end use or user identified; or functionally redundant buildings with new use agreed but not yet implemented.

NOTE Last year's priority category is shown in brackets (otherwise, New Entry is noted).

- CA Conservation Area LB Listed Building LPA Local Planning Authon NP National Park RPG Registered Park and 0 SM Scheduled Monumen UA Unitary Authority WHS World Heritage Site
 - Conservation Area Listed Building Local Planning Authority National Park Registered Park and Garden Scheduled Monument

SITE NAME:	Howley Hall: a 1	6th century country house and gai	rdens, Morley		
DESIGNATION:	Scheduled Monument		LIST ENTRY NUMBER:	1016323	
CONDITION:	Generally satisfactory but with significant localised problems		TREND:	Declining	
PRINCIPAL VULNERABILITY:	Scrub/tree growth		NEW ENTRY?:	No	
OWNER TYPE:	Private		CONTACT:	Nicola Brown 01904 601985	
	SITE NAME:	Oulton Hall	Park and pleasur	e grounds laid out in 1809 to 1810 in par	
	DESIGNATION:	Registered Park and Garden grade II, 2 LBs, part in CA	to designs by Humphry Repton, with mid-C19 addition WA Nesfield. Chequered C20 history and now split hotel and golf course. The De Vere hotel group restor the main building. The garden layout survives in part the golf course and new development predominate.		
	CONDITION:	Generally satisfactory but with significant localised problems			
S on	VULNERABILITY:	Medium			
20	TREND:	Stable			
	NEW ENTRY?:	No			
D Historic England	OWNER TYPE:	Mixed, multiple owners			
	LIST ENTRY NUMBER:	1000413	Contact: Chris M	1ayes 0191 269 1226	
	075 14145		The mounds of a	n achalan atula payahiatuia haapital	
	SITE NAME:	High Royds Hospital, Aireborough, Menston	The grounds of an echelon-style psychiatric hospital opened in 1888, including airing courts, sports groun woodland and parkland. The hospital is under conve		
	DESIGNATION:	Registered Park and Garden grade II, LB grade II	to residential use including extensive new build wit grounds. The historic landscape is now significantly		
	CONDITION:	Extensive significant problems	compromised and peripheral areas neglected.		
	VULNERABILITY:	High			
	TREND:	Declining			
© Historic England	NEW ENTRY?:	No			
	OWNER TYPE:	Mixed, multiple owners			
	LIST ENTRY NUMBER:	1001469	Contact: Chris M	1ayes 0191 269 1226	
SITE NAME:	Buslingthorpe, Le	eeds			
DESIGNATION:	Conservation Are	ea, 4 LBs	NEW ENTRY?:	No	
CONDITION:	Poor		TREND:	Deteriorating	
VULNERABILITY:	High		CONTACT:	Phil Ward (LPA) 0113 37 87625	
SITE NAME:	Headingley Hill, I	Hyde Park and Woodhouse Moor,	Leeds		
DESIGNATION:	Conservation Are	ea, 82 LBs	NEW ENTRY ?:	No	
CONDITION:	Poor		TREND:	Deteriorating	
VULNERABILITY:	Low		CONTACT:	Phil Ward (LPA) 0113 37 87625	
SITE NAME:	Holbeck, Leeds				
DESIGNATION:	Conservation Are	ea, 21 LBs	NEW ENTRY?:	No	
CONDITION:	Very bad		TREND:	No significant change	
VULNERABILITY:	Medium		CONTACT:	Phil Ward (LPA) 0113 37 87625	
SITE NAME:	Stank Hall, Leeds				
DESIGNATION:		ea, 3 LBs, part in SM	NEW ENTRY?:	No	
CONDITION:	Very bad		TREND:	Deteriorating	
CONDITION.					

PRIORITY CATEGORIES

Immediate risk of further rapid deterioration or loss of fabric; no А

Immediate risk of further rapid deterioration or loss of fabric; solution agreed but not yet В

implemented. C Slow decay; no solution agreed.

 D Slow decay; solution agreed but F not yet implemented.
 E Under repair or in fair to good repair, but no user identified; or under threat of vacancy with no obvious new user (applicable only to buildings capable of beneficial use) use).

Repair scheme in progress and (where applicable) end use or user identified; or functionally redundant buildings with new use agreed but not yet implemented.

NOTE Last year's priority category is shown in brackets (otherwise, New Entry is noted).

- CA Conservation Area LB Listed Building LPA Local Planning Authon NP National Park RPG Registered Park and 0 SM Scheduled Monumen UA Unitary Authority WHS World Heritage Site Conservation Area Listed Building Local Planning Authority National Park Registered Park and Garden Scheduled Monument

SITE NAME:	The Grand Quarter		
DESIGNATION:	Conservation Area	NEW ENTRY?:	No
CONDITION:	Poor	TREND:	No significant change
VULNERABILITY:	High	CONTACT:	Phil Ward (LPA) 0113 37 87625

WEST YORKSHIRE / NORTH YORKSHIRE

LEEDS / HARROGATE

DESIGNATION: Scheduled Monument LIST ENTRY NUMBER: 1003801 CONDITION: Extensive significant problems TREND: Declining PRINCIPAL VULNERABILITY: Arable ploughing NEW ENTRY: No	SITE NAME:	Settlement site revealed by aerial photography near Moat House, Walton / Wighill			
PRINCIPAL VULNERABILITY: Arable ploughing NEW ENTRY?: No	DESIGNATION:	Scheduled Monument	LIST ENTRY NUMBER:	1003801	
	CONDITION:	Extensive significant problems	TREND:	Declining	
	PRINCIPAL VULNERABILITY:	Arable ploughing	NEW ENTRY?:	No	
OWNER TYPE: Private CONTACT: Nicola Brown 01904 601985	OWNER TYPE:	Private	CONTACT:	Nicola Brown 01904 601985	

LEEDS / SELBY

SITE NAME:	Linear earthwork, part of the Aberford Dyke system, extending 770m east from Humphrey Dale Cottage, Aberford / Stutton with Hazlewood			
DESIGNATION:	Scheduled Monument	LIST ENTRY NUMBER:	1016953	
CONDITION:	Extensive significant problems	TREND:	Declining	
PRINCIPAL VULNERABILITY:	Arable ploughing	NEW ENTRY?:	No	
OWNER TYPE:	Private	CONTACT:	Nicola Brown 01904 601985	

WEST YORKSHIRE

WAKEFIELD

	SITE NAME:	Crown Court House, Wood Street	Built in 1810 in the neo-Greek style with extensions of 1849 to1850. Two storeys, sandstone ashlar with banded
	DESIGNATION:	Listed Building grade II*, CA	rustication to all walls. Four columned Doric portico and one-storey side wings. The building has been bought by
	CONDITION:	Fair	Wakefield Council and repairs to the shell of the building are complete. The interior remains in poor repair. The
	OCCUPANCY:	Vacant/not in use	council are seeking a new use for the building.
	PRIORITY CATEGORY:	E (F)	
	OWNER TYPE:	Local authority	
© Historic England	LIST ENTRY NUMBER:	1258996	Contact: Giles Proctor 01904 601981



© Historic England

This entry refers only to the ruinous portion of the church SITE NAME: Church of All Saints, South as the main worship space is in good condition. This C14 Baileygate and CI5 century church was severely damaged under siege Listed Place of Worship grade during the Civil War. The ruined aisled nave is in very poor DESIGNATION: II*, CA condition with signs warning of the danger of falling masonry. CONDITION: Very bad OCCUPANCY: N/A PRIORITY CATEGORY: A (A) OWNER TYPE: Religious organisation LIST ENTRY NUMBER: 1313269

Contact: Nicola Brown 01904 601985

PRIORITY CATEGORIES

Immediate risk of further rapid deterioration or loss of fabric; no А

- solution agreed. Immediate risk of further rapid в deterioration or loss of fabric; solution agreed but not yet implemented.
- C Slow decay; no solution agreed.
- Slow decay; solution agreed but F not yet implemented.

D

Е

Under repair or in fair to good repair, but no user identified; or under threat of vacancy with no obvious new user (applicable only to buildings capable of beneficial use).

Repair scheme in progress and (where applicable) end use or user identified; or functionally redundant buildings with new use agreed but not yet implemented.

NOTE Last year's priority category is shown in brackets (otherwise, New Entry is noted).

- CA LB
- LPA
- Conservation Area Listed Building Local Planning Authority National Park NP RPG
- Registered Park and Garden Scheduled Monument SM
- UA Unitary Authority WHS World Heritage Site

	SITE NAME:	The Hermitage, Southgate, Pontefract	The Hermitage consists of two below ground chambers hewn out of sandstone. The deeper chamber dates from
	DESIGNATION:	Listed Building grade I	1386 and consists of a short corridor which leads to a spiral stair which descends to a well. The second chamber,
	CONDITION:	Poor	known as the Oratory, is later and consists of a spiral stair which leads to a cell with altar and fireplace. At risk due to
	OCCUPANCY:	Vacant/not in use	flooding. Following completion of a Hydrological Survey a
All the second	PRIORITY CATEGORY:	F (F)	solution to flooding has been identified and negotiations with the owner are progressing.
ALANCA!	OWNER TYPE:	Health authority	
© Historic England	LIST ENTRY NUMBER:	1135427	Contact: Nicola Brown 01904 601985
	SITE NAME:		
	SHE NAME:	Malt House approx 15 metres south west of Blacker Hall Farmhouse, Crigglestone Branch Road, Crigglestone	Rare early-mid C17 malt house located approximately 15 metres south west of Blacker Hall Farmhouse, forming an impressive group. Partial collapse of front wall, roof covering missing, roof timbers collapsing. Historic England
	DESIGNATION:	south west of Blacker Hall Farmhouse, Crigglestone	metres south west of Blacker Hall Farmhouse, forming an impressive group. Partial collapse of front wall, roof covering missing, roof timbers collapsing. Historic England grant for Project Development work, completed in 2015.
		south west of Blacker Hall Farmhouse, Crigglestone Branch Road, Crigglestone	metres south west of Blacker Hall Farmhouse, forming an impressive group. Partial collapse of front wall, roof covering missing, roof timbers collapsing. Historic England grant for Project Development work, completed in 2015. Urgent repairs are currently being undertaken and Planning Permission and Listed Building Consent have been obtained
	DESIGNATION:	south west of Blacker Hall Farmhouse, Crigglestone Branch Road, Crigglestone Listed Building grade II*	metres south west of Blacker Hall Farmhouse, forming an impressive group. Partial collapse of front wall, roof covering missing, roof timbers collapsing. Historic England grant for Project Development work, completed in 2015. Urgent repairs are currently being undertaken and Planning
	DESIGNATION: CONDITION:	south west of Blacker Hall Farmhouse, Crigglestone Branch Road, Crigglestone Listed Building grade II* Poor	metres south west of Blacker Hall Farmhouse, forming an impressive group. Partial collapse of front wall, roof covering missing, roof timbers collapsing. Historic England grant for Project Development work, completed in 2015. Urgent repairs are currently being undertaken and Planning Permission and Listed Building Consent have been obtained in 2018 for a site-wide scheme which is conditional upon
© Historic England	DESIGNATION: CONDITION: OCCUPANCY:	south west of Blacker Hall Farmhouse, Crigglestone Branch Road, Crigglestone Listed Building grade II* Poor Vacant/not in use	metres south west of Blacker Hall Farmhouse, forming an impressive group. Partial collapse of front wall, roof covering missing, roof timbers collapsing. Historic England grant for Project Development work, completed in 2015. Urgent repairs are currently being undertaken and Planning Permission and Listed Building Consent have been obtained in 2018 for a site-wide scheme which is conditional upon

LIST ENTRY NUMBER: Contact: Giles Proctor 01904 601981 1135604 Dating to C17, this five-stage, square water tower was SITE NAME: Dame Mary Bolle's water tower originally associated with the now demolished Heath Old including water wheel housing Hall. Some high-level repairs were carried out in 1980s but and overflow channel, Heath low-level masonry and interior are in poor condition. Common, Warmfield cum Heath DESIGNATION: Listed Building grade II* CONDITION: Poor OCCUPANCY: Vacant/not in use PRIORITY CATEGORY: C (C) OWNER TYPE: Private LIST ENTRY NUMBER: 1200499 Contact: Nicola Brown 01904 601985

	SITE NAME:	Church of St John, Jackson Lane, Darrington	Rock-faced magnesian limestone church dating to 1878 i C12 northern French style to designs of Sir Arthur
	DESIGNATION:	Listed Place of Worship grade II, CA	Blomfield. Roofs, masonry and windows are in poor condition.
	CONDITION:	Poor	
	PRIORITY CATEGORY:	C (C)	
	OWNER TYPE:	Religious organisation	
	LIST ENTRY NUMBER:	1135502	Contact: John-Paul Walker 01904 601943
ric England			

© Historic Engl

© Historic England

SITE NAME:	Earthwork west of Ferrybridge, Knottingley		
DESIGNATION:	Scheduled Monument	LIST ENTRY NUMBER:	1005789
CONDITION:	Extensive significant problems	TREND:	Declining
PRINCIPAL VULNERABILITY:	Arable ploughing	NEW ENTRY ?:	No
OWNER TYPE:	Private	CONTACT:	Nicola Brown 01904 601985

PRIORITY CATEGORIES

Immediate risk of further rapid deterioration or loss of fabric; no А

D

Е

- solution agreed. Immediate risk of further rapid deterioration or loss of fabric; В solution agreed but not yet implemented.
- C Slow decay; no solution agreed.

Slow decay; solution agreed but F not yet implemented.

Under repair or in fair to good repair, but no user identified; or under threat of vacancy with no obvious new user (applicable only to buildings capable of beneficial use).

Repair scheme in progress and (where applicable) end use or user identified; or functionally redundant buildings with new use agreed but not yet implemented.

NOTE Last year's priority category is shown in brackets (otherwise, New Entry is noted).

ABBREVIATIONS

- CA LB
- LPA
- Conservation Area Listed Building Local Planning Authority National Park NP RPG
 - Registered Park and Garden Scheduled Monument
- SM
- UA Unitary Authority WHS World Heritage Site

in

HERITAGE AT RISK 2020 / NORTH EAST AND YORKSHIRE / WAKEFIELD / YORK (UA)

SITE NAME:	Newland Preceptory, Newland with Woodhouse N	Moor / Normanton			
DESIGNATION:	Scheduled Monument, 2 LBs	LIST ENTRY NUMBER:	1012153		
CONDITION:	Extensive significant problems	TREND:	Declining		
PRINCIPAL VULNERABILITY:	Scrub/tree growth	NEW ENTRY?:	No		
OWNER TYPE:	Private	CONTACT:	Nicola Brown 01904 601985		
SITE NAME:	Sharlston Common coal and ironstone workings, S	Sharlston			
DESIGNATION:	Scheduled Monument	LIST ENTRY NUMBER:	1018399		
CONDITION:	Generally satisfactory but with significant localised problems	TREND:	Declining		
PRINCIPAL VULNERABILITY:	Vehicle damage/erosion - moderate	NEW ENTRY?:	No		
OWNER TYPE:	Private	CONTACT:	Nicola Brown 01904 601985		
SITE NAME:	Site of post-medieval tannery, Felkirk, South Hiendley				
DESIGNATION:	Scheduled Monument	LIST ENTRY NUMBER:	1005775		
CONDITION:	Generally unsatisfactory with major localised problems	TREND:	Declining		
PRINCIPAL VULNERABILITY:	Vandalism	NEW ENTRY?:	No		
OWNER TYPE:	Private	CONTACT:	Nicola Brown 01904 601985		
SITE NAME:	Prehistoric enclosed settlement known as South K	irkby Camp, South	Kirkby and Moorthorpe		
DESIGNATION:	Scheduled Monument	LIST ENTRY NUMBER:	1018818		
CONDITION:	Generally unsatisfactory with major localised problems	TREND:	Declining		
PRINCIPAL VULNERABILITY:	Plant growth	NEW ENTRY?:	No		
OWNER TYPE:	Local authority	CONTACT:	Nicola Brown 01904 601985		

YORK (UA)

,			
		Bridge, built in 1650 for Sir Roger Tresuer, with later additions and alterations. Ashlar and red brick. 3 rounded	
DESIGNATION: CONDITION: OCCUPANCY: PRIORITY CATEGORY	DESIGNATION:	Listed Building grade II*, SM	triple-chamfered arches, with pointed cutwaters with sloped tops between. The bridge was damaged by flooding
	CONDITION:	Poor	in December 2015 and requires extensive structural repairs. Steel bracing has been introduced to support the
	OCCUPANCY:	N/A	damaged arch and a scheme has been developed for full
	PRIORITY CATEGORY:	D (D)	repair.
14-2 BX	OWNER TYPE:	Local authority, multiple owners	
d	LIST ENTRY NUMBER:	1316288	Contact: Giles Proctor 01904 601981

© Historic England



SITE NAME:	Church of St Thomas, Lowther Street, York	Victorian church with severe erosion to the stonework of the transept gables and also at low level. Recent repairs
DESIGNATION:	Listed Place of Worship grade II	have been carried out to the west gable and nave walls but further repairs will be needed.
CONDITION:	Poor	
PRIORITY CATEGORY:	C (C)	
OWNER TYPE:	Religious organisation	
LIST ENTRY NUMBER:	1257401	Contact: Giles Proctor 01904 601981
	DESIGNATION: CONDITION: PRIORITY CATEGORY: OWNER TYPE:	Street, York DESIGNATION: Listed Place of Worship grade II CONDITION: Poor PRIORITY CATEGORY: C (C) OWNER TYPE: Religious organisation

© Historic England

PRIORITY CATEGORIES

- Immediate risk of further rapid deterioration or loss of fabric; no А
- Immediate risk of further rapid deterioration or loss of fabric; solution agreed but not yet В implemented.
- C Slow decay; no solution agreed.

 D Slow decay; solution agreed but F not yet implemented.
 E Under repair or in fair to good repair, but no user identified; or under threat of vacancy with no obvious new user (applicable only to buildings capable of beneficial use) use).

Repair scheme in progress and (where applicable) end use or user identified; or functionally redundant buildings with new use agreed but not yet implemented.

NOTE Last year's priority category is shown in brackets (otherwise, New Entry is noted).

- CA Conservation Area LB Listed Building LPA Local Planning Authon NP National Park RPG Registered Park and 0 SM Scheduled Monumen UA Unitary Authority WHS World Heritage Site
 - Conservation Area Listed Building Local Planning Authority National Park Registered Park and Garden Scheduled Monument

This document is one in a series of publications produced as part of Historic England's national **Heritage at Risk** programme. More information about **Heritage at Risk** and other titles in the series can be found at **HistoricEngland.org.uk/har**

Heritage at Risk Published October 2020 4th Floor, Cannon Bridge House 25 Dowgate Hill London EC4R 2YA © Copyright Historic England 2020 Product code: HE0045



North East & Yorkshire Register 2020